ID NO. 283184	Γ	NSL - 2178		Revised March 23, 2017
RECEIVED: 11/06/23	REVIEWER:	TYPE;		CL2331139008
	- Geologico 220 South St. Fra ADMINISTRA	ABOVE THIS TABLE FOR OCD DIVISIO D OIL CONSERVATI al & Engineering B ncis Drive, Santa F ATIVE APPLICATION ADMINISTRATIVE APPLICATION	ON DIVISION ureau – e, NM 87505	
		UIRE PROCESSING AT THE DIV		ISION ROLES AND
Applicant: Mewbourne Oil Co				lumber:
Well Name: Corona 25/26 Fee	d Com #521H, #523H, #52	5H, & #528H		-53694/53691/53680/53693
Pool: Santo Nino; Bone Spring			Pool Coc	le: 54600
<ol> <li>SUBMIT ACCURATE AN</li> <li>TYPE OF APPLICATIO         <ul> <li>A. Location – Space</li> </ul> </li> </ol>	<b>N:</b> Check those w	INDICATED BELOW	D TO PROCESS THE	TYPE OF APPLICATION
B. Check one only		(PR		
[	ng – Storage – Me	C		
C. Application D. Notification E. Notification F. Surface own	tors or lease holde rriding royalty own requires published and/or concurren and/or concurren er above, proof of r	ers ners, revenue owne d notice 1t approval by SLO		FOR OCD ONLY Notice Complete Application Content Complete
3) <b>CERTIFICATION:</b> I here administrative appro- understand that <b>no c</b> notifications are subr	val is <b>accurate</b> ar <b>iction</b> will be take	nd <b>complete</b> to the in on this applicatio	best of my knowle	dge. I also
Note: State	ment must be completed	d by an individual with mar	nagerial and/or superviso	ory capacity.
			10/2/2023	
Joshua Anderson			Date	
Print or Type Name			432-682-3715	
			Phone Number	
Joshua Anderson	Digitally signed by Joshua Anderson Date: 2022 05 06 16 07 34 -05'00'		ianderson@mewbourne	som

Signature

e-mail Address

# MEWBOURNE OIL COMPANY

500 WEST TEXAS AVENUE, SUITE 1020 MIDLAND, TEXAS 79701-4279

TELEPHONE (432) 682-3715

October 12, 2023

Via Certified Mail

1220 S	fexico Oil Conservation Division St. Francis Drive Fe, New Mexico 87505 Mr. Leonard Lowe Division Director
Re:	Application for Non Standard Proration Unit <b>Corona 25/26 Fed Com #521H</b> API No. 30-015-53694 Surface Location: 840 FNL & 205 FEL (Unit A) (Sec. 25) Proposed First Perf: 500 FNL & 100 FWL (Unit A) (Sec. 26) Proposed Last Perf: 500 FNL & 100 FWL (Unit D) (Sec. 26) <b>Corona 25/26 Fed Com #523H</b> API No. 30-015-53691 Surface Location: 870 FNL & 205 FEL (Unit H) (Sec. 25) Proposed First Perf: 500 FNL & 100 FWL (Unit E) (Sec. 26) <b>Corona 25/26 Fed Com #525H</b> API No. 30-015-53691 Surface Location: 1900 FNL & 100 FWL (Unit E) (Sec. 26) Proposed Last Perf: 500 FNL & 100 FWL (Unit E) (Sec. 26) <b>Corona 25/26 Fed Com #525H</b> API No. 30-015-53680 Surface Location: 1980 FSL & 275 FEL (Unit I) (Sec. 25) Proposed First Perf: 2000 FSL & 100 FWL (Unit L) (Sec. 25) Bottomhole Location: 2000 FSL & 100 FWL (Unit L) (Sec. 26) <b>Corona 25/26 Fed Com #528H</b> API No. 30-015-53693 Surface Location: 1950 FSL & 275 FEL (Unit I) (Sec. 25) Proposed Last Perf: 2000 FSL & 100 FWL (Unit L) (Sec. 26) <b>Corona 25/26 Fed Com #528H</b> API No. 30-015-53693 Surface Location: 1950 FSL & 275 FEL (Unit P) (Sec. 25) Proposed First Perf: 580 FSL & 100 FWL (Unit P) (Sec. 25) Proposed First Perf: 580 FSL & 100 FWL (Unit P) (Sec. 25) Proposed First Perf: 580 FSL & 100 FWL (Unit P) (Sec. 25) Proposed Last Perf: 580 FSL & 100 FWL (Unit M) (Sec. 26) <b>Proposed Last Perf: 580 FSL &amp; 100 FWL</b> (Unit M) (Sec. 26) Proposed Last Perf: 580 FSL & 100 FWL (Unit M) (Sec. 26) Proposed Last Perf: 580 FSL & 100 FWL (Unit M) (Sec. 26) Proposed Last Perf: 580 FSL & 100 FWL (Unit M) (Sec. 26) Proposed Last Perf: 580 FSL & 100 FWL (Unit M) (Sec. 26) Proposed Last Perf: 580 FSL & 100 FWL (Unit M) (Sec. 26) Proposed Last Perf: 580 FSL & 100 FWL (Unit M) (Sec. 26) Proposed Last Perf: 580 FSL & 100 FWL (Unit M) (Sec. 26) Proposed Last Perf: 580 FSL & 100 FWL (Unit M) (Sec. 26) Proposed Last Perf: 580 FSL & 100 FWL (Unit M) (Sec. 26) Proposed Last Perf: 580 FSL & 100 FWL (Unit M) (Sec. 26) Proposed Last Perf: 580 FSL & 100 FWL (Unit M) (Sec. 26) Pr

Dear Mr. Lowe:

Pursuant to Division Rule 19.15.16.15(B)(5), Mewbourne Oil Company ("Mewbourne") respectfully requests administrative approval of a non-standard proration unit for its proposed Corona 25/26 wells listed above. These wells will be drilled as horizontal oil wells in the Santo Nino Bone Spring (Oil) Pool (54600). The current spacing units are 320 acre units, made up of 40 acre building blocks for the pool rules. Mewbourne is seeking an expanded 1280 acre unit.

The Corona 25/26 Fed Com #521H, Corona 25/26 Fed Com #523H, Corona 25/26 Fed Com #525H and Corona 25/26 Fed Com #528H will be dedicated to a standard 1280-acre oil spacing and proration unit

comprising all of Section 25 and all of Section 26. There are currently no other existing Bone Spring Oil wells producing from within the proposed spacing unit.

The non-standard proration unit is necessary in order to maximize the recovery of oil and gas reserves from the Bone Spring formation underlying all of Section 25 and all of Section 26.

The affected offset acreage comprises the SE/4SE/4 of Section 22, NE/4NE/4 of Section 34,E/2E/2 of Section 27, S/2S/2 of Section 23, S/2S/2 of Section 24, the N/2N/2 of Section 35 and the N/2N/2 of Section 36 all in T18S-R30E, Eddy County, New Mexico and the W/2W/2 of Section 30, SW/4SW/4 of Section 19, and the NW/4NW/4 of Section 31 in T18S-R31E, Eddy County, New Mexico. There is currently Bone Spring production within the offset acreage. Consequently, notice of this application is being provided to all parties listed on the attached list of affected parties.

Attached is a Form C-102 showing the surface, first take point, and bottomhole locations for the Corona 25/26 Fed Com #521H, Corona 25/26 Fed Com #523H, Corona 25/26 Fed Com #528H and Corona 25/26 Fed Com #528H. Also, attached is a map showing the affected offset acreage, a horizontal well plan, notice list and offset notice letter.

Mewbourne is seeking approval of this NSP to eliminate the need for separate production facilities and additional administrative approvals. Therefore, reducing waste while protecting correlative rights within the referenced horizontal spacing unit.

Notice by certified mail, return receipt requested, has been given to the affected parties listed in the notification list attached.

Thank you for your consideration of this application. Should you have any questions regarding the above, please email me at janderson@mewbourne.com or call me at (432) 682-3715.

Sincerely,

#### **MEWBOURNE OIL COMPANY**

ful and

Josh Anderson, RPL Landman

Xc: OCD-Hobbs

#### MEWBOURNE OIL COMPANY 500 West Texas Avenue, Suite 1020

MIDLAND, TEXAS 79701-4279

TELEPHONE (432) 682-3715

October 12, 2023

Via Certified Mail

Affected Parties (See Attached List)

Application for Non Standard Proration Unit Re: Corona 25/26 Fed Com #521H API No. 30-015-53694 Surface Location: 840 FNL & 205 FEL (Unit A) (Sec. 25) Proposed First Perf: 500 FNL & 100 FEL (Unit A) (Sec. 25) Bottomhole Location: 500 FNL & 100 FWL (Unit D) (Sec. 26) Proposed Last Perf: 500 FNL & 100 FWL (Unit D) (Sec. 26) Corona 25/26 Fed Com #523H API No. 30-015-53691 Surface Location: 870 FNL & 205 FEL (Unit H) (Sec. 25) Proposed First Perf: 500 FNL & 100 FEL (Unit H) (Sec. 25) Bottomhole Location: 1900 FNL & 100 FWL (Unit E) (Sec. 26) Proposed Last Perf: 500 FNL & 100 FWL (Unit E) (Sec. 26) Corona 25/26 Fed Com #525H API No. 30-015-53680 Surface Location: 1980 FSL & 275 FEL (Unit I) (Sec. 25) Proposed First Perf: 2000 FSL & 100 FEL (Unit I) (Sec. 25) Bottomhole Location: 2000 FSL & 100 FWL (Unit L) (Sec. 26) Proposed Last Perf: 2000 FSL & 100 FWL (Unit L) (Sec. 26) Corona 25/26 Fed Com #528H API No. 30-015-53693 Surface Location: 1950 FSL & 275 FEL (Unit P) (Sec. 25) Proposed First Perf: 580 FSL & 100 FEL (Unit P) (Sec. 25) Bottomhole Location: 580 FSL & 100 FWL (Unit M) (Sec. 26) Proposed Last Perf: 580 FSL & 100 FWL (Unit M) (Sec. 26) Sections 25 & 26, T-18-S, R-30-E, NMPM Eddy County, New Mexico

To Whom It May Concern:

Enclosed is a copy of Mewbourne Oil Company's (MOC) Application for Non Standard Proration Unit for the Corona 25/26 Fed Com #521H, Corona 25/26 Fed Com #523H, Corona 25/26 Fed Com #525H and Corona 25/26 Fed Com #528H wells in Sections 25 & 26, T-18-S, R-30-E, Eddy County, New Mexico. You are being sent a copy of this Application per OCD's requirements to notify the interest owners in the affected offset acreage. If you have any objection to this Application, notification should be given within 20 days of the date of this letter. The Application has been filed with the OCD as of this date.

MOC is seeking approval of the non-standard proration unit to eliminate the need for separate production facilities and additional administrative approvals. Therefore, reducing waste while protecting correlative rights with the referenced horizontal spacing unit.

If you have any questions regarding this application, please contact me via telephone at 432-682-3715 or via email at janderson@mewbourne.com.

.

Sincerely,

## **MEWBOURNE OIL COMPANY**

Jul andum

Josh Anderson, RPL Landman

District I 1625 N. French Dr., Hobbs, NM 88240 Phone: (575) 393-6161 Fax: (575) 393-0720 District II 811 S. First St., Artesia, NM 88210 Phone: (575) 748-1283 Fax: (575) 748-9720 District III 1000 Rio Brazos Road, Aztec, NM 87410 Phone: (505) 334-6178 Fax: (505) 334-6170 District IV 1220 S. St. Francis Dr., Santa Fe, NM 87505 Phone: (505) 476-3460 Fax: (505) 476-3462 State of New Mexico Energy, Minerals & Natural Resources Department OIL CONSERVATION DIVISION 1220 South St. Francis Dr. Santa Fe, NM 87505

WELL LOCATION AND A CREAGE DEDICATION PLAT

Form C-102 Revised August 1, 2011 Submit one copy to appropriate District Office

AMENDED REPORT

				00/1110	IT HILD HON	EAGE DEDIC				
L	API Number			2 Pool Code		<sup>3</sup> Pool Name				
30-01	5-536	94		54600 SANTO NINO; BONE SP						т Х
<sup>4</sup> Property Cod <b>333918</b>		<sup>5</sup> Property Name CORONA 25/26 FED COM								<sup>6</sup> Well Number 521H
70GRID N 14744			<sup>8</sup> Operator Name MEWBOURNE OIL COMPANY 3604						Elevation 3604'	
					<sup>10</sup> Surface	Location				
UL or lot no.	Section	Township	Range	Lot Idn	Feet from the	North/South line	Feet From the	e East	/West line	County
A	25	18S	IS 30E 840 NORTH 205 EAST EDD						EDDY	
			n ]	Bottom H	Iole Location	If Different Fr	om Surface	•		
UL or lot no.	Section	Township	Range	Lot Idn	Feet from the	North/South line	Feet from the	e East	/West line	County
D	26	18S	30E		517	NORTH	86	W	EST	EDDY
12 Dedicated Acres	13 Joint	or Infill 14 (	Consolidation	Code 15	Order No.					
1280										

No allowable will be assigned to this completion until all interest have been consolidated or a non-standard unit has been approved by the division.

42'	517' <u>^//////</u>	1 0025503		NMNM 002503	840'	17 OPERATOR CERTIFICATION I hereby certify that the information contained herein is true and complete
2639.		122	PP3	PP2	FTP	to the best of my knowledge and belief, and that this organization either
2	N BH I PP5	≥ PP4	PP3-	PP2 <sup>3</sup>	- SL	owns a working interest or unleased mineral interest in the land including
28-	86' NMNM 027278 26	NMLC	0028990B		205'	the proposed bottom hole location or has a right to drill this well at this
11.0	PENETRATION POINT 5 (PP			N 00'12'11" W	V 2640.90'-	location pursuant to a contract with an owner of such a mineral or working
N O	<u>498' FNL - 2639' FEL (SEC</u> N: 627450,6 - E: 661486			? <i>5</i> geodetic data	0028990B	interest, or to a voluntary pooling agreement or a compulsory pooling
ഀ	LAT: 32,7242925' N LONG: 103.9426390' W			33 GRID - NM		order heretofore entered by the division.
39.94	NMNM LAST TAKE POINT (LTP)	11.70		ACE LOCATION 133.6 - E: 66		
26.3	027277 517' FNL - 122' FWL (SEC N: 627423.1 - E: 658970			r: 32 7233406 G: 103 917564	14	Signature Date
×	LAT: 32.7242421' N LONG: 103.9508212' W	NMNM 0001	375	<b>1</b>	- NMNM 00013754	Printed Name
5.25	BOTTOM HOLE (BH)	1,53		OFF POINT (	KOP)	
0.16	027278 N: 627423.8 – E: 658934 LAT: 32.7242444' N	6 .00	N: 627	<u>– 13' FEL (</u> 472.4 – E: 66	59390.3 8	E-mail Address
2	LONG: 103.9509382' W	2		T: 32.7242698 3: 103.916938		
ĥ	S 89.47'04 W 2638.17' () S 89.46'26	"W 2636.31" ( 5 89'52'02"	W 2637.78'(	J S 89'51'41*	W 2641.71'	<sup>18</sup> SURVEYOR CERTIFICATION
1			FIRST	TAKE POINT		I hereby certify that the well location shown on this
	<u>CORNER DATA</u> NAD 83 GRID – NM EAST	G: FOUN:D BRASS CAP "191	and the first state of the stat	<u>- 276' FEL</u> 474.2 - E: 68		plat was plotted from field notes of actual surveys
- 1		N: 627974.7 - E: 669401	1 LA	T: 32 7242776 G: 103 917796		made by me or under my supervision, and that the
	A: FOUN:D BRASS CAP "1916" N: 622661,9 — E: 658868,3	H: FOUN:D BRASS CAP "191	6" DENETS	ATION POINT 2	= 8844592	same is true and correct to the best of my belief.
	B: FOUN:D BRASS CAP "1916"	N: 625334.5 - E: 669410	504' FNL	- 1322' FEL	(SEC. 25)	06/12/2023
	N: 625301.2 - E: 658855.4	I: FOUN:D BRASS CAP "191 N: 622694.7 - E: 669419	7 LA	462 5 - E: 66 T: 32 7242567	' N	Date of Survey
	C: FOUN:D BRASS CAP "1916" N: 627940.0 — E: 658846.6	J: FOUN:D BRASS CAP "191	LONG	G: 103,921195	/* W	Signature and Scal of Fronting Surveyor
	10.541 C C	N: 622688 3 - E: 666778	6 PENEIP	- 2635' FWL		S Startes 12
	D: FOUN:D BRASS CAP "1916" N: 627948.4 E: 661484.8	K: FOUN:D BRASS CAP "191	6" N: 627	468 7 - E: 66	66759.6	(19680) 21
	E:: FOUN:D BRASS CAP "1916"	N: 622682.2 - E: 664141		T: 32.7242875 G: 103.925493		Az + U. topol
	N: 6279560 - E: 6641234	L: FOUN:D BRASS CAP "191 N: 622671.8 - E: 661505		ATION POINT	4 (PP4)	19680
	F: FOUN:D BRASS CAP "1916"		506 FN	L - 0' FWL (1 450.0 - E: 68		
	N: 627957.4 – E: 6667576	M: FOUN:D BRASS CAP "191 N: 625319.3 – E: 664132	8 LA	T: 32 7242637 G: 103 934059	. N	Certificate Number

© \$ 89'48'58" W 2638.82' D \$ 89'50'09" W 2639.31' E \$ 89'58'08" W 2634.81' E \$ 89'37'28" W 2644.22' C r KOP

Job No.: LS21111228AD

## State of New Mexico Energy, Minerals & Natural Resources Department OIL CONSERVATION DIVISION 1220 South St. Francis Dr. Santa Fe, NM 87505

Form C-102 Revised August 1, 2011 Submit one copy to appropriate District Office

	API Number			2Pool Code			3 Pool	Name			
30-01	5-536	91		54600		SANT	'O NINO;	BONE	SPRINC	J J	
<sup>4</sup> Property Co 33391				COR	SProperty ONA 25/2					<sup>6</sup> Well Number 523H	
70GRID 14744			<sup>8</sup> Operator Name <sup>9</sup> Elevation MEWBOURNE OIL COMPANY 3603						Elevation 3603'		
					<sup>10</sup> Surface	Location					
UL or lot no.	Section	Township	Range	Lot Idn	Feet from the	North/South line	Feet From th	e East	/West line	County	
Α	25	18S	30E		870	NORTH	205	05 EAST EDDY			
				Bottom H	lole Locatio	n If Different Fre	om Surface	;			
UL or lot no.	Section	Township	Range	Lot Idn	Feet from the	North/South line	Feet from the	East	/West line	County	
Ε	26	18S	30E		1896	NORTH	87	W	EST	EDDY	
12 Dedicated Acre	s 13 Joint	or Infill 14	Consolidation	Code 15 (	Order No.						

No allowable will be assigned to this completion until all interest have been consolidated or a non-standard unit has been approved by the division.

© 5 89'48'58" W 2638.82' D 5 89'50'09" W 2639.31' S 89'58'08" W 2634.81" O 5 89'37'28" W 2644.22' G N 00'12'11" W 2640.90"

16 NMNM 027278 NMNM	0025503 *	NMNM 002503	870'	<sup>17</sup> OPERATOR CERTIFICATION
9	37.3	002000	NMLC	I hereby certify that the information contained herein is true and complete
0 <u>PENETRATION POINT 5 (PP5)</u> 0 1978' FNL - 2638' FEL (SEC.		028990B	00289908	to the best of my knowledge and belief, and that this organization either
N: 625971.3 - E: 661492.7 LAT: 32.7202265' N			- SL/ A	owns a working interest or unleased mineral interest in the land including
LONG: 103 9426375' W	PP4	PP3	205'	the proposed bottom hole location or has a right to drill this well at this
		25 PP2-1	FTP-	location pursuant to a contract with an owner of such a mineral or working
	× (M)	GEODETIC DATA	KOP (H)	interest, or to a voluntary pooling agreement or a compulsory pooling
® BH − −26 <sup>-PP5</sup> −		NAD 83 GRID - NM	EAST	order heretofore entered by the division.
5 1897' FNL - 123' FWL (SEC.	26)	SURFACE LOCATION		
N: 626043.7 - E: 658975.7		N: 627103.6 - E: 66 LAT: 32.7232581*	N	Signature Date
NMNM         LAT:         32.7204507'         N           027277         LONG:         103.9508207'         W	NIMINI DOD 13	LONG: 103.9175649	NMNM S	
1 1			0001375A	Printed Name
<u>ВОПТОМ НОLE (BH)</u> мммм N: 626044.5 — E: 658939.7		KICK OFF POINT (K 1899' FNL - 16' FEL (	UP1 N	
COLORG: 103.9509377* W	00	N: 626076.4 - E: 66 LAT: 32 7204326		E-mail Address
	2	LONG: 103.9169510	yw 🕕	
S 89°47'04" W 2638.17' () S 89°46'26"	W 2636.31' ( 5 89'52'02" W	2637.78' (J S 89'51'41"	W 2641.71*	<sup>18</sup> SURVEYOR CERTIFICATION
		FIRST TAKE POINT (		I hereby certify that the well location shown on this
<u>CORNER DATA</u> NAD 83 GRID – NM EAST	G: FOUN:D BRASS CAP "1916	" N: 626077.5 - E: 66		plat was plotted from field notes of actual surveys
	N: 627974.7 - E: 669401.1			made by me or under my supervision, and that the
A: FOUN:D BRASS CAP "1916" N: 622661 9 – E: 658868 3	H: FOUN:D BRASS CAP "1916	P Nest to a second second		same is true and correct to the best of my belief.
B: FOUN:D BRASS CAP "1916"	N: 625334.5 - E: 669410.5	PENETRATION POINT 2 1907' FNL - 1322' FEL		07/03/2023
N: 625301.2 - E: 658855.4	I: FOUN:D BRASS CAP "1916			Date of Survey
C: FOUN:D BRASS CAP "1916"	N: 622694.7 - E: 669419.7	LONG: 103 9211964		
N: 6279400 - E: 6588466	J: FOUN:D BRASS CAP "1916		(PP3)	Signature and Seal of Protectional Surveyor
D: FOUN:D BRASS CAP "1916"	N: 622688 3 - E: 666778.6	1895' FNL - 2636' FWL	(SEC. 25)	2 2 10 44
N: 627948.4 - E: 661484.8	K: FOUN:D BRASS CAP "1916 N: 622682.2 - E: 664141.5		N	- (19680) ~ v 2 h
E:: FOUN:D BRASS CAP "1916"		LONG: 103.9254927		dalt 1 0 0
N: 627956.0 - E: 664123.4	L: FOUN:D BRASS CAP "1916 N: 622671.8 - E: 661505.9	PENETRATION POINT 4	and the second	19680
F: FOUN:D BRASS CAP "1916"		1900' FNL - 0' FWL (		
N: 627957.4 – E: 666757.6	M: FOUN:D BRASS CAP "1916 N: 625319.3 - E: 664132.8	LAT: 32 7204336	N	Certificate Number
		LONG: 103.9340608	D W	

Job No.: LS21111229AD

 District 1

 1625 N., French Dr., Hobbs, NM 88240

 Phone: (575) 393-6161

 Phone: (575) 393-6161

 Fas: (575) 783-780

 Phone: (575) 748-1283

 First SL, Artesia, NM 88210

 Phone: (575) 748-1283

 Phone: (505) 334-6178

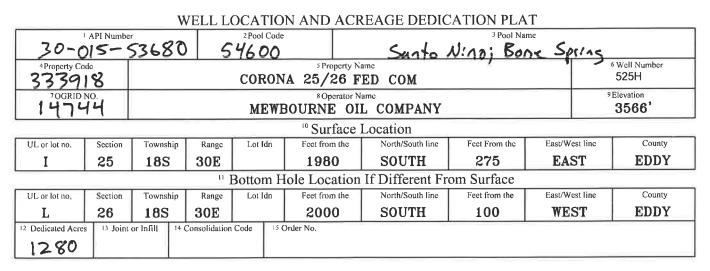
 Phone: (505) 334-6178

 Phone: (505) 334-6178


 Phone: (505) 476-3462

State of New Mexico Energy, Minerals & Natural Resources Department OIL CONSERVATION DIVISION 1220 South St. Francis Dr. Santa Fe, NM 87505 Form C-102 Revised August 1, 2011 Submit one copy to appropriate District Office

AMENDED REPORT



No allowable will be assigned to this completion until all interest have been consolidated or a non-standard unit has been approved by the division.




Job No.: LS21111230

District 1 1625 N. French Dr., Hobbs, NM 88240 Phone: (575) 393-6161 Fax: (575) 393-0720 District 11 811 S., First St., Artesia, NM 88210 Phone: (575) 748-1283 Fax: (575) 748-9720 District III 1000 Rio Brazos Road, Aztec, NM 87410 Phone: (505) 334-6178 Fax: (505) 334-6170 District IV 1220 S. St., Francis Dr., Santa Fe, NM 87505 Phone: (505) 476-3460 Fax: (505) 476-3462 State of New Mexico Energy, Minerals & Natural Resources Department OIL CONSERVATION DIVISION 1220 South St. Francis Dr. Santa Fe, NM 87505 Form C-102 Revised August 1, 2011 Submit one copy to appropriate District Office

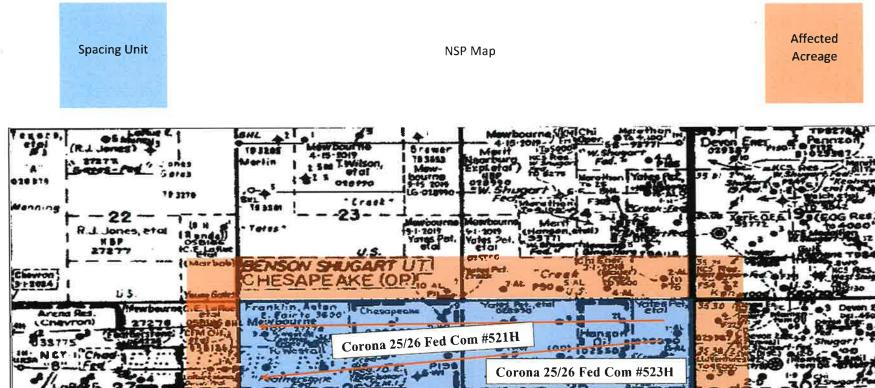
AMENDED REPORT

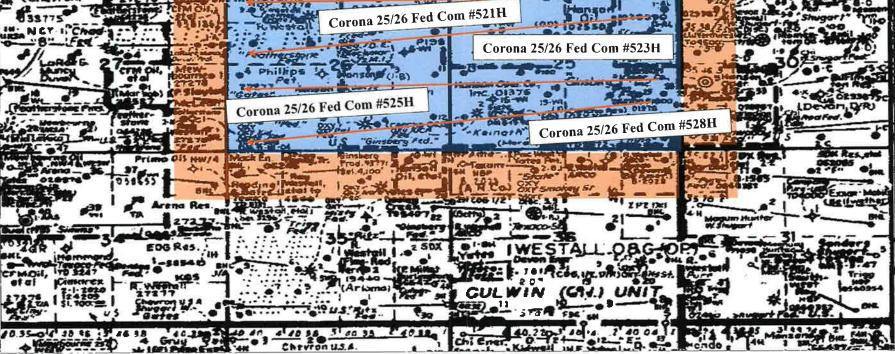
		V	VELL L	OCATIO	N AND ACH	REAGE DEDIC	CATION PLA	Т	
30-01	API Number	3693	4	<sup>2</sup> Pool Code 5460	-	Santo N:1	3 Pool Na		
<sup>4</sup> Property Coc 3339				CORON	<sup>5 Property N</sup> A 25/26 FI	ainc	6 Well Number 528H		
70GRID M	<sup>10.</sup> 4	<sup>8</sup> Operator Name 9Elevation MEWBOURNE OIL COMPANY 3565'							
					<sup>10</sup> Surface	Location			
UL or lot no.	Section	Township	Range	Lot Idn	Feet from the	North/South line	Feet From the	East/West	line County
Ι	25	18S	30E		1950	SOUTH	275	EAST	EDDY
			"]	Bottom H	lole Location	If Different Fr	om Surface		
UL or lot no.	Section	Township	Range	Lot Idn	Feet from the	North/South line	Feet from the	East/West	line County
M	26	18S	30E		580	SOUTH	100	WEST	Г EDDY
12 Dedicated Acres	13 Joint	or Infill 14	Consolidation	Code 15 C	Order No.				
1280									
						111 - 1			

No allowable will be assigned to this completion until all interest have been consolidated or a non-standard unit has been approved by the division.



Job No.: LS21111231





## List of Affected Entities:

#### **Operators:**

Section 36-18S-30E: Unit B Colgate Operating, LLC 300 N. Marienfeld St., Suite 1000 Midland, Texas 79701

Section 35-18S-30E: Unit A Colgate Operating, LLC 300 N. Marienfeld St., Suite 1000 Midland, Texas 79701

Section 30-18S-31E: Unit L COG Operating LLC 600 W. Illinois Avenue Midland, Texas 79701 Attn: Outside Operated Properties

Section 30-18S-31E: Unit D Colgate Operating, LLC 300 N. Marienfeld St., Suite 1000 Midland, Texas 79701

Section 31-18S-31E: Unit D Cimarex Energy Co. of Colorado 6001 Deauville Blvd., Suite 300N Midland, Texas 79706

None: Section 27-18S-30E Section 23-18S-30E Section 24-18S-30E Section 22-18S-30E Section 34-18S-30E Section 19-18S-31E

#### **Working Interest Owners:**

Permian Resources Chevron U.S.A. Inc. COG Operating LLC EOG Resources, Inc. Sharbro Energy, LLC Magnum Hunter Resources, Inc. MRC Delaware Resources, LLC Vladin, LLC Alpha Energy Partners, LLC Northern Oil and Gas, Inc. Santo Legado, LLC Cannon Exploration Company Concho Oil & Gas LLC Jalapeno Corp. Rose Resources, LLC Hollyhock Corporation, G.P. KLM Petroleum Corporation DRM Properties, Inc. Jim Woodard

.

Released to Imaging: 12/21/2023 10:18:29 AM

.

OWNER NAME	ADDRESS LINE 1	ADDRESS LINE 2	CITY	STATE	ZIP	CERTIFIED NUMBER	DATE RECEIVED
COG Operating LLC	600 W. Illinois Avenue		Midland	Texas	79701	9414 8361 0544 0490 3657 07	10/16/2023
Concho Oil & Gas LLC	600 W. Illinois Avenue		Midland	Texas	79701	9414 8361 0544 0490 3727 67	10/16/2023
BEXP II Alpha, LLC	5314 W. Courtyard Dr.	Suite 200	Austin	Texas	78730	9414 8361 0544 0490 3816 84	10/16/2023
BEXP II Omega, LLC	5314 W. Courtyard Dr.	Suite 200	Austin	Texas	78730	9414 8361 0544 0490 3924 75	10/18/2023
Chevron U.S.A. Inc.	6301 Deauville Blvd		Midland	Texas	79706	9414 8361 0544 0490 4002 62	10/13/2023
EOG Resources, Inc. Midland Division - Land Dept,	P.O. Box 2267		Midland	Texas	79702	9414 8361 0544 0490 4078 34	10/17/2023
Cannon Exploration Company	3608 SCR 1184		Midland	Texas	79706	9414 8361 0544 0490 4162 49	10/13/2023
Sharbro Energy, LLC	P.O. Box 840		Artesia	New Mexico	88210	9414 8361 0544 0490 4235 44	10/17/2023
/ladin, LLC	P.O. Box 100		Artesia	New Mexico	88211	9414 8361 0544 0490 4320 10	10/16/2023
Santo Legado, LLC	P.O. Box 1020		Artesia	New Mexico	88211	9414 8361 0544 0490 4396 13	10/16/2023
Jalapeno Corp.	P.O. Box 1608		Albuquerque	New Mexico	87103	9414 8361 0544 0490 4472 36	10/16/2023
Hollyhock Corporation, G.P.	3313 Ebbets		Midland	Texas	79707	9414 8361 0544 0490 4542 96	10/13/2023
KLM Petroleum Corporation	1305 Terra Court		Midland	Texas	79705	9414 8361 0544 0490 4610 72	10/13/2023
DRM Properties, Inc.	7131 Sleepy Hollow		Odessa	Texas	79762	9414 8361 0544 0490 4787 59	10/13/2023
Jim Woodard	127 Foxwood Trail		Marble Falls	Texas	78654	9414 8361 0544 0490 4870 41	10/12/2023
Rose Resources, LLC	6207 Lavendale Ave.		Dallas	Texas	75230	9414 8361 0544 0490 4936 08	10/12/2023
Alpha Energy Partners, LLC	P.O. Box 10701		Midland	Texas	79702	9414 8361 0544 0490 5039 49	10/18/2023
Northern Oil and Gas, Inc.	4350 Baker Rd.	Suite 400	Minnetonka	Minnesota	55343	9414 8361 0544 0490 5138 25	10/24/2023
MRC Delaware Resources, LLC	One Lincoln Centre, 5400 LBJ Freeway	Suite 1500	Dallas	Texas	75240	9414 8361 0544 0490 5208 16	10/16/2023
Permian Resources	300 N. Marienfeld St.	Suite 1000	Midland	Texas	79701	9414 8361 0544 0490 5346 77	10/13/2023
Coterra Energy, Inc.	6001 Deauville Blvd	Suite 300N	Midland	Texas	79706	9414 8361 0544 0490 5438 08	10/13/2023



From: Sent: To: Subject: webmaster@simplecertifiedmail.com Monday, October 16, 2023 8:13 PM Josh Anderson [EXT] Document Delivered



# **Document Delivered**

A document with a tracking code of 9414836105440490447236 and reference number of Santo Nino was successfully delivered to Jalapeno Corp.

This is an "Advisory Notice" from information provided by the United State Postal Service, and may not accurately reflect the delivery status of the item. Please check the Delivery Information Report in SimpleCertifiedMail.com to ensure the item was "Delivered" and not "Returned"

If you have questions or concerns, please let us know.

Regards,

The Client Services Group-Assistance

SimpleCelt hebblic can C E Collippid (edit) Collett Scene th Colory Art (2051) 1919

888-462-1750 ext. 2 assistance@simplecertifiedmail.com

ANTERN SHELLER HIT IN DUE AN MET FRAMEN



From:
Sent:
To:
Subject:

webmaster@simplecertifiedmail.com Monday, October 16, 2023 8:13 PM Josh Anderson [EXT] Document Delivered



## **Document Delivered**

A document with a tracking code of 9414836105440490439613 and reference number of Santo Nino was successfully delivered to Santo Legado LLC

This is an "Advisory Notice" from information provided by the United State Postal Service, and may not accurately reflect the delivery status of the item. Please check the Delivery Information Report in SimpleCertifiedMail.com to ensure the item was "Delivered" and not "Returned"

If you have questions or concerns, please let us know.

Regards,

The Client Services Group-Assistance

Supercontential for (1) Constrained Const State (1) Carry NC 27511 (2017

888-462-1750 ext. 2 assistance@simplecertifiedmail.com

2010 SimpleCentiedMan con source) presissed



From:
Sent:
To:
Subject:

webmaster@simplecertifiedmail.com Monday, October 16, 2023 8:13 PM Josh Anderson [EXT] Document Delivered



# **Document Delivered**

A document with a tracking code of 9414836105440490520816 and reference number of Santo Nino was successfully delivered to MRC Delaware Resources LLC

This is an "Advisory Notice" from information provided by the United State Postal Service, and may not accurately reflect the delivery status of the item. Please check the Delivery Information Report in SimpleCertifiedMail.com to ensure the item was "Delivered" and not "Returned"

If you have questions or concerns, please let us know.

Regards,

The Client Services Group-Assistance

SimpleCert LeoMni com 114 Communication Court, Sure 401 Carl, 160, 27514-4447

888-462-1750 ext. 2 assistance@simplecertifiedmail.com



From:
Sent:
То:
Subject:

webmaster@simplecertifiedmail.com Friday, October 13, 2023 2:11 PM Josh Anderson [EXT] Document Delivered



## **Document Delivered**

A document with a tracking code of 9414836105440490478759 and reference number of Santo Nino was successfully delivered to DRM Properties

This is an "Advisory Notice" from information provided by the United State Postal Service, and may not accurately reflect the delivery status of the item. Please check the Delivery Information Report in SimpleCertifiedMail.com to ensure the item was "Delivered" and not "Returned"

If you have questions or concerns, please let us know.

Regards,

The Client Services Group-Assistance

SecoloGar Lad. Ibi zoni 11 Constant Sola Sola Si Cong 1662 2763 54637

888-462-1750 ext. 2 assistance@simplecertifiedmail.com

2013 S. DeCentre/Mix com All ripes ceaved



From:
Sent:
To:
Subject:

webmaster@simplecertifiedmail.com Friday, October 13, 2023 2:11 PM Josh Anderson [EXT] Document Delivered



## **Document Delivered**

A document with a tracking code of 9414836105440490534677 and reference number of Santo Nino was successfully delivered to Permian Resources

This is an "Advisory Notice" from information provided by the United State Postal Service, and may not accurately reflect the delivery status of the item. Please check the Delivery Information Report in SimpleCertifiedMail.com to ensure the item was "Delivered" and not "Returned"

If you have questions or concerns, please let us know.

Regards,

The Client Services Group-Assistance

Sil pleCentredMatilabi) 111/Col rozansebili Court Soite 101 Cary NC 21511 1437

888-462-1750 ext. 2 assistance@simplecertifiedmail.com

putti Smolečieno estilu i zom Ali righe reserund.



From:
Sent:
To:
Subject:

webmaster@simplecertifiedmail.com Friday, October 13, 2023 2:11 PM Josh Anderson [EXT] Document Delivered



## **Document Delivered**

A document with a tracking code of 9414836105440490543808 and reference number of Santo Nino was successfully delivered to Coterra Energy INc.

This is an "Advisory Notice" from information provided by the United State Postal Service, and may not accurately reflect the delivery status of the item. Please check the Delivery Information Report in SimpleCertifiedMail.com to ensure the item was "Delivered" and not "Returned"

If you have questions or concerns, please let us know.

Regards,

The Client Services Group-Assistance

SmalleCentralitZational 111 Commonweat: Envir Soler CD Care NC 27511-817

888-462-1750 ext. 2 assistance@simplecertifiedmail.com

2019 SimpleCestiledMultimeter Among Densameter



From:
Sent:
To:
Subject:

webmaster@simplecertifiedmail.com Friday, October 13, 2023 8:13 PM Josh Anderson [EXT] Document Delivered



# **Document Delivered**

A document with a tracking code of 9414836105440490461072 and reference number of Santo Nino was successfully delivered to KLM Petroleum Corp.

This is an "Advisory Notice" from information provided by the United State Postal Service, and may not accurately reflect the delivery status of the item. Please check the Delivery Information Report in SimpleCertifiedMail.com to ensure the item was "Delivered" and not "Returned"

If you have questions or concerns, please let us know.

Regards,

The Client Services Group-Assistance

S- pieCetHeckbal point 111 Currines, 48# "Duat" Serie 453 Carg 14022511 4447

888-462-1750 ext. 2 assistance@simplecertifiedmail.com

2019 Suppetantian for own 86 op te raserven



From:
Sent:
To:
Subject:

webmaster@simplecertifiedmail.com Monday, October 16, 2023 8:14 AM Josh Anderson [EXT] Document Delivered



# **Document Delivered**

A document with a tracking code of 9414836105440490365707 and reference number of Santo Nino was successfully delivered to COG Operating LLC

This is an "Advisory Notice" from information provided by the United State Postal Service, and may not accurately reflect the delivery status of the item. Please check the Delivery Information Report in SimpleCertifiedMail.com to ensure the item was "Delivered" and not "Returned"

If you have questions or concerns, please let us know.

Regards,

The Client Services Group-Assistance

S nateGarL'ettitur ann 111 Comhoncreann Chuir Sate 153 Carg No527511 4447

888-462-1750 ext. 2 assistance@simplecertifiedmail.com

2039, Sympled ended Medinan III og i bruur sen



# Proof of Acceptance (Electronic)

Date: 10/30/2023

Client Name:

Certified with RR(E) item number 9414836105440490487041, addressed to Jim Woodard

Accepted at USPS Origin Facility-October 12, 2023, 8:11 pm, MIDLAND, TX 79701

The item number, time, date, city, state, and zip code is a true extract of information provided by the United States Postal Service to SimpleCertifiedMail.com.

Jim Woodard 127 Foxwood Trail Marble Falls, TX 78654 Reference #: Santo Nino Group Name: MIDLAND OFFICE

The above information is for the sole use of SimpleCertifiedMail.com clients and represents information provided by the United States Postal Service.



From:
Sent:
To:
Subject:

webmaster@simplecertifiedmail.com Monday, October 16, 2023 8:14 AM Josh Anderson [EXT] Document Delivered



## **Document Delivered**

A document with a tracking code of 9414836105440490372767 and reference number of Santo Nino was successfully delivered to Concho Oil & Gas LLC

This is an "Advisory Notice" from information provided by the United State Postal Service, and may not accurately reflect the delivery status of the item. Please check the Delivery Information Report in SimpleCertifiedMail.com to ensure the item was "Delivered" and not "Returned"

If you have questions or concerns, please let us know.

Regards,

The Client Services Group-Assistance

E IntelCrit Ferd Dir Sch Thi Commission/edite Diroct Scherk (17 Dary 2012) 275 (14) 147

888-462-1750 ext. 2 assistance@simplecertifiedmail.com

2011) Sergas Can Bad Musicon Alfrequite association



From:
Sent:
To:
Subject:

webmaster@simplecertifiedmail.com Monday, October 16, 2023 8:12 PM Josh Anderson [EXT] Document Delivered



# **Document Delivered**

A document with a tracking code of 9414836105440490381684 and reference number of Santo Nino was successfully delivered to BEXP II Alpha LLC

This is an "Advisory Notice" from information provided by the United State Postal Service, and may not accurately reflect the delivery status of the item. Please check the Delivery Information Report in SimpleCertifiedMail.com to ensure the item was "Delivered" and not "Returned"

If you have questions or concerns, please let us know.

Regards,

The Client Services Group-Assistance

Sel pleCart edition pool 111 Sonaron estili Soon Sore 101 Cary MU-259-1143

888-462-1750 ext. 2 assistance@simplecertifiedmail.com

2017 Su de Carried fai an Altan Breakvel



From:
Sent:
To:
Subject:

webmaster@simplecertifiedmail.com Monday, October 16, 2023 8:13 PM Josh Anderson [EXT] Document Delivered



# **Document Delivered**

A document with a tracking code of 9414836105440490432010 and reference number of Santo Nino was successfully delivered to Vladin LLC

This is an "Advisory Notice" from information provided by the United State Postal Service, and may not accurately reflect the delivery status of the item. Please check the Delivery Information Report in SimpleCertifiedMail.com to ensure the item was "Delivered" and not "Returned"

If you have questions or concerns, please let us know.

Regards,

The Client Services Group-Assistance

ShijileCert lecitor com 111 C. comort start Sure 19 Carj. NO 37511 (447

888-462-1750 ext. 2 assistance@simplecertifiedmail.com

213 a Employ entried from the All papers reserved



From:
Sent:
To:
Subject:

webmaster@simplecertifiedmail.com Friday, October 13, 2023 2:11 PM Josh Anderson [EXT] Document Delivered



# **Document Delivered**

A document with a tracking code of 9414836105440490400262 and reference number of Santo Nino was successfully delivered to Chevron USA Inc.

This is an "Advisory Notice" from information provided by the United State Postal Service, and may not accurately reflect the delivery status of the item. Please check the Delivery Information Report in SimpleCertifiedMail.com to ensure the item was "Delivered" and not "Returned"

If you have questions or concerns, please let us know.

Regards,

The Client Services Group-Assistance

Simple/Certified Juli dem 111 Commonwealth Court, Sinte 193 Ency, NC 21611, 507

888-462-1750 ext. 2 assistance@simplecertifiedmail.com

-2019 StrapleCarth Schlad 20 - All 95, 1977, specied

1



From:
Sent:
To:
Subject:

webmaster@simplecertifiedmail.com Friday, October 13, 2023 2:11 PM Josh Anderson [EXT] Document Delivered



## **Document Delivered**

A document with a tracking code of 9414836105440490416249 and reference number of Santo Nino was successfully delivered to Cannon Exploration Co.

This is an "Advisory Notice" from information provided by the United State Postal Service, and may not accurately reflect the delivery status of the item. Please check the Delivery Information Report in SimpleCertifiedMail.com to ensure the item was "Delivered" and not "Returned"

If you have questions or concerns, please let us know.

Regards,

The Client Services Group-Assistance

Sanolafiverified (for 50m 11) Common, ently Court, Suite 15, Cary, NC 27711-1442

888-462-1750 ext. 2 assistance@simplecertifiedmail.com

2017 School Service and All optics resources



From:
Sent:
To:
Subject:

webmaster@simplecertifiedmail.com Friday, October 13, 2023 2:11 PM Josh Anderson [EXT] Document Delivered



# **Document Delivered**

A document with a tracking code of 9414836105440490454296 and reference number of Santo Nino was successfully delivered to Hollyhock Corp. G.P.

This is an "Advisory Notice" from information provided by the United State Postal Service, and may not accurately reflect the delivery status of the item. Please check the Delivery Information Report in SimpleCertifiedMail.com to ensure the item was "Delivered" and not "Returned"

If you have questions or concerns, please let us know.

Regards,

The Client Services Group-Assistance

Sincela Could cont 31 I Commonwealth Court State 153 Cary INC 27511-3342

888-462-1750 ext. 2 assistance@simplecertifiedmail.com

2019 SampleGentfordMarkton, All ny 12 revenued



From:
Sent:
To:
Subject:

webmaster@simplecertifiedmail.com Tuesday, October 24, 2023 2:15 PM Josh Anderson [EXT] Document Delivered



## **Document Delivered**

A document with a tracking code of 9414836105440490513825 and reference number of Santo Nino was successfully delivered to Northern OII & Gas Inc.

This is an "Advisory Notice" from information provided by the United State Postal Service, and may not accurately reflect the delivery status of the item. Please check the Delivery Information Report in SimpleCertifiedMail.com to ensure the item was "Delivered" and not "Returned"

If you have questions or concerns, please let us know.

Regards,

The Client Services Group-Assistance

Service Service Statistics Service Court Service Court March 1971

888-462-1750 ext. 2 assistance@simplecertifiedmail.com

2019 Seriele Serie Infinite in Advin familier Revert



From:
Sent:
To:
Subject:

webmaster@simplecertifiedmail.com Tuesday, October 17, 2023 2:11 PM Josh Anderson [EXT] Document Delivered



# **Document Delivered**

A document with a tracking code of 9414836105440490407834 and reference number of Santo Nino was successfully delivered to Midland division land dept at EOG Resources Inc.

This is an "Advisory Notice" from information provided by the United State Postal Service, and may not accurately reflect the delivery status of the item. Please check the Delivery Information Report in SimpleCertifiedMail.com to ensure the item was "Delivered" and not "Returned"

If you have questions or concerns, please let us know.

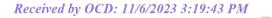
Regards,

The Client Services Group-Assistance

SingleCentradMid two Xr+Centarycoleans Down Sche 103 Critik MS, 27515-1447

888-462-1750 ext. 2 assistance@simplecertifiedmail.com

Stand entry production of a many st



From:
Sent:
To:
Subject:

webmaster@simplecertifiedmail.com Tuesday, October 17, 2023 2:11 PM Josh Anderson [EXT] Document Delivered



## **Document Delivered**

A document with a tracking code of 9414836105440490423544 and reference number of Santo Nino was successfully delivered to Sharbro Energy LLC

This is an "Advisory Notice" from information provided by the United State Postal Service, and may not accurately reflect the delivery status of the item. Please check the Delivery Information Report in SimpleCertifiedMail.com to ensure the item was "Delivered" and not "Returned"

If you have questions or concerns, please let us know,

Regards,

The Client Services Group-Assistance

SimpleCarified fair core 2.11 Common and Coast State II: 3 Day NC (7511-144

888-462-1750 ext. 2 assistance@simplecertifiedmail.com

1119.15cm34cf-4530.831本单次2011年1月17日1日18月1日日18月1日日



# Proof of Acceptance (Electronic)

Date: 10/30/2023

**Client Name:** 

Certified with RR(E) item number 9414836105440490493608, addressed to Rose Resources LLC

Accepted at USPS Origin Facility-October 12, 2023, 8:12 pm, MIDLAND, TX 79701

The item number, time, date, city, state, and zip code is a true extract of information provided by the United States Postal Service to SimpleCertifiedMail.com.

Rose Resources LLC 6207 Lavendale Ave. Dallas, TX 75230 Reference #: Santo Nino Group Name: MIDLAND OFFICE

The above information is for the sole use of SimpleCertifiedMail.com clients and represents information provided by the United States Postal Service.



From: Sent: To: Subject: webmaster@simplecertifiedmail.com Wednesday, October 18, 2023 2:12 PM Josh Anderson [EXT] Document Delivered



# **Document Delivered**

A document with a tracking code of 9414836105440490392475 and reference number of Santo Nino was successfully delivered to BEXP II Omega LLC

This is an "Advisory Notice" from information provided by the United State Postal Service, and may not accurately reflect the delivery status of the item. Please check the Delivery Information Report in SimpleCertifiedMail.com to ensure the item was "Delivered" and not "Returned"

If you have questions or concerns, please let us know.

Regards,

The Client Services Group-Assistance

Smithed Microsoft Sure 191 Smitheon Sure 191 Smitheon Wald Part and 2

888-462-1750 ext. 2 assistance@simplecertifiedmail.com

2040 S. meller will be via Salar - Jeanner



From:
Sent:
To:
Subject:

webmaster@simplecertifiedmail.com Wednesday, October 18, 2023 8:14 PM Josh Anderson [EXT] Document Delivered



## **Document Delivered**

A document with a tracking code of 9414836105440490503949 and reference number of Santo Nino was successfully delivered to Alpha Energy Partners LLC

This is an "Advisory Notice" from information provided by the United State Postal Service, and may not accurately reflect the delivery status of the item. Please check the Delivery Information Report in SimpleCertifiedMail.com to ensure the item was "Delivered" and not "Returned"

If you have questions or concerns, please let us know.

Regards,

The Client Services Group-Assistance

SimpleSettfrexUs with 111 Communication David Setter 107 Carry NC 27511-4447

888-462-1750 ext. 2 essistance@simplecertifiedmail.com

girth & platters and haven being a party as

District I 1625 N. French Dr., Hobbs, NM 88240 Phone:(575) 393-6161 Fax:(575) 393-0720 District II

811 S. First St., Artesia, NM 88210 Phone:(575) 748-1283 Fax:(575) 748-9720

District III

1000 Rio Brazos Rd., Aztec, NM 87410 Phone:(505) 334-6178 Fax:(505) 334-6170

District IV 1220 S. St Francis Dr., Santa Fe, NM 87505 Phone: (505) 476-3470 Fax: (505) 476-3462

**State of New Mexico Energy, Minerals and Natural Resources Oil Conservation Division** 1220 S. St Francis Dr. Santa Fe, NM 87505

CONDITIONS

Operator:	OGRID:
MEWBOURNE OIL CO	14744
P.O. Box 5270	Action Number:
Hobbs, NM 88241	283184
	Action Type:
	[UF-NSP] Non-Standard Proration (NSP)
	·

#### CONDITIONS

Created By		Condition Date
llowe	None	11/6/2023

Action 283184