11/21/23	REVIEWER:	TYPE:	pLEL2335241452
	ABOVE	THIS TABLE FOR OCD DIVISION USE ONLY	

NEW MEXICO OIL CONSERVATION DIVISION



	MEW MEXICO	DIE CONSERVANON DIVIS	10 N
	•	& Engineering Bureau –	•
	1220 South St. Franc	is Drive, Santa Fe, NM 87	505
	ADMINISTRATIV	/E APPLICATION CHECKLI	ST
TH	IS CHECKLIST IS MANDATORY FOR ALL ADMINISTR REGULATIONS WHICH REQUIRE PROC	ATIVE APPLICATIONS FOR EXCEPTIONS TO ESSING AT THE DIVISION LEVEL IN SANTA FE	
Applicant:	Tap Rock Operating, LLC	OGRID Number:	372043
Vell Name(s):	WTG Fed Com #241H	API:	30-015-48190
Pool(s):	Purple Sage; Wolfcamp (Gas)	Pool Code:	98220
1) TYPE OF APPI	CCURATE AND COMPLETE INFOR II ICATION: Check those which a n – Spacing Unit – Simultaneous	NDICATED BELOW pply for [A]	CESS THE TYPE OF APPLICATION
	NSL NSP (PROJECT AR		□SD
[] Inject 2) NOTIFICATIO A. Offset B. Roye C. App D. Noti E. Noti F. Surfe G. Fore H. No r	mmingling – Storage – Measurer DHC CTB PLC ection – Disposal – Pressure Incre WFX SWD N REQUIRED TO: Check those whet operators or lease holders alty, overriding royalty owners, redication requires published notic fication and/or concurrent application and/or concurrent application and/or concurrent application and/or proof of notification of the above, proof of notification required	PC OLS OLS case – Enhanced Oil Recove IPI EOR PF chich apply. evenue owners ce croval by SLO croval by BLM ation or publication is attack mation submitted with this company.	FOR OCD ONLY Notice Complete Application Content Complete Ched, and/or, application for administrative
• •	ccurate and complete to the b application until the required in	,	understand that no action will be sare submitted to the Division.
	Note: Statement must be completed	by an individual with managerial and/	or supervisory capacity.
Michael Rodrigue	ez	11/15/2023	
Print or Type Nam	ne	Date	
MM	TR .	720-772-5092	
Signature		Phone Number	
		mdrodriguez@tap Email Address	ork.com

TAP ROCK OPERATING, LLC

MICHAEL RODRIGUEZ - ATTORNEY MDRODRIGUEZ@TAPRK.COM



November 15, 2023

Engineering Bureau
Oil Conservation Division
New Mexico Department of Energy,
Minerals and Natural Resources
1220 South Saint Francis Drive
Santa Fe, New Mexico 87505

Re: Application of Tap Rock Operating, LLC's for Administrative Approval of Unorthodox Well Location.

WTG Fed Com #241H

Tap Rock Operating, LLC ("Tap Rock") (OGRID No. 372043) seeks administrative approval of an unorthodox well location for its **WTG Fed Com #241H Well** (API No. 30-015-48190) to be completed within the Purple Sage; Wolfcamp Pool (98220) in a standard 457.78-acre, more or less, standard spacing unit underlying the W/2 of Section 27 and the NW/4 of irregular Section 34, Township 26 South, Range 29 East, N.M.P.M., Eddy County, New Mexico. The proposed surface and bottom hole locations and first and last take points are as follows:

- <u>Surface location</u>: 381 feet from the north line and 543 feet from the west line (Unit D) of Section 27;
- <u>Bottom hole location</u>: 30 feet from the south line and 331 feet from the west line (Lot 9) of Section 34;
- <u>First take point</u>: 330 feet from the north line and 331 feet from the west line (Unit D) of Section 27;
- <u>Last take point</u>: 100 feet from the south line and 331 feet from the west line (Lot 9) of Section 34.

Pursuant to Division Order R-14262, this acreage is governed by the Special Rules for the Purple Sage; Wolfcamp (Gas) Pool which provide for wells in the Wolfcamp formation in Eddy County to be located no closer than 330 feet to the outer boundary of the spacing unit. The completed interval for the **WTG Fed Com #241H well** will be unorthodox because it is closer than 330 feet to the southern boundary of the spacing unit, thereby encroaching on the N/2 N/2 Sections 4 and 5, Block 57, Township 1 North (Loving County, Texas). Approval of the unorthodox completed interval will allow Tap Rock to use its preferred well spacing plan for horizontal wells in this area and thereby prevent waste.

Exhibit A is a Well Location and Acreage Dedication Plat (Form C-102), which shows that the completed interval of the proposed **WTG Fed Com #241H well** encroaches on the spacing units to the south.

Exhibit B is a land plat for Sections 27 and 34 that shows the proposed WTG Fed Com

#241H well in relation to the adjoining spacing units to the south in the N/2 N/2 of Sections 4 and 5, Block 57, Township 1 North (Loving County, Texas).

Ownership is diverse between the subject spacing unit and the affected spacing unit to the south. **Exhibit C** includes the tracking information that reflects the "affected parties" were sent a copy of this application with all attachments by certified mail advising that any objections must be filed in writing with the Division within 20 days from the date the Division receives the application. The following are the affected parties:

Type	Affected Party	Location
Operator	Mewbourne Oil Company	N/2 N/2 Section 5, Block 57, Township 1 North (Loving County, Texas)
Operator	ConocoPhillips Company	N/2 N/2 Section 4, Block 57, Township 1 North (Loving County, Texas)

Your attention to this matter is appreciated.

/s/ Michael Rodriguez
Michael Rodriguez
ATTORNEY FOR
TAP ROCK OPERATING, LLC

Section Township

County

EXHIBIT A

Feet from the

East/West line

1625 N. French Dr., Hobbs, NM 88240 Phone: (575) 393-6161 Fax: (575) 393-0720 District II 811 S. First St., Artesia, NM 88210 Phone: (575) 748-1283 Fax: (575) 748-9720 1000 Rio Brazos Road, Aztec, NM 87410 Phone: (505) 334-6178 Fax: (505) 334-6170 1220 S. St. Francis Dr., Santa Fe, NM 87505

Phone: (505) 476-3460 Fax: (505) 476-3462

UL or lot no.

State of New Mexico Energy, Minerals & Natural Resources Department OIL CONSERVATION DIVISION 1220 South St. Francis Dr. Santa Fe, NM 87505

FORM C-102 Revised August 1, 2011 Submit one copy to appropriate **District Office**

AMENDED REPORT

WELL LOCATION AND ACREAGE DEDICATION PLAT

API Number	² Pool Code	² Pool Code ³ Pool Name					
30-015	30-015 98220 PURPLE SAGE; WOLFCAMP		FCAMP				
⁴ Property Code	⁵ Pr	⁵ Property Name					
	WTG	241H					
⁷ OGRID N₀.	⁸ Op	⁹ Elevation					
#372043	TAP ROCK (2883'					
¹⁰ Surface Location							

North/South line

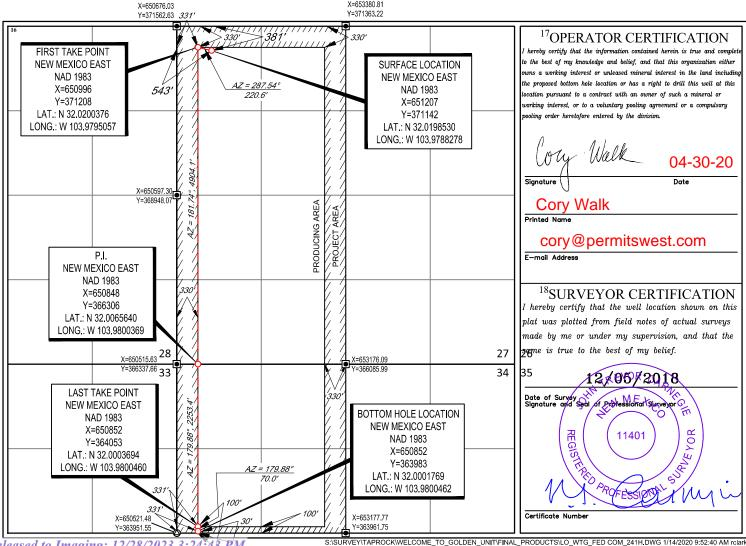
Feet from the

Lot Idn

Range

D	27	26-S	29-E	-	381'	NORTH	543'	WEST	EDDY
¹¹ Bottom Hole Location If Different From Surface									
UL or lot no.	Section	Township	Range	Lot Idn	Feet from the	North/South line	Feet from the	East/West line	County
9	34	26-S	29-E	_	30'	SOUTH	331'	WEST	EDDY
¹² Dedicated Acres	¹³ Joint or 1	Infill 14Co	nsolidation Co	de ¹⁵ Ord	er No.	•	•		
457.78									

No allowable will be assigned to this completion until all interests have been consolidated or a non-standard unit has been approved by the division.




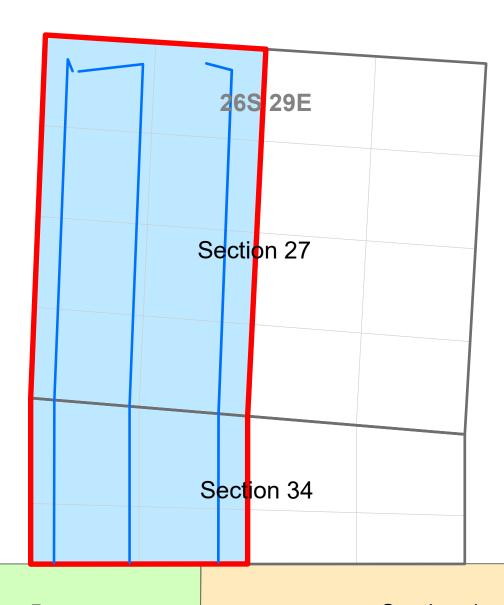


EXHIBIT B



Section 5 Blk. 57 T1N (Loving County, TX) Section 4
Blk. 57
T1N
(Loving County, TX)

523 PARK POINT DRIVE, SUITE 200 - GOLDEN, COLORADO 80401

TAP ROCK OPERATING, LLC

MICHAEL RODRIGUEZ - ATTORNEY MDRODRIGUEZ@TAPRK.COM



November 15, 2023

VIA CERTIFIED MAIL RETURN RECEIPT REQUESTED

TO AFFECTED PARTIES:

Re: Application of Tap Rock Operating, LLC, for administrative approval of an unorthodox well location for its WTG Fed Com #241H well in the W/2 of Section 27 and the NW/4 of irregular Section 34, Township 26 South, Range 29 East, N.M.P.M., Eddy County, New Mexico.

Enclosed is a copy of the above-referenced applications which were filed with the New Mexico Oil Conservation Division on this date. Any objection to any of these applications must be filed in writing within twenty days from this date with the applicant and the New Mexico Oil Conservation Division, 1220 South St. Francis Drive, Santa Fe, New Mexico, 87505. If no objection is received within this twenty-day period, these applications may be approved administratively by the Division.

If you have any questions about these applications, please contact the following:

Matt Phillips Tap Rock Operating, LLC (720) 459-3724 mphillips@taprk.com

Thank you,

/s/ Michael Rodriguez
Michael Rodriguez
ATTORNEY FOR
TAP ROCK OPERATING, LLC

Received by OCD: 11/21/2023 4:43:40 PM

	TrackingN	Transacti						transactio
MailClass	o Well	onDate Comp	any Name	Address_1 City	ST	Zip	ParentID MailDate	e nid USPS_Status
			Bureau of					
	94148118	11/20/20	Land					A shipping label has been prepared for your item. A delivery
Certified with Return	98765498	23	Managem (620 E		88220-	11/21/2	date will be provided when USPS receives the package;
Receipt (Signature)	580601 78292 - WTG 2	11 - 1 19:42:53	ent	Greene St Carlsbad	NM	6292	31309 23	21448106 contact the shipper or shipping partner with any inquiries.
	94148118	11/20/20	ConocoPh	600 W				A shipping label has been prepared for your item. A delivery
Certified with Return	98765498	23	illips I	Illinois		79701-	11/21/2	date will be provided when USPS receives the package;
Receipt (Signature)	580694 78292 - WTG 2	11 - 2 19:42:54	Company	Ave Midland	TX	4882	31309 23	21448107 contact the shipper or shipping partner with any inquiries.
	94148118	11/20/20	Mewbour !	500 W				A shipping label has been prepared for your item. A delivery
Certified with Return	98765498	23	ne Oil	Texas Ave		79701-	11/21/2	date will be provided when USPS receives the package;
Receipt (Signature)	580649 78292 - WTG 2	11 - 3 19:42:56	Company 5	Ste 1020 Midland	TX	4279	31309 23	21448108 contact the shipper or shipping partner with any inquiries.

District I
1625 N. French Dr., Hobbs, NM 88240
Phone: (575) 393-6161 Fax: (575) 393-0720 District II

811 S. First St., Artesia, NM 88210 Phone:(575) 748-1283 Fax:(575) 748-9720 District III

1000 Rio Brazos Rd., Aztec, NM 87410 Phone:(505) 334-6178 Fax:(505) 334-6170

1220 S. St Francis Dr., Santa Fe, NM 87505 Phone:(505) 476-3470 Fax:(505) 476-3462

State of New Mexico Energy, Minerals and Natural Resources Oil Conservation Division 1220 S. St Francis Dr. **Santa Fe, NM 87505**

CONDITIONS

Action 287814

CONDITIONS

Operator:	OGRID:	
TAP ROCK OPERATING, LLC	372043	
523 Park Point Drive	Action Number:	
Golden, CO 80401	287814	
	Action Type:	
	[UF-NSL] Non-Standard Location (NSL)	

CONDITIONS

Created	Condition	Condition Date
Ву		
llowe	None	12/18/2023