RECEIVED:	REVIEWER:	TYPE:	APP NO:	
RECEIVED:	REVIEWER:	TYPE:	APP NO:	
	- Geologi	ABOVE THIS TABLE FOR OCC CO OIL CONSERV Cal & Engineerin Fancis Drive, San	/ATION DIVISION g Bureau –	OF NEW MARIO
		RATIVE APPLICAT		
		EQUIRE PROCESSING AT TH	E DIVISION LEVEL IN SANTA	
Applicant:			OGR	ID Number:
Nell Name:			API:_	0 - 1 -
Pool:			P00I	Code:
1) TYPE OF APPL	ATE AND COMPLETE IN ICATION: Check those I - Spacing Unit - Simul	INDICATED BEL which apply for [A	OW A]	THE TYPE OF APPLICATION
		roject area) \square \mathbb{N}		SD
[1] Com [II] Inject [II] Inject 2) NOTIFICATION A. Offset B. Royal C. Appli D. Notific E. Notific F. Surfact G. For all H. No not	ine only for [1] or [1]	LC PC Cure Increase - Enhand Increase - Enhand Increase - Enhand Increase - Enhand Increase where one of the Increase of the I	EOR PPR y. wners LO LM ublication is attac	FOR OCD ONLY Notice Complete Application Content Complete
administrative understand th	N: I hereby certify that e approval is accurate nat no action will be ta are submitted to the Div	and complete to ken on this applic	the best of my kn	owledge. I also
N	ote: Statement must be comple	eted by an individual wit	h managerial and/or su	pervisory capacity.
			 Date	
Drint on True of Norman			Date	
Print or Type Name				
Pakhi	h		Phone Number	
Signature			e-mail Address	



Paula M. Vance Associate Phone (505) 988-4421 Fax (505) 819-5579 pmvance@hollandhart.com

September 15, 2023

VIA ONLINE FILING

Dylan Fuge, Division Director Oil Conservation Division New Mexico Department of Energy, Minerals and Natural Resources 1220 South Saint Francis Drive Santa Fe, New Mexico 87505

Re: Application of V-F Petroleum Inc. for administrative approval to surface commingle (lease) oil and gas production from spacing units comprised of the S/2 of Section 29 and all of Section 32, Township 21 South, Range 35 East, NMPM, Lea County, New Mexico (the "Lands")

Dear Mr. Fuge:

V-F Petroleum Inc. (OGRID No. 24010), pursuant to 19.15.12.10 NMAC, seeks administrative approval to surface commingle (lease) diversely owned oil and gas production at the Cache River Tank Battery insofar as all existing and future infill wells drilled in the following spacing units:

- (a) The 240-acre spacing unit comprised of the W/2 SW/4 of Section 29 and the W/2 W/2 of Section 32, in the WC-025 G-07 S223505N; Bone Spring (98136) currently dedicated to the Cache River 29 32 State Com #201H (API. No. 30-025-51023) and Cache River 29 32 State Com #301H (API. No. 30-025-51025);
- (b) The 240-acre spacing unit comprised of the E/2 SW/4 of Section 29 and the E/2 W/2 of Section 32, in the WC-025 G-07 S223505N; Bone Spring (98136) currently dedicated to the Cache River 29 32 State Com #202H (API. No. 30-025-51024) and Cache River 29 32 State Com #302H (API. No. 30-025-51026);
- (c) The 240-acre spacing unit comprised of the W/2 SE/4 of Section 29 and the W/2 E/2 of Section 32, in the WC-025 G-07 S223505N; Bone Spring (98136) currently dedicated to the Cache River 29 32 State Com #203H (API. No. 30-025-51239) and Cache River 29 32 State Com #303H (API. No. 30-025-51250);
- (d) The 240-acre spacing unit comprised of the E/2 SE/4 of Section 29 and the E/2 E/2 of Section 32, in the WC-025 G-07 S223505N; Bone Spring (98136) currently dedicated to the Cache River 29 32 State Com #204H (API. No. 30-025-51249) and Cache River 29 32 State Com #304H (API. No. 30-025-51251); and



Paula M. Vance Associate Phone (505) 988-4421 Fax (505) 819-5579 pmvance@hollandhart.com

(e) Pursuant to 19.15.12.10.C(4)(g), from all future additions of pools, leases or leases and pools connected to the Cache River Tank Battery with notice provided only to the interest owners whose interest in the production is to be added.

Oil and gas production from these spacing units will be commingled and sold at the **Cache River Tank Battery** located in the NE/4 NE/4 (Unit A) of Section 32. Gas production from the separator will be individually metered with a calibrated orifice meter that is manufactured to AGA specifications. Oil production from the separator will be separately metered using Coriolis meters.

Exhibit 1 is a land plat showing V-F Petroleum's current development plan, flow lines, well pads, and central tank battery ("Facility Pad") in the subject area. The plat also identifies the wellbores (including surface/bottomhole locations) and lease/spacing unit boundaries.

Exhibit 2 is a completed Application for Surface Commingling (Diverse Ownership) Form C-107-B, that includes a statement from Fred Dixon, Engineer with V-F Petroleum, identifying the facilities and the measurement devices to be utilized, a detailed schematic of the surface facilities (Exhibit A to the statement) and an offset example gas analysis (Exhibit B to the statement).

Exhibit 3 is a C-102 for each of the wells currently permitted or drilled within the existing spacing units.

Exhibit 4 includes relevant communitization agreements.

Ownership is diverse between the above-described spacing units, each of which are either subject to a pooling agreement or a pooling order and are therefore considered "leases" as defined by 19.15.12.7(C) NMAC. **Exhibit 5** is a list of the interest owners (including any owners of royalty or overriding royalty interests) affected by this application, an example of the letters sent by certified mail advising the interest owners that any objections must be filed in writing with the Division within 20 days from the date the Division receives this application, and proof of mailing. A copy of this application has been provided to the New Mexico State Land Office since state lands are involved.

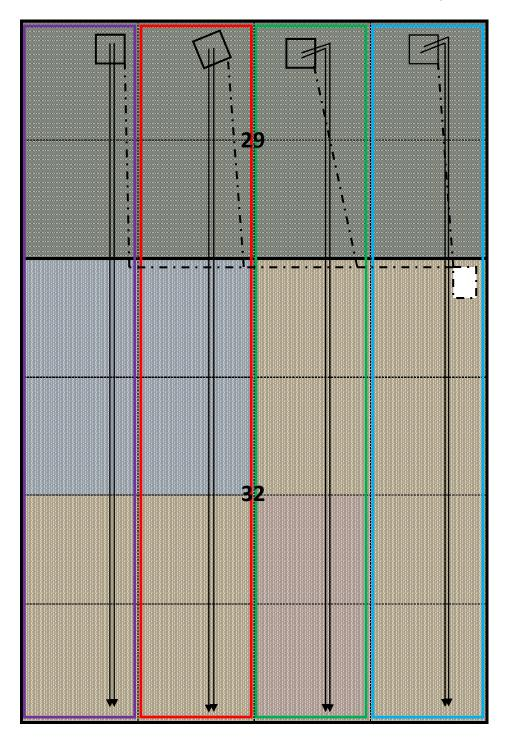
Thank you for your attention to this matter, and please feel free to call if you have any questions or require additional information.

Sincerely,

Paula M. Vance

ATTORNEY FOR V-F PETROLEUM INC.

V-F Petroleum Inc. Cache River 29 32 State Com Commingle Overview Map S/2 Section 29 & Section 32, T21S-R35E, Lea County, New Mexico



NMSLO Surface Fee Surface
E0-1921-1
B0-935-5
E0-1924-1
VC-600-1
W/2W/2 Comm
E/2W/2 Comm
W/2E/2 Comm
E/2E/2 Comm
Wellbore
Flowline - · - · - ·
СТВ Г .і
Well Pad

<u>District I</u> 1625 N. French Drive, Hobbs, NM 88240 District II 811 S. First St., Artesia, NM 88210

District III 1000 Rio Brazos Road, Aztec, NM 87410

District IV 1220 S. St Francis Dr, Santa Fe, NM 87505

State of New Mexico Energy, Minerals and Natural Resources Department

Form C-107-B Revised August 1, 2011

OIL CONSERVATION DIVISION

1220 S. St Francis Drive Santa Fe, New Mexico 87505

Submit the original application to the Santa Fe office with one copy to the appropriate District Office.

APPLICATION	FOR SURFACE	COMMINGLING	(DIVERSE	OWNERSHIP)	
OPERATOR NAME: V-F Petro	oleum Inc				
OPERATOR ADDRESS: P.O. Box	1889, Midland, Texas	s 79702			
APPLICATION TYPE:					
☐ Pool Commingling ☐ Lease Commingling	g ☐Pool and Lease Co	mmingling Off-Lease	Storage and Measur	rement (Only if not Surfac	e Commingled)
	State				
Is this an Amendment to existing Order					
Have the Bureau of Land Management ☐ Yes ☐ No	(BLM) and State Land	d office (SLO) been not	tified in writing of	of the proposed comm	ingling
<u> </u>		OL COMMINGLIN ts with the following in			
(1) Pool Names and Codes	Gravities / BTU of Non-Commingled Production	Calculated Gravities / BTU of Commingled Production		Calculated Value of Commingled Production	Volumes
(3) Has all interest owners been notified by Measurement type: Metering [(5) Will commingling decrease the value of the work o	Other (Specify) of production? Yes (B) LEA Please attach sheet	□No If "yes", descri	1G	ing should be approved	
(2) Is all production from same source of (3) Has all interest owners been notified by (4) Measurement type: Metering	supply? Yes N certified mail of the prop	lo	⊠Yes □N	io	
		LEASE COMMIN			
(I) Complete South and A. I.P.	Please attach sheet	ts with the following in	nformation		
(1) Complete Sections A and E.					
(I	,	ORAGE and MEA			
(1) 1-11-1-1-1-1-5		ets with the following	information		
(1) Is all production from same source of(2) Include proof of notice to all interest of		10			
(E) AI		PRMATION (for all ts with the following in		ypes)	
(1) A schematic diagram of facility, include	ling legal location.				
(2) A plat with lease boundaries showing(3) Lease Names, Lease and Well Number		ions. Include lease number	ers if Federal or St	ate lands are involved.	
I hereby certify that the information above is	true and complete to the	best of my knowledge an	nd belief.		
SIGNATURE: Pegan 23 Cleany	·	ITLE: Regulatory Super		DATE: 9/11/2023	
TYPE OR PRINT NAME: Ryan Curry	TELEPHON	E NO.: 432-683-3344			

V-F Petroleum Inc

Fasken Center 1: 500 W Texas Ave, Midland, TX 79701 Suite 350

Voice: (432) 683-3344 Fax: (432) 683-3352

Fred Dixon Engineer

September 6th, 2023

New Mexico Oil Conservation Division 1220 South St. Francis Drive Santa Fe, NM 87505

Application of V-F Petroleum Inc for administrative approval to surface commingle (lease) gas and oil production from the spacing units comprised of the S/2 of Section 29 and all of Section 32, Township 21 South, Range 35 East, NMPM, Lea County, New Mexico (the "Lands").

To Whom This May Concern,

V-F Petroleum Inc ("V-F"), OGRID: 24010, requests to commingle oil and gas production from eight (8) distinct wells located on the Lands and future production from the Lands as described herein. All wells will be metered separately through individual three phase test separators where oil will be measured with a Coriolis meter, and gas with an orifice meter. The gas commingling will occur after individual measurement at each well. Gas exiting each well test flows into one gathering line, as depicted in **Exhibit A**, to Targa. Each well on the Lands will have its own test separator with an orifice meter manufactured and assembled in accordance with American Gas Association (AGA) specifications. All primary and secondary Electronic Flow Measurement (EFM) equipment is tested and calibrated by a reputable third-party measurement company in accordance with industry specifications.

The orifice meter is the preferred measurement device utilize by midstream and E&P companies in natural gas measurement. Upon first production, gas samples are obtained at the time of the meter testing/calibration and the composition and heating value are determined by a laboratory in accordance with American Petroleum Institute (API) specifications to ensure accurate volume and Energy (MMBTU) determinations.

The flow stream from each wellhead is demonstrated in the Process Flow Diagram (PFD) attached as **Exhibit A**. This PFD shows that the oil, water, and gas exit the wellbore and flow into a dedicated three-phase separator which separates the oil, gas, and water. The oil is measured via Coriolis meter which is calibrated periodically in accordance with industry specifications by a third-party measurement company for accuracy. The gas is measured on a volume and MMBTU basis by an orifice meter and supporting EFM equipment in accordance with American Petroleum Institute (API) Chapter 21.1. Once the gas is separately metered for each well, it is commingled into one gathering line and is then metered by another orifice meter at the tank battery (prior to sales takeaway entry to Targa) to meter the total volume of gas leaving the facility. This meter is tested and calibrated in accordance with industry specifications and volume and energy are determined on an hourly, daily, and monthly basis. Once the gas exits the final tank battery sales check it travels directly into a third-party sales connect meter. Targa will have their own orifice meter that measures the gas for custody transfer purposes. These meters are also calibrated periodically for measurement accuracy.

To conclude, all of the oil and gas produced on the Lands is and will be metered at each wellhead and allocated correctly using the same measurement equipment as the pipeline sales measurement specifications accepted by API as industry standard.

Oil Metering and Allocation:

Oil volumes from each well producing to the battery will be determined by using an allocation "test" meter off each well's dedicated three phase separator. Downstream of each separator, oil will commingle after individual metering is captured and flow into a VRT, then into the oil tanks. Total allocated oil production volume is calculated by taking the difference in the beginning and ending tank gauged volumes, plus the total oil that was sold through the LACT. The percentage allocation of oil to each well is determined by dividing each oil meter volume by the sum of the oil meter volumes. That percentage is then applied to the total oil produced and thus results in a daily allocated oil volume on a per well basis.

Gas Metering and Allocation:

Gas volumes for each well producing to the battery will be determined by using an allocation "test" meter off each well's dedicated three phase separator. Downstream of each separator, gas will commingle and flow directly to the gas sales meter. Any gas breakout in the heater treaters will be recovered by way of VRU. Low pressure gas from the VRT's and tanks at the facility will be recouped by VRU and compressed and sent to the sales meter. The percentage allocation to each well will be determined by dividing each gas test/allocation meter off the three phase separators volume by the sum of said gas meter volumes. That percentage (by well) is then applied by multiplying to the total battery gas production and thus results in a daily allocated gas volume on a per well basis.

Water Metering and Allocation:

Water volumes for each well producing to the battery will be determined by using an allocation "test" meter off each well's dedicated three phase separator. Water will then commingle downstream of the test/metering point and flow to a gun barrel, and then to the water tanks. Allocated water production is calculated by taking the difference in the beginning and ending tank inventory, and then adding the water transferred volume for the day from off the transfer pump that sends water to the pipeline for disposal. The percentage allocation of water to each well is determined by dividing each water meter volume by the sum of the water meter volumes. That percentage is then applied to the total water produced and thus results in a daily allocated water volume on a per well basis.

Exhibit B is an offset gas analysis that was used as a reference to calculate the estimated production values listed in the table below (see next page):

Sincerely.

Fred Dixon
V-F Petroleum Inc.

Received by OCD: 9/18/2023 3:49:11 PM

Well Name	API	Status	Pool	BOPD Est.	Oil Gravity Est.	Value	/BBL Est.	MCFPD Est.	Dry BTU Est.	Value/MCF Est.
Cache River 29 32 State Com 201H	30-025-51023	Drilled	[98136] WC-025 G-07 S223505N; BONE SPRING	1200	43	\$	80.00	1350	~1200	\$2.25
Cache River 29 32 State Com 202H	30-025-51024	Drilled	[98136] WC-025 G-07 S223505N; BONE SPRING	1200	43	\$	80.00	1350	~1200	\$2.25
Cache River 29 32 State Com 203H	30-025-51239	Drilled	[98136] WC-025 G-07 S223505N; BONE SPRING	1200	43	\$	80.00	1350	~1200	\$2.25
Cache River 29 32 State Com 204H	30-025-51249	Drilling	[98136] WC-025 G-07 S223505N; BONE SPRING	1200	43	\$	80.00	1350	~1200	\$2.25
Cache River 29 32 State Com 301H	30-025-51025	Drilled	[98136] WC-025 G-07 S223505N; BONE SPRING	1200	43	\$	80.00	1350	~1200	\$2.25
Cache River 29 32 State Com 302H	30-025-51026	Drilled	[98136] WC-025 G-07 S223505N; BONE SPRING	1200	43	\$	80.00	1350	~1200	\$2.25
Cache River 29 32 State Com 303H	30-025-51250	Drilled	[98136] WC-025 G-07 S223505N; BONE SPRING	1200	43	\$	80.00	1350	~1200	\$2.25
Cache River 29 32 State Com 304H	30-025-51251	Drilled	[98136] WC-025 G-07 S223505N; BONE SPRING	1200	43	\$	80.00	1350	~1200	\$2.25

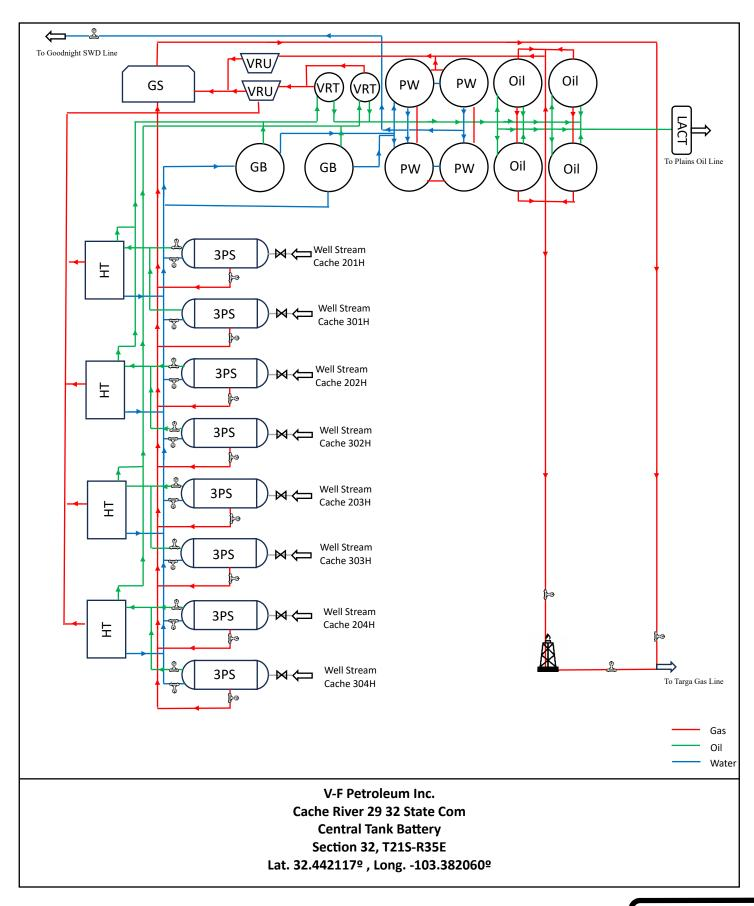


EXHIBIT **A**



ARMSTRONG GAS LABS, INC.

P.O. Box 988 Monahans, Texas 79756 (432) 943-8844 (FAX) 943-8855

GAS ANALYSIS REPORT

Analysis No.: 211699
Customer: Centennial

		(Ideal)	(Ideal)	(Real)		
Component	<u>Mol. %</u>	<u>BTU</u>	<u>SG</u>	<u>GPM</u>	Producer:	Centennial
					Well / Sta. Name:	Carne Asada State Com 501H
Nitrogen	1.8600	0.000	0.018		Sta. No.:	9608
/lethane	76.4081	769.306	0.423		Formation:	
:02	3.3754	0.000	0.051		Field:	New Mexico
thane	9.9320	175.216	0.103	2.651	County:	
12S	0.0100	0.000	0.000		API Number:	3002546021
ropane	4.8927	122.720	0.074	1.345		
so-Butane	0.6540	21.201	0.013	0.214	Spot / Composite:	SP
Butane	1.4981	48.720	0.030	0.471	Date / Time On:	
so-Pentane	0.4033	16.085	0.010	0.147	Date / Time Off:	08/04/21
entane	0.3750	14.986	0.009	0.136	Date to Lab:	08/04/21
lexanes C6+	0.5914	30.239	0.019	0.258	Date Analyzed:	08/13/21
					Effective Date:	
ydrogen	N/A				Sample Press. (PSIG):	97
lelium	N/A				Line Press. (PSIG):	97
Oxygen	N/A				Sample Temp. (F):	86
0	N/A				Fl. Gas Temp. (F):	86
					Amb. Temp. (F):	82
otals	100.0000	1198.473	0.752	5.222		
					Del. To:	
					Sampled By:	JL
					Cylinder No.:	AGL-768

Field H2O (#/mm):

Temp. Base: 60

Z Factor (Dry): 0.9964207

Field H2S (PPM): 100.0 Dry BTU W/O H2S (Real): 1202.78 Field H2S (Grains): 6.29 Sat. BTU W/O H2S (Real): 1182.19

H2O (# / mmcf): 0.0

Pressure Base: 14.65 AS DEL. BTU W/O H2S (Real): 1202.78

BTU Calc: Dry

Sp. Gravity (Real): 0.7542

Field Gravity:

Z Factor (Act.): 0.9964207 Lab Gravitometer:

Dry BTU w/ H2S: 1202.84
Sat BTU w/ H2S: 1182.25

As Del. BTU w/ H2S: 1202.84

GPM Ethane+ (Real): 5.222

GPM Propane+ (Real): 2.571

GPA 2145 / 2172 GPM IC5+ (Real): 0.541

Fld. Remarks:

Lab Remarks:

EXHIBIT **R**

District I
1625 N. French Dr., Hobbs, NM 88240
Phone: (575) 393-6161 Fax: (575) 393-0720
District II
811 S. First St., Artesia, NM 88210
Phone: (575) 748-1283 Fax: (575) 748-9720
District III
1000 Rio Brazos Roud, Aztec, NM 87410
Phone: (505) 334-6178 Fax: (505) 334-6170
District IV

1220 S. St. Francis Dr., Santa Fe, NM 87505 Phone: (505) 476-3460 Fax: (505) 476-3462

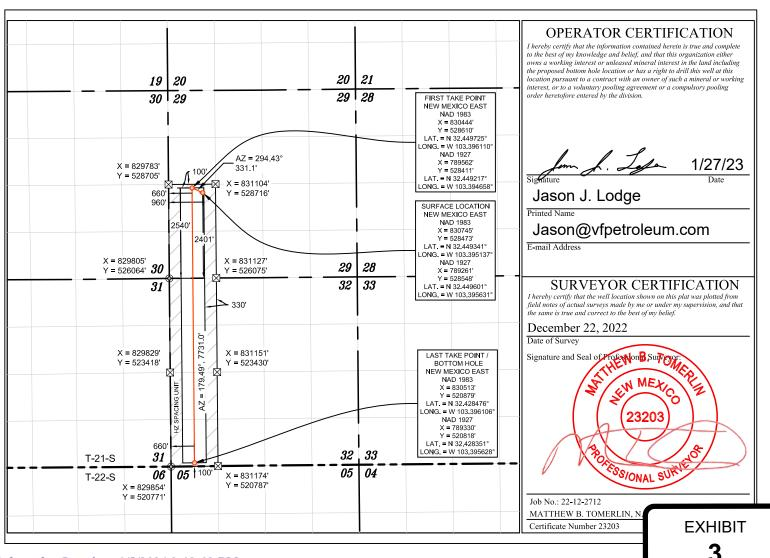
State of New Mexico Energy, Minerals & Natural Resources Department OIL CONSERVATION DIVISION 1220 South St. Francis Dr. Santa Fe, NM 87505

Form C-102 Revised August 1, 2011 Submit one copy to appropriate District Office

☐ AMENDED REPORT

WELL LOCATION AND ACREAGE DEDICATION PLAT

API	Number			Pool Code 98136		WC-025 G-07 S223505N; BONE SPRING					
Property C	ode			CACHE F	COM Well Number #201H						
OGRID N 24010				Eleva 364							
					Surface Location	on					
UL or lot no.	Section	Township	Range	Lot Idn	Feet from the	North/South line	Feet from the	East/West line	County		
L	29	21 S	35 E		2401	SOUTH	960	WEST	LEA		
			Bot	tom Hole	Location If Di	ferent From Surfa	ace		•		
UL or lot no.	Section	Township	Range	Lot Idn	Feet from the	North/South line	Feet from the	East/West line	County		
M	32	21 S	35 E		100	SOUTH	660	WEST	LEA		
Dedicated Acres	Joint or	Infill	Consolidation Code Order No.								
240.00			C								



District I
1625 N. French Dr., Hobbs, NM 88240
Phone: (575) 393-6161 Fax: (575) 393-0720
District II
811 S. First St., Artesia, NM 88210
Phone: (575) 748-1283 Fax: (575) 748-9720
District III
1000 Rio Brazos Road, Aziee, NM 87410
Phone: (505) 334-6178 Fax: (505) 334-6170
District IV

1220 S. St. Francis Dr., Santa Fe, NM 87505 Phone: (505) 476-3460 Fax: (505) 476-3462

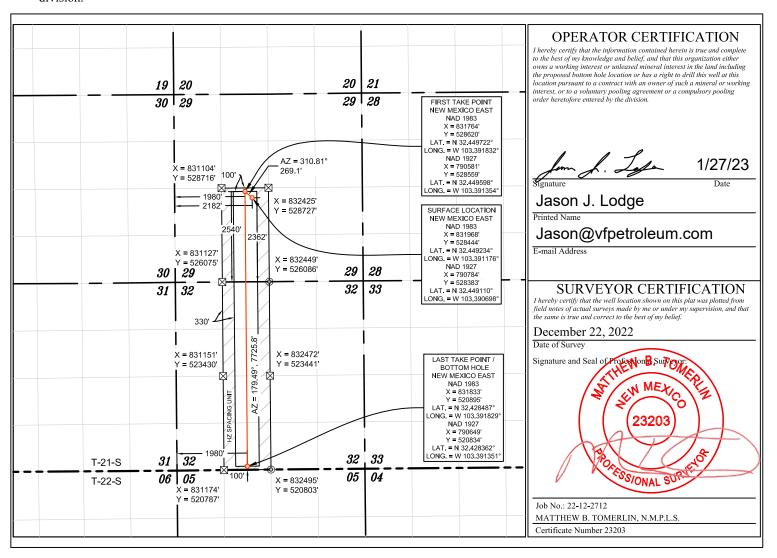
State of New Mexico Energy, Minerals & Natural Resources Department OIL CONSERVATION DIVISION 1220 South St. Francis Dr. Santa Fe, NM 87505

Form C-102 Revised August 1, 2011 Submit one copy to appropriate District Office

☐ AMENDED REPORT

WELL LOCATION AND ACREAGE DEDICATION PLAT

API	Number			Pool Code 98136		WC-025 G-07 S223505N; BONE SPRING					
Property C	ode			CACHE F		Well Nu #20					
OGRID N 2401			Operator Name V-F PETROLEUM INC								
					Surface Locati	on					
UL or lot no.	Section	Township	Range	Lot Idn	Feet from the	North/South line	Feet from the	East/West line	County		
K	29	21 S	35 E		2362	SOUTH	2182	WEST	LEA		
			Bot	tom Hole	Location If Di	fferent From Surfa	nce	•	•		
UL or lot no.	Section	Township	Range	Lot Idn	Feet from the	North/South line	Feet from the	East/West line	County		
N	32	21 S	35 E		100	1980	WEST	LEA			
Dedicated Acres 240.00	Joint or	Infill	Consolidation Code Order No.								



District I

1625 N. French Dr., Hobbs, NM 88240

Phone: (575) 393-6161 Fax: (575) 393-0720

District II

811 S. First St., Artesia, NM 88210

Phone: (575) 748-1283 Fax: (575) 748-9720

District III

1000 Rio Brazos Road, Aztee, NM 87410

Phone: (505) 334-6178 Fax: (505) 334-6170

1220 S. St. Francis Dr., Santa Fe, NM 87505 Phone: (505) 476-3460 Fax: (505) 476-3462

District IV

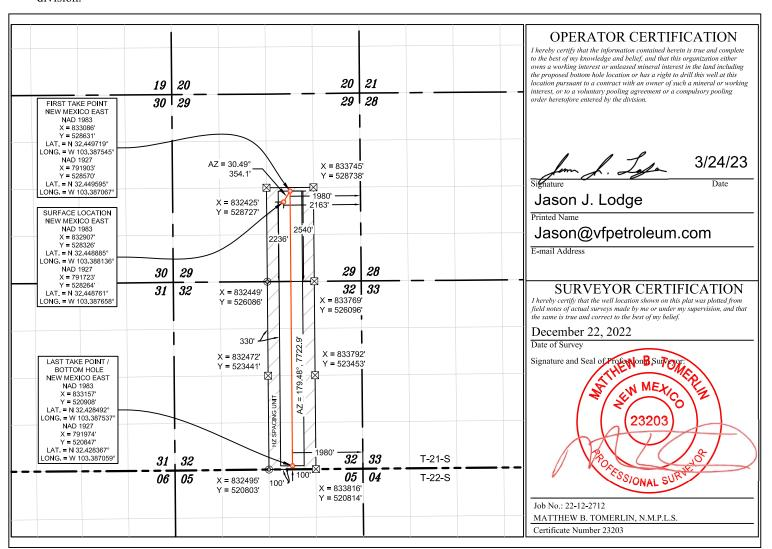
State of New Mexico Energy, Minerals & Natural Resources Department OIL CONSERVATION DIVISION 1220 South St. Francis Dr. Santa Fe, NM 87505

Form C-102 Revised August 1, 2011 Submit one copy to appropriate District Office

☐ AMENDED REPORT

WELL LOCATION AND ACREAGE DEDICATION PLAT

30-025-5	I Number 51239	98136 WC-0 5 G- 7 S 3505N; BONE SPF									
Property C 33375			Property Name Well CACHE RIVER 29 32 STATE COM #2								
OGRID N 2401			Operator Name V-F PETROLEUM INC								
				,	Surface Location	on					
UL or lot no.	Section	Township	Range	Lot Idn	Feet from the	North/South line	Feet from the	East/West line	County		
J	29	21 S	35 E		2236	SOUTH	2163	EAST	LEA		
			Bot	tom Hole	Location If Dif	ferent From Surfa	nce				
UL or lot no.	Section	Township	Range	Lot Idn	Feet from the	North/South line	Feet from the	East/West line	County		
0	32	21 S	1 S 35 E 100 SOUTH 1980						LEA		
Dedicated Acres	Joint or	Infill	Consolidation Co	de Or	der No.	•	•	•			
240.00			C C								



District I
1625 N. French Dr., Hobbs, NM 88240
Phone: (575) 393-6161 Fax: (575) 393-0720
District II
811 S. First St., Artesia, NM 88210
Phone: (575) 748-1283 Fax: (575) 748-9720
District III
1000 Rio Brazos Road, Aztec, NM 87410

Phone: (505) 334-6178 Fax: (505) 334-6170

1220 S. St. Francis Dr., Santa Fe, NM 87505 Phone: (505) 476-3460 Fax: (505) 476-3462

District IV

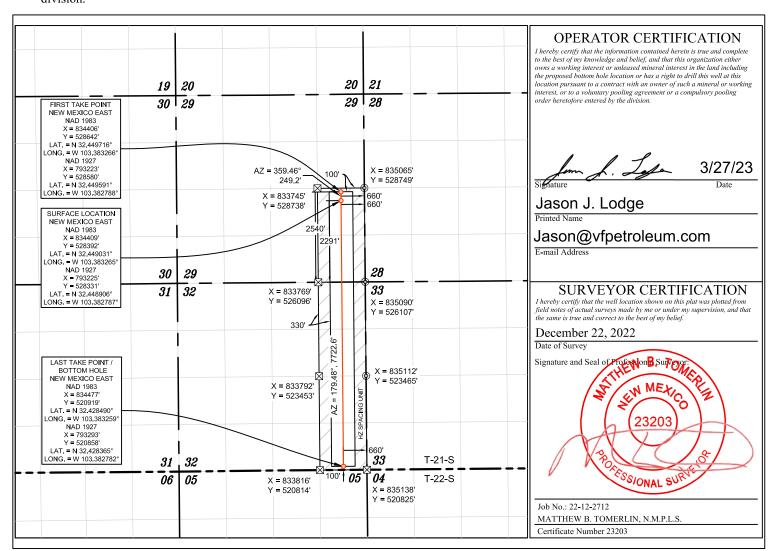
State of New Mexico Energy, Minerals & Natural Resources Department OIL CONSERVATION DIVISION 1220 South St. Francis Dr. Santa Fe, NM 87505

Form C-102 Revised August 1, 2011 Submit one copy to appropriate District Office

☐ AMENDED REPORT

WELL LOCATION AND ACREAGE DEDICATION PLAT

30-025-5	Number 1249			Pool Code 98136		WC-0 5 G-	7 S 3505N	; BONE SPR	ING	
Property C 33375				Well Nu #20						
OGRID No. 24010			Operator Name V-F PETROLEUM INC							
			Surface Location							
UL or lot no.	Section	Township	Range	Lot Idn	Feet from the	North/South line	Feet from the	East/West line	County	
1	29	21 S	35 E		2291	SOUTH	660	EAST	LEA	
			Bott	tom Hole	Location If Di	ferent From Surfa	nce	•	'	
UL or lot no.	Section	Township	Range	Lot Idn	Feet from the	North/South line	Feet from the	East/West line	County	
P	32	21 S	21 S 35 E 100 SOUTH 660						LEA	
Dedicated Acres 240.00	Joint or	Infill	Consolidation Cod	•	•					



District I
1625 N. French Dr., Hobbs, NM 88240
Phone: (575) 393-6161 Fax: (575) 393-0720
District II
811 S. First St., Artesia, NM 88210
Phone: (575) 748-1283 Fax: (575) 748-9720
District III
1000 Rio Brazos Road, Aztec, NM 87410
Phone: (505) 334-6178 Fax: (505) 334-6170
District IV

1220 S. St. Francis Dr., Santa Fe, NM 87505 Phone: (505) 476-3460 Fax: (505) 476-3462

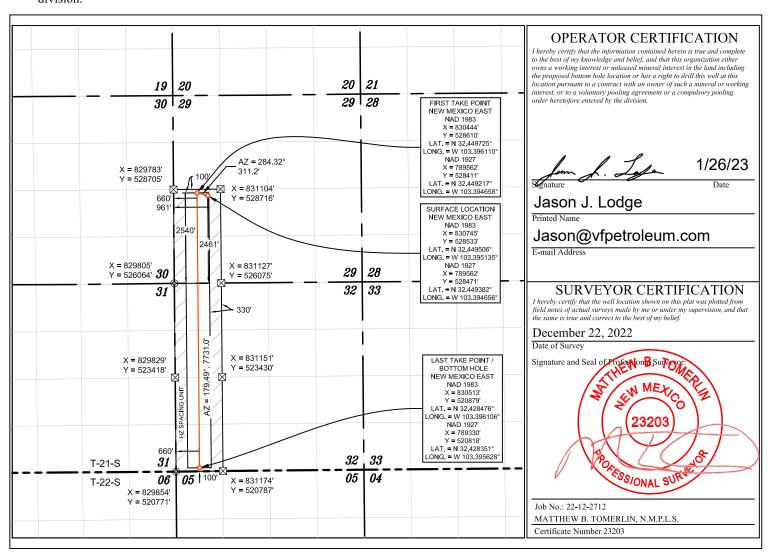
State of New Mexico Energy, Minerals & Natural Resources Department OIL CONSERVATION DIVISION 1220 South St. Francis Dr. Santa Fe, NM 87505

Form C-102 Revised August 1, 2011 Submit one copy to appropriate District Office

☐ AMENDED REPORT

WELL LOCATION AND ACREAGE DEDICATION PLAT

AP	Number			Pool Code 98136		WC-025 G-07 S223505N; BONE SPRING					
Property C	ode		•		Well Number #301H						
OGRID N 2401				Eleva 364							
					Surface Location	on					
UL or lot no.	Section	Township	Range	Lot Idn	Feet from the	North/South line	Feet from the	East/West line	County		
L	29	21 S	35 E		2461	SOUTH	961	WEST	LEA		
			Bot	tom Hole	Location If Di	fferent From Surfa	ace		•		
UL or lot no.	Section	Township	Range	Lot Idn	Feet from the	North/South line	Feet from the	East/West line	County		
M	32	21 S	35 E		100	SOUTH	660	WEST	LEA		
Dedicated Acres	Joint or	Infill	Consolidation Code Order No.								
240.00			C								



District I
1625 N. French Dr., Hobbs, NM 88240
Phone: (575) 393-6161 Fax: (575) 393-0720
District II
811 S. First St., Artesia, NM 88210
Phone: (575) 748-1283 Fax: (575) 748-9720
District III
1000 Rio Brazos Road, Aziee, NM 87410
Phone: (505) 334-6178 Fax: (505) 334-6170
District IV

1220 S. St. Francis Dr., Santa Fe, NM 87505 Phone: (505) 476-3460 Fax: (505) 476-3462

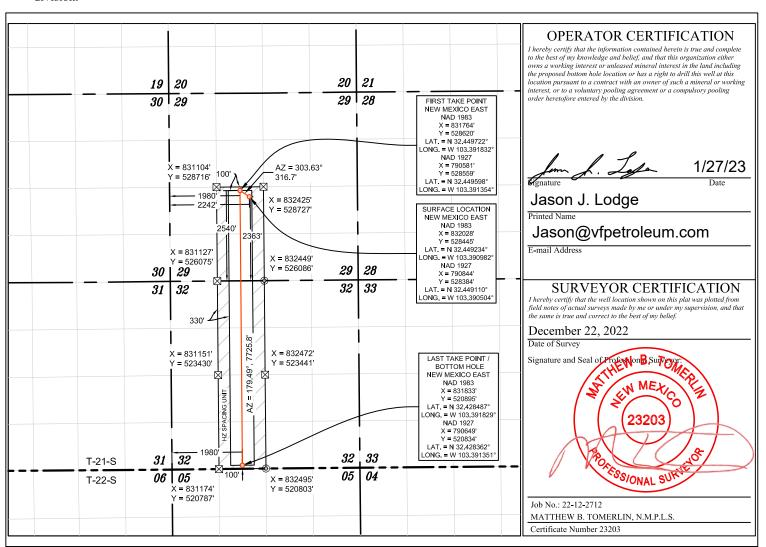
State of New Mexico Energy, Minerals & Natural Resources Department OIL CONSERVATION DIVISION 1220 South St. Francis Dr. Santa Fe, NM 87505

Form C-102 Revised August 1, 2011 Submit one copy to appropriate District Office

☐ AMENDED REPORT

WELL LOCATION AND ACREAGE DEDICATION PLAT

API	Number			Pool Code 98136		WC-025 G-07 S223505N; BONE SPRING					
Property C	ode	Property Name CACHE RIVER 29 32 STATE COM									
OGRID N 2401			Operator Name V-F PETROLEUM INC								
					Surface Location	on					
UL or lot no.	Section	Township	Range	Lot Idn	Feet from the	North/South line	Feet from the	East/West line	County		
K	29	21 S	35 E		2363	SOUTH	2242	WEST	LEA		
			Bot	tom Hole	Location If Di	fferent From Surfa	ace		•		
UL or lot no.	Section	Township	Range	Lot Idn	Feet from the	North/South line	Feet from the	East/West line	County		
N	32	21 S	35 E		100	SOUTH	1980	WEST	LEA		
Dedicated Acres	Joint or	Infill	Consolidation Code Order No.								
240.00			C								



District I
1625 N. French Dr., Hobbs, NM 88240
Phone: (575) 393-6161 Fax: (575) 393-0720
District II
811 S. First St., Artesia, NM 88210
Phone: (575) 748-1283 Fax: (575) 748-9720
District III
1000 Rio Brazos Road, Aztec, NM 87410

Phone: (505) 334-6178 Fax: (505) 334-6170

1220 S. St. Francis Dr., Santa Fe, NM 87505 Phone: (505) 476-3460 Fax: (505) 476-3462

District IV

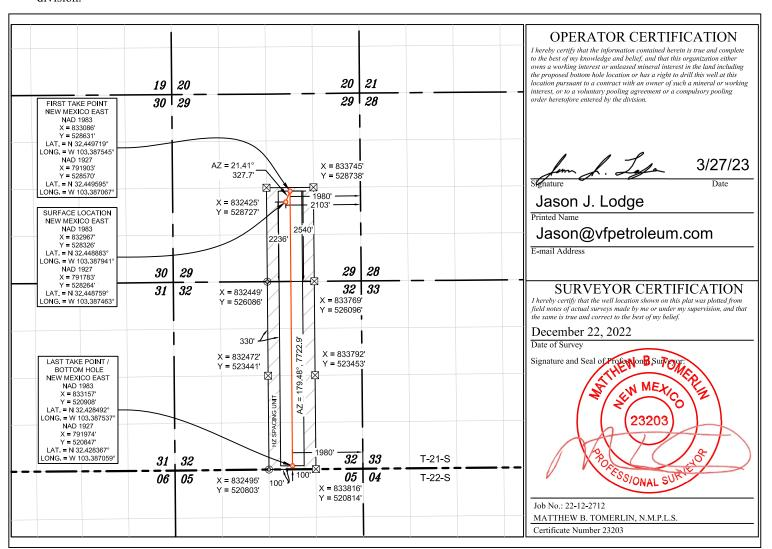
State of New Mexico Energy, Minerals & Natural Resources Department OIL CONSERVATION DIVISION 1220 South St. Francis Dr. Santa Fe, NM 87505

Form C-102 Revised August 1, 2011 Submit one copy to appropriate District Office

☐ AMENDED REPORT

WELL LOCATION AND ACREAGE DEDICATION PLAT

API	Number			Pool Code		Pool Name					
30-025-51	250		į g	98136		WC-0 5 G- 7 S 3505N; BONE SPRING					
Property Co				CACHE F	Property Name RIVER 29 32 ST	Well Numb #303h					
OGRID No. 24010			Operator Name V-F PETROLEUM INC								
			Surface Location								
UL or lot no.	Section	Township	Range	Lot Idn	Feet from the	North/South line	Feet from the	East/West line	County		
J	29	21 S	35 E		2236	SOUTH	2103	EAST	LEA		
			Bott	om Hole	Location If Dif	ferent From Surfa	ice				
UL or lot no.	Section	Township	Range	Lot Idn	Feet from the	North/South line	Feet from the	East/West line	County		
0	32	21 S	21 S 35 E 100 SOUTH 1980						LEA		
Dedicated Acres	Joint or	Infill	Consolidation Code Order No.								
240.00			C								



District I

1625 N. French Dr., Hobbs, NM 88240

Phone: (575) 393-6161 Fax: (575) 393-0720

District II

811 S. First St., Artesia, NM 88210

Phone: (575) 748-1283 Fax: (575) 748-9720

District III

1000 Rio Brazos Road, Aztee, NM 87410

Phone: (505) 334-6178 Fax: (505) 334-6170

1220 S. St. Francis Dr., Santa Fe, NM 87505 Phone: (505) 476-3460 Fax: (505) 476-3462

District IV

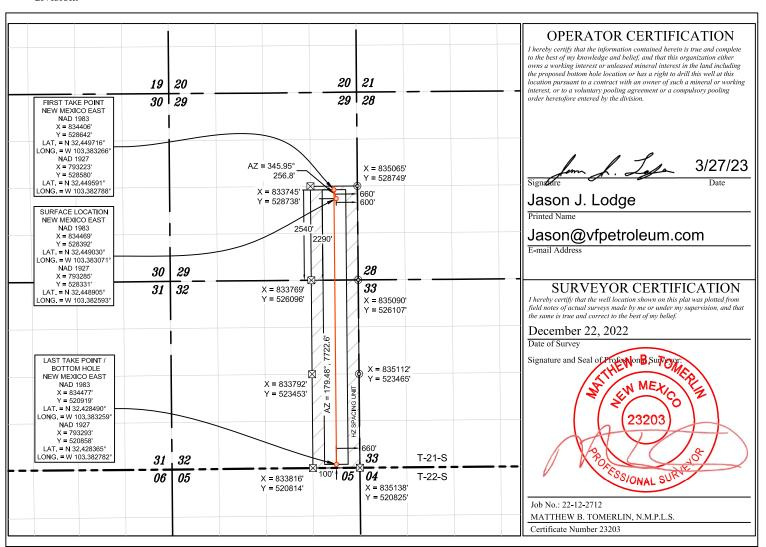
State of New Mexico Energy, Minerals & Natural Resources Department OIL CONSERVATION DIVISION 1220 South St. Francis Dr. Santa Fe, NM 87505

Form C-102 Revised August 1, 2011 Submit one copy to appropriate District Office

☐ AMENDED REPORT

WELL LOCATION AND ACREAGE DEDICATION PLAT

API Number 30-025-51251			Pool Code		WC O F C	Pool Name	DONE CODI	NC		
00 020 01201				98136		WC-U 5 G-	7 S 3505N;	BOINE SPRI	NG	
Property Co	ode		Property Name			Well Nu	Well Number			
33375	4		CACHE RIVER 29 32 STATE COM			#304	1H			
OGRID No),				Operator Name			Elevat	ion	
24010)			V-F	PETROLEUM	INC		363	3639'	
	Surface Location									
UL or lot no.	Section	Township	Range	Lot Idn	Feet from the	North/South line	Feet from the	East/West line	County	
1 1	29	21 S	35 E		2290	SOUTH	600	EAST	LEA	
	Bottom Hole Location If Different From Surface									
UL or lot no.	Section	Township	Range	Lot Idn	Feet from the	North/South line	Feet from the	East/West line	County	
P	32	21 S	35 E		100	SOUTH	660	EAST	LEA	
Dedicated Acres	Joint or	Infill	Consolidation Cod	ie Ore	der No.	1			-	
240.00			С							



NEW MEXICO STATE LAND OFFICE

CERTIFICATE OF APPROVAL

COMMISSIONER OF PUBLIC LANDS, STATE OF NEW MEXICO

V-F Petroleum Inc.
Cache River 29 32 State Com #201H
Bone Spring
Township: 21 South, Range: 35 East, NMPM
Section 29: W2SW4
Section 32: W2W2

Lea County, New Mexico

There having been presented to the undersigned Commissioner of Public Lands of the State on New Mexico for examination, a Communitization Agreement for the development and operation of acreage which is described within the referenced Agreement dated May 01, 2023, which has been executed, or is to be executed by parties owning and holding oil and gas leases and royalty interests in and under the property described, and upon examination of said Agreement, the Commissioner finds:

- (a) That such agreement will tend to promote the conservation of oil and gas and the better utilization of reservoir energy in said area.
- (b) That under the proposed agreement, the State of New Mexico will receive its fair share of the recoverable oil or gas in place under its lands in the area.
- (c) That each beneficiary Institution of the State of New Mexico will receive its fair and equitable share of the recoverable oil and gas under its lands within the area.
- (d) That such agreement is in other respects for the best interests of the State, with respect to state lands.

NOW, THEREFORE, by virtue of the authority conferred upon me under Sections 19-10-45, 19-10-46, 19-10-47, New Mexico Statutes Annotated, 1978 Compilation, I, the undersigned Commissioner of Public Lands of the State of New Mexico, for the purpose of more properly conserving the oil and gas resources of the State, do hereby consent to and approve the said Agreement, and any leases embracing lands of the State of New Mexico within the area shall be and the same are hereby amended to conform with the terms thereof, and shall remain in full force and effect according to the terms and conditions of said Agreement. This approval is subject to all of the provisions of the aforesaid statutes.

IN WITNESS WHEREOF, this Certificate of Approval is executed, with seal affixed, this 18th day of July, 2023.

COMMISSIONER OF PUBLIC LANDS

of the State of New Mexico

NM State Land Office Oil, Gas, & Minerals Division

STATE/STATE OR STATE/FEE

Revised December 2021

COMMUNITIZATION AGREEMENT

ONLINE Version

KNOW ALL PERSONS BY THESE PRESEN	API #: 30-025-51023
STATE OF NEW MEXICO)	Well Name: Cache River 29 32 State Com #201H
SS)	
COUNTY OF LEA)	
THAT THIS AGREEMENT [which is NOT	to be used for carbon dioxide or helium] is entered
into as of (date before 1st production) May	1st, 2023, by and between the parties subscribing.

ratifying or consenting hereto, such parties hereinafter being referred to as "Parties hereto";

WHEREAS, the Commissioner of Public Lands of the State of New Mexico is authorized by the Legislature, as set forth in Sec. 19-10-53, New Mexico Statutes, Annotated, 1978, in the interest of conservation of oil & gas and the prevention of waste to consent to and approve the development or operation of State Trust Lands under agreements made by lessees of oil & gas leases thereon, jointly or severally with other oil & gas lessees of State Trust Lands, or oil and gas lessees or mineral owners of privately owned or fee lands, for the purpose of pooling or communitizing such lands to form a proposition unit or portion thereof annually making with appropriate to the purpose of pooling or communitizing such lands to form a proposition unit or portion thereof annually making with appropriate them.

mineral owners of privately owned or fee lands, for the purpose of pooling or communitizing such lands to form a proration unit or portion thereof, or well-spacing unit, pursuant to any order, rule or regulation of the New Mexico Oil Conservation Division of the New Mexico Energy, Minerals and Natural Resources Department where such agreement provides for the allocation of the production of oil or gas from such pools or communitized areas on an acreage or other basis found by the Commissioner of Public Lands to be fair and equitable.

WHEREAS, the parties hereto, own working, royalty, or other leasehold interests or operating rights under the oil and gas leases and lands subject to this agreement, and all such State leases are required to remain in good standing and compliant with State laws, rules & regulations, which leases are more particularly described in the schedule attached hereto, marked Exhibit "A" and made a part hereof, for all purposes; and

WHEREAS, said leases, insofar as they cover the <u>Bone Spring Formation</u> formation or pool as defined by the NMOCD, as further described on Exhibit "A" (hereinafter referred to as "said formation") in and under the land hereinafter described cannot be independently developed and operated in conformity with the well spacing program established for such formation in and under said lands; and

WHEREAS, the parties hereto desire to communitize and pool their respective interests in said leases subject to this agreement for the purpose of developing, operating and producing hydrocarbons in the said formation in and under the land hereinafter described subject to the terms hereof.

ONLINE version December 9, 2021 State/State

SOS3 JUH - I AM 8: ZL

NOW THEREFORE, in consideration of the premises and the mutual advantages to the parties hereto, it is mutually covenanted and agreed by and between the undersigned as follows:

1. The lands covered by this agreement (hereinafter referred to as the "communitized area") are described as follows:

Subdivisions: W/2SW/4 and W/2W/2 of Sect(s): 29 & 32 Twp: 21S Rng: 35E, NMPM Lea County, NM

Containing <u>240.00</u> acres, more or less. It is the judgment of the parties hereto that the communitization, pooling and consolidation of the aforesaid land into a single unit for the development and production of hydrocarbons from the said formation in and under said land is necessary and advisable in order to properly develop and produce the hydrocarbons in the said formation beneath the said land in accordance with the well spacing rules of the Oil Conservation Division of the New Mexico Energy, Minerals and Natural Resources Department, and in order to promote the conservation of the hydrocarbons in and that may be produced from said formation in and under said lands, and would be in the public interest;

AND, for the purposes aforesaid, the parties hereto do hereby communitize for proration or spacing purposes only the leases and depths described in Exhibit "A" hereto insofar as they cover hydrocarbons within and that may be produced from the said formation (hereinafter referred to as "communitized substances") beneath the above-described land, into a single communitization, for the development, production, operation and conservation of the hydrocarbons in said formation beneath said lands.

Attached hereto and made a part of this agreement for all purposes, is Exhibit A showing the acreage, depths communitized and ownership (Lessees of Record) of all leases within the communitized area.

- 2. The communitized area shall be developed and operated as an entirety with the understanding and agreement between the parties hereto that all communitized substances produced therefrom shall be allocated among the leases described in Exhibit "A" hereto in the proportion that the number of surface acres covered by each of such leases and included within the communitized area bears to the total number of acres contained in the communitized area.
- 3. Subject to Paragraph 5, the royalties payable on communitized substances allocated to the individual leases and the rentals provided for in said leases shall be determined and paid in the manner and on the basis prescribed in each of said leases. Except as provided for under the terms and provisions of the leases described in Exhibit "A" hereto or as herein provided to the contrary, the payment of rentals under the terms of said leases shall not be affected by this agreement; and except as herein modified and changed or heretofore amended, the oil and gas leases subject to this agreement shall remain in full force and effect as originally issued and amended.

ONLINE version
December 9, 2021

State/State

45:8 MA 1- HUL ESOS

- 4. <u>V-F Petroleum Inc.</u> shall be the Operator of the said communitized area and all matters of operation shall be determined and performed by <u>V-F Petroleum Inc.</u>
- 5. The State of New Mexico hereafter is entitled to the right to take in kind its share for the communitized substances allocated to such tract, and Operator shall make deliveries of such royalty share taken in kind in conformity with applicable contracts, laws, and regulations.
- 6. There shall be no obligation upon the parties hereto to offset any well or wells situated on the tracts of land comprising the communitized area, nor shall the Operator be required to measure separately the communitized substances by reason of the diverse ownership of the separate tracts of land comprising the said communitized area; provided, however, that the parties hereto shall not be released from their obligation to protect the communitized area from drainage of communitized substances by wells which may be drilled within offset distance (as that term is defined) of the communitized area.
- 7. The commencement, completion, and continued operation or production of a well or wells of communitized substances on the communitized area shall be considered as the commencement, completion, continued operation or production as to each of the leases described in Exhibit "A" hereto.
- 8. The production of communitized substances and disposal thereof shall be in conformity with the allocations, allotments, and quotas made or fixed by any duly authorized person or regulatory body under applicable Federal or State laws. This agreement shall be subject to all applicable Federal and State laws, executive orders, rules and regulations affecting the performance of the provisions hereof, and no party hereto shall suffer a forfeiture or be liable in damages for failure to comply with any of the provisions of this agreement if compliance is prevented by or if such failure results from compliance with any such laws, orders, rules and regulations.
- 9. This agreement shall be effective as of the date hereinabove written upon execution by the necessary parties, notwithstanding the date of execution, and upon approval by the Commissioner of Public Lands, shall remain in full force and effect for a period of one year from the date hereof and as long thereafter as communitized substances are produced from the communitized area in paying quantities, and so long as all State leases remain in good standing with all State laws, rules, and regulations; provided, that this agreement shall not expire if there is a well capable of producing gas in paying quantities located upon some part of the communitized area, if such a well is shut-in due to the inability of the Operator to obtain a pipeline connection or to market the gas therefrom, and if either: (a) a shut-in royalty has been timely and properly paid pursuant to the provisions of one of the State of New Mexico oil and gas leases covering lands subject to this agreement so as to prevent the expiration of such lease; or (b) each of the State of New Mexico oil and gas leases covering lands subject to this agreement is in its primary term (if a five-year lease), or in its primary or secondary term (if a ten-year lease), or is held by production from another well. Provided further, however, that prior to production in paying quantities from the communitized

ONLINE version
December 9, 2021

State/State

JS:8 MA 1-HUL ESOS

area, and upon fulfillment of all requirements of the Commissioner of Public Lands with respect to any dry hole or abandoned well drilled upon the communitized area, this agreement may be terminated at any time by mutual agreement of the parties hereto. This agreement shall not terminate upon cessation of production of communitized substances if, within sixty (60) days thereafter, reworking or drilling operations on the communitized area are commenced and are thereafter conducted with reasonable diligence. As to State Trust Lands, written notice of intention to commence such operations shall be filed with the Commissioner of Public Lands within thirty (30) days after the cessation of such production, and a report of the status of such operations shall be made by the Operator to the Commissioner every thirty (30) days, and the cessation of such operations for more than twenty (20) consecutive days shall be considered as an abandonment of such operations as to any lease from the State of New Mexico included in this agreement.

- 10. Operator will furnish the Oil Conservation Division of the New Mexico Energy, Minerals and Natural Resources Department, and the Commissioner of Public Lands of the State of New Mexico, with any and all reports, statements, notices and well logs and records which may be required under the laws and regulations of the State of New Mexico.
- 11. It is agreed between the parties hereto that the Commissioner of Public Lands, or his duly authorized representatives, shall have the right of supervision over all operations under the communitized area to the same extent and degree as provided in the oil and gas leases described in Exhibit "A" hereto and in the applicable oil and gas regulations of the State of New Mexico.
- 12. If any order of the Oil Conservation Division of the New Mexico Energy Minerals and Natural Resources Department, upon which this agreement is predicated or based is in anyway changed or modified, then in such event said agreement is likewise modified to conform thereto.
- 13. This agreement may be executed in any number of counterparts, no one of which needs to be executed by all parties, or may be ratified or consented to by separate instruments, in writing, specifically referring hereto, and shall be binding upon all parties who have executed such a counterpart, ratification or consent hereto with the same force and effect as if all parties had signed the same document.
- 14. This agreement shall be binding upon the parties hereto and shall extend to and be binding upon their respective heirs, executors, administrators, successors and assigns.

IN WITNESS WHEREOF, the parties hereto have executed this agreement as of the day and year first above written.

OPERATOR: V-F Petroleum Inc.

ONLINE version
December 9, 2021

State/State 42:8 MA 1- NUU ESOS

OPERATOR:	V-F	Petroleum	Inc.

BY: _ Jandra K. Lawlis, Vice Resident (Name and Title of Authorized Agent)

Sandra K. Lawlia (Signature of Authorized Agent)

State of TEXAS

§

County of MIDLAND

§

This instrument was acknowledged before me on

, 2023, by

Sandra K Lawlis

, as VICE President

of V-F Petroleum Inc., on behalf of same.

Ann Mary Saenz Notary Public, State of Texas Notary ID 12572683-8 My Commission Exp. 06-14-2026

My commission expires:

State/State

3033 704 - 1 AM 8: 24

Lease # and Lessee of Record: <u>E0</u>	-1921-1 & E0-1924-1, ConocoPhillips Company
BY: Ryan D. Owen,	Afforacy-in-fact (Name and Title of Authorized Agent)
ay D.L	(Signature of Authorized Agent)
State of TEXAS §	BTR JH
County of MIDLAND §	
This instrument was acknowledged	before me on December 13
2022 by Ryan D. Owen	, as
Attorney-in-Fact	of ConocoPhillips Company, on behalf of
same.	
Liz Williams Notary Public, State of Texas Notary ID 12921793-4 My Commission Exp. 11-29-2024	Sillians
	My commission expires:

	Lease # and Lessee of Record: <u>B0-935-5, XTO H</u>	oldings, LLC	
	BY: And Lessee of Record: B0-935-5, XTO H	Name and Title of Au	thorized Agent)
BW	Ani B	(Signature of Author	ized Agent)
	State of TEXAS §		
	County of HARRIS §		
	This instrument was acknowledged before me on	January 13th	2023,
	by Angic Repka	, as Deforme Basi	
	of XTO Holdings, LLC, on behalf of same.	Attorney in - Fact	
		0 31	L.
	CAROLINA HIDALGO Notary Public, State of Texas Comm. Expires 04-12-2026 Notary ID 12919295-1	9	21
	My commi	ission expires: $OH - 12 - 3C$	KIO_

ONLINE version
December 9, 2021

State/State

AS:8 MA 1- NUL ESOS

EXHIBIT A

Attached to and made a part of that Communitization Agreement dated May 1st, 2023, by and between V-F Petroleum, Inc., as Operator, and ConocoPhillips Company, et. al., as Lessees of Record, covering the W/2SW/4 of Section 29 & W/2W/2 of Section 32, T21S-R35E, N.M.P.M., Lea County, New Mexico. Limited in depth to the Bone Spring Formation.

DESCRIPTION OF LEASES COMMITTED:

TRACT NO. 1

Lessor: State of New Mexico

Lessee of Record: ConocoPhillips Company

Serial No. of Lease: E0-1921-1 Date of Lease: June 10th, 1948 Description of Lands Committed:

Township 21 South - Range 35 East, N.M.P.M.

Section 29: W/2SW/4 Lea County, NM

Containing 80.00 Acres More or Less

TRACT NO. 2

Lessor: State of New Mexico

Lessee of Record: XTO Holdings, LLC

Serial No. of Lease: B0-935-5

Date of Lease: November 22nd, 1928 **Description of Lands Committed:**

Township 21 South – Range 35 East, N.M.P.M.

Section 32: W/2NW/4 Lea County, NM

Containing 80.00 Acres More or Less

TRACT NO. 3

Lessor: State of New Mexico

Lessee of Record: ConocoPhillips Company

Serial No. of Lease: E0-1924-1 Date of Lease: June 10th, 1948 Description of Lands Committed:

Township 21 South - Range 35 East, N.M.P.M.

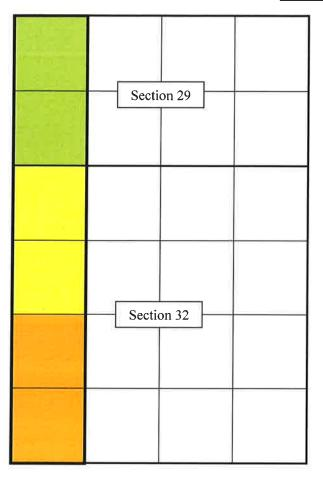
Section 32: W/2SW/4 Lea County, NM Containing 80.00 Acres More or Less

ONLINE version August, 2021 State/State

45:8 MA 1- NUL 6505

EXHIBIT A CONT.

LEASE PLAT



Tract 1: State of New Mexico E0-1921-1

Tract 2: State of New Mexico B0-935-5

Tract 3: State of New Mexico E0-1924-1

RECAPITULATION

Tract number	Number of Acres Committed	Percentage of Interest In Communitized Area
No. 1	80.00	33.33333%
No. 2	80.00	33.33333%
No. 3	80.00	33.333334%
TOTALS	240.00	100.000000%

ONLINE version August, 2021 State/State

NEW MEXICO STATE LAND OFFICE

CERTIFICATE OF APPROVAL

COMMISSIONER OF PUBLIC LANDS, STATE OF NEW MEXICO

V-F Petroleum Inc.
Cache River 29 32 State Com #202H
Bone Spring
Township: 21 South, Range: 35 East, NMPM
Section 29: E2SW4
Section 32: E2W2

Lea County, New Mexico

There having been presented to the undersigned Commissioner of Public Lands of the State on New Mexico for examination, a Communitization Agreement for the development and operation of acreage which is described within the referenced Agreement dated **May 01, 2023**, which has been executed, or is to be executed by parties owning and holding oil and gas leases and royalty interests in and under the property described, and upon examination of said Agreement, the Commissioner finds:

- (a) That such agreement will tend to promote the conservation of oil and gas and the better utilization of reservoir energy in said area.
- (b) That under the proposed agreement, the State of New Mexico will receive its fair share of the recoverable oil or gas in place under its lands in the area.
- (c) That each beneficiary Institution of the State of New Mexico will receive its fair and equitable share of the recoverable oil and gas under its lands within the area.
- (d) That such agreement is in other respects for the best interests of the State, with respect to state lands.

NOW, THEREFORE, by virtue of the authority conferred upon me under Sections 19-10-45, 19-10-46, 19-10-47, New Mexico Statutes Annotated, 1978 Compilation, I, the undersigned Commissioner of Public Lands of the State of New Mexico, for the purpose of more properly conserving the oil and gas resources of the State, do hereby consent to and approve the said Agreement, and any leases embracing lands of the State of New Mexico within the area shall be and the same are hereby amended to conform with the terms thereof, and shall remain in full force and effect according to the terms and conditions of said Agreement. This approval is subject to all of the provisions of the aforesaid statutes.

IN WITNESS WHEREOF, this Certificate of Approval is executed, with seal affixed, this 24th day of July, 2023.

COMMISSIONER OF PUBLIC LANDS

of the State of New Mexico

NM State Land Office Oil, Gas, & Minerals Division

KNOW ALL PERSONS BY THESE PRESENTS:

STATE/STATE OR STATE/FEE

Revised December 2021

API#: 30-025-51024

COMMUNITIZATION AGREEMENT

ONLINE Version

STATE OF NEW MEXICO)	Well Name: Cache River 29 32 State Com #202H
COUNTY OF LEA)	
THAT THIS AGREEMEN	T [which is NOT to	be used for carbon dioxide or helium] is entered

THAT THIS AGREEMENT [which is NOT to be used for carbon dioxide or helium] is entered into as of (date before 1st production) May 1st, 2023, by and between the parties subscribing, ratifying or consenting hereto, such parties hereinafter being referred to as "Parties hereto";

WHEREAS, the Commissioner of Public Lands of the State of New Mexico is authorized by the Legislature, as set forth in Sec. 19-10-53, New Mexico Statutes, Annotated, 1978, in the interest of conservation of oil & gas and the prevention of waste to consent to and approve the development or operation of State Trust Lands under agreements made by lessees of oil & gas leases thereon, jointly or severally with other oil & gas lessees of State Trust Lands, or oil and gas lessees or mineral owners of privately owned or fee lands, for the purpose of pooling or communitizing such lands to form a proration unit or portion thereof, or well-spacing unit, pursuant to any order, rule or regulation of the New Mexico Oil Conservation Division of the New Mexico Energy, Minerals and Natural Resources Department where such agreement provides for the allocation of the production of oil or gas from such pools or communitized areas on an acreage or other basis found by the Commissioner of Public Lands to be fair and equitable.

WHEREAS, the parties hereto, own working, royalty, or other leasehold interests or operating rights under the oil and gas leases and lands subject to this agreement, and all such State leases are required to remain in good standing and compliant with State laws, rules & regulations, which leases are more particularly described in the schedule attached hereto, marked Exhibit "A" and made a part hereof, for all purposes; and

WHEREAS, said leases, insofar as they cover the <u>Bone Spring Formation</u> formation or pool as defined by the NMOCD, as further described on Exhibit "A" (hereinafter referred to as "said formation") in and under the land hereinafter described cannot be independently developed and operated in conformity with the well spacing program established for such formation in and under said lands; and

WHEREAS, the parties hereto desire to communitize and pool their respective interests in said leases subject to this agreement for the purpose of developing, operating and producing hydrocarbons in the said formation in and under the land hereinafter described subject to the terms hereof.

ONLINE version December 9, 2021 State/State

NOW THEREFORE, in consideration of the premises and the mutual advantages to the parties hereto, it is mutually covenanted and agreed by and between the undersigned as follows:

The lands covered by this agreement (hereinafter referred to as the "communitized area") are described as follows:

Subdivisions: <u>E/2SW/4</u> and <u>E/2W/2</u> of Sect(s): <u>29 & 32 Twp</u>: <u>21S Rng</u>: <u>35E</u>, NMPM <u>Lea</u> County, NM

Containing <u>240.00</u> acres, more or less. It is the judgment of the parties hereto that the communitization, pooling and consolidation of the aforesaid land into a single unit for the development and production of hydrocarbons from the said formation in and under said land is necessary and advisable in order to properly develop and produce the hydrocarbons in the said formation beneath the said land in accordance with the well spacing rules of the Oil Conservation Division of the New Mexico Energy, Minerals and Natural Resources Department, and in order to promote the conservation of the hydrocarbons in and that may be produced from said formation in and under said lands, and would be in the public interest;

AND, for the purposes aforesaid, the parties hereto do hereby communitize for proration or spacing purposes only the leases and depths described in Exhibit "A" hereto insofar as they cover hydrocarbons within and that may be produced from the said formation (hereinafter referred to as "communitized substances") beneath the above-described land, into a single communitization, for the development, production, operation and conservation of the hydrocarbons in said formation beneath said lands.

Attached hereto and made a part of this agreement for all purposes, is Exhibit A showing the acreage, depths communitized and ownership (Lessees of Record) of all leases within the communitized area.

- 2. The communitized area shall be developed and operated as an entirety with the understanding and agreement between the parties hereto that all communitized substances produced therefrom shall be allocated among the leases described in Exhibit "A" hereto in the proportion that the number of surface acres covered by each of such leases and included within the communitized area bears to the total number of acres contained in the communitized area.
- 3. Subject to Paragraph 5, the royalties payable on communitized substances allocated to the individual leases and the rentals provided for in said leases shall be determined and paid in the manner and on the basis prescribed in each of said leases. Except as provided for under the terms and provisions of the leases described in Exhibit "A" hereto or as herein provided to the contrary, the payment of rentals under the terms of said leases shall not be affected by this agreement; and except as herein modified and changed or heretofore amended, the oil and gas leases subject to this agreement shall remain in full force and effect as originally issued and amended.

ONLINE version
December 9, 2021

State/State

- 4. <u>V-F Petroleum Inc.</u> shall be the Operator of the said communitized area and all matters of operation shall be determined and performed by <u>V-F Petroleum Inc.</u>
- 5. The State of New Mexico hereafter is entitled to the right to take in kind its share for the communitized substances allocated to such tract, and Operator shall make deliveries of such royalty share taken in kind in conformity with applicable contracts, laws, and regulations.
- 6. There shall be no obligation upon the parties hereto to offset any well or wells situated on the tracts of land comprising the communitized area, nor shall the Operator be required to measure separately the communitized substances by reason of the diverse ownership of the separate tracts of land comprising the said communitized area; provided, however, that the parties hereto shall not be released from their obligation to protect the communitized area from drainage of communitized substances by wells which may be drilled within offset distance (as that term is defined) of the communitized area.
- 7. The commencement, completion, and continued operation or production of a well or wells of communitized substances on the communitized area shall be considered as the commencement, completion, continued operation or production as to each of the leases described in Exhibit "A" hereto.
- 8. The production of communitized substances and disposal thereof shall be in conformity with the allocations, allotments, and quotas made or fixed by any duly authorized person or regulatory body under applicable Federal or State laws. This agreement shall be subject to all applicable Federal and State laws, executive orders, rules and regulations affecting the performance of the provisions hereof, and no party hereto shall suffer a forfeiture or be liable in damages for failure to comply with any of the provisions of this agreement if compliance is prevented by or if such failure results from compliance with any such laws, orders, rules and regulations.
- 9. This agreement shall be effective as of the date hereinabove written upon execution by the necessary parties, notwithstanding the date of execution, and upon approval by the Commissioner of Public Lands, shall remain in full force and effect for a period of one year from the date hereof and as long thereafter as communitized substances are produced from the communitized area in paying quantities, and so long as all State leases remain in good standing with all State laws, rules, and regulations; provided, that this agreement shall not expire if there is a well capable of producing gas in paying quantities located upon some part of the communitized area, if such a well is shut-in due to the inability of the Operator to obtain a pipeline connection or to market the gas therefrom, and if either: (a) a shut-in royalty has been timely and properly paid pursuant to the provisions of one of the State of New Mexico oil and gas leases covering lands subject to this agreement so as to prevent the expiration of such lease; or (b) each of the State of New Mexico oil and gas leases covering lands subject to this agreement is in its primary term (if a five-year lease), or in its primary or secondary term (if a ten-year lease), or is held by production from another well. Provided further, however, that prior to production in paying quantities from the communitized

ONLINE version
December 9, 2021

area, and upon fulfillment of all requirements of the Commissioner of Public Lands with respect to any dry hole or abandoned well drilled upon the communitized area, this agreement may be terminated at any time by mutual agreement of the parties hereto. This agreement shall not terminate upon cessation of production of communitized substances if, within sixty (60) days thereafter, reworking or drilling operations on the communitized area are commenced and are thereafter conducted with reasonable diligence. As to State Trust Lands, written notice of intention to commence such operations shall be filed with the Commissioner of Public Lands within thirty (30) days after the cessation of such production, and a report of the status of such operations shall be made by the Operator to the Commissioner every thirty (30) days, and the cessation of such operations for more than twenty (20) consecutive days shall be considered as an abandonment of such operations as to any lease from the State of New Mexico included in this agreement.

- 10. Operator will furnish the Oil Conservation Division of the New Mexico Energy, Minerals and Natural Resources Department, and the Commissioner of Public Lands of the State of New Mexico, with any and all reports, statements, notices and well logs and records which may be required under the laws and regulations of the State of New Mexico.
- 11. It is agreed between the parties hereto that the Commissioner of Public Lands, or his duly authorized representatives, shall have the right of supervision over all operations under the communitized area to the same extent and degree as provided in the oil and gas leases described in Exhibit "A" hereto and in the applicable oil and gas regulations of the State of New Mexico.
- 12. If any order of the Oil Conservation Division of the New Mexico Energy Minerals and Natural Resources Department, upon which this agreement is predicated or based is in anyway changed or modified, then in such event said agreement is likewise modified to conform thereto.
- 13. This agreement may be executed in any number of counterparts, no one of which needs to be executed by all parties, or may be ratified or consented to by separate instruments, in writing, specifically referring hereto, and shall be binding upon all parties who have executed such a counterpart, ratification or consent hereto with the same force and effect as if all parties had signed the same document.
- 14. This agreement shall be binding upon the parties hereto and shall extend to and be binding upon their respective heirs, executors, administrators, successors and assigns.

IN WITNESS WHEREOF, the parties hereto have executed this agreement as of the day and year first above written.

OPERATOR: V-F Petroleum Inc.

ONLINE version December 9, 2021

State/State

ES:8 MA 1- HUL ESOS

OPERATOR:	V-F	Petroleum	Inc.

BY:	Sandra	K. Lawlis	Vice Kn	<u>sident</u> (Name and Title of A	uthorized Agent)
-----	--------	-----------	---------	------------------------------------	------------------

Sandra K. Lawlis (Signature of Authorized Agent)

State of TEXAS

§

County of MIDLAND

§

This instrument was acknowledged before me on

2023, by

Sandra K. Lawlis

, as Vice President

of V-F Petroleum Inc., on behalf of same.

Ann Mary Saenz
Notary Public, State of Texas
Notary ID 12572683-8
My Commission Exp. 06-14-2026

My commission expires:

ONLINE version
December 9, 2021

State/State

2023 JUH - 1 MM 8: 23

Lease # and Lessee of Record: <u>E0-192</u>	21-1 & E0-1924-1, ConocoPhillips Company
BY: Ryan D. Owen, A	Horney -in-fact (Name and Title of Authorized Agent)
Ry D. L	(Signature of Authorized Agent)
State of TEXAS § State of TEXAS § County of MIDLAND §	BTR HC
This instrument was acknowledged be 2022 by Pyan D. Owen	, as
same.	of ConocoPhillips Company, on behalf of
Liz Williams Notary Public, State of Texas Notary ID 12921793-4 My Commission Exp. 11-29-2024	My commission expires:

ONLINE version December 9, 2021 State/State

2023 JUH - 1 AM 8: 23

Lease # and Lessee of Record: B0-935-5	XTO Holdings, LLC
Lease # and Lessee of Record: B0-935-5	ger-leming- Nelavare
BY: Angie Repka, Bos. of Attorn	Name and Title of Authorized Agent)
BW Agis B	(Signature of Authorized Agent)
State of TEXAS § County of HARRIS §	
This instrument was acknowledged before	eme on Tanuayus 13th 2023
	Int on January Terminan
by Angie Righta	as Delaware Basis -
	Attocney-in-fact
of XTO Holdings, LLC, on behalf of sar	ne.
CAROLINA LUDALCO	Ben .
CAROLINA HIDALGO Notary Public, State of Texas	14
Comm. Expires 04-12-2026	
Notary ID 12919295-1	
110 to 120 10 200-1	My commission expires:04-12-2026

EXHIBIT A

Attached to and made a part of that Communitization Agreement dated May 1st, 2023, by and between V-F Petroleum, Inc., as Operator, and ConocoPhillips Company, et. al., as Lessees of Record, covering the E/2SW/4 of Section 29 & E/2W/2 of Section 32, T21S-R35E, N.M.P.M., Lea County, New Mexico. Limited in depth to the Bone Spring Formation.

DESCRIPTION OF LEASES COMMITTED:

TRACT NO. 1

Lessor: State of New Mexico

Lessee of Record: ConocoPhillips Company

Serial No. of Lease: E0-1921-1 Date of Lease: June 10th, 1948 Description of Lands Committed:

Township 21 South – Range 35 East, N.M.P.M.

Section 29: E/2SW/4
Lea County, NM

Containing 80.00 Acres More or Less

TRACT NO. 2

Lessor: State of New Mexico

Lessee of Record: XTO Holdings, LLC

Serial No. of Lease: B0-935-5

Date of Lease: November 22nd, 1928

Description of Lands Committed:

Township 21 South – Range 35 East, N.M.P.M.

Section 32: E/2NW/4 Lea County, NM Containing 80.00 Acres More or Less

TRACT NO. 3

Lessor: State of New Mexico

Lessee of Record: ConocoPhillips Company

Serial No. of Lease: E0-1924-1 Date of Lease: June 10th, 1948 Description of Lands Committed:

Township 21 South - Range 35 East, N.M.P.M.

Section 32: E/2SW/4
Lea County, NM
Containing 80.00 Acres More or Less

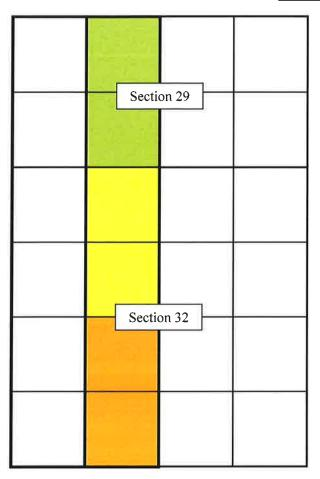
ONLINE version August, 2021

State/State

ES :8 HY 1- HAT EZOZ 1

EXHIBIT A CONT.

LEASE PLAT



Tract 1: State of New Mexico E0-1921-1

Tract 2: State of New Mexico B0-935-5

Tract 3: State of New Mexico E0-1924-1

RECAPITULATION

Tract number	Number of Acres Committed	Percentage of Interest In Communitized Area
No. 1	80.00	33.333333%
No. 2	80.00	33.333333%
No. 3	80.00	33.333334%
TOTALS	240.00	100.00000%

ONLINE version August, 2021

NEW MEXICO STATE LAND OFFICE

CERTIFICATE OF APPROVAL

COMMISSIONER OF PUBLIC LANDS, STATE OF NEW MEXICO

V-F Petroleum Inc.
Cache River 29 32 State Com #203H
Bone Spring
Township: 21 South, Range: 35 East, NMPM
Section 29: W2SE4
Section 32: W2E2

Lea County, New Mexico

There having been presented to the undersigned Commissioner of Public Lands of the State on New Mexico for examination, a Communitization Agreement for the development and operation of acreage which is described within the referenced Agreement dated **August 01, 2023**, which has been executed, or is to be executed by parties owning and holding oil and gas leases and royalty interests in and under the property described, and upon examination of said Agreement, the Commissioner finds:

- (a) That such agreement will tend to promote the conservation of oil and gas and the better utilization of reservoir energy in said area.
- (b) That under the proposed agreement, the State of New Mexico will receive its fair share of the recoverable oil or gas in place under its lands in the area.
- (c) That each beneficiary Institution of the State of New Mexico will receive its fair and equitable share of the recoverable oil and gas under its lands within the area.
- (d) That such agreement is in other respects for the best interests of the State, with respect to state lands.

NOW, THEREFORE, by virtue of the authority conferred upon me under Sections 19-10-45, 19-10-46, 19-10-47, New Mexico Statutes Annotated, 1978 Compilation, I, the undersigned Commissioner of Public Lands of the State of New Mexico, for the purpose of more properly conserving the oil and gas resources of the State, do hereby consent to and approve the said Agreement, and any leases embracing lands of the State of New Mexico within the area shall be and the same are hereby amended to conform with the terms thereof, and shall remain in full force and effect according to the terms and conditions of said Agreement. This approval is subject to all of the provisions of the aforesaid statutes.

IN WITNESS WHEREOF, this Certificate of Approval is executed, with seal affixed, this 18th day of July, 2023.

COMMISSIONER OF PUBLIC LANDS

of the State of New Mexico

NM State Land Office Oil, Gas, & Minerals Division

KNOW ALL PERSONS BY THESE PRESENTS:

STATE/STATE OR STATE/FEE

Revised December 2021

API#: 30-025-51239

COMMUNITIZATION AGREEMENT

ONLINE Version

STATE OF NEW MEXICO) SS)	Well Name: Cache River 29 32 State Com #203H
COUNTY OF LEA)	
THAT THIS ACREEMEN	T Inchich is NOT to	he used for earlier diavide or helium lie entered

THAT THIS AGREEMENT [which is NOT to be used for carbon dioxide or helium] is entered into as of (date before 1st production) <u>August 1st, 2023</u>, by and between the parties subscribing, ratifying or consenting hereto, such parties hereinafter being referred to as "Parties hereto";

WHEREAS, the Commissioner of Public Lands of the State of New Mexico is authorized by the Legislature, as set forth in Sec. 19-10-53, New Mexico Statutes, Annotated, 1978, in the interest of conservation of oil & gas and the prevention of waste to consent to and approve the development or operation of State Trust Lands under agreements made by lessees of oil & gas leases thereon, jointly or severally with other oil & gas lessees of State Trust Lands, or oil and gas lessees or mineral owners of privately owned or fee lands, for the purpose of pooling or communitizing such lands to form a proration unit or portion thereof, or well-spacing unit, pursuant to any order, rule or regulation of the New Mexico Oil Conservation Division of the New Mexico Energy, Minerals and Natural Resources Department where such agreement provides for the allocation of the production of oil or gas from such pools or communitized areas on an acreage or other basis found by the Commissioner of Public Lands to be fair and equitable.

WHEREAS, the parties hereto, own working, royalty, or other leasehold interests or operating rights under the oil and gas leases and lands subject to this agreement, and all such State leases are required to remain in good standing and compliant with State laws, rules & regulations, which leases are more particularly described in the schedule attached hereto, marked Exhibit "A" and made a part hereof, for all purposes; and

WHEREAS, said leases, insofar as they cover the <u>Bone Spring Formation</u> formation or pool as defined by the NMOCD, as further described on Exhibit "A" (hereinafter referred to as "said formation") in and under the land hereinafter described cannot be independently developed and operated in conformity with the well spacing program established for such formation in and under said lands; and

WHEREAS, the parties hereto desire to communitize and pool their respective interests in said leases subject to this agreement for the purpose of developing, operating and producing hydrocarbons in the said formation in and under the land hereinafter described subject to the terms hereof.

ONLINE version December 9, 2021

NOW THEREFORE, in consideration of the premises and the mutual advantages to the parties hereto, it is mutually covenanted and agreed by and between the undersigned as follows:

The lands covered by this agreement (hereinafter referred to as the "communitized area") are described as follows:

Subdivisions: W/2SE/4 and W/2E/2 of Sect(s): 29 & 32 Twp: 21S Rng: 35E, NMPM Lea County, NM

Containing <u>240.00</u> acres, more or less. It is the judgment of the parties hereto that the communitization, pooling and consolidation of the aforesaid land into a single unit for the development and production of hydrocarbons from the said formation in and under said land is necessary and advisable in order to properly develop and produce the hydrocarbons in the said formation beneath the said land in accordance with the well spacing rules of the Oil Conservation Division of the New Mexico Energy, Minerals and Natural Resources Department, and in order to promote the conservation of the hydrocarbons in and that may be produced from said formation in and under said lands, and would be in the public interest;

AND, for the purposes aforesaid, the parties hereto do hereby communitize for proration or spacing purposes only the leases and depths described in Exhibit "A" hereto insofar as they cover hydrocarbons within and that may be produced from the said formation (hereinafter referred to as "communitized substances") beneath the above-described land, into a single communitization, for the development, production, operation and conservation of the hydrocarbons in said formation beneath said lands.

Attached hereto and made a part of this agreement for all purposes, is Exhibit A showing the acreage, depths communitized and ownership (Lessees of Record) of all leases within the communitized area.

- 2. The communitized area shall be developed and operated as an entirety with the understanding and agreement between the parties hereto that all communitized substances produced therefrom shall be allocated among the leases described in Exhibit "A" hereto in the proportion that the number of surface acres covered by each of such leases and included within the communitized area bears to the total number of acres contained in the communitized area.
- 3. Subject to Paragraph 5, the royalties payable on communitized substances allocated to the individual leases and the rentals provided for in said leases shall be determined and paid in the manner and on the basis prescribed in each of said leases. Except as provided for under the terms and provisions of the leases described in Exhibit "A" hereto or as herein provided to the contrary, the payment of rentals under the terms of said leases shall not be affected by this agreement; and except as herein modified and changed or heretofore amended, the oil and gas leases subject to this agreement shall remain in full force and effect as originally issued and amended.

ONLINE version December 9, 2021

- 4. <u>V-F Petroleum Inc.</u> shall be the Operator of the said communitized area and all matters of operation shall be determined and performed by <u>V-F Petroleum Inc.</u>
- 5. The State of New Mexico hereafter is entitled to the right to take in kind its share for the communitized substances allocated to such tract, and Operator shall make deliveries of such royalty share taken in kind in conformity with applicable contracts, laws, and regulations.
- 6. There shall be no obligation upon the parties hereto to offset any well or wells situated on the tracts of land comprising the communitized area, nor shall the Operator be required to measure separately the communitized substances by reason of the diverse ownership of the separate tracts of land comprising the said communitized area; provided, however, that the parties hereto shall not be released from their obligation to protect the communitized area from drainage of communitized substances by wells which may be drilled within offset distance (as that term is defined) of the communitized area.
- 7. The commencement, completion, and continued operation or production of a well or wells of communitized substances on the communitized area shall be considered as the commencement, completion, continued operation or production as to each of the leases described in Exhibit "A" hereto.
- 8. The production of communitized substances and disposal thereof shall be in conformity with the allocations, allotments, and quotas made or fixed by any duly authorized person or regulatory body under applicable Federal or State laws. This agreement shall be subject to all applicable Federal and State laws, executive orders, rules and regulations affecting the performance of the provisions hereof, and no party hereto shall suffer a forfeiture or be liable in damages for failure to comply with any of the provisions of this agreement if compliance is prevented by or if such failure results from compliance with any such laws, orders, rules and regulations.
- 9. This agreement shall be effective as of the date hereinabove written upon execution by the necessary parties, notwithstanding the date of execution, and upon approval by the Commissioner of Public Lands, shall remain in full force and effect for a period of one year from the date hereof and as long thereafter as communitized substances are produced from the communitized area in paying quantities, and so long as all State leases remain in good standing with all State laws, rules, and regulations; provided, that this agreement shall not expire if there is a well capable of producing gas in paying quantities located upon some part of the communitized area, if such a well is shut-in due to the inability of the Operator to obtain a pipeline connection or to market the gas therefrom, and if either: (a) a shut-in royalty has been timely and properly paid pursuant to the provisions of one of the State of New Mexico oil and gas leases covering lands subject to this agreement so as to prevent the expiration of such lease; or (b) each of the State of New Mexico oil and gas leases covering lands subject to this agreement is in its primary term (if a five-year lease), or in its primary or secondary term (if a ten-year lease), or is held by production from another well. Provided further, however, that prior to production in paying quantities from the communitized

ONLINE version December 9, 2021 area, and upon fulfillment of all requirements of the Commissioner of Public Lands with respect to any dry hole or abandoned well drilled upon the communitized area, this agreement may be terminated at any time by mutual agreement of the parties hereto. This agreement shall not terminate upon cessation of production of communitized substances if, within sixty (60) days thereafter, reworking or drilling operations on the communitized area are commenced and are thereafter conducted with reasonable diligence. As to State Trust Lands, written notice of intention to commence such operations shall be filed with the Commissioner of Public Lands within thirty (30) days after the cessation of such production, and a report of the status of such operations shall be made by the Operator to the Commissioner every thirty (30) days, and the cessation of such operations for more than twenty (20) consecutive days shall be considered as an abandonment of such operations as to any lease from the State of New Mexico included in this agreement.

- 10. Operator will furnish the Oil Conservation Division of the New Mexico Energy, Minerals and Natural Resources Department, and the Commissioner of Public Lands of the State of New Mexico, with any and all reports, statements, notices and well logs and records which may be required under the laws and regulations of the State of New Mexico.
- 11. It is agreed between the parties hereto that the Commissioner of Public Lands, or his duly authorized representatives, shall have the right of supervision over all operations under the communitized area to the same extent and degree as provided in the oil and gas leases described in Exhibit "A" hereto and in the applicable oil and gas regulations of the State of New Mexico.
- 12. If any order of the Oil Conservation Division of the New Mexico Energy Minerals and Natural Resources Department, upon which this agreement is predicated or based is in anyway changed or modified, then in such event said agreement is likewise modified to conform thereto.
- 13. This agreement may be executed in any number of counterparts, no one of which needs to be executed by all parties, or may be ratified or consented to by separate instruments, in writing, specifically referring hereto, and shall be binding upon all parties who have executed such a counterpart, ratification or consent hereto with the same force and effect as if all parties had signed the same document.
- 14. This agreement shall be binding upon the parties hereto and shall extend to and be binding upon their respective heirs, executors, administrators, successors and assigns.

IN WITNESS WHEREOF, the parties hereto have executed this agreement as of the day and year first above written.

OPERATOR: V-F Petroleum Inc.

ONLINE version
December 9, 2021

OPERATOR:	V-F	Petroleum	Inc

BY:	Sandra	K. Lawlis	Vico President	(Name and Title of Authorized Agent)
	0.7100	1	11011	Traine and Title of Huthor Zea Higen

Sardia K. Sawlis (Signature of Authorized Agent)

State of TEXAS

§ s

County of MIDLAND

\$ \$

This instrument was acknowledged before me on Horiz

, 202<mark>3</mark>, by

Sandra K. Lawlis

of V-F Petroleum Inc., on behalf of same.

Ann Mary Saenz
Notary Public, State of Texas
Notary ID 12572683-8
My Commission Exp. 06-14-2026

My commission expires:

ONLINE version
December 9, 2021

State/State

2023 JUN - 1 AM 8: 22

Lease # and Lessee of Record: E0-1921-1 & E0-1924-1, ConocoPhillips Company			
BY: Ryan D. Owen, Attorney-In-Fa	(Name and Title of Authorized Agent)		
Ry D. 4	(Signature of Authorized Agent)		
State of TEXAS §			
County of MIDLAND §			
This instrument was acknowledged	before me on April 13th		
202 5 , by <u>Ryan D. Owen</u>	, as		
Attorney-In-Fact	of ConocoPhillips Company, on behalf of		
same.			
	maill Tr		
MARIBEL S. TORRES My Notary ID # 128111746 Expires March 11, 2026	My commission expires: 3/11/2024		

2023 JUN - 1 AM 8: 22

Lease # and Lessee of Record: VC-0600-1, Permian Resources Operating, LLC
BY: Patrick Gredwin - VP gland (Name and Title of Authorized Agent)
(Signature of Authorized Agent)
State of Texas § County of Midland §
This instrument was acknowledged before me on April 13 2023 by Patrick Godwin, as Vice President & Lond of Permian Resources Operating, LLC, on behalf of same.
My commission expires: 5-29-2026

2023 JUN - 1 AM 8: 22

EXHIBIT A

Attached to and made a part of that Communitization Agreement dated August 1st, 2023, by and between V-F Petroleum, Inc., as Operator, and ConocoPhillips Company, et. al., as Lessees of Record, covering the W/2SE/4 of Section 29 & W/2E/2 of Section 32, T21S-R35E, N.M.P.M., Lea County, New Mexico. Limited in depth to the Bone Spring Formation.

DESCRIPTION OF LEASES COMMITTED:

TRACT NO. 1

Lessor: State of New Mexico

Lessee of Record: ConocoPhillips Company

Serial No. of Lease: E0-1921-1 Date of Lease: June 10th, 1948 Description of Lands Committed:

Township 21 South – Range 35 East, N.M.P.M.

Section 29: W/2SE/4 Lea County, NM Containing 80.00 Acres More or Less

TRACT NO. 2

Lessor: State of New Mexico

Lessee of Record: ConocoPhillips Company

Serial No. of Lease: E0-1924-1 Date of Lease: June 10th, 1948 Description of Lands Committed:

Township 21 South – Range 35 East, N.M.P.M.

Section 32: W/2NE/4 Lea County, NM Containing 80.00 Acres More or Less

TRACT NO. 3

Lessor: State of New Mexico

Lessee of Record: Permian Resources Operating, LLC

Serial No. of Lease: VC-600-1 Date of Lease: March 1, 2019 Description of Lands Committed:

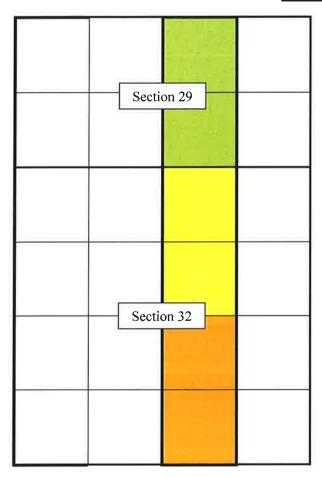
Township 21 South – Range 35 East, N.M.P.M.

Section 32: W/2SE/4 Lea County, NM Containing 80.00 Acres More or Less

ONLINE version August, 2021

EXHIBIT A CONT.

LEASE PLAT



Tract 1: State of New Mexico
B0-1921-1

Tract 2: State of New Mexico
E0-1924-1

Tract 3: State of New Mexico
VC-600-1

RECAPITULATION

Tract number	Number of Acres Committed	Percentage of Interest In Communitized Area (Must equal 100%)	
No. 1	80.00	33.333334%	
No. 2	80.00	33.333333%	
No. 3	80.00	33.333333%	
TOTALS	240.00	100.00000%	

ONLINE version August, 2021

NEW MEXICO STATE LAND OFFICE

CERTIFICATE OF APPROVAL

COMMISSIONER OF PUBLIC LANDS, STATE OF NEW MEXICO

V-F Petroleum Inc.
Cache River 29 32 State Com #204H
Bone Spring
Township: 21 South, Range: 35 East, NMPM
Section 29: E2SE4
Section 32: E2E2

Lea County, New Mexico

There having been presented to the undersigned Commissioner of Public Lands of the State on New Mexico for examination, a Communitization Agreement for the development and operation of acreage which is described within the referenced Agreement dated **August 01, 2023**, which has been executed, or is to be executed by parties owning and holding oil and gas leases and royalty interests in and under the property described, and upon examination of said Agreement, the Commissioner finds:

- (a) That such agreement will tend to promote the conservation of oil and gas and the better utilization of reservoir energy in said area.
- (b) That under the proposed agreement, the State of New Mexico will receive its fair share of the recoverable oil or gas in place under its lands in the area.
- (c) That each beneficiary Institution of the State of New Mexico will receive its fair and equitable share of the recoverable oil and gas under its lands within the area.
- (d) That such agreement is in other respects for the best interests of the State, with respect to state lands.

NOW, THEREFORE, by virtue of the authority conferred upon me under Sections 19-10-45, 19-10-46, 19-10-47, New Mexico Statutes Annotated, 1978 Compilation, I, the undersigned Commissioner of Public Lands of the State of New Mexico, for the purpose of more properly conserving the oil and gas resources of the State, do hereby consent to and approve the said Agreement, and any leases embracing lands of the State of New Mexico within the area shall be and the same are hereby amended to conform with the terms thereof, and shall remain in full force and effect according to the terms and conditions of said Agreement. This approval is subject to all of the provisions of the aforesaid statutes.

IN WITNESS WHEREOF, this Certificate of Approval is executed, with seal affixed, this 24th day of July, 2023.

OMMISSIONER OF PUBLIC LANDS

of the State of New Mexico

NM State Land Office Oil, Gas, & Minerals Division

KNOW ALL PERSONS BY THESE PRESENTS:

STATE/STATE OR STATE/FEE

Revised December 2021

API#: 30-025-51249

COMMUNITIZATION AGREEMENT

ONLINE Version

STATE OF NEW MEXICO) SS)	Well Name: Cache River 29 32 State Com #204H
COUNTY OF LEA)	

THAT THIS AGREEMENT [which is NOT to be used for carbon dioxide or helium] is entered into as of (date before 1st production) <u>August 1st, 2023</u>, by and between the parties subscribing, ratifying or consenting hereto, such parties hereinafter being referred to as "Parties hereto";

WHEREAS, the Commissioner of Public Lands of the State of New Mexico is authorized by the Legislature, as set forth in Sec. 19-10-53, New Mexico Statutes, Annotated, 1978, in the interest of conservation of oil & gas and the prevention of waste to consent to and approve the development or operation of State Trust Lands under agreements made by lessees of oil & gas leases thereon, jointly or severally with other oil & gas lessees of State Trust Lands, or oil and gas lessees or mineral owners of privately owned or fee lands, for the purpose of pooling or communitizing such lands to form a proration unit or portion thereof, or well-spacing unit, pursuant to any order, rule or regulation of the New Mexico Oil Conservation Division of the New Mexico Energy, Minerals and Natural Resources Department where such agreement provides for the allocation of the production of oil or gas from such pools or communitized areas on an acreage or other basis found by the Commissioner of Public Lands to be fair and equitable.

WHEREAS, the parties hereto, own working, royalty, or other leasehold interests or operating rights under the oil and gas leases and lands subject to this agreement, and all such State leases are required to remain in good standing and compliant with State laws, rules & regulations, which leases are more particularly described in the schedule attached hereto, marked Exhibit "A" and made a part hereof, for all purposes; and

WHEREAS, said leases, insofar as they cover the <u>Bone Spring Formation</u> formation or pool as defined by the NMOCD, as further described on Exhibit "A" (hereinafter referred to as "said formation") in and under the land hereinafter described cannot be independently developed and operated in conformity with the well spacing program established for such formation in and under said lands; and

WHEREAS, the parties hereto desire to communitize and pool their respective interests in said leases subject to this agreement for the purpose of developing, operating and producing hydrocarbons in the said formation in and under the land hereinafter described subject to the terms hereof.

ONLINE version December 9, 2021

NOW THEREFORE, in consideration of the premises and the mutual advantages to the parties hereto, it is mutually covenanted and agreed by and between the undersigned as follows:

1. The lands covered by this agreement (hereinafter referred to as the "communitized area") are described as follows:

Subdivisions: E/2SE/4 and E/2E/2 of Sect(s): 29 & 32 Twp: 21S Rng: 35E, NMPM Lea County, NM

Containing <u>240.00</u> acres, more or less. It is the judgment of the parties hereto that the communitization, pooling and consolidation of the aforesaid land into a single unit for the development and production of hydrocarbons from the said formation in and under said land is necessary and advisable in order to properly develop and produce the hydrocarbons in the said formation beneath the said land in accordance with the well spacing rules of the Oil Conservation Division of the New Mexico Energy, Minerals and Natural Resources Department, and in order to promote the conservation of the hydrocarbons in and that may be produced from said formation in and under said lands, and would be in the public interest;

AND, for the purposes aforesaid, the parties hereto do hereby communitize for proration or spacing purposes only the leases and depths described in Exhibit "A" hereto insofar as they cover hydrocarbons within and that may be produced from the said formation (hereinafter referred to as "communitized substances") beneath the above-described land, into a single communitization, for the development, production, operation and conservation of the hydrocarbons in said formation beneath said lands.

Attached hereto and made a part of this agreement for all purposes, is Exhibit A showing the acreage, depths communitized and ownership (Lessees of Record) of all leases within the communitized area.

- 2. The communitized area shall be developed and operated as an entirety with the understanding and agreement between the parties hereto that all communitized substances produced therefrom shall be allocated among the leases described in Exhibit "A" hereto in the proportion that the number of surface acres covered by each of such leases and included within the communitized area bears to the total number of acres contained in the communitized area.
- 3. Subject to Paragraph 5, the royalties payable on communitized substances allocated to the individual leases and the rentals provided for in said leases shall be determined and paid in the manner and on the basis prescribed in each of said leases. Except as provided for under the terms and provisions of the leases described in Exhibit "A" hereto or as herein provided to the contrary, the payment of rentals under the terms of said leases shall not be affected by this agreement; and except as herein modified and changed or heretofore amended, the oil and gas leases subject to this agreement shall remain in full force and effect as originally issued and amended.

ONLINE version December 9, 2021

- 4. <u>V-F Petroleum Inc.</u> shall be the Operator of the said communitized area and all matters of operation shall be determined and performed by <u>V-F Petroleum Inc.</u>
- 5. The State of New Mexico hereafter is entitled to the right to take in kind its share for the communitized substances allocated to such tract, and Operator shall make deliveries of such royalty share taken in kind in conformity with applicable contracts, laws, and regulations.
- 6. There shall be no obligation upon the parties hereto to offset any well or wells situated on the tracts of land comprising the communitized area, nor shall the Operator be required to measure separately the communitized substances by reason of the diverse ownership of the separate tracts of land comprising the said communitized area; provided, however, that the parties hereto shall not be released from their obligation to protect the communitized area from drainage of communitized substances by wells which may be drilled within offset distance (as that term is defined) of the communitized area.
- 7. The commencement, completion, and continued operation or production of a well or wells of communitized substances on the communitized area shall be considered as the commencement, completion, continued operation or production as to each of the leases described in Exhibit "A" hereto.
- 8. The production of communitized substances and disposal thereof shall be in conformity with the allocations, allotments, and quotas made or fixed by any duly authorized person or regulatory body under applicable Federal or State laws. This agreement shall be subject to all applicable Federal and State laws, executive orders, rules and regulations affecting the performance of the provisions hereof, and no party hereto shall suffer a forfeiture or be liable in damages for failure to comply with any of the provisions of this agreement if compliance is prevented by or if such failure results from compliance with any such laws, orders, rules and regulations.
- 9. This agreement shall be effective as of the date hereinabove written upon execution by the necessary parties, notwithstanding the date of execution, and upon approval by the Commissioner of Public Lands, shall remain in full force and effect for a period of one year from the date hereof and as long thereafter as communitized substances are produced from the communitized area in paying quantities, and so long as all State leases remain in good standing with all State laws, rules, and regulations; provided, that this agreement shall not expire if there is a well capable of producing gas in paying quantities located upon some part of the communitized area, if such a well is shut-in due to the inability of the Operator to obtain a pipeline connection or to market the gas therefrom, and if either: (a) a shut-in royalty has been timely and properly paid pursuant to the provisions of one of the State of New Mexico oil and gas leases covering lands subject to this agreement so as to prevent the expiration of such lease; or (b) each of the State of New Mexico oil and gas leases covering lands subject to this agreement is in its primary term (if a five-year lease), or in its primary or secondary term (if a ten-year lease), or is held by production from another well. Provided further, however, that prior to production in paying quantities from the communitized

ONLINE version December 9, 2021

area, and upon fulfillment of all requirements of the Commissioner of Public Lands with respect to any dry hole or abandoned well drilled upon the communitized area, this agreement may be terminated at any time by mutual agreement of the parties hereto. This agreement shall not terminate upon cessation of production of communitized substances if, within sixty (60) days thereafter, reworking or drilling operations on the communitized area are commenced and are thereafter conducted with reasonable diligence. As to State Trust Lands, written notice of intention to commence such operations shall be filed with the Commissioner of Public Lands within thirty (30) days after the cessation of such production, and a report of the status of such operations shall be made by the Operator to the Commissioner every thirty (30) days, and the cessation of such operations for more than twenty (20) consecutive days shall be considered as an abandonment of such operations as to any lease from the State of New Mexico included in this agreement.

- 10. Operator will furnish the Oil Conservation Division of the New Mexico Energy, Minerals and Natural Resources Department, and the Commissioner of Public Lands of the State of New Mexico, with any and all reports, statements, notices and well logs and records which may be required under the laws and regulations of the State of New Mexico.
- 11. It is agreed between the parties hereto that the Commissioner of Public Lands, or his duly authorized representatives, shall have the right of supervision over all operations under the communitized area to the same extent and degree as provided in the oil and gas leases described in Exhibit "A" hereto and in the applicable oil and gas regulations of the State of New Mexico.
- 12. If any order of the Oil Conservation Division of the New Mexico Energy Minerals and Natural Resources Department, upon which this agreement is predicated or based is in anyway changed or modified, then in such event said agreement is likewise modified to conform thereto.
- 13. This agreement may be executed in any number of counterparts, no one of which needs to be executed by all parties, or may be ratified or consented to by separate instruments, in writing, specifically referring hereto, and shall be binding upon all parties who have executed such a counterpart, ratification or consent hereto with the same force and effect as if all parties had signed the same document.
- 14. This agreement shall be binding upon the parties hereto and shall extend to and be binding upon their respective heirs, executors, administrators, successors and assigns.

IN WITNESS WHEREOF, the parties hereto have executed this agreement as of the day and year first above written.

OPERATOR: V-F Petroleum Inc.

|--|

BY: Sandra K. Lawlis, Vice Resident (Name and Title of Authorized Agent)

Sandra K. Kawlin (Signature of Authorized Agent)

State of TEXAS

§

County of MIDLAND

§

This instrument was acknowledged before me on

_, 202**3** t

Sandra K. Lawlis

, as VICE President

of V-F Petroleum Inc., on behalf of same.

Ann Mary Saenz
Notary Public, State of Texas
Notary ID 12572683-8
My Commission Exp. 06-14-2026

My commission expires:

ONLINE version December 9, 2021

Lease # and Lessee of Record: E0-1921-1 & E0-1924-1, ConocoPhillips Company

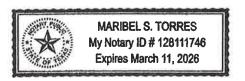
BY: Ryan D. Owen, Attorney-In-Fact (Name and Title of Authorized Agent)

RSI). <u></u>	(Signature of Authorized Ag	gent)
0		JH	
State of TEXAS	§		

County of MIDLAND

This instrument was acknowledged before me on April 13th

2023 by Ryan D. Owen, as Attorney-In-Fact of **ConocoPhillips Company**, on behalf of same.



My commission expires: 3/11/2026

EXHIBIT A

Attached to and made a part of that Communitization Agreement dated August 1st, 2023, by and between V-F Petroleum Inc., as Operator, and ConocoPhillips Company, as Lessee of Record, covering the E/2SE/4 of Section 29 & E/2E/2 of Section 32, T21S-R35E, N.M.P.M., Lea County, New Mexico. Limited in depth to the Bone Spring Formation.

DESCRIPTION OF LEASES COMMITTED:

TRACT NO. 1

Lessor: State of New Mexico

Lessee of Record: ConocoPhillips Company

Serial No. of Lease: E0-1921-1 Date of Lease: June 10th, 1948 Description of Lands Committed:

Township 21 South – Range 35 East, N.M.P.M.

Section 29: E/2SE/4 Lea County, NM Containing 80.00 Acres More or Less

TRACT NO. 2

Lessor: State of New Mexico

Lessee of Record: ConocoPhillips Company

Serial No. of Lease: E0-1924-1

Date of Lease: June 10th, 1948

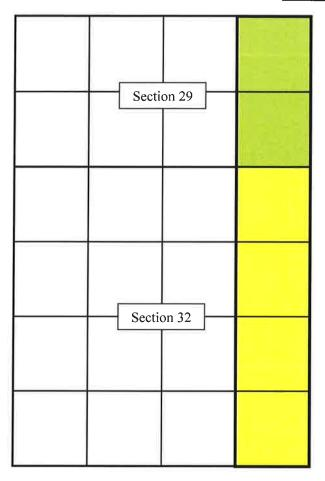
Description of Lands Committed:

Township 21 South – Range 35 East, N.M.P.M.

Section 32: E/2E/2 Lea County, NM Containing 160.00 Acres More or Less

EXHIBIT A CONT.

LEASE PLAT



Tract 1: State of New Mexico E0-1921-1

Tract 2: State of New Mexico E0-1924-1

RECAPITULATION

Tract number	Number of Acres Committed	Percentage of Interest In Communitized Area (Must equal 100%)	
No. 1	80.00	33.333334%	
No. 2	160.00	66.666666%	
TOTALS	240.00	100.000000%	

ONLINE version August, 2021

ADDR1	ADDR2	ADDR3	ADDR4	ADDR5
Fuel Products, Inc.	P.O. Box 1889	Midland	TX	79702
Gahr Energy Company	P.O. Box 1889	Midland	TX	79702
Mid-Western Energy, LLC	P.O. Box 1889	Midland	TX	79702
Michael Christopher Finseth	P.O. Box 7453	Fort Lauderdale	FL	33338
COG Operating LLC	600 W. Illinois Avenue	Midland	TX	79701
HFLP E&P, LLC	P.O. Box 8122	Midland	TX	79708
Legacy Reserves Operating LP	1400 16th Street, Suite 510	Denver	CO	80202
The Ninety-Six Corporation	223 West Wall Street, Suite 700	Midland	TX	79701
Rutter & Wilbanks	P.O. Box 3186	Midland	TX	79702
BEXP II Alpha, LLC	5914 W. Courtman Dr. Suite 200	Austin	TX	78730
BEXP II Omega, LLC	5914 W. Courtman Dr. Suite 200	Austin	TX	78730
Permian Resources Operating, LLC	300 N. Marienfeld Street, Suite 1000	Midland	TX	79701
ConocoPhillips Company	600 W. Illinois Avenue	Midland	TX	79701
Burlington Resources Oil & Gas LP	600 W. Illinois Avenue	Midland	TX	79701
Colgate Royalties, LP	300 N. Marienfeld Street, Suite 1000	Midland	TX	79701
XTO Holdings, LLC	22777 Springwoods Village PKWY	Spring	TX	77389



Paula M. Vance Associate Phone (505) 988-4421 Fax (505) 819-5579 pmvance@hollandhart.com

September 15, 2023

<u>CERTIFIED MAIL</u> RETURN RECEIPT REQUESTED

TO: ALL AFFECTED PARTIES

Re: Application of V-F Petroleum Inc. for administrative approval to surface commingle (lease) oil and gas production from spacing units comprised of the S/2 of Section 29 and all of Section 32, Township 21 South, Range 35 East, NMPM, Lea County, New Mexico (the "Lands")

Ladies and Gentlemen:

Enclosed is a copy of the above-referenced application, which was filed with the New Mexico Oil Conservation Division on this date. Any objection to this application must be filed in writing within twenty days from the date the Division receives the application at the Division's Santa Fe office located at 1220 South St. Francis Drive, Santa Fe, New Mexico, 87505. If no objection is received within this twenty-day period, this application may be approved administratively by the Division.

If you have any questions about this application, please contact the following:

Ryan Curry V-F Petroleum Inc. (432) 683-3344 Ryan@VFPetroleum.com

Sincerely,

Paula M. Vance

ATTORNEY FOR V-F PETROLEUM INC.

Received by OCD: 9/18/2023 3:49:11 PM

V-F Petroleum Inc.- Cache River Commingling Postal Delivery Report

TrackingNo	ToName	DeliveryAddress	City	State	Zip	USPS_Status
9414811898765413392869	Fuel Products Inc	PO Box 1889	Midland	TX	79702-1889	Your item arrived at our DENVER CO DISTRIBUTION CENTER origin facility on September 16, 2023 at 4:58 pm. The item is currently in transit to the destination
						Your item arrived at our DENVER CO DISTRIBUTION CENTER origin facility on September 16, 2023 at 4:58 pm. The item is currently in transit to the
9414811898765413392807	Gahr Energy Company	PO Box 1889	Midland	TX	79702-1889	
04440440075544000000		20.0 4000			70702 4000	Your item arrived at our DENVER CO DISTRIBUTION CENTER origin facility on September 16, 2023 at 4:58 pm. The item is currently in transit to the
9414811898765413392890	Mid-Western Energy, LLC	PO Box 1889	Midland	TX	79702-1889	Your item arrived at our DENVER CO DISTRIBUTION
9414811898765413392845	Michael Christopher Finseth	PO Box 7453	Fort Lauderdale	FL	33338-7453	CENTER origin facility on September 16, 2023 at 4:58 pm. The item is currently in transit to the
9414811898765413392883	COG Operating LLC	600 W Illinois Ave	Midland	TX	79701-4882	Your item arrived at our DENVER CO DISTRIBUTION CENTER origin facility on September 16, 2023 at 4:58 pm. The item is currently in transit to the destination.
9414811898765413392876	HFLP E&P, LLC	PO Box 8122	Midland	TX	79708-8122	Your item arrived at our DENVER CO DISTRIBUTION CENTER origin facility on September 16, 2023 at 4:58 pm. The item is currently in transit to the destination.
	Legacy Reserves Operating LP	1400 16th St Ste 510	Denver	со	80202-1471	Your item arrived at our USPS facility in DENVER CO DISTRIBUTION CENTER on September 16, 2023 at 4:58 pm. The item is currently in transit to the
		223 W Wall St Ste 700	Midland	TX	79701-4695	Your item arrived at our DENVER CO DISTRIBUTION CENTER origin facility on September 16, 2023 at 4:58 pm. The item is currently in transit to the
9414811898765413392760	THE MINELY-SIX COLPUTATION	223 W Wdii St Ste /UU	IVIIUIAIIU	17	73701-4095	Your item arrived at our DENVER CO DISTRIBUTION CENTER origin facility on September 16, 2023 at 4:58 pm. The item is currently in transit to the
9414811898765413392708	Rutter & Wilbanks	PO Box 3186	Midland	TX	79702-3186	destination.
9414811898765413392791	BEXP II Alpha, LLC	5914 W. Courtman Dr. Suite 200	Austin	TX	78730	Your item arrived at our DENVER CO DISTRIBUTION CENTER origin facility on September 16, 2023 at 4:58 pm. The item is currently in transit to the destination.
0.4404400755440300755					70-00	Your item arrived at our DENVER CO DISTRIBUTION CENTER origin facility on September 16, 2023 at 4:58 pm. The item is currently in transit to the
9414811898765413392746	BEAP II Omega, LLC	5914 W. Courtman Dr. Suite 200	Austin	TX	/8/30	destination.

Received by OCD: 9/18/2023 3:49:11 PM

V-F Petroleum - Cache River Commingling Postal Delivery Report

						Your item arrived at our DENVER CO DISTRIBUTION CENTER origin facility on September 16, 2023 at 4:58
						pm. The item is currently in transit to the
0/1/911909765/1220279/	Permian Resources Operating, LLC	300 N Marienfeld St Ste 1000	Midland	TX	79701-4688	
9414811898703413392784	remian Resources Operating, LLC	300 N Marierifeid 3t 3te 1000	Iviiuiaiiu	17	73701-4088	Your item arrived at our DENVER CO DISTRIBUTION
						CENTER origin facility on September 16, 2023 at 4:58
						pm. The item is currently in transit to the
9414811898765413392739	ConocoPhillips Company	600 W Illinois Ave	Midland	TX	79701-4882	destination.
						Your item arrived at our DENVER CO DISTRIBUTION
						CENTER origin facility on September 16, 2023 at 4:58
						pm. The item is currently in transit to the
9414811898765413392777	Burlington Resources Oil & Gas LP	600 W Illinois Ave	Midland	TX	79701-4882	destination.
						Your item arrived at our DENVER CO DISTRIBUTION
						CENTER origin facility on September 16, 2023 at 4:58
						pm. The item is currently in transit to the
9414811898765413392951	Colgate Royalties, LP	300 N Marienfeld St Ste 1000	Midland	TX	79701-4688	destination.
						Your item arrived at our DENVER CO DISTRIBUTION
						CENTER origin facility on September 16, 2023 at 4:58
						pm. The item is currently in transit to the
9414811898765413392968	XTO Holdings, LLC	22777 Springwoods Village Pkwy	Spring	TX	77389-1425	destination.

From: McClure, Dean, EMNRD on behalf of Engineer, OCD, EMNRD

To: Paula M. Vance

Cc: McClure, Dean, EMNRD; Kautz, Paul, EMNRD; Wrinkle, Justin, EMNRD; Powell, Brandon, EMNRD; Lamkin, Baylen L.

Subject: Approved Administrative Order CTB-1105

Date: Friday, January 5, 2024 2:57:51 PM

Attachments: CTB1105 Order.pdf

NMOCD has issued Administrative Order CTB-1105 which authorizes V-F Petroleum, Inc. (24010) to surface commingle or off-lease measure, as applicable, the following wells:

Well API	Well Name	UL or Q/Q	S-T-R	Pool	
30-025-51023	Cache River 29 32 State Com	W/2 SW/4	29-21S-35E	98136	
30-025-51025	#201H	W/2 W/2	32-21S-35E	98130	
30-025-51025	Cache River 29 32 State Com	W/2 SW/4	29-21S-35E	98136	
30-025-51025	#301H	W/2 W/2	32-21S-35E	98130	
30-025-51024	Cache River 29 32 State Com	E/2 SW/4	29-21S-35E	00126	
30-025-51024	#202H	E/2 W/2	32-21S-35E	98136	
30-025-51026	Cache River 29 32 State Com	E/2 SW/4	29-21S-35E	98136	
30-025-51020	#302H	E/2 W/2	32-21S-35E	98130	
30-025-51239	Cache River 29 32 State Com	W/2 SE/4	29-21S-35E	98136	
30-025-31239	#203H	W/2 E/2	32-21S-35E	90130	
30-025-51250	Cache River 29 32 State Com	W/2 SE/4	29-21S-35E	98136	
	#303H	W/2 E/2	32-21S-35E	98130	
30-025-51249	Cache River 29 32 State Com	E/2 SE/4	29-21S-35E	98136	
30-025-31249	#204H	E/2 E/2	32-21S-35E	70130	
20 025 51251	Cache River 29 32 State Com	E/2 SE/4	29-21S-35E	00126	
30-025-51251	#304H	E/2 E/2	32-21S-35E	98136	

The administrative order is attached to this email and can also be found online at OCD Imaging.

Please review the content of the order to ensure you are familiar with the authorities granted and any conditions of approval. If you have any questions regarding this matter, please contact me.

Dean McClure
Petroleum Engineer, Oil Conservation Division
New Mexico Energy, Minerals and Natural Resources Department
(505) 469-8211

From: Thompson, Joseph A.

To: Paula M. Vance
Cc: Lamkin, Baylen L.

Subject: RE: V-F Petroleum Commingling Application

Date: Wednesday, September 20, 2023 8:16:00 AM

Attachments: <u>image001.jpq</u>

image004.jpg image014.png image003.jpg image005.jpg image008.jpg image009.jpg image012.jpg image015.jpg

External Email

Paula,

Thank you for stopping by, it was a great to meet you. Yes, V-F Petroleum's Cache River Commingling application has been received.

Please let me know if you have any further questions.

Regards,

Joseph Thompson

Petroleum Specialist Advanced
Petroleum Engineer
Oil, Gas and Minerals Division
505.827.5750
New Mexico State Land Office
310 Old Santa Fe Trail
P.O. Box 1148
Santa Fe, NM 87504-1148
jthompson@slo.state.nm.us

.....

nmstatelands.org

CONFIDENTIALITY NOTICE - This e-mail transmission, including all documents, files, or previous e-mail messages attached hereto, may contain confidential and/or legally privileged information. If you are not the intended recipient, or a person responsible for delivering it to the intended recipient, you are hereby notified that you must not read this transmission and that any disclosure, copying, printing, distribution, or use of any of the information contained in and/or attached to this transmission is STRICTLY PROHIBITED. If you have received this transmission in error, please immediately notify the sender and delete the original transmission and its attachments without reading or saving in any manner. Thank you.

From: Paula M. Vance <PMVance@hollandhart.com>

Sent: Tuesday, September 19, 2023 10:30 AM

To: Thompson, Joseph A. <jthompson@slo.state.nm.us>

Cc: Lamkin, Baylen L. <blamkin@slo.state.nm.us>

Subject: [EXTERNAL] RE: V-F Petroleum Commingling Application

Joseph,

Great, meeting you! Just following-up to confirm that SLO received V-F Petroleum's Cache River Commingling Application. If you can respond, it would be appreciated and I'll forward that to Dean at OCD. Thanks.

Paula Vance

Associate, Holland & Hart LLP

pmvance@hollandhart.com | T: (505) 954-7286 | M: (337) 280-9055

CONFIDENTIALITY NOTICE: This message is confidential and may be privileged. If you believe that this email has been sent to you in error, please reply to the sender that you received the message in error; then please delete this email.

From: Thompson, Joseph A. < ithompson@slo.state.nm.us>

Sent: Tuesday, September 19, 2023 8:55 AM **To:** Paula M. Vance < PMVance@hollandhart.com **Subject:** RE: V-F Petroleum Commingling Application

External Email

Good morning Paula,

I am available anytime before noon and after 1 pm.

Regards,

Joseph Thompson

Petroleum Specialist Advanced
Petroleum Engineer
Oil, Gas and Minerals Division
505.827.5750
New Mexico State Land Office
310 Old Santa Fe Trail
P.O. Box 1148
Santa Fe, NM 87504-1148
jthompson@slo.state.nm.us
nmstatelands.org

CONFIDENTIALITY NOTICE - This e-mail transmission, including all documents, files, or previous e-mail messages attached hereto, may contain confidential and/or legally privileged information. If you are not the intended recipient, or a person responsible for delivering it to the intended recipient, you are hereby notified that you must not read this transmission and that any disclosure, copying, printing, distribution, or use of any of the information contained in and/or attached to this transmission is STRICTLY PROHIBITED. If you have received this transmission in error, please immediately notify the sender and delete the original transmission and its attachments without reading or saving in any manner. Thank you.

From: Paula M. Vance < PMVance@hollandhart.com >

Sent: Tuesday, September 19, 2023 8:36 AM

To: Thompson, Joseph A. < ithompson@slo.state.nm.us>

Subject: [EXTERNAL] RE: V-F Petroleum Commingling Application

Joseph,

Good morning. Let me know what time works best for you. I have a call at 9 am but I'm open other than that. Thanks!

Paula Vance

Associate, Holland & Hart LLP

pmvance@hollandhart.com | T: (505) 954-7286 | M: (337) 280-9055

CONFIDENTIALITY NOTICE: This message is confidential and may be privileged. If you believe that this email has been sent to you in error, please reply to the sender that you received the message in error; then please delete this email.

From: Lamkin, Baylen L. < blamkin@slo.state.nm.us>

Sent: Tuesday, September 19, 2023 8:35 AM **To:** Paula M. Vance < PMVance@hollandhart.com

Cc: Thompson, Joseph A. <<u>jthompson@slo.state.nm.us</u>> **Subject:** RE: V-F Petroleum Commingling Application

External Email

Joseph is at the office and will be available to accept the application. I have copied him so that you can coordinate a time that works best.

Baylen

From: Paula M. Vance [mailto:PMVance@hollandhart.com]

Sent: Tuesday, September 19, 2023 8:31 AM **To:** Lamkin, Baylen L. < <u>blamkin@slo.state.nm.us</u>>

Subject: [EXTERNAL] RE: V-F Petroleum Commingling Application

Baylen,

That sounds great. Please let me know if they are available and I'll swing by and drop it off. Thanks!

Paula Vance

Associate, Holland & Hart LLP

pmvance@hollandhart.com | T: (505) 954-7286 | M: (337) 280-9055

CONFIDENTIALITY NOTICE: This message is confidential and may be privileged. If you believe that this email has been sent to you in error, please reply to the sender that you received the message in error; then please delete this email.

From: Lamkin, Baylen L. < blamkin@slo.state.nm.us>

Sent: Tuesday, September 19, 2023 8:28 AM

To: Paula M. Vance < PMVance@hollandhart.com **Subject:** RE: V-F Petroleum Commingling Application

External Email

Good morning Paula,

I am working from home today, but I can see if Joseph or Pete are there to receive the application.

Kind regards,

Baylen Lamkin, MBA

Petroleum Specialist Supervisor
Petroleum Engineer
Oil, Gas and Minerals Division
Office 505.827.6628
Cell 505.231.0420
New Mexico State Land Office
310 Old Santa Fe Trail
P.O. Box 1148
Santa Fe, NM 87504-1148
blamkin@slo.state.nm.us
nmstatelands.org
@NMLandOffice

CONFIDENTIALITY NOTICE - This e-mail transmission, including all documents, files, or previous e-mail messages attached hereto, may contain confidential and/or legally privileged information. If you are not the intended recipient, or a person responsible for delivering it to the intended recipient, you are hereby notified that you must not read this transmission and that any disclosure, copying, printing, distribution, or use of any of the information contained in and/or attached to this transmission is STRICTLY PROHIBITED. If you have received this transmission in error, please immediately notify the sender and delete the original transmission and its attachments without reading or saving in any manner. Thank you.

From: Paula M. Vance [mailto:PMVance@hollandhart.com]

Sent: Tuesday, September 19, 2023 8:25 AM **To:** Lamkin, Baylen L. < <u>blamkin@slo.state.nm.us</u>>

Subject: [EXTERNAL] V-F Petroleum Commingling Application

Baylen,

Are you around the SLO building today? I need to file a commingling application and I figured I would see if you were available to meeting in-person. Thanks. Also, with this application since we are filing with the SLO, I figured I would just request an email confirmation of receipt from your end for purposes of notice (and just send that to Dean). Trying to avoid sending multiple copies of the application.

Thanks!

Holland & Hart

Paula Vance



Associate

HOLLAND & HART LLP

110 North Guadalupe Street, Suite 1, Santa Fe, NM 87501

pmvance@hollandhart.com | T: (505) 954-7286 | M: (337) 280-9055

CONFIDENTIALITY NOTICE: This message is confidential and may be privileged. If you believe that this email has been sent to you in error, please reply to the sender that you received the message in error; then please delete this email.

Affidavit of Publication

STATE OF NEW MEXICO COUNTY OF LEA

I, Daniel Russell, Publisher of the Hobbs News-Sun, a newspaper published at Hobbs, New Mexico, solemnly swear that the clipping attached hereto was published in the regular and entire issue of said newspaper, and not a supplement thereof for a period of 1 issue(s).

> Beginning with the issue dated September 21, 2023 and ending with the issue dated September 21, 2023.

Publisher

Sworn and subscribed to before me this 21st day of September 2023.

Business Manager

My commission expires January 29, 2027

(Seal)

STATE OF NEW MEXICO
NOTARY PUBLIC
GUSSIE RUTH BLACK
COMMISSION # 1087526
COMMISSION EXPIRES 01/29/2027

This newspaper is duly qualified to publish legal notices or advertisements within the meaning of Section 3, Chapter 167, Laws of 1937 and payment of fees for said publication has been made.

LEGAL NOTICE September 21, 2023

To: All affected parties, including: Fuel Products, Inc.; Gahr Energy Company; Mid-Western Energy, LLC; Michael Christopher Finseth; COG Operating LLC; HFLP E&P, LLC; Legacy Reserves Operating LP; The Ninety-Six Corporation; Rutter & Wilbanks; BEXP II Alpha, LLC; BEXP II Omega, LLC; Permian Resources Operating, LLC; ConocoPhillips Company; Burlington Resources Oil & Gas LP; Colgate Royalties, LP; XTO Holdings, LLC, and New Mexico State Land Office.

Application of V-F Petroleum Inc. for administrative approval to surface commingle (lease) oil and gas production from spacing units comprised of the S/2 of Section 29 and all of Section 32, Township 21 South, Range 35 East, NMPM, Lea County, New Mexico (the "Lands"). V-F Petroleum Inc. (OGRID No. 24010), pursuant to 19.15.12.10 NMAC, seeks administrative approval to surface commingle (lease) diversely owned oil and gas production at the Cache River Tank Battery insofar as all existing and future infill wells drilled in the following spacing units:

(a) The 240-acre spacing unit comprised of the W/2 SW/4 of Section 29 and the W/2 W/2 of Section 32, in the WC-025 G-07 S223505N; Bone Spring (98136) – currently dedicated to the Cache River 29 32 State Com #201H (API. No. 30-025-51023) and Cache River 29 32 State Com #301H (API. No. 30-025-51025);

(b) The 240-acre spacing unit comprised of the E/2 SW/4 of Section 29 and the E/2 W/2 of Section 32, in the WC-025 G-07 S223505N; Bone Spring (98136) — currently dedicated to the Cache River 29 32 State Com #202H (API. No. 30-025-51024) and Cache River 29 32 State Com #302H (API. No. 30-025-51026);

(c) The 240-acre spacing unit comprised of the W/2 SE/4 of Section 29 and the W/2 E/2 of Section 32, in the WC-025 G-07 S223505N; Bone Spring (98136) — currently dedicated to the Cache River 29 32 State Com #203H (API. No. 30-025-51239) and Cache River 29 32 State Com #303H (API. No. 30-025-51250);

(d) The 240-acre spacing unit comprised of the E/2 SE/4 of Section 29 and the E/2 E/2 of Section 32, in the WC-025 G-07 S223505N; Bone Spring (98136) – currently dedicated to the Cache River 29 32 State Com #204H (API. No. 30-025-51249) and Cache River 29 32 State Com #304H (API. No. 30-025-51251); and

(e) Pursuant to 19.15.12.10.C(4)(g), from all future additions of pools, leases or leases and pools connected to the Cache River Tank Battery with notice provided only to the interest owners whose interest in the production is to be added.

Any objection to this application must be filed in writing within twenty days from date of publication with the New Mexico Oil Conservation Division, 1220 South St. Francis Drive, Santa Fe, New Mexico, 87505. If no objection is received within this twenty-day period, this application may be approved administratively by the Division. If you have any questions about this application, please contact Ryan Curry, V-F Petroleum Inc., (432) 683-3344 or Ryan@VFPetroleum.com. #00282915

67100754

00282915

HOLLAND & HART LLC PO BOX 2208 SANTA FE, NM 87504-2208

STATE OF NEW MEXICO ENERGY, MINERALS AND NATURAL RESOURCES DEPARTMENT OIL CONSERVATION DIVISION

APPLICATION FOR SURFACE COMMINGLING SUBMITTED BY V-F PETROLEUM, INC.

ORDER NO. CTB-1105

ORDER

The Director of the New Mexico Oil Conservation Division ("OCD"), having considered the application and the recommendation of the OCD Engineering Bureau, issues the following Order.

FINDINGS OF FACT

- 1. V-F Petroleum, Inc. ("Applicant") submitted a complete application to surface commingle the oil and gas production from the pools, leases, and wells identified in Exhibit A ("Application").
- 2. Applicant proposed a method to allocate the oil and gas production to the pools, leases, and wells to be commingled.
- 3. To the extent that ownership is diverse, Applicant provided notice of the Application to all persons owning an interest in the oil and gas production to be commingled, including the owners of royalty and overriding royalty interests, regardless of whether they have a right or option to take their interests in kind, and those persons either submitted a written waiver or did not file an objection to the Application.
- 4. Applicant provided notice of the Application to the Bureau of Land Management ("BLM") or New Mexico State Land Office ("NMSLO"), as applicable.
- 5. Applicant in the notice for the Application stated that it sought authorization to prospectively include additional pools, leases, and wells in accordance with 19.15.12.10.C.(4)(g) NMAC.
- 6. Applicant stated that it sought authorization to surface commingle and off-lease measure, as applicable, oil and gas production from wells which have not yet been approved to be drilled, but will produce from a pool and lease identified in Exhibit A.

CONCLUSIONS OF LAW

- 7. OCD has jurisdiction to issue this Order pursuant to the Oil and Gas Act, NMSA 1978, §§ 70-2-6, 70-2-11, 70-2-12, 70-2-16, and 70-2-17, 19.15.12. NMAC, and 19.15.23. NMAC.
- 8. Applicant satisfied the notice requirements for the Application in accordance with 19.15.12.10.A.(2) NMAC, 19.15.12.10.C.(4)(c) NMAC, and 19.15.12.10.C.(4)(e) NMAC, as applicable.
- 9. Applicant satisfied the notice requirements for the Application in accordance with 19.15.23.9.A.(5) NMAC and 19.15.23.9.A.(6) NMAC, as applicable.

Order No. CTB-1105 Page 1 of 3

- 10. Applicant's proposed method of allocation, as modified herein, complies with 19.15.12.10.B.(1) NMAC or 19.15.12.10.C.(1) NMAC, as applicable.
- 11. Commingling of oil and gas production from state, federal, or tribal leases shall not commence until approved by the BLM or NMSLO, as applicable, in accordance with 19.15.12.10.B.(3) NMAC and 19.15.12.10.C.(4)(h) NMAC.
- 12. Applicant satisfied the notice requirements for the subsequent addition of pools, leases, and wells in the notice for the Application, in accordance with 19.15.12.10.C.(4)(g) NMAC. Subsequent additions of pools, leases, and wells within Applicant's defined parameters, as modified herein, will not, in reasonable probability, reduce the commingled production's value or otherwise adversely affect the interest owners in the production to be added.
- 13. By granting the Application with the conditions specified below, this Order prevents waste and protects correlative rights, public health, and the environment.

ORDER

1. Applicant is authorized to surface commingle oil and gas production from the pools, leases, and wells identified in Exhibit A.

Applicant is authorized to store and measure oil and gas production off-lease from the pools, leases, and wells identified in Exhibit A at a central tank battery or gas title transfer meter described in Exhibit A.

Applicant is authorized to surface commingle oil and gas production from wells not included in Exhibit A but that produce from a pool and lease identified in Exhibit A.

Applicant is authorized to store and measure oil and gas production off-lease from wells not included in Exhibit A but that produce from a pool and lease identified in Exhibit A at a central tank battery or gas title transfer meter described in Exhibit A.

- 2. The allocation of oil and gas production to wells not included in Exhibit A but that produce from a pool and lease identified in Exhibit A shall be determined in the same manner as to wells identified in Exhibit A that produce from that pool and lease, provided that if more than one allocation method is being used or if there are no wells identified in Exhibit A that produce from the pool and lease, then allocation of oil and gas production to each well not included in Exhibit A shall be determined by OCD prior to commingling production from it with the production from another well.
- 3. The oil and gas production for each well identified in Exhibit A shall be separated and metered prior to commingling it with production from another well.
- 4. Applicant shall measure and market the commingled oil at a central tank battery described in Exhibit A in accordance with this Order and 19.15.18.15. NMAC or 19.15.23.8. NMAC.
- 5. Applicant shall measure and market the commingled gas at a well pad, central delivery point, central tank battery, or gas title transfer meter described in Exhibit A in accordance with this Order and 19.15.19.9. NMAC, provided however that if the gas is vented or flared, and

Order No. CTB-1105 Page 2 of 3

regardless of the reason or authorization pursuant to 19.15.28.8.B. NMAC for such venting or flaring, Applicant shall measure or estimate the gas in accordance with 19.15.28.8.E. NMAC.

- 6. Applicant shall calibrate the meters used to measure or allocate oil and gas production in accordance with 19.15.12.10.C.(2) NMAC.
- 7. If the commingling of oil and gas production from any pool, lease, or well reduces the value of the commingled oil and gas production to less than if it had remained segregated, no later than sixty (60) days after the decrease in value has occurred Applicant shall submit a new surface commingling application to OCD to amend this Order to remove the pool, lease, or well whose oil and gas production caused the decrease in value. If Applicant fails to submit a new application, this Order shall terminate on the following day, and if OCD denies the application, this Order shall terminate on the date of such action.
- 8. Applicant may submit an application to amend this Order to add pools, leases, and subsequently drilled wells with spacing units adjacent to or within the tracts commingled by this Order by submitting a Form C-107-B in accordance with 19.15.12.10.C.(4)(g) NMAC, provided the pools, leases, and subsequently drilled wells are within the identified parameters included in the Application.
- 9. If a well is not included in Exhibit A but produces from a pool and lease identified in Exhibit A, then Applicant shall submit Forms C-102 and C-103 to the OCD Engineering Bureau after the well has been approved to be drilled and prior to off-lease measuring or commingling oil or gas production from it with the production from another well. The Form C-103 shall reference this Order and identify the well, proposed method to determine the allocation of oil and gas production to it, and the location(s) that commingling of its production will occur.
- 10. Applicant shall not commence commingling oil or gas production from state, federal, or tribal leases until approved by the BLM or NMSLO, as applicable.
- 11. If OCD determines that Applicant has failed to comply with any provision of this Order, OCD may take any action authorized by the Oil and Gas Act or the New Mexico Administrative Code (NMAC).
- 12. OCD retains jurisdiction of this matter and reserves the right to modify or revoke this Order as it deems necessary.

STATE OF NEW MEXICO
OIL CONSERVATION DIVISION

DYLAN M. FUGE DIRECTOR (ACTING) **DATE:** 1/5/24

Order No. CTB-1105 Page 3 of 3

State of New Mexico Energy, Minerals and Natural Resources Department

Exhibit A

Order: CTB-1105

Operator: V-F Petroleum, Inc. (24010)

Central Tank Battery: Cache River Tank Battery

Central Tank Battery Location: UL A, Section 32, Township 21 South, Range 35 East Gas Title Transfer Meter Location: UL A, Section 32, Township 21 South, Range 35 East

Pools

Pool Name Pool Code WC-025 G-07 S223505N; BONE SPRING 98136

Leases as defined in 19.15.12.7(C) NMAC			
Lease	UL or Q/Q	S-T-R	
CA Dono Spring NMSLO 204500 DUN 1200504	W/2 SW/4	29-21S-35E	
CA Bone Spring NMSLO 204599 PUN 1399596	0596 W/2 W/2 32-21S-35E 0604 E/2 SW/4 29-21S-35E E/2 W/2 32-21S-35E	32-21S-35E	
CA Bone Spring NMSLO 204602 PUN 1399604	E/2 SW/4	29-21S-35E	
CA bone Spring NWISLO 204002 PUN 1599004	E/2 W/2	32-21S-35E	
CA D C * NIMES O 20 4500 DUN 1 400022	W/2 SE/4	29-21S-35E	
CA Bone Spring NMSLO 204598 PUN 1400923	W/2 E/2	32-21S-35E	
CA Dono Spring NMSLO 204615 DUN 1200697	E/2 SE/4	29-21S-35E	
CA Bone Spring NMSLO 204615 PUN 1399687	E/2 E/2	32-21S-35E	

Wells					
Well API	Well Name	UL or Q/Q	S-T-R	Pool	
30-025-51023	Cache River 29 32 State Com #201H	W/2 SW/4	29-21S-35E	98136	
30-023-31023		W/2 W/2	32-21S-35E		
30-025-51025	Cache River 29 32 State Com #301H	W/2 SW/4	29-21S-35E	98136	
30-023-31023		W/2 W/2	32-21S-35E		
20.025.51024	Cache River 29 32 State Com #202H	E/2 SW/4	29-21S-35E	00126	
30-025-51024		E/2 W/2	32-21S-35E	98136	
20.025.51026	Cache River 29 32 State Com #302H	E/2 SW/4	29-21S-35E	98136	
30-025-51026		E/2 W/2	32-21S-35E		
30-025-51239	Cache River 29 32 State Com #203H	W/2 SE/4	29-21S-35E	00126	
		W/2 E/2	32-21S-35E	98136	
30-025-51250	Cache River 29 32 State Com #303H	W/2 SE/4	29-21S-35E	00126	
		W/2 E/2	32-21S-35E	98136	
30-025-51249	Cache River 29 32 State Com #204H	E/2 SE/4	29-21S-35E	00126	
		E/2 E/2	32-21S-35E	98136	
30-025-51251	Cache River 29 32 State Com #304H	E/2 SE/4	29-21S-35E	00127	
		E/2 E/2	32-21S-35E	98136	

District I
1625 N. French Dr., Hobbs, NM 88240
Phone: (575) 393-6161 Fax: (575) 393-0720

District II 811 S. First St., Artesia, NM 88210 Phone:(575) 748-1283 Fax:(575) 748-9720

District III 1000 Rio Brazos Rd., Aztec, NM 87410 Phone:(505) 334-6178 Fax:(505) 334-6170

1220 S. St Francis Dr., Santa Fe, NM 87505 Phone:(505) 476-3470 Fax:(505) 476-3462

State of New Mexico Energy, Minerals and Natural Resources Oil Conservation Division 1220 S. St Francis Dr. **Santa Fe, NM 87505**

CONDITIONS

Action 266566

CONDITIONS

Operator:	OGRID:
V-F PETROLEUM INC	24010
P.O. Box 1889	Action Number:
Midland, TX 79702	266566
	Action Type:
	[C-107] Surface Commingle or Off-Lease (C-107B)

CONDITIONS

Created By	Condition	Condition Date
dmcclure	Please review the content of the order to ensure you are familiar with the authorities granted and any conditions of approval. If you have any questions regarding this matter, please contact me.	1/5/2024