NSL - 8708

01/23/24	REVIEWER:	TYPE:	APP NO:	oLEL2402438465
	ABOVE	THIS TABLE FOR OCD DIVISION USE O	NLY	

NEW MEXICO OIL CONSERVATION DIVISION

Geological & Engineering Bureau



	•	Drive, Santa Fe, NM 87505	The state of the s
	ADMINISTRATIVE	APPLICATION CHECKLIST	
	THIS CHECKLIST IS MANDATORY FOR ALL ADMINIS		DIVISION RULES AND
Арр	blicant: EOG Resources Inc.	OGRID	Number: 7377
Well	Name: Audacious 19 Fed Com 103H	API: 30-02	5-52362
ool	WC-025 G-06 S253329D; Upper Bone Spring	Pool Co	ode: 97994
SI	UBMIT ACCURATE AND COMPLETE INFORMA	TION REQUIRED TO PROCESS THE	E TYPE OF APPLICATION
1)	TYPE OF APPLICATION: Check those which A. Location – Spacing Unit – Simultaneou NSL NSP (PROJECT AREA		
	[II] Injection – Disposal – Pressure Incr	□pc □ols □olm	
2)	NOTIFICATION REQUIRED TO: Check those was A. Offset operators or lease holders B. Royalty, overriding royalty owners, and the concurrent operation and concurrent operation and concurrent operation and concurrent operation. B. Notification and concurrent operation. C. Surface owner G. For all of the above, proof of notification. No notice required	revenue owners ce oroval by SLO oroval by BLM	FOR OCD ONLY Notice Complete Application Content Complete d, and/or,
(CERTIFICATION: I hereby certify that the info administrative approval is accurate and co understand that no action will be taken on notifications are submitted to the Division.	emplete to the best of my know	ledge. I also
	Note: Statement must be completed by ar	n individual with managerial and/or superv	isory capacity.
		01/23/2024	
Lisa	Youngblood	Date	
Print	f or Type Name	422 247 6221	
		432-247-6331 Phone Number	
1	isa Goungblood	THE HE HELDE	
		lisa youngblood@eog	resources.com

e-mail Address

Signature



Lisa Youngblood Phone: (432) 247-6331 Email: lisa_youngblood@eogresources.com

January 23, 2024

VIA ONLINE FILING

Dylan Fuge, OCD Director Oil Conservation Division New Mexico Department of Energy, Minerals, and Natural Resources 1220 South St. Francis Drive Santa Fe, New Mexico 87505

Re: Application of EOG Resources, Inc. for administrative approval of an unorthodox well location for its Audacious 19 Fed Com 103H well dedicated to the SE4 of Section 19 and E2 of Section 30, Township 25 South, Range 33 East, NMPM, Lea County, New Mexico.

Dear Director Fuge,

EOG Resources, Inc. (OGRID No. 7377) seeks administrative approval of an unorthodox well location for its Audacious 19 Fed Com 103H well (API No. 30-025-52362). The spacing unit dedicated to the well is comprised of the SE4 of Section 19 and E2 of Section 30, Township 25 South, Range 33 East, NMPM, Lea County, New Mexico and is within the WC-025 G-06 S253329D; Upper Bone Spring (97994). The horizontal spacing unit for the well is approximately 480 acres and does not include proximity tracts.

This well has not yet been drilled. It is proposed to be drilled as follows:

- The <u>surface location</u> is located 1737 feet from the South line, 2367 feet from the West line (Unit K) of Section 19,
- The <u>bottom hole location</u> is located 100 feet from the South line, 2360 feet from the East line (Unit O) of Section 30,
- The <u>first take point</u> is located 2539 feet from the South line, 2360 feet from the East line (Unit J) of Section 19,
- The <u>last take point</u> is located 100 feet from the South line, 2360 feet from the East line (Unit O) of Section 30.

The acreage is governed by the Division's statewide rules. The proposed completed interval is unorthodox because it will be closer than 330 feet to the western boundary. It encroaches on the spacing units in the SW4 of Section 19 and W2 of Section 30. Approval of the unorthodox location

will allow EOG to use its preferred well spacing plan for horizontal wells, which will prevent waste.

Exhibit A is the pending C-102 sundry that shows a change in the Well Number. This plat also shows the location of the proposed well, including the proposed unorthodox, completed interval. The proposed completed interval encroaches on the spacing unit/tracts to the west. The second page of Exhibit A is the approved APD showing the designated pool, API number and original well lateral.

Exhibit B is a plat that shows the Audacious 19 Fed Com 103H well in relation to the adjoining spacing units/tracts to the west.

Exhibit C is a certification from the landman indicating that he has reviewed the tracts affected by this request. Exhibit C includes a list of the affected parties and **Exhibit D** provides proof that a copy of this application, including exhibits, was mailed to each affected party. This notice advises affected parties that any objection must be filed in writing with the Division within 20 days from the date the Division receives the application.

Exhibit E is a statement from a petroleum engineer providing justification for the requested non-standard location.

Thank you for your attention to this matter.

Very truly yours,

Lisa Youngblood Regulatory Specialist

Lisa Goungblood

DISTRICT I

1625 N French Dr., Hobbs, NM 88240
Phone: (575) 393-6161 Fax: (575) 393-0720

DISTRICT II

811 S First St., Artesia, NM 88210
Phone: (575) 748-1283 Fax: (575) 748-9720

DISTRICT III

1000 Ris Brazos Rd., Aztec, NM 87410
Phone: (505) 334-6178 Fax: (505) 334-6170

DISTRICT IV

1220 S. 8t. Francis Dr., Santa Fe, NM 87505
Phone: (505) 476-3460 Fax: (505) 476-3462

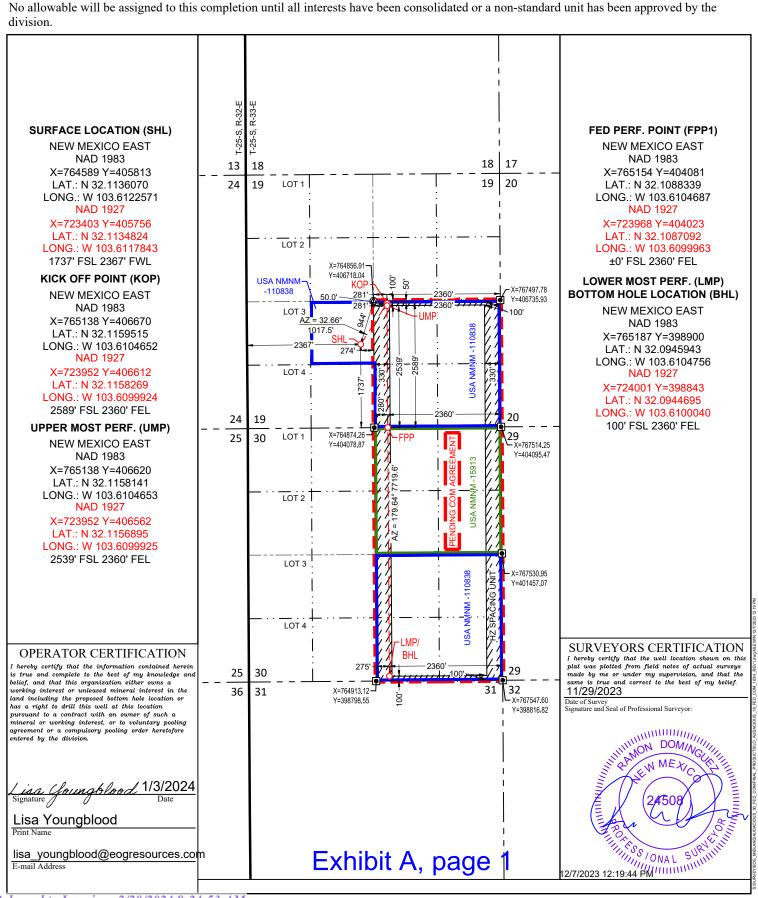
State of New Mexico Energy, Minerals & Natural Resources Department OIL CONSERVATION DIVISION 1220 South St. Francis Dr. Santa Fe, New Mexico 87505

Form C-102 Revised August 1, 2011 Submit one copy to appropriate District Office

☐ AMENDED REPORT

WELL LOCATION AND ACREAGE DEDICATION PLAT

		* * * *		11011		GE DEDICAL	ONLE			
A	PI Number			Pool Code			Pool Name			
3	0-025-	52362 9		994	l v	WC-025 G-06 S253329D; Upper Bone Spring				
Property Co	ode		•		Property Name		•	Well Number		
330995				AU	DACIOUS 19 F	ED COM		103H		
OGRID N	o.				Operator Name			Elevation	on	
7377				EC	G RESOURCI	ES, INC.		34	51'	
					Surface Locat	ion		•		
UL or lot no.	Section	Township	Range	Lot Idn	Feet from the	North/South line	Feet from the	East/West line	County	
K	19	25-S	33-E	-	1737'	SOUTH	2367'	WEST	LEA	
			Botte	om Hole	Location If Diff	erent From Surfac	ee			
UL or lot no.	Section	Township	Range	Lot Idn	Feet from the	North/South line	Feet from the	East/West line	County	
0	30	25-S	33-E	-	100'	SOUTH	2360'	EAST	LEA	
Dedicated Acres	Joint or	Infill	Consolidated Cod	de Ord	er No.		_	_		
480.00			PENDING COM AGREEMENT							



District I
1625 N. French Dr., Hobbs, NM 88240
Phone: (575) 393-6161 Fax: (575) 393-0720
District II
811 S. First St., Artesia, NM 88210
Phone: (575) 748-1283 Fax: (575) 748-9720
District III
1000 Rio Brazos Road, Aztec, NM 87410
Phone: (505) 334-6178 Fax: (505) 334-6170
District IV
1220 S. St. Francis Dr., Santa Fe, NM 87505

Phone: (505) 476-3460 Fax: (505) 476-3462

State of New Mexico
Energy, Minerals & Natural Resources
Department
OIL CONSERVATION DIVISION
1220 South St. Francis Dr.
Santa Fe, NM 87505

FORM C-102 Revised August 1, 2011 Submit one copy to appropriate District Office

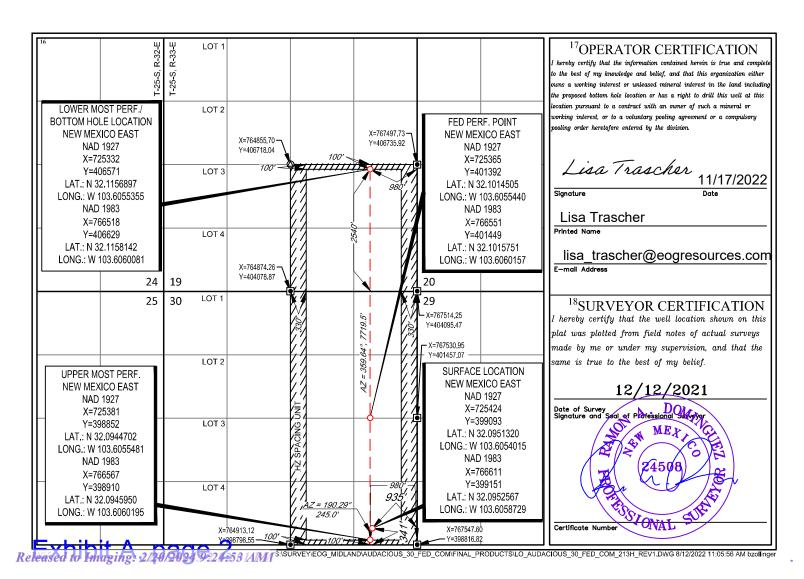
AMENDED REPORT

WELL LOCATION AND ACREAGE DEDICATION PLAT

30-025	9 <mark>7994</mark>	WC-025 G-06 S253329D	Name; UPPER BONE SPRING
⁴ Property Code	⁵ P ₁	roperty Name	⁶ Well Number
335073	AUDACIOU	S 30 FED COM	213H
⁷ OGRID No.	8O	perator Name	⁹ Elevation
7377	EOG RES	SOURCES, INC.	3402'
	¹⁰ Sur	face Location	

UL or lot no.	Section	Township	Range	Lot Idn	Feet from the	North/South line	Feet from the	East/West line	County
P	30	25-S	33-E	-	341'	SOUTH	935'	EAST	LEA
			11]	Bottom Ho	le Location If D	Different From Su	rface		
UL or lot no.	Section	Township	Range	Lot Idn	Feet from the	North/South line	Feet from the	East/West line	County
I	19	25-S	33-E	-	2540'	SOUTH	980'	EAST	LEA
12Dedicated Acres	¹³ Joint or I	nfill 14Co	nsolidation Cod	de ¹⁵ Ord	er No.				
480.00									

No allowable will be assigned to this completion until all interests have been consolidated or a non-standard unit has been approved by the division.



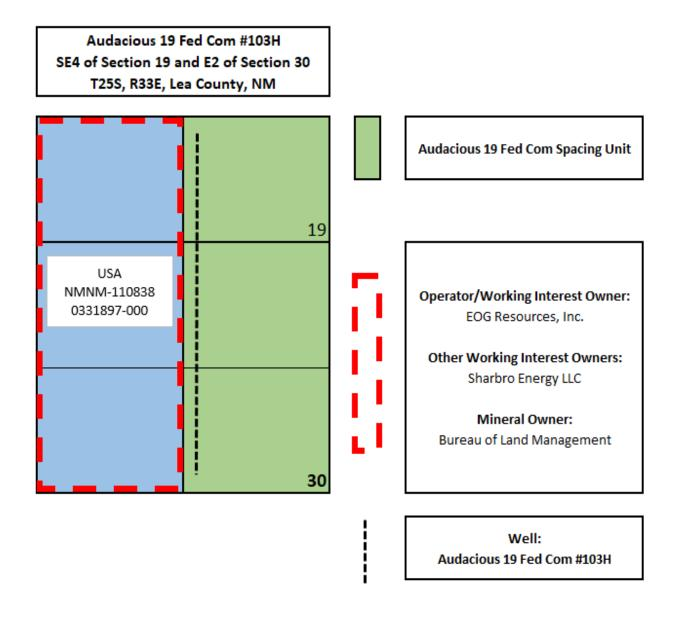


Exhibit B

P.O. Box 2267, Midland, Texas 79702 Phone: (432) 686-3600 Fax: (432) 686-3773

December 29, 2023

Certification of Ownership

I have reviewed the ownership of the oil and gas leasehold in Sections 19 & 30 -25S-33E, Lea County, New Mexico, for purposes of the unorthodox location for EOG's Audacious 19 Fed Com #103H well located in the W/2E/2 of Sections 19 & 30-25S-33E. As of the date of this letter, the affected parties are:

See Attached EXHIBIT "A"

Sincerely,

EOG Resources, Inc.

Matthew Gray

Matthew Gray Landman

Exhibit C

P.O. Box 2267, Midland, Texas 79702 Phone: (432) 686-3600 Fax: (432) 686-3773

EXHIBIT "A"

	Name	Address	Interest Type
1	EOG RESOURCES INC	P O BOX 840321 DALLAS,TX 75284-0321	Working Interest
2	SHARBRO ENERGY LLC	POA ELIZABETH BAKER P O BOX 840 ARTESIA,NM 88211-0840	Working Interest
3	BUREAU OF LAND MANAGEMENT	620 E. GREEN STREET CARLSBAD, NM 88220	Royalty Interest

Notice List for Audacious 19 Fed Com 103H Non-Standard Location EOG Resources, Inc.
Notice List

New Mexico Oil Conservation Division Attn: Mr. Leonard Lowe 1220 South St. Francis Drive Santa Fe, NM 87505

EOG Resources 5509 Champions Dr Midland, TX 79706

Via NMOCD Online

Bureau of Land Management Attn: Jonathon Shepard 620 E. Green Street Carlsbad, NM 88220 7021 2720 0000 3946 0977

Sharbro Energy LLC POA Elizabeth Baker PO Box 840 Artesia, NM 88211-0840 7021 2720 0000 3946 0984

Exhibit D



Lisa Youngblood Phone: (432) 247-6331 Email: lisa youngblood@eogresources.com

January 23, 2024

VIA CERTIFIED MAIL

TO: AFFECTED PARTIES

Re: Application of EOG Resources, Inc. for administrative approval of an unorthodox well location for its Audacious 19 Fed Com 103H well dedicated to the SE4 of Section 19 and E2 of Section 30, Township 25 South, Range 33 East, NMPM, Lea County, New Mexico.

Ladies and Gentlemen:

Enclosed is a copy of the above-referenced application which was filed with the New Mexico Oil Conservation Division on this date. Any objection to this application must be filed in writing within twenty days from this date with the applicant and the New Mexico Oil Conservation Division, 1220 South St. Francis Drive, Santa Fe, New Mexico, 87505. If no objection is received within this twenty-day period, this application may be approved administratively by the Division.

If you have any questions about this application, please contact the following:

Matthew Gray
EOG Resources, Inc.
(432) 686-3633
Matthew Gray@eogresources.com

Very truly yours,

Lisa Youngblood Regulatory Specialist

Lisa Goungblood



January 2nd, 2024

Re:

EOG Resources, Inc. NSL Application

Audacious 19 Fed Com #103H (Well)

W/2 of E/2 of Section 19 & W/2 of E/2 of Section 30 T25S-R33E

Lea County, New Mexico

Unt Zi

To Whom it may concern:

Considering the distance between wells in the development plan for the Leonard/Avalon formation in Sections 19 & 30, T25S-R33E, EOG believes the non-standard location is necessary to develop the resource in an economic fashion. Based on analog Leonard wells along with geologic analysis, EOG believes placing the well at this location maintains optimal spacing to continue development of resources in the formation. This will also allow for more consistent spacing across all wells planned to be drilled in this section. Granting the exception will allow for more efficient development of the asset therefore protecting correlative rights.

Sincerely

EOG Resources, Inc.

Matthew Williamson

Sr. Reservoir Engineer

District I
1625 N. French Dr., Hobbs, NM 88240
Phone: (575) 393-6161 Fax: (575) 393-0720

District II 811 S. First St., Artesia, NM 88210 Phone:(575) 748-1283 Fax:(575) 748-9720

District III 1000 Rio Brazos Rd., Aztec, NM 87410 Phone:(505) 334-6178 Fax:(505) 334-6170

1220 S. St Francis Dr., Santa Fe, NM 87505 Phone:(505) 476-3470 Fax:(505) 476-3462

State of New Mexico Energy, Minerals and Natural Resources Oil Conservation Division 1220 S. St Francis Dr. **Santa Fe, NM 87505**

CONDITIONS

Action 306517

CONDITIONS

Operator:	OGRID:
EOG RESOURCES INC	7377
5509 Champions Drive	Action Number:
Midland, TX 79706	306517
	Action Type:
	[UF-NSL] Non-Standard Location (NSL)

CONDITIONS

Created By		Condition Date
llowe	None	1/24/2024