**NSL - 8709** 

01/23/24	REVIEWER:	TYPE:	pLEL2402439275
	ABOVE	THIS TABLE FOR OCD DIVISION USE O	NLY

#### **NEW MEXICO OIL CONSERVATION DIVISION**

- Geological & Engineering Bureau -



1220 South St. Francis Drive	e, Santa Fe, NM 87505
ADMINISTRATIVE API	PLICATION CHECKLIST
THIS CHECKLIST IS MANDATORY FOR ALL ADMINISTRATI REGULATIONS WHICH REQUIRE PROCESS	IVE APPLICATIONS FOR EXCEPTIONS TO DIVISION RULES AND SING AT THE DIVISION LEVEL IN SANTA FE
Applicant: EOG Resources Inc	OCPID Number: 7377
Applicant: EOG Resources Inc.  Well Name: Antietam 9 Fed Com 301H	OGRID Number: 7377 API: 30-025-52252
Pool: Red Hills; Upper Bone Spring	Pool Code: 97900
	N REQUIRED TO PROCESS THE TYPE OF APPLICATION FED BELOW
1) TYPE OF APPLICATION: Check those which app A. Location – Spacing Unit – Simultaneous De NSL NSP (PROJECT AREA)	,
B. Check one only for [1] or [11]  [1] Commingling – Storage – Measuremel  DHC CTB PLC PC  [11] Injection – Disposal – Pressure Increase  WFX PMX SWD IPI	C 🗌 OLS 🗍 OLM e – Enhanced Oil Recovery
2) NOTIFICATION REQUIRED TO: Check those which A. Offset operators or lease holders  B. Royalty, overriding royalty owners, reveal to the proving service of the proving service of the proving service of the proving service of the proving service owner of the proving service of the proving service owner or the proving service of the proving	enue owners  val by SLO val by BLM  Notice Complete  Application Content Complete
3) <b>CERTIFICATION:</b> I hereby certify that the informal administrative approval is <b>accurate</b> and <b>comp</b> understand that <b>no action</b> will be taken on this notifications are submitted to the Division.	lete to the best of my knowledge. I also
Note: Statement must be completed by an indi	vidual with managerial and/or supervisory capacity.
	01/23/2024
Lisa Youngblood	Date
Print or Type Name	
	432-247-6331 Phone Number
Lisa Goungblood	

 $lisa\_youngblood@eogresources.com$ 

e-mail Address

Signature



Lisa Youngblood Phone: (432) 247-6331 Email: lisa\_youngblood@eogresources.com

January 23, 2024

#### **VIA ONLINE FILING**

Dylan Fuge, OCD Director Oil Conservation Division New Mexico Department of Energy, Minerals, and Natural Resources 1220 South St. Francis Drive Santa Fe, New Mexico 87505

Re: Application of EOG Resources, Inc. for administrative approval of an unorthodox well location for its Antietam 9 Fed Com 301H well dedicated to the NE4 of Section 16 and E2 of Section 9, Township 25 South, Range 33 East, NMPM, Lea County, New Mexico.

Dear Director Fuge,

EOG Resources, Inc. (OGRID No. 7377) seeks administrative approval of an unorthodox well location for its Antietam 9 Fed Com 301H well (API No. 30-025-52252). The spacing unit dedicated to the well is comprised of the NE4 of Section 16 and E2 of Section 9, Township 25 South, Range 33 East, NMPM, Lea County, New Mexico and is within the Red Hills; Upper Bone Spring (97900). The horizontal spacing unit for the well is approximately 480 acres and does not include proximity tracts.

This well has not yet been drilled. It is proposed to be drilled as follows:

- The <u>surface location</u> is located 826 feet from the North line, 1282 feet from the West line (Unit D) of Section 9,
- The <u>bottom hole location</u> is located 2540 feet from the North line, 2550 feet from the East line (Unit G) of Section 16,
- The <u>first take point</u> is located 100 feet from the North line, 2550 feet from the East line (Unit B) of Section 9,
- The <u>last take point</u> is located 2540 feet from the North line, 2550 feet from the East line (Unit G) of Section 16.

The acreage is governed by the Division's statewide rules. The proposed completed interval is unorthodox because it will be closer than 330 feet to the western boundary. It encroaches on the spacing units in the NW4 of Section 16 and W2 of Section 9. Approval of the unorthodox location

will allow EOG to use its preferred well spacing plan for horizontal wells, which will prevent waste.

**Exhibit A** is the pending C-102 sundry that shows a change in the HSU and Well Number change. This plat also shows the location of the proposed well, including the proposed unorthodox, completed interval. The proposed completed interval encroaches on the spacing unit/tracts to the west. The second page of Exhibit A is the approved APD showing the designated pool, API number and original HSU.

**Exhibit B** is a plat that shows the Antietam 9 Fed Com 301H well in relation to the adjoining spacing units/tracts to the west.

**Exhibit** C is a certification from the landman indicating that he has reviewed the tracts affected by this request. Exhibit C includes a list of the affected parties and Exhibit D provides proof that a copy of this application, including exhibits, was mailed to each affected party. This notice advises affected parties that any objection must be filed in writing with the Division within 20 days from the date the Division receives the application.

**Exhibit E** is a statement from a petroleum engineer providing justification for the requested non-standard location.

Thank you for your attention to this matter.

Very truly yours,

Lisa Youngblood

Regulatory Specialist

Lisa Goungblood

6161 Fax: (575) 393-0720 DISTRICT II DISTRICT III DISTRICT IV

### State of New Mexico Energy, Minerals & Natural Resources Department OIL CONSERVATION DIVISION 1220 South St. Francis Dr. Santa Fe, New Mexico 87505

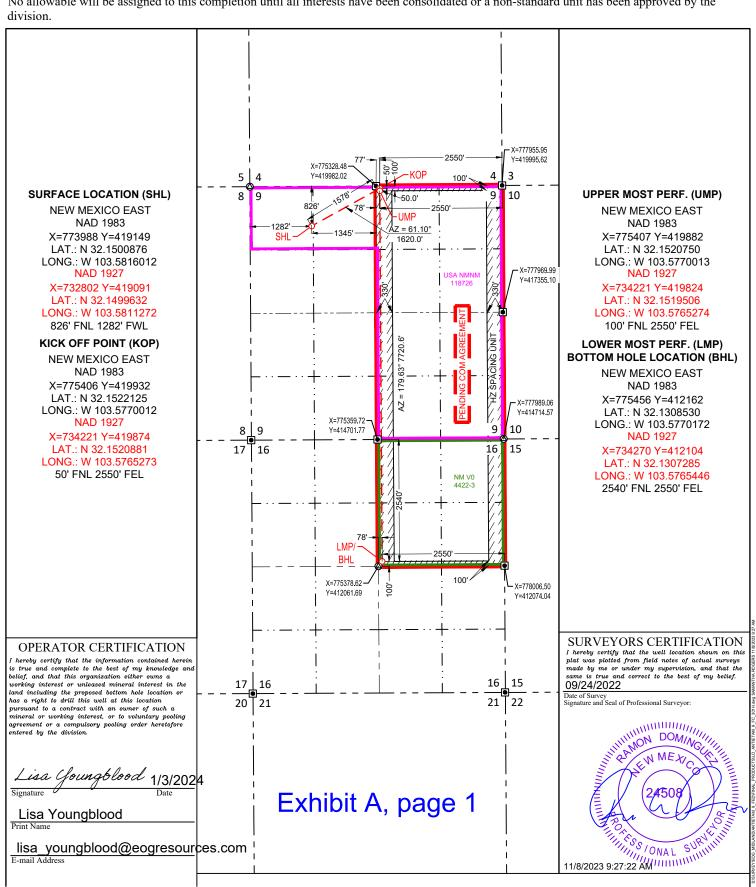
Form C-102 Revised August 1, 2011 Submit one copy to appropriate District Office

☐ AMENDED REPORT

#### WELL LOCATION AND ACREAGE DEDICATION PLAT

		***			AND ACKEA	OL DEDICAL.	LOTTELL			
API Number Pool Co							Pool Name			
3	30-025- 52252 97900 Red Hill;s Upper Bone Spring Shale									
Property Co	ode				Property Name			Well Number		
317131				A	ANTIETAM 9 FED COM			301H		
OGRID N	0.				Operator Name			Elevation	on	
7377				E	OG RESOURC	ES, INC.		34	29'	
Surface Location										
UL or lot no.	Section	Township	Range	Lot Idn	Feet from the	North/South line	Feet from the	East/West line	County	
D	9	25-S	33-E	-	826'	NORTH	1282'	WEST	LEA	
			Bott	om Hole	Location If Diff	erent From Surfac	ce			
UL or lot no.	Section	Township	Range	Lot Idn	Feet from the	North/South line	Feet from the	East/West line	County	
G	16	25-S	33-E	-	2540'	NORTH	2550'	EAST	LEA	
Dedicated Acres	Joint or	Infill	Consolidated Coo	de Oro	ler No.	_			-	
480.00					PEN	DING COM AGE	REEMENT			

No allowable will be assigned to this completion until all interests have been consolidated or a non-standard unit has been approved by the



1625 N. French Dr., Hobbs, NM 88240 Phone: (575) 393-6161 Fax: (575) 393-0720 District II 811 S. First St., Artesia, NM 88210 Phone: (575) 748-1283 Fax: (575) 748-9720 1000 Rio Brazos Road, Aztec, NM 87410 Phone: (505) 334-6178 Fax: (505) 334-6170 1220 S. St. Francis Dr., Santa Fe, NM 87505 Phone: (505) 476-3460 Fax: (505) 476-3462

State of New Mexico Energy, Minerals & Natural Resources Department OIL CONSERVATION DIVISION 1220 South St. Francis Dr. Santa Fe, NM 87505

**FORM C-102** Revised August 1, 2011 Submit one copy to appropriate **District Office** 

AMENDED REPORT

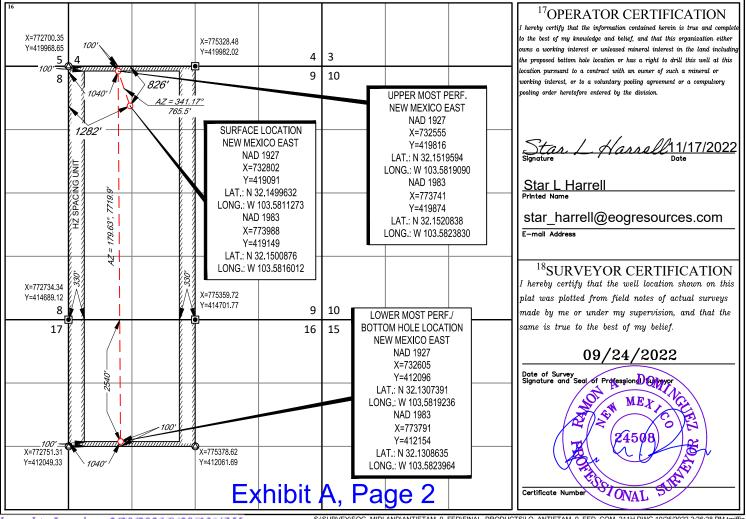
#### WELL LOCATION AND ACREAGE DEDICATION PLAT

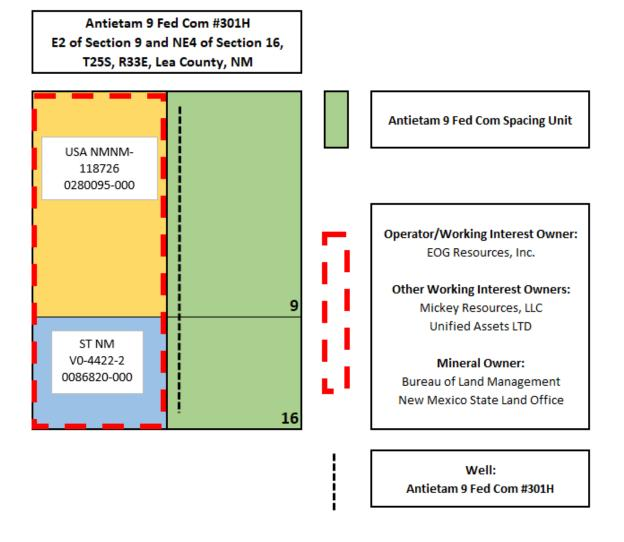
Г	<sup>1</sup> API Numbe		<sup>2</sup> Pool Code	<sup>3</sup> Pool Name		
	30-025-30-025-52		<b>252</b> 97900	Red Hills; Upper Bone Spring Shale		
Γ	<sup>4</sup> Property Code		<sup>5</sup> Pr	operty Name	<sup>6</sup> Well Number	
	317131		ANTIETA	M 9 FED COM	211H	
Γ	<sup>7</sup> OGRID No.		<sup>8</sup> O <sub>I</sub>	perator Name	<sup>9</sup> Elevation	
	7377		EOG RES	OURCES, INC.	3429'	

<sup>10</sup>Surface Location

UL or lot no.	Section 9	Township 25-S	33-E	Lot Idn —	Feet from the 826'	North/South line	Feet from the 1282'	East/West line WEST	LEA
	<sup>11</sup> Bottom Hole Location If Different From Surface								
UL or lot no.	Section	Township	Range	Lot Idn	Feet from the	North/South line	Feet from the	East/West line	County
E	16	25-S	33-E	_	2540'	NORTH	1040'	WEST	LEA
<sup>12</sup> Dedicated Acres 480.00	<sup>13</sup> Joint or 1	Infill 14Co	onsolidation Co	de <sup>15</sup> Ord	er No.				

No allowable will be assigned to this completion until all interests have been consolidated or a non-standard unit has been approved by the division.





# **Exhibit B**

P.O. Box 2267, Midland, Texas 79702 Phone: (432) 686-3600 Fax: (432) 686-3773

December 29, 2023

### **Certification of Ownership**

I have reviewed the ownership of the oil and gas leasehold in Sections 9 & 16 -25S-33E, Lea County, New Mexico, for purposes of the unorthodox location for EOG's Antietam 9 Fed Com #301H well located in the W/2E/2 of Sections 9 & 16-25S-33E. As of the date of this letter, the affected parties are:

#### See Attached EXHIBIT "A"

Sincerely,

EOG Resources, Inc.

Matthew Gray

Matthew Gray Landman

**Exhibit C** 

P.O. Box 2267, Midland, Texas 79702 Phone: (432) 686-3600 Fax: (432) 686-3773

## EXHIBIT "A"

	Name	Address	Interest Type
1	EOG RESOURCES INC	P O BOX 840321 DALLAS,TX 75284-0321	Working Interest
2	MICKEY RESOURCES LLC	SUITE 501 500 N SHORELINE BLVD CORPUS CHRISTI,TX 78401-0000	Working Interest
3	UNIFIED ASSETS LTD	3344 OCEAN DRIVE CORPUS CHRISTI,TX 78411-0000	Working Interest
4	BUREAU OF LAND MANAGEMENT	620 E. GREEN STREET CARLSBAD, NM 88220	Royalty Interest
5	NEW MEXICO STATE LAND OFFICE	PO BOX 1148 SANTA FE, NEW MEXICO 87504	Royalty Interest

Notice List for Antietam 9 Fed Com 301H Non-Standard Location EOG Resources, Inc.
Notice List

New Mexico Oil Conservation Division Attn: Mr. Leonard Lowe 1220 South St. Francis Drive Santa Fe, NM 87505 Via NMOCD Online

Mickey Resources LLC 500 N Shoreline Blvd, Suite 501 Corpus Christi, TX 78401 7021 2720 0000 3946 0953 Bureau of Land Management Attn: Jonathon Shepard 620 E. Green Street Carlsbad, NM 88220 7021 2720 0000 3946 0939

Unified Assets LTD 3344 Ocen Drive Corpus Christi, TX 78411 7021 2720 0000 3946 0960 New Mexico State Land Office Attn: Baylen Lamkin PO Box 1148 Santa Fe, NM 87504 7021 2720 0000 3946 0946

EOG Resources 5509 Champions Dr Midland, TX 79706

# **Exhibit D**



Lisa Youngblood Phone: (432) 247-6331 Email: lisa\_youngblood@eogresources.com

January 23, 2024

#### **VIA CERTIFIED MAIL**

TO: AFFECTED PARTIES

Re: Application of EOG Resources, Inc. for administrative approval of an unorthodox well location for its Antietam 9 Fed Com 301H well dedicated to the NE4 of Section 16 and E2 of Section 9, Township 25 South, Range 33 East, NMPM, Lea County, New Mexico.

Ladies and Gentlemen:

Enclosed is a copy of the above-referenced application which was filed with the New Mexico Oil Conservation Division on this date. Any objection to this application must be filed in writing within twenty days from this date with the applicant and the New Mexico Oil Conservation Division, 1220 South St. Francis Drive, Santa Fe, New Mexico, 87505. If no objection is received within this twenty-day period, this application may be approved administratively by the Division.

If you have any questions about this application, please contact the following:

Matthew Gray
EOG Resources, Inc.
(432) 686-3633
Matthew Gray@eogresources.com

Very truly yours,

Lisa Youngblood Regulatory Specialist

Lisa Goungblood



December 31, 2023

EOG Resources, Inc. 5509 Champions Drive Midland, TX 79706 (432) 686-3600

P.O. Box 2267 Midland, TX 79702

RE: EOG Resources NSL Application

Antietam 9 Fed Com #301H

To Whom It May Concern:

A non-standard location is necessary to develop the First Bone Spring formation in these sections efficiently and in an economic manner. A non-standard location optimizes pressures related to the completion and production drawdown of the wells and is expected to yield a higher ultimate recovery than a standard location, thereby preventing waste and protecting correlative rights.

Sincerely,

EOG Resources, Inc.

Anthony Small

Anthony Small

Reservoir Engineer

Exhibit E

energy opportunity growth

District I
1625 N. French Dr., Hobbs, NM 88240
Phone: (575) 393-6161 Fax: (575) 393-0720

District II 811 S. First St., Artesia, NM 88210 Phone:(575) 748-1283 Fax:(575) 748-9720

District III 1000 Rio Brazos Rd., Aztec, NM 87410 Phone:(505) 334-6178 Fax:(505) 334-6170

1220 S. St Francis Dr., Santa Fe, NM 87505 Phone:(505) 476-3470 Fax:(505) 476-3462

**State of New Mexico Energy, Minerals and Natural Resources Oil Conservation Division** 1220 S. St Francis Dr. **Santa Fe, NM 87505** 

CONDITIONS

Action 306519

#### **CONDITIONS**

Operator:	OGRID:
EOG RESOURCES INC	7377
5509 Champions Drive	Action Number:
Midland, TX 79706	306519
	Action Type:
	[UF-NSL] Non-Standard Location (NSL)

#### CONDITIONS

Crea By	Condition	Condition Date
llo	None	1/24/2024