O. 312729 NSL - 871

ID NO. 312729	1.
02/08/24	REVIEWER:

YPF.

APP NO:

pLEL2403951729

ABOVE THIS TABLE FOR OCD DIVISION USE ONLY

NEW MEXICO OIL CONSERVATION DIVISION

- Geological & Engineering Bureau – 1220 South St. Francis Drive, Santa Fe, NM 87505



ADMINISTRATIVE APP	
THIS CHECKLIST IS MANDATORY FOR ALL ADMINISTRATIV REGULATIONS WHICH REQUIRE PROCESSI	/E APPLICATIONS FOR EXCEPTIONS TO DIVISION RULES AND NG AT THE DIVISION LEVEL IN SANTA FE
Applicant: EOG Resources Inc. Well Name: Stonewall 28 Fed Com 511H	OGRID Number: 7377 API: 30-025-
Pool: Red Hills; Upper Bone Spring	Pool Code: 96434
	REQUIRED TO PROCESS THE TYPE OF APPLICATION ED BELOW
1) TYPE OF APPLICATION: Check those which appl A. Location – Spacing Unit – Simultaneous De NSL NSP (PROJECT AREA)	
B. Check one only for [1] or [11] [1] Commingling – Storage – Measuremer DHC CTB PLC PC [11] Injection – Disposal – Pressure Increase WFX PMX SWD IPI	□ols □olm
2) NOTIFICATION REQUIRED TO: Check those which A. Offset operators or lease holders B. Royalty, overriding royalty owners, reversed. Application requires published notice D. Notification and/or concurrent approved. Notification and/or concurrent approved. Surface owner G. For all of the above, proof of notification the Notice required.	n apply. Notice Complete Application Content Complete Display BLM
3) CERTIFICATION: I hereby certify that the informal administrative approval is accurate and complete understand that no action will be taken on this anotifications are submitted to the Division.	ete to the best of my knowledge. I also
Note: Statement must be completed by an indiv	idual with managerial and/or supervisory capacity.
	02/08/2024
Lisa Youngblood	Date
Print or Type Name	432-247-6331 Phone Number
Lisa Goungblood	lisa_youngblood@eogresources.com
Signature	e-mail Address



Lisa Youngblood Phone: (432) 247-6331 Email: lisa_youngblood@eogresources.com

February 8, 2024

VIA ONLINE FILING

Dylan Fuge, OCD Director Oil Conservation Division New Mexico Department of Energy, Minerals, and Natural Resources 1220 South St. Francis Drive Santa Fe, New Mexico 87505

Re: Application of EOG Resources, Inc. for administrative approval of an unorthodox well location for its Stonewall 28 Fed Com 514H well dedicated to the W2W2 of Section 28 and W2W2 of Section 33, Township 24 South, Range 34 East, NMPM, Lea County, New Mexico.

Dear Director Fuge,

EOG Resources, Inc. (OGRID No. 7377) seeks administrative approval of an unorthodox well location for its Stonewall 28 Fed Com 511H well (API No. not yet assigned). The spacing unit dedicated to the well is comprised of the W2W2 of Section 28 and W2W2 of Section 33, Township 24 South, Range 34 East, NMPM, Lea County, New Mexico and is within the Red Hills; Bone Spring, North (96434). The horizontal spacing unit for the well is approximately 320 acres and does not include proximity tracts.

This well has not yet been drilled nor approved. It is proposed to be drilled as follows:

- The <u>surface location</u> is located 261 feet from the North line, 2520 feet from the West line (Unit C) of Section 28,
- The <u>bottom hole location</u> is located 100 feet from the South line, 1200 feet from the West line (Unit M) of Section 33,
- The <u>first take point</u> is located 100 feet from the North line, 1200 feet from the West line (Unit D) of Section 28,
- The <u>last take point</u> is located 100 feet from the South line, 1200 feet from the West line (Unit M) of Section 33.

The acreage is governed by the Division's statewide rules. The proposed completed interval is unorthodox because it will be closer than 330 feet to the eastern boundary. It encroaches on the spacing units in the E2W2 of Section 28 and E2W2 of Section 33. Approval of the unorthodox

location will allow EOG to use its preferred well spacing plan for horizontal wells, which will prevent waste.

Exhibit A is the draft C-102 sundry that shows a change in the horizontal lateral and Well Number change. This plat also shows the location of the proposed well, including the proposed unorthodox, completed interval. The proposed completed interval encroaches on the spacing unit/tracts to the east. The second page of Exhibit A is the pending APD showing the designated pool and original horizontal lateral.

Exhibit B is a plat that shows the Stonewall 28 Fed Com 511H well in relation to the adjoining spacing units/tracts to the east.

Exhibit C is a certification from the landman indicating that he has reviewed the tracts affected by this request. Exhibit C includes a list of the affected parties and Exhibit D provides proof that a copy of this application, including exhibits, was mailed to each affected party. This notice advises affected parties that any objection must be filed in writing with the Division within 20 days from the date the Division receives the application.

Exhibit E is a statement from a petroleum engineer providing justification for the requested non-standard location.

Thank you for your attention to this matter.

Very truly yours,

Lisa Youngblood

Regulatory Specialist

Lisa Goungblood

DISTRICT I

1625 N. French Dr., Hobbs, NM 88240

Phone: (575) 393-6161 Fax: (575) 393-0720

DISTRICT II

811 S. First St., Artesia, NM 88210

Phone: (575) 748-1283 Fax: (575) 748-9720

DISTRICT III

1000 Rio Brazos Rd., Aztec, NM 87410

Phone: (505) 334-6178 Fax: (505) 334-6170

DISTRICT IV

2120 S. St. Francis Dr., Santa Fe, NM 87505

Phone: (505) 476-3460 Fax: (505) 476-3462

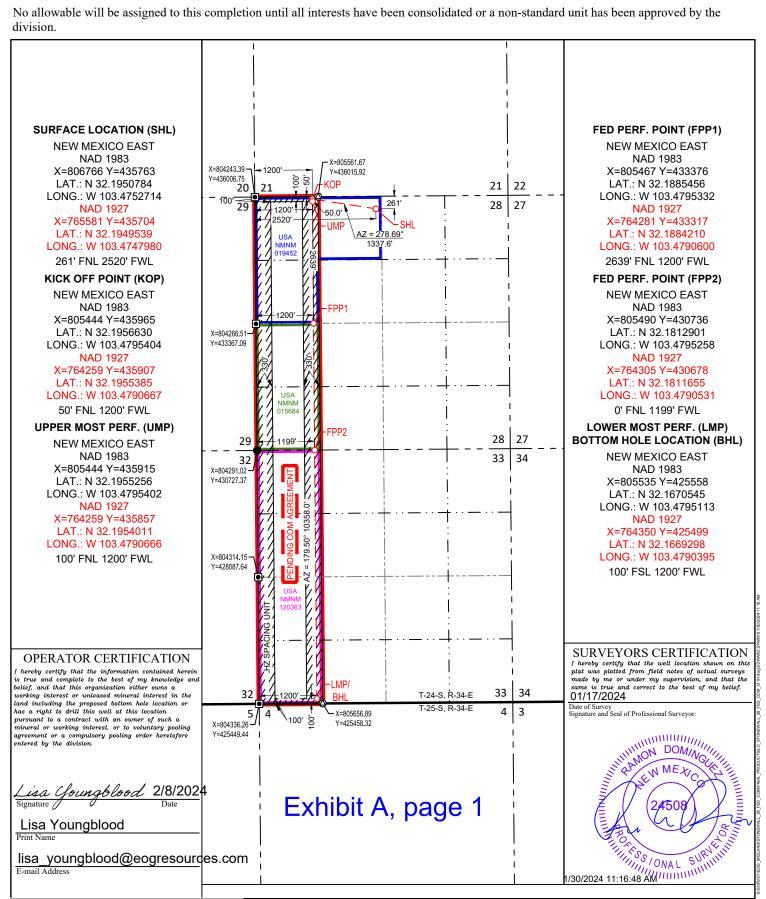
State of New Mexico Energy, Minerals & Natural Resources Department OIL CONSERVATION DIVISION 1220 South St. Francis Dr. Santa Fe, New Mexico 87505

Form C-102 Revised August 1, 2011 Submit one copy to appropriate District Office

☐ AMENDED REPORT

WELL LOCATION AND ACREAGE DEDICATION PLAT

A	PI Number		Pool Code Pool Name						
30-025-			96	434		Red Hills; Bone Spring, North			
Property Co	ode		Property Name Well Number						nber
321477				ST	ONEWALL 28 I	ED COM		51	1H
OGRID N	0.				Operator Name			Elevation	on
7377				EC	OG RESOURC	ES, INC.		34	96'
	Surface Location								
UL or lot no.	Section	Township	Range	Lot Idn	Feet from the	North/South line	Feet from the	East/West line	County
C	28	24-S	34-E	-	261'	NORTH	2520'	WEST	LEA
	Bottom Hole Location If Different From Surface								
UL or lot no.	Section	Township	Range	Lot Idn	Feet from the	North/South line	Feet from the	East/West line	County
M	33	24-S	34-E	-	100'	SOUTH	1200'	WEST	LEA
Dedicated Acres	Joint or	Infill	Consolidated Co	de Ord	er No.	-	_	_	
320.00			PENDING COM AGREEMENT						



1625 N. French Dr., Hobbs, NM 88240 Phone: (575) 393-6161 Fax: (575) 393-0720 District II 811 S. First St., Artesia, NM 88210 Phone: (575) 748-1283 Fax: (575) 748-9720 1000 Rio Brazos Road, Aztec, NM 87410 Phone: (505) 334-6178 Fax: (505) 334-6170 1220 S. St. Francis Dr., Santa Fe, NM 87505 Phone: (505) 476-3460 Fax: (505) 476-3462

State of New Mexico Energy, Minerals & Natural Resources Department OIL CONSERVATION DIVISION 1220 South St. Francis Dr. Santa Fe, NM 87505

FORM C-102 Revised August 1, 2011 Submit one copy to appropriate **District Office**

AMENDED REPORT


WELL LOCATION AND ACREAGE DEDICATION PLAT

'API Numbe	er	² Pool Code	'Pool Name	
30-025- 964		96434	Red Hills; Bone Spring, North	
⁴ Property Code		⁵ Pr	operty Name	⁶ Well Number
321477		STONEWAI	403H	
⁷ OGRID №.		⁸ O _l	perator Name	⁹ Elevation
7377		EOG RES	3497'	

¹⁰Surface Location

UL or lot no.	Section 28	Township 24-S	Range 34-E	Lot Idn —	Feet from the 322'	North/South line NORTH	Feet from the 2431'	East/West line WEST	County LEA
	11Bottom Hole Location If Different From Surface								
UL or lot no.	Section 33	Township 24-S	Range 34-E	Lot Idn —	Feet from the 100'	North/South line SOUTH	Feet from the 1651'	East/West line WEST	LEA
12Dedicated Acres 640.00	¹³ Joint or ¹		onsolidation Co	de ¹⁵ Ord		300111	1001		

No allowable will be assigned to this completion until all interests have been consolidated or a non-standard unit has been approved by the division.



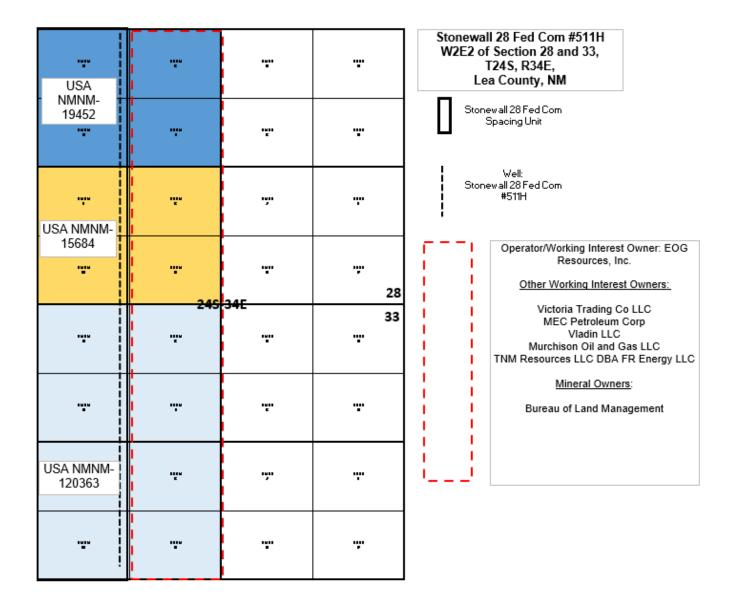


Exhibit B



February 5, 2024

Certification of Ownership

I have reviewed the ownership of the oil and gas leasehold in Sections 28 and 33-24S-34E, Lea County, New Mexico, for purposes of the unorthodox location for EOG's Stonewall 28 Fed Com #511H well located in the NE/4NW/4 of Section 28-24S-34E. As of the date of this letter, the affected parties are:

- EOG Resources, Inc. 5509 Champions Dr. Midland, TX 79706
- Bureau of Land Management 301 Dinosaur Tr. Santa Fe, NM 87508
- 3. Victoria Trading Co. LLC PO BOX 1077 Edinburg, TX 78540
- 4. MEC Petroleum Corp PO BOX 11265 Midland, TX 79702
- 5. Vladin, LLC PO BOX 100 Artesia, NM 88211
- 6. Murchison Oil and Gas, LLC 7250 Dallas Parkway, Suite 1400 Legacy Tower One Plano, TX 75024
- 7. TNM Resources, LLC DBA FR Energy LLC 116 Witte Rd. Suite 400 Houston, TX 77055

Exhibit C

Sincerely,

EOG Resources, Inc.

Laci Stretcher Land Specialist Notice List for Stonewall 28 Fed Com 511H Non-Standard Location EOG Resources, Inc.
Notice List

New Mexico Oil Conservation Division Attn: Mr. Leonard Lowe 1220 South St. Francis Drive Santa Fe, NM 87505 Via NMOCD Online

Victoria Trading Co. LLC PO Box 1077 Edinburg, TX 78540 7021 2720 0000 6697 0173

Murchison Oil & Gas, LLC 7250 Dallas Parkway, Suite 1400 Legacy Tower One Plano, TX 75024 7021 0350 0000 2500 6821 Bureau of Land Management Attn: Jonathon Shepard 620 E. Green Street Carlsbad, NM 88220 7021 2720 0000 6697 0180

MEC Petroleum Corp PO Box 11265 Midland, TX 79702 7021 0350 0000 2500 6869

TNM Resources, LLC DBA FR Energy LLC 116 Witte Rd., Suite 400 Houston, TX 77055 7021 0350 0000 2500 6838 EOG Resources 5509 Champions Dr Midland, TX 79706

Vladin, LLC PO Box 100 Artesia, NM 88211 7021 0350 0000 2500 6852

Exhibit D



Lisa Youngblood Phone: (432) 247-6331 Email: lisa youngblood@eogresources.com

February 8, 2024

VIA CERTIFIED MAIL

TO: AFFECTED PARTIES

Re: Application of EOG Resources, Inc. for administrative approval of an unorthodox well location for its Stonewall 28 Fed Com 514H well dedicated to the W2W2 of Section 28 and W2W2 of Section 33, Township 24 South, Range 34 East, NMPM, Lea County, New Mexico.

Ladies and Gentlemen:

Enclosed is a copy of the above-referenced application which was filed with the New Mexico Oil Conservation Division on this date. Any objection to this application must be filed in writing within twenty days from this date with the applicant and the New Mexico Oil Conservation Division, 1220 South St. Francis Drive, Santa Fe, New Mexico, 87505. If no objection is received within this twenty-day period, this application may be approved administratively by the Division.

If you have any questions about this application, please contact the following:

Laci Stretcher
EOG Resources, Inc.
(432) 247-6362
Laci Stretcher@eogresources.com

Very truly yours,

Lisa Youngblood Regulatory Specialist

Lisa Goungblood

Received by OCD: 2/8/2024 1:59:52 PM



P.O. Box 2267, Midland, Texas 79702 Phone: (432) 686-3600 Fax: (432) 686-3773

February 2, 2024

Re: EOG Resources NSL Application

Stonewall 28 Fed Com #511H

To whom it may concern:

A non-standard location is necessary to develop the Bone Spring formation, specifically the Second Bone Spring, in this section efficiently and in an economic manner. A non-standard location optimizes pressures related to the completion and production drawdown of the wells and is expected to yield a higher ultimate recovery than a standard location, thereby preventing waste and protecting correlative rights.

Sincerely,

EOG Resources

Tony Tran

Reservoir Engineer

District I
1625 N. French Dr., Hobbs, NM 88240
Phone: (575) 393-6161 Fax: (575) 393-0720

District II 811 S. First St., Artesia, NM 88210 Phone:(575) 748-1283 Fax:(575) 748-9720

District III 1000 Rio Brazos Rd., Aztec, NM 87410 Phone:(505) 334-6178 Fax:(505) 334-6170

1220 S. St Francis Dr., Santa Fe, NM 87505 Phone:(505) 476-3470 Fax:(505) 476-3462

State of New Mexico Energy, Minerals and Natural Resources Oil Conservation Division 1220 S. St Francis Dr. **Santa Fe, NM 87505**

CONDITIONS

Action 312729

CONDITIONS

Operator:	OGRID:
EOG RESOURCES INC	7377
5509 Champions Drive	Action Number:
Midland, TX 79706	312729
	Action Type:
	[UF-NSL] Non-Standard Location (NSL)

CONDITIONS

Created By	Condition	Condition Date
llowe	None	2/8/2024