ID NO. 316161 **NSL - 871**

RECEIVED: 02/21/24

REVIEWER:

TYPE:

APP NO:

pLEL2405260899

ABOVE THIS TABLE FOR OCD DIVISION USE ONLY

NEW MEXICO OIL CONSERVATION DIVISION

- Geological & Engineering Bureau – 1220 South St. Francis Drive, Santa Fe, NM 87505



ADMINISTRATIVE APPL	
THIS CHECKLIST IS MANDATORY FOR ALL ADMINISTRATIVE REGULATIONS WHICH REQUIRE PROCESSIN	E APPLICATIONS FOR EXCEPTIONS TO DIVISION RULES AND IG AT THE DIVISION LEVEL IN SANTA FE
Applicant: EOG Resources Inc. Well Name: Antero 14 Fed Com 586H	OGRID Number: 7377 API: 30-025-51812
Pool: Red Hills; Lower Bone Spring	
Red Tills, Lower Boile Spring	Pool Code: 51020
SUBMIT ACCURATE AND COMPLETE INFORMATION INDICATE	
1) TYPE OF APPLICATION: Check those which apply A. Location – Spacing Unit – Simultaneous Dec NSL NSP(PROJECT AREA)	
B. Check one only for [1] or [1] [1] Commingling – Storage – Measurement DHC CTB PLC PC [11] Injection – Disposal – Pressure Increase WFX PMX SWD IPI	□ols □olm
2) NOTIFICATION REQUIRED TO: Check those which A. Offset operators or lease holders B. Royalty, overriding royalty owners, reven C. Application requires published notice D. Notification and/or concurrent approva E. Notification and/or concurrent approva F. Surface owner G. For all of the above, proof of notification H. No notice required	Application Content Complete Complete
3) CERTIFICATION: I hereby certify that the informat administrative approval is accurate and comple understand that no action will be taken on this a notifications are submitted to the Division.	te to the best of my knowledge. I also
Note: Statement must be completed by an individ	dual with managerial and/or supervisory capacity.
	02/21/2024
Lisa Youngblood	Date
Print or Type Name	
7,4	432-247-6331
	Phone Number
Lisa Goungblood	
•	lisa_youngblood@eogresources.com
Signature	e-mail Address



Lisa Youngblood Phone: (432) 247-6331 Email: lisa youngblood@eogresources.com

February 21, 2024

VIA ONLINE FILING

Dylan Fuge, OCD Director Oil Conservation Division New Mexico Department of Energy, Minerals, and Natural Resources 1220 South St. Francis Drive Santa Fe, New Mexico 87505

Re: Application of EOG Resources, Inc. for administrative approval of an unorthodox well location for its Antero 14 Fed Com 586H well dedicated to the E2 of Section 11 and NE4 of Section 14, Township 25 South, Range 33 East, NMPM, Lea County, New Mexico.

Dear Director Fuge,

EOG Resources, Inc. (OGRID No. 7377) seeks administrative approval of an unorthodox well location for its Antero 14 Fed Com 586H well (API No. 30-025-51812). The spacing unit dedicated to the well is comprised of the E2 of Section 11 and NE4 of Section 14, Township 25 South, Range 33 East, NMPM, Lea County, New Mexico and is within the Red Hills; Lower Bone Spring (51020). The horizontal spacing unit for the well is approximately 480 acres and does not include proximity tracts.

This well has not yet been drilled. It is proposed to be drilled as follows:

- The <u>surface location</u> is located 2638 feet from the North line, 1336 feet from the West line (Unit F) of Section 14,
- The <u>bottom hole location</u> is located 100 feet from the North line, 2552 feet from the East line (Unit B) of Section 11,
- The <u>first take point</u> is located 2536 feet from the North line, 2552 feet from the East line (Unit G) of Section 14,
- The <u>last take point</u> is located 100 feet from the North line, 2552 feet from the East line (Unit B) of Section 11.

The acreage is governed by the Division's statewide rules. The proposed completed interval is unorthodox because it will be closer than 330 feet to the eastern boundary. It encroaches on the spacing units in the W2 of Section 11 and NW4 of Section 14. Approval of the unorthodox location

will allow EOG to use its preferred well spacing plan for horizontal wells, which will prevent waste.

Exhibit A is the pending C-102 sundry that shows a change in the horizontal lateral, spacing unit, designated pool and well number change. This plat also shows the location of the proposed well, including the proposed unorthodox, completed interval. The proposed completed interval encroaches on the spacing unit/tracts to the west. The second page of Exhibit A is the approved original C-102 in the APD.

Exhibit B is a plat that shows the Antero 14 Fed Com 102H well in relation to the adjoining spacing units/tracts to the west.

Exhibit C is a certification from the landman indicating that he has reviewed the tracts affected by this request. Exhibit C includes a list of the affected parties and **Exhibit D** provides proof that a copy of this application, including exhibits, was mailed to each affected party. This notice advises affected parties that any objection must be filed in writing with the Division within 20 days from the date the Division receives the application.

Exhibit E is a statement from a petroleum engineer providing justification for the requested non-standard location.

Thank you for your attention to this matter.

Very truly yours,

Lisa Youngblood Regulatory Specialist

Regulatory Specialist

Lisa Goungblood

DISTRICT I

1625 N. French Dr., Hobbs, NM 88240
Phone: (575) 393-0161 Fast: (575) 393-0720

DISTRICT II

811 S. First St., Artesia, NM 88210
Phone: (575) 748-9720

DISTRICT III

1000 Rio Brazos Rd., Aztee, NM 87410
Phone: (505) 334-6178 Fast: (505) 334-6170

DISTRICT IV

1220 S. St. Francis Dr., Santa Fe, NM 87505
Phone: (505) 476-3460 Fast: (505) 476-3462

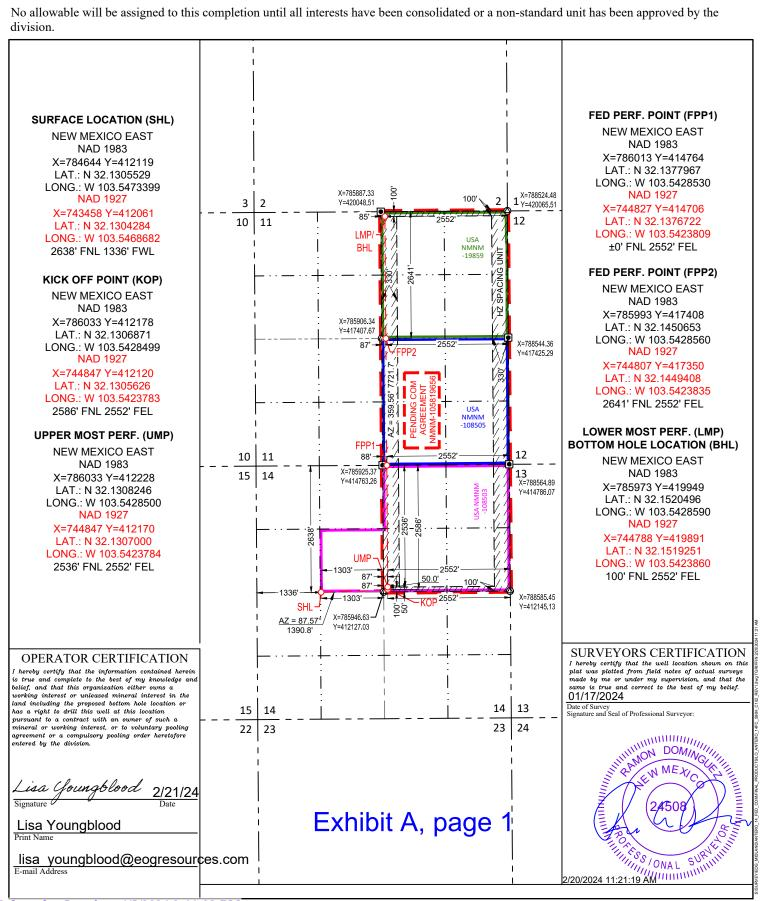
State of New Mexico Energy, Minerals & Natural Resources Department OIL CONSERVATION DIVISION 1220 South St. Francis Dr. Santa Fe, New Mexico 87505

Form C-102 Revised August 1, 2011 Submit one copy to appropriate District Office

☐ AMENDED REPORT

WELL LOCATION AND ACREAGE DEDICATION PLAT

	PI Number	.				Pool Name					
3	0-025- 51812		51020			Red Hills; Lower Bone Spring					
Property Co	ode		•		Property Name			Well Nur	Well Number		
32648	1			P	ANTERO 14 FE	ED COM		58	6H		
OGRID N	0.				Operator Name			Elevation	on		
7377				E	OG RESOURC	ES, INC.		33	57'		
Surface Location											
UL or lot no.	Section	Township	Range	Lot Idn	Feet from the	North/South line	Feet from the	East/West line	East/West line County		
F	14	25-S	33-E	-	2638'	NORTH	1336'	WEST	WEST LEA		
Bottom Hole Location If Different From Surface											
UL or lot no.	Section	Township	Range	Lot Idn	Feet from the	North/South line	Feet from the	East/West line	County		
В	11	25-S	33-E	-	100'	NORTH	2552'	EAST	LEA		
Dedicated Acres	Joint or	Infill	Consolidated Coo	le Oro	ler No.		_				
480.00			PENDING COM AGREEMENT: NMNM-105819656								



Section Township

Range

Lot Idn

County

District I 1625 N. French Dr., Hobbs, NM 88240 Phone: (575) 393-6161 Fax: (575) 393-0720 District II 811 S. First St., Artesia, NM 88210 Phone: (575) 748-1283 Fax: (575) 748-9720 District III District III

1000 Rio Brazos Road, Aztec, NM 87410

Phone: (505) 334-6178 Fax: (505) 334-6170 District IV 1220 S. St. Francis Dr., Santa Fe, NM 87505 Phone: (505) 476-3460 Fax: (505) 476-3462

State of New Mexico Energy, Minerals & Natural Resources Department OIL CONSERVATION DIVISION 1220 South St. Francis Dr. Santa Fe, NM 87505

FORM C-102 Revised August 1, 2011 Submit one copy to appropriate **District Office**

AMENDED REPORT

WELL LOCATION AND ACREAGE DEDICATION PLAT

4Property Code 5Property Name 6Well Number 326481 ANTERO 14 FED COM 753H 7OGRID No. *Operator Name 9Elevation 7377 EOG RESOURCES, INC. 3358'	¹ API Numbe 30-025	-30-025-51812 ² Pool Code 98094	Bobcat Draw; Upper W	/olfcamp
The state of the s			1 0	
		•	•	


[™]Surface Location Feet from the North/South line

Feet from the

East/West line

K	14	25-S	33-E		2548'	SOUTH	1522'	WEST	LEA
¹¹ Bottom Hole Location If Different From Surface									
UL or lot no.	Section	Township	Range	Lot Idn	Feet from the	North/South line	Feet from the	East/West line	County
C	11	25-S	33-E	-	100'	NORTH	2180'	WEST	LEA
12Dedicated Acres	¹³ Joint or l	nfill 14Co	onsolidation Co	de ¹⁵ Ord	er No.				
480.00					PENDING	COM AGREI	EMENT NMI	NM 1058247	81

No allowable will be assigned to this completion until all interests have been consolidated or a non-standard unit has been approved by the division.



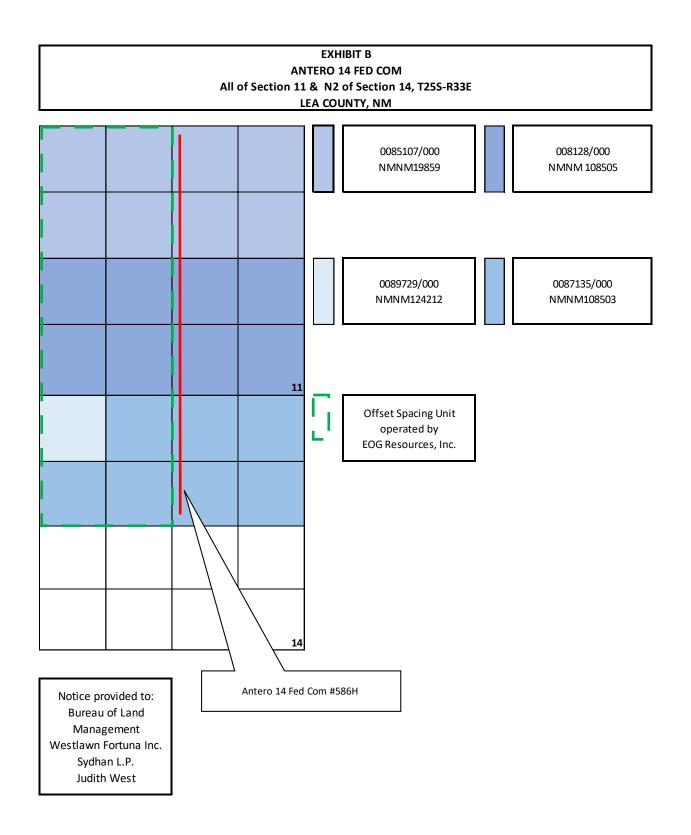


Exhibit B



February 13, 2024

Certification of Ownership

I have reviewed the ownership of the oil and gas leasehold in Section 11: All & 14: N2 25S-33E, Lea County, New Mexico, for purposes of the unorthodox location for EOG's Antero 14 Fed Com #586H well located in the E2 of Section 11 and NE4 of Section 14-25S-33E. As of the date of this letter, the affected parties are:

- EOG Resources, Inc. 5509 Champions Dr. Midland, TX 79706
- Westlawn Fortuna Inc. 3500 Maple Ave., Suite 1080 Dallas, Texas 75219
- 3. Sydhan, L.P. P.O. Box 92349 Austin, TX 78709
- 4. Judith West P.O. Box 1948 Cullman, AL 35056
- Bureau of Land Management 620 E. Green Street Carlsbad, NM 88220

Sincerely,

EOG Resources, Inc.

Daniel Koury Landman II

Exhibit C

Notice List for Antero 14 Fed Com 586H Non-Standard Location EOG Resources, Inc.
Notice List

New Mexico Oil Conservation Division Attn: Mr. Leonard Lowe 1220 South St. Francis Drive Santa Fe, NM 87505 Via NMOCD Online

Westlawn Fortuna Inc. 3500 Maple Ave, Suite 1080 Dallas, TX 75219 7021 0350 0000 2500 6760 Bureau of Land Management Attn: Jonathon Shepard 620 E. Green Street Carlsbad, NM 88220 7021 0350 0000 2500 6777

Sydhan, L.P. P.O. Box 92349 Austin, TX 78709 7021 0350 0000 2500 6753 Judith West P.O. Box 1948 Cullman, AL 35056 7021 0350 0000 2500 6746

EOG Resources

5509 Champions Dr

Midland, TX 79706

Exhibit D



Lisa Youngblood Phone: (432) 247-6331 Email: lisa_youngblood@eogresources.com

February 21, 2024

VIA CERTIFIED MAIL

TO: AFFECTED PARTIES

Re: Application of EOG Resources, Inc. for administrative approval of an unorthodox well location for its Antero 14 Fed Com 586H well dedicated to the E2 of Section 11 and NE4 of Section 14, Township 25 South, Range 33 East, NMPM, Lea County, New Mexico.

Ladies and Gentlemen:

Enclosed is a copy of the above-referenced application which was filed with the New Mexico Oil Conservation Division on this date. Any objection to this application must be filed in writing within twenty days from this date with the applicant and the New Mexico Oil Conservation Division, 1220 South St. Francis Drive, Santa Fe, New Mexico, 87505. If no objection is received within this twenty-day period, this application may be approved administratively by the Division.

If you have any questions about this application, please contact the following:

Daniel Koury
EOG Resources, Inc.
(432) 686-3713
Daniel Koury@eogresources.com

Very truly yours,

Lisa Youngblood Regulatory Specialist

Lisa Goungblood

Released to Imaging: 4/5/2024 3:11:38 PM



Janurary 31, 2024

EOG Resources, Inc. 5509 Champions Drive Midland, TX 79706 (432) 686-3600

P.O. Box 2267 Midland, TX 79702

RE: EOG Resources NSL Application

Antero 14 Fed Com #586H

To Whom It May Concern:

A non-standard location is necessary to develop the Third Bone Spring formation in this section efficiently and in an economic manner. A non-standard location optimizes pressures related to the completion and production drawdown of the wells and is expected to yield a higher ultimate recovery than a standard location, thereby preventing waste and protecting correlative rights.

Sincerely,

EOG Resources, Inc.

Anthony Small

Anthony Small

Reservoir Engineer

Exhibit E

District I
1625 N. French Dr., Hobbs, NM 88240
Phone: (575) 393-6161 Fax: (575) 393-0720

District II 811 S. First St., Artesia, NM 88210 Phone:(575) 748-1283 Fax:(575) 748-9720

District III 1000 Rio Brazos Rd., Aztec, NM 87410 Phone:(505) 334-6178 Fax:(505) 334-6170

1220 S. St Francis Dr., Santa Fe, NM 87505 Phone:(505) 476-3470 Fax:(505) 476-3462

State of New Mexico Energy, Minerals and Natural Resources Oil Conservation Division 1220 S. St Francis Dr. **Santa Fe, NM 87505**

CONDITIONS

Action 316161

CONDITIONS

Operator:	OGRID:
EOG RESOURCES INC	7377
5509 Champions Drive	Action Number:
Midland, TX 79706	316161
	Action Type:
	[UF-NSL] Non-Standard Location (NSL)

CONDITIONS

Created By		Condition Date
llowe	None	2/21/2024