ID NO. 319963		NSL -	8734		Revised March 23, 20
RECEIVED 03/04/24	REVIEWER:	TYPE:	OCD DIVISION USE O		<u>EL240653744</u>
	- Geolog	CO OIL CONSI ical & Enginee Francis Drive, S	RVATION ering Bure	DIVISION au –	
a ca		RATIVE APPLIC			
THIS CHECKLI		ALL ADMINISTRATIVE AF REQUIRE PROCESSING			IVISION RULES AND
Applicant: <u>Novo Oil &amp;</u> Well Name: <u>Rana Sal</u>				OGRID	Number: <u>372920</u>
Pool: Purple Sage; Wo					de: <u>98220</u>
		INDICATED	BELOW	PROCESS THE	E TYPE OF APPLICATIO
1) TYPE OF APPLICATIO A. Location – Spo NSL	acing Unit – Simu	ultaneous Dedic			
DHC [ II ] Injection -	ing – Storage –	PLC PC sure Increase –	Inhanced	□OLM Oil Recovery □PPR	FOR OCD ON
C. Application	ators or lease he erriding royalty n requires publis n and/or concu n and/or concu ner e above, proof	olders owners, revenue hed notice rent approval b rent approval b	e owners by SLO by BLM	on is attache	Notice Comple Application Content Complete
3) <b>CERTIFICATION:</b> I he administrative appr understand that <b>no</b> notifications are sul	oval is <b>accurate</b> <b>action</b> will be t pomitted to the D	e and <b>complete</b> aken on this app vivision.	to the bes plication u	st of my know ntil the require	ledge. I also ed information and
	ement must be comp	bleted by an individuo	II with manage	erial and/or superv	isory capacity.
Jaclyn M. McLean				03/04/2024	
Print or Type Name	i a ser reg		Da	te	
				505-982-4	554
tach	N.M.			one Number nclean@hinklel	awfirm.com
Signature			e-r	nail Address	

Received by OCD: 3/4/2024 2:28:53 PM



hinklelawfirm.com

# HINKLE SHANOR LLP

ATTORNEYS AT LAW P.O. BOX 2068 SANTA FE, NEW MEXICO 87504 505-982-4554 (FAX) 505-982-8623

WRITER: Jaclyn M. McLean, Partner jmclean@hinklelawfirm.com

March 4, 2024

## VIA ONLINE FILING

Dylan Fuge, Director Oil Conservation Division Energy, Minerals and Natural Resources Department 1220 South Saint Francis Drive Santa Fe, New Mexico 87505

## Re: Novo Oil & Gas Northern Delaware, LLC Request for Administrative Approval of Unorthodox Well Location

Rana Salda 0503 Fed Com 204H S/2 SE/4 of Section 5, S/2 S/2 of Section 4, and SW/4 SW/4 of Section 3, Township 23 South, Range 29 East, Eddy County, New Mexico Purple Sage; Wolfcamp Pool (Code 98220)

Dear Mr. Fuge,

In accordance with Division Rules 19.15.16.15(C)(6) and 19.15.15.13 NMAC and applicable rules governing acreage and well location requirements for the Purple Sage; Wolfcamp Pool (Code 98220), Novo Oil & Gas Northern Delaware, LLC ("Novo") (OGRID No. 372920) seeks administrative approval of an unorthodox well location for its Rana Salada 0503 Fed Com 204H well, in a 280-acre, more or less, non-standard horizontal spacing unit underlying the S/2 SE/4 of Section 5, S/2 S/2 of Section 4, and SW/4 SW/4 of Section 3, Township 23 South, Range 29 East, Eddy County, New Mexico.

The location for the Rana Salada 0503 Fed Com 204H well is as follows:

- Surface Hole Location: 544' FNL and 2296' FWL (Unit C) of Section 8
- First Take Point: 330' FSL and 2540' FEL (Unit O) of Section 5
- Last Take Point: 330' FSL and 990' FWL (Unit M) of Section 3
- Bottom Hole Location: 330' FSL and 990' FWL (Unit M) of Section 3

Since this acreage is governed by the Division's special pool rules included in Order No. R-14262, the completed interval of the well will be unorthodox because it is closer than 330' to the eastern boundary of the existing horizontal spacing unit. As explained in the engineering statements included as **Exhibit A**, approval of the unorthodox, completed interval is necessary to allow Novo to use its preferred well spacing plan for horizontal wells in this area, which will

PO BOX 10 ROSWELL, NEW MEXICO 88202 (575) 622-6510 FAX (575) 623-9332 7601 JEFFERSON ST NE · SUITE 180 ALBUQUERQUE, NEW MEXICO 87109 505-858-8320 (FAX) 505-858-8321 March 4, 2024 Page 2

maximize recovery and prevent waste.

**Exhibit B** is a Form C-102 showing the Rana Salada 0503 Federal Com 224H well encroaches on the tracts to the west in the E/2 W/2 of Section 5.

**Exhibit C** is a plat for Sections 3, 4, 5, 6, and 8 of Township 23 South, Range 29 East, that shows the Rana Salada 0503 Federal Com 224H well in relation to the adjoining tracts/proposed spacing units. The designated operator of the offsetting unit is Novo.

**Exhibit D** is a spreadsheet that identifies all affected persons who were sent a copy of this application and attachments by certified mail advising that any objections must be filed in writing with the Division within 20 days from the date the Division receives the application.

Thank you for your attention to this matter. Please let me know if you require additional information.

Very truly yours,

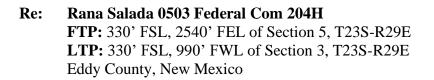
/s/ Jaclyn M. McLean Jaclyn M. McLean



300 N. MARIENFELD STREET, SUITE 1000 MIDLAND, TX 79701

**OFFICE** 432.695.4222 **FAX** 432.695.4063

#### 2/28/2024



To Whom It May Concern,

Novo Oil and Gas Northern Delaware, LLC, as a wholly-owned subsidiary of Permian Resources Operating, LLC ("Permian") respectfully requests administrative approval of a nonstandard location for the Rana Salada 0503 Federal Com #204H to allow the completed interval to be less than 330 feet from the western boundary of the existing 236.82-acre horizontal spacing unit. Due to common ownership and operational efficiencies, approval of a non-standard location will allow for optimal recovery of resource, thus preventing waste and protecting correlative rights. Permian requests approval of this non-standard location to avoid causing wasted resources and reducing the production of the wells listed above.

Sincerely,

Benedikt Scheifele

**Benedikt Scheifele** Asset Team Lead Permian Resources Operating, LLC

1625 N. French Dr., Hobbs, NM 88240

811 S. First St., Artesia, NM 88210

Phone: (575) 393-6161 Fax: (575) 393-0720

Phone: (575) 748-1283 Fax: (575) 748-9720

1000 Rio Brazos Road, Aztec, NM 87410

Phone: (505) 334-6178 Fax: (505) 334-6170

1220 S. St. Francis Dr., Santa Fe, NM 87505

Phone: (505) 476-3460 Fax: (505) 476-3462

District I

District II

District III

District IV

Form C-102 Revised August 1, 2011 Submit one copy to appropriate District Office

AMENDED REPORT

#### FTP

			CATIO	N AND ACK	EAGE DEDIC	ATION PLA	1	
PI Number	er <sup>2</sup> Pool Code				<sup>3</sup> Pool Name			
5-5406	65	5 98220			PURPLE SAGE: WOLFCAMP			
ode				<sup>5</sup> Property 1				
	RANA SALADA 0503 FED COM 204					204H		
0.	<sup>8</sup> Operator Name <sup>9</sup> Ele					<sup>9</sup> Elevation		
	NOVO OIL & GAS NORTHERN DELAWARE, LLC 3064.5					3064.5		
<sup>10</sup> Surface Location								
Section	Township	Range	Lot Idn	Feet from the	North/South line	Feet from the	East/West line	County
8	23 S	29 E		544	NORTH	2296	WEST	EDDY
" Bottom Hole Location If Different From Surface								
Section	Township	Range	Lot Idn	Feet from the	North/South line	Feet from the	East/West line	County
3	23 S	29 E		330	SOUTH	990	WEST	EDDY
<sup>13</sup> Joint	or Infill <sup>14</sup>	Consolidation	n Code	de <sup>15</sup> Order No.				
	5-5406 de b. Section 8 Section 3	5-54065 de Section Township 8 23 S Section Township 3 23 S	5-54065 de  Section Township Range 8 23 S 29 E II Section Township Range 3 23 S 29 E II	5-54065 98220 de RAN b. NOVO OIL & Section Township Range Lot Idn 8 23 S 29 E H Bottom He Section Township Range Lot Idn 3 23 S 29 E	5-54065     98220       ide     5 Property I       RANA SALADA 0     8 Operator I       NOVO OIL & GAS NORTH     10 Surface       Section     Township     Range       23 S     29 E     544       Bottom Hole Location       Section     Township     Range       23 S     29 E     330	5-54065     98220     PUR       ide     5 Property Name       RANA SALADA 0503 FED COM       io.     * Operator Name       NOVO OIL & GAS NORTHERN DELAWAI       io Surface Location       Section     Township     Range     Lot Idn     Feet from the     North/South line       8     23 S     29 E     544     NORTH       IBottom Hole Location If Different From       Section     Township     Range     Lot Idn     Feet from the     North/South line       3     23 S     29 E     330     SOUTH	5-54065       98220       PURPLE SAGE; Normal Same         Section       * Property Name         RANA SALADA 0503 FED COM         * Operator Name         NOVO OIL & GAS NORTHERN DELAWARE, LLC         '' Surface Location         Section       Township       Range       Lot Idn       Feet from the       North/South line       Feet from the         8       23 S       29 E       104       544       NORTH       2296         '' Bottom Hole Location If Different From Surface         Section       Township       Range       Lot Idn       Feet from the       North/South line       Feet from the         3       23 S       29 E       330       SOUTH       990	5-54065       98220       PURPLE SAGE; WOLFCAMP         de       * Property Name       * Property Name         RANA SALADA 0503 FED COM       * Operator Name         NOVO OIL & GAS NORTHERN DELAWARE, LLC       * Operator Name         Section       Township       Range       Lot Idn       Feet from the       North/South line       Feet from the       East/West line         8       23 S       29 E       10       544       NORTH       2296       WEST         ***********************************

State of New Mexico

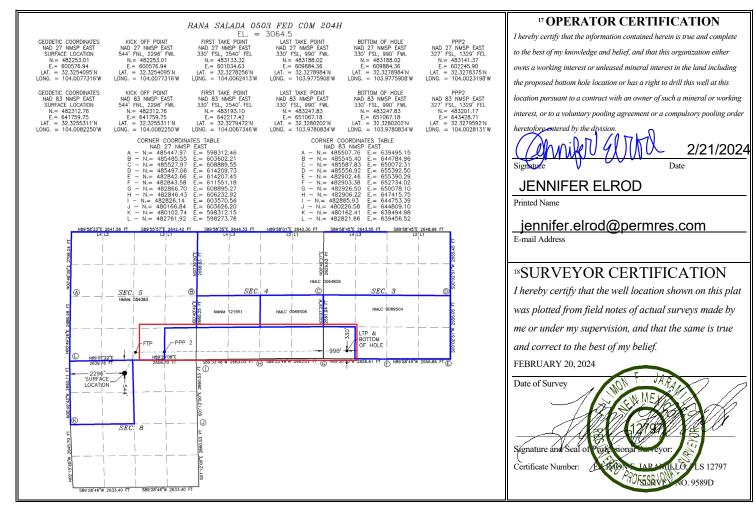
OIL CONSERVATION DIVISION

1220 South St. Francis Dr.

Santa Fe, NM 87505

Energy, Minerals & Natural Resources Department

No allowable will be assigned to this completion until all interests have been consolidated or a non-standard unit has been approved by the division.

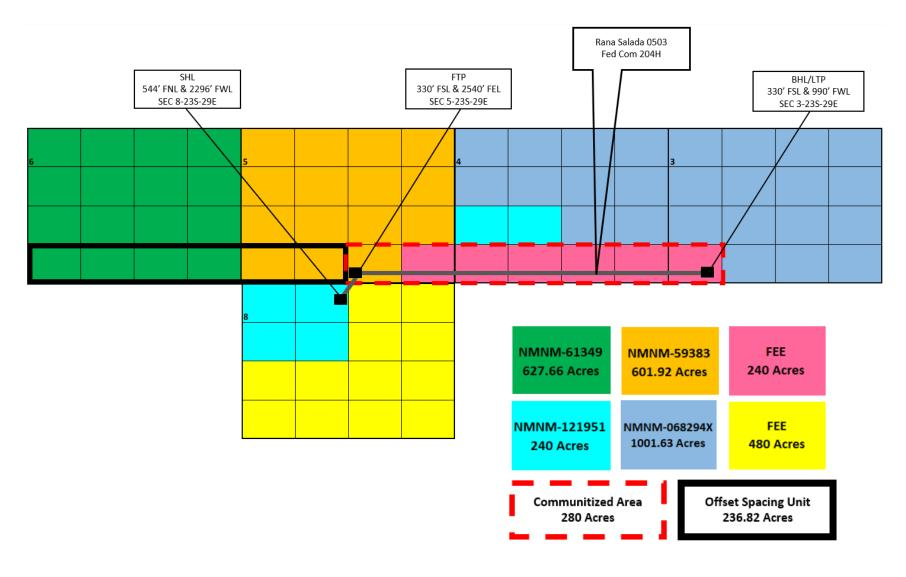


# **EXHIBIT B**

#### •

### Rana Salada 0503 Federal Com 204H NSL Map

S/2 SE/4 of Section 5, T23S-R29E and S/2 S/2 of Section 4, T23S-R29E and SW/4 SW/4 of Section 3, T23S-R29E, Eddy County, New Mexico (containing 280.00 acres, more or less)



**EXHIBIT C** 

### Rana Salada 0503 Federal Com 204H NSL Notification

S/2 SE/4 of Section 5, T23S-R29E and S/2 S/2 of Section 4, T23S-R29E and SW/4 SW/4 of Section 3, T23S-R29E, Eddy County, New Mexico (containing 280.00 acres, more or less)

Offset Proration Unit: S/2 S/2 of Section 6, T23S-R29E and S/2 SW/4 of Section 5, T23S-R29E, Eddy Co., NM (containing 236.82 acres, more or less)

#### **Notification Tracts:**

Tract 1: S/2 S/2 of Section 6, T23S-R29E				
Owner Type         Affected Party         WI Percentage         Date of Notices Sen				
WI Owner/Operator	Novo Oil and Gas Northern Delaware LLC	53.558951%	03/04/2024	
WI Owner	Northern Oil and Gas Inc	26.779476%	03/04/2024	
WI Owner	WPX Energy Permian LLC	19.661573%	03/04/2024	

Tract 2: S/2 SW/4 of Section 5, T23S-R29E				
Owner Type         Affected Party         WI Percentage         Date of Notices Sent				
WI Owner/Operator	Novo Oil and Gas Northern Delaware LLC	53.558951%	03/04/2024	
WI Owner	Northern Oil and Gas Inc	26.779476%	03/04/2024	
WI Owner	WPX Energy Permian LLC	19.661573%	03/04/2024	

This interest was contractually agreed upon through Joint Operating Agreements between all working interest owners.

# **EXHIBIT D**

•

Owner Information - 0503 Unit				
Owner Type	Affected Party	WI Percentage	Date of Notices Sent	
WI Owner/Operator	Novo Oil and Gas Northern Delaware LLC	66.666667%	03/04/2024	
WI Owner	Northern Oil and Gas Inc	33.333333%	03/04/2024	

Owner Information - 0504 Unit (234H)					
Owner Type         Affected Party         WI Percentage         Date of Notices Sent					
WI Owner/Operator	Novo Oil and Gas Northern Delaware LLC	64.114286%	03/04/2024		
WI Owner	Northern Oil and Gas Inc	32.057143%	03/04/2024		
WI Owner	OXY Y-1 Company	3.828571%	03/04/2024		

# **Compiled Owners and Addresses:**

Compiled Owner Information				
Owner Type	Affected Party	Mailing Address		
WI Owner/Operator	Novo Oil and Gas Northern Delaware LLC	1400 Woodloch Forest Drive, Suite 300, The Woodlands, TX 77380		
WI Owner	Northern Oil and Gas Inc	1350 Baker Road, Suite 400, Minnetonka, MN 55343		
WI Owner	WPX Energy Permian LLC	333 West Sheridan Avenue, Oklahoma City, OK 73102		
WI Owner	OXY Y-1 Company	PO Box 27570, Houston, TX 77227		
Mineral Interest	Bureau of Land Management	301 Dinosaur Trail, Santa Fe, NM 87508		

District I 1625 N. French Dr., Hobbs, NM 88240 Phone:(575) 393-6161 Fax:(575) 393-0720 District II

811 S. First St., Artesia, NM 88210 Phone:(575) 748-1283 Fax:(575) 748-9720

District III

1000 Rio Brazos Rd., Aztec, NM 87410 Phone:(505) 334-6178 Fax:(505) 334-6170

District IV 1220 S. St Francis Dr., Santa Fe, NM 87505 Phone: (505) 476-3470 Fax: (505) 476-3462

**State of New Mexico Energy, Minerals and Natural Resources Oil Conservation Division** 1220 S. St Francis Dr. Santa Fe, NM 87505

CONDITIONS

Operator:	OGRID:
Permian Resources Operating, LLC	372165
300 N. Marienfeld St Ste 1000	Action Number:
Midland, TX 79701	319963
	Action Type:
	[UF-NSL] Non-Standard Location (NSL)

## CONDITIONS

Created Condition Condition By Date llowe None 3/5/2024

Page 9 of 9