Re

1 of 7

		NSL - 8762	Revised March 23, 2019		
05/23/24	Reviewer:	TYPE:	APP NO; pLEL2414938181		
1:	- Geolog	ABOVE THIS TABLE FOR OCD DIVISION US ICO OIL CONSERVATIO gical & Engineering Bui Francis Drive, Santa Fe	n DIVISION		
			CHECKLIST FOR EXCEPTIONS TO DIVISION RULES AND		
		REQUIRE PROCESSING AT THE DIVISION			
plicant: <u>Permian Re</u>	<u>sources Ope</u>	rating, LLC	OGRID Number: <u>372615</u>		
II Name: Moran 9 F		<u>ا</u>	API: <u>30-025-52807</u>		
ol: <u>WC-025 G-09 S2</u>	13234		Pool Code: <u>98313</u>		
B. Check one only [1] Comminglir	y for [] or [] ng – Storage –	Measurement			
	Disposal – Pres	PLC PC OLS sure Increase – Enhance SWD IPI EOR	PPR		
	IRED TO: Chec tors or lease h	k those which apply.	FOR OCD ONLY Notice Complete		
B. Royalty, ove C. Application D. Notification	rriding royalty requires publis and/or concu and/or concu	owners, revenue owners	Application Content Complete		
G. For all of the H. No notice re	above, proof quired		ation is attached, and/or, ted with this application for		
and the state of the second second	val is accurat		est of my knowledge. I also		
	action will be t		until the required information and		

JACLYN M. MC Print or Type Name

MN

Date

505 - 982 - 455 Phone Number

jincleane hinklelonfin.

Released to Imaging: 8/5/2024 9:31:42 AM



hinklelawfirm.com

HINKLE SHANOR LLP

ATTORNEYS AT LAW P.O. BOX 2068 SANTA FE, NEW MEXICO 87504 505-982-4554 (FAX) 505-982-8623

WRITER: Jaclyn M. McLean, Partner jmclean@hinklelawfirm.com

May 22, 2024

VIA ONLINE FILING

Dylan Fuge, Director Oil Conservation Division Energy, Minerals and Natural Resources Department 1220 South Saint Francis Drive Santa Fe, New Mexico 87505

Re: Permian Resources Operating, LLC Request for Administrative Approval of Unorthodox Well Location

Moran 9 Fed Com 704H (API # 30-025-52807) E/2 E/2 of Sections 16 and 21, Township 21 South, Range 32 East, Lea County, New Mexico WC-025 G-09 S213234; Upper Wolfcamp (Code 98313)

Dear Mr. Fuge,

In accordance with Division Rules 19.15.16.15(C)(6) and 19.15.15.13 NMAC and applicable rules governing acreage and well location requirements for the Bilbrey Basin; Bone Spring Pool (Code 5695), Permian Resources Operating, LLC ("Permian Resources") (OGRID No. 372615) seeks administrative approval of an unorthodox well location for its Moran 9 Fed Com 704H well, located within a 320-acre, more or less, non-standard horizontal spacing unit comprising the E/2 E/2 of Sections 16 and 21, Township 21 South, Range 32 East, Lea County, New Mexico.

The location for the Moran 9 Fed Com 704H well is as follows:

- <u>Surface Hole Location</u>: 600' FSL and 1299' FEL (Unit P) of Section 9
- First Take Point: 100' FNL and 1100' FEL (Unit A) of Section 16
- Last Take Point: 100' FSL and 1100' FEL (Unit P) of Section 21
- Bottom Hole Location: 100' FSL and 1100' FEL (Unit P) of Section 21

The completed interval of the well will be unorthodox because it is closer than 330' to the eastern boundary of the adjacent horizontal spacing unit. As explained in the engineering statements included as **Exhibit A**, approval of the unorthodox, completed interval is necessary to allow Permian Resources to use its preferred well spacing plan for horizontal wells in this area, which will allow for operational efficiencies that will maximize recovery, prevent waste, and

PO BOX 10 ROSWELL, NEW MEXICO 88202 (575) 622-6510 FAX (575) 623-9332 7601 JEFFERSON ST NE · SUITE 180 ALBUQUERQUE, NEW MEXICO 87109 505-858-8320 (FAX) 505-858-8321 March 4, 2024 Page 2

protect correlative rights.

Exhibit B is a Form C-102 showing the Moran 9 Fed Com 704H well encroaches on the tracts to the east in the W/2 E/2 of Sections 16 and 21, Township 21 South, Range 32 East, Lea County, New Mexico.

Exhibit C is a plat for Sections 16 and 21, Township 21 South, Range 32 East, Lea County, New Mexico, that shows the Moran 9 Fed Com 704H well in relation to the adjoining tracts/proposed spacing units. Permian Resources owns 100% of the working interest and is the designated operator of the Moran 9 Fed Com 704H spacing unit and the adjoining affected tracts. Therefore, no notice to affected parties is required for this administrative application.

Thank you for your attention to this matter. Please let me know if you require additional information.

Very truly yours,

<u>/s/ Jaclyn M. McLean</u> Jaclyn M. McLean



300 N. MARIENFELD STREET, SUITE 1000 MIDLAND, TX 79701 OFFICE 432.695.4222 FAX 432.695.4063

May 20, 2024

RE: <u>Non-Standard Location Requests</u> Moran 9 Fed Com #704H FTP: 100' FNL, 1100' FEL of Section 16, T21S-R32E LTP: 100' FSL, 1100' FEL of Section 21, T21S-R32E Lea County, New Mexico

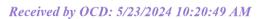
To Whom it May Concern,


Permian Resources Operating, LLC ("Permian") respectfully request administrative approval of a non-standard location for the Moran 9 Fed Com #704H to allow the completed interval to be less than 330 feet from the western boundary of the adjacent 640-ac horizontal spacing unit. Due to common ownership and operational efficiencies, approval of non-standard location will allow for optimal recovery of resource, thus preventing waste and protecting correlative rights. Permian request approval of this non-standard location to avoid causing wasted resources and reducing the production of the well listed above.

Sincerely,

Christian Herrington NM Asset Team Lead Permian Resources Operating, LLC

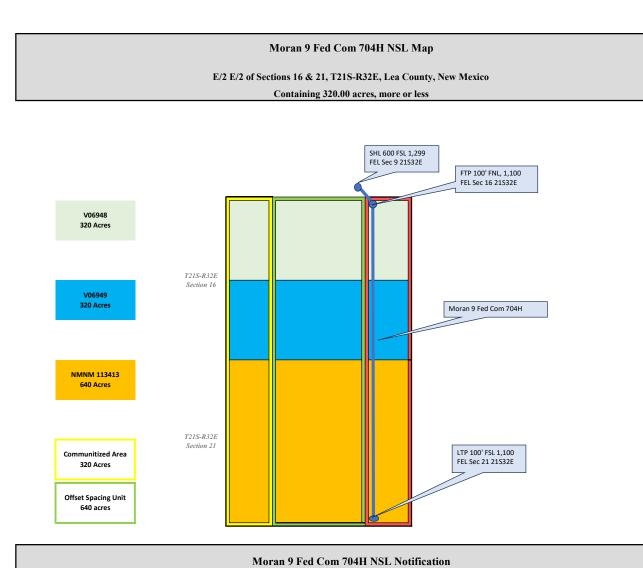
EXHIBIT A





Released to Imaging: 8/5/2024 9:31:42 AM

Form C-102 Revised August 1, 2011



ffset Proration Unit: W/2 E/2 & E/2 W/2 Section 21 and W/2 E/2 & E/2 W/2 Section 16, 21S-32E, Lea Co, NN

Notification Tracts

Tract 1 W/2 E/2 & E/2 W/2 Section 21, 21S-32E						
Owner Type	Affected Party WI Percentage N		Notices			
WI Owner Operator	Permian Resources Operating, LLC 100%		N/A			
Tract 2 W/2 E/2 & E/2 W/2 Section 16, 215-32E						
Owner Type	Affected Party	WI Percentage	Notices			
WI Owner Operator	Permian Resources Operating, LLC	100%	N/A			

*Permian Resources Operating, LLC owns 100% of the WI in both the Moran 9 Fed Com 704H and the Affected spacing unit

EXHIBIT C

.

District I 1625 N. French Dr., Hobbs, NM 88240 Phone:(575) 393-6161 Fax:(575) 393-0720 District II

811 S. First St., Artesia, NM 88210 Phone:(575) 748-1283 Fax:(575) 748-9720

District III

1000 Rio Brazos Rd., Aztec, NM 87410 Phone:(505) 334-6178 Fax:(505) 334-6170

District IV 1220 S. St Francis Dr., Santa Fe, NM 87505 Phone: (505) 476-3470 Fax: (505) 476-3462

State of New Mexico Energy, Minerals and Natural Resources Oil Conservation Division 1220 S. St Francis Dr. Santa Fe, NM 87505

CONDITIONS

Operator:	OGRID:
Permian Resources Operating, LLC	372165
300 N. Marienfeld St Ste 1000	Action Number:
Midland, TX 79701	347245
	Action Type:
	[UF-NSL] Non-Standard Location (NSL)

CONDITIONS

Created By		Condition Date
llowe	None	5/28/2024

Action 347245

Page 7 of 7