eised by QCP i 5/28/2024 8:28:24 AM Office <u>District I</u> – (575) 393-6161 1625 N. French Dr., Hobbs, NM 88240	State of New Mexico Energy, Minerals and Natural Resources	DHC-5403 Form C-103 Revised July 18, 2013 WELL API NO.
<u>District II</u> – (575) 748-1283 811 S. First St., Artesia, NM 88210 <u>District III</u> – (505) 334-6178 1000 Rio Brazos Rd., Aztec, NM 87410 <u>District IV</u> – (505) 476-3460 1220 S. St. Francis Dr., Santa Fe, NM 87505	OIL CONSERVATION DIVISION 1220 South St. Francis Dr. Santa Fe, NM 87505	30-045-38344 5. Indicate Type of Lease STATE FEE 6. State Oil & Gas Lease No. E-498-14
(DO NOT USE THIS FORM FOR PROPOSAL DIFFERENT RESERVOIR. USE "APPLICAT PROPOSALS.)	S AND REPORTS ON WELLS S TO DRILL OR TO DEEPEN OR PLUG BACK TO A ION FOR PERMIT" (FORM C-101) FOR SUCH s Well 🛛 Other	 7. Lease Name or Unit Agreement Name Gonsales State Com 8. Well Number 1N
2. Name of Operator Hilcorp Energy Company		9. OGRID Number 372171
3. Address of Operator 382 Road 3100, Aztec NM 87	410	10. Pool name or Wildcat Blanco Mesaverde/Basin Dakota
4. Well Location Unit Letter <u>I</u> : <u>1457</u> feet from Section 16 Townsh	n the <u>South</u> line and <u>1086</u> feet from the <u>East l</u> ine hip 30N Range 11W NMPM	County San Juan
	1. Elevation (Show whether DR, RKB, RT, GR, etc 5762' GR	

12. Check Appropriate Dox to indicate	Nature of Notice, Report of Other Data

NOTICE OF IN	TENTION TO:	SUBSEQUENT	RE	PORT OF:
PERFORM REMEDIAL WORK	PLUG AND ABANDON	REMEDIAL WORK		ALTERING CASING 🗌
TEMPORARILY ABANDON	CHANGE PLANS	COMMENCE DRILLING OPNS		P AND A
PULL OR ALTER CASING	MULTIPLE COMPL	CASING/CEMENT JOB		
DOWNHOLE COMMINGLE				
CLOSED-LOOP SYSTEM				
OTHER:		OTHER:		

13. Describe proposed or completed operations. (Clearly state all pertinent details, and give pertinent dates, including estimated date of starting any proposed work). SEE RULE 19.15.7.14 NMAC. For Multiple Completions: Attach wellbore diagram of proposed completion or recompletion.

It is intended to drill and complete the subject well in the Blanco Mesaverde (pool 72319)/Basin Dakota (pool 71599). The production will be commingled per Oil Conservation Division Order Number 11363. Commingling will not reduce the value of the production. The Bureau of Land Management has been notified in writing of this application.

Proposed perforations are: MV - 3800' - 4850'; DK - 6540' - 6900' These perforations are in TVD.

Hilcorp Energy will use a spinner method using the attached procedure. We will run this procedure after initial completion, 3 months, 6 months and 12 months to ensure allocations are stabilizing. Annual spinners will be ran until allocations have stabilized, at which point a fixed allocation will be provided.

Notification of the intent to commingle the subject well was sent to all interest owners via certified mail on 5/23/2024.

Spud Date:

Rig Release Date:

I hereby certify that the information above is true and complete to the best of my knowledge and belief.

AUnther SIGNATURE

TITLE Operations/Regulatory Technician Sr. DATE 7/30/2024

Type or print name <u>Amanda Walker</u> E-mail address: <u>mwalker@hilcorp.com</u> PHONE: <u>346-237-2177</u> For State Use Only

APPROVED BY: Dean	R	Mollure	
Conditions of Approval (if a			

DATE 08/08/2024

CONDITIONS OF APPROVAL

If an alteration is made to the Well or a condition within the Well changes which may cause the allocation of production to the Pools as approved within this Permit to become inaccurate, then no later than sixty (60) days after that event, the Operator shall submit Form C-103 to the OCD Engineering Bureau describing the event and include a revised allocation plan. If OCD denies the revised allocation plan, this Permit shall terminate on the date of such action.

If the downhole commingling of the Pools reduces the value of the oil and gas production to less than if it had remained segregated, no later than sixty (60) days after the decrease in value has occurred the Operator shall submit a new downhole commingling application to OCD to amend this Permit to remove the pool that caused the decrease in value. If the Operator fails to submit a new application, this Permit shall terminate on the following day, and if OCD denies the application, this Permit shall terminate on the date of such action.

If a completed interval of the Well is altered from what is submitted within this application, then no later than sixty (60) days after the alteration, the Operator shall submit Form C-103 to the OCD Engineering Bureau detailing the alteration and completed interval.

The Operator shall utilize production logs to allocate gas production from the Well to each of the Pools. Once the gas allocation is determined, the Operator shall then consider the gas oil ratio for each pool to allocate oil production from the Well to each of the Pools. The Operator shall conduct a production log:

- a. following the initial completion;
- b. three (3) months after the initial completion;
- c. six (6) months after the initial completion;
- d. twelve (12) months after the initial completion;
- e. annually thereafter until the allocation has stabilized; and
- f. additionally, as directed by OCD.

No later than ninety (90) days after conducting each production log, the Operator shall submit a Form C-103 to the OCD Engineering Bureau that includes the results of the production log and the oil and gas allocations for each of the Pools. Upon request from OCD, the Operator shall provide documentation supporting the allocations and if OCD determines that the allocations are inaccurate, the Operator shall proceed as directed by OCD.

Once the allocations have stabilized, the Operator shall submit a Form C-103 to the OCD Engineering Bureau that includes a tabulation of the oil and gas allocation following each of the conducted production logs and a proposed fixed percentage for allocating the oil and gas production from the Well to each of the Pools. If OCD approves the proposed fixed percentage, then the Operator shall allocate accordingly. If OCD denies the proposed fixed percentage, then the Operator shall continue conducting annual production logs.

A production log shall consist of either using a turbine/spinner flowmeter to determine the stabilized flow rate from each of the Pools under normal operating conditions or by another method OCD has specifically approved.

REVENUE ALLOCATION PROCEDURE

DAKOTA/MESAVERDE WELLS

- 1.) Frac and flowback the Dakota formation
- 2.) Frac and flowback and clean up Mesaverde formation
- 3.) Stabilize MV flow up casing against area line pressure
- 4.) Record a MV flow rate through a choke using an orifice meter
- 5.) Drill out bridge plug over DK formation
- 6.) Cleanup DK formation
- 7.) Run Spinner production profile across Dakota formation
- 8.) Add MV flow rate from previous test to DK flow rate from spinner to get total flow
- 9.) Allocation is based upon MV or DK rates as a percentage of total flow

Once allocation is established, it will be used for the life of the well. Below is a summary of how the testing is performed.

Field Test (Spinner Method)

Summary

This example covers the procedure used to allocate production using the spinner method with field tests. This method was used by ConocoPhillips prior to the Burlington Resources acquisition and has been chosen as the preferred allocation method on all future Mesaverde/ Dakota commingled wells. The allocation is based on two separate tests. The first is a stabilized rate test on the Mesaverde up the casing-tubing annulus with line pressure simulated by a choke at the surface. The second test is performed by running a production log over the Dakota interval. The rate from each layer is used in a simple calculation to determine the contribution percentage.

Procedure

Allocation testing is performed after the well has been completed. A composite bridge plug is normally located above the DK and a composite frac plug is sometimes located within the MV.

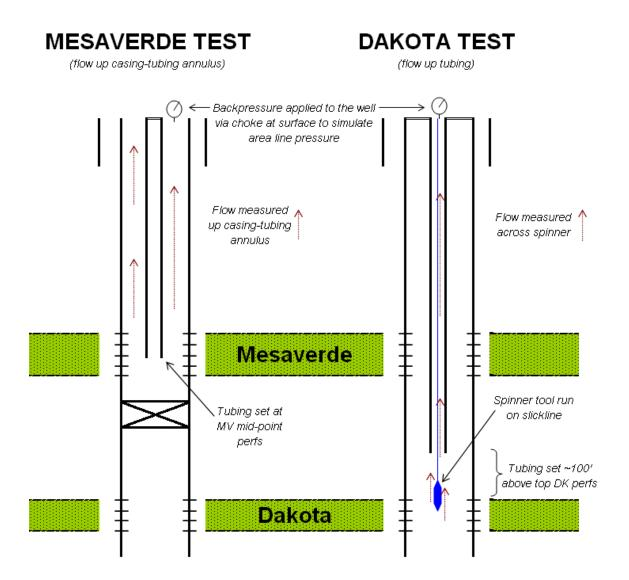
The first step in testing the MV is drilling out the plugs and cleaning out the well. Once water and sand volumes reach acceptable levels (less than 5 bph), the tubing is set at the mid-point of MV perfs. The well is then opened to flow up the casing-tubing annulus with a positive choke at the surface to simulate a back-pressure on the well. The MV is tested for a minimum of 4 hours or until pressure stabilizes. Tubing and casing pressures are reported every 15 minutes and when pressure is the same three times then it is considered stabilized. Metered gas, water, and condensate rates and volumes are all documented as well as testing conditions (tubing location, choke size, pressures).

After the MV has been tested, the composite drill plug over the DK is drilled out and the well is cleaned out to PBTD. Once the water and sand volumes reach acceptable levels (less than 5

bph), the bottom-hole assembly is configured and the tubing is landed approximately 100 feet above the DK perfs. A slickline or wireline unit is used to run the production loggings tools. The logging tools are lowered to the bottom perfs and the DK interval is logged while the well is producing up the tubing against a choke. Once again, the well is tested for a minimum or 4 hours or until the pressure has stabilized. The log is run across the entire DK interval to 50 feet above the top DK perforation. The log data is interpreted by the service company and returned to the completions group within a few days.

The stabilized MV rate is combined with the stabilized DK rate to come up with a total well production rate. The ratio of the MV rate to the total rate is used as the MV allocation percentage and the same is done for the DK. An example test and corresponding calculations are included in the report.

Diagram



Example- San Juan 31-6 Unit 40G

After the MV has been cleaned up and the well has stabilized, the MV is tested at 1,306 Mcfd (see report below). The test was performed up the tubing-casing annulus (4.5" casing/ 2.38" tubing) with a ½" choke at surface. The stabilized flowing casing pressure was 198 psi, which is similar to line pressure in the area.

Timele	-												1
Time Log		Cum Dur (hrs)	Op Code	OpSub-C	Time P-N-T				Operation	 		11	
06:00	07:00	1.00	RPCO	SFTY	P	ROAD CREW TO	LOCATION	N HOLD PJS	и			11	
07:00	10:00	4.00	RPCO	TRIP	P	POOH W/ 3 7/8" N	MILL TIH V	V/ RBP SET (2 6068'				
10:00	11:00	5.00	RPCO	FCO	P	BLOW WELL TO	UNLOAD K	(ILL FLUID				11	
11:00	15:00	10.00	RPCO	FCO	P	PERFORATIONS 23/8" TBNG SET TEST IS TO ATM/ FCP = 198 PSI SITP = 0 PSI PRODUCTION = BBL OIL/DAY = 0 BBL WATER/DAY NO SAND WITNESSED BY: BLOW DOWN WE	@ 5580' OSPHERE 1306 MCF ' = 0 JOSE FRI ELL OPEN	ON 1/2" CHO AS PIPE RAMS					 Stabilized MV Production Rate
16:00	04:00	22.00	RPCO	FCO	P	BLOW WELL W/ N	NIGHT CR	EW					
Well Flui	ids Fluid				Note		To (bbl)	From (bbl)	Non-recov (bbl)	 Zone		11	
	Fluid		-		Note		10 (001)	Prom (col)	NOTH WOOV (OUT)	Zone		11	
Observa	tion Cards	s (BST. S	TOP. etc.					1				11	
	uon ouru	Compan				No	o. Rpts			 Comment			
Safety M	leetings /	Operation	nal Check	(S Type		-			Description			11	
07:00	Time	Pr	e-Job Saf	etv Meetin	a	WELLSITE PJSM			Description			11	
					9								
						Pag	ge 1/2			Report Printed:	4/11/2008	;	

Figure 1: Pulled from WellView Initial Completion Report

The DK is then cleaned up and the logging tools are run. The reports from ProTechnics show a total rate from the DK equal to 584 Mcfd (see report below). The test was performed at a flowing tubing pressure of 125 psi with a ½" choke at surface.

Protechnics A care LABORATORIES COMPANY	Сои	npletion	Profile	Analysi	\$	
Results						
The following table	e summarize	s the produc	tion from ea	ch producin	g int	
The following table	e summarize	·	tion from ea		g int	
The following table	e summarize	GAS / WATER		PROFILE	g int	
The following table	e summarize Q-Water	GAS / WATER	R PRODUCTION	PROFILE	g int	Stabilized DK
		GAS / WATE	R PRODUCTION Rates Reported at S	PROFILE	g int	Stabilized DK Production Rate
Zone Intervals	Q-W ater	GAS / WATE Flow R Op-Water	R PRODUCTION lates Reported at S Percent of	PROFILE TP Q-Gas	g int	

Figure 2: Pulled from Protechnics Report, pg. 6

The allocation is calculated as follows and an allocation form is completed for the well. See Appendix for allocation form, WellView report, and ProTechnics report including production logs.

MV Rate	1306	% MV= 1306/1890= €	69%
DK Rate	584	% DK= 584/1890= 3	31%
Total Rate	1890		

Received by OCD: 5/28/2024 9:28:24 AM

¹² Dedicated Acres

320.00

Phone: (575) 393-6161 Fax: (575) 393-0720 District II 811 S. First Street, Artesia, NM 88210 Phone: (575) 748-1283 Fax: (575) 748-9720 District III 1000 Rio Brazos Road, Aztec, NM 87410 Phone: (505) 334–6178 Fax: (505) 334–6170 District IV 1220 S. St. Francis Drive, Santa Fe, NM 87505 Phone: (505) 476-3460 Fax: (505) 476-3462

State of New Mexico Energy, Minerals & Natural Resources Department

Form**Page 6 of 49** Revised August 1, 2011 Submit one copy to Appropriate District Office

AMENDED REPORT

OIL CONSERVATION DIVISION 1220 South St. Francis Drive Santa Fe, NM 87505

WELL LOCATION AND ACREAGE DEDICATION PLAT

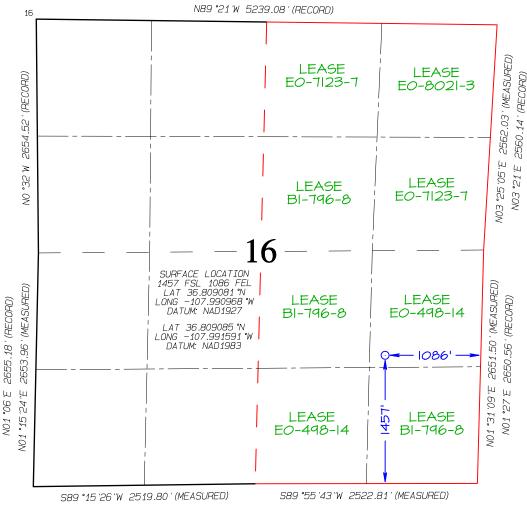
1AF	PI Number	r		²Pool Coo	le		^a Pool Name	9			
30-045-38344		72319				BLANCO ME					
^⁴ Property Code ^⁵ Property Name								°W∈	11 Numb	ier	
318890				(GONSALES S	STATE COM				1N	
'OGRID No).		[®] Operator Name						°Elevation		
372172	1		HILCORP ENERGY COMPANY						5762 '		
					¹⁰ Surface	Location			1		
UL or lot no.	Section	Township	Range	Lot Idn	Feet from the	North/South line	Feet from the	East/	West line	Co	unty
I	16	ЗОN	11W		1457	SOUTH	1086	Ε	AST	SAN	JUAN
¹¹ Bottom Hole Location If Different From Surface											
UL or lot no.	Section	Township	Range	Lot Idn	Feet from the	North/South line	Feet from the	East/	West line	Co	unty

NO ALLOWABLE WILL BE ASSIGNED TO THIS COMPLETION UNTIL ALL INTERESTS HAVE BEEN CONSOLIDATED OR A NON-STANDARD UNIT HAS BEEN APPROVED BY THE DIVISION

¹⁴ Consolidation Code

¹⁵ Order No.

¹³ Joint or Infill



Section 16

E/2 -

" UPERATUR CERTIFICATION I hereby certify that the information contained herein is true and complete to the best of my knowledge and belief, and that this organization either owns a working interest or unleased mineral interest in the land including the proposed bottom-hole location or has a right to drill this well at this location pursuant to a contract with an owner of such a mineral or working interest, or to a voluntary pooling agreement on a compulsory pooling order heretofine entered by the division. Watter 4/26/2024 Date Signature Amanda Walker Printed Name mawalker@hilcorp.com E-mail Address ¹⁸ SURVEYOR CERTIFICATION I hereby certify that the well location shown on this plat was plotted from field notes of actual surveys made by me or under my supervision, and that the same is true and correct to the best of my belief. Date Revised: MARCH 27, 2024 Date of Survey: MARCH 22 2024 Signature and Seal of Professional Surveyor EDWARDS JASON С. MEXICO JEW . HEGISTICHT AROFESSION & MEYOR DWARDS ASON 15269 Certificate Number

17 OPERATOR CERTIFICATION

S89 °29 'W 2525.82 (RECORD) Released to Imaging: 8/8/2024 3:42:23 PM

S89 °29 'W 2525.82 ' (RECORD)

Received by OCD: 5/28/2024 9:28:24 AM

320.00

Phone: (575) 393-6161 Fax: (575) 393-0720 District II 811 S. First Street, Artesia, NM 88210 Phone: (575) 748-1283 Fax: (575) 748-9720 District III 1000 Rio Brazos Road, Aztec, NM 87410 Phone: (505) 334–6178 Fax: (505) 334–6170 District IV 1220 S. St. Francis Drive, Santa Fe, NM 87505 Phone: (505) 476-3460 Fax: (505) 476-3462

E/2 - Section 16

State of New Mexico Energy, Minerals & Natural Resources Department Form Page? of 49 Revised August 1, 2011 Submit one copy to

Appropriate District Office

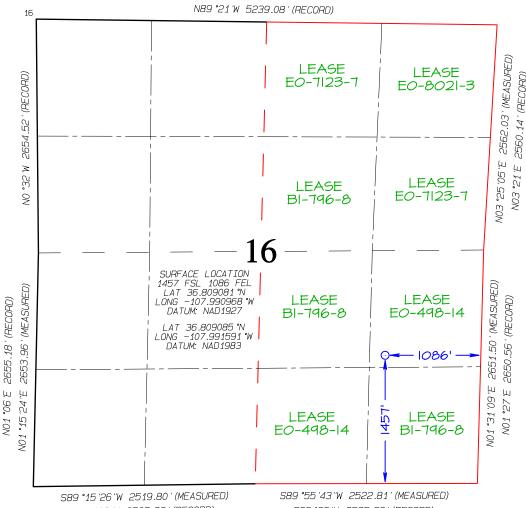
AMENDED REPORT

OIL CONSERVATION DIVISION 1220 South St. Francis Drive Santa Fe, NM 87505

WELL LOCATION AND ACREAGE DEDICATION PLAT

1 /	API Numbe	r		²Pool Coo	de		°Pool Name	9			
30-045-38344				- /	/1599		BASIN DAKOTA				
⁴ Property	Code				 Property	Name		[®] Well Number			
318890					GONSALES S	STATE COM	1N				
'OGRID I	No.				*Operator	Name			۴E	levation	
37217	71			HI	LCORP ENEF	ENERGY COMPANY 5762				5762 '	
					¹⁰ Surface	Location					
UL or lot no.	Section	Township	Range	Lot Idn	Feet from the	North/South line	Feet from the	East/	West line	County	
I	16	ЗОN	11W		1457	SOUTH	1086	E.	AST	SAN JU	JAN
		:	¹ Botto	m Hole	Location I	f Different (- rom Surface	9			
UL or lot no.	Section	Township	Range	Lot Idn	Feet from the	North/South line	Feet from the	East/	West line	County	
¹² Dedicated Acres					¹³ Joint or Infill	¹⁴ Consolidation Code	¹⁵ Order No.				

NO ALLOWABLE WILL BE ASSIGNED TO THIS COMPLETION UNTIL ALL INTERESTS HAVE BEEN CONSOLIDATED OR A NON-STANDARD UNIT HAS BEEN APPROVED BY THE DIVISION



S89 °29 'W 2525.82 (RECORD) Released to Imaging: 8/8/2024 3:42:23 PM

N01 °06 E

S89 °29 W 2525.82 ' (RECORD)



Office District I – (575) 393-6161	State of New Mexico Energy, Minerals and Natural Resources	Form C=103 Revised July 18, 2013
$\frac{\text{District}}{1625 \text{ N}. \text{ French Dr., Hobbs, NM 88240}}$ $\frac{\text{District II}}{1625 \text{ N}. \text{ French Dr., Hobbs, NM 88240}}$ $\frac{\text{District III}}{1000 \text{ Rio Brazos Rd., Artesia, NM 88210}}$ $\frac{\text{District III}}{1000 \text{ Rio Brazos Rd., Aztec, NM 87410}}$ $\frac{\text{District IV}}{1220 \text{ S}. \text{ St. Francis Dr., Santa Fe, NM}}$ $\frac{87505}{1000 \text{ Rio Brazos Rd.}}$	OIL CONSERVATION DIVISION 1220 South St. Francis Dr. Santa Fe, NM 87505	WELL API NO. 30-045-38344 5. Indicate Type of Lease STATE ✓ FEE 6. State Oil & Gas Lease No. E-498-14
(DO NOT USE THIS FORM FOR PROPOSAL DIFFERENT RESERVOIR. USE "APPLICAT PROPOSALS.)	ES AND REPORTS ON WELLS LS TO DRILL OR TO DEEPEN OR PLUG BACK TO A TION FOR PERMIT" (FORM C-101) FOR SUCH as Well 🛛 Other	7. Lease Name or Unit Agreement Name Gonsales State Com 8. Well Number 1N
2. Name of Operator Hilcorp Energy Company		9. OGRID Number 372171
3. Address of Operator 382 Road 3100, Aztec NM 8	7410	10. Pool name or Wildcat Blanco Mesaverde/Basin Dakota
Section 16 Towns	m the <u>South</u> line and <u>1086</u> feet from the <u>East</u> line hip <u>30N</u> Range <u>11W</u> NMPM 11. Elevation (Show whether DR, RKB, RT, GR, etc.	County San Juan
	5762' GR	.)

12. Check Appropriate Box to Indicate Nature of Notice, Report or Other Data

NOTICE OF	IN	TENTION TO:		SUBSEQUENT REPORT OF:			
PERFORM REMEDIAL WORK D PLUG AND ABANDON				REMEDIAL WORK		ALTERING C	ASING 🗌
TEMPORARILY ABANDON		CHANGE PLANS		COMMENCE DRILLING OPN	IS.	P AND A	
PULL OR ALTER CASING		MULTIPLE COMPL		CASING/CEMENT JOB			
DOWNHOLE COMMINGLE	\boxtimes						
CLOSED-LOOP SYSTEM							
OTHER:				OTHER:			

 Describe proposed or completed operations. (Clearly state all pertinent details, and give pertinent dates, including estimated date of starting any proposed work). SEE RULE 19.15.7.14 NMAC. For Multiple Completions: Attach wellbore diagram of proposed completion or recompletion.

It is intended to drill and complete the subject well in the Blanco Mesaverde (pool 72319)/Basin Dakota (pool 71599). The production will be commingled per Oil Conservation Division Order Number 11363. Commingling will not reduce the value of the production. The Bureau of Land Management has been notified in writing of this application.

Proposed perforations are: MV - 3800' - 4850'; DK - 6350' - 6900' These perforations are in TVD.

Hilcorp Energy will use either a spinner or compositional method to establish the allocation for the commingled well.

This notice is being provided to you by certified mail as an interest owner per Order Number 11363. Please notify NMOCD within twenty (20) days if you have objections.

Spud Date:

Rig Release Date:

I hereby certify that the information above is true and complete to the best of my knowledge and belief.

SIGNATURE_

AVabler

TITLE Operations/Regulatory Technician Sr. DATE 5/22/2024

Type or print name <u>Amanda Walker</u> E-mail address: <u>mwalker@hilcorp.com</u> PHONE: <u>346-237-2177</u> For State Use Only

APPROVED BY:_____ Conditions of Approval (if any):

Released to Imaging: 8/8/2024 3:42:23 PM

TITLE

DATE

Certified Number	Sender	Recipient	Date Mailed	Delivery Status
92148969009997901836123700	Brenda Guzman	, OFFICE OF NATURAL RESOURCES REVENUE, LAKEWOOD ACCTG CENT ONSHORE, DENVER, CO, 80225-0627 Code: Gonsales State Com 1N DHC	5/23/2024	Signature Pending
92148969009997901836123717	Brenda Guzman	, SILVERADO OIL and GAS LLP, , TULSA, OK, 74152-0308 Code: Gonsales State Com 1N DHC	5/23/2024	Signature Pending
92148969009997901836123724	Brenda Guzman	, PIONEER NATURAL RES USA INC, KATHY NAVARRETE, MIDLAND, TX, 79702 Code: Gonsales State Com 1N DHC	5/23/2024	Signature Pending
92148969009997901836123731	Brenda Guzman	, CROSS TIMBERS ENERGY LLC, C/O DRILLINGINFO MAIL, FORT WORTH, TX, 76102 Code: Gonsales State Com 1N DHC	5/23/2024	Signature Pending
92148969009997901836123748	Brenda Guzman	, MESA ROYALTY TRUST, ATTN NEW MEXICO PROPERTIES, BARTLESVILLE, OK, 74004 Code: Gonsales State Com 1N DHC	5/23/2024	Signature Pending

Reggived by OGD: 5/28/2024 9:28:24 AM

Detailed Tracking

Page 10 of 49

FedEx

FedEx[®] Tracking

:

DELIVERED



Signed for by: G.GARCIA

 \downarrow Obtain proof of delivery

DELIVERY STATUS

Delivered 🗸

🛱 Report missing package

TRACKING ID

740202998987 🧷 🏠

FROM

Houston, TX US

Label Created 5/23/24 4:27 PM

HOUSTON, TX 5/23/24 5:34 PM

ON THE WAY

SANTA FE, NM 5/24/24 8:19 AM

OUT FOR DELIVERY SANTA FE, NM 5/24/24 9:03 AM

DELIVERED SANTA FE, NM US

Delivered 5/24/24 at 9:55 AM

 \downarrow <u>View travel history</u>



Shipment facts





Stephanie Garcia Richard COMMISSIONER

State of New Mexico Commissioner of Public Lands

310 OLD SANTĂ FE TRAIL P.O. BOX 1148 SANTA FE, NEW MEXICO 87504-1148

June 13, 2024

Hilcorp Energy Company ATTN: Ms. Amanda Walker 1111 Travis St. Houston, TX 77002

Re: Application for Downhole Commingling Wells approved for Downhole Commingling Gonsales State Com #001N (30-045-38344) POOLS: [71599] Basin Dakota (Prorated Gas) [72319] Blanco-Mesaverde (Prorated Gas) San Juan County, New Mexico

Dear Ms. Walker,

We have received your \$150 application fee and request for downhole commingling for the abovecaptioned well(s).

Since it appears that all the rules and regulations for the New Mexico Oil Conservation Division and the State Land Office have been complied with and there will be no loss of revenue to the State of New Mexico as a result of your proposed operation, your request is hereby approved.

Our approval

- is subject to approval from all relevant agencies,
- does not constitute the granting of any right-of-way or construction rights not granted by the lease instrument.

If you have any questions or if we may be if further assistance, please contact Baylen Lamkin at 505.827.6628 or blamkin@slo.state.nm.us.

Respectfully,

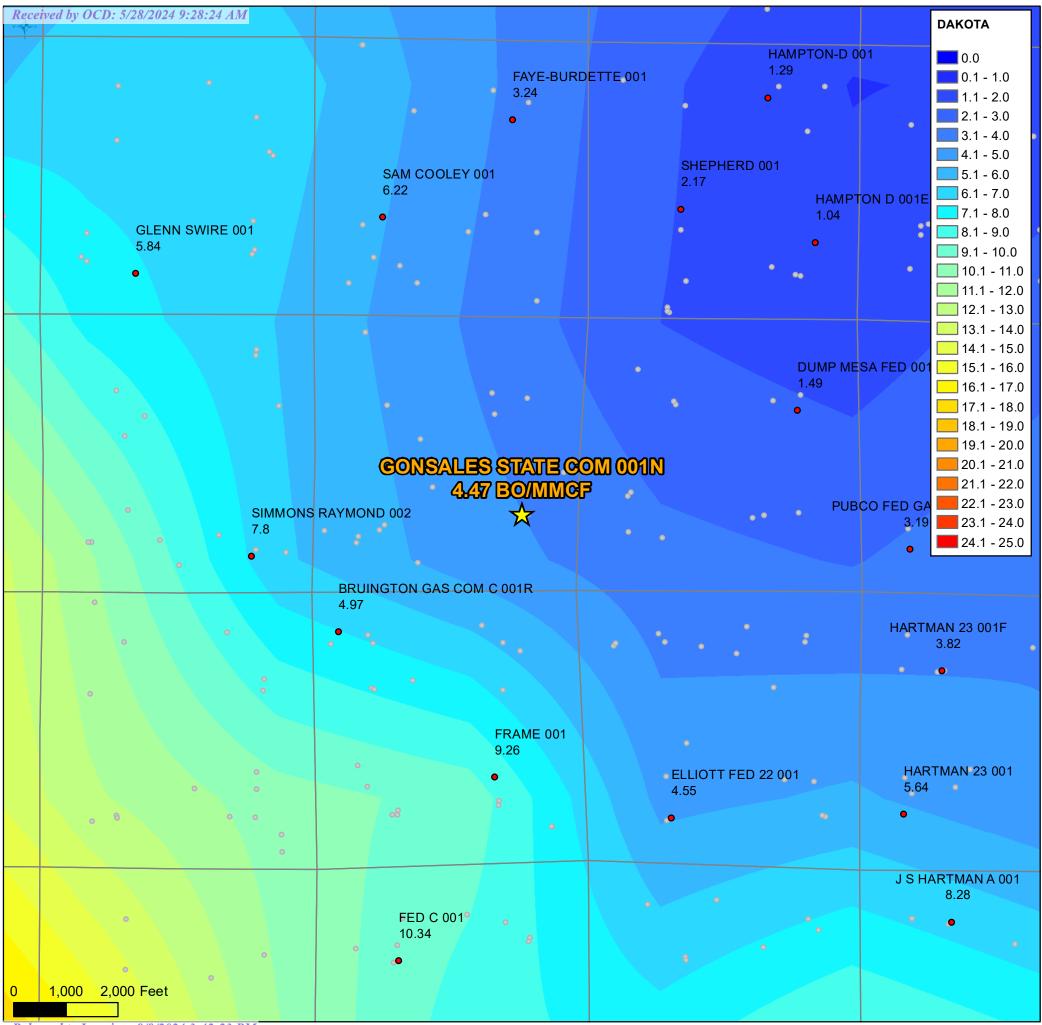
5. GR/03

Stephanie Garcia Richard Commissioner of Public Lands

SGR/bl cc: OCD – Mr. Dean McClure OGMD and Units Reader Files **COMMISSIONER'S OFFICE**

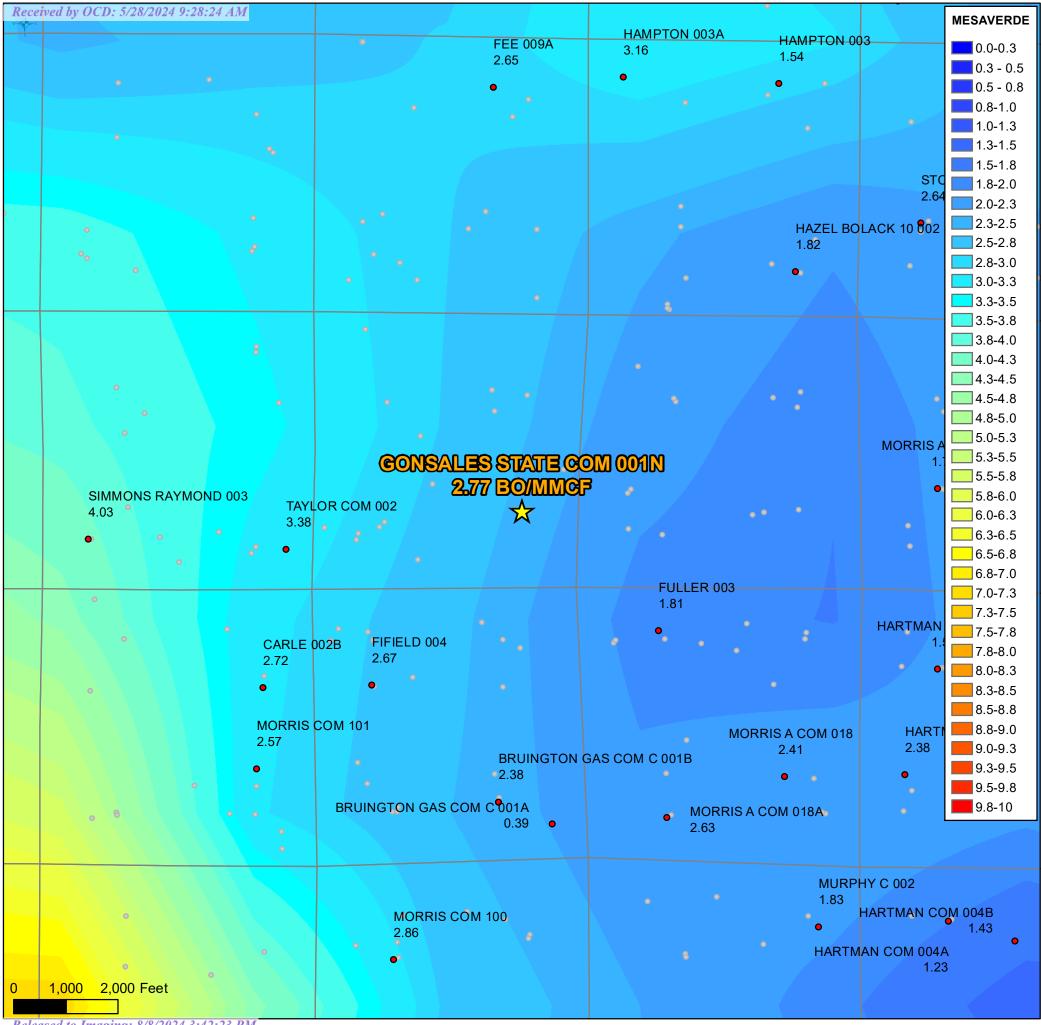
Phone (505) 827-5760 Fax (505) 827-5766 www.nmstatelands.org

Rec'd Land JUL 03 2024 LBE



Released to Imaging: 8/8/2024 3:42:23 PM

Page 12 of 49



Released to Imaging: 8/8/2024 3:42:23 PM

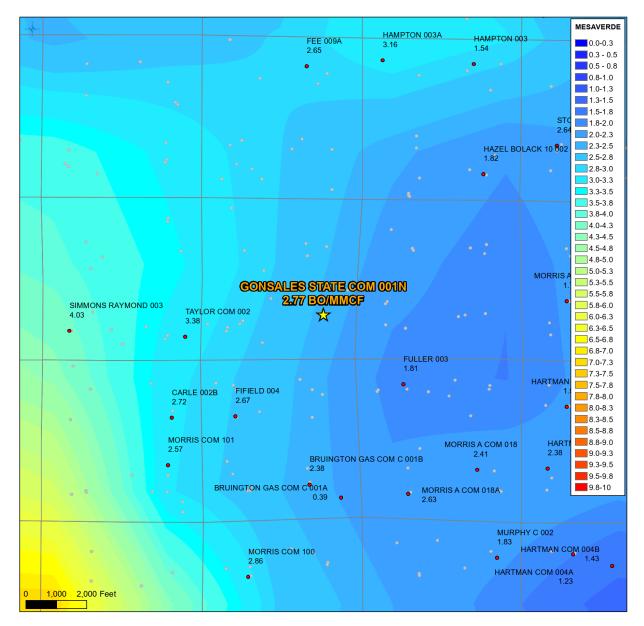
Page 13 of 49

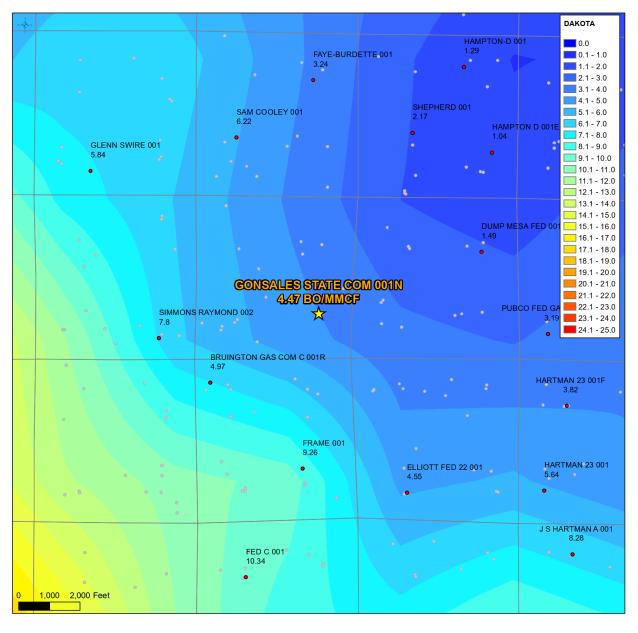
From:	Sikandar Khan
To:	McClure, Dean, EMNRD; Mandi Walker; Cheryl Weston
Cc:	Lowe, Leonard, EMNRD: Trey Misuraca; Havden Moser; Rikala, Ward, EMNRD; Lisa Helper; Austin Harrison; Wrinkle, Justin, EMNRD; Powell, Brandon, EMNRD
Subject:	Entre Lections, Inc. Jensing, Inc. January Linking, Tent, Linkie, Les Field, Austri Jensin, Finite, Josh, Linkie, Takie, Field, Linkie, Statistical Statistics and Statistical Statistics and Statistics
Date:	Nechesday, August 7, 2024 4:15:10 PM
Attachments:	
Attachments:	image001.png image002.png
	Indexocuting MESAVERDE OIL YIELD TEMPLATE 300453834500.pdf
	MESAVERDE OIL VIELD TEMPLATE 300453834400.adf
	MESAVERDE OIL YIELD TEMPLATE 300453563000.pdf
	DAKOTA OIL YIELD TEMPLATE_300453834500.pdf
	DAKOTA OIL YIELD TEMPLATE_300453834400.pdf
	DAKOTA OIL YIELD TEMPLATE 300453563000.pdf

Hello Dean,

Yes – we will be utilizing GOR in terms of oil yield based on actual production from offset Dakota and offset Mesaverde wells. See screenshots of yield maps below for the Gonsales. I also attached PDF's of the oil yield maps for the other locations of interest.

Once we run the spinner and get a gas allocation split, we can then apply these values to get the final oil allocation split. Let me know if you have any questions.





Thanks

Sikandar

From: McClure, Dean, EMNRD <Dean.McClure@emnrd.nm.gov>

Sent: Wednesday, August 7, 2024 10:12 AM

To: Mandi Walker <mwalker@hilcorp.com>; Cheryl Weston <cweston@hilcorp.com>

Cc: Lowe, Leonard, EMNRD <Leonard.Lowe@emnrd.nm.gov>; Sikandar Khan <Sikandar.Khan@hilcorp.com>; Trey Misuraca

<Trey.Misuraca@hilcorp.com>; Hayden Moser <Hayden.Moser@hilcorp.com>; Rikala, Ward, EMNRD <Ward.Rikala@emnrd.nm.gov>; Lisa Helper <Ihelper@hilcorp.com>; Austin Harrison <aharrison@hilcorp.com>; Wrinkle, Justin, EMNRD <Justin.Wrinkle@emnrd.nm.gov>; Powell, Brandon, EMNRD <Brandon.Powell@emnrd.nm.gov>

Subject: RE: [EXTERNAL] Action ID: 348253; DHC-5403

CAUTION: External sender. DO NOT open links or attachments from UNKNOWN senders.

Hello Mandi,

How does Hilcorp intend to allocate any produced oil? My speculation is that a GOR is going to be utilized after an allocation for the gas is determined, but I am seeking confirmation of that and if so; how Hilcorp intends to determine that GOR.

Dean McClure Petroleum Engineer, Oil Conservation Division New Mexico Energy, Minerals and Natural Resources Department (505) 469-8211

From: Mandi Walker <<u>mwalker@hilcorp.com</u>> Sent: Tuesday, August 6, 2024 8:50 AM To: McClure, Dean, EMNRD <<u>Dean.McClure@emnrd.nm.gov</u>>; Cheryl Weston <<u>cweston@hilcorp.com</u>> Cc: Lowe, Leonard, EMNRD <<u>Leonard.Lowe@emnrd.nm.gov</u>>; Sikandar Khan <<u>Sikandar.Khan@hilcorp.com</u>>; Trey Misuraca <<u>Trey.Misuraca@hilcorp.com</u>>; Hayden Moser <<u>Hayden.Moser@hilcorp.com</u>>; Rikala, Ward, EMNRD <<u>Ward.Rikala@emnrd.nm.gov</u>>; Lisa Helper <<u>lhelper@hilcorp.com</u>>; Austin Harrison <<u>aharrison@hilcorp.com</u>>; Wrinkle, Justin, EMNRD <<u>Justin.Wrinkle@emnrd.nm.gov</u>>; Powell, Brandon, EMNRD <<u>Brandon.Powell@emnrd.nm.gov</u>> Subject: RE: [EXTERNAL] Action ID: 348253; DHC-5403

Good morning Dean,

I just wanted to follow up on the email that I sent last week with the updated packet. We are wanting to frac this new well on Monday, but only if we have the DHC in place.

Please let me know if you need anything from me for your review/approval.

Thank you,

Mandí Walker SJE/SJN (1,2,7) Regulatory Technician Sr. Office: 346.237.2177 mwalker@hilcorp.com

From: Mandi Walker <<u>mwalker@hilcorp.com</u>>

Sent: Wednesday, July 31, 2024 8:24 AM

To: McClure, Dean, EMNRD <<u>Dean.McClure@emnrd.nm.gov</u>>; Cheryl Weston <<u>cweston@hilcorp.com</u>>

Cc: Lowe, Leonard, EMNRD < Leonard.Lowe@emnrd.nm.gov>; Sikandar Khan < Sikandar.Khan@hilcorp.com>; Trey Misuraca

<<u>Trey.Misuraca@hilcorp.com</u>>; Hayden Moser <<u>Hayden.Moser@hilcorp.com</u>>; Rikala, Ward, EMNRD <<u>Ward.Rikala@emnrd.nm.gov</u>>; Lisa Helper <<u>lhelper@hilcorp.com</u>>; Austin Harrison <<u>aharrison@hilcorp.com</u>>; Wrinkle, Justin, EMNRD <<u>Justin.Wrinkle@emnrd.nm.gov</u>>; Powell, Brandon, EMNRD <<u>Brandon.Powell@emnrd.nm.gov</u>>

Subject: RE: [EXTERNAL] Action ID: 348253; DHC-5403

Good morning Dean,

Based on the conversation you had with Austin yesterday, I have updated the language on the DHC request. Attached please find the updated packet for the Gonsales, please replace the existing packet with the attached.

Let me know if you need anything for your review.

Thank you,

Mandi Walker SJE/SJN (1,2,7) Regulatory Technician Sr. Office: 346.237.2177 mwalker@hilcorp.com

From: McClure, Dean, EMNRD <<u>Dean.McClure@emnrd.nm.gov</u>>

Sent: Monday, July 29, 2024 3:01 PM

To: Mandi Walker <<u>mwalker@hilcorp.com</u>>; Cheryl Weston <<u>cweston@hilcorp.com</u>>

Cc: Lowe, Leonard, EMNRD <<u>Leonard.Lowe@emnrd.nm.gov</u>>; Sikandar Khan <<u>Sikandar.Khan@hilcorp.com</u>>; Trey Misuraca

<<u>Trey.Misuraca@hilcorp.com</u>>; Hayden Moser <<u>Hayden.Moser@hilcorp.com</u>>; Rikala, Ward, EMNRD <<u>Ward.Rikala@emnrd.nm.gov</u>>; Lisa Helper <<u>lhelper@hilcorp.com</u>>; Austin Harrison <<u>aharrison@hilcorp.com</u>>; Wrinkle, Justin, EMNRD <<u>Justin.Wrinkle@emnrd.nm.gov</u>>; Powell, Brandon, EMNRD <<u>Brandon.Powell@emnrd.nm.gov</u>>

Subject: RE: [EXTERNAL] Action ID: 348253; DHC-5403

CAUTION: External sender. DO NOT open links or attachments from UNKNOWN senders.

Greetings Mandi,

Thank you for the information. This was a policy decision made by a prior Director to ConocoPhillips. Because this was a policy decision and not a hearing or rulemaking, we don't have any of the prior supporting documentation or situational information. Also, in the letter Conoco was supposed to provide a final report after allocation stabilization. The final report was supposed to contain supporting documentation justifying the allocation of production between these formations. Also noted in the letter, this specific project applied to a well with the **same working and royalty interest** in both zones.

OCD doesn't have this information, and this doesn't seem to have appeared since the approval in roughly 2010. Because of this we cannot verify the accuracy of using a compositional analysis, as stated below we would recommend using a more conventional method and use the compositional analysis as a pilot project.

Dean McClure

Petroleum Engineer, Oil Conservation Division New Mexico Energy, Minerals and Natural Resources Department (505) 469-8211

From: Mandi Walker <<u>mwalker@hilcorp.com</u>>

Sent: Monday, July 29, 2024 1:03 PM To: McClure, Dean, EMNRD <<u>Dean.McClure@emnrd.nm.gov</u>>; Cheryl Weston <<u>cweston@hilcorp.com</u>> Cc: Lowe, Leonard, EMNRD <<u>Leonard.Lowe@emnrd.nm.gov</u>>; Sikandar Khan <<u>Sikandar.Khan@hilcorp.com</u>>; Trey Misuraca <<u>Trey.Misuraca@hilcorp.com</u>>; Hayden Moser <<u>Hayden.Moser@hilcorp.com</u>>; Rikala, Ward, EMNRD <<u>Ward.Rikala@emnrd.nm.gov</u>>; Lisa Helper <<u>Ihelper@hilcorp.com</u>>; Austin Harrison <<u>aharrison@hilcorp.com</u>>; Wrinkle, Justin, EMNRD <<u>Justin.Wrinkle@emnrd.nm.gov</u>>; Subject: RE: [EXTERNAL] Action ID: 348253; DHC-5403

Dean, please see the attached approval from NMOCD to utilize the compositional method (also attached is the presentation that was used), this is the documentation that we were going off when the decision was made to use compositional in the even that sufficient gas samples could not be collected to use the "spinner method"

Please let us know if this is sufficient as it was signed by the Acting Director in 2010

Mandi Walker SJE/SJN (1,2,7) Regulatory Technician Sr. Office: 346.237.2177 mwalker@hilcorp.com

 From: McClure, Dean, EMNRD < Dean.McClure@emnrd.nm.gov>

 Sent: Monday, July 29, 2024 1:54 PM

 To: Mandi Walker < mwalker@hilcorp.com>; Cheryl Weston < cweston@hilcorp.com>

 Cc: Lowe, Leonard, EMNRD < Leonard.Lowe@emnrd.nm.gov>; Sikandar Khan < Sikandar.Khan@hilcorp.com>; Trey Misuraca

 <Trey.Misuraca@hilcorp.com>; Hayden Moser < Hayden.Moser@hilcorp.com>; Rikala, Ward, EMNRD < Ward.Rikala@emnrd.nm.gov>; Lisa Helper

 <lashering="mailto:helper@hilcorp.com">helper@hilcorp.com

 Subject: RE: [EXTERNAL] Action ID: 348253; DHC-5403

CAUTION: External sender. DO NOT open links or attachments from UNKNOWN senders.

Hello Mandi,

Per our conversation in this email chain starting on July 5th and explicitly stated on July 12th, the Division has concerns with Hilcorp's proposed allocation method for this application and others like it. Please see below for a list of the 3 applications that I am aware of that have a similar proposal.

Prior to an approval utilizing a solely compositional allocation method for downhole commingling, Hilcorp will need to provide the Division with data demonstrating that it may be done accurately for the individual pools and conditions encountered in the San Juan basin.

At Hilcorp's discretion, it may opt to conduct a pilot project in which it will receive downhole commingling approval for allocation via production logs and then concurrently it will obtain gas samples and confirm that the production log and compositional analysis result in the same allocation. Additionally, Hilcorp will provide the results of the samples and methodology used to conduct the compositional allocation. Provided that the Division determines the allocation method to be accurate after a sufficient pilot project duration, then Hilcorp will be allowed to utilize the method going forward with the caveat that Hilcorp demonstrate that the pool combinations that it proposes to

commingle will also result in accurate allocations. If Hilcorp would like to proceed with this proposal, then it should work with the Division to ensure that it is gathering data that will be helpful to the Division for its determination of whether the allocation method is accurate.

Diversly, Hilcorp may pick one or more downhole commingling applications for which it will come to hearing with its proposal to start with compositional allocation. At hearing, Hilcorp will be expected to provide sufficient data to demonstrate that the allocation will be accurate. The Division will then make a determination upon review of Hilcorp's proposal and proceed accordingly.

Operator	OGRID	Action ID	Battery Name OR Well Name
Hilcorp	372171	348253	Gonsales State Com 1N
Hilcorp	372171	354039	Calloway 1M
Hilcorp	372171	355572	State Gas Com A 1M

Dean McClure Petroleum Engineer, Oil Conservation Division New Mexico Energy, Minerals and Natural Resources Department (505) 469-8211

From: Mandi Walker <<u>mwalker@hilcorp.com</u>>
Sent: Monday, July 29, 2024 8:38 AM
To: McClure, Dean, EMNRD <<u>Dean.McClure@emnrd.nm.gov</u>>; Cheryl Weston <<u>cweston@hilcorp.com</u>>
Cc: Lowe, Leonard, EMNRD <<u>Leonard.Lowe@emnrd.nm.gov</u>>; Sikandar Khan <<u>Sikandar.Khan@hilcorp.com</u>>; Trey Misuraca
<<u>Trey.Misuraca@hilcorp.com</u>>; Hayden Moser <<u>Hayden.Moser@hilcorp.com</u>>; Rikala, Ward, EMNRD <<u>Ward.Rikala@emnrd.nm.gov</u>>; Lisa Helper
<<u>lhelper@hilcorp.com</u>>; Austin Harrison <<u>aharrison@hilcorp.com</u>>
Subject: RE: [EXTERNAL] Action ID: 348253; DHC-5403

Good morning Dean,

I wanted to follow up on your note from last week about any additional guidance needed for approving the New Drill DHC requests.

Thank you,

Mandi Walker SJE/SJN (1,2,7) Regulatory Technician Sr. Office: 346.237.2177 mwalker@hilcorp.com

 From: McClure, Dean, EMNRD <<u>Dean.McClure@emnrd.nm.gov</u>>

 Sent: Wednesday, July 24, 2024 3:52 PM

 To: Mandi Walker <<u>mwalker@hilcorp.com</u>>; Cheryl Weston <<u>cweston@hilcorp.com</u>>

 Cc: Lowe, Leonard, EMNRD <<u>Leonard.Lowe@emnrd.nm.gov</u>>; Sikandar Khan <<u>Sikandar.Khan@hilcorp.com</u>>; Trey Misuraca

 <<u>Trey.Misuraca@hilcorp.com</u>>; Hayden Moser <<u>Hayden.Moser@hilcorp.com</u>>; Rikala, Ward, EMNRD <<u>Ward.Rikala@emnrd.nm.gov</u>>

 Subject: RE: [EXTERNAL] Action ID: 348253; DHC-5403

CAUTION: External sender. DO NOT open links or attachments from UNKNOWN senders.

Hello Mandi,

The Division has been discussing Hilcorp's proposal and I'll get you and Cheryl some additional guidance regarding Hilcorp's potential options hopefully tomorrow for this well and the others like it.

Dean McClure Petroleum Engineer, Oil Conservation Division New Mexico Energy, Minerals and Natural Resources Department (505) 469-8211

From: Mandi Walker <<u>mwalker@hilcorp.com</u>> Sent: Monday, July 22, 2024 9:01 AM To: McClure, Dean, EMNRD <<u>Dean.McClure@emnrd.nm.gov</u>>; Cheryl Weston <<u>cweston@hilcorp.com</u>> Cc: Lowe, Leonard, EMNRD <<u>Leonard.Lowe@emnrd.nm.gov</u>>; Sikandar Khan <<u>Sikandar.Khan@hilcorp.com</u>>; Trey Misuraca <<u>Trey.Misuraca@hilcorp.com</u>>; Hayden Moser <<u>Hayden.Moser@hilcorp.com</u>> Subject: RE: [EXTERNAL] Action ID: 348253; DHC-5403

Good morning Dean,

I just wanted to follow up on this DHC request. I spoke with our Engineer this morning and we are wanting to put this New Drill on the Frac schedule for July 30th. We just finished up drilling the well to TD and moved off on Friday morning last week.

Let me know if you need anything to further your review and approvals.

Thank you,

Mandí Walker SJE/SJN (1,2,7) Regulatory Technician Sr. Office: 346.237.2177 mwalker@hilcorp.com

From: Mandi Walker <<u>mwalker@hilcorp.com</u>>

Sent: Monday, July 15, 2024 10:26 AM To: McClure, Dean, EMNRD <<u>Dean.McClure@emnrd.nm.gov</u>>; Cheryl Weston <<u>cweston@hilcorp.com</u>> Cc: Lowe, Leonard, EMNRD <<u>Leonard.Lowe@emnrd.nm.gov</u>>; Sikandar Khan <<u>Sikandar.Khan@hilcorp.com</u>> Subject: RE: [EXTERNAL] Action ID: 348253; DHC-5403

Good morning Dean,

Attached please find the separated C-102' and please see the note below from our Reservoir Engineer.

Hilcorp proposes the use of Gas Composition Analysis based allocations as an alternative method for allocating production from new commingled wells completed in the Mesaverde and Dakota pools in the San Juan Basin. This is a valid method so long as the gas composition endpoints are known and show sufficient contrast. After establishing local endpoints in pure Mesaverde and pure Dakota gas streams, the known endpoints for hydrocarbon members are then used in conjunction with results of a gas sample analysis from the combined flow stream in a new commingled well to calculate an allocation of the gas contribution from each formation. Since relative contributions from the Mesaverde and Dakota formations in a new commingled well can vary in time (especially in early life), Hilcorp will obtain an initial gas sample at the time of completion after flow back to calculate an initial formation allocation. Samples will then be subsequently taken every 3 months until the allocation appears to reach stabilization. Hilcorp will provide the New Mexico Oil Conservation Division a report after the initial completion and a final report after allocation stabilization. The final report will contain supporting documentation justifying the allocation of production between these formations and will contain each of the allocation percentages determined by Gas Composition Analysis.

Please let me know if you need anything further for your review.

Mandí Walker SJE/SJN (1,2,7) Regulatory Technician Sr. Office: 346.237.2177 mwalker@hilcorp.com

 From: McClure, Dean, EMNRD < Dean.McClure@emnrd.nm.gov>

 Sent: Friday, July 12, 2024 9:48 AM

 To: Mandi Walker < mwalker@hilcorp.com; Cheryl Weston < cweston@hilcorp.com

 Cc: Lowe, Leonard, EMNRD < Leonard.Lowe@emnrd.nm.gov>; Sikandar Khan < sikandar.Khan@hilcorp.com>; Carson Rice < carice@hilcorp.com>; Sikandar Khan < sikandar.Khan@hilcorp.com>; Carson Rice < carice@hilcorp.com>; Sikandar Khan < sikandar.Khan@hilcorp.com>; Carson Rice < carice@hilcorp.com>; Sikandar Khan < sikandar.Khan@hilcorp.com>; Carson Rice < carice@hilcorp.com>; Sikandar Khan < sikandar.Khan@hilcorp.com>; Carson Rice < sikandar.Khan@hilcorp.com>; Sikandar Khan

CAUTION: External sender. DO NOT open links or attachments from UNKNOWN senders.

Hello Mandi,

Please provide a separate Form C-102 for each pool. Any approval in recent times by the Division of a Form C-102 that includes more than 1 pool was in error.

Additionally, a potential order for this commingling project will stipulate the conducting of production logs (spinner method). An additional paragraph would be included allowing for Hilcorp to propose an alternative allocation method provided that it does not deviate from the

notice provided to the interest owners. However, Hilcorp should be aware that a method solely reliant upon composition seems unlikely to be sufficient. Please feel free to submit a supplemental document with a proposed schedule for production logs which may be supplemented by composition testing to reduce the frequency of required production logs; otherwise, please note that the Division will stipulate a schedule.

Dean McClure Petroleum Engineer, Oil Conservation Division New Mexico Energy, Minerals and Natural Resources Department (505) 469-8211

 From: Mandi Walker <</td>
 mwalker@hilcorp.com>

 Sent: Friday, July 5, 2024 2:43 PM

 To: McClure, Dean, EMNRD <</td>
 mmrd.nm.gov>; Cheryl Weston <</td>

 Cc: Lowe, Leonard, EMNRD <</td>
 mmrd.nm.gov>; Sikandar Khan <</td>

 Sikandar.Khan@hilcorp.com>; Carson Rice <</td>
 carice@hilcorp.com>; Carson Rice <</td>

 Subject: RE: [EXTERNAL] Action ID: 348253; DHC-5403

Good afternoon Dean,

I have sent your requests out to our Land/Engineering groups. But for the other items, yes, the Fedex information was for the SLO notification and DHC application. I have attached their approval to this email. I have also attached the plat that was created by the surveyor that was included in the packet filed with OCD. We only received 1 plat that includes both formations.

For the allocation method, we are unsure if we will go with the spinner method or the compositional method until we get the well drilled and see what the gas does. If we can get enough gas for the spinner method, we would ultimately like to go with that method, which would give us a fixed allocation from the start, but in the event we don't get enough, then we would change over to the compositional method and pull samples every 3 months until the well stabilizes out.

As soon as I get feedback from the other groups, I will send an additional email.

Thank you,

Mandi Walker

SJE/SJN (1,2,7) Regulatory Technician Sr. Office: 346.237.2177 mwalker@hilcorp.com

From: McClure, Dean, EMNRD <<u>Dean.McClure@emnrd.nm.gov</u>>
Sent: Friday, July 5, 2024 2:27 PM
To: Mandi Walker <<u>mwalker@hilcorp.com</u>>; Cheryl Weston <<u>cweston@hilcorp.com</u>>
Cc: Lowe, Leonard, EMNRD <<u>Leonard.Lowe@emnrd.nm.gov</u>>
Subject: [EXTERNAL] Action ID: 348253; DHC-5403

CAUTION: External sender. DO NOT open links or attachments from UNKNOWN senders.

To whom it may concern (c/o Mandi Walker for Hilcorp Energy Company),

The Division is reviewing the following application:

Action ID	348253
Admin No.	DHC-5403
Applicant	Hilcorp Energy Company (372171)
Title	Gonsales State Com #1N
Sub. Date	5/28/2024

Please provide the following additional supplemental documents:

Please provide a Form C-102 for each of the pools

Please provide additional information regarding the following:

- Please review Hilcorp's proposed upper perforation for the Dakota pool.
- Included in the application is reference to a parcel sent via fed-ex. Was this the notice of this application provided to the SLO? If not, please provide confirmation that the SLO was notified of this application.
- Please provide either confirmation that Silverado Oil and Gas, LLP has received notice of this application or else the affidavit of publication for public notice conducted for this application.
- If Hilcorp would like to propose a specific allocation method and how it is going to be conducted, please provide a supplemental document

doing so. Otherwise, the Division will stipulate how allocation shall be determined when approval is granted.

Additional notes:

All additional supplemental documents and information may be provided via email and should be done by replying to this email. The produced email chain will be uploaded to the file for this application.

Please note that failure to take steps to address each of the requests made in this email within 10 business days of receipt of this email may result in the Division rejecting the application requiring the submittal of a new application by the applicant once it is prepared to address each of the topics raised.

Dean McClure Petroleum Engineer, Oil Conservation Division New Mexico Energy, Minerals and Natural Resources Department (505) 469-8211

The information contained in this email message is confidential and may be legally privileged and is intended only for the use of the individual or entity named above. If you are not an intended recipient or if you have received this message in error, you are hereby notified that any dissemination, distribution, or copy of this email is strictly prohibited. If you have received this email in error, please immediately notify us by return email or telephone if the sender's phone number is listed above, then promptly and permanently delete this message.

While all reasonable care has been taken to avoid the transmission of viruses, it is the responsibility of the recipient to ensure that the onward transmission, opening, or use of this message and any attachments will not adversely affect its systems or data. No responsibility is accepted by the company in this regard and the recipient should carry out such virus and other checks as it considers appropriate.

The information contained in this email message is confidential and may be legally privileged and is intended only for the use of the individual or entity named above. If you are not an intended recipient or if you have received this message in error, you are hereby notified that any dissemination, distribution, or copy of this email is strictly prohibited. If you have received this email in error, please immediately notify us by return email or telephone if the sender's phone number is listed above, then promptly and permanently delete this message.

While all reasonable care has been taken to avoid the transmission of viruses, it is the responsibility of the recipient to ensure that the onward transmission, opening, or use of this message and any attachments will not adversely affect its systems or data. No responsibility is accepted by the company in this regard and the recipient should carry out such virus and other checks as it considers appropriate.

The information contained in this email message is confidential and may be legally privileged and is intended only for the use of the individual or entity named above. If you are not an intended recipient or if you have received this message in error, you are hereby notified that any dissemination, distribution, or copy of this email is strictly prohibited. If you have received this email in error, please immediately notify us by return email or telephone if the sender's phone number is listed above, then promptly and permanently delete this message.

While all reasonable care has been taken to avoid the transmission of viruses, it is the responsibility of the recipient to ensure that the onward transmission, opening, or use of this message and any attachments will not adversely affect its systems or data. No responsibility is accepted by the company in this regard and the recipient should carry out such virus and other checks as it considers appropriate.

The information contained in this email message is confidential and may be legally privileged and is intended only for the use of the individual or entity named above. If you are not an intended recipient or if you have received this message in error, you are hereby notified that any dissemination, distribution, or copy of this email is strictly prohibited. If you have received this email in error, please immediately notify us by return email or telephone if the sender's phone number is listed above, then promptly and permanently delete this message.

While all reasonable care has been taken to avoid the transmission of viruses, it is the responsibility of the recipient to ensure that the onward transmission, opening, or use of this message and any attachments will not adversely affect its systems or data. No responsibility is accepted by the company in this regard and the recipient should carry out such virus and other checks as it considers appropriate.

The information contained in this email message is confidential and may be legally privileged and is intended only for the use of the individual or entity named above. If you are not an intended recipient or if you have received this message in error, you are hereby notified that any dissemination, distribution, or copy of this email is strictly prohibited. If you have received this email in error, please immediately notify us by return email or telephone if the sender's phone number is listed above, then promptly and permanently delete this message.

While all reasonable care has been taken to avoid the transmission of viruses, it is the responsibility of the recipient to ensure that the onward transmission, opening, or use of this message and any attachments will not adversely affect its systems or data. No responsibility is accepted by the company in this regard and the recipient should carry out such virus and other checks as it considers appropriate.

The information contained in this email message is confidential and may be legally privileged and is intended only for the use of the individual or entity named above. If you are not an intended recipient or if you have received this message in error, you are hereby notified that any dissemination, distribution, or copy of this email is strictly prohibited. If you have received this email in error, please immediately notify us by return email or telephone if the sender's phone number is listed above, then promptly and permanently delete this message.

While all reasonable care has been taken to avoid the transmission of viruses, it is the responsibility of the recipient to ensure that the onward transmission, opening, or use of this message and any attachments will not adversely affect its systems or data. No responsibility is accepted by the company in this regard and the recipient should carry out such virus and other checks as it considers appropriate.

Received by OCD: 5/28/2024 9:28:24 AM

From:Carson RiceTo:Mandi WalkerCc:Brenda Guzman; Dani KuzmaSubject:Fwd: [EXTERNAL] RE: Gonsales State Com 1N - DHC NoticeDate:Tuesday, July 9, 2024 10:09:18 AMAttachments:image001.png

Get Outlook for iOS

From: Greg Dukes <greg@silveradotulsa.com>
Sent: Tuesday, July 9, 2024 11:08 AM
To: Carson Rice <carice@hilcorp.com>
Subject: [EXTERNAL] RE: Gonsales State Com 1N - DHC Notice

CAUTION: External sender. DO NOT open links or attachments from UNKNOWN senders.

Carson-

Silverado Oil & Gas, LLP confirms receipt and has no objection to downhole commingle.

Greg Dukes, Partner Silverado Oil & Gas, LLP

From: Carson Rice <carice@hilcorp.com>
Sent: Tuesday, July 9, 2024 10:52 AM
To: Greg Dukes <greg@silveradotulsa.com>
Cc: Brenda Guzman <bguzman@hilcorp.com>; Dani Kuzma <dkuzma@hilcorp.com>; Mandi Walker
<mwalker@hilcorp.com>
Subject: Gonsales State Com 1N - DHC Notice

Greg,

Attached is a copy of a DHC (downhole commingle) notice to commingle new production form the Blanco Mesaverde and Basin Dakota for the Gonsales State Com 1N new drill.

This was sent to the address that we have on file for Silverado but does not seem to have been picked up yet.

At your earliest convenience, please confirm receipt and confirm that Silverado does not object to this downhole commingle.

Please give me a call if you have any questions.

Thanks,

Carson Parker Rice Landman – San Juan North Hilcorp Energy Company 1111 Travis Street Houston, Texas 77002 713-209-2400 Main 713-757-7108 Direct

While all reasonable care has been taken to avoid the transmission of viruses, it is the responsibility of the recipient to ensure that the onward transmission, opening, or use of this message and any attachments will not adversely affect its systems or data. No responsibility is accepted by the company in this regard and the recipient should carry out such virus and other checks as it considers appropriate.

The information contained in this email message is confidential and may be legally privileged and is intended only for the use of the individual or entity named above. If you are not an intended recipient or if you have received this message in error, you are hereby notified that any dissemination, distribution, or copy of this email is strictly prohibited. If you have received this email in error, please immediately notify us by return email or telephone if the sender's phone number is listed above, then promptly and permanently delete this message.

Received by OCD: 5/28/2024 9:28:24 AM

320.00

Phone: (575) 393-6161 Fax: (575) 393-0720 District II 811 S. First Street, Artesia, NM 88210 Phone: (575) 748-1283 Fax: (575) 748-9720 District III 1000 Rio Brazos Road, Aztec, NM 87410 Phone: (505) 334–6178 Fax: (505) 334–6170 District IV 1220 S. St. Francis Drive, Santa Fe, NM 87505 Phone: (505) 476-3460 Fax: (505) 476-3462

E/2 - Section 16

State of New Mexico Energy, Minerals & Natural Resources Department For Rage 123 of 49 Revised August 1, 2011 Submit one copy to

Appropriate District Office

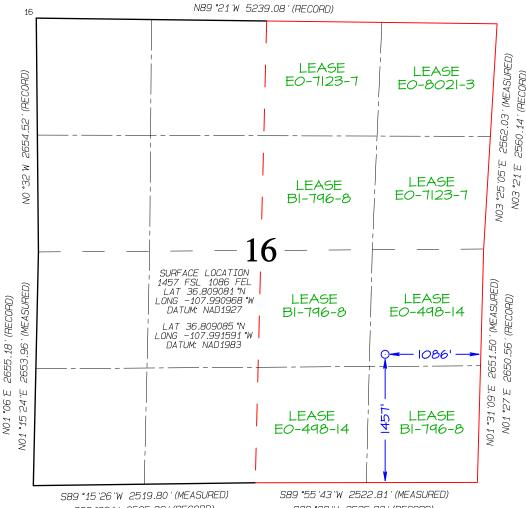
AMENDED REPORT

OIL CONSERVATION DIVISION 1220 South St. Francis Drive Santa Fe, NM 87505

WELL LOCATION AND ACREAGE DEDICATION PLAT

1 /	API Numbe	r		²Pool Coo	le		°Pool Name	9		
30-045-38344				-	/1599			BAS	IN DAK	ОТА
⁴Property	Code					Name			۴We	11 Number
318890					GONSALES S	STATE COM				1N
'OGRID I	No.				*Operator	Name			۴E	levation
37217	71			HI	LCORP ENEF	RGY COMPANY				5762 '
					¹⁰ Surface	Location				
UL or lot no.	Section	Township	Range	Lot Idn	Feet from the	North/South line	Feet from the	East/	West line	County
I	16	30N	11W		1457	SOUTH	1086	E.	AST	SAN JUAI
		-	¹ Botto	m Hole	Location I	f Different	- rom Surface	9		
UL or lot no.	Section	Township	Range	Lot Idn	Feet from the	North/South line	Feet from the	East/	West line	County
¹² Dedicated Acres	1	1			¹³ Joint or Infill	¹⁴ Consolidation Code	¹⁵ Order No.			1


NO ALLOWABLE WILL BE ASSIGNED TO THIS COMPLETION UNTIL ALL INTERESTS HAVE BEEN CONSOLIDATED OR A NON-STANDARD UNIT HAS BEEN APPROVED BY THE DIVISION



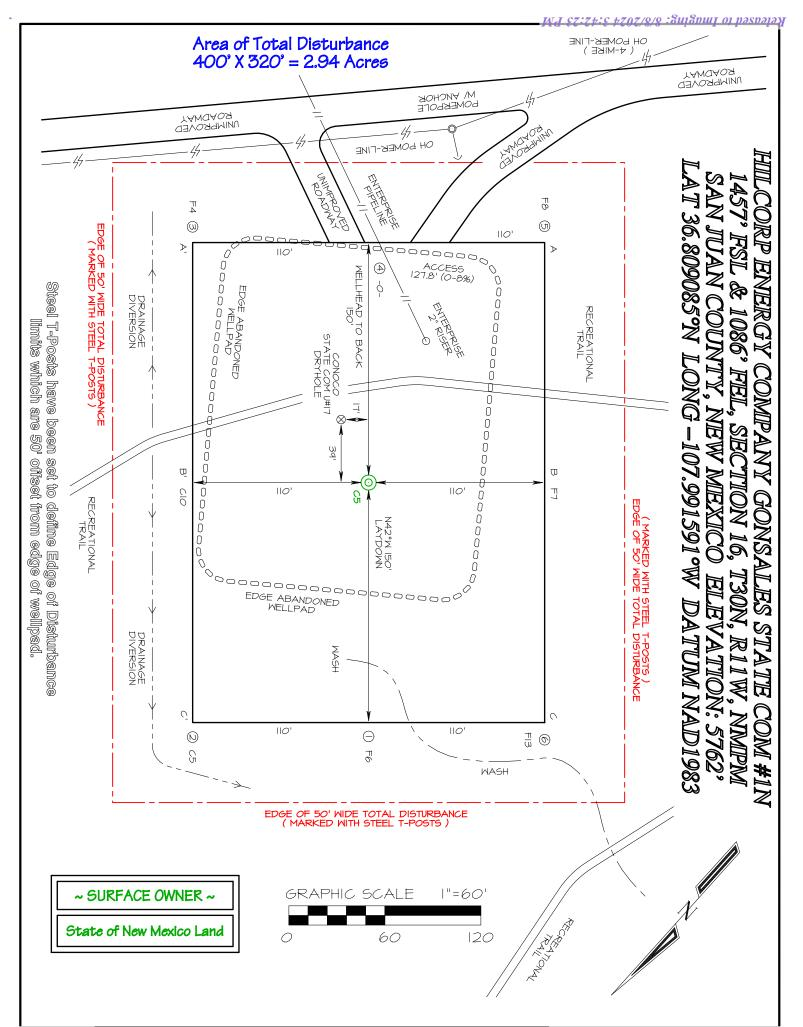
S89 °29 'W 2525.82 (RECORD) Released to Imaging: 8/8/2024 3:42:23 PM

N01 °06 E

S89 °29 W 2525.82 ' (RECORD)

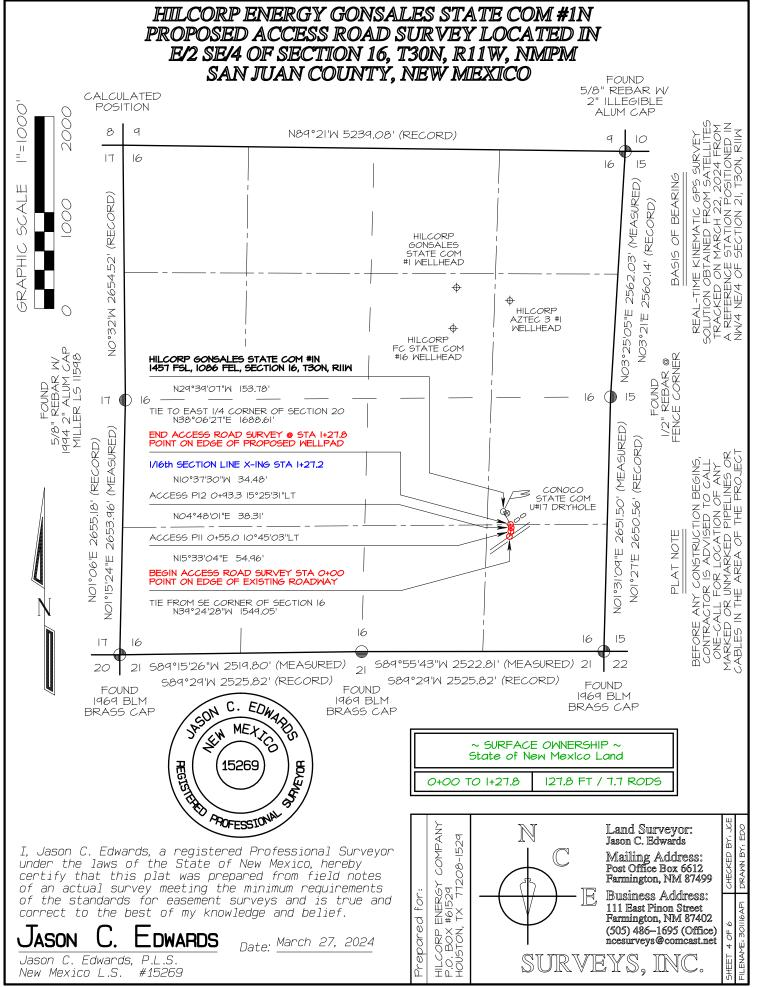


17 OPERATOR CERTIFICATION

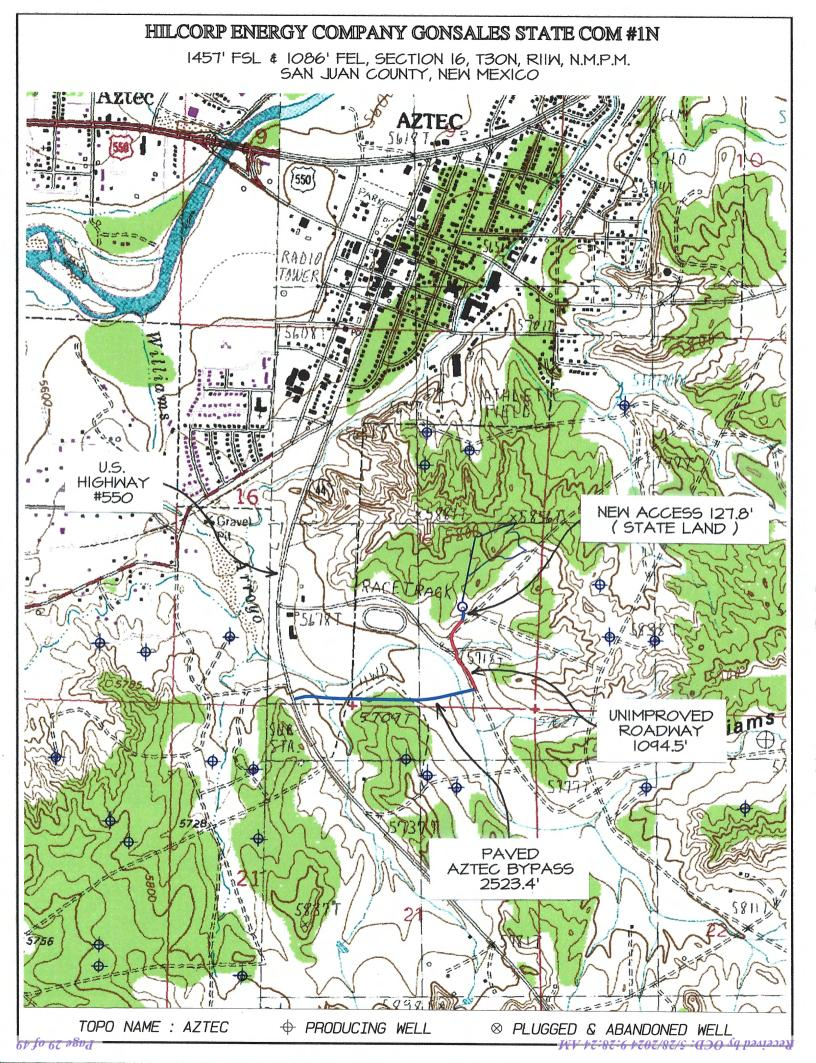


:LINES. RGROUND XONSTRUCTION.	EDWARDS SURVEYING, INC. IS NOT LIABLE FOR LOCATION OF UNDERGROUND UTILITIES OR PIPELINES. CONTRACTOR SHOULD CONTACT ONE-CALL FOR LOCATION OF ANY MARKED OR UNMARKED UNDERGROUND UTILITIES OR PIPELINES ON WELLPAD AND/OR ACCESS ROAD AT LEAST TWO WORKING DAYS PRIOR TO CONSTRUCTION.	LOCATION OF UNDERG CATION OF ANY MARKI OAD AT LEAST TWO W	2. IS NOT LIABLE FOR L NCT ONE-CALL FOR LOC AD AND/OR ACCESS R	VARDS SURVEYING, IN ACTOR SHOULD CONTA ? PIPELINES ON WELLP?	EDV CONTR UTILITIES OR	
		· · · ·	•	· · · ·		
		- · · · · · · · · · · · · · · · · · · ·	- - - - - - - - - - - -	· · · · · · · · · · · · · · · · · · ·	· · · · ·	5752
	2 2 1	× /	<pre>/ / </pre>	~	· · · · · · · · · · · · · · · · · · ·	5762
		· · · ·		· · · ·	· · · · · · · · · · · · · · · · · · ·	5772
		· · ·		•	· · · · ·	C-C-
	-	-			-	
			· · · · ·			5752
				~~~~~~~~~~~~~~~~~~~~~~~~~~~~~~~~~~~~~~~		5762
			· · · · · ·	· · · · ·		5772
						₿-₿_
		C/L				
		· · · ·	•	· · · · ·	· · · · ·	
			· · · · · · · · · · · · · · · · · · ·			5752
			1	· · · · · · · · · · · · · · · · · · ·		5762
		· · · · · · · · · · · · · · · · · · ·	· · · · · · · · · · · · · · · · · · ·	· · · ·		5772
	· · · · ·	· · · · ·				A - A'
VERTICAL SCALE I"=30'	VERTI	C/L	"=40'	HORIZONTAL SCALE	HORIZ	
3 COM #1N Y, NMPM N: 5762'	ALES STATE COM #1 , T30N, R11W, NMPM ) ELEVATION: 5762'	VY GONSA CTION 16, MIEXICO	Y COMPAN 5" FIEL, SIE( NTY, NEW	ILCORP ENERGY COMPANY GONS/ 1457' FSL & 1086' FEL, SECTION 16, SAN JUAN COUNTY, NEW MEXICO	HILCOR 1457° J SAN J	

## Meleased to Imaging: 8/8/2024 3:42:25 MM



Released to Imaging: 8/8/2024 3:42:23 PM



### Directions from the Intersection of State Hwy 516 & State Hwy 550

### in Aztec, NM to Hilcorp Gonsales State Com #1N

### 1457' FSL & 1086' FEL, Section 16, T30N, R11W, N.M.P.M., San Juan County, NM

### Latitude: 36.809085°N Longitude: -107.991591°W Datum: NAD1983

From the intersection of State Hwy 516 & State Hwy 550 in Aztec, NM, travel Southerly on State Hwy 550 for 1.5 miles to Mile Marker 158.5 to Paved Aztec Bypass;

Go Left (Easterly) exiting State Hwy 550 onto Paved Aztec Bypass for 0.5 miles to fork in roadway;

Go Left (North-westerly) exiting Paved Aztec Bypass on an unimproved roadway for 0.4 miles to proposed access on left-hand side which continues for 127.8' to Hilcorp Gonsales State Com #1N staked location which overlaps an abandoned wellpad.

Received by OCD: 5/28/2024 9:28:24 AM

Phone: (575) 393-6161 Fax: (575) 393-0720 District II 811 S. First Street, Artesia, NM 88210 Phone: (575) 748-1283 Fax: (575) 748-9720 District III 1000 Rio Brazos Road, Aztec, NM 87410 Phone: (505) 334–6178 Fax: (505) 334–6170 District IV 1220 S. St. Francis Drive, Santa Fe, NM 87505 Phone: (505) 476-3460 Fax: (505) 476-3462

State of New Mexico Energy, Minerals & Natural Resources Department

For **Rage191 of 49** Revised August 1, 2011 Submit one copy to Appropriate District Office

AMENDED REPORT

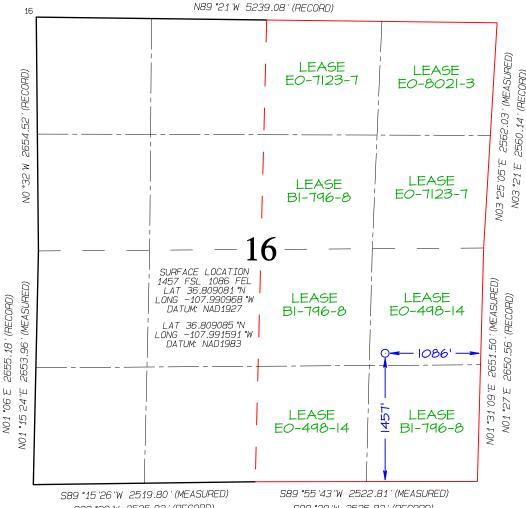
### OIL CONSERVATION DIVISION 1220 South St. Francis Drive Santa Fe, NM 87505

### WELL LOCATION AND ACREAGE DEDICATION PLAT

				LUCATIC	IN AND AG	NLAGE DEDIC	ATION FLA	I				
1 A	API Numbe	r		²Pool Coo	te dt		°Pool Name	Э				
30-045-38344			72	319		BLANCO ME	SA VERDE					
⁴Property	Code				⁵ Property	/ Name			°W∈	ill Number		
318890			GONSALES STATE COM [®] Operator Name						1N			
OGRID N	No.								°Elevation			
37217	1			HI	LCORP ENEF	RGY COMPANY				5762 '		
					¹⁰ Surface	Location						
UL or lot no.	Section	Township	Range	Lot Idn	Feet from the	North/South line	Feet from the	East/	West line	County		
I	16	30N	11W		1457	SOUTH	1086	E.	AST	SAN JUAN		
			¹ Botto	m Hole	Location I	f Different F	- rom Surfac	е				
UL or lot no.	Section	Township	Range	Lot Idn	Feet from the	North/South line	Feet from the	East/	West line	County		

UL or lot no.	Section	Township	Range	Lot Idn	Feet from the	North/South line	Feet from the	East/West line	County
¹² Dedicated Acres					¹³ Joint or Infill	¹⁴ Consolidation Code	¹⁵ Order No.		
320.00	E,	′2 – Se	ction	16					
J_0.00	_/	2 00	001011	10					

NO ALLOWABLE WILL BE ASSIGNED TO THIS COMPLETION UNTIL ALL INTERESTS HAVE BEEN CONSOLIDATED OR A NON-STANDARD UNIT HAS BEEN APPROVED BY THE DIVISION




" UPERATUR CERTIFICATION I hereby certify that the information contained herein is true and complete to the best of my knowledge and belief, and that this organization either owns a working interest or unleased mineral interest in the land including the proposed bottom-hole location or has a right to drill this well at this location pursuant to a contract with an owner of such a mineral or working interest, or to a voluntary pooling agreement on a compulsory pooling order heretoffice entered by the division. Wabler 4/26/2024 Date Signature Amanda Walker Printed Name mawalker@hilcorp.com E-mail Address ¹⁸ SURVEYOR CERTIFICATION I hereby certify that the well location shown on this plat was plotted from field notes of actual surveys made by me or under my supervision, and that the same is true and correct to the best of my belief. Date Revised: MARCH 27, 2024 Date of Survey: MARCH 22 2024 Signature and Seal of Professional Surveyor EDWARDS JASON С. MEXICO (JEW HEGISTICHT AROFESSION & MEYOR DWARDS ASON 15269 Certificate Number

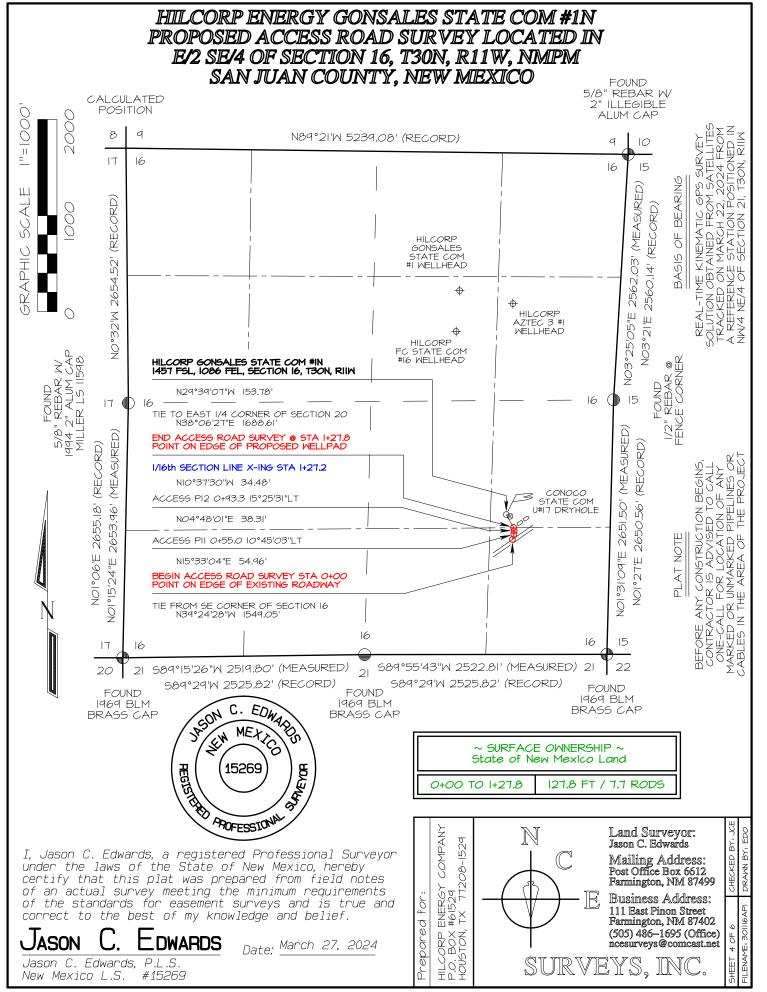
17 OPERATOR CERTIFICATION

S89 °29 'W 2525.82 (RECORD) Released to Imaging: 8/8/2024 3:42:23 PM

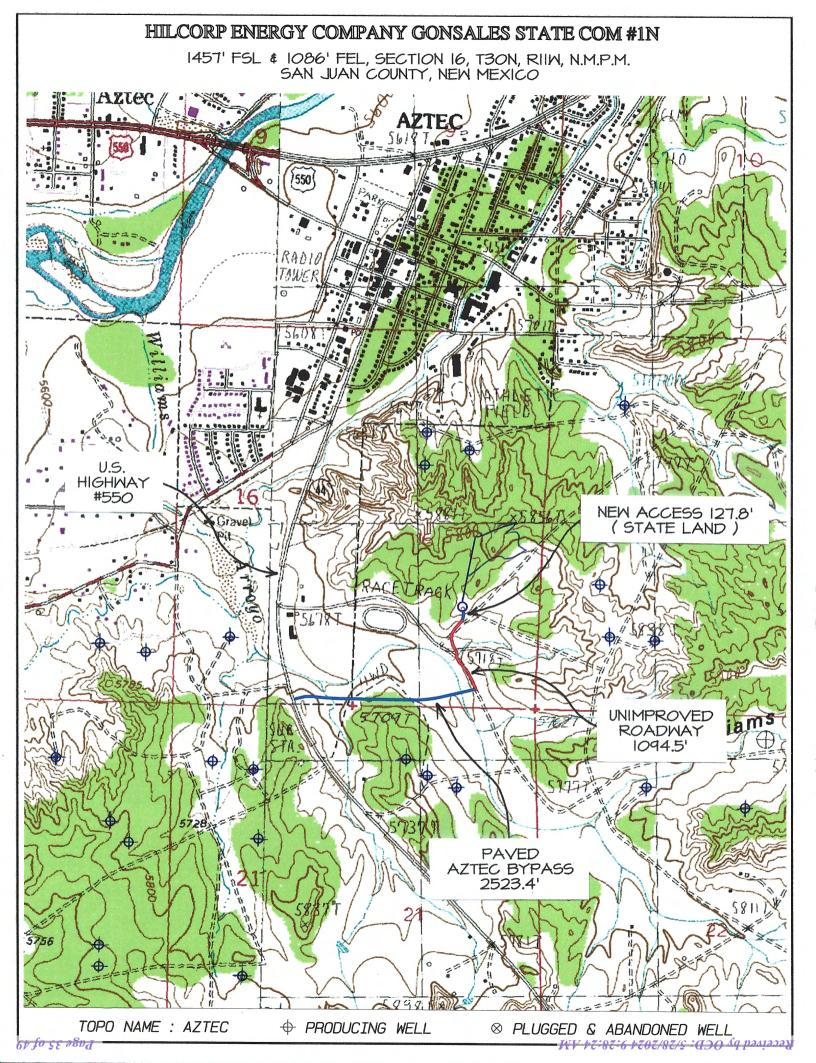
S89 °29 W 2525.82 ' (RECORD)



IUND UTILITIES OR PIPELINES. OR UNMARKED UNDERGROUND KING DAYS PRIOR TO CONSTRUCTION.	CATION OF UNDERGROUNI FION OF ANY MARKED OR D AT LEAST TWO WORKIN	EDWARDS SURVEYING, INC. IS NOT LIABLE FOR LOCATION OF UNDERGROUND UTILITIES OR PIPELINES CONTRACTOR SHOULD CONTACT ONE-CALL FOR LOCATION OF ANY MARKED OR UNMARKED UNDERGROU UTILITIES OR PIPELINES ON WELLPAD AND/OR ACCESS ROAD AT LEAST TWO WORKING DAYS PRIOR TO CONST	OWARDS SURVEYING, II TRACTOR SHOULD CON OR PIPELINES ON WELLI	EI CONT UTILITIES (	
	· · · · · · · · · · · · · · · · · · ·			•	
			· · · · · · ·		5752-
<ul> <li></li> <li><!--</td--><td>/</td><td><pre>/ / / </pre></td><td>· · · · · · · · · · · · · · · · · · ·</td><td></td><td>5762</td></li></ul>	/	<pre>/ / / </pre>	· · · · · · · · · · · · · · · · · · ·		5762
			· · · · · · · · · · · · · · · · · · ·	· · · · · · · · · · · · · · · · · · ·	5772
					C-C_
				-	
					5752
			~~~~~~~~~~~~~~~~~~~~~~~~~~~~~~~~~~~~~~~		5762
					5772
					B-B_
	C/L				
					5752
					5762
	· · · · · · · · · · · · · · · · · · ·				5772
	· · · · ·	· · · · ·	· · · · ·	· · · · ·	A - A'
VERTICAL SCALE I"=30'	C/L	E "=40'	HORIZONTAL SCALE	HORI	
ILCORP ENERGY COMPANY GONSALES STATE COM #1N 1457' FSL & 1086' FEL, SECTION 16, T30N, R11W, NMPM SAN JUAN COUNTY, NEW MEXICO ELEVATION: 5762'	Y GONSALE TION 16, T3 MEXICO EI	ILCORP ENERGY COMPANY GONS. 1457' FSL & 1086' FEL, SECTION 16, SAN JUAN COUNTY, NEW MEXICO	RP ENERG FSL & 108 JUAN COL	HILCO 1457 SAN	



Released to Imaging: 8/8/2024 3:42:23 PM



Directions from the Intersection of State Hwy 516 & State Hwy 550

in Aztec, NM to Hilcorp Gonsales State Com #1N

1457' FSL & 1086' FEL, Section 16, T30N, R11W, N.M.P.M., San Juan County, NM

Latitude: 36.809085°N Longitude: -107.991591°W Datum: NAD1983

From the intersection of State Hwy 516 & State Hwy 550 in Aztec, NM, travel Southerly on State Hwy 550 for 1.5 miles to Mile Marker 158.5 to Paved Aztec Bypass;

Go Left (Easterly) exiting State Hwy 550 onto Paved Aztec Bypass for 0.5 miles to fork in roadway;

Go Left (North-westerly) exiting Paved Aztec Bypass on an unimproved roadway for 0.4 miles to proposed access on left-hand side which continues for 127.8' to Hilcorp Gonsales State Com #1N staked location which overlaps an abandoned wellpad.



Stephanie Garcia Richard COMMISSIONER

State of New Mexico Commissioner of Public Lands

310 OLD SANTĂ FE TRAIL P.O. BOX 1148 SANTA FE, NEW MEXICO 87504-1148

June 13, 2024

Hilcorp Energy Company ATTN: Ms. Amanda Walker 1111 Travis St. Houston, TX 77002

Re: Application for Downhole Commingling Wells approved for Downhole Commingling Gonsales State Com #001N (30-045-38344) POOLS: [71599] Basin Dakota (Prorated Gas) [72319] Blanco-Mesaverde (Prorated Gas) San Juan County, New Mexico

Dear Ms. Walker,

We have received your \$150 application fee and request for downhole commingling for the abovecaptioned well(s).

Since it appears that all the rules and regulations for the New Mexico Oil Conservation Division and the State Land Office have been complied with and there will be no loss of revenue to the State of New Mexico as a result of your proposed operation, your request is hereby approved.

Our approval

- is subject to approval from all relevant agencies,
- does not constitute the granting of any right-of-way or construction rights not granted by the lease instrument.

If you have any questions or if we may be if further assistance, please contact Baylen Lamkin at 505.827.6628 or blamkin@slo.state.nm.us.

Respectfully,

5. GR/03

Stephanie Garcia Richard Commissioner of Public Lands

SGR/bl cc: OCD – Mr. Dean McClure OGMD and Units Reader Files COMMISSIONER'S OFFICE

Phone (505) 827-5760 Fax (505) 827-5766 www.nmstatelands.org

Rec'd Land JUL 03 2024 LBE

From:	Mandi Walker
To:	McClure, Dean, EMNRD; Cheryl Weston
Cc:	Lowe, Leonard, EMNRD
Subject:	RE: [EXTERNAL] Action ID: 348253; DHC-5403
Date:	Monday, July 8, 2024 6:59:50 AM
Attachments:	Gonsales State Com 1N REVISED DHC Packet.pdf
Date:	Monday, July 8, 2024 6:59:50 AM

Good morning Dean,

I have attached an updated copy of the DHC packet, that has the DK range updated, as well as the SLO approval letter.

I am still waiting however on communication from our Land Department on the notification portion of your request. I am unsure if they will be able to respond today since Hurricane Beryl has made landfall here in Houston. But as soon as I hear back I will send you a note.

Mandí Walker

SJE/SJN (1,2,7) Regulatory Technician Sr. Office: 346.237.2177 <u>mwalker@hilcorp.com</u>

From: McClure, Dean, EMNRD <Dean.McClure@emnrd.nm.gov>
Sent: Friday, July 5, 2024 2:27 PM
To: Mandi Walker <mwalker@hilcorp.com>; Cheryl Weston <cweston@hilcorp.com>
Cc: Lowe, Leonard, EMNRD <Leonard.Lowe@emnrd.nm.gov>
Subject: [EXTERNAL] Action ID: 348253; DHC-5403

CAUTION: External sender. DO NOT open links or attachments from UNKNOWN senders.

To whom it may concern (c/o Mandi Walker for Hilcorp Energy Company),

Action ID	348253
Admin No.	DHC-5403
Applicant	Hilcorp Energy Company (372171)
Title	Gonsales State Com #1N
Sub. Date	5/28/2024

The Division is reviewing the following application:

Please provide the following additional supplemental documents:

• Please provide a Form C-102 for each of the pools

Please provide additional information regarding the following:

• Please review Hilcorp's proposed upper perforation for the Dakota pool.

- Included in the application is reference to a parcel sent via fed-ex. Was this the notice of this application provided to the SLO? If not, please provide confirmation that the SLO was notified of this application.
- Please provide either confirmation that Silverado Oil and Gas, LLP has received notice of this application or else the affidavit of publication for public notice conducted for this application.
- If Hilcorp would like to propose a specific allocation method and how it is going to be conducted, please provide a supplemental document doing so. Otherwise, the Division will stipulate how allocation shall be determined when approval is granted.

Additional notes:

٠

All additional supplemental documents and information may be provided via email and should be done by replying to this email. The produced email chain will be uploaded to the file for this application.

Please note that failure to take steps to address each of the requests made in this email within 10 business days of receipt of this email may result in the Division rejecting the application requiring the submittal of a new application by the applicant once it is prepared to address each of the topics raised.

Dean McClure Petroleum Engineer, Oil Conservation Division New Mexico Energy, Minerals and Natural Resources Department (505) 469-8211

The information contained in this email message is confidential and may be legally privileged and is intended only for the use of the individual or entity named above. If you are not an intended recipient or if you have received this message in error, you are hereby notified that any dissemination, distribution, or copy of this email is strictly prohibited. If you have received this email in error, please immediately notify us by return email or telephone if the sender's phone number is listed above, then promptly and permanently delete this message.

While all reasonable care has been taken to avoid the transmission of viruses, it is the responsibility of the recipient to ensure that the onward transmission, opening, or use of this message and any attachments will not adversely affect its systems or data. No responsibility is accepted by the company in this regard and the recipient should carry out such virus and other checks as it considers appropriate.

From:	Mandi Walker	
То:	McClure, Dean, EMNRD; Cheryl Weston	
Cc:	Lowe, Leonard, EMNRD; Sikandar Khan; Carson Rice	
Subject:	RE: [EXTERNAL] Action ID: 348253; DHC-5403	
Date:	Friday, July 5, 2024 2:43:49 PM	
Attachments: Gonsales State Com 1N Commingling Approval.pdf		
	Page 3 from Gonsales State Com 1N DHC Notice to Owners.pdf	

Good afternoon Dean,

I have sent your requests out to our Land/Engineering groups. But for the other items, yes, the Fedex information was for the SLO notification and DHC application. I have attached their approval to this email. I have also attached the plat that was created by the surveyor that was included in the packet filed with OCD. We only received 1 plat that includes both formations.

For the allocation method, we are unsure if we will go with the spinner method or the compositional method until we get the well drilled and see what the gas does. If we can get enough gas for the spinner method, we would ultimately like to go with that method, which would give us a fixed allocation from the start, but in the event we don't get enough, then we would change over to the compositional method and pull samples every 3 months until the well stabilizes out.

As soon as I get feedback from the other groups, I will send an additional email.

Thank you,

Mandí Walker

SJE/SJN (1,2,7) Regulatory Technician Sr. Office: 346.237.2177 <u>mwalker@hilcorp.com</u>

From: McClure, Dean, EMNRD <Dean.McClure@emnrd.nm.gov>
Sent: Friday, July 5, 2024 2:27 PM
To: Mandi Walker <mwalker@hilcorp.com>; Cheryl Weston <cweston@hilcorp.com>
Cc: Lowe, Leonard, EMNRD <Leonard.Lowe@emnrd.nm.gov>
Subject: [EXTERNAL] Action ID: 348253; DHC-5403

CAUTION: External sender. DO NOT open links or attachments from UNKNOWN senders.

To whom it may concern (c/o Mandi Walker for Hilcorp Energy Company),

Action ID	348253
Admin No.	DHC-5403
Applicant	Hilcorp Energy Company (372171)

The Division is reviewing the following application:

Title	Gonsales State Com #1N	
Sub. Date	5/28/2024	

Please provide the following additional supplemental documents:

• Please provide a Form C-102 for each of the pools

Please provide additional information regarding the following:

- Please review Hilcorp's proposed upper perforation for the Dakota pool.
- Included in the application is reference to a parcel sent via fed-ex. Was this the notice of this application provided to the SLO? If not, please provide confirmation that the SLO was notified of this application.
- Please provide either confirmation that Silverado Oil and Gas, LLP has received notice of this application or else the affidavit of publication for public notice conducted for this application.
- If Hilcorp would like to propose a specific allocation method and how it is going to be conducted, please provide a supplemental document doing so. Otherwise, the Division will stipulate how allocation shall be determined when approval is granted.

Additional notes:

٠

All additional supplemental documents and information may be provided via email and should be done by replying to this email. The produced email chain will be uploaded to the file for this application.

Please note that failure to take steps to address each of the requests made in this email within 10 business days of receipt of this email may result in the Division rejecting the application requiring the submittal of a new application by the applicant once it is prepared to address each of the topics raised.

Dean McClure Petroleum Engineer, Oil Conservation Division New Mexico Energy, Minerals and Natural Resources Department (505) 469-8211

The information contained in this email message is confidential and may be legally privileged and is intended only for the use of the individual or entity named above. If you are not an intended recipient or if you have received this message in error, you are hereby notified that any dissemination, distribution, or copy of this email is strictly prohibited. If you have received this email in error, please immediately notify us by return email or telephone if the sender's phone number is listed above, then promptly and permanently delete this message.

While all reasonable care has been taken to avoid the transmission of viruses, it is the responsibility of the recipient to ensure that the onward transmission, opening, or use of this message and any attachments will not adversely affect its systems or data. No responsibility is accepted by the company in this regard and the recipient should carry out such virus and other checks as it considers appropriate.

From:	Mandi Walker		
То:	McClure, Dean, EMNRD; Cheryl Weston		
Cc:	Lowe, Leonard, EMNRD; Sikandar Khan		
Subject:	RE: [EXTERNAL] Action ID: 348253; DHC-5403		
Date:	Monday, July 15, 2024 9:28:08 AM		
Attachments:	GONSALES STATE COM #1N_DK Plat.pdf GONSALES STATE COM #1N_MV Plat.pdf		

Good morning Dean,

Attached please find the separated C-102' and please see the note below from our Reservoir Engineer.

Hilcorp proposes the use of Gas Composition Analysis based allocations as an alternative method for allocating production from new commingled wells completed in the Mesaverde and Dakota pools in the San Juan Basin. This is a valid method so long as the gas composition endpoints are known and show sufficient contrast. After establishing local endpoints in pure Mesaverde and pure Dakota gas streams, the known endpoints for hydrocarbon members are then used in conjunction with results of a gas sample analysis from the combined flow stream in a new commingled well to calculate an allocation of the gas contribution from each formation. Since relative contributions from the Mesaverde and Dakota formations in a new commingled well can vary in time (especially in early life), Hilcorp will obtain an initial gas sample at the time of completion after flow back to calculate an initial formation allocation. Samples will then be subsequently taken every 3 months until the allocation appears to reach stabilization. Hilcorp will provide the New Mexico Oil Conservation Division a report after the initial completion and a final report after allocation stabilization. The final report will contain supporting documentation justifying the allocation of production between these formations and will contain each of the allocation percentages determined by Gas Composition Analysis.

Please let me know if you need anything further for your review.

Mandí Walker

SJE/SJN (1,2,7) Regulatory Technician Sr. Office: 346.237.2177 <u>mwalker@hilcorp.com</u>

From: McClure, Dean, EMNRD <Dean.McClure@emnrd.nm.gov>
Sent: Friday, July 12, 2024 9:48 AM
To: Mandi Walker <mwalker@hilcorp.com>; Cheryl Weston <cweston@hilcorp.com>
Cc: Lowe, Leonard, EMNRD <Leonard.Lowe@emnrd.nm.gov>; Sikandar Khan
<Sikandar.Khan@hilcorp.com>; Carson Rice <carice@hilcorp.com>
Subject: RE: [EXTERNAL] Action ID: 348253; DHC-5403

CAUTION: External sender. DO NOT open links or attachments from UNKNOWN senders.

Hello Mandi,

Please provide a separate Form C-102 for each pool. Any approval in recent times by the Division of a Form C-102 that includes more than 1 pool was in error.

Additionally, a potential order for this commingling project will stipulate the conducting of production logs (spinner method). An additional paragraph would be included allowing for Hilcorp to propose an alternative allocation method provided that it does not deviate from the notice provided to the interest owners. However, Hilcorp should be aware that a method solely reliant upon composition seems unlikely to be sufficient. Please feel free to submit a supplemental document with a proposed schedule for production logs which may be supplemented by composition testing to reduce the frequency of required production logs; otherwise, please note that the Division will stipulate a schedule.

Dean McClure Petroleum Engineer, Oil Conservation Division New Mexico Energy, Minerals and Natural Resources Department (505) 469-8211

From: Mandi Walker <<u>mwalker@hilcorp.com</u>>
Sent: Friday, July 5, 2024 2:43 PM
To: McClure, Dean, EMNRD <<u>Dean.McClure@emnrd.nm.gov</u>>; Cheryl Weston
<<u>cweston@hilcorp.com</u>>
Cc: Lowe, Leonard, EMNRD <<u>Leonard.Lowe@emnrd.nm.gov</u>>; Sikandar Khan
<<u>Sikandar.Khan@hilcorp.com</u>>; Carson Rice <<u>carice@hilcorp.com</u>>
Subject: RE: [EXTERNAL] Action ID: 348253; DHC-5403

Good afternoon Dean,

I have sent your requests out to our Land/Engineering groups. But for the other items, yes, the Fedex information was for the SLO notification and DHC application. I have attached their approval to this email. I have also attached the plat that was created by the surveyor that was included in the packet filed with OCD. We only received 1 plat that includes both formations.

For the allocation method, we are unsure if we will go with the spinner method or the compositional method until we get the well drilled and see what the gas does. If we can get enough gas for the spinner method, we would ultimately like to go with that method, which would give us a fixed allocation from the start, but in the event we don't get enough, then we would change over to the compositional method and pull samples every 3 months until the well stabilizes out.

As soon as I get feedback from the other groups, I will send an additional email.

Thank you,

Mandí Walker SJE/SJN (1,2,7) Regulatory Technician Sr. Office: 346.237.2177 <u>mwalker@hilcorp.com</u>

From: McClure, Dean, EMNRD <<u>Dean.McClure@emnrd.nm.gov</u>>
Sent: Friday, July 5, 2024 2:27 PM
To: Mandi Walker <<u>mwalker@hilcorp.com</u>>; Cheryl Weston <<u>cweston@hilcorp.com</u>>
Cc: Lowe, Leonard, EMNRD <<u>Leonard.Lowe@emnrd.nm.gov</u>>
Subject: [EXTERNAL] Action ID: 348253; DHC-5403

CAUTION: External sender. DO NOT open links or attachments from UNKNOWN senders.

To whom it may concern (c/o Mandi Walker for Hilcorp Energy Company),

Action ID	348253
Admin No.	DHC-5403
Applicant	Hilcorp Energy Company (372171)
Title	Gonsales State Com #1N
Sub. Date	5/28/2024

The Division is reviewing the following application:

Please provide the following additional supplemental documents:

• Please provide a Form C-102 for each of the pools

Please provide additional information regarding the following:

- Please review Hilcorp's proposed upper perforation for the Dakota pool.
- Included in the application is reference to a parcel sent via fed-ex. Was this the notice of this application provided to the SLO? If not, please provide confirmation that the SLO was notified of this application.
- Please provide either confirmation that Silverado Oil and Gas, LLP has received notice of this application or else the affidavit of publication for public notice conducted for this application.
- If Hilcorp would like to propose a specific allocation method and how it is going to be conducted, please provide a supplemental document doing so. Otherwise, the Division will stipulate how allocation shall be determined when approval is granted.

Additional notes:

All additional supplemental documents and information may be provided via email and should be done by replying to this email. The produced email chain will be uploaded to the file for this application.

Please note that failure to take steps to address each of the requests made in this email within 10 business days of receipt of this email may result in the Division rejecting the application requiring the submittal of a new application by the applicant once it is prepared to address each of the topics raised.

Dean McClure Petroleum Engineer, Oil Conservation Division New Mexico Energy, Minerals and Natural Resources Department (505) 469-8211

The information contained in this email message is confidential and may be legally privileged and is intended only for the use of the individual or entity named above. If you are not an intended recipient or if you have received this message in error, you are hereby notified that any dissemination, distribution, or copy of this email is strictly prohibited. If you have received this email in error, please immediately notify us by return email or telephone if the sender's phone number is listed above, then promptly and permanently delete this message.

While all reasonable care has been taken to avoid the transmission of viruses, it is the responsibility of the recipient to ensure that the onward transmission, opening, or use of this message and any attachments will not adversely affect its systems or data. No responsibility is accepted by the company in this regard and the recipient should carry out such virus and other checks as it considers appropriate.

The information contained in this email message is confidential and may be legally privileged and is intended only for the use of the individual or entity named above. If you are not an intended recipient or if you have received this message in error, you are hereby notified that any dissemination, distribution, or copy of this email is strictly prohibited. If you have received this email in error, please immediately notify us by return email or telephone if the sender's phone number is listed above, then promptly and permanently delete this message.

While all reasonable care has been taken to avoid the transmission of viruses, it is the responsibility of the recipient to ensure that the onward transmission, opening, or use of this message and any attachments will not adversely affect its systems or data. No responsibility is accepted by the company in this regard and the recipient should carry out such virus and other checks as it considers appropriate.

From:	Mandi Walker
То:	McClure, Dean, EMNRD; Cheryl Weston
Cc:	Lowe, Leonard, EMNRD
Subject:	RE: [EXTERNAL] Action ID: 348253; DHC-5403
Date:	Tuesday, July 9, 2024 11:33:59 AM
Attachments:	Fwd EXTERNAL RE Gonsales State Com 1N - DHC Notice.msg

Good afternoon Dean, Attached is the email confirmation for the last remaining owner Silverado Oil & Gas.

Please let me know if there is anything you need for you review/approval for this project.

Thank you,

Mandí Walker

SJE/SJN (1,2,7) Regulatory Technician Sr. Office: 346.237.2177 <u>mwalker@hilcorp.com</u>

From: McClure, Dean, EMNRD <Dean.McClure@emnrd.nm.gov>
Sent: Friday, July 5, 2024 2:27 PM
To: Mandi Walker <mwalker@hilcorp.com>; Cheryl Weston <cweston@hilcorp.com>
Cc: Lowe, Leonard, EMNRD <Leonard.Lowe@emnrd.nm.gov>
Subject: [EXTERNAL] Action ID: 348253; DHC-5403

CAUTION: External sender. DO NOT open links or attachments from UNKNOWN senders.

To whom it may concern (c/o Mandi Walker for Hilcorp Energy Company),

Action ID	348253
Admin No.	DHC-5403
Applicant	Hilcorp Energy Company (372171)
Title	Gonsales State Com #1N
Sub. Date	5/28/2024

The Division is reviewing the following application:

Please provide the following additional supplemental documents:

• Please provide a Form C-102 for each of the pools

Please provide additional information regarding the following:

- Please review Hilcorp's proposed upper perforation for the Dakota pool.
- Included in the application is reference to a parcel sent via fed-ex. Was this the notice of this application provided to the SLO? If not, please provide confirmation that the SLO was notified

of this application.

- Please provide either confirmation that Silverado Oil and Gas, LLP has received notice of this application or else the affidavit of publication for public notice conducted for this application.
- If Hilcorp would like to propose a specific allocation method and how it is going to be conducted, please provide a supplemental document doing so. Otherwise, the Division will stipulate how allocation shall be determined when approval is granted.

Additional notes:

٠

All additional supplemental documents and information may be provided via email and should be done by replying to this email. The produced email chain will be uploaded to the file for this application.

Please note that failure to take steps to address each of the requests made in this email within 10 business days of receipt of this email may result in the Division rejecting the application requiring the submittal of a new application by the applicant once it is prepared to address each of the topics raised.

Dean McClure Petroleum Engineer, Oil Conservation Division New Mexico Energy, Minerals and Natural Resources Department (505) 469-8211

The information contained in this email message is confidential and may be legally privileged and is intended only for the use of the individual or entity named above. If you are not an intended recipient or if you have received this message in error, you are hereby notified that any dissemination, distribution, or copy of this email is strictly prohibited. If you have received this email in error, please immediately notify us by return email or telephone if the sender's phone number is listed above, then promptly and permanently delete this message.

While all reasonable care has been taken to avoid the transmission of viruses, it is the responsibility of the recipient to ensure that the onward transmission, opening, or use of this message and any attachments will not adversely affect its systems or data. No responsibility is accepted by the company in this regard and the recipient should carry out such virus and other checks as it considers appropriate.

District I 1625 N. French Dr., Hobbs, NM 88240 Phone:(575) 393-6161 Fax:(575) 393-0720 District II

811 S. First St., Artesia, NM 88210 Phone:(575) 748-1283 Fax:(575) 748-9720

District III

1000 Rio Brazos Rd., Aztec, NM 87410 Phone:(505) 334-6178 Fax:(505) 334-6170

District IV

1220 S. St Francis Dr., Santa Fe, NM 87505 Phone: (505) 476-3470 Fax: (505) 476-3462

State of New Mexico Energy, Minerals and Natural Resources Oil Conservation Division 1220 S. St Francis Dr. Santa Fe, NM 87505

CONDITIONS

Operator:	OGRID:
HILCORP ENERGY COMPANY	372171
1111 Travis Street	Action Number:
Houston, TX 77002	348253
	Action Type:
	[C-107] Down Hole Commingle (C-107A)

CONDITIONS

Created By	Condition	Condition Date
dmcclure	If an alteration is made to the Well or a condition within the Well changes which may cause the allocation of production to the Pools as approved within this Permit to become inaccurate, then no later than sixty (60) days after that event, the Operator shall submit Form C-103 to the OCD Engineering Bureau describing the event and include a revised allocation plan. If OCD denies the revised allocation plan, this Permit shall terminate on the date of such action.	8/8/2024
dmcclure	If the downhole commingling of the Pools reduces the value of the oil and gas production to less than if it had remained segregated, no later than sixty (60) days after the decrease in value has occurred the Operator shall submit a new downhole commingling application to OCD to amend this Permit to remove the pool that caused the decrease in value. If the Operator fails to submit a new application, this Permit shall terminate on the following day, and if OCD denies the application, this Permit shall terminate on the date of such action.	8/8/2024
dmcclure	If a completed interval of the Well is altered from what is submitted within this application, then no later than sixty (60) days after the alteration, the Operator shall submit Form C-103 to the OCD Engineering Bureau detailing the alteration and completed interval.	8/8/2024
dmcclure	The Operator shall utilize production logs to allocate gas production from the Well to each of the Pools. Once the gas allocation is determined, the Operator shall then consider the gas oil ratio for each pool to allocate oil production from the Well to each of the Pools. The Operator shall conduct a production log: a. following the initial completion; b. three (3) months after the initial completion; c. six (6) months after the initial completion; d. twelve (12) months after the initial completion; e. annually thereafter until the allocation has stabilized; and f. additionally, as directed by OCD.	8/8/2024
dmcclure	No later than ninety (90) days after conducting each production log, the Operator shall submit a Form C-103 to the OCD Engineering Bureau that includes the results of the production log and the oil and gas allocations for each of the Pools. Upon request from OCD, the Operator shall provide documentation supporting the allocations and if OCD determines that the allocations are inaccurate, the Operator shall proceed as directed by OCD.	8/8/2024
dmcclure	Once the allocations have stabilized, the Operator shall submit a Form C-103 to the OCD Engineering Bureau that includes a tabulation of the oil and gas allocation following each of the conducted production logs and a proposed fixed percentage for allocating the oil and gas production from the Well to each of the Pools. If OCD approves the proposed fixed percentage, then the Operator shall allocate accordingly. If OCD denies the proposed fixed percentage, then the Operator shall allocate accordingly. If OCD denies the proposed fixed percentage, then the Operator shall allocate accordingly.	8/8/2024
dmcclure	A production log shall consist of either using a turbine/spinner flowmeter to determine the stabilized flow rate from each of the Pools under normal operating conditions or by another method OCD has specifically approved.	8/8/2024

CONDITIONS

Action 348253

.

Released to Imaging: 8/8/2024 3:42:23 PM