Received by OCD: 8/12/2024 11:15:00 AM

ID NO. 372684				Revised March 25, 2017
RECEIVED:	REVIEWER:	TYPE:	APP NO:	
L	- Geologi	ABOVE THISTABLE FOR OCD DIVI CO OIL CONSERVA cal & Engineering rancis Drive, Santa	TION DIVISION Bureau -	WILL OF NEW WEEK
		RATIVE APPLICATIC		
THIS CHE		LL ADMINISTRATIVE APPLICAT EQUIRE PROCESSING AT THE D		
Applicant: EOG Resource				Number: <u>7377</u>
/ell Name: Banjo 5 Fe			API: 30-0	
OOI: Purple Sage; Wolfcam	np (Gas)		Pool C	ode: 13354
1) TYPE OF APPLICA	ATION: Check those Spacing Unit_	INDICATED BELON which apply for [A] taneous Dedication	N	ie type of application
[I] Commi □ □ [II] Inje <u>c</u> tic	only for [1] or [1] ngling – Storage – M HC CTB F on – Disposal – Press VFX PMX S	PLC PC OL ure Increase – Enhai	nced Oil Recover	FOR OCD ONLY
A. Offset op B. Royalty, C. Applica D. Notifica E. Notifica F. Surface G. For all of	tion requires publish tion and/or concurr tion and/or concurr owner	lders wners, revenue owr) /	 Notice Complete Application Content Complete
administrative a understand that	pproval is accurate		e best of my knov	
Note	Statement must be comple	eted by an individual with n	nanagerial and/or super	visory capacity.
			8/12/24	
Jordan Kessler			Date	
Print or Type Name			422,499,6109	

432 488 6108

Phone Number

jordan_kessler@eogresources.com e-mail Address

.

Signature



Jordan Kessler Phone: (432) 488-6108 Email: jordan_kessler@eogresources.com

August 12, 2024

VIA ONLINE FILING

Acting OCD Director Oil Conservation Division New Mexico Department of Energy, Minerals, and Natural Resources 1220 South St. Francis Drive Santa Fe, New Mexico 87505

Re: Application of EOG Resources, Inc. for administrative approval of an unorthodox well location for its Banjo 5 Fed Com 762H well dedicated to the W/2 of Sections 5 and 8, Township 26 South, Range 30 East, NMPM, Eddy County, New Mexico.

Dear Acting Director,

EOG Resources, Inc. (OGRID No. 7377) seeks administrative approval of an unorthodox well location for its Banjo 5 Fed Com 762H well (API No. 30-015-48265) (formerly known as the Banjo 5 Fed Com 584H well). The spacing unit dedicated to the well is comprised of the W/2 of Sections 5 and 8, Township 26 South, Range 30 East, NMPM, Eddy County, New Mexico and is within the Purple Sage; Wolfcamp (Gas) Pool (13354). The horizontal spacing unit for the well is approximately 640-acres and does not include proximity tracts.

This well has not yet been drilled. It is proposed to be drilled as follows:

- The <u>surface location</u> is located 455 feet from the North line, 1202 feet from the West line (Unit M) of Section 32,
- The <u>bottom hole location</u> is located 230 feet from the South line, 2542 feet from the West line (Unit N) of Section 8,
- The <u>first take point</u> is located 330 feet from the North line, 2542 feet from the West line (Unit C) of Section 5,
- The <u>last take point</u> is located 330 feet from the South line, 2542 feet from the West line (Unit N) of Section 8.

The acreage is governed by the Purple Sage; Wolfcamp pool rules set forth in Division Order No. R-14262, which provides for 320-acre spacing units and 330-foot setbacks. Accordingly, the proposed completed interval is unorthodox because it will be closer than 330 feet to the eastern boundary. It encroaches on the spacing units in the E/2 of Sections 5 and 8.

Approval of the unorthodox location will allow EOG to use its preferred well spacing plan for horizontal wells, which will prevent waste.

Exhibit A is the C-102 sundry pending with the BLM that shows the location of the proposed well, including the proposed unorthodox, completed interval. The proposed completed interval encroaches on the spacing unit/tracts to the east. The third page of Exhibit A is the original APD for the well, showing the former name (Banjo 5 Fed Com 584H Well) and location of the well.

Exhibit B is a plat that shows the Banjo 5 Fed Com 762H well in relation to the adjoining spacing units/tracts to the east.

Exhibit C is a certification from the landman indicating that he has reviewed the tracts affected by this request. Exhibit C includes a list of the affected parties and **Exhibit D** provides proof that a copy of this application, including exhibits, was mailed to each affected party. This notice advises affected parties that any objection must be filed in writing with the Division within 20 days from the date the Division receives the application.

Exhibit E is a statement from a petroleum engineer providing justification for the requested non-standard location.

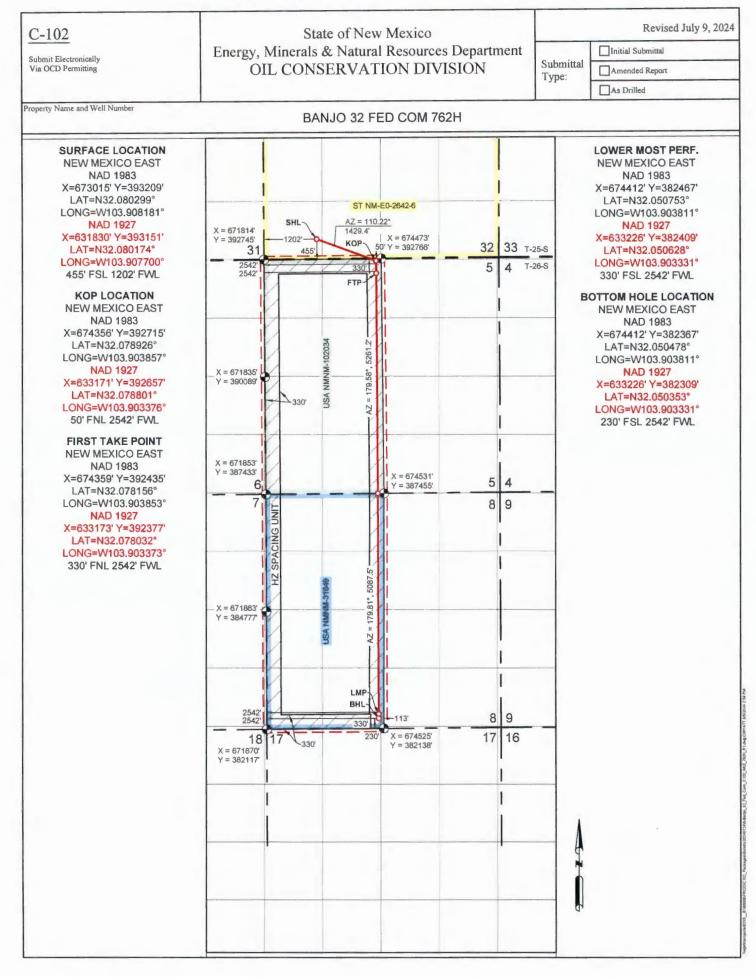
Thank you for your attention to this matter.

Very truly yours,

Jordan Kessler Senior Regulatory Advisor

C-102					State of No	ew Mexico			Revis	ed July 9, 202		
Submit Electronic			Energ	y, Mine			Resources Department		Initial Submittal			
Via OCD Permitt	ing		OIL CONSERVATION DIVIS				Submittal	Amended Report				
								Type:	As Drilled			
operty Name and	Wall Number								As Dimed			
operty Name and	wen raunder				BANJO 32	FED COM 7	'62H					
		W	ELL LO	CATI	ON AND A	CREAGE	DEDICATION	N PLAT				
PI Number 30-015	-48265	Pool Code	1	3354		Pool Name	PURPLE SAG	E; WOLF	CAMP (GAS)			
roperty Code 330	002	Property N	lame		BANJO	32 FED COI	M		Well Number 762H			
GRID No.		Operator N	Jame						Ground Level Ele			
73	77					OURCES, II	NC.		31	163'		
						e Location	1.001		Transfords	Country		
JL or Lot No.	Section	Township	Range	Lot	Feet from the N/S 455 FSL	Feet from the E/W	Latitude N 32.080299°	14/ 1/	Longitude 03.908181°	County EDDY		
M	32	25 S	30 E	_		1202 FWL			03.900101	LODI		
							t From Surface		Locateda	Country		
UL or Lot No.	Section	Township	Range	Lot	Feet from the N/S	Feet from the E/W	Latitude N 32.050478°		Longitude 03.903811°	County EDDY		
N	8	26 S	30 E		230 FSL	2542 FWL	N 32.050476	VVI	03.903611	EDDT		
							11	I Constitution	ted Code			
dicated Acres	Infill or Def		ning Well API			Overlapping Sp	bacing Unit (Y/N)	Consolida	ited Code			
640	INF						YES					
der Numbers	PEN	DING CO	M AGRE	EMENT				are under Comm	non Ownership: Ye	s No		
						f Point (KOF						
UL or lot no.	Section	Township	Range	Lot		Feet from the E/W	Latitude		Longitude	County		
С	5	26 S	30 E		50 FNL	2542 FWL	N 32.078926°	W 1	03.903857°	EDDY		
						e Point (FTI	P)					
UL or lot no.	Section	Township	Range	Lot	Feet from the N/S	Feet from the E/W	Latitude		Longitude	County		
С	5	26 S	30 E		330 FNL	2542 FWL	N 32.078156°	W 1	03.903853°	EDDY		
					Last Tak	e Point (LTI	P)					
UL or lot no.	Section	Township	Range	Lot	Feet from the N/S		Latitude		Longitude	County		
N	8	26 S	30 E		330 FSL	2542 FWL	N 32.050753°	W 1	03.903811°	EDDY		
	CTT : C			Ic.	I.I. it. There		Ground	Elecs Elevation				
utized Area or A	trea of Uniform	Interest		Spacing	Unity Type Horiz	ontal Vertical	Ground	Floor Elevation	3188'			
				_								
OPERATO	OR CERTI	FICATION				SURVEY	YORS CERTIFICA	TION				
								-				
est of my kr	owledge and	belief; and, i	f the well is	a vertical	and complete to th or directional we sed mineral intere	ц,	1E	LL L. McD	20			
in the land in well at this la	noluding the postion pursu	proposed botto ant to a cont	m hole locati ract with an	on or has	a right to drill th a working interest ant or a compulsor	is .	S	N MET	12			
pooling order	ineral intere heretofore eni	st, or to a vo tered by the d	luntary poolis livision	ng agreemu	ent or a compulsor	v	Valla -	the the	and			
f this well is	a horizonta	well, I furt	er certify the	at this org	anisation has ng interest or		(forface	(29821)	a			
mleased min	mul interest	in each tract	(in the targe	t pool or j	formation) in which ained a compulsor	h	8	\smile	121			
cooling order	from the div	ision.					The	0810812024	and and			
							100	OSIOSI2024				
							Seal of Professional Surveyo					
ignature		Signature Date						I hereby certify that the well location shown on this plat was plotted from field notes of actual surveys made by me or under my supervision, and that the same				
ignature			Date			notes of ac	stual surveys made by s	me or under m				
			Date			notes of an	tual surveys made by s i correct to the best of	me or under m my belief.	vy supervision, and			
Signature Print Name			Date			notes of an	i correct to the best of ELL L. MCDONA	me or under m my belief.	vy supervision, and			

Exhibit A



Released to Imaging: 10/30/2024 4:12:45 PM

Received by OCD: 8/12/2024 11:15:00 AM

DISTRICT I 1625 N. French Dr., Hobbs. NM 88240 Phone: (575) 393-6161 Fax: (575) 393-6720 DISTRICT II 811 S. First St., Artesia, NM 88210 Phone: (575) 748-9720 DISTRICT III 1000 Rio Brazon R.d., Azrec, NM 87410 Phone: (505) 334-6178 Fax: (505) 334-6170 DISTRICT IV 1220 S. S. Francib Dr., Santa Fe. NM 87505 Phone: (505) 476-3460 Fax: (505) 476-3462

State of New Mexico Energy, Minerals & Natural Resources Department OIL CONSERVATION DIVISION 1220 South St. Francis Dr. Santa Fe, New Mexico 87505

Form C-102 Revised August 1, 2011 Submit one copy to appropriate District Office

Page 620f 145

□ AMENDED REPORT

WELL LOCATION AND ACREAGE DEDICATION PLAT


30-015-	API Number 48265			Pool Code 97814 1335	4 CO	RRAL CANY	DN;BONE SI AT 6 015 S263	PRING, SOU	TH
Property 0 330002	Code			B	Property Name ANJO 32 FED	СОМ		Well Nu 5841	
OGRID 1 7377				EO	Operator Name	S, INC.		Elevat 316	
					Surface Locat	ion			
UL or lot no.	Section	Township	Range	Lot Idn	Feet from the	North/South line	Feet from the	East/West line	County
М	32	25 S	30 E		455	SOUTH	1202	WEST	EDDY
			Bott	om Hole L	ocation If Diffe	erent From Surfac	e		
UL or lot no.	Section	Township	Range	Lot Idn	Feet from the	North/South line	Feet from the	East/West line	County
N	8	26 S	30 E		100	SOUTH	2200	WEST	EDDY
Dedicated Acres 640.00	Joint or	Infill	Consolidated Co	de Order	No.				

No allowable will be assigned to this completion until all interests have been consolidated or a non-standard unit has been approved by the division.

SURFACE LOCATION NEW MEXICO EAST NAD 1983 X = 673015' Y = 393209' LAT.= N 32.080299' LONG.= W 103.908181' NAD 1927 X = 631830' Y = 393151' LAT.= N 32.080174'	1202 1	<u>x = 118.68°</u> <u>39.5'</u> <u>y = 392766'</u> <u>32</u> <u>33</u> <u>T.2</u> <u>4</u> <u>UPPER MOST</u> <u>NEW MEXICO NAD 1983</u> <u>x = 67401</u>	265 mineral or working interest, or to voluntary pooling agreement or a compulsory pooling order heretafore entered by the division. 3
LONG. = W 103.907700°) X = 6718; Y = 39008		X = 39266 LAT.= N 32.07 LONG.= W 103. X = 63282 Y = 39266 LAT.= N 32.07 LONG. = W 103.	22 8785° 904960° 7 19' 5' 18660° 904480° 10' 10' 10' 10' 10' 10' 10' 10'
X = 671853 Y = 387433		X = 674531' Y = 387455' 5 4 8 9	Jayna_Hobby@eogresources.com E-mail Address SURVEYORS CERTIFICATION I hereby certify that the well location shown on this plat was
LOWER MOST PERF J BOTTOM HOLE LOCATION NEW MEXICO EAST NAD 1983 X = 674070' Y = 382234' LAT.= N 32.050117° LONG.= W 103.904915° NAD 1927		FED FED PERF. P4 NAD 1983 X = 67405 Y X 67405 Y 38745 LAT.= N 32.06 LONG.= W 103.0 NAD 1927 X 63870 LAT.= N 32.06 LONG.= W 103.0 LAT.= N 32.06 LONG.= W 103.0 LAT.= N 32.06	EAST as in provide the same is true and correct to the best of my belief. NOVEMBER 16, 2019 Date of Survey Signature and Scal of PRACINEL Support Bignature and Scal of Practice Scale Sc
X = 632884' Y = 382176' LAT. = N 32.04993° LONG. = W 103.904436° Y = 382117		8 9 X = 674525' Y = 382138'	Job No.: EOG.190006 CASEY WAYNE FAIRCLOTH, N.M.P.L.S. Certificate Number 21051

Released to Imaging: 10/30/2024 4:12:45 PM

-			
	-	÷	-
÷	-	-	-
-	Ŧ	-	-
Ŧ		ener e	₩ T26S R30E
÷	÷	-	-
Ŧ	÷		
-	÷	-	-
÷	Ŧ	÷	- 8







P.O. Box 2267, Midland, Texas 79702 Phone: (432) 686-3600 Fax: (432) 686-3773

July 25th, 2024

Certification of Ownership

I have reviewed the ownership of the oil and gas leasehold in the E2 of Sections 5 & 8, 26S-30E, Eddy County, New Mexico, for purposes of the unorthodox location for EOG's Banjo 32 Fed Com 762H well located in the E/2W/2 of Section 5 & E/2W/2 of Section 8 -26S-30E. As of the date of this letter, the affected parties are:

See Attached EXHIBIT "A"

Sincerely,

EOG Resources, Inc.

James Barwis Landman





EXHIBIT "A"

Tract 1

	Name	Address	Interest Type
1	EOG Resources, Inc.	5509 Champions Dr, Midland, TX 79706	Working Interest
2	Accelerate Resources Corporation	7950 Legacy Drive Suite 500 Plano, TX 75024	Working Interest
3	BLM	PO BOX 10971 Midland, TX 79702	Royalty Interest

NSL Application for Banjo 5 Fed Com 588H EOG Resources, Inc. EXHIBIT A- Notice List

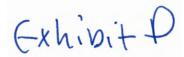
New Mexico Oil Conservation Division Attn: Ms. Karen Sharp 1625 N. French Drive Hobbs, New Mexico 88240 CMRRR

EOG Resources, Inc. P O BOX 4362 HOUSTON,TX 77210-4362 United States of the Interior Bureau of Land Management 301 Dinosaur Trail Santa Fe. NM 87508

Accelerate Resources Corporation 7950 Legacy Drive Suite 500 Plano, TX 75024

Copies of this application were mailed to the following individuals, companies, and organizations on or before

Lisa Trascher EOG Resources, Inc.



•



Jordan Kessler Phone: (432) 488-6108 Email: jordan_kessler@eogresources.com

August 12, 2024

VIA CERTIFIED MAIL

TO: AFFECTED PARTIES

Re: Application of EOG Resources, Inc. for administrative approval of an unorthodox well location for its Banjo 5 Fed Com 762H well dedicated to the W/2 of Sections 5 and 8, Township 26 South, Range 30 East, NMPM, Eddy County, New Mexico.

Ladies and Gentlemen:

Enclosed is a copy of the above-referenced application which was filed with the New Mexico Oil Conservation Division on this date. Any objection to this application must be filed in writing within twenty days from this date with the applicant and the New Mexico Oil Conservation Division, 1220 South St. Francis Drive, Santa Fe, New Mexico, 87505. If no objection is received within this twenty-day period, this application may be approved administratively by the Division.

If you have any questions about this application, please contact the following:

James Barwis EOG Resources, Inc. (432) 425-1204 James_Barwis@eogresources.com

Very truly yours,

Senior Regulatory Advisor

Banjo NSLs 762H and 588H Tracking

Owner	Tracking Number	Date Sent
Accelerate Resources		
Corporation		
7950 Legacy Drive		
Suite 500		
Plano, TX 79706	9589 0710 5270 0630 7249 46	8/12/2024
BLM		
PO Box 10971		
Midland, TX 79702	8478 0710 5270 0630 7249 22	8/12/2024



July 30, 2024

Re: EOG Resources, Inc. NSL Application Banjo 5 Fed Com #762H

To Whom it may concern:

A non-standard location is necessary to develop the Wolfcamp resource in an economic fashion. The non-standard location also reflects the as-drilled location of the well. Based on analog Wolfcamp wells along with geologic analysis, EOG believes placing the well at this location maintains optimal spacing to continue development of resources in the formation. Granting the exception will allow for more total production from the section and more efficient development of the asset therefore protecting correlative rights.

Sincerely

EOG Resources, Inc.

Same Hook

Dane Hooker Reservoir Engineer



District I 1625 N. French Dr., Hobbs, NM 88240 Phone:(575) 393-6161 Fax:(575) 393-0720 District II

811 S. First St., Artesia, NM 88210 Phone:(575) 748-1283 Fax:(575) 748-9720

District III

1000 Rio Brazos Rd., Aztec, NM 87410 Phone:(505) 334-6178 Fax:(505) 334-6170

District IV 1220 S. St Francis Dr., Santa Fe, NM 87505 Phone: (505) 476-3470 Fax: (505) 476-3462

State of New Mexico Energy, Minerals and Natural Resources Oil Conservation Division 1220 S. St Francis Dr. Santa Fe, NM 87505

CONDITIONS

Operator:	OGRID:
EOG RESOURCES INC	7377
5509 Champions Drive	Action Number:
Midland, TX 79706	372684
	Action Type:
	[UF-NSL] Non-Standard Location (NSL)

CONDITIONS

Created By	Condition	Condition Date
llowe	None	8/12/2024

Page 14 of 14

.

Action 372684