# State of New Mexico Energy, Minerals and Natural Resources Department

Michelle Lujan Grisham

Governor

Sarah Cottrell Propst Cabinet Secretary

**Dylan M. Fuge** Deputy Secretary **Dylan M. Fuge, Director**Oil Conservation Division (Acting)



Ms. Paula M. Vance pmvance@hollandhart.com

# **ADMINISTRATIVE NON-STANDARD LOCATION**

Administrative Order NSL – 8852 Supersedes NSL - 8685

XTO Energy Inc. [OGRID 5380] Corral 17 5 Federal Well No. 802H API No. 30-015-55345

Reference is made to your application received on December 31<sup>st</sup>, 2024.

# **Proposed Location**

	<b>Footages</b>	Unit/Lot	Sec.	Twsp	Range	County
Surface	314 FSL & 2175 FWL	N	17	25S	29E	Eddy
First Take Point	100 FSL & 2342 FWL	N	17	25S	29E	Eddy
Last Take Point	100 FNL & 2342 FWL	03	05	25S	29E	Eddy
Terminus	20 FNL & 2354 FWL	03	05	25S	29E	Eddy

# **Proposed Horizontal Units**

Description	Acres	Pool	Pool Code
W/2 Section 17	958.97	Willow Lake; Bone Spring, Southeast	96217
W/2 Section 08			
W/2 Section 05			

You have requested to drill this horizontal well at an unorthodox well location described above in the referenced pool or formation. 19.15.16.15(B)(1)(a) NMAC governs this proposed well and provides that the operator shall dedicate to each horizontal oil well a standard horizontal spacing unit that comprises of one or more contiguous tracts that the horizontal well's completed interval penetrates, each of which consists of a governmental quarter - quarter section or equivalent. 19.15.16.15(C)(1)(a) NMAC governs the distance in the horizontal plane from any point in the completed interval to any outer boundary of the horizontal spacing unit, measured along a line perpendicular to the completed interval or to the tangent thereof, shall be a minimum of 330 feet

Administrative Order NSL – 8852 (Supersedes NSL – 8685) XTO Energy Inc. Page 2 of 2

for an **oil** well. 19.15.16.15(C)(1)(b) NMAC governs the first and last take point of a horizontal well shall be no closer than 100 feet for an **oil** in the horizontal plane, to any outer boundary of the horizontal spacing unit.

The request to deviate from an orthodox location has met all requirements of 19.15.16.15 (C)(5)(a) NMAC. It is understood that you are seeking this exception in order to create a non-standard location, comprised of First and Last Take Points referenced above within the described Horizontal Spacing Unit.

This well's completed interval is as close as 295 feet to the eastern edge of the horizontal spacing unit. The center portion of the lateral length deviated beyond the tolerance allowed to 85 feet. Encroachment will impact the following tracts.

Section 17, encroachment to the W/2 E/2 Section 08, encroachment to the W/2 E/2 Section 05, encroachment to the W/2 E/2

The Division understands you have given notice of this application to all operators or owners who are "affected persons," as defined in 19.15.2.7(A)(8) NMAC, in all adjoining units towards which the proposed location encroaches.

Division understands you are seeking this unorthodox location to avoid causing wasted resources and reducing the production of the wells to be drilled in each of the spacing units within the Bone Spring formation underlying W/2 of Section 17, W/2 of Section 08 and the W/2 Section 05.

Your application has been filed under 19.15.16.15(C)(6) NMAC, 19.15.15.13 NMAC and 19.15.4.12 (A)(2) NMAC.

Per 19.15.15.13 (B) NMAC, Division approves this unorthodox location.

Reference this NSL order number on the As Drilled C-102 submitted with the Authorization to Transport, to place this well into production.

The above approvals are subject to your following all other applicable Division rules.

Jurisdiction of this case is retained for the entry of further orders as Division deems necessary.

Date: 2/6/2025

GERASIMOS RAZATOS DIRECTOR (ACTING)

GR/lrl

**NSL - 8852** 

12/31/24	REVIEWER:	TYPE:	PLEL2501466825

ABOVE THIS TABLE FOR OCD DIVISION USE ONLY

# NEW MEXICO OIL CONSERVATION DIVISION

- Geological & Engineering Bureau -1220 South St. Francis Drive Santa Fe. NM 87505



MSERVATION OF
ION CHECKLIST
ATIONS FOR EXCEPTIONS TO DIVISION RULES AND E DIVISION LEVEL IN SANTA FE
OGRID Number: 005380
API: 30-015-55345
Pool Code: 96217
IRED TO PROCESS THE TYPE OF APPLICATION OW
A] on SP <sub>(proration unit)</sub>
DLS OLM anced Oil Recovery EOR PPR  FOR OCD ONLY  Notice Complete  Application Content Complete  LO LM  LD

3) **CERTIFICATION:** I hereby certify that the information submitted with this application for administrative approval is accurate and complete to the best of my knowledge. I also understand that no action will be taken on this application until the required information and notifications are submitted to the Division.

Note: Statement must be completed by an individual with managerial and/or supervisory capacity.

	December 31, 2024
Paula M. Vance	Date
Print or Type Name	505-954-7286
Pakhir	Phone Number
	pmvance@hollandhart.com
Signature	e-mail Address



Paula M. Vance Associate Phone (505) 954-7286 PMVance@hollandhart.com

December 31, 2024

# VIA ONLINE FILING

Gerasimos Razatos, Acting Division Director Oil Conservation Division Energy, Minerals and Natural Resources Department 1220 South Saint Francis Drive Santa Fe, New Mexico 87505

**Re:** XTO Energy Inc.

Request for Administrative Approval of As-Drilled Unorthodox Well Location

Corral 17-5 Fed Com #802H well Lots 3 & 4, S/2 NW/4, and SW/4 (W/2 equivalent) of irregular Section 5, and the W/2 of Sections 8 and 17, Township 25 South, Range 29 East Eddy County, New Mexico Willow Lake, Bone Spring, Southeast [Pool 96217] API No. 30-015-55345

Dear Mr. Razatos:

XTO Energy Inc. (OGRID No. 005380), pursuant to Division Rules 19.15.16.15(C)(6) and 19.15.15.13 NMAC and applicable rules governing acreage and well location requirements for the Willow Lake, Bone Spring, Southeast [Pool 96217], seeks administrative approval of an unorthodox well location for the as-drilled location for its **Corral 17-5 Fed Com #802H** well (API No. 30-015-55345), in a 958.97-acre, more or less, spacing unit underlying Lots 3 & 4, S/2 NW/4, and SW/4 (W/2 equivalent) of irregular Section 5, and the W/2 of Sections 8 and 17, Township 25 South, Range 29 East, Eddy County, New Mexico.

The Corral 17-5 Fed Com #802H oil well is an infill well. The as-drilled Corral 17-5 Fed Com #801H oil well is the defining well, creating the enlarged spacing unit.

The as-drilled location for the Corral 17-5 Fed Com #802H is as follows:

- Surface location: 314' FSL and 2,175' FWL (Unit N) of Section 17
- First take point: 100' FSL and 2,342' FWL (Unit N) of Section 17
- Last take point: 100' FNL and 2,342' FWL (Lot 3) of irregular Section 5

T 505.988.4421 F 505.983.6043 110 North Guadalupe, Suite 1, Santa Fe, NM 87501-1849 Mail to: P.O. Box 2208, Santa Fe, NM 87504-2208 www.hollandhart.com

Alaska Colorado Idaho

Montana Nevada New Mexico Utah Washington, D.C. Wyoming • Bottom hole location: 20' FNL and 2,354' FWL (Lot 3) of irregular Section 5

The Corral Canyon 17-5 Fed Com #802H was previously approved for a non-standard well location under Division Administrative Order NSL-8685. *See* Exhibit A. A portion of the completed lateral is more than 50 feet from the previously approved projected location and closer to the outer boundary of the horizontal spacing unit<sup>1</sup>; therefore, XTO is seeking approval for the unorthodox as-drilled well location that encroaches on XTO's E/2 Corral Canyon spacing unit.

XTO Energy Inc. respectfully requests administrative approval for the as-drilled non-standard location for the **Corral 17-5 Fed Com #802H** well because it is necessary to allow XTO to use its preferred well spacing plan for horizontal wells in this area, which will maximize recovery and prevent waste.

**Exhibit B** is a Form C-102 and showing the as-drilled Corral 17-5 Fed Com #802H well encroaches on the spacing unit to the east Lots 1 & 2, S/2 NE/4, and SE/4 (E/2 equivalent) of irregular Section 5, and the E/2 of Sections 8 and 17, Township 25 South, Range 29 East. Also, included is the Form C-102 for the Corral 17-5 Fed Com #801H, the defining well for the spacing unit.

**Exhibit C** is a plat for Sections 5, 8, and 17, that shows the Corral 17-5 Fed Com #802H well in relation to the adjoining spacing unit to the east. Exhibit B also includes an ownership list for the affected spacing unit to the east, showing that it is operated by XTO Energy Inc., and includes the following other working interest owners: B F Albritton LLC, Ernest Grodi, G E Rogers LLC, H M Bettis Inc, L E Oppermann, LRF Jr LLC, MOON ROYALTY LLC, Penroc Oil Corporation, Sonic Oil & Gas LP, T C Energy LLC, The Allar Comp, and RAYBAW Operating, LLC (3rd party operator). In addition, the exhibit identifies that this includes Bureau of Land Management ("BLM") leases. Accordingly, the "affected persons" <sup>2</sup> are listed in the table below.

**Exhibit D** is a spreadsheet listing all affected persons and includes tracking information demonstrating that each of the affected persons was sent a copy of this application with all attachments by certified mail advising that any objections must be filed in writing with the Division within 20 days from the date the Division receives the application. The following are the affected persons:

<sup>&</sup>lt;sup>1</sup> See NMAC § 19.15.16.15.C(5).

<sup>&</sup>lt;sup>2</sup> See NMAC §§ 19.15.2.7.A(8) [defining "affected persons" as, "in the absence of an operator, or with respect to an application wherein the operator of the spacing unit or identified tract is the applicant, each working interest owner"] and 19.15.4.12.A(2)(a).

Type	Affected Party	Location
Operator	XTO Energy Inc.	Lots 1 & 2, S/2 NE/4, and
		SE/4 (E/2 equivalent) of
		irregular Section 5; and the
		E/2 of Sections 8 and 17
Working Interest	B F Albritton LLC	
Working Interest	Ernest Grodi	
Working Interest	G E Rogers LLC	
Working Interest	H M Bettis Inc	
Working Interest	L E Oppermann	Lots 1 & 2, S/2 NE/4, and
Working Interest	LRF Jr LLC	SE/4 (E/2 equivalent) of
Working Interest	MOON ROYALTY LLC	irregular Section 5
Working Interest	Penroc Oil Corporation	
Working Interest	Sonic Oil & Gas LP	
Working Interest	T C Energy LLC	
Working Interest	The Allar Comp	
Working Interest	RAYBAW Operating, LLC (3rd party	N/2 of Section 8 in 1st Bone
	operator)	Spring
Federal Mineral	Bureau of Land Management	Lots 1 & 2, S/2 NE/4, and
Interest		SE/4 (E/2 equivalent) of
		irregular Section 5; and the
		E/2 of Sections 8 and 17

Your attention to this matter is appreciated.

Sincerely,

Paula M. Vance

Pakhir

ATTORNEY FOR XTO ENERGY INC.

# State of New Mexico Energy, Minerals and Natural Resources Department

EXHIBIT **A** 

Michelle Lujan Grisham

Governor

Sarah Cottrell Propst Cabinet Secretary **Dylan M. Fuge, Director**Oil Conservation Division (Acting)



**Dylan M. Fuge** Deputy Secretary

Ms. Paula M. Vance pmvance@hollandhart.com

# ADMINISTRATIVE NON-STANDARD LOCATION

Administrative Order NSL - 8685

XTO Energy Inc. [OGRID 5380] Corral 17 5 Federal Well No. 802H API No. 30-015-PENDING

Reference is made to your application received on November 9<sup>th</sup>, 2023.

# **Proposed Location**

	<b>Footages</b>	Unit/Lot	Sec.	Twsp	Range	County
Surface	344 FSL & 2175 FWL	N	17	25S	29E	Eddy
First Take Point	100 FSL & 2345 FWL	N	17	25S	29E	Eddy
Last Take Point	100 FNL & 2345 FWL	03	05	25S	29E	Eddy
Terminus	50 FNL & 2345 FWL	03	05	25S	29E	Eddy

# **Proposed Horizontal Units**

Description	Acres	Pool	Pool Code
W/2 Section 17	958.97	Willow Lake; Bone Spring, Southeast	96217
W/2 Section 08			
W/2 Section 05			

You have requested to drill this horizontal well at an unorthodox well location described above in the referenced pool or formation. 19.15.16.15(B)(1)(a) NMAC governs this proposed well and provides that the operator shall dedicate to each horizontal oil well a standard horizontal spacing unit that comprises of one or more contiguous tracts that the horizontal well's completed interval penetrates, each of which consists of a governmental quarter - quarter section or equivalent. 19.15.16.15(C)(1)(a) NMAC governs the distance in the horizontal plane from any point in the completed interval to any outer boundary of the horizontal spacing unit, measured along a line perpendicular to the completed interval or to the tangent thereof, shall be a minimum of 330 feet for an oil well. 19.15.16.15(C)(1)(b) NMAC governs the first and last take point of a horizontal well shall be no closer than 100 feet for an oil in the horizontal plane, to any outer boundary of the horizontal spacing unit.

Administrative Order NSL - 8685 XTO Energy Inc. Page 2 of 2

The request to deviate from an orthodox location has met all requirements of 19.15.16.15 (C)(5)(a) NMAC. It is understood that you are seeking this exception in order to create a non-standard location, comprised of First and Last Take Points referenced above within the described Horizontal Spacing Unit.

This well's completed interval is as close as 295 feet to the eastern edge of the horizontal spacing unit. Encroachment will impact the following tracts.

Section 17, encroachment to the W/2 E/2 Section 08, encroachment to the W/2 E/2 Section 05, encroachment to the W/2 E/2

The Division understands you have given notice of this application to all operators or owners who are "affected persons," as defined in 19.15.2.7(A)(8) NMAC, in all adjoining units towards which the proposed location encroaches.

Division understands you are seeking this unorthodox location to avoid causing wasted resources and reducing the production of the wells to be drilled in each of the spacing units within the Bone Spring formation underlying W/2 of Section 17, W/2 of Section 08 and the W/2 Section 05.

Your application has been filed under 19.15.16.15(C)(6) NMAC, 19.15.15.13 NMAC and 19.15.4.12 (A)(2) NMAC.

Per 19.15.15.13 (B) NMAC, Division approves this unorthodox location.

Reference this NSL order number on the As Drilled C-102 submitted with the Authorization to Transport, to place this well into production.

The above approvals are subject to your following all other applicable Division rules.

Jurisdiction of this case is retained for the entry of further orders as Division deems necessary.

Date: 12/21/23

DYLAN M. FUGE DIRECTOR (ACTING)

DMF/lrl

District I
1625 N. French Dr., Hobbs, NM 88240
Phone: (575) 393-6161 Fax: (575) 393-0720

District II 811 S. First St., Artesia, NM 88210 Phone:(575) 748-1283 Fax:(575) 748-9720

District III 1000 Rio Brazos Rd., Aztec, NM 87410 Phone:(505) 334-6178 Fax:(505) 334-6170

1220 S. St Francis Dr., Santa Fe, NM 87505 Phone:(505) 476-3470 Fax:(505) 476-3462

**State of New Mexico Energy, Minerals and Natural Resources Oil Conservation Division** 1220 S. St Francis Dr. **Santa Fe, NM 87505** 

CONDITIONS

Action 297990

# **CONDITIONS**

Operator:	OGRID:
XTO ENERGY, INC	5380
6401 Holiday Hill Road	Action Number:
Midland, TX 79707	297990
	Action Type:
	[IM-SD] Admin Order Support Doc (ENG) (IM-AAO)

#### CONDITIONS

Created By	Condition	Condition Date
llowe	None	12/27/2023

	Address					]				ſ	EXHIBIT
Printed						MARK DILLON HARP 237 Certificate Number		f Survey	12/5/2024		Well
Signatu	ıre		Date			BE RECORDED FOR AT SHALL NOT BE USED UPON AS A FINAL SU Signature and Seal of Pro	IY PURPOSE OR VIEWED ( RVEY DOCUME	AND OR RELIED ENT			INFILL
received unlease which a	ed the consent ed mineral int any part of the	ontal well, I fur of at least one l erest in each tra e well's complete order from the d	essee or owne oct (in the targ ed interval wil	r of a worki et pool or in	ng interest or formation) in	PRELIMINARY, THIS DO	CUMENT SHA	LL NOT			
best of that this in the la at this l	my knowledg s organizatio and including location purs ed mineral int	e and belief, and n either owns a	l, if the well is working intere ottom hole loc ct with an own stary pooling o	vertical or a est or unleas ation or has eer of a work agreement of		I hereby certify that the actual surveys made by to correct to the best of my	ne or under my				
		FICATIONS				SURVEYOR CERTIFIC					]
Unitize	d Area of Ar	ea of Interest		Spacing U	nit Type : 🛚 Horiz	ontal  Vertical	Grou	nd Elevation	2,971'		
	5	25\$	29E	3	100 FNL	2,352 FWL	32.166		04.007458	EDDY	
UL	Section	Township	Range	Lot	Last T	ake Point (LTP)  Ft. from E/W	Latitude	L	ongitude	County	J ]
UL <b>N</b>	Section 17	Township 25S	Range 29E	Lot	Ft. from N/S	Ft. from E/W  2,342 FWL	12.123		ongitude 104.007575	County <b>EDDY</b>	
					First T	ake Point (FTP)					
UL N	Section 17	Township 25S	Range 29E	Lot	Ft. from N/S  34 FSL	Ft. from E/W  2,343 FWL	32.122		ongitude	County	
	1	ı	1		1	Off Point (KOP)	_				_
Order N	Numbers.					Well Setbacks are und	ler Common C	wnership:	⊠Yes □No		
	ted Acres <b>58.97</b>	Infill or Defi	ning Well	Defining	g Well API	Overlapping Spacing	Unit (Y/N)	Consolidati	on Code		
	5	25\$	29E	3	20 FNL	2,354 FWL	32.166	6436 -1	104.007447	EDDY	
UL	Section	Township	Range	Lot	Ft. from N/S	Ft. from E/W	Latitude		ongitude	County	]
					Botton	1 Hole Location					_
UL N	Section 17	Township 25S	Range 29E	Lot	Ft. from N/S 314 FSL	Ft. from E/W  2,175 FWL	Latitude <b>32.123</b>		ongitude	County	
					Surfac	e Hole Location					_
Surface	00538	State   Fee	]Tribal ⊠Fe	deral	XIOI	Mineral Owner:	State Fee	□Tribal 🛛 I		2,971'	-
OGRID			Operator N	ame					Ground Level	Elevation	-
Property Code Property Name						_ 17-5 FED COM			Well Number		-
API Nu	ımber <b>30-015-5</b>	5345	Pool Code	96217		Pool Name	LAKE: BO	NE SPRIN	IG, SOUTHE	AST	]
					WELL LOCA	TION INFORMATION			As Drilled		
						Submital Type:				Report	
	CD Permitting			☐ Initial Submittal						mittal	1
Via OC											

Released to Imaging: 2/10/2025 9:24:49 AM

#### ACREAGE DEDICATION PLATS

This grid represents a standard section. You may superimpose a non-standard section, or larger area, over this grid. Operators must outline the dedicated acreage in a red box, clearly show the well surface location and bottom hole location, if it is a directionally drilled, with the dimensions from the section lines in the cardinal directions. If this is a horizontal wellbore show on this plat the location of the First Take Point and Last Take Point, and the point within the Completed interval (other then the First Take Point and Last Take Point) that is closest to any outer boundary of the tract.

will be in reference to the New Mexico Principal Meridian. If the land in



LOT ACREAGE TABLE SECTION 5 T-25-S, R-31-E LOT 1 = 39.71 ACRES LOT 2 = 39.62 ACRES LOT 3 = 39.53 ACRES LOT 4 = 39.44 ACRES

			.44 ACRE	3	
	COORE	<u> NIC</u>	ATE TAB	LE_	
SHL (I	NAD 83 NME			NAD 27 NME	)
Y =	408,896.9	N	Y=	408,838.4	N
X =	642,014.5	Е	X =	600,830.6	Е
LAT. =	32.123719	°N	LAT. =	32.123594	°N
	104.008119	°W		104.007631	°W
	NAD 83 NME			NAD 27 NME	
Y =	408,614.8	N	Y=	408,556.3	N
X = LAT. =	642,184.8	°N	X=	601,000.8	°N
	32.122942 104.007572	°W	LAT. = LONG. =	32.122817 104.007084	°W
	NAD 83 NME		FTP (	NAD 27 NME	
Y =	408,681.3	N	Y=	408,622.8	N
X =	642,183.6	E	X =	600,999.6	E
LAT. =	32.123125	°N	LAT. =	32.123000	°N
LONG. =	104.007575	°W	LONG. =	104.007087	°W
	(NAD 83 NM			(NAD 27 NM	E)
Y =	411,230.6	N	Y =	411,172.1	N
X =	642,210.0	Е	X =	601,025.9	Ε
LAT. =	32.130132	°N	LAT. =	32.130008	°N
	104.007465			104.006977	°W
	(NAD 83 NM			(NAD 27 NM	
Y =	413,885.0	N	Y=	413,826.4	N
X =	642,187.7	E	X=	601,003.7	E
LAT. =	32.137429 104.007511	°W	LAT. =	32.137305 104.007023	°N
	(NAD 83 NM			(NAD 27 NM	
Y =	416,531.3	N N	Y =	416,472.7	E) N
X =	642,345.0	E	X =	601,161.1	E
LAT. =	32.144702	°N	LAT. =	32.144578	°N
LONG. =	104.006977		LONG. =	104.006489	°W
	(NAD 83 NM		PPP #4	(NAD 27 NM	
Y =	419,179.2	N	Y =	419,120.5	N
X =	642,171.2	Ε	X =	600,987.4	Ε
LAT. =	32.151983	°N	LAT. =	32.151858 104.007024	°N
LONG. =			LONG. =	104.007024	°W
	NAD 83 NME			NAD 27 NME	
Y =	424,357.7	N	Y =	424,298.9	N
X =	642,172.4	E	X=	600,988.7	E
LAT. =	32.166218	°N	LAT. =	32.166094	°N
				104.006969	
Y=	NAD 83 NME 424,437.3	N	Y=	NAD 27 NME 424,378.4	N
		E	X =	600,992.1	
X =	642,175.8 32 166436		IAT =		°N
LAT. =	32.166436	°N	LAT. = LONG. =	32.166312	°N
LAT. = LONG. =	32.166436 104.007447	°W	LONG. =	32.166312 104.006957	
LAT. = LONG. =	32.166436	°W	LONG. = ATES (NA A - X =	32.166312 104.006957	°N
LAT. = LONG. = COF A - Y = B - Y =	32.166436 104.007447 RNER COOR	°N °W	LONG. =	32.166312 104.006957 AD 83 NME)	°W
LAT. = LONG. = COF A - Y = B - Y = C - Y =	32.166436 104.007447 RNER COOF 408,608.8 411,256.6 413,908.7	°N °W RDIN N N	A-X= B-X= C-X=	32.166312 104.006957 <b>AD 83 NME)</b> 639,842.1 639,820.6 639,798.7	°N E E E
LAT. = LONG. = COF A - Y = B - Y = C - Y = D - Y =	32.166436 104.007447 RNER COOF 408,608.8 411,256.6 413,908.7 416,554.2	°N °W DIN N N N	A-X= B-X= C-X=	32.166312 104.006957 AD 83 NME) 639,842.1 639,820.6 639,798.7 639,788.8	°N E E E
LAT. = LONG. = COF A - Y = B - Y = C - Y = D - Y = E - Y =	32.166436 104.007447 RNER COOF 408,608.8 411,256.6 413,908.7 416,554.2 419,196.8	°N °W RDIN N N N N	A-X= B-X= C-X= D-X=	32.166312 104.006957 AD 83 NME) 639,842.1 639,820.6 639,798.7 639,788.8 639,789.3	°N °W E E E E
LAT. = LONG. = COF A - Y = B - Y = C - Y = D - Y = E - Y = F - Y =	32.166436 104.007447 RNER COOF 408,608.8 411,256.6 413,908.7 416,554.2 419,196.8 421,836.3	°N °W RDIN N N N N N	LONG. = ATES (NA A-X= B-X= C-X= D-X= E-X= F-X=	32.166312 104.006957 <b>AD 83 NME)</b> 639,842.1 639,820.6 639,798.7 639,788.8 639,789.3 639,805.3	°N E E E E E
LAT. = LONG. = COF A - Y = B - Y = C - Y = D - Y = E - Y = F - Y = G - Y =	32.166436 104.007447 RNER COOR 408,608.8 411,256.6 413,908.7 416,554.2 419,196.8 421,836.3 424,456.0	°N °W RDIN N N N N N	LONG. = ATES (NA A - X = B - X = C - X = D - X = E - X = F - X = G - X =	32.166312 104.006957 AD 83 NME) 639,842.1 639,820.6 639,798.7 639,788.8 639,789.3 639,805.3 639,821.1	°N °W E E E E E
LAT. = LONG. = COF A-Y= B-Y= C-Y= D-Y= E-Y= F-Y= H-Y=	32.166436 104.007447 NER COOR 408,608.8 411,256.6 413,908.7 416,554.2 419,196.8 421,836.3 424,456.0 408,577.6	°N °W N N N N N N	LONG. = ATES (NA A-X= B-X= C-X= D-X= E-X= F-X= G-X= H-X=	32.166312 104.006957 AD 83 NME) 639,842.1 639,820.6 639,798.7 639,788.8 639,789.3 639,805.3 639,821.1 642,492.6	°N °W E E E E E E
LAT. = LONG. = COF A-Y= B-Y= C-Y= D-Y= E-Y= F-Y= G-Y= I-Y=	32.166436 104.007447 NER COOF 408,608.8 411,256.6 413,908.7 416,554.2 419,196.8 421,836.3 424,456.0 408,577.6 411,227.8	2	LONG. = ATES (NA A-X= B-X= C-X= D-X= E-X= F-X= G-X= H-X= I-X=	32.166312 104.006957 AD 83 NME) 639,842.1 639,820.6 639,798.7 639,788.8 639,789.3 639,821.1 642,492.6 642,473.3	*N *W E E E E E E E E E E E E E E E E E E
LAT. =  LONG. =  COF  A-Y=  B-Y=  C-Y=  D-Y=  E-Y=  F-Y=  G-Y=  H-Y=  J-Y=	32.166436 104.007447 RNER COOR 408,608.8 411,256.6 413,908.7 416,554.2 419,196.8 421,836.3 424,456.0 408,577.6 411,227.8 413,882.3	°N °W RDIN N N N N N N N N N N N N N N N N N N	LONG. = ATES (NA A-X= B-X= C-X= D-X= E-X= F-X= G-X= H-X= J-X=	32.166312 104.006957 AD 83 NME) 639,842.1 639,820.6 639,788.8 639,789.3 639,805.3 639,821.1 642,492.6 642,473.3 642,454.0	*N *W E E E E E E E E E E E E E E E E E E
LAT. =  LONG. =  COR  A - Y =  B - Y =  C - Y =  D - Y =  E - Y =  G - Y =  I - Y =  J - Y =  K - Y =	32.166436 104.007447 NNER COOR 408,608.8 411,256.6 413,908.7 416,554.2 419,196.8 421,836.3 424,456.0 408,577.6 411,227.8 413,882.3 416,530.4	°N °W RDIN	LONG. = ATES (NA A - X = B - X = C - X = D - X = E - X = F - X = G - X = H - X = J - X = K - X =	32.166312 104.006957 AD 83 NME) 639,842.1 639,820.6 639,788.8 639,789.3 639,805.3 639,821.1 642,492.6 642,473.3 642,454.0 642,450.5	*N *W E E E E E E E E E E E E E E E E E E
LAT. =  LONG. =  COR  A - Y =  B - Y =  C - Y =  D - Y =  E - Y =  G - Y =  I - Y =  J - Y =  L - Y =	32.166436 104.007447 RNER COOR 408.608.8 411,256.6 413,908.7 416,554.2 419,196.8 421,836.3 424,456.0 408,577.6 411,227.8 413,882.3 416,530.4 419,177.2	°N °W RDIN N N N N N N N N N N N N N N N N N N	LONG. = ATES (N/A - X = B - X = C - X = D - X = E - X = G - X = H - X = J - X = K - X = L - X =	32.166312 104.006957 AD 83 NME) 639,820.6 639,798.7 639,788.8 639,789.3 639,825.1 642,492.6 642,473.3 642,454.0 642,4450.5 642,447.0	*N *W E E E E E E E E E E E E E E E E E E
LAT. =  LONG. =  COR  A - Y =  B - Y =  C - Y =  D - Y =  E - Y =  G - Y =  I - Y =  J - Y =  K - Y =	32.166436 104.007447 NNER COOR 408,608.8 411,256.6 413,908.7 416,554.2 419,196.8 421,836.3 424,456.0 408,577.6 411,227.8 413,882.3 416,530.4	°N °W RDIN	LONG. = ATES (NA A - X = B - X = C - X = D - X = E - X = F - X = G - X = H - X = J - X = K - X =	32.166312 104.006957 AD 83 NME) 639,842.1 639,820.6 639,788.8 639,789.3 639,805.3 639,821.1 642,492.6 642,473.3 642,454.0 642,450.5	*N *W E E E E E E E E E E E E E E E E E E
LAT. =  LONG. =  COF  A - Y =  B - Y =  C - Y =  E - Y =  F - Y =  H - Y =  J - Y =  K - Y =  M - Y =  N - Y =	32.166436 104.007447 NER COOR 408,608.8 411,256.6 413,908.7 416,554.2 419,196.8 421,836.3 424,456.0 408,577.6 411,227.8 413,882.3 416,530.4 419,177.2 421,823.8	°N °W RDIN N N N N N N N N N N N N N N N N N N	LONG. = ATES (NA A - X = B - X = C - X = D - X = E - X = F - X = G - X = H - X = J - X = K - X = M - X = N - X = ATES (NA	32.166312 104.006957 205.28 NME) 639,842.1 639,820.6 639,798.7 639,788.8 639,789.3 639,821.1 642,492.6 642,473.3 642,454.0 642,450.5 642,447.0 642,4449.2	*N *W E E E E E E E E E E E E E E E E E E
LAT. = LONG. = COF A - Y = B - Y = C - Y = D - Y = E - Y = G - Y = H - Y = I - Y = K - Y = N - Y = COF A - Y =	32 166436 104.007447 NRR COOP 408,608.8 411,256.6 411,3908.7 416,554.2 419,196.8 421,836.3 424,456.0 408,577.6 411,227.8 411,3882.3 416,530.4 411,227.8 411,227.8 411,227.8 412,823.8 424,457.9 NRR COOP 408,550.3	*N *W RDIN N N N N N N N N N N N N N N N N N N	LONG. = ATES (NA A - X = B - X = C - X = D - X = E - X = F - X = G - X = H - X = J - X = K - X = L - X = M - X = N - X = ATES (NA A - X =	32.166312 104.006957 205.28 NME) 639,842.1 639,820.6 639,798.7 639,788.8 639,789.3 639,821.1 642,492.6 642,473.3 642,454.0 642,450.5 642,447.0 642,4449.2	*N *W E E E E E E E E E E E E E E E E E E
LAT. =  LONG. =  COF  A-Y=  B-Y=  C-Y=  D-Y=  E-Y=  H-Y=  J-Y=  L-Y=  M-Y=  N-Y=  COF	32 166436 104.007447 WRER COOP 408,608.8 411,256.6 413,908.7 416,554.2 419,196.8 421,436.0 408,577.6 411,227.8 413,882.3 414,650.4 419,177.2 421,823.8 424,456.0 408,577.6 411,227.8 411,882.3 416,550.4 419,177.2 421,823.8 424,456.9 8NER COOF	°N °W RDIN N N N N N N N N N N N N N N N N N N	LONG. = ATES (NA A - X = B - X = C - X = D - X = E - X = F - X = H - X = I - X = J - X = K - X = M - X = N - X =	32.166312 104.006957 <b>D8 3 NME</b> ] 639.842.1 639.820.6 639.798.7 639.055.3 639.0781.3 639.205.1 642.492.6 642.473.3 642.454.0 642,445.0 642,445.0 642,4448.1 642,4448.1	°N
LAT. = LONG. = COF A - Y = B - Y = C - Y = D - Y = F - Y = G - Y = H - Y = I - Y = J - Y = K - Y = COF A - Y = R - Y = COF A - Y = COF C - Y = C - Y = C - Y =	32 166436 104 007447 NRR COOP 408,608.8 411,256.6 411,3908.7 416,554.2 419,196.8 424,456.0 408,577.6 411,227.8 413,882.3 416,530.4 411,247.9 421,836.3 424,457.9 421,838.3 416,530.4 411,277.8 421,838.3 424,457.9 421,838.3 424,457.9 421,838.3 431,437.9 431,198.1	°N °W RDIN N N N N N N N N N N N N N N N N N N	LONG. = ATES (N/A A - X = B - X = C - X = C - X = F - X = G - X = H - X = I - X = J - X = K - X = N - X = ATES (N/A A - X = B - X = C - X =	32.166312 104.006957 <b>AD 83 NME</b> ) 639.842.1 639.820.6 639.798.7 639.788.3 639.805.3 639.805.3 642.492.6 642.492.6 642.454.0 642.454.0 642.454.0 642.445.0 64	<ul><li>N</li><li>W</li><li>E</li><li>E</li><li>E</li><li>E</li><li>E</li><li>E</li><li>E</li><li>E</li><li>E</li><li>E</li><li>E</li><li>E</li><li>E</li><li>E</li><li>E</li><li>E</li><li>E</li><li>E</li><li>E</li><li>E</li><li>E</li><li>E</li><li>E</li><li>E</li><li>E</li><li>E</li><li>E</li><li>E</li><li>E</li><li>E</li><li>E</li><li>E</li><li>E</li><li>E</li><li>E</li><li>E</li><li>E</li><li>E</li><li>E</li><li>E</li><li>E</li><li>E</li><li>E</li><li>E</li><li>E</li><li>E</li><li>E</li><li>E</li><li>E</li><li>E</li><li>E</li><li>E</li><li>E</li><li>E</li><li>E</li><li>E</li><li>E</li><li>E</li><li>E</li><li>E</li><li>E</li><li>E</li><li>E</li><li>E</li><li>E</li><li>E</li><li>E</li><li>E</li><li>E</li><li>E</li><li>E</li><li>E</li><li>E</li><li>E</li><li>E</li><li>E</li><li>E</li><li>E</li><li>E</li><li>E</li><li>E</li><li>E</li><li>E</li><li>E</li><li>E</li><li>E</li><li>E</li><li>E</li><li>E</li><li>E</li><li>E</li><li>E</li><li>E</li><li>E</li><li>E</li><li>E</li><li>E</li><li>E</li><li>E</li><li>E</li><li>E</li><li>E</li><li>E</li><li>E</li><li>E</li><li>E</li><li>E</li><li>E</li><li>E</li><li>E</li><li>E</li><li>E</li><li>E</li><li>E</li><li>E</li><li>E</li><li>E</li><li>E</li><li>E</li><li>E</li><li>E</li><li>E</li><li>E</li><li>E</li><li>E</li><li>E</li><li>E</li><li>E</li><li>E</li><li>E</li><li>E</li><li>E</li><li>E</li><li>E</li><li>E</li><li>E</li><li>E</li><li>E</li><li>E</li><li>E</li><li>E</li><li>E</li><li>E</li><li>E</li><li>E</li><li>E</li><li>E</li><li>E</li><li>E</li><li>E</li><li>E</li><li>E</li><li>E</li><li>E</li><li>E</li><li>E</li><li>E</li><li>E</li><li>E</li><li>E</li><li>E</li><li>E</li><li>E</li><li>E</li><li>E</li><li>E</li><li>E</li><li>E</li><li>E</li><li>E</li><li>E</li><li>E</li><li>E</li><li>E</li><li>E</li><li>E</li><li>E</li><li>E</li><li>E</li><li>E</li><li>E</li><li>E</li><li>E</li><li>E</li><li>E</li><li>E</li><li>E</li><li>E</li><li>E</li><li>E</li><li>E</li><li>E</li><li>E</li><li>E</li><li>E</li><li>E</li><li>E</li><li>E</li><li>E</li><li>E</li><li>E</li><li>E</li>&lt;</ul>
LAT. = LONG. = COF A-Y= B-Y= C-Y= D-Y= F-Y= G-Y= H-Y= I-Y= L-Y= M-Y= N-Y= COF A-Y= D-Y=	32.166436 104.007447 NER COOF 408,608.8 411,256.6 413,908.7 416,554.2 419,196.8 421,836.3 424,456.0 408,577.6 411,227.8 418,530.4 419,177.2 411,530.4 419,177.2 411,823.3 424,457.9 NER COOF 408,557.6 411,227.8 411,530.4 419,177.2 411,823.3 411,198.1 411,850.1 411,850.1	°N °W RDIN N N N N N N N N N N N N N N N N N N	DONG. =  ATES (NA  A - X =  B - X =  C - X =  D - X =  E - X =  H - X =  J - X =  L - X =  M - X =  N - X =  B - X =  B - X =  B - X =  C - X =  D - X =  D - X =	32 166312 104 006957 <b>AD 83 NME</b> ] 639, 820.6 639, 798.7 639, 788.8 639, 789.3 639, 805.3 639, 805.3 639, 805.3 639, 821.1 642, 450.5 642, 450.5 642, 447.0 642, 447.0 642, 444.9 <b>AD 27 NME</b> ] 598, 636.6 598, 631.7 598, 636.1	*N *W E E E E E E E E E E E E E E E E E E
LAT. = LONG. = COP A-Y= B-Y= C-Y= D-Y= I-Y= I-Y= J-Y= K-Y= M-Y= N-Y= B-Y= B-Y= COP A-Y= D-Y= D-Y= D-Y= D-Y= D-Y= D-Y= D-Y= D	32 166436 104.007447 NNER COOP 408.608.8 411,256.6 411,256.6 4119,196.8 421,836.3 424,456.0 408,577.6 411,227.8 413,882.3 414,65.0 411,227.8 421,838.3 424,456.0 411,227.8 411,823.8 424,457.9 421,838.3 424,456.0 411,917.2 421,838.3 424,456.0 411,917.2 421,838.3 424,456.0 411,913.8 411,913.8 411,198.1 411,198.1 411,198.1 411,198.0 411,198.6	°N °W RDIN N N N N N N N N N N N N N N N N N N	LONG. = ATES (N/A A - X = B - X = C - X = D - X = E - X = F - X = I - X = J - X = M - X = N - X = N - X = B - X = C - X = D - X = B - X = D - X = E - X =	32.166312 104.006957 <b>AD 83 NME</b> ] 639.820.6 639.820.6 639.788.8 639.788.8 639.788.8 639.789.3 639.805.3 639.805.3 642.454.0 642.492.6 642.447.0 642.448.1 642.445.0 642.459.6 642.459.6 659.865.2 <b>598.655.2</b> 598.604.9 598.604.9	*N *W E E E E E E E E E E E E E E E E E E
LAT. = LONG. = COP A-Y= B-Y= C-Y= D-Y= E-Y= H-Y= I-Y= L-Y= M-Y= COP A-Y= B-Y= COP A-Y= COP A-Y= COP A-Y= COP A-Y= COP A-Y= COP A-Y= C-Y= C-Y= C-Y= C-Y= C-Y= C-Y= C-Y= C	32 166436 104 007447 NRR COOP 408,608.8 411,256.6 411,256.6 411,3908.7 416,554.2 419,196.8 424,456.0 408,577.6 411,227.8 413,882.3 416,530.4 411,277.2 421,823.8 424,457.9 NNER COOP 408,550.3 411,198.1 413,850.4 411,198.1 414,457.9 414,457.9 414,457.9 414,457.9 414,457.9 414,457.9 414,457.9 414,457.9 414,457.9 414,457.9 414,457.9 414,457.9 414,456.6 414,138.50.4 414,456.6 414,138.50.4 414,138.50.4 414,138.50.4 414,138.50.4 414,138.50.4 414,138.50.4	°N °W RDIN N N N N N N N N N N N N N N N N N N	LONG. = ATES (N/A A - X = B - X = C - X = D - X = E - X = I - X = I - X = I - X = I - X = I - X = I - X = D - X = D - X = D - X = D - X = E - X = E - X = E - X = F - X = F - X = E - X = E - X = F - X = E - X = E - X = F - X = E - X = E - X = F - X =	32.166312 104.006957 <b>AD 83 NME</b> ) 639,842.1 639,820.6 639,798.7 639,798.3 639,789.3 639,005.3 639,205.3 639,205.3 642,492.6 642,475.0 642,445.0 642,445.0 642,445.0 642,449.2 <b>AD 27 NME</b> ) 598,668.2 598,661.6 598,604.9 598,605.5 598,605.5	
LAT. = LONG. = COP A - Y = B - Y = C - Y = D - Y = E - Y = I - Y = I - Y = I - Y = L - Y = N - Y = C - Y = D - Y = C - Y = D - Y = C - Y = D - Y = C - Y = D - Y = C - Y = D - Y = C - Y = D - Y = C - Y = D - Y = C - Y = D - Y = C - Y = D - Y = C - Y = D - Y = C - Y = D - Y = C - Y = D - Y = C - Y = D - Y = C - Y = D - Y = C - Y = D - Y = C - Y = D - Y = C - Y = D -	32.166436 104.007447 NER COOR 408,608.8 411,256.6 4113,908.7 416,554.2 4119,196.8 421,836.3 424,456.0 408,577.6 411,227.8 413,882.3 414,457.9 NER COOR 411,198.1 413,882.3 424,457.9 NER COOR 411,198.1 413,680.1 414,197.6 414,197.6 414,197.6	°N °W RDIN N N N N N N N N N N N N N N N N N N	LONG. = ATES (NA A - X = B - X = C - X = F - X = F - X = I - X = J - X = M - X = N - X = M - X = D - X = D - X = E - X = E - X = E - X = E - X = D - X = E - X = E - X = E - X = E - X = E - X = E - X = E - X = E - X = E - X = G - X =	32 166312 104 006957 <b>AD 83 NME</b> ] 639, 820.6 639, 798.7 639, 788.8 639, 798.3 639, 805.3 639, 805.3 639, 805.3 639, 805.3 639, 805.3 642, 492.6 642, 450.6 642, 450.6 642, 447.0 642, 449.2 <b>AD 27 NME</b> ] 598, 636.6 598, 614.7 598, 605.5 598, 605.5 598, 605.5	
LAT. = LONG. = COP A - Y = B - Y = C - Y = D - Y = E - Y = H - Y = I - Y = K - Y = N - Y = COP A - Y = D - Y = D - Y = D - Y = D - Y = D - Y = D - Y = D - Y = E - Y = D - Y =	32 166436 104.007447 NNER COOP 408.608.8 411,256.6 411,256.6 411,256.6 411,257.0 416,554.2 411,916.8 421,836.3 424,456.0 408,577.6 411,227.8 413,882.3 414,650.0 424,457.9 NRE COOP 408,550.3 411,1981.1 411,1981.1 411,1981.1 411,1981.1 411,1981.1 411,1981.1 411,1981.1 411,1981.1 411,1981.1 411,1981.1 411,1981.1 411,1985.0 411,1981.1 411,1981	°N °	LONG. = ATES (N/A A - X = B - X = C - X = D - X = E - X = F - X = H - X = J - X = N - X = N - X = N - X = D - X = D - X = F -	32.166312 104.006957 <b>AD 83 NME</b> ] 639.820.6 639.820.6 639.788.8 639.789.3 639.789.3 639.789.3 639.805.3 639.805.3 642.454.0 642.492.6 642.447.0 642.448.1 642.459.6 642.459.6 642.459.5 642.459.5 642.459.5 642.459.5 642.459.5 642.459.5 642.459.5 642.459.5 642.459.5 642.459.5 642.459.5 642.459.5 642.459.5 642.459.5 642.459.5 642.459.5 642.459.5 642.459.5 642.459.5 659.636.5 659.636.5 659.636.5 659.636.5 659.636.5 659.636.5 659.637.4 601.308.6	*N *W E E E E E E E E E E E E E E E E E E
LAT. = LONG. = COP A - Y = B - Y = C - Y = D - Y = E - Y = G - Y = H - Y = J - Y = M - Y = N - Y = D - Y = E - Y = M - Y = COP A - Y = D - Y = E - Y = D - Y = D - Y = D - Y = E - Y = D - Y =	32 166436 104 007447 NRR COOP 408,608.8 411,256.6 411,256.6 411,3908.7 416,554.2 419,196.8 424,456.0 408,577.6 411,227.8 413,882.3 416,530.4 411,277.2 421,823.8 424,457.9 NNER COOP 408,550.3 411,198.1 414,956.6 419,138.1 424,777.6 424,997.2 408,519.2 408,519.2 408,519.2 411,198.1	°N °	LONG. = ATES (N/A A - X = B - X = C - X = D - X = E - X = F - X = H - X = H - X = H - X = H - X = D - X = M - X = D - X = M - X = M - X = D - X = D - X = G - X = D - X = G - X = H - X = D - X = D - X = G - X = H -	32.166312 104.006957 <b>AD 83 NME</b> ) 639,842.1 639,820.6 639,798.7 639,798.8 639,798.3 639,805.3 639,805.3 639,805.3 642,492.6 642,475.3 642,450.5 642,445.0 642,445.0 642,448.1 642,450.5 642,449.2 <b>AD 27 NME</b> ) 598,663.6 598,661.5 598,661.5 598,637.4 601,289.3 601,289.3	*N *W E E E E E E E E E E E E E E E E E E
LAT = CONG = CON	32 166436 104.007447 NRR COOP 408,608.8 411,256.6 4113,908.7 416,554.2 4119,196.8 421,836.3 424,456.0 408,577.6 411,227.8 413,882.3 414,659.0 419,177.2 421,823.8 424,457.9 NRR COOP 408,557.6 411,198.1 413,823.4 419,177.2 421,823.8 411,198.1 413,693.6 419,138.1 421,777.6 424,937.2 408,550.3 411,198.1 421,777.6 424,937.2 408,550.3 411,198.1 421,777.6 424,937.2 408,550.3 411,198.1	°N °W RDIN N N N N N N N N N N N N N N N N N N	LONG. = ATES (N/ A - X = B - X = C - X = D - X = E - X = F - X = G - X = I - X = I - X = I - X = D - X = ATES (N/ A - X = B - X = C - X = D - X = B - X = C - X = D - X = I -	32 166312 104 006957 <b>AD 83 NME</b> ] 639, 820.6 639, 798.7 639, 798.8 639, 798.3 639, 805.3 639, 805.3 639, 805.3 639, 805.3 639, 805.3 642, 492.6 642, 473.3 642, 454.0 642, 454.0	
LAT. = CONG = CO	32 166436 104.007447 NNER COOP 408.608.8 411,256.6 411,256.6 411,256.6 411,3908.7 416,654.2 419,196.8 421,836.3 424,456.0 408,577.6 411,227.8 413,882.3 414,657.9 421,823.8 424,457.9 421,823.8 424,457.9 408,550.3 411,198.1 413,850.1 416,530.4 419,177.2 421,823.8 424,457.9 404,457.9 404,457.9 404,457.9 404,457.9 404,457.9 404,457.9 404,457.9 404,457.9 404,457.9 404,457.9 404,457.9 404,457.9 404,457.9 404,457.9 404,457.9 404,457.9 404,457.9 404,457.9 411,198.3	°N °W RDIN N N N N N N N N N N N N N N N N N N	LONG. =  ATES (N/ A - X = B - X = C - X = D - X = E - X = F - X = J - X = M - X = M - X = M - X = D - X = M - X = M - X = D - X = M -	32.166312 104.006957 <b>AD 83 NME</b> ] 639.820.6 639.820.6 639.788.3 639.789.3 639.789.3 639.789.3 639.789.3 642.454.0 642.492.6 642.492.6 642.447.0 642.448.1 642.450.5 64	
LAT. = CONG. =	32 166436 104.007447 NRR COOP 408.608.8 411,256.6 411,256.6 4113,908.7 416,554.2 419,196.8 424,456.0 408,577.6 411,827.8 413,882.3 416,530.4 411,477.6 424,457.9 104,104,104,104,104,104,104,104,104,104,	°N °W RDIN N N N N N N N N N N N N N N N N N N	LONG. = ATES (N/A A - X = B - X = C - X = D - X = E - X = H - X = H - X = H - X = H - X = D - X = M -	32.166312 104.006957 <b>AD 83 NME</b> ) 639,842.1 639,820.6 639,798.7 639,798.8 639,789.3 639,805.3 639,805.3 639,805.3 642,459.6 642,459.6 642,459.6 642,459.6 642,449.2 <b>AD 27 NME</b> ) 598,636.6 598,614.7 598,604.9 598,604.9 598,604.9 598,604.9 598,604.9 601,286.6 601,289.3 601,270.0 601,270.0 601,270.0 601,270.0	*N *W
LAT. = CONG. =	32 166436 104.007447 NNER COOP 408.608.8 411,256.6 411,256.6 411,256.6 411,3908.7 416,654.2 419,196.8 421,836.3 424,456.0 408,577.6 411,227.8 413,882.3 414,657.9 421,823.8 424,457.9 421,823.8 424,457.9 408,550.3 411,198.1 413,850.1 416,530.4 419,177.2 421,823.8 424,457.9 404,457.9 404,457.9 404,457.9 404,457.9 404,457.9 404,457.9 404,457.9 404,457.9 404,457.9 404,457.9 404,457.9 404,457.9 404,457.9 404,457.9 404,457.9 404,457.9 404,457.9 404,457.9 411,198.3	°N °W RDIN N N N N N N N N N N N N N N N N N N	LONG. =  ATES (N/ A - X = B - X = C - X = D - X = E - X = F - X = J - X = M - X = M - X = M - X = D - X = M - X = M - X = D - X = M -	32.166312 104.006957 <b>AD 83 NME</b> ] 639.820.6 639.820.6 639.788.3 639.789.3 639.789.3 639.789.3 639.789.3 642.454.0 642.492.6 642.492.6 642.447.0 642.448.1 642.450.5 64	

not sur	veyed, contact the	OCD Engineerin	ng Burea	au. Independent subdivision surveys will n
		BHL — 24,620 <i>LOT 3</i> 30° FNL 4' FWL		LTP  LOT 2 MD = 25,450' LOT 1 100' FNL 2,352' FWL
F				M SEC. 5
_   _    _       E   NM	INM 015302			
==	NM 055929	PPP # MD = 19,35% 0' FN 2,382' FW	)' L	
  D <sub>1</sub> <u> </u>   NN		PPF MD = 16, 2,646' 2,556' F	FNL	$= \frac{SEC.}{T-25-S}$ $R-29-E$
	/NM 096848	PPP # MD = 14,031 0' FN 2,389' FW	6'     L	J
B L .		PPP		SEC. 17 NMNM 096848 = = = = =
        -    -	- <b></b>	MD = 11,37 2,654' FN 2,389' FW	IL	FTP   100' FSL   2,342' FWL
	314 2,175'	FSL FWL		- KOP MD = 8,335' 34' FSL 2,343' FWL

Eddy/Wells\-19 - 17-5 FEDERAL 802H\DWG\802H PRE-PERF.dwg

Corral

- NM\013

<u>District I</u> 1625 N. French Dr., Hobbs, NM 88240 Phone: (575) 393-6161 Fax: (575) 393-0720 <u>District II</u> 811 S. First St., Artesia, NM 88210 Phone: (575) 748-1283 Fax: (575) 748-9720

District III 1000 Rio Brazos Road, Aztec, NM 87410 Phone: (505) 334-6178 Fax: (505) 334-6170 District IV

District IV 1220 S. St. Francis Dr., Santa Fe, NM 87505 Phone: (505) 476-3460 Fax: (505) 476-3462 State of New Mexico
Energy, Minerals & Natural Resources Department
OIL CONSERVATION DIVISION
1220 South St. Francis Dr.
Santa Fe, NM 87505

Form C-102 Revised August 1, 2011 Submit one copy to appropriate District Office

☐ AMENDED REPORT


WELL LOCATION AND ACREAGE DEDICATION PLAT

<sup>1</sup> API Number	•	<sup>2</sup> Pool Code <sup>3</sup> Pool Name				
30-015-		96217	WILLOW LAKE; BONE SPRING, SOUTHEAST			
<sup>4</sup> Property Code			roperty Name L 17-5 FED COM	<sup>6</sup> Well Number <b>801 H</b>		
<sup>7</sup> OGRID No. <b>005380</b>		*Operator Name XTO ENERGY, INC		<sup>9</sup> Elevation <b>2,953</b> '		
•		10 Surfe	ace Location			

Surface UL or lot no. Section Township Range Feet from the North/South line Feet from the East/West line 25 S 29 E SOUTH 989 **WEST EDDY** М 17 "Bottom Hole Location If Different From Surface

UL or lot no. East/West line Section Feet from the County Township Range Lot Idn Feet from the North/South line 5 25 S 29 E 50 **NORTH** 1,350 **WEST EDDY** Dedicated Acres Joint or Infill Consolidation Code Order No. 958.97

No allowable will be assigned to this completion until all interests have been consolidated or a non-standard unit has been approved by the division.




Inten	t X	As Dril	led											
API #														
Ope	Operator Name: XTO ENERGY, INC					Property Name: Coral 17-8 Fed Com						Well Number 801H		
χ: -1. χ	O# Daint	(VOD)												
UL	Off Point Section	Township	Range	Lot	Feet	Fr	rom N	ı/S	Feet		Fron	n E/W	County	
Latit	ude				Longitu	ude							NAD	
UL	Section	Township	Range	Lot	Feet		rom N		Feet			n E/W	County	
Latitu	17 <sup>ude</sup> 123179	25S	29E		Longitu	100   South   1,015   We   Longitude   104.011862			Wes	st	Eddy NAD 83			
	Take Poin				1011	01100	<u>-</u>							
UL 4	Section 8	Township 25S	Range 29E	Lot	Feet 100	From North	-	Feet 1,34		From Wes		Count		
Latit			<b>Z</b> 5 <b>L</b>		Longitu			1,0	•	*****	•	NAD 83	<u>,                                      </u>	
ls this	s well the	defining v	vell for th	e Hori	zontal S <sub>l</sub>	pacing U	Jnit?			]				
s this	s well an	infill well?												
	ll is yes p ng Unit.	lease prov	ide API if	availal	ole, Ope	rator Na	ame a	and v	vell n	umbe	r for I	Definir	ng well fo	or Horizontal
API#	ł													
Ope	rator Nai	me:				Proper	rty N	ame	:					Well Number
														K7 06/29/201

KZ 06/29/2018

**C** 

# **Corral 17-5 Fed Com (Bone Spring)**



<sup>\*</sup> Note: The completed interval for the **Corral 17-5 Fed Com 801H and 803H** are both expected to remain within 330 feet of the adjoining quarter-quarter section (or equivalent) tracts to allow inclusion of these proximity tracts within the proposed horizontal spacing unit under NMAC 19.15.16.15.B(1)(b). Thus, creating the enlarged W/2 unit and E/2 units.

B F Albritton LLC	PO Box 266	Graham	TX	76450
Ernest Grodi	3211 Rosemeade Dr., Unit #1312	Fort Worth	TX	76116
G E Rogers LLC	PO Box 1461	Graham	TX	76450
H M Bettis Inc	PO Box 1240	Graham	TX	76450-1240
L E Oppermann	500 W. Texas Ave., Ste. 830	Midland	TX	79701-4276
LRF Jr LLC	1010 W. Wall St.	Midland	TX	79701
Moon Royalty LLC	PO Box 720070	Oklahoma City	OK	73172
Penroc Oil Corporation	1515 Calle Sur, Ste. 174	Hobbs	NM	88240
Sonic Oil & Gas LP	PO Box 1240	Graham	TX	76450-7240
T C Energy LLC	PO Box 1461	Graham	TX	76450
The Allar Comp	PO Box 1567	Graham	TX	76450-7567
Raybaw Operating, LLC	2626 Cole Avenue, Suite 300	Dallas	TX	75204
Bureau of Land Management	301 Dinosaur Trail	Santa Fe	NM	87508

EXHIBIT



Paula M. Vance Associate Phone (505) 954-7286 PMVance@hollandhart.com

December 23, 2024

# VIA CERTIFIED MAIL RETURN RECEIPT REQUESTED

TO: ALL AFFECTED PERSONS

**Re:** XTO Energy Inc.

Request for Administrative Approval of As-Drilled Unorthodox Well Location

Corral 17-5 Fed Com #802H well

Lots 3 & 4, S/2 NW/4, and SW/4 (W/2 equivalent) of irregular Section 5, and the W/2 of

Sections 8 and 17, Township 25 South, Range 29 East

Eddy County, New Mexico

Willow Lake, Bone Spring, Southeast [Pool 96217]

API No. 30-015-55345

# Ladies and Gentlemen:

Enclosed is a copy of the above-referenced application which was filed with the New Mexico Oil Conservation Division on this date. Any objection to this application must be filed in writing within twenty days from this date with the applicant and the New Mexico Oil Conservation Division, 1220 South St. Francis Drive, Santa Fe, New Mexico, 87505. If no objection is received within this twenty-day period, this application may be approved administratively by the Division.

If you have any questions about this application, please contact the following:

Vincent Cuccerre, CPL

XTO Energy Inc. Office: (346) 998-2541

Vincent.Cuccerre@ExxonMobil.com

Sincerely,

Pakhir

Paula M. Vance

ATTORNEY FOR XTO ENERGY INC.

# XTO - Corral 802H - NSL Postal Delivery Report

						Your item arrived at
						the GRAHAM, TX
						76450 post office at
						10:21 am on
						December 27, 2024
9414811898765459128996	B F Albritton LLC	PO Box 266	Graham	TX	76450-0266	and is ready for
						Your item was
						delivered to an
						individual at the
						address at 12:13 pm
						on December 27, 2024
						in FORT WORTH, TX
9414811898765459128613	Ernest Grodi	3211 Rosemeade Dr Unit 1312	Fort Worth	TX	76116-0955	76116.
						Your item arrived at
						the GRAHAM, TX
						76450 post office at
						10:22 am on
						December 27, 2024
9414811898765459128606	G E Rogers LLC	PO Box 1461	Graham	TX	76450-7461	and is ready for
						Your item was picked
						up at the post office at
						2:11 pm on December
						27, 2024 in GRAHAM,
9414811898765459128682	H M Bettis Inc	PO Box 1240	Graham	TX	76450-1240	TX 76450.
						Your item was
						forwarded to a
						different address at
						9:11 am on December
						26, 2024 in MIDLAND,
						TX. This was because
						of forwarding
						instructions or
						because the address or
						ZIP Code on the label
9414811898765459128163	L E Oppermann	500 W Texas Ave Ste 830	Midland	TX	79701-4276	was incorrect.

# XTO - Corral 802H - NSL Postal Delivery Report

						Your item was
						delivered to an
						individual at the
						address at 9:59 am on
						December 26, 2024 in
9414811898765459128194	IRE IT II C	1010 W Wall St	Midland	TX	79701-6638	MIDLAND, TX 79701.
3+1+011030703+3312013+	LIN 31 LLC	TOTO W WAITST	Iviididiid	17	73701 0030	Your item was picked
						up at the post office at
						10:16 am on
						December 27, 2024 in
9414811898765459128170	Moon Boyalty II C	PO Box 720070	Oklahoma City	ОК	72172 0070	OKLAHOMA CITY, OK
9414811898765459128170	WOOTI ROYAITY LLC	PO BOX 720070	Okianoma City	UK	73172-0070	Your item was
						delivered to the front
						desk, reception area,
						or mail room at 4:21
						pm on December 26,
						2024 in HOBBS, NM
9414811898765459128309	Penroc Oil Corporation	1515 W Calle Sur St Ste 174	Hobbs	NM	88240-0998	
						Your item was picked
						up at the post office at
						2:11 pm on December
						27, 2024 in GRAHAM,
9414811898765459128330	Sonic Oil & Gas LP	PO Box 1240	Graham	TX	76450-1240	
						Your item arrived at
						the GRAHAM, TX
						76450 post office at
						10:21 am on
						December 27, 2024
9414811898765459128064	T C Energy LLC	PO Box 1461	Graham	TX	76450-7461	and is ready for
						Your item was picked
						up at the post office at
						10:30 am on
						December 27, 2024 in
9414811898765459128040	The Allar Comp	PO Box 1567	Graham	TX	76450-7567	GRAHAM, TX 76450.

Received by OCD: 12/31/2024 4:53:09 PM

# XTO - Corral 802H - NSL Postal Delivery Report

						Your package is
						moving within the
						USPS network and is
						on track to be
						delivered by the
						expected delivery
						date. It is currently in
						transit to the next
9414811898765459128415	Raybaw Operating, LLC	2626 Cole Ave Ste 300	Dallas	TX	75204-1094	facility.
9414811898765459128415	Raybaw Operating, LLC	2626 Cole Ave Ste 300	Dallas	TX	75204-1094	facility. Your item was
9414811898765459128415	Raybaw Operating, LLC	2626 Cole Ave Ste 300	Dallas	TX		· ·
9414811898765459128415	Raybaw Operating, LLC	2626 Cole Ave Ste 300	Dallas	TX		Your item was
9414811898765459128415	Raybaw Operating, LLC	2626 Cole Ave Ste 300	Dallas	TX		Your item was delivered to the front
9414811898765459128415	Raybaw Operating, LLC	2626 Cole Ave Ste 300	Dallas	TX		Your item was delivered to the front desk, reception area,
9414811898765459128415	Raybaw Operating, LLC	2626 Cole Ave Ste 300	Dallas	TX		Your item was delivered to the front desk, reception area, or mail room at 12:39

 From:
 Paula M. Vance

 To:
 Lowe, Leonard, EMNRD

Subject: RE: [EXTERNAL] RE: Take Points - MOD NSL - Corral 17 5 Federal Well No. 802H

Date: Tuesday, February 4, 2025 8:28:30 AM

ttachments: image001.png

image002.png image003.png image004.png

#### Leonard,

I reached out to XTO to ask for some additional information on the deviation and they provided the following:

XTO's development team updated the planned well path while rig was on location. The well path was updated for anti-collision mitigations to avoid an existing well in course. This was the most optimal path to reach the maximum resource recovery, safety, prevent economic waste, and mitigation of correlative rights.

Can this email be added to the application file? Note, XTO is the designated operator of the proposed unit and offset and has not received any objections for the NSLs that were proposed for this unit or the offsetting unit.

Is it possible to get an order this week? XTO's timeline for this NSL is very tight.

Thank you for your time and consideration. Please let me know if you have any questions or need any additional information.

#### Paula Vance

Associate Holland & Hart LLP

<u>pmvance@hollandhart.com</u> | T: (505) 954-7286 | M: (337) 280-9055
CONFIDENTIALITY NOTICE: This message is confidential and may be privileged. If you believe that this email has been sent to you in error, please reply to the sender that you neceived the message in error; the please delete this email.

From: Lowe, Leonard, EMNRD < Leonard. Lowe@emnrd.nm.gov>

**Sent:** Monday, February 3, 2025 4:08 PM **To:** Paula M. Vance <PMVance@hollandhart.com>

Subject: RE: [EXTERNAL] RE: Take Points - MOD NSL - Corral 17 5 Federal Well No. 802H

Importance: High

### External Email

Why did the well deviate?

The reason stated for this mod NSL application used the same reason as NSL-8685.

XTO Energy Inc. respectfully requests administrative approval for the as-drilled non-standard location for the **Corral 17-5 Fed Com #802H** well because it is necessary to allow XTO to use its preferred well spacing plan for horizontal wells in this area, which will maximize recovery and prevent waste.

#### Leonard R. Lowe

Engineering Bureau
OCD - EMNRD
5200 Oakland Blvd.
Albuquerque, N.M. 87113
Cell Number: 505-584-8351
http://www.emnrd.state.mm.us/occ/

From: Paula M. Vance < PMVance@hollandhart.com >

Sent: Monday, February 3, 2025 2:46 PM

To: Lowe, Leonard, EMNRD < Leonard.Lowe@emnrd.nm.gov>

Subject: [EXTERNAL] RE: Take Points - MOD NSL - Corral 17 5 Federal Well No. 802H

CAUTION: This email originated outside of our organization. Exercise caution prior to clicking on links or opening attachments.

Leonard,

Thank you for reviewing! Below are responses to your questions.

Let me know if you need anything else on this one. Thank you again for fast-tracking the review.

#### Paula Vance

Associate, Holland & Hart LLP

<u>pmvance@hollandhart.com</u> | T: (505) 954-7286 | M: (337) 280-9055
CONFIDENTIALITY NOTICE: This message is confidential and may be privileged. If you believe that this email has been sent to you in error, please reply to the sender that you neceived the message in error, then please delete this email.

From: Lowe, Leonard, EMNRD < Leonard.Lowe@emnrd.nm.gov>

Sent: Monday, February 3, 2025 2:38 PM

To: Paula M. Vance < PMVance@hollandhart.com>

Subject: Take Points - MOD NSL - Corral 17 5 Federal Well No. 802H

Importance: High



Paula Vance,

A few questions on your modified NSL application.

- 1. What is the correct LTP? 2,352. The application letter is a scrivener error.
- 2. Your well deviated to 84 feet to the eastern border, correct? The midpoint of the well perf. Correct.

The NSL letter states

The as-drilled location for the Corral 17-5 Fed Com #802H is as follows:


- Surface location: 314' FSL and 2,175' FWL (Unit N) of Section 17
- First take point: 100' FSL and 2,342' FWL (Unit N) of Section 17
- Last take point: 100' FNL and 2,342' FWL (Lot 3) of irregular Section 5

#### First Take Point (FTP)

					2200	2 02111 (2 22)	
UL	Section	Township	Range	Lot	Ft. from N/S	Ft. from E/W	Latitude
N	17	25S	29E		100 FSL	2,342 FWL	32.123125

#### Last Take Point (LTP)

Γ	UL	Section	Township	Range	Lot	Ft. from N/S	Ft. from E/W	Latitude
		5	258	29E	3	100 FNL	2,352 FWL	32.166218



#### Leonard R. Lowe

Engineering Bureau OCD - EMNRD 5200 Oakland Blvd. Albuquerque, N.M. 87113 Cell Number: 505-584-8351 http://www.emnrd.state.nm.us/ocd/ Sante Fe Main Office Phone: (505) 476-3441

General Information Phone: (505) 629-6116

Online Phone Directory https://www.emnrd.nm.gov/ocd/contact-us

# State of New Mexico Energy, Minerals and Natural Resources Oil Conservation Division 1220 S. St Francis Dr. Santa Fe, NM 87505

CONDITIONS

Action 416197

#### **CONDITIONS**

Operator:	OGRID:
XTO ENERGY, INC	5380
6401 Holiday Hill Road	Action Number:
Midland, TX 79707	416197
	Action Type:
	[UF-NSL] Non-Standard Location (NSL)

#### CONDITIONS

Create By		Condition Date
llow	None None	1/9/2025