

ConocoPhillips 2208 West Main Street Artesia, New Mexico 88210 www.conocophillips.com

April 23, 2025

Attn: Sarah Clelland NM Oil Conservation Division 1220 South Saint Francis Drive Santa Fe, New Mexico 87505

Re: Application for Administrative Approval

Off-lease Measurement

Dear Mrs. Clelland,

COG Operating LLC respectfully requests approval for off-lease measurement for the following wells:

Honey Graham St Com 2H API# 30-015-41234 Hay Hollow; Bone Spring Ut. C, Sec.29-T26S-R28E Eddy County, NM Honey Graham St Com 6H API# 30-015-38488 Hay Hollow; Bone Spring Ut. C, Sec.29-T26S-R28E Eddy County, NM

Honey Graham St Com 7H API# 30-015-38595 Hay Hollow; Bone Spring Ut. C, Sec.29-T26S-R28E Eddy County, NM

Oil Production:

Oil production from all wells will be measured separately by bulk and test prior to commingling at the Central Tank Battery located in Ut. C, Sec. 29-T26S-R28E. In the event the CTB is over capacity or in the case of battery or pipeline repairs the oil production from these wells may be transported by truck to either the Red Hills Offload Station, located in Unit O, Section 4-T26S-R32E, or the Jal Offload Station, located in Unit D, Section 4-T26S-R37E, Lea County.

Gas Production:

Gas production from all wells will be measured separately by bulk and test prior to commingling and entering a gas flow line to the gas custody transfer meter at the Central Tank Battery.

Well testing will be by separating and measuring the oil and gas production from the well for a minimum of twenty-four consecutive hours.

No notifications are required since the letter from the Land Negotiator confirms the wells have identical ownership.

Process to Add Infill Wells to Surface Commingling Orders

In accordance with 19.15.12.10.C(4)(g), from all future additions of pools, leases or leases and pools connected to this Tank Battery with notice provided only to the interest owners whose interest in the production is to be added. COG will submit all forms to OCD prior to commingling its production.

Please see the enclosed Administrative Application Checklist, C-107-B Application for Off Lease Measurement, plats for referenced wells, site facility diagram, maps with lease boundaries showing wells and facility locations and communization agreement application.

Thank you for your attention to this matter. If you have questions or need further information, please email me at jeanette.barron@conocophillips.com or call 575.748.6974.

Sincerely,

*Jeanette Barron*Jeanette Barron

Regulatory Coordinator

_					
	RECEIVED:	REVIEWER:	TYPE:	APP NO:	
		- Geologi	ABOVE THIS TABLE FOR OCC CO OIL CONSERV ical & Engineerin rancis Drive, Sant	'ATION DIVISIC g Bureau –	
			RATIVE APPLICAT		
	THIS C	HECKLIST IS MANDATORY FOR A REGULATIONS WHICH R	ALL ADMINISTRATIVE APPLIC EQUIRE PROCESSING AT TH		
۱p	plicant:				GRID Number:
				AP	l: ol Code:
O	OI:			P0	or code:
;	SUBMIT ACCURA	ATE AND COMPLETE IN	FORMATION REQUINDICATED BELO		SS THE TYPE OF APPLICATION
1)		CATION: Check those - Spacing Unit - Simu ISL □ NSP ₍	Itaneous Dedicatio		□sd
	[1] Comr 	ne only for [1] or [11] mingling – Storage – N DHC □CTB □F tion – Disposal – Press WFX □PMX □S	PLC ∐PC ∐(ure Increase – Enh	OLS DOLM anced Oil Reco	overy FOR OCD ONLY
2)	A. Offset B. Royalt C. Applic D. Notific E. Notific F. Surfac G. For all	REQUIRED TO: Check operators or lease hory, overriding royalty cation requires publish ation and/or concurration and/or concurre owner of the above, proof of tice required	olders owners, revenue ov ned notice rent approval by SI rent approval by B	wners LO LM	Notice Complete Application Content Complete
3)	administrative understand that	I: I hereby certify that approval is accurate at no action will be ta re submitted to the Di	and complete to ken on this applic	the best of my l	
	No	te: Statement must be compl	eted by an individual wit	h managerial and/or	supervisory capacity.
				11.13.23	
				Date	
Pri	nt or Type Name				
				Phone Numb	oer
0	annotte Para				
	<u>eanette Barro</u> onature	W.		e-mail Addre	266
JIC.	шаше			E-HAII ACICITÉ	200

<u>District I</u> 1625 N. French Drive, Hobbs, NM 88240 <u>District II</u> 811 S. First St., Artesia, NM 88210

811 S. First St., Artesia, NM 88210 <u>District III</u> 1000 Rio Brazos Road, Aztec, NM 87410 <u>District IV</u> 1220 S. St Francis Dr, Santa Fe, NM 87505 State of New Mexico
Energy, Minerals and Natural Resources Department

Form C-107-B Revised August 1, 2011

OIL CONSERVATION DIVISION

1220 S. St Francis Drive Santa Fe, New Mexico 87505 Submit the original application to the Santa Fe office with one copy to the appropriate District Office.

APPLICA	ATION FOR SURFA	CE COMMINGLIN	G (DIVERSE	OWNERSHIP)				
OPERATOR NAME:	COG Operating LLC							
OPERATOR ADDRESS:	2208 W Main Street, Artes	sia, New Mexico 88210						
APPLICATION TYPE:								
☐ Pool Commingling ☐ Lease	Commingling Pool and Lea	ase Commingling	e Storage and Measu	rement (Only if not Surface	e Commingled)			
LEASE TYPE:		Federal						
Is this an Amendment to exist								
Have the Bureau of Land Ma ☐Yes ☐No	anagement (BLM) and State	Land office (SLO) been n	otified in writing	of the proposed comm	ingling			
		POOL COMMINGLII sheets with the following						
(1) Pool Names and Codes	Gravities / BTU o Non-Commingle Production			Calculated Value of Commingled Production	Volumes			
				_				
(2) Are any wells producing a		l No						
(4) Measurement type:	en notified by certified mail of t Metering		Yes No.					
		LEASE COMMINGLI						
(3) Has all interest owners been	ne source of supply? Yes n notified by certified mail of the etering Other (Specify)	e proposed commingling?	∏Yes □N	Ño				
	(C) POOL	and LEASE COMMI sheets with the following	NGLING information					
(1) Complete Sections A and		succes with the following	mormation					
(D) OFF-LEASE STORAGE and MEASUREMENT Please attached sheets with the following information (1) Is all production from same source of supply?								
		NFORMATION (for a sheets with the following		ypes)				
 A schematic diagram of facility, including legal location. A plat with lease boundaries showing all well and facility locations. Include lease numbers if Federal or State lands are involved. Lease Names, Lease and Well Numbers, and API Numbers. 								
I hereby certify that the informat	tion above is true and complete	to the best of my knowledge a	and belief.					
signature: Jeanett								
TYPE OR PRINT NAME Jeane	TYPE OR PRINT NAME Jeanette Barron TELEPHONE NO.:575.748.6974							

E-MAIL ADDRESS: jeanette.barron@conocophillips.com

District I
1625 N. French Dr., Hobbs, NM 88240
Phone: (575) 393-6161 Fax: (575) 393-0720
District II
811 S. First St., Artesia, NM 88210
Phone: (575) 748-1283 Fax: (575) 748-9720
District III
1000 Rio Brazos Road, Aztec, NM 87410
Phone: (505) 334-6178 Fax: (505) 334-6170

1220 S. St. Francis Dr., Santa Fe, NM 87505 Phone: (505) 476-3460 Fax: (505) 476-3462

District IV

State of New Mexico
Energy, Minerals & Natural Resources Department
OIL CONSERVATION DIVISION
1220 South St. Francis Dr.
Santa Fe, NM 87505

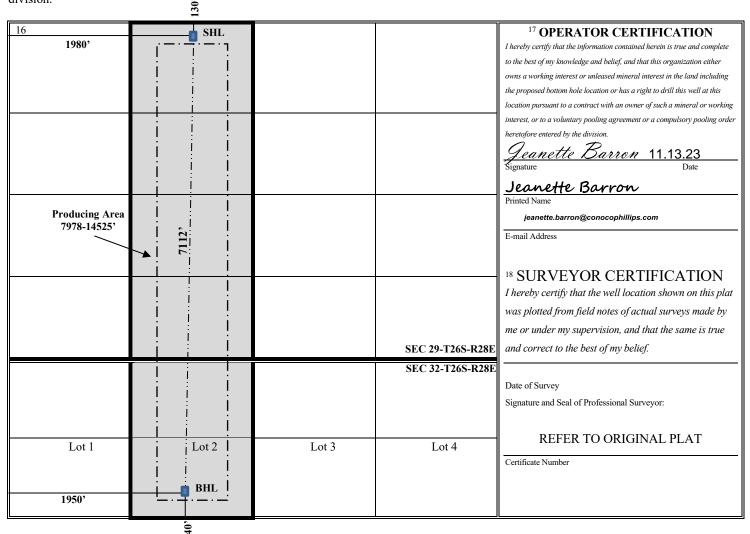
Form C-102 Revised August 1, 2011 Submit one copy to appropriate District Office

AMENDED REPORT
(As Drilled)

WELL LOCATION AND ACREAGE DEDICATION PLAT

¹ API Number				² Pool Code	9	³ Pool Name				
30-	34		30215]	Hay Hollow; B	one Spring			
⁴ Property (Code		I		⁵ Property 1	Name			⁶ Well Number	
38470	5			F	Ioney Graham	State Com			2 H	
⁷ OGRID	No.				8 Operator	Name			⁹ Elevation	
22913	7				COG Operating LLC				3001' GR	
	.				¹⁰ Surface	Location		,		
UL or lot no.	Section	Township	Range	Lot Idn	Feet from the	North/South line	Feet from the	East/West line	County	
C	29	26S	28E		130	North	1980	West	Eddy	
			11 Bo	ottom Ho	le Location I	f Different From	m Surface		<u> </u>	
UL or lot no.	Section	Township	Range	Lot Idn	Feet from the	North/South line	Feet from the	East/West line	County	
F	32	26S	28E	2	340	South	1950	West	Eddy	
² Dedicated Acres	¹³ Joint o	r Infill 14 C	onsolidation	Code 15 Or	der No.	1	<u>I</u>			
223.76										

No allowable will be assigned to this completion until all interests have been consolidated or a non-standard unit has been approved by the division.



District I

1625 N. French Dr., Hobbs, NM 88240

District II

1301 W. Grand Avenue, Artesia, NM 88210

District III

1000 Rio Brazos Rd., Aztec, NM 87410

District IV

1220 S. St. Francis Dr., Santa Fe, NM 87505

State of New Mexico
Energy, Minerals & Natural Resources Department
OIL CONSERVATION DIVISION
1220 South St. Francis Dr.
Santa Fe, NM 87505

Form C-102 Revised July 16, 2010 Submit one copy to appropriate District Office

☐ AMENDED REPORT

WELL LOCATION AND ACREAGE DEDICATION PLAT

1 /	r		² Pool Code	e ³ Pool Name						
30-	38		30215 Hay Hollow; Bone Spri				one Spring	ing		
⁴ Property C	Code		II.		⁵ Property	Name			⁶ Well Number	
38476	·			F	Ioney Graham	State Com			6H	
⁷ OGRID N	No.				⁸ Operator	Name			⁹ Elevation	
22913	7				COG Operating LLC				2996' GR	
	•				¹⁰ Surface	Location		<u>'</u>		
UL or lot no.	Section	Township	Range	Lot Idn	Feet from the	North/South line	Feet from the	East/West li	ne County	
C	29	26S	28E		330	North	2310	West	Eddy	
			¹¹ Bo	ottom Ho	le Location I	f Different From	m Surface	•		
UL or lot no.	Section	Township	Range	Lot Idn	Feet from the	North/South line	Feet from the	East/West li	ne County	
F	32	26S	28E		359	South	2292	West	Eddy	
Dedicated Acres	13 Joint of	r Infill 14 C	onsolidation	Code 15 Or	der No.	I .	Į.	I		
223.76										

No allowable will be assigned to this completion until all interests have been consolidated or a non-standard unit has been approved by the division.

16	 - - - - -		17 OPERATOR CERTIFICATION I hereby certify that the information contained herein is true and complete to the best of my knowledge and belief, and that this organization either owns a working interest or unleased mineral interest in the land including the proposed bottom hole location or has a right to drill this well at this location pursuant to a contract with an owner of such a mineral or working
			interest, or to a voluntary pooling agreement or a compulsory pooling order heretofore entered by the division. Geanette Barron 11.13.23 Signature Date Jeanette Barron Printed Name
		SEC 29	jeanette.barron@conocophillips.com E-mail Address 18 SURVEYOR CERTIFICATION I hereby certify that the well location shown on this plat was plotted from field notes of actual surveys made by me or under my supervision, and that the same is true and correct to the best of my belief.
		SEC 32	Date of Survey Signature and Seal of Professional Surveyor: REFER TO ORIGINAL PLAT
			Certificate Number

District I
1625 N. French Dr., Hobbs, NM 88240
Phone: (575) 393-6161 Fax: (575) 393-0720
District II
811 S. First St., Artesia, NM 88210
Phone: (575) 748-1283 Fax: (575) 748-9720
District III
1000 Rio Brazos Road, Aztec, NM 87410
Phone: (505) 334-6178 Fax: (505) 334-6170

1220 S. St. Francis Dr., Santa Fe, NM 87505 Phone: (505) 476-3460 Fax: (505) 476-3462

District IV

State of New Mexico
Energy, Minerals & Natural Resources Department
OIL CONSERVATION DIVISION
1220 South St. Francis Dr.
Santa Fe, NM 87505

Form C-102 Revised August 1, 2011 Submit one copy to appropriate District Office

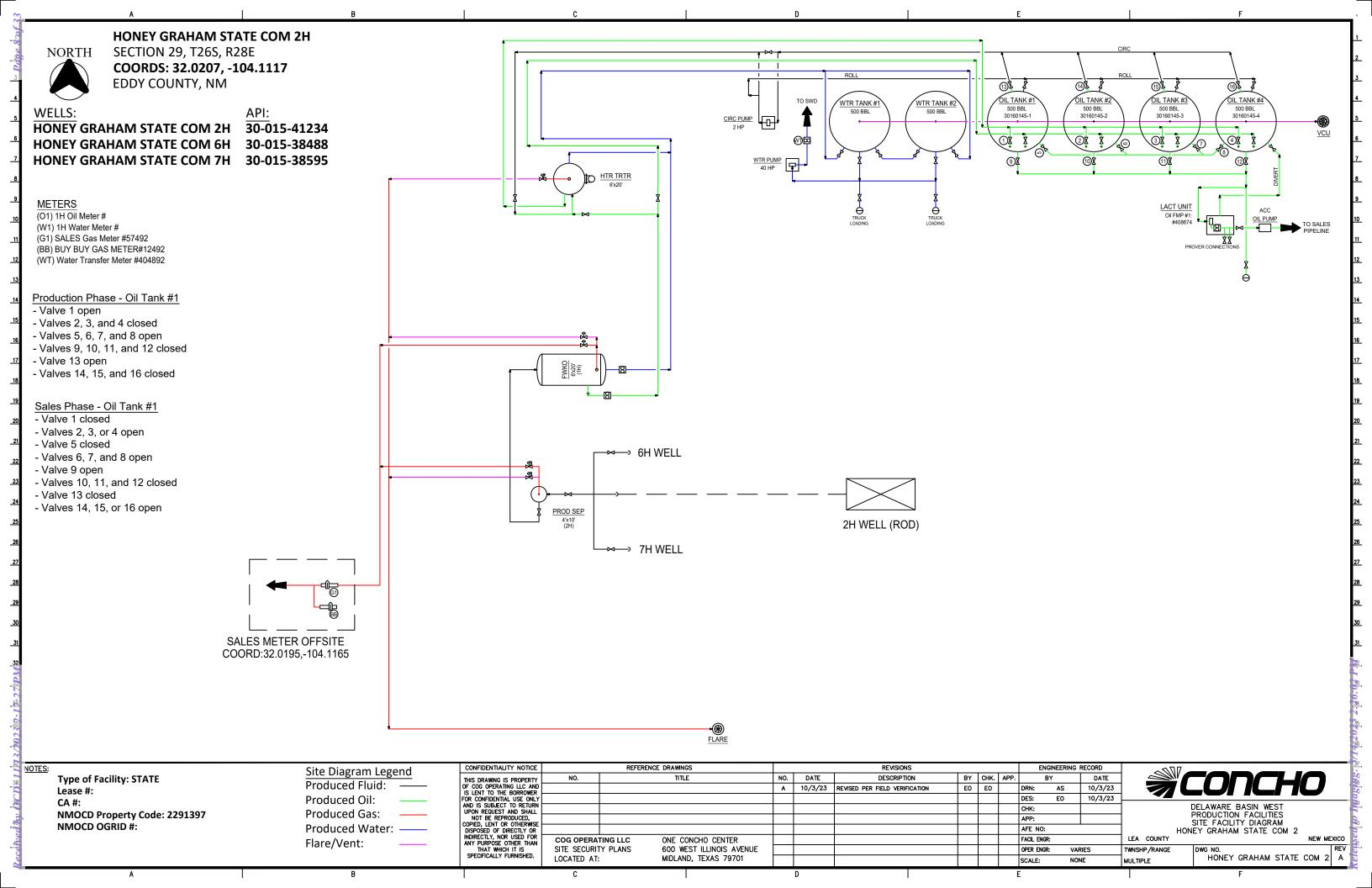
☐ AMENDED REPORT

WELL LOCATION AND ACREAGE DEDICATION PLAT

¹ API Number			² Pool Coo	de	³ Pool Name				
30	0-015-385	595		30215	;		Hay Hollow; I	Bone Spring	
⁴ Property	Code		l l		⁵ Property	Name			⁶ Well Number
3847	6				Honey Grahan	n State Com			7 H
7 OGRID	No.				8 Operator	· Name			⁹ Elevation
22913	37				COG Opera	ting LLC			2995' GR
¹⁰ Surface Location									
UL or lot no.	Section	Township	Range	Lot Idn	Feet from the	North/South line	Feet from the	East/West lin	e County
C	29	26S	28E		660	North	1650	West	Eddy
			¹¹ Bo	ttom Hol	e Location If	Different From	n Surface		<u> </u>
UL or lot no.	Section	Township	Range	Lot Idn	Feet from the	North/South line	Feet from the	East/West lin	e County
F	32	26S	28E		354	South	1642	West	Eddy
12 Dedicated Acres	13 Joint o	r Infill 14 C	onsolidation	Code 15 Or	der No.				<u>, </u>
223.76									

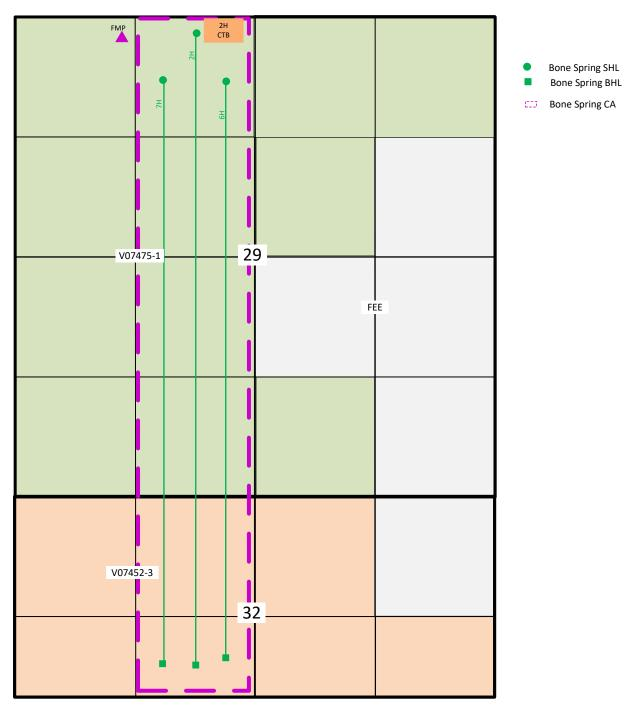
No allowable will be assigned to this completion until all interests have been consolidated or a non-standard unit has been approved by the division.

16		_	¹⁷ OPERATOR CERTIFICATION
			I hereby certify that the information contained herein is true and complete
			to the best of my knowledge and belief, and that this organization either
	į.		owns a working interest or unleased mineral interest in the land including
	i		the proposed bottom hole location or has a right to drill this well at this
	i		location pursuant to a contract with an owner of such a mineral or working
			interest, or to a voluntary pooling agreement or a compulsory pooling order
			heretofore entered by the division.
	İ		<u>Jeanette Barron</u> 11.13.23 Signature Date Jeanette Barron
	İ		Signature Date
			,
	<u> </u>		Printed Name
	ļ .		
	i		jeanette.barron@conocophillips.com
	:		E-mail Address
	!		10 CLIDATEMOD CEDITICATION
	İ		18 SURVEYOR CERTIFICATION
	li		I hereby certify that the well location shown on this plat
			was plotted from field notes of actual surveys made by
	!		me or under my supervision, and that the same is true
	ļ	SEC 29	
			and correct to the best of my belief.
	:		
	:	SEC 32	Date of Survey
	ļ !		Signature and Seal of Professional Surveyor:
	i		,
			DEFEN TO OBJORNAL BY 1
			REFER TO ORIGINAL PLAT
			Certificate Number
	!		
	l i		
	-		



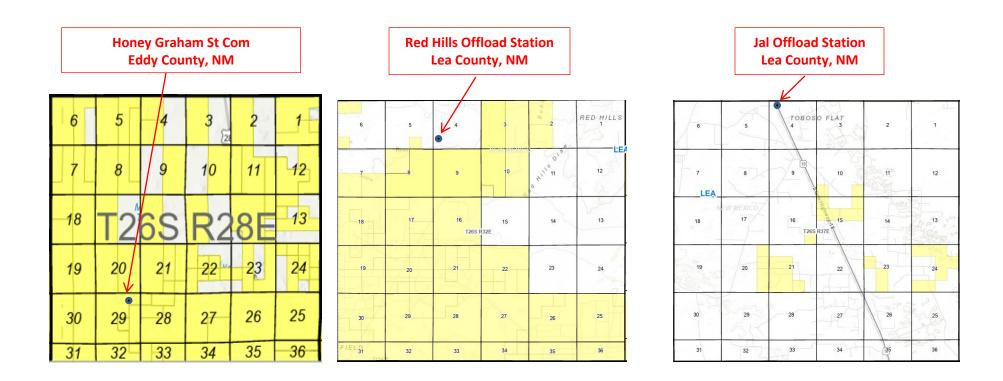
04.12.19 JB DW - 08/26/19 DW - 09/05/19 JB 11.13.23

Honey Graham State Com Wells



Sec. 32,29 -T-26S-R28E Eddy County, NM

Honey Graham St Com 2H, 6H & 7H & Red Hills and Jal Offload Station Map



HONEY GRAHAM ST COM 2H, 6H & 7H





Shelley Klingler Staff Land Analyst 600 W. Illinois Ave Midland, TX 79701 shelley.c.klingler@conocophillips.com

February 25, 2025

Oil Conservation Division

Attn: Michael McMillan 1220 South Saint Francis Drive Santa Fe, NM 87505

Re: Off-Lease Measurement and Commingling Application:

Honey Graham State Com 2H (30-015-41234) Honey Graham State Com 6H (30-015-38488) Honey Graham State Com 7H (30-015-38595)

Mr. McMillan:

I am the Land Negotiator at COG Operating LLC whose area of responsibility includes T26S-R28E, Eddy County, New Mexico.

In the captioned wells, the revenue owners are identical. As defined in NMAC 19.15.12.7B, identical ownership means leases or pools have the same working, royalty, and overriding royalty owns in exactly the same percentages.

If you have any questions or need additional information, please contact the undersigned.

Sincerely,

COG Operating LLC

Shelley C. Klingler Staff Land Negotiator



ConocoPhillips 2208 West Main Street Artesia, New Mexico 88210 www.conocophillips.com

April 23, 2025

Commissioner of Public Lands NM State Land Office P. O. Box 1148 Santa Fe, NM 87504-1148

RE: Application for Off-lease measurement

Honey Graham St Com 2H API# 30-015-41234 Hay Hollow; Bone Spring Ut. C, Sec.29-T26S-R28E Eddy County, NM

Honey Graham St Com 7H API# 30-015-38595 Hay Hollow; Bone Spring Ut. C, Sec.29-T26S-R28E Eddy County, NM

To Whom it May Concern:

Honey Graham St Com 6H API# 30-015-38488 Hay Hollow; Bone Spring Ut. C, Sec.29-T26S-R28E Eddy County, NM

Please find enclosed check in the amount of \$150.00, which constitutes payment of the required fee for the referenced Off lease measurement application.

If you have any questions, please do not hesitate to contact me at jeanette.barron@conocophillips.com or 575-748-6974.

Sincerely,

Jeanette Barron

Jeanette Barron Regulatory Coordinator

NEW MEXICO STATE LAND OFFICE

APPLICATION FOR COMMINGLING AND OFF-LEASE STORAGE ON STATE TRUST LANDS



This application form is required for all commingling applications requiring approval by the Commissioner of Public Lands.

Applicant: COG OPERATING, LLC	OGRID #:229137
Well Name: Honey Graham St Com 2H and two other wells	API #: 30-015-41234
Pool: _30215 Hay Hollow; Bone Spring	
OPERATOR NAME: COG OPERATING, LLC	
OPERATOR ADDRESS: _2208 W. MAIN STREET, ARTESIA, NEW MEXIC	0

APPLICATION REQUIREMENTS - SUBMIT:

- 1. New Mexico Oil Conservation Division (NMOCD) application packet (or equivalent information if no application is required by NMOCD),
- 2. Commingling application fee of \$150.

CERTIFICATION: To the best of my knowledge,

- All business leases and rights-of-way necessary for conducting the proposed operation on State Trust lands have been applied for or obtained,
- The information submitted with this application is accurate and complete, and
- No loss will accrue to the state of New Mexico as a result of the proposed operation.

I also understand that **no action** will be taken on this application until the required information and fee are submitted to the State Land Office.

Note: Statement must be completed by an individual with managerial and/or supervisory capacity.

Jeanette Barron	
Print or Type Name	
Jeanette Barron	575-748-6974
Signature	Phone Number
04/23/25	jeanette.barron@conocophillips.com
Date	e-mail Address

Submit application to:

Commissioner of Public Lands Attn: Commingling Manager PO Box 1148 Santa Fe, NM 87504-1148 Questions?
Contact the Commingling Manager: 505.827.5791

Upon approval, the requesting organization will receive an acknowledgment letter from the Commissioner of Public Lands.

	HONEY GRAHAM ST COM 2H,6H & 7H OLM									
Date Sent	Initials	Name	Address	City	State	ZipCode	Certified Return Receipt No.	Delivered		
04/25/25	JB	SLO	P.O. BOX 1148	Santa Fe	NM	87504-1148	7020 1810 0000 1413 0051			

NEW MEXICO STATE LAND OFFICE

CERTIFICATE OF APPROVAL

COMMISSIONER OF PUBLIC LANDS, STATE OF NEW MEXICO

COG Operating LLC
Honey Graham State Com Well No. 6H
E2W2, Section 29, and E2W2, Section 32, Township 26 South, Range 28 East, Eddy County, New Mexico
Bone Spring

There having been presented to the undersigned Commissioner of Public Lands of the State on New Mexico for examination, a Communitization Agreement for the development and operation of acreage which is described within the referenced Agreement, dated **May 1, 2011**, which has been executed, or is to be executed by parties owning and holding oil and gas leases and royalty interests in and under the property described, and upon examination of said Agreement, the Commissioner finds:

- (a) That such agreement will tend to promote the conservation of oil and gas and the better utilization of reservoir energy in said area.
- (b) That under the proposed agreement, the State of New Mexico will receive its fair share of the recoverable oil or gas in place under its lands in the area.
- (c) That each beneficiary Institution of the State of New Mexico will receive its fair and equitable share of the recoverable oil and gas under its lands within the area.
- (d) That such agreement is in other respects for the best interests of the State, with respect to state lands.

NOW, THEREFORE, by virtue of the authority conferred upon me under Sections 19-10-45, 19-10-46, 19-10-47, New Mexico Statutes Annotated, 1978 Compilation, I, the undersigned Commissioner of Public Lands of the State of New Mexico, for the purpose of more properly conserving the oil and gas resources of the State, do hereby consent to and approve the said Agreement and any leases embracing lands of the State of New Mexico within the area shall be and the same are hereby amended to conform with the terms thereof, and shall remain in full force and effect according to the terms and conditions of said Agreement. This approval is subject to all of the provisions of the aforesaid statutes. IN WITNESS WHEREOF, this Certificate of Approval is executed, with seal affixed, this 7th day of December, 2011.

COMMISSIONER OF PUBLIC LANDS

of the State of New Mexico

Released to Imaging: 5/14/2025 2:26:02 PM

72
-
. '
2.7
\sim
• 2
K.
Property Co.
• •
. 4
3
ni -
. 4
0
(1)
<u></u>
\sim
(L)
-
-
-
• •
$\overline{}$
_
63
()
_
0
$\overline{}$
•
=
6
_
0
.=
Treas.
0
6.5
\circ
0)
-
2

New Mexico State Land Office Oil, Gas, and Minerals Division COMMUNITIZATION AGREEMENT	SHORT TERM Revised March 2003
Online Version	
STATE OF NEW MEXICO)	
COUNTY OF EDDY ss)	
KNOW ALL MEN BY THESE PRESENTS:	
THAT THIS AGREEMENT (not to be used for helium or carbon dioxide) is employed by May1 20 11, by and between the parties subsconsenting hereto, such parties hereinafter being referred to as "Parties hereto";	
WHEREAS, the Commissioner of Public Lands of the State of New Mexico is authorized as set forth in Sec. 19-10-53, New Mexico Statutes, Annotated, 1978, in the interest of gas and the prevention of waste to consent to and approve the development or oper under agreements made by lessees of oil & gas leases thereon, jointly or severally relessees of State Lands, or oil and gas lessees or mineral owners of privately owned opurpose of pooling or communitizing such lands to form a proration unit or portion ther unit, pursuant to any order, rule or regulation of the New Mexico Oil Conservation Mexico Energy, Minerals and Natural Resources Department where such agreement allocation of the production of oil or gas from such pools or communitized area on a basis found by the Commissioner to be fair and equitable.	conservation of oil & ation of State lands with other oil & gas or fee lands, for the reof, or well-spacing Division of the New ent provides for the
WHEREAS, the parties hereto, own working, royalty, or other leasehold interests or op the oil and gas leases and lands subject to this agreement, which leases are more part the schedule attached hereto, marked Exhibit "A" and made a part hereof, for all purpos	icularly described in
WHEREAS, said leases, insofar as they cover the BONE SPRING	
formation (hereinafter referred to as "sa and under the land hereinafter described cannot be independently developed and opera with the well spacing program established for such formation in and under said lands; and	ated in conformity
WHEREAS, the parties hereto desire to communitize and pool their respective interests subject to this agreement for the purpose of developing, operating and producing hydrodermation in and under the land hereinafter described subject to the terms hereof.	
NOW THEREFORE, in consideration of the premises and the mutual advantages to the mutually covenanted and agreed by and between the undersigned as follows:	parties hereto, it is
1. The lands covered by this agreement (hereinafter referred to as the "communitized a	rea") are described
as follows: Subdivisions Section 29: E/2W/2, Section 32: E/2W/2	,
Section XXX, Twp 26S, Rng 28E, NMPM, EDDY	County,
New Mexico, containing 223.76 acres, more or less. It is the judgment of t	he parties hereto

AND, for the purposes aforesaid, the parties hereto do hereby communitize for proration or spacing purposes only the leases described in Exhibit "A" hereto insofar as they cover hydrocarbons within and that

development and production of hydrocarbons from the said formation in and under said land is necessary and advisable in order to properly develop and produce the hydrocarbons in the said formation beneath the said land inaccordance with the well spacing rules of the Oil Conservation Division of the New Mexico Energy, Minerals and Natural Resources Department, and in order to promote the conservation of the hydrocarbons in and that may be produced from said formation in and under said lands, and would be in

the public interest;

that the communitization, pooling and consolidation of the aforesaid land into a single unit for the

may be produced from the said formation (hereinafter referred to as "Communitized Substances") beneath the above-described land, into a single communitization, for the development, production, operation and conservation of the hydrocarbons in said formation beneath said lands.

Attached hereto and made a part of this agreement for all purposes, is Exhibit "A" showing the acreage, and ownership (Lessees of Record) of all leases within the communitized area.

- 2. The communitized area shall be developed and operated as an entirety with the understanding and agreement between the parties hereto that all communitized substances produced therefrom shall be allocated among the leases described in Exhibit "A" hereto in the proportion that the number of surface acres covered by each of such leases and included within the communitized area bears to the total number of acres contained in the communitized area.
- 3. Subject to Paragraph 4, the royalties payable on communitized substances allocated to the individual leases and the rentals provided for in said leases shall be determined and paid in the manner and on the basis prescribed in each of said leases. Except as provided for under the terms and provisions of the leases described in Exhibit "A" hereto or as herein provided to the contrary, the payment of rentals under the terms of said leases shall not be affected by this agreement; and except as herein modified and changed or heretofore amended, the oil and gas leases subject to this agreement shall remain in full force and effect as originally issued and amended.
- 4. The State of New Mexico hereafter is entitled to the right to take in kind its share for the communitized substances allocated to such tract, and Operator shall make deliveries of such royalty share taken in kind in conformity with applicable contracts, laws, and regulations.
- 5. There shall be no obligation upon the parties hereto to offset any well or wells situated on the tracts of land comprising the communitized area, nor shall the Operator be required to measure seperately the communitized substances by reason of the diverse ownership of the separate tracts of land comprising the said communitized area; provided, however, that the parties hereto shall not be released from their obligation to protect the communitized area from drainage of communitized substances by wells which may be drilled within offset distance (as that term is defined) of the communitized area.
- 6. The commencement, completion, and continued operation or production of a well or wells for communitized substances on the communitized area shall be considered as the commencement, completion, continued operation or production as to each of the leases described in Exhibit "A" hereto.
- 7. The production of communitized substances and disposal thereof shall be in conformity with the allocations, allotments, and quotas made or fixed by any duly authorized person or regulatory body under applicable Federal or State laws. This agreement shall be subject to all applicable Federal and State laws, executive orders, rules and regulations affecting the performance of the provisions hereof, and no party hereto shall suffer a forfeiture or be liable in damages for failure to comply with any of the provisions of this agreement if compliance is prevented by or if such failure results from compliance with any such laws, orders, rules and regulations.

8	COG Operating LLC	shall be the C	Operator of said communitized are	ea and
all matters of	operation shall be determined	and performed by	COG Operating LLC	·

9. This agreement shall be effective as of the date hereinabove written upon execution by the necessary parties, notwithstanding the date of execution and, upon approval by the Commissioner of Public Lands, shall remain in full force and effect until midnight, local time, 7/1/2011, (date) and as long thereafter as either: drilling operations are conducted upon the communitized area in accordance with the State of New Mexico oil and gas leases committed hereto, or communitized substances are produced from the communitized area in paying quantities; provided, that this agreement shall not expire if there is a well capable of producing gas in paying quantities located upon some part of the communitized area, if such well is shut-in due to the inability of the operator to obtain a pipeline connection or to market the gas therefrom, and if either: (a) a shut-in royalty has been timely and properly paid pursuant to the provisions of one of the State of New Mexico oil and gas leases covering lands subject to this agreement so as to

ONLINE version December 2004

Received by OCD: 11/13/2023 2:17:27 PM

prevent the expiration of such lease; or (b) each of the State of New Mexico oil and gas leases covering lands subject to this agreement is in its primary term (if a five-year lease), or in its primary or secondary term (if a ten-year lease), or is held by production from another well. Provided further, however, that prior to production in paying quantities from the communitized area, and upon fulfillment of all requirements of the Commissioner of Public Lands with respect to any dry hole or abandoned well drilled upon the communitized area, this Agreement may be terminated at any time by mutual agreement of the parties hereto. This Agreement shall not terminate upon cessation of production of communitized substances if, within sixty (60) days thereafter, reworking or drilling operations on the communitized area are commenced and are thereafter conducted with reasonable diligence. As to lands owned by the State of New Mexico, written notice of intention to commence such operations shall be filed with the Commissioner within thirty (30) days after the cessation of such production, and a report of the status of such operations shall be made by the Operator to the Commissioner every thirty (30) days, and the cessation of such operations for more than twenty (20) consecutive days shall be considered as an abandonment of such operations as to any lease from the State of New Mexico included in this agreement.

- 10. Operator will furnish the Oil Conservation Division of the New Mexico Energy, Minerals and Natural Resources Department, and the Commissioner of Public Lands of the State of New Mexico, with any and all reports, statements, notices and well logs and records which may be required under the laws and regulations of the State of New Mexico.
- 11. It is agreed between the parties hereto that the Commissioner of Public Lands, or his duly authorized representatives, shall have the right of supervision over all operations under the communitized area to the same extent and degree as provided in the oil and gas leases described in Exhibit "A" hereto and in the applicable oil and gas regulations of the State of New Mexico.
- 12. If any order of the Oil Conservation Division of the New Mexico Energy Minerals and Natural Resources Department, upon which this agreement is predicated or based is in anyway changed or modified, then in such event said agreement is likewise modified to conform thereto.
- 13. This agreement may be executed in any number of counterparts, no one of which needs to be executed by all parties, or may be ratified or consented to by separate instruments, in writing, specifically referring hereto, and shall be binding upon all parties who have executed such a counterpart, ratification or consent hereto with the same force and effect as if all parties had signed the same document.
- 14. This agreement shall be binding upon the parties hereto and shall extend to and be binding upon their respective heirs, executors, administrators, successors and assigns.

IN WITNESS WHEREOF, the parties hereto have executed this agreement as of the day and year first above written.

OPERATOR:	COG Operating LLC	Signature:	
Representative_		Title	
LESSEES OF RECOR	RD:		

Released to Imaging: 5/14/2025 2:26:02 PM

k	-	
ì	S	i
5	5	5
ķ	1	
ŧ		,
ė		,
`	ď	
b	Č	1
3		`
7	-	١
	۰	ì
٠	٠	Ì
•	٧	١
•		á
2	4	3
3	7	ē
3		J
	`	١,
•	γ	
1	•	
1	`	
¥	•	į
7	•	
	۰	ì
t	=	6
Ç	•	
۱		1
2	2	
ς		3
	1	
	÷	
ı,	į	١
ř	7	ś
	õ	ī
	COLLOO	
	c	j
	6	ì
	ä	۱
	2	٠
	9	į
í	100	
	1	

OPERATOR: COG Operating LLC Gregory K. Doggett, Attorney	in-Fact	∧ A
LESSEES OF RECORD: Nearburg Exploration Compar	ıy, L.L.C.	
By:		
Yates Petroleum Corporatio	n	
By:		
STATE OF TEXAS	8 8 8	
COUNTY OF	§	
Attorney-in-Fact of COG Oper My Commission Expires	aged before me rating LLC.	on this 31 day off 12011 by Gregory K. Daggett, Notary Public LISA D'ANN EGGEMEYER NOTARY PUBLIC
STATE OF NEW MEXICO	§ 8	STATE OF TEXAS My Comm. Exp. 11-03-2014
COUNTY OF EDDY	§ §	
This instrument was acknowle	dged before me	on this day of June 2011 by
My Commission Expires		of Yates Petroleum Corporation. Notary Public
STATE OF TEXAS	§	
COUNTY OF	§ §	
		on this day of June 2011 by of Nearburg Exploration Company, L.L.C.
My Commission Expires		Notary Public

OPERATOR: COG Operating LLC	elt N	Δ.
LESSEES OF RECORD: Nearburg Exploration Compar	in-Fact	
Pur T	XI	
By: Terry Gant Midland Manager	<u>w</u> Land	
Yates Petroleum Corporatio	n	
By:		
STATE OF TEXAS	δ	
	§ §	
COUNTY OF	§	•
Attorney-in-Fact of COG Oper	dged before me on the rating LLC.	is 31st day of New 2011 by Gregory K. Daggett, Sa D'Am Eage news Notary Public
STATE OF NEW MEXICO	§ 8	LISA D'ANN EGGEMEYER NOTARY PUBLIC STATE OF TEXAS My Corran. Exp. 11-03-2014
COUNTY OF EDDY	§ §	
This instrument was acknowled	_	is day of June 2011 by Yates Petroleum Corporation.
My Commission Expires		Notary Public
STATE OF TEXAS	§ §	
COUNTY OF MIDLAND		
		is Hay of June 2011 by Terry Gant. Nearburg Exploration Company, L.L.C.
		0117
9-30-12		Sinder Hesseler
My Commission Expires		Notary Public . State of Texas

LINDA K. FIESELER MY COMMISSION EXPIRES September 30, 2012

1
-
-
-
_
-
0
· · · ·
Property
- 3
C
2
100
0
- 4
0
-
2.4
1
-
\sim
-
$\langle \cdot \rangle$
\leq
2
\leq
11/
11/
: 11/
0:
0:
0:
0:
0:
0:
0:
, OCD:
v OCD:
v OCD:
v OCD:
by OCD:
1 by OCD:
d by OCD:
d by OCD:
ed by OCD:
ed by OCD:
ved by OCD:
ived by OCD:
ived by OCD:
eived by OCD:
eived by OCD:
ceived by OCD:
ceived by OCD:
eived by OCD:

OPERATOR: COG Operating LLC	
Gregory N. Daggett, Attorney-in-Fact	
LESSEES OF RECORD: Nearburg Exploration Company, L.L.C.	
By:	
Yates Petroleum Corporation	
By John A. Yates, Jr., Attorney-in-Fact	
STATE OF TEXAS §	
COUNTY OF §	
This instrument was acknowledged before me on this Attorney-in-Fact of COG Operating LLC. My Commission Expires	31 day of New 2011 by Gregory K. Daggett, Sta D'Am Caga maye Notary Public
STATE OF NEW MEXICO § COUNTY OF EDDY §	LISA D'ANN EGGEMEYER NOTARY PUBLIC STATE OF TEXAS My Comm. Exp. 11-03-2014
This instrument was acknowledged before me on this	
My Commission OFFICIAL SEAL Paula J. Baker	Notary Public
My commission copies: 8-22-19	
STATE OF TEXAS §	
\$ COUNTY OF\$	
This instrument was acknowledged before me on this of N	day of June 2011 by Jearburg Exploration Company, L.L.C.
My Commission Expires	Notary Public

Released to Imaging: 5/14/2025 2:26:02 PM

Released to Imaging: 5/14/2025 2:26:02 PM

EXHIBIT "A"

Attached to and made part of that Communitization Agreement dated May 15, 2011 by and between COG Operating LLC, as Operator, and Yates Petroleum Corporation, et al, as Lessees of Record, covering Section 29: E/2W/2, Section 32: E/2W/2, Township 26 South, Range 28 East, Eddy County, New Mexico.

Operator of Communitized Area: COG Operating LLC

Description of Leases Committed:

TRACT #1

Lessor: State of New Mexico acting by and through its Commissioner of

Public Lands

Lessee of Record: Yates Petroleum Corporation

Serial # of Lease: V-7475 Date of Lease: 7/1/2005

Description of Lands

Committed: Township 26 South, Range 28 East

Section 29: E/2W/2 Eddy County, New Mexico

of Acres: 160.0

TRACT #2

Lessor: State of New Mexico acting by and through its Commissioner of

Public Lands

Lessee of Record: Nearburg Exploration Company, L.L.C.

Serial # of Lease: V-7452-1 Date of Lease: 7/1/2005

Description of Lands

Committed: Township 26 South, Range 28 East

Section 32: E/2W/2 Eddy County, New Mexico

of Acres: 63.76

RECAPITULATION

TRACT#	# OF ACRES COMMITTED	PERCENTAGE OF INTERES IN COMMUNITIZED AREA	
Lease #1	160.0	71.51%	
Lease #2	63.76	28.49%	
Total	223.76	100%	

Released to Imaging: 5/14/2025 2:26:02 PM

RECEPTION NO: 1200408 STATE OF NEW MEXICO, COUNTY OF EDDY RECORDED 01/18/2012 B:27 AM BOOK 0879 PAGE 0570 CRUJECT DARLENE ROSPRIM, COUNTY CLERK



70201810000014130051





Latest Update

Your item was picked up at a postal facility at 7:54 am on May 2, 2025 in SANTA FE, NM 87501.

Get More Out of USPS Tracking:





Delivered, Individual Picked Up at Postal Facility

SANTA FE, NM 87501 May 2, 2025, 7:54 am

See All Tracking History

What Do USPS Tracking Statuses Mean?

From: Barron, Jeanette

To: Clelland, Sarah, EMNRD

Subject: Re: [EXTERNAL] Re: [EXTERNAL] Action ID 285037 OLM-294

Date: Friday, April 25, 2025 9:20:59 AM

Attachments: Honey Graham St Com NMOCD Application.pdf

Hello Sarah, Can you please use this application as this one has the certified mail information.

Thank you so much, hope you have a great weekend!

Jeanette Barron | Regulatory Coordinator, Delaware Basin NM | ConocoPhillips O: 575-748-6974 | C: 575-909-2803 | 2208 W. Main Street, Artesia, New Mexico

Confidentiality Notice:

This e-mail, along with any attachments, may be proprietary, privileged, confidential, or otherwise legally exempt from disclosure, and it is intended exclusively for the individual or entity to which it is addressed. Any dissemination, copying, use of, or reliance upon such information by or to anyone other than addressee is prohibited. If you are not the named addressee, please notify the sender immediately by reply e-mail and delete all copies of this e-mail message and any attachments.

From: Barron, Jeanette < Jeanette.Barron@conocophillips.com>

Sent: Friday, April 25, 2025 9:14 AM

To: Clelland, Sarah, EMNRD <Sarah.Clelland@emnrd.nm.gov> **Subject:** Re: [EXTERNAL] Re: [EXTERNAL]Action ID 285037 OLM-294

Jeanette Barron | Regulatory Coordinator, Delaware Basin NM | ConocoPhillips O: 575-748-6974 | C: 575-909-2803 | 2208 W. Main Street, Artesia, New Mexico

Confidentiality Notice:

This e-mail, along with any attachments, may be proprietary, privileged, confidential, or otherwise legally exempt from disclosure, and it is intended exclusively for the individual or entity to which it is addressed. Any dissemination, copying, use of, or reliance upon such information by or to anyone other than addressee is prohibited. If you are not the named addressee, please notify the sender immediately by reply e-mail and delete all copies of this e-mail message and any attachments.

From: Clelland, Sarah, EMNRD <Sarah.Clelland@emnrd.nm.gov>

Sent: Wednesday, April 23, 2025 11:10 AM

To: Barron, Jeanette < Jeanette.Barron@conocophillips.com > **Subject:** RE: [EXTERNAL] Re: [EXTERNAL] Action ID 285037 OLM-294

Yes

Thanks,

Sarah Clelland

Petroleum Specialist
State of New Mexico
Energy, Minerals, and Natural Resources Department
Oil Conservation Division
Cell: (505) 537-0627
Sarah.Clelland@emnrd.nm.gov

From: Barron, Jeanette < Jeanette.Barron@conocophillips.com>

Sent: Wednesday, April 23, 2025 11:03 AM

To: Clelland, Sarah, EMNRD <Sarah.Clelland@emnrd.nm.gov> **Subject:** Re: [EXTERNAL] Re: [EXTERNAL]Action ID 285037 OLM-294

Can we use this action ID since we don't have to send it out to owners?

Jeanette Barron | Regulatory Coordinator, Delaware Basin NM | ConocoPhillips O: 575-748-6974 | C: 575-909-2803 | 2208 W. Main Street, Artesia, New Mexico

Confidentiality Notice:

This e-mail, along with any attachments, may be proprietary, privileged, confidential, or otherwise legally exempt from disclosure, and it is intended exclusively for the individual or entity to which it is addressed. Any dissemination, copying, use of, or reliance upon such information by or to anyone other than addressee is prohibited. If you are not the named addressee, please notify the sender immediately by reply e-mail and delete all copies of this e-mail message and any attachments.

From: Clelland, Sarah, EMNRD < Sarah. Clelland@emnrd.nm.gov >

Sent: Wednesday, April 23, 2025 10:45 AM

To: Barron, Jeanette < <u>Jeanette.Barron@conocophillips.com</u>>
Subject: RE: [EXTERNAL] Re: [EXTERNAL]Action ID 285037 OLM-294

Sweet. Thanks

Thanks,

Sarah Clelland

Sarah.Clelland@emnrd.nm.gov

Petroleum Specialist
State of New Mexico
Energy, Minerals, and Natural Resources Department
Oil Conservation Division
Cell: (505) 537-0627

From: Barron, Jeanette < <u>Jeanette.Barron@conocophillips.com</u>>

Sent: Wednesday, April 23, 2025 10:45 AM

To: Clelland, Sarah, EMNRD < Sarah.Clelland@emnrd.nm.gov > **Subject:** Re: [EXTERNAL] Re: [EXTERNAL]Action ID 285037 OLM-294

I discovered they have identical ownership and am awaiting a letter from the land department. The submission should be completed by the end of the day.

Jeanette Barron | Regulatory Coordinator, Delaware Basin NM | ConocoPhillips O: 575-748-6974 | C: 575-909-2803 | 2208 W. Main Street, Artesia, New Mexico

Confidentiality Notice:

This e-mail, along with any attachments, may be proprietary, privileged, confidential, or otherwise legally exempt from disclosure, and it is intended exclusively for the individual or entity to which it is addressed. Any dissemination, copying, use of, or reliance upon such information by or to anyone other than addressee is prohibited. If you are not the named addressee, please notify the sender immediately by reply e-mail and delete

all copies of this e-mail message and any attachments.

From: Clelland, Sarah, EMNRD < Sarah. Clelland@emnrd.nm.gov >

Sent: Wednesday, April 23, 2025 10:42 AM

To: Barron, Jeanette < <u>Jeanette.Barron@conocophillips.com</u>> **Subject:** RE: [EXTERNAL] Re: [EXTERNAL]Action ID 285037 OLM-294

Unfortunately, yes ma'am. Please resend the packet to all owners with the gas information.

Thanks,

Sarah Clelland

Petroleum Specialist

State of New Mexico Energy, Minerals, and Natural Resources Department Oil Conservation Division Cell: (505) 537-0627

Sarah.Clelland@emnrd.nm.gov

From: Barron, Jeanette < <u>Jeanette.Barron@conocophillips.com</u>>

Sent: Tuesday, April 22, 2025 3:34 PM

To: Clelland, Sarah, EMNRD < <u>Sarah.Clelland@emnrd.nm.gov</u>> **Subject:** [EXTERNAL] Re: [EXTERNAL]Action ID 285037 OLM-294

CAUTION: This email originated outside of our organization. Exercise caution prior to clicking on links or opening attachments.

Sarah, this should be for off-lease measurement of oil and gas, does this mean I need to resend the packet to the owners with the gas information?

Jeanette Barron | Regulatory Coordinator, Delaware Basin NM | ConocoPhillips O: 575-748-6974 | C: 575-909-2803 | 2208 W. Main Street, Artesia, New Mexico

Confidentiality Notice:

This e-mail, along with any attachments, may be proprietary, privileged, confidential, or otherwise legally exempt from disclosure, and it is intended exclusively for the individual or entity to which it is addressed. Any dissemination, copying, use of, or reliance upon such information by or to anyone other than addressee is prohibited. If you are not the named addressee, please notify the sender immediately by reply e-mail and delete all copies of this e-mail message and any attachments.

From: Clelland, Sarah, EMNRD < Sarah. Clelland@emnrd.nm.gov>

Sent: Friday, April 11, 2025 2:44 PM

To: Barron, Jeanette < <u>Jeanette.Barron@conocophillips.com</u>>

Subject: [EXTERNAL]Action ID 285037 OLM-294

CAUTION: This email originated from outside of the organization. Do not click links or open attachments unless you recognize the sender and know the content is safe.

To whom it may concern (c/o Jeanette Barron for COG Operating, LLC.),

The Division is reviewing the following application:

Action ID	285037
Admin No.	OLM-294

Applicant	COG Operating, LLC.
Title	Honey Graham State Com 2
Sub. Date	11/13/2023

Please provide the following additional supplemental documents:

•

Please provide additional information regarding the following:

- Please verify if this application is for Oil Only or for Oil and Gas.
- Please provide proof of SLO notification

Additional notes:

•

All additional supplemental documents and information may be provided via email and should be done by replying to this email. The produced email chain will be uploaded to the file for this application.

Please note that failure to take steps to address each of the requests made in this email within 10 business days of receipt of this email may result in the Division rejecting the application requiring the submittal of a new application by the applicant once it is prepared to address each of the topics raised.

Thanks,

Sarah Clelland

Petroleum Specialist
State of New Mexico
Energy, Minerals, and Natural Resources Department
Oil Conservation Division
Cell: (505) 537-0627

Sarah.Clelland@emnrd.nm.gov

STATE OF NEW MEXICO ENERGY, MINERALS AND NATURAL RESOURCES DEPARTMENT OIL CONSERVATION DIVISION

APPLICATION FOR OFF-LEASE MEASUREMENT SUBMITTED BY COG OPERATING, LLC

ORDER NO. OLM-294

ORDER

The Director of the New Mexico Oil Conservation Division ("OCD"), having considered the application and the recommendation of the Engineering Bureau, issues the following Order.

FINDINGS OF FACT

- 1. COG Operating, LLC ("Applicant") submitted a complete application to off-lease measure the oil and gas production ("Application") from the wells, pool, and lease identified in Exhibit A.
- 2. Applicant provided notice of the Application to all persons owning a working interest in the oil and gas production to be off-lease measured in accordance with 19.15.23.9(A)(5) NMAC, and those persons either submitted a written waiver or did not file an objection to the Application.
- 3. Applicant provided notice of the Application to the Bureau of Land Management or New Mexico State Land Office, as applicable.

CONCLUSIONS OF LAW

- 4. OCD has jurisdiction to issue this Order pursuant to the Oil and Gas Act, NMSA 1978, §§ 70-2-6, 70-2-11, 70-2-12, and 19.15.23 NMAC.
- 5. Applicant satisfied the notice requirements for the Application in accordance with 19.15.23.9(A)(5) NMAC.
- 6. By granting the Application with the conditions specified below, this Order prevents waste and protects correlative rights, public health, and the environment.

ORDER

- 1. Applicant is authorized to store and measure oil and gas production off-lease from the pools, leases, and wells identified in Exhibit A at a central tank battery described in Exhibit A.
- 2. The oil and gas production from the wells identified in Exhibit A shall be physically separated from the oil and gas production from other wells and no commingling of production from different leases or pools shall occur in accordance with 19.15.23.9(A)(3) NMAC and 19.15.23.9(A)(4) NMAC, except as otherwise provided in order(s) issued by OCD.

Order No. OLM-294 Page 1 of 2

- 3. Applicant shall measure and market the commingled oil at a central tank battery described in Exhibit A in accordance with this Order and 19.15.18.15 NMAC or 19.15.23.8 NMAC.
- 4. Applicant shall measure and market the commingled gas at a central delivery point, central tank battery, or gas title transfer meter described in Exhibit A in accordance with this Order and 19.15.19.9 NMAC, provided however that if the gas is vented or flared, and regardless of the reason or authorization pursuant to 19.15.28.8(B) NMAC for such venting or flaring, Applicant shall measure or estimate the gas in accordance with 19.15.28.8(E) NMAC.
- 5. Applicant shall calibrate the meters used to measure or allocate oil and gas production in accordance with 19.15.12.10(C)(2) NMAC.
- 6. OCD retains jurisdiction of this matter and reserves the right to modify or revoke this Order as it deems necessary.

STATE OF NEW MEXICO OIL CONSERVATION DIVISION

GERASIMOS RAZATOS DIRECTOR (ACTING) **DATE:** 5/14/2025

Order No. OLM-294 Page 2 of 2

State of New Mexico Energy, Minerals and Natural Resources Department

Exhibit A

Order: OLM-294

Operator: COG Operating, LLC. (229137)

Central Tank Battery: Honey Graham State Com 2

Central Tank Battery Location: UL C, Section 29, Township 26 South, Range 28 East

Central Tank Battery: Red Hills Offload Station

Central Tank Battery Location: UL O, Section 4, Township 26 South, Range 32 East

Central Tank Battery: Jal Offload Station

Central Tank Battery Location: UL D, Section 4, Township 26 South, Range 37 East

Gas Title Transfer Meter Location:

Pools

Pool Name Pool Code HAY HOLLOW;BONE SPRING 30215

Leases as defined in 19.15.12.7(C) NMAC

Lease	UL or Q/Q	S-T-R	
CA Dana Spring SLO 2020(0 DIN 1222(70	E/2 W/2	29-26S-28E	
CA Bone Spring SLO 202968 PUN 1322670	E/2 W/2	32-26S-28E	

Wells					
Well API	Well Name	UL or Q/Q	S-T-R	Pool	
30-015-38488	HONEY GRAHAM STATE COM	E/2 W/2	29-26S-28E	30215	
30-015-38488	# 006H	E/2 W/2	32-26S-28E		
20 015 20505	HONEY GRAHAM STATE COM	E/2 W/2	29-26S-28E	20215	
30-015-38595	# 007H	E/2 W/2	32-26S-28E	30215	
30-015-41234	HONEY GRAHAM STATE COM	E/2 W/2	29-26S-28E	20215	
	# 002 H	E/2 W/2	32-26S-28E	30215	

Sante Fe Main Office Phone: (505) 476-3441

General Information Phone: (505) 629-6116

Online Phone Directory https://www.emnrd.nm.gov/ocd/contact-us

State of New Mexico Energy, Minerals and Natural Resources Oil Conservation Division 1220 S. St Francis Dr. Santa Fe, NM 87505

CONDITIONS

Action 285037

CONDITIONS

Operator:	OGRID:
COG OPERATING LLC	229137
600 W Illinois Ave	Action Number:
Midland, TX 79701	285037
	Action Type:
	[C-107] Surface Commingle or Off-Lease (C-107B)

CONDITIONS

Created By		Condition Date
sarah.clelland	Please review the content of the order to ensure you are familiar with the authorities granted and any conditions of approval. If you have any questions regarding this matter, please email us at OCD.Engineer@emnrd.nm.gov.	5/14/2025