# BEFORE THE OIL CONSERVATION DIVISION EXAMINER HEARING FEBRUARY 3, 2022

CASE Nos. 22204-22205

DR. Ellis #113H, #123H wells Kathy Kregor Fed Com #114H well

## EDDY COUNTY, NEW MEXICO



### STATE OF NEW MEXICO ENERGY, MINERALS AND NATURAL RESOURCES DEPARTMENT OIL CONSERVATION DIVISION

APPLICATIONS OF MATADOR PRODUCTION COMPANY FOR COMPULSORY POOLING, EDDY COUNTY, NEW MEXICO.

CASE NOS. 22204-22205

### **TABLE OF CONTENTS**

- Matador Exhibit A: Compulsory Pooling Application Checklists
- Matador Exhibit B: Applications of Matador Production Company for Compulsory Pooling
- Matador Exhibit C: Affidavit of Hannah Bollenbach, Landman
  - o Matador Exhibit C-1: C-102s
  - o Matador Exhibit C-2: Land Tract Map
  - o Matador Exhibit C-3: Working Interest Ownership
  - o Matador Exhibit C-4: Overriding Royalty/Non-Participating Interests
  - o Matador Exhibit C-5: Sample Well Proposal Letters with AFE
  - o Matador Exhibit C-6: Chronology of Contacts
- Matador Exhibit D: Affidavit of Daniel Brugioni, Geologist
  - o Matador Exhibit D-1: Locator map
  - o Matador Exhibit D-2: Bone Spring structure & cross-section map
  - o Matador Exhibit D-3: Bone Spring structural cross-section
- Matador Exhibit E: Notice Affidavit
- Matador Exhibit F: Affidavit of Publication for Each Case

## **COMPULSORY POOLING APPLICATION CHECKLIST**

### ALL INFORMATION IN THE APPLICATION MUST BE SUPPORTED BY SIGNED AFFIDAVITS

Case: 22204	APPLICANT'S RESPONSE				
Date	February 3, 2022				
Applicant	Matador Production Company				
Designated Operator & OGRID (affiliation if applicable)	OGRID No. 228937				
Applicant's Counsel: Case Title:	Holland & Hart LLP  APPLICATION OF MATADOR PRODUCTION  COMPANY FOR COMPULSORY POOLING,				
	EDDY COUNTY, NEW MEXICO.				
Entries of Appearance/Intervenors:	N/A				
Well Family	Dr. Ellis				
Formation/Pool					
Formation Name(s) or Vertical Extent:	Bone Spring Formation				
Primary Product (Oil or Gas):	Oil				
Pooling this vertical extent:	N/A				
Pool Name and Pool Code:	Pierce Crossing; Bone Spring [50371]				
Well Location Setback Rules:	Statewide oil rules				
Spacing Unit Size:	320 acres				
Spacing Unit					
Type (Horizontal/Vertical)	Horizontal				
Size (Acres)	320				
Building Blocks:	40 acres				
Orientation:	West-East				
Description: TRS/County	N/2 S/2 of Section 13, Township 24 South, Range 28 East and the N/2 S/2 of Section 18, Township 24 South, Range 29 East, NMPM, Eddy County, New Mexico.				
Standard Horizontal Well Spacing Unit (Y/N), If No, describe	Yes				
Other Situations					
Depth Severance: Y/N. If yes, description	No				
Proximity Tracts: If yes, description	No				
Proximity Defining Well: if yes, description	N/A				
Applicant's Ownership in Each Tract	See Exhibit C-3				
Well(s)					
Name & API (if assigned), surface and bottom hole location, footages, completion target, orientation, completion status (standard or non-standard)	BEFORE THE OIL CONSERVATION DIVISION Santa Fe, New Mexico Exhibit No. A Submitted by: Matador Production Company				

Hearing Date: February 3, 2022 Case Nos. 22204-22205

Cost Estimate to Drill and Complete	Exhibit C-4
Cost Estimate to Equip Well	Exhibit C-4
Cost Estimate for Production Facilities	Exhibit C-4
Geology	
Summary (including special considerations)	Exhibit D
Spacing Unit Schematic	Exhibit D
Gunbarrel/Lateral Trajectory Schematic	N/A
Well Orientation (with rationale)	Exhibit D
Target Formation	Exhibit D
HSU Cross Section	Exhibit D-3
Depth Severance Discussion	N/A
Forms, Figures and Tables	
C-102	Exhibit C-1
Tracts	Exhibit C-2
Summary of Interests, Unit Recapitulation (Tracts)	Exhibit C
General Location Map (including basin)	Exhibit D-1
Well Bore Location Map	Exhibit D-1
Structure Contour Map - Subsea Depth	Exhibit D-2
Cross Section Location Map (including wells)	Exhibit D-2
Cross Section (including Landing Zone)	Exhibit D-3
Additional Information	
Special Provisions/Stipulations	N/A
CERTIFICATION: I hereby certify that the information pr	ovided in this checklist is complete and accurate.
Printed Name (Attorney or Party Representative):	Adam G. Rankin
Signed Name (Attorney or Party Representative):  Date:	3-Feb-22
Date.	3-160-22

## **COMPULSORY POOLING APPLICATION CHECKLIST**

### ALL INFORMATION IN THE APPLICATION MUST BE SUPPORTED BY SIGNED AFFIDAVITS

Case: 22205	APPLICANT'S RESPONSE
Date	February 3, 2022
Applicant	Matador Production Company
Designated Operator & OGRID (affiliation if applicable)	OGRID No. 228937
Applicant's Counsel:	Holland & Hart LLP
Case Title:	APPLICATION OF MATADOR PRODUCTION COMPANY FOR COMPULSORY POOLING, EDDY COUNTY, NEW MEXICO.
Entries of Appearance/Intervenors:	N/A
Well Family	Kathy Kregor
Formation/Pool	
Formation Name(s) or Vertical Extent:	Bone Spring Formation
Primary Product (Oil or Gas):	Oil
Pooling this vertical extent:	N/A
Pool Name and Pool Code:	Pierce Crossing; Bone Spring [50371]
Well Location Setback Rules:	Statewide oil rules
Spacing Unit Size:	320 acres
Spacing Unit	
Type (Horizontal/Vertical)	Horizontal
Size (Acres)	320
Building Blocks:	40 acres
Orientation:	West-East
Description: TRS/County	S/2 S/2 of Section 13, Township 24 South, Range 28 East and S/2 S/2 of Section 18, Township 24 South, Range 29 East, NMPM, Eddy County, New Mexico.
Standard Horizontal Well Spacing Unit (Y/N), If No, describe	Yes
Other Situations	
Depth Severance: Y/N. If yes, description	No
Proximity Tracts: If yes, description	No
Proximity Defining Well: if yes, description	N/A
Applicant's Ownership in Each Tract	See Exhibit C-3
Well(s)	
Name & API (if assigned), surface and bottom hole location, footages, completion target, orientation, completion status (standard or non-standard)	

Spacing Unit Schematic	Exhibit D				
Gunbarrel/Lateral Trajectory Schematic	N/A				
Well Orientation (with rationale)	Exhibit D				
Target Formation	Exhibit D				
HSU Cross Section	Exhibit D-3				
Depth Severance Discussion	N/A				
Forms, Figures and Tables					
C-102	Exhibit C-1				
Tracts	Exhibit C-2				
Summary of Interests, Unit Recapitulation (Tracts)	Exhibit C				
General Location Map (including basin)	Exhibit D-1				
Well Bore Location Map	Exhibit D-1				
Structure Contour Map - Subsea Depth	Exhibit D-2				
Cross Section Location Map (including wells)	Exhibit D-2				
Cross Section (including Landing Zone)	Exhibit D-3				
Additional Information					
Special Provisions/Stipulations	N/A				
CERTIFICATION: I hereby certify that the information pr	ovided in this checklist is complete and accurate.				
Printed Name (Attorney or Party Representative):	Adam G. Rankin				
Signed Name (Attorney or Party Representative):					
Date:	3-Feb-22				

STATE OF NEW MEXICO ENERGY, MINERALS AND NATURAL RESOURCES DEPARTMENT OIL CONSERVATION DIVISION

APPLICATION OF MATADOR PRODUCTION COMPANY FOR COMPULSORY POOLING, EDDY COUNTY, NEW MEXICO.

CASE NO. 22204

**APPLICATION** 

Matador Production Company ("Matador" or "Applicant") (OGRID No. 228937), through its undersigned attorneys, hereby files this application with the Oil Conservation Division, pursuant to the provisions of NMSA 1978, § 70-2-17, for an order pooling all uncommitted interests in the Bone Spring formation underlying a standard 320-acre, more or less, horizontal spacing unit comprised of the N/2 S/2 of Section 13, Township 24 South, Range 28 East, and the N/2 S/2 of Section 18, Township 24 South, Range 29 East,

Eddy County, New Mexico. In support of its application, Matador states:

1. An affiliate entity of Matador is a working interest owner in the proposed

spacing unit and has the right to drill thereon.

2. Applicant seeks to dedicate the above-referenced spacing unit to the

following proposed initial wells, each of which will be drilled from a surface location in

the NE/4 SE/4 (Unit I) of Section 14, Township 24 South, Range 28 East, to a bottom

hole location in the NE/4 SE/4 (Unit I) of said Section 18: (1) the Dr. Ellis #113H well;

and the (2) the Dr. Ellis #123H well.

3. The completed interval of the wells will comply with statewide setbacks for

oil wells.

BEFORE THE OIL CONSERVATION DIVISION
Santa Fe, New Mexico
Exhibit No. B
Submitted by: Matador Production

Submitted by: Matador Production Company

Hearing Date: February 3, 2022 Case Nos. 22204-22205

- 4. Applicant has sought and been unable to obtain voluntary agreement for the development of these lands from all working interest owners in the subject acreage.
- 5. The pooling of interests will avoid the drilling of unnecessary wells, will prevent waste, and will protect correlative rights.
- 6. In order to permit Applicant to obtain its just and fair share of the oil and gas underlying the subject lands, all uncommitted interests in this horizontal spacing unit should be pooled, and Applicant should be designated the operator of the proposed initial wells and the proposed horizontal spacing unit.

WHEREFORE, Applicant requests that this application be set for hearing before an Examiner of the Oil Conservation Division on October 7, 2021, and, after notice and hearing as required by law, the Division enter an order:

- A. Pooling all uncommitted interests in the horizontal spacing unit in the Bone Spring formation and approving the initial wells thereon;
- B. Designating Applicant as operator of this spacing unit and the horizontal wells to be drilled thereon;
- C. Authorizing Applicant to recover its costs of drilling, equipping, and completing the wells;
- D. Approving the actual operating charges and costs of supervision while drilling and after completion, together with a provision adjusting the rates pursuant to the COPAS accounting procedures; and
- E. Imposing a 200% charge for the risk assumed by Applicant in drilling and completing the wells against any working interest owner who does not voluntarily participate in the drilling of the wells.

Respectfully submitted,

**HOLLAND & HART LLP** 

By:

Michael H. Feldewert
Adam G. Rankin
Julia Broggi
Kaitlyn A. Luck
Post Office Box 2208
Santa Fe, NM 87504
505-998-4421
505-983-6043 Facsimile
mfeldewert@hollandhart.com
agrankin@hollandhart.com
jbroggi@hollandhart.com
kaluck@hollandhart.com

ATTORNEYS FOR MATADOR PRODUCTION COMPANY

# STATE OF NEW MEXICO ENERGY, MINERALS AND NATURAL RESOURCES DEPARTMENT OIL CONSERVATION DIVISION

APPLICATION OF MATADOR PRODUCTION COMPANY FOR COMPULSORY POOLING, EDDY COUNTY, NEW MEXICO.

CASE NO. 22205

### **APPLICATION**

Matador Production Company ("Matador" or "Applicant") (OGRID No. 228937), through its undersigned attorneys, hereby files this application with the Oil Conservation Division, pursuant to the provisions of NMSA 1978, § 70-2-17, for an order pooling all uncommitted interests in the Bone Spring formation underlying a standard 320-acre, more or less, horizontal spacing unit comprised of the S/2 S/2 of Section 13, Township 24 South, Range 28 East, and the S/2 S/2 of Section 18, Township 24 South, Range 29 East, Eddy County, New Mexico. In support of its application, Matador states:

- 1. An affiliate entity of Matador is a working interest owner in the proposed spacing unit and has the right to drill thereon.
- 2. Applicant seeks to dedicate the above-referenced spacing unit to the proposed initial **Kathy Kregor Fed Com #114H well**, to be drilled from a surface location in the SE/4 SE/4 (Unit P) of Section 14, Township 24 South, Range 28 East, to a bottom hole location in the SE/4 SE/4 (Unit P) of said Section 18.
- 3. The completed interval of the well will comply with statewide setbacks for oil wells.
- 4. Applicant has sought and been unable to obtain voluntary agreement for the development of these lands from all working interest owners in the subject acreage.

- 5. The pooling of interests will avoid the drilling of unnecessary wells, will prevent waste, and will protect correlative rights.
- 6. In order to permit Applicant to obtain its just and fair share of the oil and gas underlying the subject lands, all uncommitted interests in this horizontal spacing unit should be pooled, and Applicant should be designated the operator of the proposed initial well and the proposed horizontal spacing unit.

WHEREFORE, Applicant requests that this application be set for hearing before an Examiner of the Oil Conservation Division on October 7, 2021, and, after notice and hearing as required by law, the Division enter an order:

- A. Pooling all uncommitted interests in the horizontal spacing unit in the Bone Spring formation and approving the initial well thereon;
- B. Designating Applicant as operator of this spacing unit and the horizontal well to be drilled thereon;
- C. Authorizing Applicant to recover its costs of drilling, equipping, and completing the well;
- D. Approving the actual operating charges and costs of supervision while drilling and after completion, together with a provision adjusting the rates pursuant to the COPAS accounting procedures; and
- E. Imposing a 200% charge for the risk assumed by Applicant in drilling and completing the well against any working interest owner who does not voluntarily participate in the drilling of the well.

Respectfully submitted,

**HOLLAND & HART LLP** 

By:

Michael H. Feldewert
Adam G. Rankin
Julia Broggi
Kaitlyn A. Luck
Post Office Box 2208
Santa Fe, NM 87504
505-998-4421
505-983-6043 Facsimile
mfeldewert@hollandhart.com
agrankin@hollandhart.com
jbroggi@hollandhart.com
kaluck@hollandhart.com

ATTORNEYS FOR MATADOR PRODUCTION COMPANY

STATE OF NEW MEXICO
DEPARTMENT OF ENERGY, MINERALS AND NATURAL RESOURCES
OIL CONSERVATION DIVISION

APPLICATIONS OF MATADOR PRODUCTION COMPANY FOR COMPULSORY POOLING, EDDY COUNTY, NEW MEXICO.

**CASE NOS. 22204 and 22205** 

AFFIDAVIT OF HANNA BOLLENBACH

Hanna Bollenbach, of lawful age and being first duly sworn, states the following:

1. My name is Hanna Bollenbach and I am employed by MRC Energy Company, an

affiliate of Matador Production Company ("Matador"), as a Landman.

2. I graduated from the University of Oklahoma in December 2021 with a Bachelor's

degree in Energy Management. After graduation, I began working for Matador as a Landman,

with specific responsibilities in Eddy and Lea County, New Mexico. Prior to graduation, I also

served an internship in the Land department for Matador during the Summer of 2021. As part of

my employment with Matador, I am also required to complete at least 40 hours of continuing

education about the oil and gas industry each year. I am also a member of the American

Association of Professional Landmen.

3. I am familiar with the applications filed by Matador in these consolidated cases and

the status of the lands in the subject area.

4. In these consolidated cases, Matador seeks orders pooling uncommitted interests in

the Bone Spring formation in the following standard horizontal spacing units:

• In Case 22204, Matador seeks to pool all uncommitted interests in the Bone

Spring formation underlying a standard 320-acre, more or less, horizontal

spacing unit comprised of the N/2 S/2 of Section 13, Township 24 South, Range

BEFORE THE OIL CONSERVATION DIVISION Santa Fe, New Mexico

Exhibit No. C

Submitted by: Matador Production Company

- 28 East, and the N/2 S/2 of Section 18, Township 24 South, Range 29 East, Eddy County, New Mexico. The spacing unit will be dedicated to the proposed initial **Dr. Ellis #113H well** and the **Dr Ellis #123H well**, each of which will be drilled from a surface location in the NE/4 SE/4 (Unit I) of Section 14, Township 24 South, Range 28 East to a bottom hole location in the NE/4 SE/4 (Unit I) of Section 18.
- In Case 22205, Matador seeks to pool all uncommitted interests in the Bone Spring formation underlying a standard 320-acre, more or less, horizontal spacing unit comprised of the S/2 S/2 of Section 13, Township 24 South, Range 28 East, and the S/2 S/2 of Section 18, Township 24 South, Range 29 East, Eddy County, New Mexico. The spacing unit will be dedicated to the proposed initial Kathy Kregor Fed Com #114H well, to be drilled from a surface location in the SE/4 SE/4 (Unit P) of Section 14, Township 24 South, Range 28 East to a bottom hole location in the SE/4 SE/4 (Unit P) of Section 18.
- 5. **Matador Exhibit C-1** contains draft Form C-102's for the proposed initial wells in each of these standard spacing units. These forms demonstrate that the completed interval for each well will meet the standard setback requirements for horizontal oil wells.
- 6. Matador understands that these Bone Spring wells will be placed in the Pierce Crossing; Bone Spring [50371] pool.
- 7. **Matador Exhibit C-2** identifies the tracts of land comprising each of the proposed horizontal spacing units. The subject acreage is comprised of federal and fee lands.
- 8. There are no depth severances within the Bone Spring formation underlying this acreage.

- 9. **Matador Exhibit C-3** identifies the working interest owners that Matador is seeking to pool in each of the proposed horizontal spacing units.
- 10. **Matador Exhibit C-4** identifies the overriding royalty interest owners and nonparticipating royalty interest owners that Matador is seeking to pool in each of the proposed horizontal spacing units.
- 11. Matador has conducted a diligent search of the public records in the county where the property is located, reviewed telephone directors and conducted computer searches to locate contact information for each of these mineral owners. As indicated in Matador Exhibit C-6, I have been able to make contact with a number of working interest owners Matador seeks to pool, but I have been unable to locate good contact information for some of the working interest owners.
- 12. **Matador Exhibit C-5** contains a sample of the well proposal letters and AFEs sent to the working interest owners Matador is seeking to pool, as well as a sample of the well proposal letter and AFE sent to unleased minerals owners that also contained an offer to lease. The costs reflected in these AFEs are consistent with what other operators have incurred for drilling similar horizontal wells in the area in these formations.
- 13. **Matador Exhibit C-6** contains a general summary of the contacts with the uncommitted working interest owners and unleased mineral owners that Matador was able to locate. In my opinion, Matador has undertaken good faith efforts to reach an agreement with the uncommitted working interest owners and unleased mineral owners.
- 14. Matador requests that the overhead and administrative costs for drilling and producing the proposed wells be set at \$8,000 per month while drilling and \$800 per month while producing. These costs are consistent with what other operators are charging in this area for similar wells.

- 15. Matador has provided the law firm of Holland & Hart LLP with the names and addresses (where available) of the parties that Matador seeks to pool and instructed that they be notified of this hearing.
- 16. **Matador Exhibits C-1 through C-6** were either prepared by me or compiled under my direction and supervision.

FURTHER AFFIANT SAYETH NOT.

Hanna Bollenbach


STATE OF TEXAS )
COUNTY OF DALLAS )

SUBSCRIBED and SWORN to before me this 25th day of Januar 2022 by Hanna Bollenbach.

NOTARY PUBLIC

My Commission Expires:

3/23/2025



# **EXHIBIT C-1**

Santa Fe, New Mexico Exhibit No. C1

Submitted by: Matador Production Company

Hearing Date: February 3, 2022 State of New Mexico

**FORM C-102** 

Case Nos. 22204-22205 Energy, Minerals & Natural Resources

Revised August 1, 2011

Department

Submit one copy to appropriate

Phone: (575) 748-1283 Fax: (575) 748-9720 District III 1000 Rio Brazos Road, Aztec, NM 87410

Phone: (575) 393-6161 Fax: (575) 393-0720

1625 N. French Dr., Hobbs, NM 88240

811 S. First St., Artesia, NM 88210

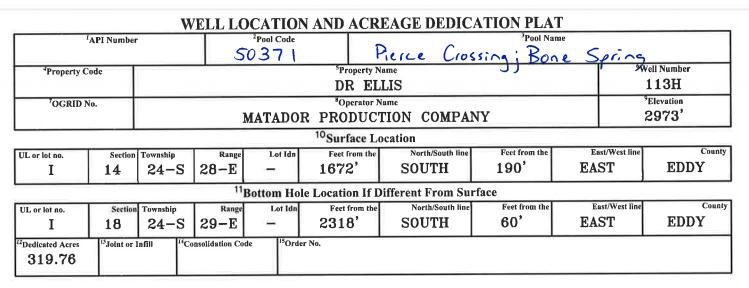
District I

District Office

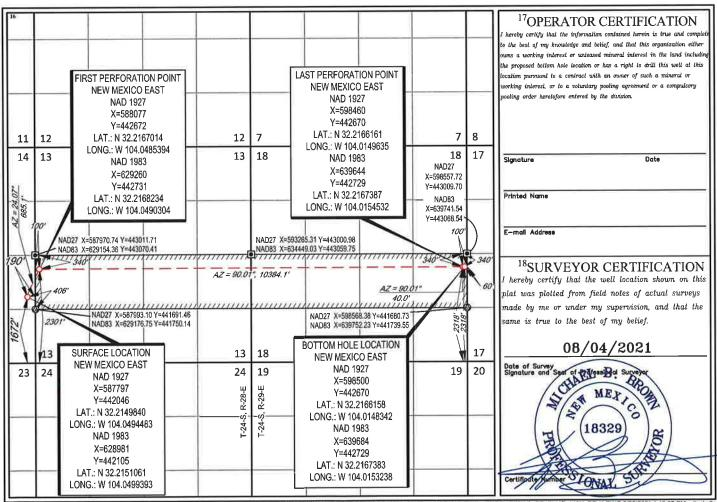
Phone: (505) 334-6178 Fax: (505) 334-6170

1220 S. St. Francis Dr., Santa Fe, NM 87505 Phone: (505) 476-3460 Fax: (505) 476-3462 OIL CONSERVATION DIVISION 1220 South St. Francis Dr. Santa Fe, NM 87505

AMENDED REPORT



No allowable will be assigned to this completion until all interests have been consolidated or a non-standard unit has been approved by the division.



District I
1625 N. French Dr., Hobbs, NM 88240
Phone: (575) 393-6161 Fax: (575) 393-0720
District II
811 S. First St., Artesia, NM 88210
Phone: (575) 748-1283 Fax: (575) 748-9720
District III
1000 Rio Brazos Road, Aztec, NM 87410
Phone: (505) 334-6178 Fax: (505) 334-6170
District IV
1220 S. St. Francis Dr., Santa Fe, NM 87505
Phone: (505) 476-3460 Fax: (505) 476-3462

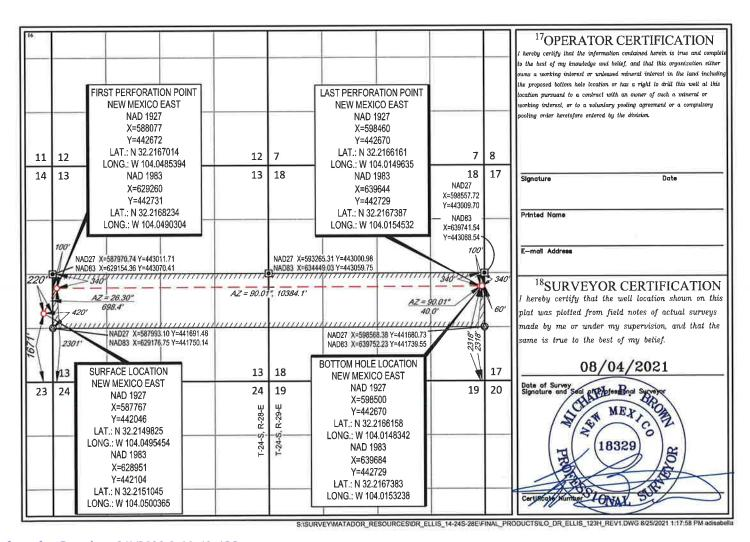
State of New Mexico
Energy, Minerals & Natural Resources
Department
OIL CONSERVATION DIVISION
1220 South St. Francis Dr.
Santa Fe, NM 87505

FORM C-102
Revised August 1, 2011
Submit one copy to appropriate
District Office

AMENDED REPORT

		$\mathbf{W}$	ELL LO	CATIO	N AND ACR	EAGE DEDIC	ATION PLA	T	
1	API Number								
		50371 Pierce Crossing; Bone					Spring		
<sup>4</sup> Property C	ode				<sup>5</sup> Property N	Property Name Well Number			
					DR EL	LIS			123H
OGRID N	lo.				<sup>8</sup> Operator N	ame			Elevation
			MATADOR PRODUCTION COMPANY 2973'			2973'			
10 Surface Location									
UL or lot no.	Section	Township	Range	Lot Idn	Feet from the	North/South line	Feet from the	East/West line	County
I	14	24-S	28-E	=	1671'	SOUTH	220'	EAST EDDY	
11Bottom Hole Location If Different From Surface									
UL or lot no.	Section	Township	Range	Lot Idn	Feet from the	North/South line	Feet from the	East/West line Cou	
I	18	24-S	29-E	-	2318'	SOUTH	60'	EAST	EDDY
<sup>12</sup> Dedicated Acres	<sup>13</sup> Joint or l	nfill 14Con	solidation Co	de <sup>[5</sup> Ord	er No.				
319.76									

No allowable will be assigned to this completion until all interests have been consolidated or a non-standard unit has been approved by the division.



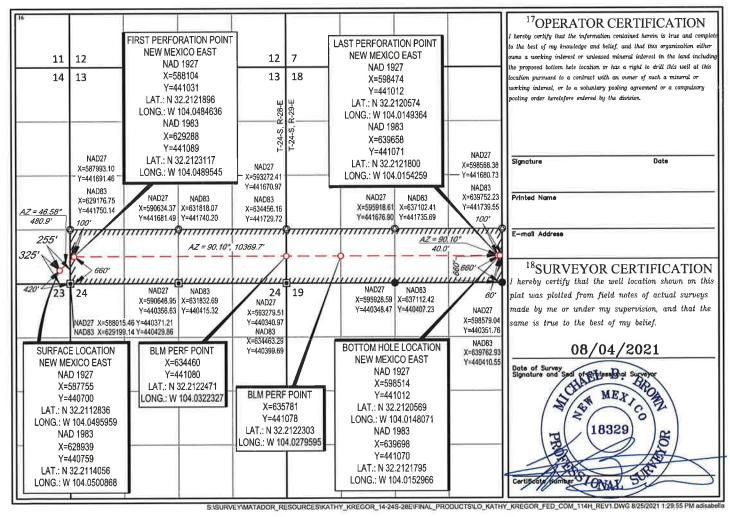
District I 1625 N. French Dr., Hobbs, NM 88240 Phone: (575) 393-6161 Fax: (575) 393-0720 District II 811 S. First St., Artesia, NM 88210 Phone: (575) 748-1283 Fax: (575) 748-9720 District III 1000 Rio Brazos Road, Aztec, NM 87410 Phone: (505) 334-6178 Fax: (505) 334-6170 District IV 1220 S. St. Francis Dr., Santa Fe, NM 87505 Phone: (505) 476-3460 Fax: (505) 476-3462 State of New Mexico
Energy, Minerals & Natural Resources
Department
OIL CONSERVATION DIVISION
1220 South St. Francis Dr.
Santa Fe, NM 87505

FORM C-102
Revised August 1, 2011
Submit one copy to appropriate
District Office

AMENDED REPORT

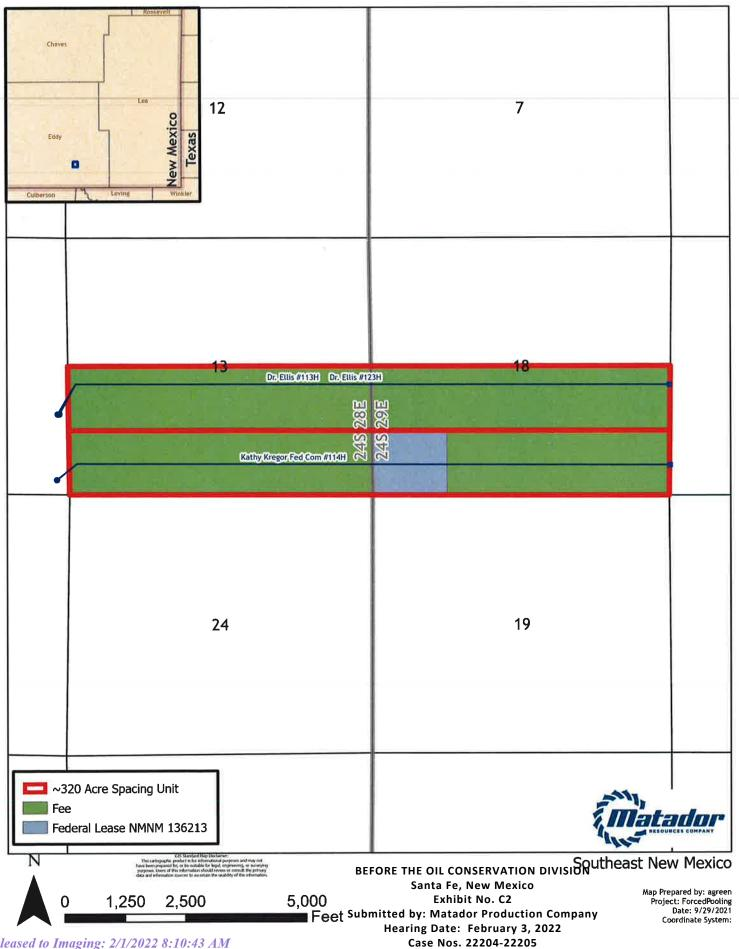
WELL LOCATION AND ACREAGE DEDICATION PLAT										
1	API Number	Number <sup>2</sup> Pool Code				<sup>3</sup> Pool Name				
		50371				Pierce Crossing; Bone Sprin			pring	
<sup>4</sup> Property C	ode					roperty Name			°Well Numb€r	
				KAT	HY KREGO	R FED COM				114H
OGRID N	o.				<sup>8</sup> Operator N					Elevation
			]	MATADO	R PRODUCT	TION COMPAI	NY			2978'
	<sup>10</sup> Surface Location									
UL or lot no.	Section	Township	Range	Lot Idn	Feet from the	North/South line	Feet from the	East/West line Co		County
P	14	24-S	28-E		325'	SOUTH	255'	EAST EDDY		EDDY
11Bottom Hole Location If Different From Surface										
UL or lot no.	Section	Township	Range	Lot Idn		North/South line		East/West line		County
P	18	24-S	29-E	=	660'	SOUTH	60'	EAS	ST	EDDY
<sup>12</sup> Dedicated Acres	<sup>13</sup> Joint or 1	nfill 14Con	solidation Cod	de 15Orde	er No.					
319.84										

No allowable will be assigned to this completion until all interests have been consolidated or a non-standard unit has been approved by the division.



# **EXHIBIT C-2**

## Dr. Ellis / Kathy Kregor



# **EXHIBIT C-3**

## **Summary of Interests**

MRC Permian Company:		67.3195519%		
Compulsory Pool:		25.7053273%		
Voluntary Joinder:	06.9751208%			
Interest Owner:	Description:	Interest:		
OXY USA WTP, LP	Uncommitted Working Interest Owner	1.567472%		
Chevron U.S.A., Inc.	Uncommitted Working Interest Owner	11.2292961%		
Justin Nine and wife, Sara Nine	Uncommitted Working Interest Owner	0.0815222%		
Ricky D. Raindl, as his separate property	Unleased Mineral Interest Owner	0.129576%		
Debra K. Primera, as her separate property	Unleased Mineral Interest Owner	0.129615%		
Devon Energy Production Company, LP	Uncommitted Working Interest Owner	12.567846%		

BEFORE THE OIL CONSERVATION DIVISION Santa Fe, New Mexico Exhibit No. C3

Submitted by: Matador Production Company Hearing Date: February 3, 2022

Case Nos. 22204-22205



Received by OCD: 1/31/2022 9:36:26 PM

## **Summary of Interests**

MRC Permian Company:		68.5550636%	
Compulsory Pool:	23.9373476%		
Voluntary Joinder:	Voluntary Joinder:		
Interest Owner:	Description:	Interest:	
OXY USA WTP, LP	Uncommitted Working Interest Owner	10.964487%	
Chevron U.S.A., Inc.	Uncommitted Working Interest Owner	11.2440264%	
Justin Nine and wife, Sara Nine	Uncommitted Working Interest Owner	0.0815222%	
Devon Energy Production Company, LP	Uncommitted Working Interest Owner	1.566627%	
Tundra AD3 LP	Unleased Mineral Interest Owner	0.004890%	
Sidney M. Coryell, Jr.	Unleased Mineral Interest Owner	0.014670%	
Robert Dean Richardson	Unleased Mineral Interest Owner	0.001834%	
Lois M. Durland	Unleased Mineral Interest Owner	0.012225%	
Linda Sue Richardson	Unleased Mineral Interest Owner	0.001222%	
Kristi Jones, Trustee of Evalyn Swearingen Testamentary Trust	Unleased Mineral Interest Owner	0.016300%	
Harry James Richardson	Unleased Mineral Interest Owner	0.001834%	
Gregory Collier	Unleased Mineral Interest Owner	0.009780%	
James A. Collier, III	Unleased Mineral Interest Owner	0.009780%	
Craig Collins	Unleased Mineral Interest Owner	0.004075%	
Dale M. Richardson	Unleased Mineral Interest Owner	0.004075%	

# **EXHIBIT C-4**

### **OVERRIDING ROYALTY OWNERS IN CASE 22204 (Dr. Ellis)**

Camarie Oil & Gas, LLC

Ross Duncan Properties, LLC

**Featherstone Development Corporation** 

Big Three Energy Group, LLC

Prospector, LLC

**Xplor Resources, LLC** 

Cogent Energy, Inc. Profit Sharing Plan

Chevron Advantage, Inc.

BEFORE THE OIL CONSERVATION DIVISION
Santa Fe, New Mexico
Exhibit No. C4
Submitted by: Matador Production Company
Hearing Date: February 3, 2022
Case Nos. 22204-22205

### OVERRIDING ROYALTY OWNERS IN CASE 22205 (Kathy Kregor)

Chevron Advantage, Inc.

Randall S. Cate

# **EXHIBIT C-5**

### MRC Permian Company

One Lincoln Centre • 5400 LBJ Freeway • Suite 1500 • Dallas, Texas 75240 Voice 972.619.4341 • Fax 214.866.4946 hanna.bollenbach@matadorresources.com

Hanna Bollenbach Landman

June 9, 2021

#### VIA CERTIFIED RETURN RECEIPT MAIL

Ricky D. Raindl, as his separate property P.O. Box 142454 Irving, TX 75014-2454

Re: Matade

Matador Production Company – Dr. Ellis #113H, #123H

(the "Wells")

Participation Proposal / Offer to lease

Section 13, Township 24 South, Range 28 East & Section 18, Township 24 South, Range 29 East

Eddy, New Mexico

Dear Sir/Madam:

MRC Permian Company ("MRC") proposes the drilling of Matador Production Company's Dr. Ellis #113H and Dr. Ellis #123H wells located in the N/2S/2 of Section 13, Township 24 South, Range 28 East and Section 18, Township 24 South, Range 29 East, Eddy County, New Mexico to the Bone Spring formation.

- The estimated cost of drilling, testing, completing, and equipping of each Well is itemized on the two (2) enclosed Authority for Expenditures ("AFE") dated May 20, 2021.
- **Dr. Ellis #113H:** to be drilled from a legal location with a proposed surface hole location in the NE/4SE/4 of Section 14-24S-28E and a proposed bottom hole location in the NE/4SE/4 of Section 18-24S-29E. The Well will have a targeted interval within the Bone Spring formation and will be drilled horizontally in the Bone Spring (~7,300' TVD) to a Measured Depth of approximately 17,550'.
- Dr. Ellis #123H: to be drilled from a legal location with a proposed surface hole location in the NE/4SE/4 of Section 14-24S-28E and a proposed bottom hole location in the NE/4SE/4 of Section 18-24S-29E. The Well will have a targeted interval within the Bone Spring formation and will be drilled horizontally in the Bone Spring (~8,200' TVD) to a Measured Depth of approximately 18,400'.

MRC reserves the right to modify the locations and drilling plans described above in order to address topography, cultural or environmental concerns, among other reasons. MRC will advise you of any such modifications.

Ricky D. Raindl, as his separate property will own a working interest in each Well, subject to title verification.

MRC requests that you indicate your election to participate in the drilling and completion of the Wells in the space provided below, sign and return one (1) copy of this letter to the undersigned.

BEFORE THE OIL CONSERVATION DIVISION
Santa Fe, New Mexico
Exhibit No. C5
Submitted by: Matador Production Company
Hearing Date: February 3, 2022

Case Nos. 22204-22205

As an alternative to participation in the well Matador is interested in leasing your mineral interest, subject to title verification, for \$1,500/acre, 1/5 royalty, and a 3 year term on the lease form enclosed. Should you elect to lease your minerals, please sign the enclosed lease, in the presence of a notary public, and return it to my attention, at the address listed above.

If your election is to participate in the drilling and completion of the Well, please sign and return a copy of the enclosed AFE within thirty (30) days of receipt of this notice. Please be aware that the enclosed AFE is only an estimate of costs to be incurred and by electing to participate in the Well, each working interest owner shall be responsible for its proportionate share of all costs incurred.

Thank you for your consideration of this proposal. Please contact me if you have any questions.

Sincerely,

MRC PERMIAN COMPANY

Hanna Bollenbach

### Ricky D. Raindl, as his separate property hereby elects to:

Not to participate in the <b>Dr. Ellis #113H</b> Participate for its proportionate share of the costs detailed in the enclosed AFE associated with Matador Production Company's <b>Dr. Ellis #113H</b> well.
Not to participate in the <b>Dr. Ellis #123H</b> Participate for its proportionate share of the costs detailed in the enclosed AFE associated with Matador Production Company's <b>Dr. Ellis #123H</b> well.
Ricky D. Raindl, as his separate property hereby elects to lease our minerals for \$1,500/acre, 1/5 royalty and a 3-year term.
Ricky D. Raindl, as his separate property is interested in selling its interest in this unit, please contact t discuss.
Ricky D. Raindl, as his separate property
Ву:
Title:
Date:
Contact Number:

## MRC Permian Company

One Lincoln Centre • 5400 LBJ Freeway • Suite 1500 • Dallas, Texas 75240 Voice 972.619.4341 • Fax 214.866.4946 hanna.bollenbach@matadorresources.com

Hanna Bollenbach Landman

June 9, 2021

#### VIA CERTIFIED RETURN RECEIPT MAIL

CRM 2018, LP P.O. Box 51933 Midland, TX 79710

Re: Matador Production Company – Kathy Kregor Fed Com #114H

(the "Wells")

Participation Proposal / Offer to lease

Section 13, Township 24 South, Range 28 East & Section 18, Township 24 South, Range 29 East

Eddy, New Mexico

#### Dear Sir/Madam:

MRC Permian Company ("MRC") proposes the drilling of Matador Production Company's Kathy Kregor Fed Com #114H well located in the S/2S/2 of Section 13, Township 24 South, Range 28 East and Section 18, Township 24 South, Range 29 East, Eddy County, New Mexico to the Bone Spring formation.

- The estimated cost of drilling, testing, completing, and equipping of each Well is itemized on the one (1) enclosed Authority for Expenditures ("AFE") dated May 20, 2021.
- Kathy Kregor Fed Com #114H: to be drilled from a legal location with a proposed surface hole location in the SE/4SE/4 of Section 14-24S-28E and a proposed bottom hole location in the SE/4SE/4 of Section 18-24S-29E. The Well will have a targeted interval within the Bone Spring formation and will be drilled horizontally in the Bone Spring (~7,300' TVD) to a Measured Depth of approximately 17,550'.

MRC reserves the right to modify the locations and drilling plans described above in order to address topography, cultural or environmental concerns, among other reasons. MRC will advise you of any such modifications.

CRM 2018, LP will own a working interest in each Well, subject to title verification.

MRC requests that you indicate your election to participate in the drilling and completion of the Wells in the space provided below, sign and return one (1) copy of this letter to the undersigned.

As an alternative to participation in the well Matador is interested in leasing your mineral interest, subject to title verification, for \$1,500/acre, 1/5 royalty, and a 3 year term on the lease form enclosed. Should you elect to lease your minerals, please sign the enclosed lease, in the presence of a notary public, and return it to my attention, at the address listed above.

If your election is to participate in the drilling and completion of the Well, please sign and return a copy of the enclosed AFE within thirty (30) days of receipt of this notice. Please be aware that the enclosed AFE is only an estimate of costs to be incurred and by electing to participate in the Well, each working interest owner shall be responsible for its proportionate share of all costs incurred.

Thank you for your consideration of this proposal. Please contact me if you have any questions.

Sincerely,

MRC PERMIAN COMPANY

Hanna Bollenbach

CRM 2018, LP hereby elects to:
Not to participate in the Kathy Kregor Fed Com #114H
Participate for its proportionate share of the costs detailed in the enclosed AFE associated with Matador Production Company's Kathy Kregor Fed Com #114H well.
CRM 2018, LP hereby elects to lease our minerals for \$1,500/acre, 1/5 royalty, and a 3-year term.
CRM 2018, LP is interested in selling its interest in this unit, please contact to discuss.
<u>CRM 2018, LP</u>
By:
Title:
Date:
Contact Number:

## MRC Permian Company

One Lincoln Centre • 5400 LBJ Freeway • Suite 1500 • Dallas, Texas 75240 Voice 972.619.4341 • Fax 214.866.4946 hanna.bollenbach@matadorresources.com

Hanna Bollenbach Landman

June 10, 2021

#### VIA CERTIFIED RETURN RECEIPT MAIL

RSC Resources, LP P.O. Box 8329 Horseshoe Bay, TX 78657

Re:

Matador Production Company - Dr. Ellis #113H, #123H

(the "Wells")

Participation Proposal

Section 13, Township 24 South, Range 28 East & Section 18, Township 24 South, Range 29 East

Eddy, New Mexico

#### Dear Sir/Madam:

MRC Permian Company ("MRC") proposes the drilling of Matador Production Company's Dr. Ellis #113H and Dr. Ellis #123H wells located in the N/2S/2 of Section 13, Township 24 South, Range 28 East and Section 18, Township 24 South, Range 29 East, Eddy County, New Mexico to the Bone Spring formation.

In connection with the above, please note the following:

- The estimated cost of drilling, testing, completing, and equipping of each Well is itemized on the two (2) enclosed Authority for Expenditures ("AFE") dated May 20, 2021.
- Dr. Ellis #113H: to be drilled from a legal location with a proposed surface hole location in the NE/4SE/4 of Section 14-24S-28E and a proposed bottom hole location in the NE/4SE/4 of Section 18-24S-29E. The Well will have a targeted interval within the Bone Spring formation and will be drilled horizontally in the Bone Spring (~7,300' TVD) to a Measured Depth of approximately 17,550'.
- Dr. Ellis #123H: to be drilled from a legal location with a proposed surface hole location in the NE/4SE/4 of Section 14-24S-28E and a proposed bottom hole location in the NE/4SE/4 of Section 18-24S-29E. The Well will have a targeted interval within the Bone Spring formation and will be drilled horizontally in the Bone Spring (~8,200' TVD) to a Measured Depth of approximately 18,400'.

MRC reserves the right to modify the locations and drilling plans described above in order to address topography, cultural or environmental concerns, among other reasons. MRC will advise you of any such modifications.

RSC Resources, LP will own an approximate 0.04311799 working interest in each Well, subject to title verification.

MRC requests that you indicate your election to participate in the drilling and completion of the Wells in the space provided below, sign and return one (1) copy of this letter to the undersigned.

MRC is proposing to drill the Wells under the terms of the modified 1989 AAPL form of Operating Agreement dated June 1, 2021, by and between Matador Production Company, as Operator and MRC Permian Company et al as Non-Operators covering the S/2 of Section 13, Township 24 South, Range 28 East and the S/2 of Section 18, Township 24 South, Range 29 East, Eddy County, New Mexico, being 640.75 acres, more or less, and has the following general provisions:

- 100/300/300 Non-consenting penalty
- \$8,000/\$800 Drilling and Producing rate
- Matador Production Company named as Operator

If your election is to participate in the drilling and completion of the Wells, please sign and return a copy of the enclosed AFE(s) within thirty (30) days of receipt of this notice. Additionally, if your election is to participate, please accept this letter as an invoice notice and request for payment. Please remit payment for your proportionate share of costs to Matador Production Company on or before thirty (30) days after receipt of this estimate and invoice. Please be aware that the enclosed AFE(s) are only an estimate of costs to be incurred and by electing to participate in the Wells, each working interest owner shall be responsible for its proportionate share of all costs incurred.

Thank you for your consideration of this proposal. Please contact me if you have any questions.

Sincerely,

Hanna Bollenbach

RSC Resources, LP hereby elects to:

Participate for its proportionate share of the costs detailed in the enclosed AFE associated with Matado Production Company's <b>Dr. Ellis #113H</b> well, in the estimated amount of \$343,384.26.  Not to participate in the <b>Dr. Ellis #113H</b>
Participate for its proportionate share of the costs detailed in the enclosed AFE associated with Matado Production Company's <b>Dr. Ellis #123H</b> well, in the estimated amount of \$346,781.52.  Not to participate in the <b>Dr. Ellis #123H</b>
RSC Resources, LP is interested in selling its interest in the contract Area, please contact to discuss.
RSC Resources, LP
By:
Title:
Date:
Contact Number:

## **MRC Permian Company**

One Lincoln Centre • 5400 LBJ Freeway • Suite 1500 • Dallas, Texas 75240 Voice 972.619.4341 • Fax 214.866.4946 hanna.bollenbach@matadorresources.com

Hanna Bollenbach Landman

June 10, 2021

## VIA CERTIFIED RETURN RECEIPT MAIL

RSC Resources, LP P.O. Box 8329 Horseshoe Bay, TX 78657

Re:

Matador Production Company - Kathy Kregor Fed Com #114H

(the "Wells")

Participation Proposal

Section 13, Township 24 South, Range 28 East & Section 18, Township 24 South, Range 29 East

Eddy, New Mexico

#### Dear Sir/Madam:

MRC Permian Company ("MRC") proposes the drilling of Matador Production Company's Kathy Kregor Fed Com #114H well located in the S/2S/2 of Section 13, Township 24 South, Range 28 East and Section 18, Township 24 South, Range 29 East, Eddy County, New Mexico to the Bone Spring formation.

In connection with the above, please note the following:

- The estimated cost of drilling, testing, completing, and equipping of each Well is itemized on the one (1) enclosed Authority for Expenditures ("AFE") dated May 20, 2021.
- Kathy Kregor Fed Com #114H: to be drilled from a legal location with a proposed surface hole location in the SE/4SE/4 of Section 14-24S-28E and a proposed bottom hole location in the SE/4SE/4 of Section 18-24S-29E. The Well will have a targeted interval within the Bone Spring formation and will be drilled horizontally in the Bone Spring (~7,300' TVD) to a Measured Depth of approximately 17,550'.

MRC reserves the right to modify the locations and drilling plans described above in order to address topography, cultural or environmental concerns, among other reasons. MRC will advise you of any such modifications.

RSC Resources, LP will own an approximate 0.080371833 working interest in each Well, subject to title verification.

MRC requests that you indicate your election to participate in the drilling and completion of the Wells in the space provided below, sign and return one (1) copy of this letter to the undersigned.

MRC is proposing to drill the Wells under the terms of the modified 1989 AAPL form of Operating Agreement dated June 1, 2021, by and between Matador Production Company, as Operator and MRC Permian Company et al as Non-Operators covering the S/2 of Section 13, Township 24 South, Range 28 East and the S/2 of Section 18, Township 24 South, Range 29 East, Eddy County, New Mexico, being 640.75 acres, more or less, and has the following general provisions:

100/300/300 Non-consenting penalty

DCC Deserves I D hareby closes to

- \$8,000/\$800 Drilling and Producing rate
- Matador Production Company named as Operator

If your election is to participate in the drilling and completion of the Wells, please sign and return a copy of the enclosed AFE(s) within thirty (30) days of receipt of this notice. Additionally, if your election is to participate, please accept this letter as an invoice notice and request for payment. Please remit payment for your proportionate share of costs to Matador Production Company on or before thirty (30) days after receipt of this estimate and invoice. Please be aware that the enclosed AFE(s) are only an estimate of costs to be incurred and by electing to participate in the Wells, each working interest owner shall be responsible for its proportionate share of all costs incurred.

Thank you for your consideration of this proposal. Please contact me if you have any questions.

Sincerely,

MRC PERMIAN COMPANY

Hanna Bollenbach

KSC Reso	urces, LP nereby elects to:
Pı	articipate for its proportionate share of the costs detailed in the enclosed AFE associated with Matador roduction Company's Kathy Kregor Fed Com #114H well, in the estimated amount of \$640,715.73. ot to participate in the Kathy Kregor Fed Com #114H
R	SC Resources, LP is interested in selling its interest in the contract Area, please contact to discuss.
RSC Reso	urces, LP
Ву:	
Title:	
Date:	
Contact No	ımber:

## MRC Permian Company

One Lincoln Centre • 5400 LBJ Freeway • Suite 1500 • Dallas, Texas 75240 Voice 972.619.4341 • Fax 214.866.4946 hanna.bollenbach@matadorresources.com

Hanna Bollenbach Landman

November 23, 2021

### VIA CERTIFIED RETURN RECEIPT MAIL

Devon Energy Production Company, LP 333 West Sheridan Avenue Oklahoma City, OK 73102

Re:

Matador Production Company – Dr. Ellis #113H, #123H

(the "Wells")

Offer to Lease / Participation Proposal

Section 13, Township 24 South, Range 28 East & Section 18, Township 24 South, Range 29 East

Eddy, New Mexico

#### Dear Sir/Madam:

MRC Permian Company ("MRC") proposes the drilling of Matador Production Company's Dr. Ellis #113H and Dr. Ellis #123H wells located in the N/2S/2 of Section 13, Township 24 South, Range 28 East and Section 18, Township 24 South, Range 29 East, Eddy County, New Mexico to the Bone Spring formation.

In connection with the above, please note the following:

- The estimated cost of drilling, testing, completing, and equipping of each Well is itemized on the two (2) enclosed Authority for Expenditures ("AFE") dated May 20, 2021.
- Dr. Ellis #113H: to be drilled from a legal location with a proposed surface hole location in the NE/4SE/4 of Section 14-24S-28E and a proposed bottom hole location in the NE/4SE/4 of Section 18-24S-29E. The Well will have a targeted interval within the Bone Spring formation and will be drilled horizontally in the Bone Spring (~7,300' TVD) to a Measured Depth of approximately 17,550'.
- Dr. Ellis #123H: to be drilled from a legal location with a proposed surface hole location in the NE/4SE/4 of Section 14-24S-28E and a proposed bottom hole location in the NE/4SE/4 of Section 18-24S-29E. The Well will have a targeted interval within the Bone Spring formation and will be drilled horizontally in the Bone Spring (~8,200' TVD) to a Measured Depth of approximately 18,400'.

MRC reserves the right to modify the locations and drilling plans described above in order to address topography, cultural or environmental concerns, among other reasons. MRC will advise you of any such modifications.

Devon Energy Production Company, LP will own an approximate 0.12567846 working interest in each Well, subject to title verification.

MRC requests that you indicate your election to participate in the drilling and completion of the Wells in the space provided below, sign and return one (1) copy of this letter to the undersigned.

MRC is proposing to drill the Wells under the terms of the modified 1989 AAPL form of Operating Agreement dated June 1, 2021, by and between Matador Production Company, as Operator and MRC Permian Company et al as Non-Operators covering the S/2 of Section 13, Township 24 South, Range 28 East and the S/2 of Section 18, Township 24 South, Range 29 East, Eddy County, New Mexico, being 640.75 acres, more or less, and has the following general provisions:

- 100/300/300 Non-consenting penalty
- \$8,000/\$800 Drilling and Producing rate
- Matador Production Company named as Operator

If your election is to participate in the drilling and completion of the Wells, please sign and return a copy of the enclosed AFE(s) within thirty (30) days of receipt of this notice. Additionally, if your election is to participate, please accept this letter as an invoice notice and request for payment. Please remit payment for your proportionate share of costs to Matador Production Company on or before thirty (30) days after receipt of this estimate and invoice. Please be aware that the enclosed AFE(s) are only an estimate of costs to be incurred and by electing to participate in the Wells, each working interest owner shall be responsible for its proportionate share of all costs incurred.

Thank you for your consideration of this proposal. Please contact me if you have any questions.

Sincerely,

Hanna Bollenbach

MRC PERMIAN COMPANY

Participate for its proportionate share of the costs detailed in the enclosed AFE associated with Matador Production Company's Dr. Ellis #113H well, in the estimated amount of \$1,000,881.64.

Not to participate in the Dr. Ellis #13H

Participate for its proportionate share of the costs detailed in the enclosed AFE associated with Matador Production Company's Dr. Ellis #123H well, in the estimated amount of \$1,010,783.84.

Not to participate in the Dr. Ellis #123H well, in the estimated amount of \$1,010,783.84.

Devon Energy Production Company, LP is interested in leasing its minerals, please contact to discuss.

Devon Energy Production Company, LP is interested in selling its interest in the contract Area, please contact to discuss.

Devon Energy Production Company, LP

By:

Title:

Date:

Contact Number:

## MRC Permian Company

One Lincoln Centre • 5400 LBJ Freeway • Suite 1500 • Dallas, Texas 75240 Voice 972.619.4341 • Fax 214.866.4946 hanna.bollenbach@matadorresources.com

Hanna Bollenbach Landman

November 23, 2021

### VIA CERTIFIED RETURN RECEIPT MAIL

Devon Energy Production Company, LP 333 West Sheridan Avenue Oklahoma City, OK 73102

Re:

Matador Production Company — Kathy Kregor Fed Com #114H (the "Wells")

Offer to Lease / Participation Proposal
Section 13, Township 24 South, Range 28 East & Section 18, Township 24 South, Range 29 East Eddy, New Mexico

#### Dear Sir/Madam:

MRC Permian Company ("MRC") proposes the drilling of Matador Production Company's Kathy Kregor Fed Com #114H well located in the S/2S/2 of Section 13, Township 24 South, Range 28 East and Section 18, Township 24 South, Range 29 East, Eddy County, New Mexico to the Bone Spring formation.

In connection with the above, please note the following:

- The estimated cost of drilling, testing, completing, and equipping of each Well is itemized on the one (1) enclosed Authority for Expenditures ("AFE") dated May 20, 2021.
- Kathy Kregor Fed Com #114H: to be drilled from a legal location with a proposed surface hole location in the SE/4SE/4 of Section 14-24S-28E and a proposed bottom hole location in the SE/4SE/4 of Section 18-24S-29E. The Well will have a targeted interval within the Bone Spring formation and will be drilled horizontally in the Bone Spring (~7,300' TVD) to a Measured Depth of approximately 17,550'.

MRC reserves the right to modify the locations and drilling plans described above in order to address topography, cultural or environmental concerns, among other reasons. MRC will advise you of any such modifications.

Devon Energy Production Company, LP will own an approximate 0.01566627 working interest in each Well, subject to title verification.

MRC requests that you indicate your election to participate in the drilling and completion of the Wells in the space provided below, sign and return one (1) copy of this letter to the undersigned.

MRC is proposing to drill the Wells under the terms of the modified 1989 AAPL form of Operating Agreement dated June 1, 2021, by and between Matador Production Company, as Operator and MRC Permian Company et al as Non-Operators covering the S/2 of Section 13, Township 24 South, Range 28 East and the S/2 of Section 18, Township 24 South, Range 29 East, Eddy County, New Mexico, being 640.75 acres, more or less, and has the following general provisions:

- 100/300/300 Non-consenting penalty
- \$8,000/\$800 Drilling and Producing rate
- Matador Production Company named as Operator

If your election is to participate in the drilling and completion of the Wells, please sign and return a copy of the enclosed AFE(s) within thirty (30) days of receipt of this notice. Additionally, if your election is to participate, please accept this letter as an invoice notice and request for payment. Please remit payment for your proportionate share of costs to Matador Production Company on or before thirty (30) days after receipt of this estimate and invoice. Please be aware that the enclosed AFE(s) are only an estimate of costs to be incurred and by electing to participate in the Wells, each working interest owner shall be responsible for its proportionate share of all costs incurred.

Thank you for your consideration of this proposal. Please contact me if you have any questions.

Sincerely,

MRC PERMIAN COMPANY

Mare Bullette

## MATADOR PRODUCTION COMPANY

COLN CENTRE • 5400 LBJ FREEWAY • SUITE 1500 • DALLAS, TEXAS 75240

			371-5200 • Fax (972) 371-5			
0.455	Ma 00 - 000 -		ND AUTHORIZATION FOR	AFE NO.:	50	0001.673.01.001
DATE: WELL NAME:	May 20, 2021 Dr Ellis 113H			FIELD:		
OCATION:		S-28E & 18-24S-29E		MD/TVD:	/ <del></del>	17550'/7300'
COUNTY/STATE:	Eddy, NM			LATERAL LENGTH:		10,000
MRC WI:						
GEOLOGIC TARGET:	First Bone Sp	ring Sand				
REMARKS:	Drill and comp	plete a horizontal 2 mile long First	Bone Spring sand targe	at with about 46 frac sta	ges	
		DRILLING	COMPLETION	PRODUCTION COSTS	FACILITY COSTS	TOTAL
INTANGIBLE Land / Legal / Regulatory	COSTS	COSTS \$ 58,000	COSTS	\$ 50,000	\$ 10,000	\$ 118,000
Location, Surveys & Dam	ages	123,333	13,000	25,000	25,000	186,333 579,325
Drilling		579,325 180,000				180,000
Cementing & Float Equip Logging / Formation Eval		100,000	3,000	3,000		6,000
Flowback - Labor				24,000		24,000 131,000
Flowback - Surface Renta Flowback - Rental Living		( <del></del>		131,000		-
Mud Logging	Quartors	9,375				9,375
Mud Circulation System		41,675 65,000	49,000	10,000		124,000
Mud & Chemicals Mud / Wastewater Dispor	ial	105,000	49,000	7,500		112,500
Freight / Transportation		12,750	26,700	6,400	12,600	39,450 199,900
Rig Supervision / Engine	ering	87,400 73,700	91,500	8,400	12,000	73,700
Drill Bits Fuel & Power		97,200	352,098			449,298
Water		35,000 11,500	577,500	3,000	· ·	615,500 11,500
Drig & Completion Overf Plugging & Abandonmer		11,500	<u>-</u>			•
Directional Drilling, Surv	eys	183,306		0.000		183,306 127,600
Completion Unit, Swab,			118,000 178,609	9,600		185,609
Perforating, Wireline, Sil High Pressure Pump Tru			61,875	8,000		69,875
Stimulation		9T.	1,645,076	100,000		1,645,076 115,500
Stimulation Flowback & Insurance	Disp	31,590	15,500	100,000		31,590
Labor		125,500	59,750	10,000	·	195,250 394,248
Rental - Surface Equipm		54,260 165,875	329,988 86,000	10,000		253,875
Rental - Downhole Equip Rental - Living Quarters	oment	40,890	39,333			80,223
Contingency		63,072	200,185	40,100	-	303,357 21,726
MaxCom		21,726	3,847,113	448,600	47,500	6,508,790
	TOTAL INTA	NGIBLES > 2,165,477 DRILLING	COMPLETION	PRODUCTION		TOTAL
TANGIBL	E COSTS	COSTS	COSTS	COSTS	FACILITY COSTS	COSTS
Surface Casing		100,679	\$	\$	<u> </u>	100,679
Intermediate Casing Drilling Liner		100,675				
Production Casing		359,327				359,327
Production Liner				86,000		56,000
Tubing Welihead		72,250		25,000		97,250
Packers, Liner Hangers			58,989	6,000	50,000	54,989 50,000
Tanks Production Vessels					135,000	135,000
Flow Lines					100,000	100,000
Rod string		<del></del>		20,000		20,000
Artificial Lift Equipment Compressor	•				40,000	40,000
Installation Costs				5,000	75,000 25,000	75,000 30,000
Surface Pumps Non-controllable Surface				5,000	- 10,000	
Non-controllable Down						
Downhole Pumps	CONTRACT			11.000	75,000	86,000
Measurement & Meter I Gas Conditioning / Deh				11,000		
Interconnecting Facility	Piping			·	80,000	80,000
Gathering / Bulk Lines				2,000	<del></del>	2,000
Valves, Dumps, Contro Tank / Facility Contains				-	10,000	10,000
Flare Stack					20,000 50,000	50,000
Electrical / Grounding Communications / SCA	DA			12,000		12,000
Instrumentation / Safet	у				42,000	42,000 1,455,038
		ANGIBLES > 547,048	58,989	147,000 595,600	702,000 749,600	7,963,828
	TOTA	AL COSTS > 2,712,526	3,908,102	095,600	748,000	. 1000,020
REPARED BY MATADO	R PRODUCTIO	N COMPANY:				
Drilling Eng	inear. Blake Hen	mes Team Lead - WTX	UNM WTZ			
Completions Eng		uni	WTE			
Production Eng	Ineer: Kyle Chrl	sty				
ATADOR RESOURCES	COMPANY API	PROVAL:				
Executive VP, COC				EVP COO- Dril	ling, Completion and Produc	tion
EVECTORS AL' COC	DEL					BG
Executive VP,	Legal	SVP Geosc				
	CA		NLF			
Pre	sident					
ON OPERATING PART	NER APPROVA	L:				· ID:
Company I	Name:		Working Interest (%):		Ta:	(ID:
Sign	ed by:		Date:			
Oigi						No (mark one)
	Title:		Approval:	Yes	17	(iller old)

AFE - Version 3

## **MATADOR PRODUCTION COMPANY**

ONE LINCOLN CENTRE • 5400 LBJ FREEWAY • SUITE 1500 • DALLAS, TEXAS 75240
Phone (972) 371-5200 • Fax (972) 371-5201

			•			
ESTIMATE	OF	CO	STS	AND	AUTHORIZATION FOR	EXPENDITURE

DATE:	May 20, 2021	AFE NO.:	7
WELL NAME:	Dr Ellis 123H	FIELD:	<u> </u>
LOCATION:	Section 13-24S-28E & 18-24S-29E	MD/TVD:	18400'/8200'
COUNTY/STATE:	Eddy, NM	LATERAL LENGTH:	10,000
MRC WI:			
GEOLOGIC TARGET:	Second Bone Spring Sand		
REMARKS:	Drill and complete a horizontal 2 mile long Second B	one Spring sand target with about 46 frac stages	

INTANGIBLE COSTS	DRILLING COSTS	COMPLETION	PRODUCTION COSTS	FACILITY COSTS	TOTAL COSTS
and / Legal / Regulatory \$	58,000	\$	\$ 50,000	\$ 10,000 \$	118,000
ocation, Surveys & Damages	123,333	13,000	25,000	25,000	166,33
Prilling	608,931				608,93
ementing & Float Equip	180,000				180,00
ogging / Formation Evaluation	100,000	3,000	3,000		6,00
		0,000	24,000		24,00
lowback - Labor			131,000		131,00
lowback - Surface Rentals			131,000		101,00
lowback - Rental Living Quarters					9.37
lud Logging	9,375				
lud Circulation System	41,675				41,87
lud & Chemicals	65,000	49,000	10,000		124,00
flud / Wastewater Disposal	105,000	-	7,500	•	112,50
reight / Transportation	12,750	26,700		-	39,45
lig Supervision / Engineering	87,400	91,500	8,400	12,600	199,90
orill Bits	73,700		<del></del>		73,70
uel & Power	97,200	352,098			449,29
	35,000	577,500	3,000		615,50
Vater		311,000	0,000	<del></del>	11,50
orig & Completion Overhead	11,500			<u>-</u> _	11,50
lugging & Abandonment	*				188,71
irectional Drilling, Surveys	188,712				
completion Unit, Swab, CTU	-	118,000	9,600		127,6
erforating, Wireline, Slickline		178,609	7,000		185,60
ligh Pressure Pump Truck		61,875	000,8		69,8
Stimulation		1,687,902			1,667,90
Mimulation Flowback & Disp		15,500	100,000		115,5
neurance	33,120	10,000	1,100	-	33,1
	125,500	59,750	10,000		195,2
abor		329,988	10,000		394.2
lental - Surface Equipment	54,260			<del></del>	253,8
Rental - Downhole Equipment	165,875	88,000	2,000		80.2
Rental - Living Quarters	40,890	39,333	-		
Contingency	64,168	200,185	40,100	-	304,4
MaxCom	21,726				21,7
TOTAL INTANGIBLES >	2,203,115	3,869,939	448,600	47,600	6,569,2
	DRILLING	COMPLETION	PRODUCTION		TOTAL
		COMPLETION			
TANGIBLE COSTS	COSTS	COSTS	COSTS	FACILITY COSTS	COSTS
				FACILITY COSTS	COSTS
Surface Casing \$	COSTS			FACILITY COSTS	COSTS
Surface Casing \$ intermediate Casing	COSTS 14,792			FACILITY COSTS	14,7: 100,6
Surface Casing \$ intermediate Casing Drilling Liner	14,792 100,679			FACILITY COSTS	14,7 100,6
Surface Casing \$ intermediate Casing Drilling Liner Production Casing	14,792 100,679 - 376,004			FACILITY COSTS	14,7 100,6
Surface Casing \$ ntermediate Casing Drilling Liner Production Casing Production Liner	14,792 100,679		COSTS	FACILITY COSTS	14,71 100,6
Surface Casing \$ ntermediate Casing Prilling Liner Production Casing Production Liner Tubing	14,792 100,679 376,004		COSTS \$	\$ \$	COSTS 14,7 100,6 376,0
Surface Casing \$ ntermediate Casing Profuling Liner Production Casing Production Liner Fulling Medition Notified Without State Sta	14,792 100,679 - 376,004	COSTS \$	67,650 25,000	\$ \$	COSTS 14,7 100,6 376,0 67,8 97,2
Surface Casing  Intermediate Casing  Production Casing  Production Liner  Fubing  Wellhead  Packers, Liner Hangers	14,792 100,679 376,004		COSTS \$	\$\$	COSTS 14,7 100,6 376,0 67,8 97,2 64,9
Surface Casing  Intermediate Casing  Production Casing  Production Liner  Fubing  Wellhead  Packers, Liner Hangers	14,792 100,679 376,004	COSTS \$	67,650 25,000	50,000	COSTS 14,7 100.6 376,0 67,8 97,2 64,9
Surface Casing  stermediate Casing  Profiling Liner  Production Casing  Production Liner  Usbing  Wellhead  Packers, Liner Hangers  Panks	COSTS 14,792 100,679 376,004 72,250	COSTS \$	67,650 25,000	50,000	COSTS 14,7 100,6 376,0 67,6 97,2 64,8 50,0
Surface Casing  Thermediate Casing  Production Casing  Production Liner  Tubing  Veilinead  Packers, Liner Hangers  Production Vessels	COSTS 14,792 100,679 376,004 72,250	COSTS \$	67,650 25,000	50,000	COSTS 14,7 100,6 376,0 67,6 97,2 64,8 50,0
surface Casing stermediate Casing rifilling Liner roduction Casing roduction Liner ubing Veilihead Zeckers, Liner Hangers Zeckers, Liner Hangers Zenkus Liner Hangers Liner Liner Liner Hangers Liner Hangers	COSTS 14,792 100,679 376,004 72,250	COSTS \$	67,650 25,000	50,000	COSTS 14,7 100,6 376,0 67,6 97,2 64,6 50,0 135,0 100,0
surface Casing  thermediate Casing  Production Casing  Production Liner  Publing  Wellhead  Packers, Liner Hangers  Fanks  Production Vessels  Flow Lines  Tool string	COSTS 14,792 150,679 376,004 	COSTS \$	67,650 25,000	50,000	COSTS 14,7 100,6 376,0 67,6 97,2 64,6 50,0 135,0 100,0
surface Casing termediate Casing prilling Liner Production Casing Production Liner ubing Velihead Packers, Liner Hangers anks Production Vessels Flow Lines God string Verificial Lift Equipment	COSTS 14,792 100,679 376,004 72,250	COSTS \$	67,650 25,000 9,000	50,000	COSIS 14,7 100,6 376,0 67,8 97,8 94,9 50,0 135,0 100,0
surface Casing termediate Casing production Casing production Casing production Liner ubling Velihead Seckers, Liner Hangers ranks Production Vessels Flow Lines Seckers String Artificial Litt Equipment Compressor	COSTS 14,792 100,679 376,004 72,250	COSTS \$	67,650 25,000 9,000	\$0,000 135,000 100,000	COSTS 14,7 100,6 376,0 376,0 67,8 67,8 65,0 100,0 20,0 40,0
surface Casing termediate Casing Production Casing Production Liner Usbing Weilhead Seakers, Liner Hangers Fanks Production Vessels Flow Lines God string Artificial Lift Equipment Compressor Installation Costs	COSTS 14,792 100,679 376,004 72,250	COSTS \$	67,650 25,000 6,000	50,000 135,000 100,000 40,000 75,000	COSTS 14,7 100.6 376,0 376,0 67,8 67,8 64,9 100,0 100,0 100,0 20,0 40,0 75,2
Surface Casing  terminate Casing  prilling Liner  production Casing  production Liner  fubling  Volithead  Production Liner  Forout of the Casing  Production Vessels  Flow Lines  Rod string  Artificial Lift Equipment  Compressor  netalisation Costs  Surface Pumps	COSTS 14,792 100,679 376,004 72,250	COSTS \$	67,650 25,000 6,000 20,000	\$0,000 135,000 100,000	COSTS 114,7 100,6 376,0 376,0 67,8 67,8 64,9 50,0 100,6 40,0 75,6 30,0
surface Casing termediate Casing rivilling Liner roduction Casing roduction Liner ubling Veilhead Peckers, Liner Hangers anks roduction Vessels ione Lines dod string rufficial Lift Equipment Compressor natallation Costs Son-controllable Surface	COSTS 14,792 100,679 376,004 72,250	COSTS \$	67,650 25,000 6,000 20,000	50,000 135,000 100,000 40,000 75,000	COSTS 14,7 100,6 376,0 376,0 67,6 67,6 67,6 50,0 135,0 100,0 20,0 40,0 75,1 30,0
surface Casing termediate Casing rivilling Liner Production Casing roduction Liner violing Velihead vackers, Liner Hangers ranks Production Vessels riow Lines Void string Artificial Lift Equipment Compressor restallation Costs Surface Pumps Von-controllable Surface Von-controllable Downhole	COSTS 14,792 100,679 376,004 72,250	COSTS \$	67,650 25,000 6,000 20,000	50,000 135,000 100,000 40,000 75,000	COSTS 14,7 100,6 376,0 376,0 67,6 67,6 67,6 50,0 135,0 100,0 20,0 40,0 75,1 30,0
surface Casing termediate Casing rivilling Liner Production Casing roduction Liner violing Velihead vackers, Liner Hangers ranks Production Vessels riow Lines Void string Artificial Lift Equipment Compressor restallation Costs Surface Pumps Von-controllable Surface Von-controllable Downhole	COSTS 14,792 100,679 376,004 72,250	COSTS \$	67,650 25,000 6,000 20,000	\$0,000 135,000 100,000 40,000 75,000 25,000	COSTS 14,7 100.6 376,0 67,6 67,6 67,6 67,6 135,6 100,0 20,0 40,0 75,0 30,0
surface Casing termediate Casing rivilling Liner roduction Casing roduction Liner ubling Vollhead Velkhead Velkhead Velkhead Volled Velkhead Velkhe	COSTS 14,792 100,679 376,004 72,250	COSTS \$	67,650 25,000 6,000 20,000	50,000 135,000 100,000 40,000 75,000	COSTS 14,7 100.6 376,0 67,6 67,6 67,6 67,6 135,6 100,0 20,0 40,0 75,0 30,0
surface Casing thermediate Casing prilling Liner production Casing production Liner lubing Veilhead Packers, Liner Hangers Panks Production Vessels Took Lines God string Artificial Lift Equipment Compressor Installation Costs Surface Pumps Non-controllable Surface Non-controllable Downhole Downhole Pumps Measurement & Meter Installation	COSTS 14,792 100,679 376,004 72,250	COSTS \$	67,650 25,000 6,000 20,000	\$0,000 135,000 100,000 40,000 75,000 25,000	COSTS 114,7 100,6 376,0 376,0 67,8 67,8 64,9 50,0 103,5,6 100,0 20,0 40,0 75,0 30,0
Surface Casing furface Casing prilling Liner production Casing production Casing production Liner fubling Volihead  Volihead  Production Vessels P	COSTS 14,792 100,679 376,004 72,250	COSTS \$	67,650 25,000 6,000 20,000	50,000 135,000 100,000 40,000 75,000 25,000	COSTS 114,7 100,6 376,0 376,0 67,8 67,8 64,9 50,0 103,5,6 100,0 20,0 40,0 75,0 30,0
Surface Casing thermediate Casing profilling Liner Production Casing Production Liner Publing Veilihead Ve	COSTS 14,792 100,679 376,004 72,250	COSTS \$	\$ 67,650 25,000 6,000  20,000	\$0,000 135,000 100,000 40,000 75,000 25,000	COSTS 14,7 100,6 376,0 376,0 67,8 67,7 64,6 50,0 135,5 100,0 20,0 40,0 75,0 30,0
surface Casing thermediate Casing Production Casing Production Liner Production Liner Publing Veilhead Packers, Liner Hangers Panks Production Vessels Flow Lines Tool string Partificial Lift Equipment Compressor Installation Costs Surface Pumps Non-controllable Surface Non-controllable Surface Non-controllable Downhole Downhole Pumps Measurement & Meter Installation Sas Conditioning / Dehydration Interconnecting Facility Piping Gethering / Buik Lines Gethering / Buik Lines	COSTS 14,792 100,679 376,004 72,250	COSTS \$	\$ 67,650 25,000 6,000	\$0,000 135,000 100,000 40,000 75,000 25,000	COSTS 14,2 100.6 376,0 67,6 67,7 64,6 50,0 135,0 100,0 20,0 40,0 75,1 30,0 66,6
Surface Casing horized to Casing porting Liner production Casing production Liner Tubing Neithead Porduction Vessels Flow Lines Rod string Artificial Lift Equipment Compressor nestalistion Costs Surface Pumps Non-controllable Surface Non-controllable Downhole Downhole Pumps Measurement & Meter Installation Gas Conditioning / Dehydration Interconnecting Facility Piping Gethering / Builx Lines Valves, Dumps, Controllers	COSTS 14,792 100,679 376,004 72,250	COSTS \$	20,000 20,000 20,000 20,000 20,000 20,000	\$0,000 135,000 100,000 40,000 75,000 25,000 75,000	COSTS 14,7 100,6 376,0 376,0 67,8 67,8 64,8 50,0 100,0 20,0 40,0 75,0 30,0 86,0
Surface Casing horized to Casing porting Liner production Casing production Liner Tubing Neithead Porduction Vessels Flow Lines Rod string Artificial Lift Equipment Compressor nestalistion Costs Surface Pumps Non-controllable Surface Non-controllable Downhole Downhole Pumps Measurement & Meter Installation Gas Conditioning / Dehydration Interconnecting Facility Piping Gethering / Builx Lines Valves, Dumps, Controllers	COSTS 14,792 100,679 376,004 72,250	COSTS \$	67,659 67,659 25,000 6,000 	50,000 135,000 100,000 40,000 75,000 25,000 	COSTS 14,2 100.6 376,0 67,6 67,6 67,6 67,6 135,0 100,0 20,0 40,0 75,0 30,0 86,1 60,0
Surface Casing Termidist Casing Prilling Liner Production Casing Production Casing Production Liner Publing Welthead Packers, Liner Hangers Fanks Production Vessels Flow Lines Rod string Artificial Lift Equipment Compressor Installation Coste Surface Pumps Non-controllable Surface Non-controllable Surface Non-controllable Downhole Downhole Pumps Measurement & Meter Installation Gas Conditioning / Dehydration Interconnecting Facility Piping Gethering / Buik Lines Valves, Dumps, Controllers Tank / Facility Containment	COSTS 14,792 100,679 376,004 72,250	COSTS \$	\$ 67,650 25,000 6,000	50,000 135,000 100,000 40,000 75,000 25,000 	COSTS 14,2 100.6 376,0 67,6 67,7 64,6 50,0 100,6 20,0 40,0 75,0 30,6 86,0
Surface Casing  Terminist Casing  Portiting Liner  Production Casing  Production Casing  Production Liner  Fubling  Wellhead  Packers, Liner Hangers  Fanks  Production Vessels  Flow Lines  Rod string  Artificial Lift Equipment  Compressor  Installation Costs  Surface Pumps  Non-controllable Downhole  Downhole Pumps  Measurement & Meter Installation  Gas Conditioning / Dehydration  Interconnecting Facility Piping  Cethering / Bulk Lines  Valves, Dumps, Controllers  Tank / Facility Containment  Flarer Stack	COSTS 14,792 100,679 376,004 72,250	COSTS \$	67,650 25,000 6,000 20,000 5,000	50,000 135,000 100,000 40,000 75,000 25,000 	COSTS 14,7 100,6 376,0 376,0 67,6 97,2 64,9 50,0 135,5 100,6 40,6 75,1 30,0 86,1 80,0 20,0 20,0 20,0 50,0 50,0 50,0 50,0 5
Surface Casing  ntermediate Casing  Production Casing  Production Liner  Production Vessels  Flow Lines  Rod string  Artificial Litt Equipment  Compressor  Installation Costs  Surface Pumps  Non-controllable Surface  Non-controllable Downhole  Downhole Pumps  Measurement & Meter Installation  Gas Conditioning / Dehydration  Interconnecting Facility Piping  Gathering / Buik Lines  Valves, Dumps, Controllers  Tank / Facility Containment  Flare Stack  Electrical / Grounding	COSTS 14,792 100,679 376,004 72,250	COSTS \$	\$ 67,650 25,000 6,000	50,000 135,000 100,000 40,000 75,000 25,000 	COSTS 14,7 100.6 376,0 67,8 69,9 69,9 60,0 133,0 100,0 40,0 75,0 30,0 86,0 60,0 100,
Surface Casing  Intermediate Casing  Production Casing  Production Liner  Production Liner  Tubing  Weithead  Packers, Liner Hangers  Tanks  Production Vessels  Flow Lines  Rod string  Artificial Lift Equipment  Compressor  Installation Costs  Surface Pumps  Non-controllable Surface  Non-controllable Surface  Non-controllable Downhole  Downhole Pumps  Measurement & Meter Installation  Gas Conditioning / Dehydration  Interconnecting Facility Piping  Gathering / Buik Lines  Valves, Dumps, Controllers  Tank / Facility Containment  Flare Stack  Electrical / Grounding  Communications / SCADA	COSTS 14,792 100,679 376,004 72,250	COSTS \$	67,650 25,000 6,000 20,000 5,000	50,000 135,000 100,000 40,000 75,000 25,000 	COSTS
Surface Casing Intermediate Casing Ortilling Liner Production Casing Production Liner Tubing Weilhead Packers, Liner Hangers Tanks Production Vessels Flow Lines Rod string Artificial Lift Equipment Compressor Installation Costs Surface Pumps Non-controllable Surface Non-controllable Downhole Downhole Pumps Measurement & Meter Installation Gas Conditioning / Dehydration Interconnecting Facility Piping Gathering / Buis Lines Valves, Dumps, Controllers Tank / Facility Containment Flare Stack Electrical / Grounding	COSTS 14,792 100,679 100,679 376,004 100,679 1	COSTS \$	67,650 25,000 6,000 20,000 5,000	50,000 135,000 100,000 40,000 75,000 25,000 	COSTS 14,77 100,6 376,0 67,8,8 67,2 64,9 50,0 135,0 100,0 40,0 75,0 68,0 100,0 20,0 20,0 20,0 10,0 10,0 10,0 1

161001	AND STREET STREET	0.000	
PREPARED BY MATADOR PR	ODUCTION COMPA	NY:	
Drilling Engineer: Completions Engineer: Production Engineer:	Blake Hermes Gerrett Hunt Kyle Christy	Team Lead - WTX/NM WTE	
MATADOR RESOURCES COM	PANY APPROVAL:		
Executive VP, COO/CFO	DEL		EVP COO- Drilling, Completion and ProductionBG
Execulive VP, Legal		SVP Geoscience	

ny Name:	Working Interest (%):	Tax ID:
	7.0	
igned by:	Date:	
Title:	Approval: Yes	

President \_\_\_\_\_

## MATADOR PRODUCTION COMPANY

ONE LINCOLN CENTRE • 5400 LBJ FREEWAY • SUITE 1500 • DALLAS, TEXAS 75240

			Phone (972) 3 ESTIMATE OF COSTS AN	71-5200 • Fax (972) 371-52 D AUTHORIZATION FOR				
DATE;	May	20, 2021			AFE NO.:	5	00001.675.01.001	
WELL NAME:		y Kregor Fed Con	114H		FIELD:	-	A REPORTED TO	
LOCATION:		on 13-24S-28E &					17550'/7300'	
COUNTY/STATE:	Eddy	, NM			LATERAL LENGTH:	10-	10,000	
MRC WI:		Rose Parks - 6						
GEOLOGIC TARGET: REMARKS:	Drill :	Bone Spring San and complete a h	d orizontal 2 mile long First	Bone Spring sand large	t with about 46 frac sta	ges		
	_		DRILLING	COMPLETION	PRODUCTION		TOTAL	
INTANGIBL		2	COSTS 58,000	COSTS	COSTS 50,000	FACILITY COSTS \$ 10,000	COSTS \$ 118,000	
Land / Legal / Regulatory Location, Surveys & Dan		8	123,333	13,000	25,000	25,000	186,333	
Drilling	-		579,325				579,325 180,000	
Cementing & Float Equip			180,000	3,000	3,000		6,000	
Logging / Formation Eve Flowback - Labor	пивпол				24,000		24,000	
Flowback - Surface Rent					138,333		138,333	
Flowback - Rental Living Mud Logging	g Quarters	•	9,375		-		9,375	
Mud Circulation System			41,675		10,000		41,675 124,000	
Mud & Chemicale			65,000	49,000	7,500		112,500	
Mud / Wastewater Dispo Freight / Transportation			12,750	26,700		3 *0	39,450	
Rig Supervision / Engine			87,400	91,500	8,400	12,600	199,900 73,700	
Drill Bits			73,700 97,200	352,098		-	449,298	
Fuel & Power Water			35,000	577,500	3,000		615,500 11,500	
Drig & Completion Over			11,500				11,500	
Plugging & Abandonme Directional Drilling, Sur			183,306				183,306	
Completion Unit, Swab,				118,000	9,600		127,600	
Perforating, Wireline, SI	lickline		====	178,609 61,875	7,000		69,875	
High Pressure Pump To Stimulation	uck		<del></del>	1,845,076			1,645,078	
Stimulation Flowback &	Disp			15,500	100,000		115,500 31,590	
Insurance			31,690 125,500	59,750	10,000		195,250	
Labor Rental - Surface Equips	nent		54,260	329,988	10,000		394,248	
Rental - Downhole Equi			165,875	88,000	2,000		253,875 80,223	
Rental - Living Quarters			40,890 63,072	39,333	40,833		304,091	
Contingency MaxCom			21,726	200,100			21,726	
A117.00 (A117.00 A117.00 A117.	TO	TAL INTANGIBLES	> 2,165,477	3,847,113	456,667	47,600	6,516,857	
			DRILLING	COMPLETION	PRODUCTION	FACILITY COSTS	COSTS	
Surface Casing	E COSTS	i)	\$ 14,792	\$	\$	\$	5 14,792	
Intermediate Casing			100,679				100,679	
Drilling Liner			359,327				359,327	
Production Casing Production Liner			130,001				00.000	
Tubing			#2.252		66,000 25,000		66,000 97,250	
Wellhead Baskers Liner Hanners			72,250	58,989	6,000		64,989	
Packers, Liner Hangers Tanks	•					50,000	50,000 135,000	
Production Vessels						135,000	100,000	
Flow Lines Rod string						.185058		
Artificial Lift Equipmen	ıt				20,000	40,000	20,000 40,000	
Compressor			-			75,000	75,000	
Installation Costs Surface Pumps			S		5,000	25,000	30,000	
Non-controllable Surfa					2	3.	<del></del>	
Non-controllable Down	nhole				<del></del>			
Downhole Pumps Measurement & Meter	Installatio	ın	-		11,000	75,000	86,000	
Gas Conditioning / Del	hydration					80,000	80,000	
Interconnecting Facilit					<del></del>	80,000	· · · · · · · · · · · · · · · · · · ·	
Gathering / Bulk Lines Valves, Dumps, Contro					2,000	40,000	2,000	
Tenk / Facility Contain						10,000	20,000	
Flare Stack Electrical / Grounding						50,000	50,000	
Communications / SC					12,000	42,000	12,000	
Instrumentation / Safe		TOTAL TANGEN	S > 547,048	55,989	147,000	702,000	1,455,038	
	_	TOTAL TANGIBLE		3,906,102	603,667	749,600	7,971,894	
	<u>decem</u>			4,000,100				
REPARED BY MATAD	OR PRO	DUCTION COMP	ANY:					
Ortling En	gineer:	Blake Hermes	Team Lead - WTX	INM LUTE				
Completions En		Garrett Hunt		WTE				
Production En	gineer:	Kyle Christy						
MATADOR RESOURCE	S COMP	ANY APPROVAL						
WILLIAM CO.					E/0.000 E-1	ling, Completion and Produ	uction	
Executive VP, CO	O/CFO_	DEL			EAL COO- DU	ang, Completion and Proof	BG	
Franchis to	land	UEL	SVP Geosci	ence				
Executive VP	, Legal	CA	SAL OROSCI	NLF				
Pro	esident							
		MVH						
HOM OREGATING ST	THER	DDOVAL -						
NON OPERATING PAR	INER AF	PROVAL:		144 17 1		τ.	av ID:	
Company	Name:			Working Interest (%):		18	ax ID:	
Sim	ned by:			Date:				
Sig	-				Vac		No (mark one)	
	Title: _			Approval:	Yes	and the second		
				was a second of APP and the Advanced of the Aries	or other the east than bear committed by boots	many this ATE, the Participant agrees to year the	CONTRACTOR STATE OF SURLISH SHAPE STATE STATE STATE AND A PARTY.	

# **EXHIBIT C-6**

## Summary of Communications (Dr. Ellis/Kathy Kregor Fed Com)

### 1. Tundra AD3 LP

In addition to sending well proposals, Matador has had discussions with Tundra AD3 LP regarding their interest and continue to discuss voluntary joinder.

## 2. OXY USA WTP, LP

In addition to sending well proposals, Matador has had discussions with OXY USA WTP, LP regarding their interest and continue to discuss voluntary joinder.

## 3. Devon Energy Production Company, LP

In addition to sending well proposals, Matador has had a discussion with Devon Energy Production Company, LP regarding the well proposals and continue to discuss voluntary joinder.

### 4. Chevron U.S.A., Inc.

In addition to sending well proposals, Matador has had discussions with Chevron U.S.A., Inc. regarding their interest and continue to discuss voluntary joinder.

## 5. Justin Nine and wife, Sara Nine

In addition to sending well proposals, Matador has reached out to have discussions with Justin and Sara Nine regarding their interest but have not been able to make contact.

#### 6. Lois M. Durland

Sent well proposals for Lois M. Durland but came back as undelivered. Unable to locate another form of contact for this individual.

### 7. Sidney M. Coryell, Jr.

Sent well proposals for Sidney M. Coryell, Jr. but came back as undelivered. Unable to locate another form of contact for this individual.

### 8. Robert Dean Richardson

Sent well proposals for Robert Dean Richardson but came back as undelivered. Unable to locate another form of contact for this individual.

### 9. Linda Sue Richardson

Sent well proposals to Linda Sue Richardson, received signed Green Card that this was received. Unable to locate another form of contact for this individual.

## 10. Kristi Jones, Trustee of Evalyn Swearingen Testamentary Trust

Sent well proposals to Kristi Jones, received signed Green Card that this was received. Unable to locate another form of contact for this individual.

BEFORE THE OIL CONSERVATION DIVISION
Santa Fe, New Mexico
Exhibit No. C6
Submitted by: Matador Production Company
Hearing Date: February 3, 2022
Case Nos. 22204-22205

## 11. Harry James Richardson

Sent well proposals for Harry James Richardson but came back as undelivered. Unable to locate another form of contact for this individual.

## 12. Gregory Collier

Sent well proposals to Gregory Collier, received signed Green Card that this was received. Unable to locate another form of contact for this individual.

## 13. James A. Collier, III

Sent well proposals to James A. Collier, III, received signed Green Card that this was received. Unable to locate another form of contact for this individual.

## 14. Craig Collins

Sent well proposals to Craig Collins, received signed Green Card that this was received. Unable to locate another form of contact for this individual.

#### 15. Dale M. Richardson

Sent well proposals for Dale M. Richardson but came back as undelivered. Unable to locate another form of contact for this individual.

# STATE OF NEW MEXICO DEPARTMENT OF ENERGY, MINERALS AND NATURAL RESOURCES OIL CONSERVATION DIVISION

APPLICATIONS OF MATADOR PRODUCTION COMPANY FOR COMPULSORY POOLING, EDDY COUNTY, NEW MEXICO.

CASE NOS. 22204 and 22205

## AFFIDAVIT OF DANIEL BRUGIONI

Daniel Brugioni, of lawful age and being first duly sworn, declares as follows:

1. My name is Daniel Brugioni and I am employed by MRC Energy Company, an affiliate of Matador Production Company ("Matador"), as a Senior Geologist.

2. I have previously testified before the New Mexico Oil Conservation Division as an expert witness in petroleum geology. I am familiar with the applications filed by Matador in these consolidated cases and have conducted a geologic study of the lands in the subject area.

3. **Matador Exhibit D-1** is a locator map outlining the horizontal spacing units with a black box shaded in yellow, with the larger area identified in a red box.

4. The target interval for the initial wells in these proposed spacing units is: (i) the First Bone Spring sand of the Bone Spring formation for the Dr. Ellis #113H and Kathy Kregor #114H, and (ii) the Second Bone Spring sand of the Bone Spring formation for the Dr. Ellis #123H.

5. **Matador Exhibit D-2** is a subsea structure map that I prepared for the top of the Bone Spring formation. The contour interval is 50 feet. The structure map shows the Bone Spring formation gently dipping to the east. The structure appears consistent across the proposed spacing unit and I do not observe any faulting, pinch outs, or other geologic impediments to horizontal drilling.

6. Also included on Matador Exhibit D-2 is a line of cross section from A to A'.

BEFORE THE OIL CONSERVATION DIVISION
Santa Fe, New Mexico
Exhibit No. D
Submitted by: Matador Production
Company
Hearing Date: February 3, 2022

Case Nos. 22204-22205

- 7. **Matador Exhibit D-3** is a structural cross-section that I prepared displaying openhole logs run over the Bone Spring formation from the three representative wells denoted from A to A'. For each well in the cross-section, the following logs are included, when available: gamma ray, caliper, resistivity, and porosity. The proposed target interval of each of the respective proposed wells is labeled and marked with a yellow shaded area. The logs in the cross-section demonstrate that the targeted interval, within the Bone Spring formation, is consistent in thickness across the entirety of the proposed spacing unit.
- 8. Based on my geologic study of the area, I have not identified any geologic impediments to drilling horizontal wells within the Bone Spring formation in the area of the spacing units proposed in these cases.
- 9. In my opinion, each quarter-quarter section will be productive and contribute moreor-less equally to production from each respective horizontal spacing unit.
- 10. In my opinion, the laydown orientation of the proposed wells is appropriate because there is no preferred orientation when comparing a standup orientation to a laydown orientation in this area.
- 11. In my opinion, horizontal drilling will be the most efficient method to develop this acreage, to prevent the drilling of unnecessary wells, and to result in the greatest ultimate recovery.
- 12. Approving Matador's applications will be in the best interest of conservation, the prevention of waste, and protection of correlative rights.
- 13. **Matador Exhibits D-1 through D-3** were either prepared by me or compiled under my direction and supervision.

## FURTHER AFFIANT SAYETH NOT

DANIEL BRUGIONI

STATE OF TEXAS

COUNTY OF DONO

SUBSCRIBED and SWORN to before me this 13 st day of January 2022 by

Daniel Brugioni.

Annabel Inine

NOTARY PUBLIC

My Commission Expires:

10-23-2023

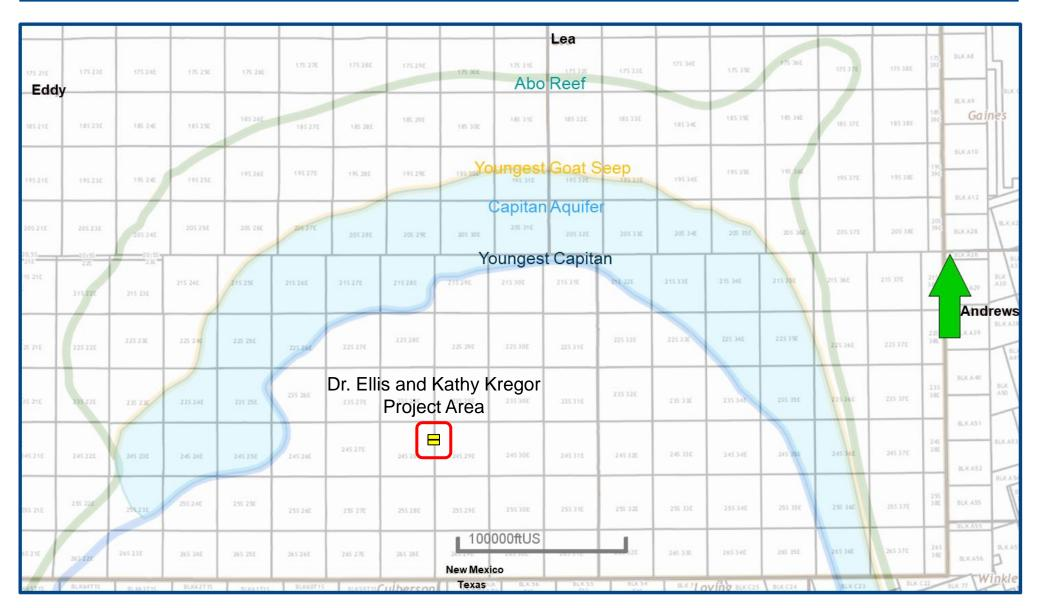
ANNABEL IRENE IRVINE
Notary Public, State of Texas
Comm. Expires 10-23-2023
Notary ID 132222806

Received by OCD: 1/31/2022 9:36:26 PM

# **Locator Map**

## **Exhibit D-1**

Page 53 of 72

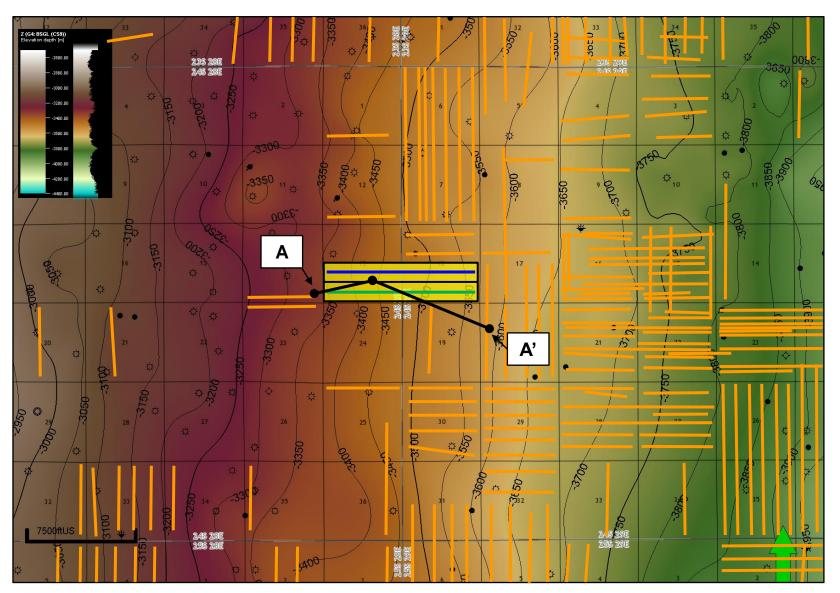


BEFORE THE OIL CONSERVATION DIVISION
Santa Fe, New Mexico
Exhibit No. D1

Submitted by: Matador Production Company
Hearing Date: February 3, 2022
Case Nos. 22204-22205



# Pierce Crossing; Bone Spring (50371) Exhibit D-2 Structure Map (Top Bone Spring Subsea) A – A' Reference Line



**Map Legend** 

Dr. Ellis Wells

**Kathy Kregor Well** 

**Bone Spring Wells** 

**Project Areas** 



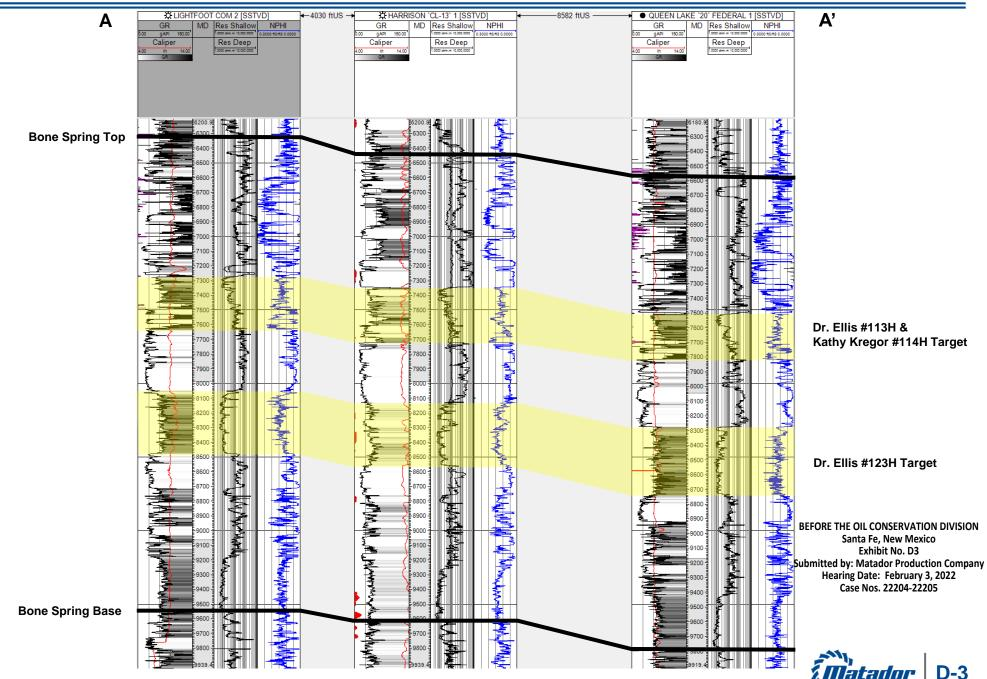
C. I. = 50'

BEFORE THE OIL CONSERVATION DIVISION Santa Fe, New Mexico
Exhibit No. D2

Submitted by: Matador Production Company Hearing Date: February 3, 2022 Case Nos. 22204-22205

# **Pierce Crossing; Bone Spring (50371)** Structural Cross-Section A - A'

## **Exhibit D-3**



# STATE OF NEW MEXICO DEPARTMENT OF ENERGY, MINERALS AND NATURAL RESOURCES OIL CONSERVATION DIVISION

APPLICATIONS OF MATADOR PRODUCTION COMPANY FOR COMPULSORY POOLING, EDDY COUNTY, NEW MEXICO.

**CASE NOS. 22204-22205** 

AF	FI	<u>Da</u>	$\mathbf{V}$	IT

STATE OF NEW MEXICO	)
	) ss.
COUNTY OF SANTA FE	)

Adam G. Rankin attorney in fact and authorized representative of Matador Production Company, the Applicant herein, being first duly sworn, upon oath, states that the above-referenced Applications have been provided under the notice letters and proof of receipts attached hereto.

Adam G. Rankin

SUBSCRIBED AND SWORN to before me this 31st day of January, 2022 by Adam G. Rankin.

My Commission Expires:

Nov. 12, 2023

OFFICIAL SEAL
Carla Garcia
NOTARY PUBLIC - STATE OF NEW MEXICO
My Commission Expires: Nov. 12, 2023

BEFORE THE OIL CONSERVATION DIVISION
Santa Fe, New Mexico
Exhibit No. E
Submitted by: Matador Production Company
Hearing Date: February 3, 2022
Case Nos. 22204-22205



Kaitlyn A. Luck Phone (505) 988-4421 kaluck@hollandhart.com

September 17, 2021

## <u>VIA CERTIFIED MAIL</u> CERTIFIED RECEIPT REQUESTED

TO: ALL INTEREST OWNERS SUBJECT TO POOLING PROCEEDINGS

Re: Application of Matador Production Company for compulsory pooling,

Eddy County, New Mexico. Dr. Ellis #113H, #123H wells

Ladies & Gentlemen:

This letter is to advise you that Matador Production Company has filed the enclosed application with the New Mexico Oil Conservation Division.

During the COVID-19 Public Health Emergency, state buildings are closed to the public and hearings will be conducted remotely. The hearing will be conducted on October 7, 2021 beginning at 8:15 a.m., until it is concluded. To participate in the electronic hearing, see the instructions posted on the OCD Hearings website: <a href="http://www.emnrd.state.nm.us/OCD/announcements.html">http://www.emnrd.state.nm.us/OCD/announcements.html</a>.

You are not required to attend this hearing, but as an owner of an interest that may be affected by this application, you may appear and present testimony. Failure to appear at that time and become a party of record will preclude you from challenging the matter at a later date. Parties appearing in cases are required by Division Rule 19.15.4.13.B to file a Pre-hearing Statement four business days in advance of a scheduled hearing. This statement must be filed online or in person at the Division's Santa Fe office and should include: the names of the parties and their attorneys; a concise statement of the case; the names of all witnesses the party will call to testify at the hearing; the approximate time the party will need to present its case; and identification of any procedural matters that are to be resolved prior to the hearing.

If you have any questions about this matter, please contact Hanna Bollenbach, at (972) 619-4341 or hanna.bollenbach@matadorresources.com.

Sincerely,

Kaitlyn A. Luck

ATTORNEY FOR MATADOR PRODUCTION COMPANY

T 505.988.4421 F 505.983.6043 110 North Guadalupe, Suite 1, Santa Fe, NM 87501-1849 Mail to: P.O. Box 2208, Santa Fe, NM 87504-2208 www.hollandhart.com

Alaska Colorado

Montana Nevada Utah
Washington, D.C.
Wyoming



Kaitlyn A. Luck Phone (505) 988-4421 kaluck@hollandhart.com

September 17, 2021

# VIA CERTIFIED MAIL CERTIFIED RECEIPT REQUESTED

TO: ALL INTEREST OWNERS SUBJECT TO POOLING PROCEEDINGS

Re: Application of Matador Production Company for compulsory pooling,

Eddy County, New Mexico.

Kathy Kregor Fed Com #114H well

Ladies & Gentlemen:

This letter is to advise you that Matador Production Company has filed the enclosed application with the New Mexico Oil Conservation Division.

During the COVID-19 Public Health Emergency, state buildings are closed to the public and hearings will be conducted remotely. The hearing will be conducted on October 7, 2021 beginning at 8:15 a.m., until it is concluded. To participate in the electronic hearing, see the instructions posted on the OCD Hearings website: <a href="http://www.emnrd.state.nm.us/OCD/announcements.html">http://www.emnrd.state.nm.us/OCD/announcements.html</a>.

You are not required to attend this hearing, but as an owner of an interest that may be affected by this application, you may appear and present testimony. Failure to appear at that time and become a party of record will preclude you from challenging the matter at a later date. Parties appearing in cases are required by Division Rule 19.15.4.13.B to file a Pre-hearing Statement four business days in advance of a scheduled hearing. This statement must be filed online or in person at the Division's Santa Fe office and should include: the names of the parties and their attorneys; a concise statement of the case; the names of all witnesses the party will call to testify at the hearing; the approximate time the party will need to present its case; and identification of any procedural matters that are to be resolved prior to the hearing.

If you have any questions about this matter, please contact Hanna Bollenbach, at (972) 619-4341 or hanna.bollenbach@matadorresources.com.

Sincerely,

Kaitlyn A. Luck

ATTORNEY FOR MATADOR PRODUCTION

**COMPANY** 

17293605 v1



Kaitlyn A. Luck Phone (505) 988-4421 kaluck@hollandhart.com

October 4, 2021

## <u>VIA CERTIFIED MAIL</u> CERTIFIED RECEIPT REQUESTED

TO: ALL INTEREST OWNERS SUBJECT TO POOLING PROCEEDINGS

Re: Application of Matador Production Company for compulsory pooling,

Eddy County, New Mexico. Dr. Ellis #113H, #123H wells

Ladies & Gentlemen:

This letter is to advise you that Matador Production Company has filed the enclosed application with the New Mexico Oil Conservation Division.

During the COVID-19 Public Health Emergency, state buildings are closed to the public and hearings will be conducted remotely. The hearing will be conducted on December 16, 2021 beginning at 8:15 a.m., until it is concluded. To participate in the electronic hearing, see the instructions posted on the OCD Hearings website: <a href="http://www.emnrd.state.nm.us/OCD/announcements.html">http://www.emnrd.state.nm.us/OCD/announcements.html</a>.

You are not required to attend this hearing, but as an owner of an interest that may be affected by this application, you may appear and present testimony. Failure to appear at that time and become a party of record will preclude you from challenging the matter at a later date. Parties appearing in cases are required by Division Rule 19.15.4.13.B to file a Pre-hearing Statement four business days in advance of a scheduled hearing. This statement must be filed online or in person at the Division's Santa Fe office and should include: the names of the parties and their attorneys; a concise statement of the case; the names of all witnesses the party will call to testify at the hearing; the approximate time the party will need to present its case; and identification of any procedural matters that are to be resolved prior to the hearing.

If you have any questions about this matter, please contact Hanna Bollenbach, at (972) 619-4341 or hanna.bollenbach@matadorresources.com.

Sincerely,

Kaitlyn A. Luck

ATTORNEY FOR MATADOR PRODUCTION

**COMPANY** 

## 71031 - Matador - Dr. Ellis Kregor Case Nos. 22204-22205 Postal Delivery Report

TrackingNo	ToName	DeliveryAddress	City	State	Zip	USPS_Status
						Your item was delivered at 9:29 am on October 1, 2021 in
9414811898765854917294	Chevron Advantage, Inc.	1400 Smith St	Houston	TX	77002-7327	HOUSTON, TX 77002.
						Your item has been delivered to an agent for final delivery
9414811898765854917201	OXY USA	5 Greenway Plz Ste 110	Houston	TX	77046-0521	in HOUSTON, TX 77046 on September 21, 2021 at 9:51 am.
						Your item was delivered at 11:55 am on September 22,
9414811898765854917225	Gahr Energy Company	PO Box 1889	Midland	TX	79702-1889	2021 in MIDLAND, TX 79701.
						Your item has been delivered to an agent for final delivery
9414811898765854917263	BucJag Investments, LLC	139 Sheridan Rd	Winnetka	IL	60093-1539	in WINNETKA, IL 60093 on September 21, 2021 at 2:16 pm.
						Your item was delivered to the front desk, reception area,
						or mail room at 3:24 pm on September 21, 2021 in HOBBS,
9414811898765854917256	Heidi C. Barton	2008 N Vega Ct	Hobbs	NM	88240-3446	NM 88240.
						Your item was delivered at 9:29 am on October 1, 2021 in
9414811898765854917218	Chevron U.S.A., Inc.	1400 Smith St	Houston	TX	77002-7327	HOUSTON, TX 77002.
						Your item was picked up at a postal facility at 12:19 pm on
9414811898765854918574	CRM 2018 LP	PO Box 51933	Midland	TX	79710-1933	September 21, 2021 in MIDLAND, TX 79705.
						Your item has been delivered to an agent for final delivery
9414811898765854918581	Justin Nine and wife, Sara Nine	1900 Larkspur Dr	Golden	СО	80401-9114	in GOLDEN, CO 80401 on September 29, 2021 at 2:27 pm.

Dr. Ellis Case No. 22204 Postal Delivery Report

TrackingNo	ToName	DeliveryAddress	City	State	Zip	USPS_Status
						Your item was delivered to an individual at the address at 5:04 pm on
9414811898765854917430	Xplor Resources, LLC	1104 North Shore Dr	Carlsbad	NM	88220-4638	September 21, 2021 in CARLSBAD, NM 88220.
						Your item was picked up at the post office at 8:49 am on September 22,
9414811898765854917485	Prospector, LLC	PO Box 429	Roswell	NM	88202-0429	2021 in ROSWELL, NM 88201.
						Your item was picked up at the post office at 8:49 am on September 22,
9414811898765854917447	Big Three Energy Group, LLC	PO Box 429	Roswell	NM	88202-0429	2021 in ROSWELL, NM 88201.
						Your item was picked up at the post office at 8:49 am on September 22,
9414811898765854917492	Featherstone Development Corporation	PO Box 429	Roswell	NM	88202-0429	2021 in ROSWELL, NM 88201.
						Your item was picked up at the post office at 10:37 am on September
9414811898765854917409	Ross Duncan Properties, LLC	PO Box 647	Artesia	NM	88211-0647	21, 2021 in ARTESIA, NM 88210.
						Your item has been delivered to an agent for final delivery in MIDLAND,
9414811898765854917423	Camarie Oil & Gas, LLC	2502 Camarie Ave	Midland	TX	79705-6309	TX 79705 on September 21, 2021 at 12:34 pm.
	TTCZ Properties, LLC c/o Wells Fargo, NA,					Your item was delivered to the front desk, reception area, or mail room
9414811898765854917461	ATTN Pedie Monta	201 Main St Ste 400	Fort Worth	TX	76102-3116	at 10:49 am on September 22, 2021 in FORT WORTH, TX 76102.
						Your item was delivered to an individual at the address at 12:43 pm on
9414811898765854917454	Cristobal Judah Blanco	6021 Anderson Ave SE Apt 27	Albuquerque	NM	87108-1788	September 21, 2021 in ALBUQUERQUE, NM 87108.
						Your item was picked up at the post office at 2:06 pm on September 22,
9414811898765854917515	Cogent Energy, Inc. Profit Sharing Plan	PO Box 8329	Horseshoe Bay	TX	78657-8329	2021 in HORSESHOE BAY, TX 78657.
						Your item was returned to the sender on September 29, 2021 at 3:31
						pm in SANTA FE, NM 87501 because the addressee moved and left no
9414811898765854917416	Raul Rojelio Blanco	2720 Central Ave SE Apt G413	Albuquerque	NM	87106-2862	forwarding address.



## **Shipment Confirmation Acceptance Notice**

Note to Mailer: The labels and volume associated to this form online, must match the labeled packages being presented to the USPS® employee with this form.

Shipment Date: 11/24/2021

Shipped From:

Name: HOLLAND & HART LLP (1)

Address: 110 N GUADALUPE ST # 1

City:\_SANTA FE

State:\_NM ZIP+4® \_87501

Type of Mail	Volume
Priority Mail Express®*	
Priority Mail®	0
First-Class Package Service®	
Returns	
International*	
Other	2
Total	2

<sup>\*</sup>Start time for products with service guarantees will begin when mail arrives at the local Post Office™ and items receive individual processing and acceptance scans.

## **B. USPS Action**

- Note to RSS Clerk:

  1. Home screen > Mailing/Shipping > More
- Select Shipment Confirm
   Scan or enter the barcode/label number from PS Form 5630
- 4. Confirm the volume count message by selecting Yes or No
- 5. Select Pay and End Visit to complete transaction

USPS EMPLOYEE: Please scan upon pickup or receipt of mail. Leave form with customer or in customer's mail receptacle.

**USPS SCAN AT ACCEPTANCE** 

9275 0901 1935 6200 0033 2740 26

UNITED STATES POSTAL SERVICE®	The state of the s
	N I a see a

eived	by OCD: 1/3	31/2022	<b>9:36:</b> ∺s ⊕ S	:26 <i>PM</i>			guilbnsh	Special l				Page 6
		_	SCRD Fee		легу	iled beto	intes Restri	nfirmatik	od erute	ngiS		
		-	SC Fee			noi	ismrifno	D aruten	bi8			
		-	RR Fee	.85	1.85		3diəəə5	Return				
		_	RD Fee		,	/	l Deliver	estricte	Я			
		-	ASRD Fee			Deliver	estricted	หลture R	giS IlubA	/		
		_	ASR /			ired	rre Redu	it Signati	lubA			
		OCD: 1/31/202	Due /									
		-	Insured Se Value Se									
	Affix Stamp Here (for additional copies of this receipt). Postmark with Date of Receipt.		Actual Value Insif Registered V									
	Affix Stamp Here (for additional copies of this recei Postmark with Date of Receipt.	-	Handling Charge	ən	sv ni 000	ver \$50,	o pus bə	Register	i - agna	d) gailb	Han	
	Affix Stamp Here (for additional copies Postmark with Date	-	(Extra Service) Fee	3.75	3.75							
	Affi (for <b>Pos</b>	-	Postage	0.73	0.73							
	□ Priority Mail Express ivery □ Registered Mail     □ Return Receipt for sry Merchandise     □ Signature Confirmation	☐ Signature Confirmation Restricted Delivery	Addressee (Name, Street, City, State, & ZIP Code™)	TX 75014-3277	.75014-2454							of receiving employee)
Check type of mail or service	Adult Signature Required     Adult Signature Restricted Delivery     ★ Certified Mail     Certified Mail Restricted Delivery     Collect on Delivery (COD)	Insu	Addressee (Name, Street,	DEBRA K PRIMERA PO BOX 143277 IRVING TX 75014-3277	RICKY D RAINDL PO BOX 142454 IRVING TX 75014-2454							Postmaster, Per (Name of receiving employee)
s of Sender	RT LLP (1) JPE ST # 1 7501		USPS Tracking/Article Number	8360 1958 51	8 8360 1960 87							es Total Number of Pieces Received at Post Office
Name and Address of Sender	OHOLLAND & HART LLP (1) Suigan110 N GUADALUPE ST # 1 Signal Santa FE NM 87501			0.43 AM	9214 8901 9403 8360 1960 87							Total Number of Pieces Listed by Sender

# **USPS Tracking®**

FAQs >

## Track Another Package +

**Tracking Number:** 9214890194038360195851

Remove X

This is a reminder to arrange for redelivery of your item or your item will be returned to sender.

USPS Tracking Plus  $^{ imes}$  Available ✓

## Reminder to Schedule Redelivery of your item

eedback

Get Updates ✓

Text & Email Updates	~
Return Receipt Electronic	~
Tracking History	<u> </u>
USPS Tracking Plus™	<u> </u>
Product Information	~

See Less ∧

# Can't find what you're looking for?

Go to our FAQs section to find answers to your tracking questions.

**FAQs** 

Feedbacl

# **USPS Tracking®**

FAQs >

## Track Another Package +

**Tracking Number:** 9214890194038360196087

Remove X

Your item was delivered at 2:56 pm on November 30, 2021 in IRVING, TX 75014.

USPS Tracking Plus<sup>™</sup> Available ✓

## **⊘** Delivered

November 30, 2021 at 2:56 pm IRVING, TX 75014

eedbac

## Get Updates ✓

Text & Email Updates	~
Return Receipt Electronic	~
Tracking History	<b>~</b>
USPS Tracking Plus™	~
Product Information	~

See Less ∧

# Can't find what you're looking for?

Go to our FAQs section to find answers to your tracking questions.

**FAQs** 

Feedbacl



# Affidavit of Publication Ad # 0004919649 This is not an invoice

**DAVID WASHINGTON**110 NORTH GUADALUPE, SUITE 1 P

SANTA FE, NM 87504

I, a legal clerk of the Carlsbad Current Argus, a newspaper published daily at the City of Carlsbad, in said county of Eddy, state of New Mexico and of general paid circulation in said county; that the same is a duly qualified newspaper under the laws of the State wherein legal notices and advertisements may be published; that the printed notice attached hereto was published in the regular and entire edition of said newspaper and not in supplement thereof in editions dated as follows:

09/23/2021

/ Legal Clerk

Subscribed and sworn before me this September 23,

2021:

State of WI, County of Brown

NOTARY PUBLIC

My commission expires

Ad # 0004919649 PO #: # of Affidavits1

This is not an invoice

KATHLEEN ALLEN Notary Public State of Wisconsin

BEFORE THE OIL CONSERVATION DIVISION
Santa Fe, New Mexico
Exhibit No. F
Submitted by: Matador Production Company
Hearing Date: February 3, 2022

Hearing Date: February 3, 2022 Case Nos. 22204-22205

#### STATE OF NEW MEXICO ENERGY, MINERALS AND NATURAL RESOURCES DEPARTMENT OIL CONSERVATION DIVISION SANTA FE, NEW MEXICO

The State of New Mexico, Energy Minerals and Natural Resources Department, Oil Conservation Division ("Division") hereby gives notice that the Division will hold public hearings before a hearing examiner on the following case. During the COVID-19 Public Health Emergency, state buildings are closed to the public and Division hearings will be conducted remotely. The public hearing for the following case will be electronic and conducted remotely. The hearing will be conducted on Thursday, October 7, 2021, beginning at 8:15 a.m. To participate in the electronic hearing, see the instructions posted below. The docket may be viewed at https://www.emnrd.nm.gov/ocd/hearing-info/ or obtained from Marlene Salvidrez, at Marlene.Salvidrez@state.nm.us. Documents filed in the case may be viewed at http://ocdimage.emnrd.state.nm.us/imaging/CaseFileCriteria.aspx. If you are an individual with a disability who needs a reader, amplifier, qualified sign language interpreter, or other form of auxiliary aid or service to attend or participate in a hearing, contact Marlene Salvidrez at Marlene.Salvidrez@state.nm.us, or the New Mexico Relay Network at 1-800-659-1779, no or the New Mexico Relay Network at 1-800-659-1779, no later than September 27, 2021.

Persons may view and participate in the hearings through the following link:

Persons may view and participate in the hearings through the following link: https://nmemnrd.webex.com/nmemnrd/onstage/g.php?MTID =e31a346dbbf01a09cd6beca60085a1ffe Event number: 2497 424 5971 Event password: GxJqZW5M3H3

Join by video: 24974245971@nmemnrd.webex.com Numeric Password: 935619 You can also dial 173.243.2.68 and enter your meeting num-

Join by audio: 1-844-992-4726 United States Toll Free Access code: 2497 424 5971

> STATE OF NEW MEXICO TO: All named parties and persons having any right, title, interest or claim in the following case and notice to the public.

(NOTE: All land descriptions herein refer to the New Mexico Principal Meridian whether or not so stated.)

To: All overriding royalty interest owners and pooled parties, including: Raul Rojelio Blanco, his heirs and devisees; Cristobal Judah Blanc, his heirs and devisees; TTCZ Properties, LLC, c/o Wells Fargo, NA, ATTN Pedie Monta; Camarie Oil & Gas, LLC; Ross Duncan Properties, LLC; Featherstone Development Corporation; Big Three Energy Group, LLC; Prospector, LLC; Xplor Resources, LLC; Cogent Energy, Inc. Profit Sharing Plan; Justin Nine and wife, Sara Nine, their heirs and devisees; CRM 2018 LP; Chevron U.S.A., Inc.; Heidi C. Barton, her heirs and devisees: Buclag Investments, LLC; C. Barton, her heirs and devisees; BucJag Investments, LLC; Gahr Energy Company; OXY USA; and Chevron Advantage,

Case No. 22204: Application of Matador Production Com-Case No. 22204: Application of Matador Production Company for compulsory pooling, Eddy County, New Mexico. Applicant in the above-styled cause seeks an order pooling all uncommitted interests in the Bone Spring formation underlying a standard 320-acre, more or less, horizontal spacing unit comprised of the N/2 S/2 of Section 13, Township 24 South, Range 28 East, and the N/2 S/2 of Section 18, Township 24 South, Range 29 East, Eddy County, New Mexico. The above-referenced unit will be dedicated to the following proposed initial wells, each of which will be drilfollowing proposed initial wells, each of which will be drilled from a surface location in the NE/4 SE/4 (Unit I) of Section 14, Township 24 South, Range 28 East, to a bottom hole location in the NE/4 SE/4 (Unit I) of said Section 18: (1) the Dr. Ellis #113H well; and the (2) the Dr. Ellis #123H well. the Dr. Ellis #133H Well; and the (2) the Dr. Ellis #123H Well; The completed interval of the well will comply with state-wide setbacks for oil wells. Also, to be considered will be the cost of drilling and completing the wells, the allocation of the cost thereof, as well as actual operating costs and charges for supervision, the designation of applicant as operator, and a 200% charge for risk involved in drilling and completing the wells. Said area is located approximately 4 miles west of Malaga, New Mexico. #4919649 Current Argus September 23, 2021



## Affidavit of Publication Ad # 0004919665 This is not an invoice

**DAVID WASHINGTON** 110 NORTH GUADALUPE, SUITE 1 P

SANTA FE, NM 87504

I, a legal clerk of the Carlsbad Current Argus, a newspaper published daily at the City of Carlsbad, in said county of Eddy, state of New Mexico and of general paid circulation in said county; that the same is a duly qualified newspaper under the laws of the State wherein legal notices and advertisements may be published; that the printed notice attached hereto was published in the regular and entire edition of said newspaper and not in supplement thereof in editions dated as follows:

09/23/2021

Subscribed and sworn before me this September 23,

2021:

e of WI, County of Brown **NOTARY PUBLIC** 

My commission expires

Ad # 0004919665 PO #: # of Affidavits1

This is not an invoice

Released to Imaging: 2/1/2022 8:10:43 AM

KATHLEEN ALLEN Notary Public State of Wisconsin

# STATE OF NEW MEXICO ENERGY, MINERALS AND NATURAL RESOURCES DEPARTMENT OIL CONSERVATION DIVISION SANTA FE, NEW MEXICO

The State of New Mexico, Energy Minerals and Natural Resources Department, Oil Conservation Division ("Division") hereby gives notice that the Division will hold public hearings before a hearing examiner on the following case. During the COVID-19 Public Health Emergency, state buildings are closed to the public and Division hearings will be conducted remotely. The public hearing for the following case will be electronic and conducted remotely. The hearing will be conducted on Thursday, October 7, 2021, beginning at 8:15 a.m. To participate in the electronic hearing, see the instructions posted below. The docket may be viewed at https://www.emnrd.nm.gov/ocd/hearing-info/ or obtained from Marlene Salvidrez, at Marlene.Salvidrez@state.nm.us. Documents filed in the case may be viewed at http://ocdimage.emnrd.state.nm.us/imaging/CaseFileCriteria.aspx. If you are an individual with a disability who needs a reader, amplifier, qualified sign language interpreter, or other form of auxiliary aid or service to attend or participate in a hearing, contact Marlene Salvidrez at Marlene.Salvidrez@state.nm.us. or the New Mexico Relay Network at 1-800-659-1779, no later than September 27, 2021.

Persons may view and participate in the hearings through the following link:

Persons may view and participate in the hearings through the following link: https://nmemnrd.webex.com/nmemnrd/onstage/g.php?MTID =e31a346dbbf01a09cd6beca60085a1ffe Event number: 2497 424 5971 Event password: GxJqZW5M3H3

Join by video: 24974245971@nmemnrd.webex.com Numeric Password: 935519 You can also dial 173.243.2.68 and enter your meeting number

Join by audio: 1-844-992-4726 United States Toll Free Access code: 2497 424 5971

> STATE OF NEW MEXICO TO: All named parties and persons having any right, title, interest or claim in the following case and notice to the public.

(NOTE: All land descriptions herein refer to the New Mexico Principal Meridian whether or not so stated.)

To: All overriding royalty interest owners and pooled parties, including: Robert Dean Richardson, his heirs and devisees; Dale Morgan Richardson, his heirs and devisees; Harry James Richardson, his heirs and devisees; Linda Sue Richardson, her heirs and devisees; Linda Sue Richardson, her heirs and devisees; Leslie Blanco Miller, his/her heirs and devisees; Elias Blanco, his heirs and devisees; Sidney M. Coryell, Jr., his heirs and devisees; Collins, his heirs and devisees; Lois M. Durland, her heirs and devisees; Kristi Jones, Trustee of the Evalyn Swearingen Testamentary Trust; Tundra AD3 LP; James A. Collier, Ill, his heirs and devisees; Gregory Collier, his heirs and devisees; Velia Briceno Blanco, her heirs and devisees; Millicena Denean Blanco, her heirs and devisees; Geralyn Agloro Blanco, her heirs and devisees; Randall S. Cate, his heirs and devisees; Lustin Nine and wife, Sara Nine, their heirs and devisees; CRM 2018 LP; Chevron U.S.A., Inc.; Heidi C. Barton, her heirs and devisees; Buclag Investments, LLC; Gahr Energy Company; OXY USA; and Chevron Advantage, Inc.

Case No. 22205: Application of Matador Production Company for compulsory pooling, Eddy County, New Mexico. Applicant in the above-styled cause seeks an order pooling all uncommitted interests in the Bone Spring formation underlying a standard 320-acre, more or less, horizontal spacing unit comprised of S/2 S/2 of Section 13, Township 24 South, Range 28 East, and the S/2 S/2 of Section 18. Township 24 South, Range 29 East, Eddy County, New Mexico. The above-referenced unit will be dedicated to the following proposed initial Kathy Kregor Fed Com #114H well, to be drilled from a surface location in the SE/4 SE/4 (Unit P) of Section 14, Township 24 South, Range 28 East, to a bottom hole location in the SE/4 SE/4 (Unit P) of said Section 18. The completed interval of the well will comply with statewide setbacks for oil wells. Also, to be considered will be the cost of drilling and completing the well, the allocation of the cost thereof, as well as actual operating costs and charges for supervision, the designation of applicant as operator, and a 200% charge for risk involved in drilling and completing the well. Said area is located approximately

4 innes west or ividiaga, ivew iviexico. Current Arqus September 23, 2021

#4919665