APPLICATION OF PERMIAN RESOURCES OPERATING, LLC FOR COMPULSORY POOLING, EDDY COUNTY, NEW MEXICO.

CASE NO. 23432

EXHIBIT INDEX

Compulsory Pooling Checklist

Exhibit A	Self-Affirmed Statement of Mark Hajdik
A-1	Application & Proposed Notice of Hearing
A-2	C-102s
A-3	Plat of Tracts, Tract Ownership, Applicable Lease Numbers, and Unit Recapitulation
A-4	Sample Well Proposal Letter & AFEs
A-5	Chronology of Contact
Exhibit B	Self-Affirmed Statement of Christopher Cantin
B-1	Regional Locator Map
B-2	Cross-Section Location Map of the Red Eagle 18 State Com 121H and 131H wells
B-3	Second Bone Spring Subsea Structure Map
B-4	Third Bone Spring Subsea Structure Map
B-5	Structural Cross-Section
B-6	Stratigraphic Cross-Section
B-7	Gun Barrel Diagram
Exhibit C	Self-Affirmed Statement of Dana S. Hardy
C-1	Sample Notice Letter to All Interested Parties
C-2	Chart of Notice to All Interested Parties
C-3	Copies of Certified Mail Receipts and Returns

COMPUESORY POOLING APPLICATION CHECKLIST

ALL INFORMATION IN THE APPLICATION MUST BE SUPPORTED BY SIGNED AFFIDAVITS						
Case: 23432	APPLICANT'S RESPONSE					
Date	April 20, 2023					
Applicant	Permian Resources Operating, LLC					
Designated Operator & OGRID (affiliation if applicable)	OGRID No. 372165					
Applicant's Counsel:	Hinkle Shanor LLP					
Case Title:	Application of Permian Resources Operating, LLC for Compulsory Pooling, Eddy County, New Mexico.					
Entries of Appearance/Intervenors:	COG Operating LLC					
Well Family	Red Eagle					
Formation/Pool						
Formation Name(s) or Vertical Extent:	Bone Spring					
Primary Product (Oil or Gas):	Oil					
Pooling this vertical extent:	Bone Spring					
Pool Name and Pool Code:	West Winchester; Bone Spring West, Pool (Code 97569)					
Well Location Setback Rules:	Statewide					
Spacing Unit						
Type (Horizontal/Vertical)	Horizontal					
Size (Acres)	240-acres					
Building Blocks:	quarter-quarter					
Orientation:	East/West					
Description: TRS/County	N/2 N/2 of Section 18, Township 19 South, Range 28 East, and the N/2 NE/4 of Section 13, Township 19 South, Range 27 East, Eddy County.					
Standard Horizontal Well Spacing Unit (Y/N), If No, describe and is approval of non-standard unit requested in this application?	Yes.					
Other Situations						
Depth Severance: Y/N. If yes, description	N/A					
Proximity Tracts: If yes, description	N/A					
Proximity Defining Well: if yes, description	N/A					
Applicant's Ownership in Each Tract	Exhibit A-3					
Well(s)						
Name & API (if assigned), surface and bottom hole location, footages, completion target, orientation, completion status (standard or non-standard)	Add wells as needed					
Well #1	Red Eagle 18 State Com 121H (API #) SHL: 1628' FNL & 275' FEL (Unit H), Section 18, T19S, R28E BHL: 330' FNL & 2673' FEL (Unit B), Section 13, T19S, R27E Completion Target: Second Bone Spring (Approx. 7,090' TVD)					
Well #2	Red Eagle 18 State Com 131H (API #) SHL: 1629' FNL & 215' FEL (Unit H), Section 18, T19S, R28E BHL: 330' FNL & 2673' FEL (Unit B), Section 13, T19S, R27E Completion Target: Third Bone Spring (Approx. 8,296' TVD)					

Harizontel/Ng Wint and Nama Baristan	Exhibit A-2 Page 3 of 10
Completion Target (Formation, TVD and MD)	Exhibit A-4
AFE Capex and Operating Costs	
Drilling Supervision/Month \$	\$8,000.00
Production Supervision/Month \$	\$800.00
Justification for Supervision Costs	Exhibit A
Requested Risk Charge	200%
Notice of Hearing	
Proposed Notice of Hearing	Exhibit A-1
Proof of Mailed Notice of Hearing (20 days before hearing)	Exhibit C-1, Exhibit C-2, Exhibit C-3
Proof of Published Notice of Hearing (10 days before hearing)	Exhibit C-4
Ownership Determination	
Land Ownership Schematic of the Spacing Unit	Exhibit A-3
Tract List (including lease numbers and owners)	Exhibit A-3
If approval of Non-Standard Spacing Unit is requested, Tract List	
(including lease numbers and owners) of Tracts subject to notice requirements.	N/A
Pooled Parties (including ownership type)	Exhibit A-3
Unlocatable Parties to be Pooled	N/A
Ownership Depth Severance (including percentage above &	N/A
Joinder	
Sample Copy of Proposal Letter	Exhibit A-4
List of Interest Owners (ie Exhibit A of JOA)	Exhibit A-3
Chronology of Contact with Non-Joined Working Interests	Exhibit A-5
Overhead Rates In Proposal Letter	Exhibit A-4
Cost Estimate to Drill and Complete	Exhibit A-4
Cost Estimate to Equip Well	Exhibit A-4
Cost Estimate for Production Facilities	Exhibit A-4
Geology	
Summary (including special considerations)	Exhibit B
Spacing Unit Schematic	Exhibit B-1
Gunbarrel/Lateral Trajectory Schematic	Exhibit B-7
Well Orientation (with rationale)	Exhibit B
Target Formation	Exhibit B
HSU Cross Section	Exhibit B-2
Depth Severance Discussion	N/A
Forms, Figures and Tables	
C-102	Exhibit A-2
Tracts	Exhibit A-3
Summary of Interests, Unit Recapitulation (Tracts)	Exhibit A-3
General Location Map (including basin)	Exhibit B-1
Well Bore Location Map	Exhibit B-2

StREEGIVE CONTRACT STANSSESSESSESSESSESSESSESSESSESSESSESSESSE	Exhibit B-3, Exhibit B-4	Page 4 of 10
Cross Section Location Map (including wells)	Exhibit B-5	
Cross Section (including Landing Zone)	Exhibit B-6	
Additional Information		
Special Provisions/Stipulations	N/A	
CERTIFICATION: I hereby certify that the information prov	ided in this checklist is complete and accurate	e.
Printed Name (Attorney or Party Representative):	Dana S. Hardy	
Signed Name (Attorney or Party Representative):	/s/ Dana S. Hardy	
Date:		4/18/2023

APPLICATION OF PERMIAN RESOURCES OPERATING, LLC, FOR COMPULSORY POOLING, EDDY COUNTY, NEW MEXICO

CASE NO. 23432

SELF-AFFIRMED STATEMENT OF MARK HAJDIK

- 1. I am a Senior Landman with Permian Resources Operating, LLC ("Permian Resources") and am over 18 years of age. I have personal knowledge of the matters addressed herein and am competent to provide this Self-Affirmed Statement. I have previously testified before the New Mexico Oil Conservation Division ("Division") and my credentials as an expert in petroleum land matters were accepted and made a matter of record.
- 2. I am familiar with the land matters involved in the above-referenced case. Copies of Permian Resources' application and proposed hearing notice are attached as **Exhibit A-1**.
- 3. None of the parties proposed to be pooled in this case indicated opposition to this matter proceeding by affidavit; therefore I do not expect any opposition at hearing.
- 4. Permian Resources seeks an order pooling all uncommitted interests in the Bone Spring formation underlying a 240-acre, more or less, standard horizontal spacing unit comprised of the N/2 N/2 of Section 18, Township 19 South, Range 28 East, and the N/2 NE/4 of Section 13, Township 19 South, Range 27 East, Eddy County, New Mexico ("Unit").
- 5. The Unit will be dedicated to the following wells ("Wells") which will be completed in the WEST WINCHESTER BONE SPRING WEST Pool (Code 97569):
 - a. **Red Eagle 18 State Com 121H** well, to be drilled from a surface hole location in the SE/4 NE/4 (Unit H) of Section 18, Township 19 South, Range 28 East, to a

Permian Resources Operating, LLC Case No. 23432 Exhibit A

- bottom hole location in the NW/4 NE/4 (Unit B) of Section 13, Township 19 South, Range 27 East; and
- b. **Red Eagle 18 State Com 131H** well, to be drilled from a surface hole location in the SE/4 NE/4 (Unit H) of Section 18, Township 19 South, Range 28 East, to a bottom hole location in the NW/4 NE/4 (Unit B) of Section 13, Township 19 South, Range 27 East.
- 6. The completed intervals of the Wells will be orthodox.
- 7. **Exhibit A-2** contains the C-102s for the Wells.
- 8. **Exhibit A-3** contains a plat identifying ownership by tract in the Unit. This exhibit also includes any applicable lease numbers, a unit recapitulation, and the interests Permian Resources seeks to pool highlighted in yellow.
- 9. Permian Resources has conducted a diligent search of all county public records, including phone directories and computer databases, secretary of state websites, as well as internet searches using the IDIcore subscription service, to locate the interest owners it seeks to pool.
- 10. **Exhibit A-4** contains a sample well proposal letter and AFEs sent to working interest owners for the Wells. The estimated costs reflected on the AFEs are fair and reasonable and comparable to the cost of other wells of similar depth and length drilled in the subject formation in the area.
- 11. In my opinion, Permian Resources made a good-faith effort to reach voluntary joinder of uncommitted interests in the Wells as indicated by the chronology of contact described in **Exhibit A-5**.
- 12. Permian Resources requests overhead and administrative rates of \$8,000 per month while the Wells are being drilled and \$800 per month while the Wells are producing. These rates

are fair and are comparable to the rates charged by Permian Resources and other operators in the vicinity.

- 13. The attached exhibits were either prepared by me or under my supervision or were compiled from company business records.
- 14. In my opinion, the granting of Permian Resources' application would serve the interests of conservation, the protection of correlative rights, and the prevention of waste.
- 15. I understand this Self-Affirmed Statement will be used as written testimony in this case. I affirm that my testimony above is true and correct and is made under penalty of perjury under the laws of the State of New Mexico. My testimony is made as of the date next to my electronic signature below.

Mark Hajdik

Date

APPLICATION OF PERMIAN RESOURCES OPERATING, LLC FOR COMPULSORY POOLING, EDDY COUNTY, NEW MEXICO.

CASE NO. 23432

APPLICATION

Pursuant to NMSA § 70-2-17, Permian Resources Operating, LLC (OGRID No. 372165) ("Applicant") applies for an order pooling all uncommitted interests in the Bone Spring formation underlying a 240-acre, more or less, standard horizontal spacing unit comprised of the N/2 N/2 of Section 18, Township 19 South, Range 28 East, and the N/2 NE/4 of Section 13, Township 19 South, Range 27 East, Eddy County, New Mexico ("Unit"). In support of its application, Applicant states the following:

- 1. Applicant is a working interest owner in the Unit and has the right to drill wells thereon.
 - 2. The Unit will be dedicated to the following wells ("Wells"):
 - a. **Red Eagle 18 State Com 121H** well, to be drilled from a surface hole location in the SE/4 NE/4 (Unit H) of Section 18, Township 19 South, Range 28 East, to a bottom hole location in the NW/4 NE/4 (Unit B) of Section 13, Township 19 South, Range 27 East; and
 - b. **Red Eagle 18 State Com 131H** well, to be drilled from a surface hole location in the SE/4 NE/4 (Unit H) of Section 18, Township 19 South, Range 28 East, to a bottom hole location in the NW/4 NE/4 (Unit B) of Section 13, Township 19 South, Range 27 East.

Permian Resources Operating, LLC Case No. 23432 Exhibit A-1

- 3. The completed intervals of the Wells will be orthodox.
- 4. Applicant has undertaken diligent, good faith efforts to obtain voluntary agreements from all interest owners to participate in the drilling of the Wells but has been unable to obtain voluntary agreements from all interest owners.
- 5. The pooling of uncommitted interests will avoid the drilling of unnecessary wells, prevent waste, and protest correlative rights.
- 6. In order to allow Applicant to obtain its just and fair share of the oil and gas underlying the subject lands, all uncommitted interests in the Unit should be pooled and Applicant should be designated the operator of the Wells and the Unit.

WHEREFORE, Applicant requests that this application be set for hearing before an Examiner of the Oil Conservation Division on April 6, 2023, and, after notice and hearing as required by law, the Division enter an order:

- A. Pooling all uncommitted interests in the Unit;
- B. Approving the Wells in the Unit;
- C. Designating Applicant as the operator of the Unit and the Wells to be drilled thereon;
- D. Authorizing Applicant to recover its costs of drilling, equipping, and completing the Wells;
- E. Approving the actual operating charges and costs of supervision while drilling and after completion, together with a provision adjusting the rates pursuant to the COPAS accounting procedures; and

F. Imposing a 200% charge for the risk assumed by Applicant in drilling and completing the Wells against any working interest owner who does not voluntarily participate in the drilling of the Wells.

Respectfully submitted,

HINKLE SHANOR LLP

/s/ Dana S. Hardy

Dana S. Hardy
Jaclyn M. McLean
Yarithza Peña
P.O. Box 2068
Santa Fe, NM 87504-2068
Phone: (505) 982-4554
dhardy@hinklelawfirm.com
jmclean@hinklelawfirm.com
ypena@hinklelawfirm.com
Counsel for Colgate Operating, LLC

Application of Permian Resources Operating, LLC for Compulsory Pooling, Eddy County, New Mexico. Applicant seeks an order pooling all uncommitted interests in the Bone Spring formation underlying a 240-acre, more or less, standard horizontal spacing unit comprised of the N/2 N/2 of Section 18, Township 19 South, Range 28 East, and the N/2 NE/4 of Section 13, Township 19 South, Range 27 East, Eddy County, New Mexico ("Unit"). The Unit will be dedicated to the following wells ("Wells"): the Red Eagle 18 State Com 121H well, to be drilled from a surface hole location in SE/4 NE/4 (Unit H) of Section 18, Township 19 South, Range 28 East, to a bottom hole location in the NW/4 NE/4 (Unit B) of Section 13, Township 19 South, Range 27 East; and the Red Eagle 18 State Com 131H well, to be drilled from a surface hole location in the SE/4 NE/4 (Unit H) of Section 18, Township 19 South, Range 28 East, to a bottom hole location in the NW/4 NE/4 (Unit B) of Section 13, Township 19 South, Range 27 East. The completed intervals of the Wells will be orthodox. Also to be considered will be the cost of drilling and completing the Wells and the allocation of the cost, the designation of Applicant as the operator of the Wells, and a 200% charge for the risk involved in drilling and completing the Wells. The Wells are located approximately 18 miles northeast of Carlsbad, New Mexico.

District I 1625 N. French Dr., Hobbs, NM 88240 Phone: (575) 393-6161 Fax: (575) 393-0720 District II 811 S. First St., Artesia, NM 88210

Phone: (575) 748-1283 Fax: (575) 748-9720 <u>District III</u> 1000 Rio Brazos Road, Aztec, NM 87410 Phone: (505) 334-6178 Fax: (505) 334-6170 District IV

1220 S. St. Francis Dr., Santa Fe, NM 87505 Phone: (505) 476-3460 Fax: (505) 476-3462

240

State of New Mexico
Energy, Minerals & Natural Resources Department
OIL CONSERVATION DIVISION
1220 South St. Francis Dr.
Santa Fe, NM 87505

Form C-102 Revised August 1, 2011 Submit one copy to appropriate District Office

☐ AMENDED REPORT

WELL LOCATION AND ACREAGE DEDICATION PLAT

1 API Numbe	er	2 Pool Code 97569	West Winchester; Bone Spring, West Pool	
4 Property Code		5 Pı RED EAG	6 Well Number 121H	
7 OGRID No. 713132		8 O _I CENTENNIAL RESC	9 Elevation 3530.68'	

¹⁰ Surface Location

UL or lot no.	Section	Township	Range	Lot Idn	Feet from the	North/South line	Feet from the	East/West line	County
Н	18	19-S	28-E		1628'	NORTH	275'	EAST	EDDY
			11 Во	ttom Ho	le Location I	f Different Fro	m Surface		
UL or lot no.	Section	Township	Range	Lot Idn	Feet from the	North/South line	Feet from the	East/West line	County
В	13	19-S	27-E		330'	NORTH	2673'	EAST	EDDY
12 Dedicated Acre	12 T	Y 600 446	11.1	Code 15 O					

No allowable will be assigned to this completion until all interests have been consolidated or a non-standard unit has been approved by the division.

17 OPERATOR CERTIFICATION 330' hereby certify that the information contained herein is true and complete o the best of my knowledge and belief, and that this organization either wns a working interest or unleased mineral interest in the land including 100' 10' FTP TO LTP = 7.790.32 he proposed bottom hole location or has a right to drill this well at this I TP 100 on pursuant to a contract with an owner of such a mineral or working BHL terest, or to a voluntary pooling agreement or a compulsory pooling 275 2583' der heretofore entered by the division SHI 2673 М Signature Date Printed Name 13 E-mail Address G CORNER DATA SURVEYOR CERTIFICATION NEW MEXICO EAST - NAD 83 A -FOUND 2" IRON PIPE I hereby certify that the well location shown on this N:606628.26' E:569731.41' - FOUND 1" IRON ROD LAST TAKE POINT (LTP) SURFACE HOLE LOCATION (SHL) plat was plotted from field notes of actual surveys NEW MEXICO EAST - NAD 83 N:606586 64' F:572418 68' NEW MEXICO EAST - NAD 83 =580127.52 LAT.= 32.66315065° N C - FOUND IRON PIPE W/ BRASS CAP X=572520.77 LAT.= 32.66660022° N Y=606255.09 LONG.= 104.23199829° V N:606545.16' E:575105.23' made by me or under my supervision, and that the =605008.26 LONG.= 104.20728380° W FOUND 1" IRON ROD NEW MEXICO EAST - NAD 27 NEW MEXICO EAST - NAD 27 X=538947.79 LAT.= 32.66303427° N N:606595.15' E:577810.36' and correct to the he best of my belief. X=531341.06 LAT.= 32.66648412° N - FOUND 2" IRON PIPE N:606641.54' E:580411.81 Y=606193.10 LONG.= 104.23148786° \ Y=604946.24 LONG.= 104.20677401° W 1628' FNL, 275' FEL - SECTION 18 330' FNL, 2583' FEL - SECTION 13 02/27/2023 F - FOUND IRON PIPE W/ BRASS CAP WEXTO N:604011.85' E:580396.86' G -FOUND IRON PIPE W/ BRASS CAP Date N:601382.22' E:580382.84' H -FOUND IRON PIPE W/ BRASS CAP of Profe BOTTOM HOLE LOCATION (BHL) FIRST TAKE POINT (FTP) 25490 N:601325.24' E:577779.98 NEW MEXICO EAST - NAD 83 NEW MEXICO EAST - NAD 83 FOUND IRON PIPE W/ BRASS CAP X=572430.76 LAT.= 32.66660428° N X=580309.92 LAT.= 32.66672724° N N:601266.44' E:575079.60' Y=606256.49 LONG.= 104.23229079° J - FOUND IRON PIPE W/ BRASS CAP N:601314.97' E:572451.91' Y=606309.67 LONG.= 104.20668604° W NEW MEXICO EAST - NAD 27 NEW MEXICO EAST - NAD 27 K - FOUND IRON PIPE W/ BRASS CAP X=539130.21 LAT.= 32.66661088° N Y=606247.61 LONG.= 104.20617618° W X=531251.05 LAT.= 32.66648818° N N:601363.65' E:569825.24' - FOUND IRON PIPE W/ BRASS CAP Y=606194.49 LONG.= 104.23178035° 330' FNL, 2673' FEL - SECTION 13 330' FNL, 100' FEL - SECTION 18 N:603996 84' F:569778 17 -CALCULATED CORNER N:603891.13' E:575094.44

Permian Resources Operating, LLC Case No. 23432 Exhibit A-2 <u>District I</u>
1625 N. French Dr., Hobbs, NM 88240
Phone: (575) 393-6161 Fax: (575) 393-0720
<u>District II</u>

811 S. First St., Artesia, NM 88210 Phone: (575) 748-1283 Fax: (575) 748-9720 <u>District III</u> 1000 Rio Brazos Road, Aztec, NM 87410 Phone: (505) 334-6178 Fax: (505) 334-6170

1220 S. St. Francis Dr., Santa Fe, NM 87505 Phone: (505) 476-3460 Fax: (505) 476-3462

240

State of New Mexico
Energy, Minerals & Natural Resources Department
OIL CONSERVATION DIVISION
1220 South St. Francis Dr.
Santa Fe, NM 87505

Form C-102 Revised August 1, 2011 Submit one copy to appropriate District Office

☐ AMENDED REPORT

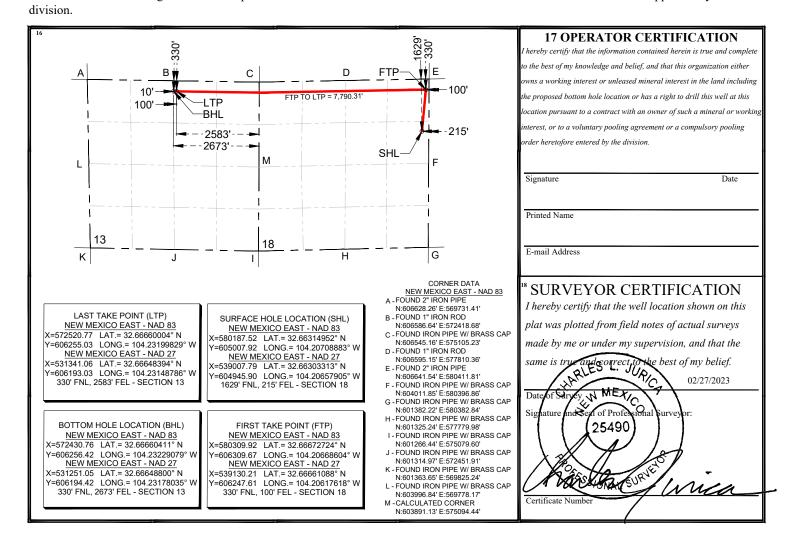
WELL LOCATION AND ACREAGE DEDICATION PLAT

1 API Numbe	r	2 Pool Code 97569	West Winchester; Bone Spring, West Pool		
4 Property Code		5 P ı RED EAG	6 Well Number 131H		
7 OGRID No. 713132		8 O CENTENNIAL RESC	9 Elevation 3530.79'		

¹⁰ Surface Location

-	UL or lot no.	Section	Township	Range	Lot Idn	Feet from the	North/South line	Feet from the	East/West line	County
	Н	18	19-S	28-E		1629'	NORTH	215'	EAST	EDDY
		7		¹¹ Во	ttom Ho	le Location I	f Different Fro	m Surface		
ſ	UL or lot no.	Section	Township	Range	Lot Idn	Feet from the	North/South line	Feet from the	East/West line	County
	В	13	19-S	27-E		330'	NORTH	2673'	EAST	EDDY
ı	12 Dedicated Acre			Consolidation		rder No.				

No allowable will be assigned to this completion until all interests have been consolidated or a non-standard unit has been approved by the



Red Eagle 18 121H 131H (N/2N/2 Sec 18 N/2NE/4 Sec 17)						
WI OWNER	WI	Net Ac	Tract No	FORCE POOL INTEREST		
Colgate Production, LLC	42.3454%	67.7526	1, 2, 4	Operator		
COG Operating LLC	7.6700%	12.272	1, 2, 4	Subject to JOA		
EOG Resources Inc.	19.5191%	31.2305	1, 2, 4	Yes		
Santo Legado, LLC	0.3671%	0.58742	2	Yes		
Sharbro Energy, LLC	0.8261%	1.3217	2	Yes		
MRC Permian Company	0.4192%	0.67066	2	Yes		
Jalapeno Corporation	0.1099%	0.17589	2	No		
Diasu Oil and Gas Co., Inc.	0.4691%	0.75059	2	Yes		
Harvard Petroleum Company, LLC	5.2538%	8.40609	4	Yes		
Marathon Oil Company	5.2538%	8.40609	4	Yes		
Devon SFS Operating, Inc.	17.7665%	28.4265	3	Yes		
Mary Ellen Kersey, SP	0.1406%	0.22501	2	Yes		
	100%	160.225				

Lessee of Record	WI	Net Ac	Tract No	FORCE POOL INTEREST
Harvard Petroleum Company, LLC	See Above	NA	4	Yes
WPX Energy Permian, LLC	See Above	NA	1, 2	Yes
Chevron USA Inc.	See Above	NA	3	Yes

Red Eagle 18 State Com Lease Outlay

Section 17, 19S-27E Tract 4	Tract 3	Tract 2	Tract 1	Section 18 19S-28E

ORRI Owners
Yates Brothers, a partnership
Marathon Oil Permian LLC, a Dela LLC
Mewbourne Oil Company
Colgate Royalties, LP, a Dela LP
Louis Fischbein
Meredith W. Jones

Permian Resources Operating, LLC Case No. 23432 Exhibit A-3

KMF Land, LLC
Springwood Minerals 6, LP
TD Minerals LLC
CRM 2018, L.P.
MCM Permian, LLC, a Dela LLC
Terry Felter and w, Judith A. Felter
Gary N. Pointer and w, Janie C. Pointer
Slayton Investments, LLC, a New Mexico limited
liability company
Mary Ellen Kersey, SP
Judyann Medeiros, Trustee of the Margaret Kersey
Holcomb Trst dated March 22, 1993
Judyann Medeiros, Trustee of the Thelma Kersey
Methvin Trust dated 04/30/1987
Free Ride, LLC, a NM LLC
Ergodic Resources, LLC
Abuelo, LLC
Thomas A. Crow, Turstee of the Mark E. Boling
Revocable Trust
Silverhair, LLC
Loco Hills Production Company, LLC
Mark Wilson Family Partnerswhip, L.P., a TX LP

^{****}Pooled Parties are Highlighted in Yellow



June 24, 2022 Via Certified Mail

Attn Working Interest Owner

To Whom It May Concern:

RE: Red Eagle 18 State Com – Well Proposals

Section 18: All, T19S-R28E, Section 13: E/2, T19S-R27E, Bone Spring Formation Eddy County, New Mexico

Please find enclosed revised proposals whereby Colgate Operating, LLC, as operator for Colgate Production, LLC ("Colgate"), hereby proposes the drilling and completion of the following four (4) wells, the Red Eagle 18 State Com 131H, 132H, 133H, & 134H from two well pads at the following approximate locations within Township 19 South, Range 28 East:

1. Red Eagle 18 State Com 131H – North Pad

SHL: At a legal location in unit H of Section 18 19S-28E BHL: 2,673' FEL & 330' FNL of Section 13 19S-27E FTP: 100' FEL & 330' FNL of Section 18 19S-28E LTP: 2,583' FEL & 330' FNL of Section 13 19S-27E

TVD: 8,323'

TMD: Approximately 16,108'

Proration Unit: N2N2 Section 18 & N2NE4 13

Targeted Interval: 3rd Bone Spring Total Cost: See attached AFE

2. Red Eagle 18 State Com 132H – North Pad

SHL: At a legal location in unit A of Section 18 19S-28E BHL: 2,660' FEL & 1,650' FNL of Section 13 19S-27E FTP: 100' FEL & 1,650' FNL of Section 18 19S-28E LTP: 2,570' FEL & 1,650' FNL of Section 13 19S-27E

TVD: 8,363'

TMD: Approximately 16,148'

Proration Unit: S2N2 of Section 18, S2NE4 of Section 13

Targeted Interval: 3rd Bone Spring Total Cost: See attached AFE

300 N. Marienfeld St., Suite 1000, Midland, Texas 79701 P: (432) 695-4222 | F: (432) 695-4063 www.ColgateEnergy.com

Permian Resources Operating, LLC Case No. 23432 Exhibit A-4

Red Eagle 18 State Com Well Proposal

3. Red Eagle 18 State Com 133H – South Pad

SHL: At a legal location in unit P of Section 18 19S-28E BHL: 2,646' FEL & 2,310' FSL of Section 13 19S-27E FTP: 100' FEL & 2,310' FSL of Section 18 19S-28E LTP: 2,556' FEL & 2,310' FSL of Section 13 19S-27E

TVD: 8,390'

TMD: Approximately 16,175'

Proration Unit: N2S2 of Section 18 & N2SE4 Section 13

Targeted Interval: 3rd Bone Spring Total Cost: See attached AFE

4. Red Eagle 18 State Com 134H – South Pad

SHL: At a legal location in unit P of Section 18 19S-28E BHL: 2,630' FEL & 990' FSL of Section 13 19S-27E FTP: 100' FEL & 990' FSL of Section 18 19S-28E LTP: 2,540' FEL & 990' FSL of Section 13 19S-27E

TVD: 8,410'

TMD: Approximately 16,195'

Proration Unit: S2S2 of Section 18 & S2SE4 Section 13

Targeted Interval: 3rd Bone Spring Total Cost: See attached AFE

The locations, TVDs, and targets are approximate and subject to change dependent on surface or subsurface issues encountered. Colgate is proposing to drill these wells under the modified terms of the 1989 AAPL Operating Agreement and a form of said Operating Agreement is available upon request. The Operating Agreement has the following general provisions:

- -100%/300%/300% non-consent provisions
- \$8,000/\$800 drilling and producing rates
- Colgate Operating, LLC named as Operator

Please indicate your election to participate in the drilling and completion of the proposed wells in the space provided below. Please sign and return one copy of this letter, a signed copy of the previously proposed AFE, and your geologic well requirements.

In the interest of time, should we not reach an agreement within thirty (30) days of the date of your receipt of this letter, Colgate will apply to the New Mexico Oil Conservation Division for compulsory pooling of your interest into a spacing unit for the proposed well. If you do not wish to participate, Colgate would be interested in acquiring your interest in the subject lands which is subject to further negotiation.

Thank you for your time and consideration, if you have any questions at all, please don't hesitate to contact me at 432.257.3886 or by email at mhajdik@colgateenergy.com.

Respectfully,

Malflejelih

Mark Hajdik

Senior Staff Landman

Enclosures

Red Eagle 18 State Com Well Proposal

Well Elections: (Please indicate your responses in the spaces below)				
Well(s)	Elect to Participate	Elect to NOT Participate		
Red Eagle 18 State Com 131H				
Red Eagle 18 State Com 132H				
Red Eagle 18 State Com 133H				
Red Eagle 18 State Com 134H				

Company Name (If Applicable):			
D.			
By:			
Printed Name: _			
Date:			

Colgate Energy 300 N. Marienfeld St., Ste. 1000 Midland, TX 79701 Phone (432) 695-4222 • Fax (432) 695-4063

ESTIMATE OF COSTS AND AUTHORIZATION FOR EXPENDITURE

DATE:				AFE NO.:	0
WELL NAME:	Red Eagle 18 State Com	121H		FIELD:	Bone Spring
LOCATION:	Section 18, Block T19S-R	30E		MD/TVD:	14875' MD / 7090' TVD
COUNTY/STATE:	Eddy County, New Mex	ico		LATERAL LENGTH:	7,500
Colgate WI:				DRILLING DAYS:	15.0
GEOLOGIC TARGET:	SBSG			COMPLETION DAYS:	18.6
	-				
REMARKS:	Drill a horizontal BS wel	ll and complete. AFE ir	ncludes drilling, complet	ions, flowback and Init	ial AL install cost
INTANGIBL	E COSTS	DRILLING COSTS	COMPLETION COSTS	PRODUCTION COSTS	TOTAL COSTS
1 Land / Legal / Regulatory			5	5	\$ 42,500
2 Location, Surveys & Dan		205,693	13,000	40,000	258,693
4 Freight / Transportation		34,270	31,500		65,770
5 Rental - Surface Equipme		70,439	155,000	16,700	242,139
6 Rental - Downhole Equip 7 Rental - Living Quarters	oment	150,338	30,000 43,700		180,338 72,833
10 Directional Drilling, Su	rvevs	305,424	43,700		305.424
11 Drilling	,-	431,269			431,269
12 Drill Bits		82,680			82,680
13 Fuel & Power		101,959	290,000		391,959
14 Cementing & Float Equi		149,460		22 (000	149,460
15 Completion Unit, Swab, 16 Perforating, Wireline, S.			282,875	26,000	291,875
17 High Pressure Pump Tr			46,000	2,000	46,000
18 Completion Unit, Swab,			86,800	-	86,800
20 Mud Circulation System		74,030			74,030
21 Mud Logging		14,112			14,112
22 Logging / Formation Eva	luation	5,925	6,000		11,925
23 Mud & Chemicals 24 Water		201,328 31,270	288,966 469,000		490,294 500,270
25 Stimulation		- 31,270	483,149		483,149
26 Stimulation Flowback &	t Disp		105,500		105,500
28 Mud/Wastewater Disp		138,945	44,000		182,945
30 Rig Supervision / Engin		66,600	103,200	19,800	189,600
32 Drlg & Completion Ove	rhead	5,625	F0.000	20.000	5,625
35 Labor 54 Proppant		103,986	50,000 565,000	20,000	173,986 565,000
95 Insurance		8,794	303,000		8,794
97 Contingency			14,494	8,850	23,344
99 Plugging & Abandonme	ent				-
	TOTAL INTANGIBLES >	2,253,778	3,108,185	140,350	5,859,142
		DRILLING	COMPLETION	PRODUCTION	TOTAL
TANGIBLE	COSTS	COSTS	COSTS	COSTS	COSTS
60 Surface Casing	\$		\$	\$	\$ 33,752
61 Intermediate Casing		151,557			151,557
62 Drilling Liner 63 Production Casing		412,949			412,949
64 Production Liner		412,747			412,747
65 Tubing				55,000	55,000
66 Wellhead		46,640		59,100	105,740
67 Packers, Liner Hangers		10,600		4,500	15,100
68 Tanks				49,250	49,250
69 Production Vessels 70 Flow Lines				106,000	106,000
71 Kod string					
72 Artificial Lift Equipmen	ıt			88,000	88,000
73 Compressor		-		5,500	5,500
74 Installation Costs				104,750	104,750
75 Surface Pumps 76 Downhole Pumps				12,625	12,625
77 Measurement & Meter I	nstallation			16,250	16,250
78 Gas Conditioning / Deh					
79 Interconnecting Facility	Piping			114,000	114,000
80 Gathering/Bulk Lines					-
81 Valves, Dumps, Control				45,000	45,000
82 Tank / Facility Contains 83 Flare Stack	nent			10,000	10,000
84 Electrical / Grounding				178,400	178,400
85 Communications / SCA	DA			50,000	50,000
86 Instrumentation / Safety				-	
·	TOTAL TANGIBLES >	655,498	0	941,025	1,596,523
	TOTAL COSTS >	2,909,276	3,108,185	1,081,375	7,517,022
		\$ 388	\$ 311		\$ 752
EPARED BY Colgate Ene	rgy:				
Drilling Engine	er: SS/RM/PS				
	er: iles Landry/Brady Adams				
Production Engine					
Troutedon Englis	CI. ECTIMIE				
lgate Energy APPROVAI	_:				
8 87					
Co-Cl		Co-C	CEO IW	VP - Op	erations
	WH		JW		CRM
VP - Land & Le	gal	VP - Geoscien	nces		
	BG		SO		
ON OPERATING PARTN	ER APPROVAL:				
Company Nan	ne:		Working Interest (%):		Tax ID:
Company Nan			. rozame microst (70).		
Signed 1					
6	by:		Date:		
			_	¬	
Tit			Approval:	Yes	No (mark one)

Colgate Energy

300 N. Marienfeld St., Ste. 1000 Midland, TX 79701 Phone (432) 695-4222 • Fax (432) 695-4063

DATE:	· · · · · · · · · · · · · · · · · · ·		ORIZATION FOR EXPEND	AFE NO.:	0
WELL NAME:	Red Eagle 18 State Com 13	1H		FIELD:	BONE SPRING
LOCATION:	Section 18, T19S-R28E			MD/TVD:	16081' MD / 8296' TVD
COUNTY/STATE:	Eddy County, New Mexico)		LATERAL LENGTH:	7,500
Colgate WI: GEOLOGIC TARGET:	TBSG			DRILLING DAYS: COMPLETION DAYS:	15 18.6
LLOLOGIC TARGET.	Drill a horizontal BSG well	and complete. AFE	includes drilling, comple		
REMARKS:	<u></u> -	<u> </u>			
		DRILLING	COMPLETION	PRODUCTION	TOTAL
INTANGIBLE	COSTS	COSTS	COSTS	COSTS	COSTS
1 Land/Legal/Regulatory 2 Location, Surveys & Damas	5	42,500 209,509	13,000	10,000	\$ 42,500 232,509
4 Freight / Transportation		34,270	31,500	10,000	65,770
5 Rental - Surface Equipmen		116,083	155,000	13,700	284,783
6 Rental - Downhole Equipm 7 Rental - Living Quarters		150,338 42,330	43,032 39,200		193,370 81,530
10 Directional Drilling, Surv	eys	378,981			378,981
11 Drilling 12 Drill Bits	_	702,498 72,080			702,498 72,080
13 Fuel & Power	_	183,526	521,706		705,232
14 Cementing & Float Equip 15 Completion Unit, Swab, C		175,060		26,000	175,060 26,000
16 Perforating, Wireline, Slice		-	282,875	9,000	291,875
17 High Pressure Pump Truc		-	46,000		46,000
18 Completion Unit, Swab, C 20 Mud Circulation System		96,666	105,400		105,400 96,666
21 Mud Logging		19,213			19,213
22 Logging / Formation Evalu 23 Mud & Chemicals	uation	8,792 324,950	6,000 344,601		14,792 669,551
24 Water	_	31,270	524,376		555,646
25 Stimulation	Dien	-	656,514 87,500		656,514
26 Stimulation Flowback & I 28 Mud/Wastewater Dispos		138,945	44,000		87,500 182,945
30 Rig Supervision / Enginee		118,862	96,000	9,800	224,662
32 Drlg & Completion Overh 35 Labor	nead	10,125 110,346	50,000	20,000	10,125 180,346
54 Proppant	_	-,-	988,882		988,882
95 Insurance	_	11,338	19,695	8,850	11,338
97 Contingency 99 Plugging & Abandonmen	-t	-	17,070	0,000	28,545
	TOTAL INTANGIBLES >	2,977,681	4,055,281	97,350	7,130,312
		DRILLING	COMPLETION	PRODUCTION	TOTAL
TANGIBLE C	OSTS	COSTS	COSTS	COSTS	COSTS
60 Surface Casing 61 Intermediate Casing	<u> </u>	87,952 247,724	\$	\$	\$ 87,952 247,724
62 Drilling Liner	_	-		-	-
63 Production Casing	_	530,990			530,990
64 Production Liner 65 Tubing	-	<u>-</u>		55,000	55,000
66 Wellhead	_	46,640		59,100	105,740
67 Packers, Liner Hangers 68 Tanks	-	10,600	-	4,500	15,100
69 Production Vessels	_	-			
70 Flow Lines	-	-			-
71 Rod string 72 Artificial Lift Equipment	_	<u>-</u>		88,000	88,000
73 Compressor	_				
74 Installation Costs 75 Surface Pumps	_	-		5,000	- L /WW
76 Downhole Pumps	_	-		5,000	5,000
77 Measurement & Meter Ins		-		7,500	7,500
78 Gas Conditioning / Dehyc 79 Interconnecting Facility P:					-
80 Gathering / Bulk Lines	_				
81 Valves, Dumps, Controlle 82 Tank / Facility Containme					-
83 Flare Stack					
84 Electrical / Grounding	_			90,900	90,900
85 Communications / SCADA 86 Instrumentation / Safety	A				
June 1	TOTAL TANGIBLES >	923,906	0	310,000	1,233,906
	TOTAL COSTS >	3,901,587	4,055,281	407,350	8,364,219
EPARED BY Colgate Energ	gy:				
Drilling Engineer	r: SS/RM/PS				
Completions Engineer					
Production Engineer					
gate Energy APPROVAL:					
Co-CEC)	Co-C	CEO	VP - Ope	rations
	WH		JW		CRM
VP - Land & Lega		VP - Geoscier			
	BG		SO		
N OPERATING PARTNE	ER APPROVAL:				
Company Name	2:		Working Interest (%):	ŗ	Γax ID:
C: 11			D. (
Signed by	·		Date:		
Title	e:		Approval:	Yes	No (mark one)

The costs on this AFE are estimates only and may not be construed as ceilings on any specific item or the total cost of the project. Tubing installation approved under the AFE may be delayed up to a year after the well has been completed. In executing this AFE, the Participant agrees to pay its proportionate share of actual costs incurred, including, legal, curative, regulatory, brokenage and well costs under the terms of the applicable joint operating agreement, regulatory order or other agreement covering this well. Participants shall be covered by and billed proportionately for Operator's well control and general liability insurance unless participant provides Operator a certificate evidencing its own insurance in an amount acceptable to the Operator by the date of spud.

Red Eagle 18 Communication Timeline

June, 2022 – Initial proposals sent for the Red Eagle 18 Wells

January 2023 – Updated proposals sent to parties

February 2023 – The following actions were taken for bad delivery or unknown parties

- Throughout the month of February non deliverable proposals were resent to additional addresses
- Colgate utilized a number of resources to locate parties or new addresses
 - o Employed land brokers to research online and county records
 - Utilized idiCore which is an subscription based online investigative search tool to locate last known addresses and other information about parties
 - o Searched obituaries to identify possible heirs to send notice to
 - Searched Secretary of State website for details regarding entities that had bad delivery or were not locatable

Various Months to April 2023 – Negotiated and reached a deal to purchase LoIn Energy. Closing in progress due to title issues. Spoke with Smith and Mars who eventually sold to Red River and they executed a JOA.

February March 2023 – Provided JOAs to requesting parties

March April 2023 – Negotiated JOA with Concho/Conoco and reached final agreement on format and resolved title questions raised by Concho

April 2023 – Agreed to use same FO letter agreement with Jalapeno

April 17, 2023 – Red River Energy Partners executed JOA

February 2022 to present – Several parties were unlocatable or have not executed a JOA.

Permian Resources Operating, LLC Case No. 23432 Exhibit A-5

APPLICATION OF PERMIAN RESOURCES OPERATING, LLC FOR COMPULSORY POOLING, EDDY COUNTY, NEW MEXICO.

CASE NO. 23432

SELF-AFFIRMED STATEMENT OF CHRISTOPHER CANTIN

- I am a geologist with Permian Resources Operating, LLC ("Permian Resources") 1. and am over 18 years of age. I have personal knowledge of the matters addressed herein am competent to provide this Self-Affirmed Statement.
 - I am familiar with the geological matters that pertain to the above-referenced case.
- 3. Exhibit B-1 is a regional locator map that identifies the Red Eagle project area, in proximity to the Capitan Reef within the Delaware Basin, for the Bone Spring horizontal spacing units that are the subject of these applications.
- 4. Exhibit B-2 is a cross section location map for the proposed horizontal spacing unit ("Unit") within the Bone Spring formation. The approximate wellbore paths for the proposed Red Eagle 18 State Com 121H and Red Eagle 18 State Com 131H wells ("Wells") are represented by dashed lines. Existing producing wells in the targeted interval are represented by solid lines. This map identifies the cross-section running from A-A' with the cross-section wells name and a black line in proximity to the proposed Wells.
- 5. Exhibit B-3 is a Second Bone Spring (SBSG) Structure map on the base of the Second Bone Spring formation in TVD subsea with a contour interval of 50 ft. The map identifies the approximate wellbore path for the Red Eagle 18 State Com 121H proposed Well with an orange dashed line. It also identifies the location of the cross-section running from A-A' in proximity to the proposed well. The data points are indicated by red triangles. The map demonstrates the formation is gently dipping to the east-

Permian Resources Operating, LLC Case No. 23432 Exhibit B

Received by OCD: 4/18/2023 4:54:52 PM

southeast in this area. I do not observe any faulting, pinch-outs, or geologic impediments to developing the targeted intervals with horizontal wells.

- 6. Exhibit B-4 is a Third Bone Spring (TBSG) Structure map on the top of the Third Bone Spring formation in TVD subsea with a contour interval of 50 ft. The map identifies the approximate wellbore path for the Red Eagle 18 State Com 131H proposed Well with a red dashed line. It also identifies the location of the cross-section running from A-A' in proximity to the proposed well. The data points are indicated by red triangles. The map demonstrates the formation is gently dipping to the east-southeast in this area. I do not observe any faulting, pinchouts, or geologic impediments to developing the targeted intervals with horizontal wells.
- 7. **Exhibit B-5** identifies three wells penetrating the targeted interval I used to construct a structural cross-section from A to A'. The structural cross section from west to east shows the regional dip to the East-Southeast for the proposed Wells. I used these well logs because they penetrate the targeted interval, are of good quality, and are representative of the geology in the area. The target zones for the proposed Wells are in the Bone Spring formation, which is consistent across the units. The approximate well-paths for the proposed Wells are indicated by dashed lines to be drilled from east to west across the units.
- 8. **Exhibit B-6** is a stratigraphic cross-section from A to A' using the representative wells identified on Exhibit B-4. It contains gamma ray, resistivity, and porosity logs. The cross section is oriented from west to east and is hung on the top of the Wolfcamp Formation. The proposed landing zones for the Wells are labeled on the exhibit. The approximate well-paths for the proposed Wells are indicated by dashed lines to be drilled from east to west across the units. This cross-section demonstrates the target intervals are continuous across the Unit.
- 9. Exhibit B-7 is a gun barrel diagram that shows the Red Eagle 18 State Com 121H and Red Eagle 18 State Com 131H wells in the Bone Spring formation.

Received by OCD: 4/18/2023 4:54:52 PM

10. In my opinion, a lay down orientation for the Wells is appropriate to properly develop the subject acreage because of consistent rock properties throughout the Unit and is the preferred fracture orientation in this portion of the trend.

11. Based on my geologic study of the area, the targeted interval underlying the Unit is suitable for development by horizontal wells and the tracts comprising the Unit will contribute more or less equally to the production of the Wells.

12. In my opinion, the granting of Permian Resources' application will serve the interests of conservation, the protection of correlative rights, and the prevention of waste.

13. The exhibits attached hereto were either prepared by me or under my supervision or were compiled from company business records.

14. I understand this Self-Affirmed Statement will be used as written testimony in this case. I affirm my testimony above is true and correct and is made under penalty of perjury under the laws of the State of New Mexico. My testimony is made as of the date identified next to my signature below.

Christopher Cantin

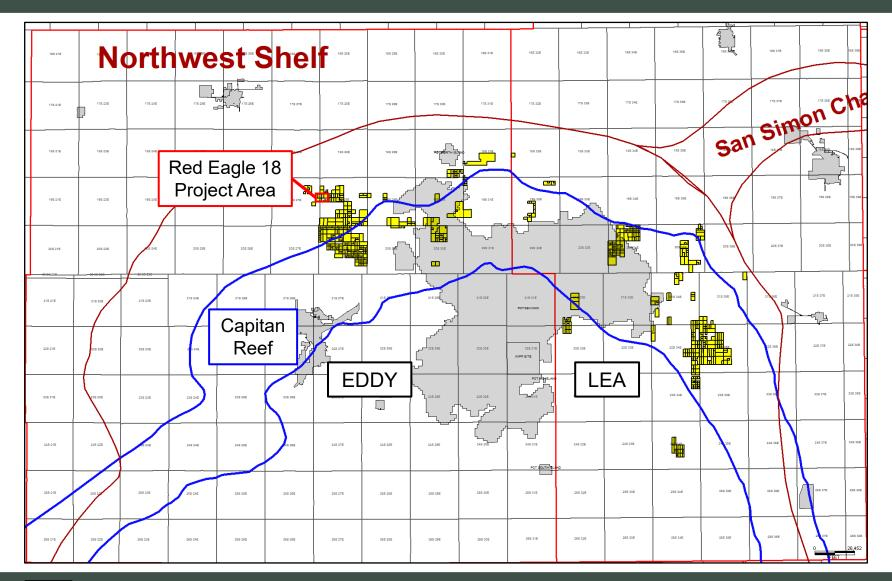
04/14/2023 Date

Case No. 23432

Exhibit B-1



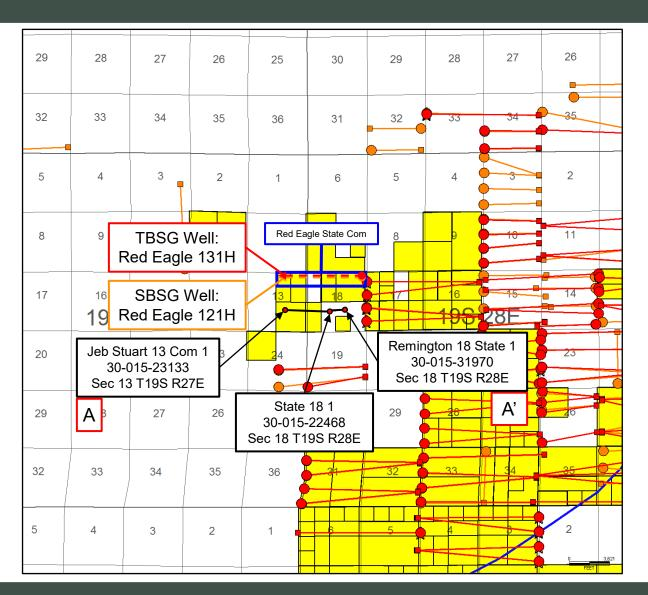




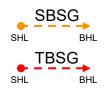
Permian Resources Operating, LLC Page 26 of 101 Case No. 23432 Exhibit B-2

Cross-Section Locator Map Red Eagle 18 State Com 121H, 131H

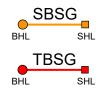




Proposed Wells



Producing Wells

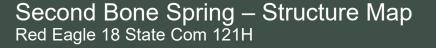


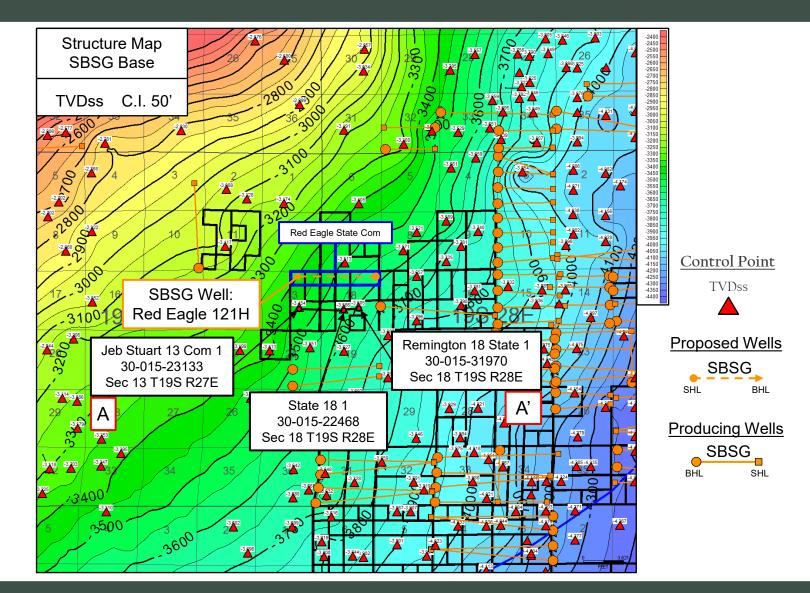
Permian Resources



Exhibit B-3



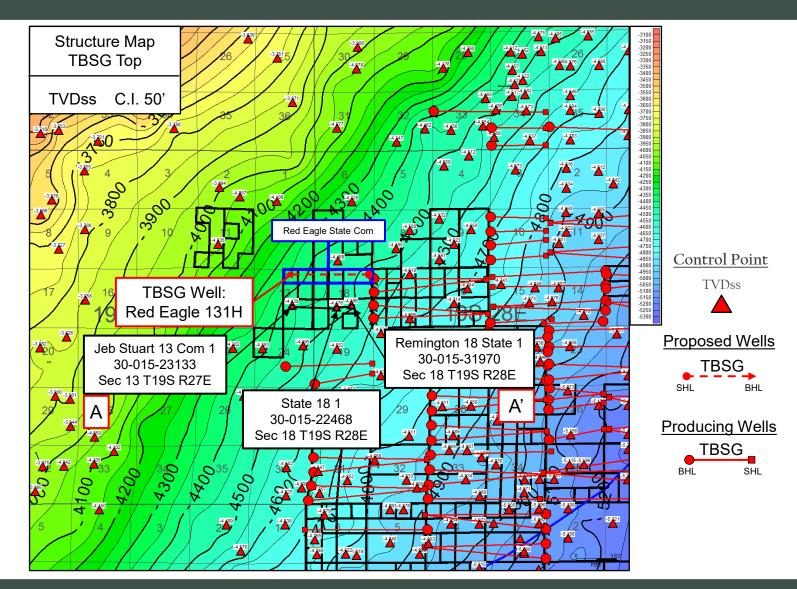




Permian Resources

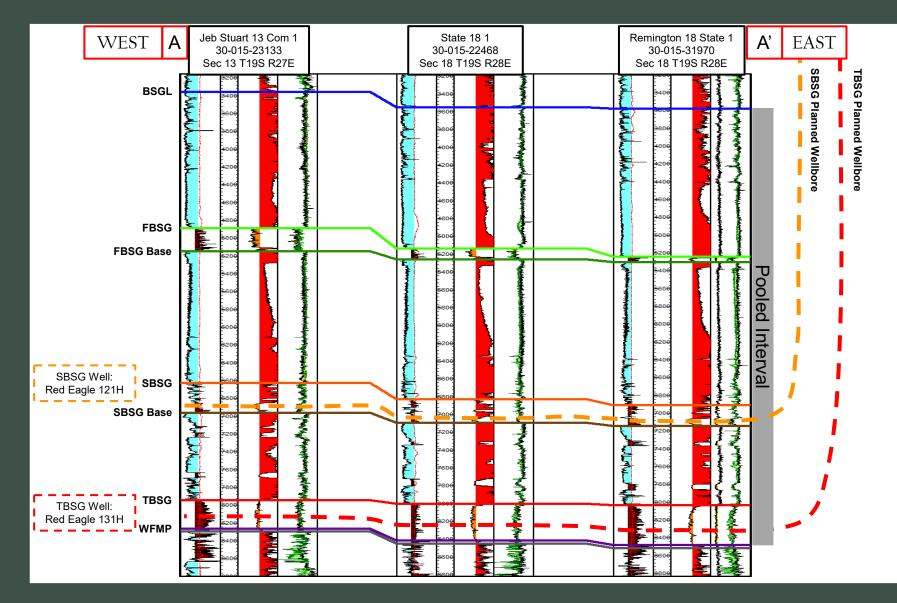


Third Bone Spring – Structure Map Red Eagle 18 State Com 131H

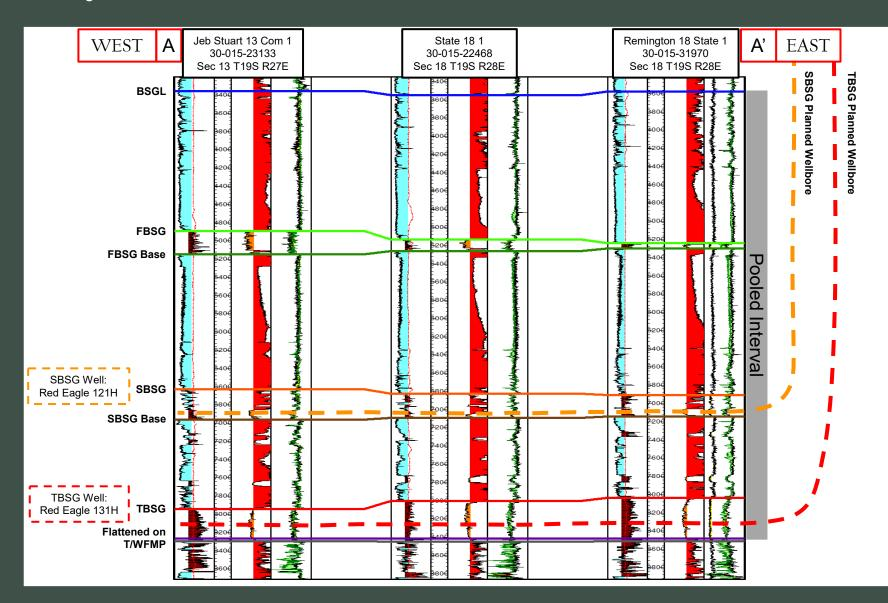


Permian Resources

Structural Cross-Section A-A' Red Eagle State Com 121H, 131H



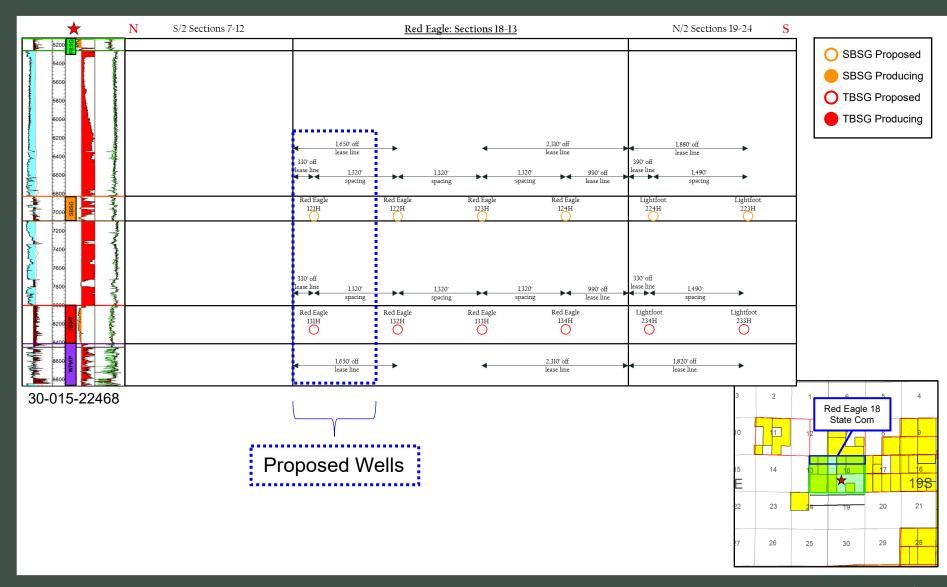
Stratigraphic Cross-Section A-A' Red Eagle State Com 121H, 131H



Permian Resources Operating, I. Page 31 of 101 Case No. 23432 Exhibit B-7

Gun Barrel Development Plan Red Eagle 18 State Com 121H, 131H





APPLICATION OF PERMIAN RESOURCES OPERATING, LLC FOR COMPULSORY POOLING, EDDY COUNTY, NEW MEXICO.

CASE NO. 23432

SELF-AFFIRMED STATEMENT OF DANA S. HARDY

1. I am attorney in fact and authorized representative of Permian Resources Operating,

LLC, the Applicant herein.

2. I am familiar with the Notice Letter attached as **Exhibit C-1** and caused the Notice

Letter, along with the Application in this case, to be sent to the parties set out in the chart attached

as Exhibit C-2.

3. Exhibit C-2 also provides the date each Notice Letter was sent and the date each

return was received.

4. Copies of the certified mail green cards and white slips are attached as **Exhibit C-**

3 as supporting documentation for proof of mailing and the information provided on Exhibit C-2.

5. I understand this Self-Affirmed Statement will be used as written testimony in the

subject cases. I affirm that my testimony above is true and correct and it made under penalty of

perjury under the laws of the State of New Mexico. My testimony is made as of the date

handwritten next to my signature below.

/s/ Dana S. Hardy

Dana S. Hardy

April 17, 2023

Date

Permian Resources Operating, LLC Case No. 23432 Exhibit C



HINKLE SHANOR LLP

ATTORNEYS AT LAW
P.O. BOX 2068
SANTA FE, NEW MEXICO 87504
505-982-4554 (FAX) 505-982-8623

WRITER: Dana S. Hardy, Partner dhardy@hinklelawfirm.com

March 31, 2023

<u>VIA CERTIFIED MAIL</u> RETURN RECEIPT REQUESTED

TO ALL PARTIES ENTITLED TO NOTICE

Re: Case Nos. 23432, 23433, & 23434 – Applications of Permian Resources Operating, LLC for Compulsory Pooling, Eddy County, New Mexico.

To whom it may concern:

This letter is to advise you that the enclosed applications were filed with the New Mexico Oil Conservation Division. The hearing will be conducted on **April 20, 2023**, beginning at 8:15 a.m.

Hearings are currently conducted remotely. To participate in the electronic hearing, see the instructions posted on the OCD Hearings website: https://www.emnrd.nm.gov/ocd/hearing-info/. You are not required to attend this hearing, but as an owner of an interest that may be affected by this application, you may appear and present testimony. Failure to appear at that time and become a party of record will preclude you from challenging the matter at a later date.

Pursuant to Division Rule 19.15.4.13.B, a party who intends to present evidence at the hearing shall file a pre-hearing statement and serve copies on other parties, or the attorneys of parties who are represented by counsel, at least four business days in advance of a scheduled hearing, but in no event later than 5:00 p.m. Mountain Time, on the Thursday preceding the scheduled hearing date. The statement must be submitted through the OCD E-Permitting system (https://www.apps.emnrd.nm.gov/ocd/ocdpermitting/) or via e-mail to ocd.hearings@emnrd.nm.gov and should include: the names of the parties and their attorneys, a concise statement of the case, the names of all witnesses the party will call to testify at the hearing, the approximate time the party will need to present its case, and identification of any procedural matters that are to be resolved prior to the hearing.

Please contact Mark Hajdik, Senior Staff Landman, at mhajdik@colgateenergy.com or 432-257-3886, if you have questions regarding these matters.

Sincerely,

/s/ Dana S. Hardy

Dana S. Hardy

Enclosure

Permian Resources Operating, LLC Case No. 23432 Exhibit C-1

PO BOX 10 ROSWELL, NEW MEXICO 88202 (575) 622-6510 FAX (575) 623-9332 7601 JEFFERSON ST NE · SUITE 180 ALBUQUERQUE, NEW MEXICO 87109 505-858-8320 (FAX) 505-858-8321 PO BOX 2068 SANTA FE, NEW MEXICO 87504 (505) 982-4554 FAX (505) 982-8623

APPLICATION OF PERMIAN RESOURCES OPERATING, LLC FOR COMPULSORY POOLING, EDDY COUNTY, NEW MEXICO.

CASE NO. 23432-23434

NOTICE LETTER CHART

PARTY	NOTICE LETTER SENT	RETURN RECEIVED
Abuelo, LLC	03/31/23	04/06/23
21 Crook Dr.		
Artesia, NM 88210		
Apache Corporation	03/31/23	04/11/23
2000 Post Oak Boulevard		
Houston, Texas 77056		No signature.
COG Operating LLC	03/31/23	04/07/23
600 West Illinois Avenue		
Midland, Texas 79701		
CRM 2018, L.P.	03/31/23	04/18/23
1999 Bryan St Ste 900		
Dallas, TX 75201-3140		
Chevron U.S.A Inc.	No physical letter sent.	Accepted email service on
		04/18/23.
Chi Energy, Inc.	03/31/23	04/05/23
212 N Main St # 212		
Midland, TX 79701		
Thomas A. Crow, Trustee of the	03/31/23	04/07/23
Mark E. Boling Revocable Trust		
8210 Louisiana Blvd NE, Suite B		
Albuquerque, NM 87113		
Devon SFS Operating	03/31/23	04/13/23
333 W Sheridan Ave		
Oklahoma City, OK 73102		
Diasu	03/31/23	04/14/23
600 Travis Street Suite 7050		
Houston, TX 77002		Return to sender.
EOG Resources Inc.	03/31/23	04/07/23
5509 Champions Dr		
Midland, TX 79706		
Ergodic Resources, LLC	03/31/23	04/06/23
727 Three Cross		
Roswell, NM 88201		

Permian Resources Operating, LLC Case No. 23432 Exhibit C-2

APPLICATION OF PERMIAN RESOURCES OPERATING, LLC FOR COMPULSORY POOLING, EDDY COUNTY, NEW MEXICO.

CASE NO. 23432-23434

NOTICE LETTER CHART

Estate of Mary Ellen Kersey	03/31/23	Per USPS Tracking
1272 Scenic Gulf Dr Unit 1103		(Last checked 04/17/23):
Miramar Beach, FL, 32550		
		04/12/23 – Delivery
		attempted.
Estates of Will Holt & Vina Holt	03/31/23	04/11/23
100 Stalling Ln		
Erwin, TN 37650		
Featherstone Development Co.	03/31/23	04/06/23
400 N Pennsylvania, Suite 850		
Roswell, NM 88201		
Terry Felter and w, Judith A. Felter	03/31/23	04/10/23
6623 Shinnecock Hills Dr		
Houston, TX, 77069		
Bill Fenn	03/31/23	04/10/23
P.O. Box 1757		
Roswell, New Mexico 88202		
Louis Fischbein		
(Address Unknown)		
Free Ride, LLC, a NM LLC	03/31/23	04/06/23
PO Box 429		
Roswell, New Mexico 88202		
Harvard Petroleum Corporation	03/31/23	04/06/23
P.O. Box 936		
Roswell, New Mexico 88202		
JAP Oil Corp.	03/31/23	04/05/23
c/o E E Palmer		
310 College Ave		
Levelland, TX 79336-4106		
Jalapeno Corporation	03/31/23	04/05/23
1429 Central Avenue NW		
Albuquerque, New Mexico 87104		
Meredith W. Jones (deceased)		
(address unknown)		

APPLICATION OF PERMIAN RESOURCES OPERATING, LLC FOR COMPULSORY POOLING, EDDY COUNTY, NEW MEXICO.

CASE NO. 23432-23434

NOTICE LETTER CHART

Meredith W. Jones and Betty Sue	03/31/23	04/14/23
Jones, Trustees fbo Pamela Sue		
Jones, Deborah Jones, and Mark M.		Return to sender.
Jones		
520 Navajo Rd		
Los Alamos, NM, 87544		
KMF Land, LLC	03/31/23	04/14/23
1144 15th St Ste 2650		
Denver, CO 80202		Return to sender.
Loco Hills Production Co, LLC	03/31/23	04/14/23
412 S 3rd St		
Artesia, NM 88210		Return to sender.
LoIn Energy Corporation	03/31/23	04/07/23
P.O. Box 1059		
La Grange, Texas 78945		
MCM Permian, LLC	03/31/23	04/06/23
3811 Turtle Creek Blvd, Ste 1100		
Dallas, TX 75219-4487		
MRC Permian Company	03/31/23	Per USPS Tracking
5400 LBJ Freeway		(Last checked 04/17/23):
Suite 1500		
Dallas, Texas 75240		04/03/23 – Delivered to
		front desk, reception, or
		mail room.
Marathon Oil Company	03/31/23	04/07/23
990 Town and Country Blvd		
Houston, TX 77024		
Mark Wilson Family Partnership,	03/31/23	04/14/23
L.P., a TX LP		
PO Box 2415		
Midland, TX 79702-2415		
Judyann Medeiros, Trustee of the	03/31/23	04/06/23
Margaret Kersey Holcomb Trst		
dated March 22, 1993		
3350 Thunder Rd		
Alamogordo, NM, 88310		

STATE OF NEW MEXICO DEPARTMENT OF ENERGY, MINERALS AND NATURAL RESOURCES OIL CONSERVATION DIVISION

APPLICATION OF PERMIAN RESOURCES OPERATING, LLC FOR COMPULSORY POOLING, EDDY COUNTY, NEW MEXICO.

CASE NO. 23432-23434

NOTICE LETTER CHART

Judyann Medeiros, Trustee of the Thelma Kersey Methvin Trust dated 04/30/1987	03/31/23	04/06/23
3350 Thunder Rd Alamogordo, NM, 88310		
Mewbourne Oil Company	03/31/23	04/05/23
500 W Texas #1020	03/31/23	0 1/ 03/ 23
Midland, TX 79701		
Gary N. Pointer & w, Janie C.	03/31/23	04/07/23
Pointer		
5497 FM 2867 E		
Henderson, TX, 75654		
Red River Energy Partners, LLC PO Box 2455	03/31/23	04/14/23
Midland, TX 79702		
Santo Legado, LLC 101 South 4th Street # B Artesia, NM 88210	03/31/23	04/06/23
Steve Sell, MSU	03/31/23	Per USPS Tracking
507 North Marienfeld, Suite 100	03/31/23	(Last checked 04/17/23):
Midland, Texas 79701		(Last encored o W1 W23).
1,11,01,011,01		04/03/23 – Delivered to
		individual at the address.
Sharbro Energy LLC	03/31/23	04/06/23
327 West Main Street		
Artesia, New Mexico 88210		
Silverhair, LLC	03/31/23	04/10/23
1301 Lewis Rd.		
Artesia, NM 88210		
Slayton Investments, LLC	03/31/23	04/06/23
P. O. Box 2035		
Roswell, NM 88202 – 2035		
Heather Lynn Smith, SP	03/31/23	Per USPS Tracking
33268 N Falcon Trl		(Last checked 04/17/23):
Queen Creek, AZ, 85142		04/09/22 D 1:
		04/08/23 – Delivery
		attempted.

STATE OF NEW MEXICO DEPARTMENT OF ENERGY, MINERALS AND NATURAL RESOURCES OIL CONSERVATION DIVISION

APPLICATION OF PERMIAN RESOURCES OPERATING, LLC FOR COMPULSORY POOLING, EDDY COUNTY, NEW MEXICO.

CASE NO. 23432-23434

NOTICE LETTER CHART

Heather Oakland Smith, SP	03/31/23	Per USPS Tracking
203 Anita Drive		(Last checked 04/17/23):
Holbrook, AZ 85025		,
		04/08/23 – Delivery
		attempted.
Jennifer Nicole Smith, SP	03/31/23	Per USPS Tracking
1118 Centennial Rd		(Last checked 04/17/23):
Fort Collins, CO, 80525		
		04/07/23 – Item in transit
		to next facility.
Springwood Minerals 6, LP	03/31/23	04/06/23
PO Box 3579		
Midland, TX 79702-3579		
Suco Energy Partners, LP	03/31/23	04/07/23
4201 FM 1960 Rd West, Suite 400		
Houston, Texas 77068		
TD Minerals LLC	03/31/23	04/06/23
8111 Westchester Dr Ste 900		
Dallas, TX 75225-6146		
Yates Brothers, a partnership	03/31/23	04/10/23
PO Box 1394		
Artesia, NM 88211		
WPX Energy Permian, LLC	No physical letter sent.	Accepted email service on
		04/18/23.
ZPZ Delaware I LLC	03/31/23	04/13/23
2000 Post Oak Boulevard		
Houston, Texas 77056		

8684	U.S. Postal Service™ CERTIFIED MAIL® RECEIPT Domestic Mail Only	
	For delivery information, visit our website at www.usps.com®.	
1183	OFFICIAL HOF	
7	TA NM E	
1670 0002 1	Certified Mail Fee \$ Extra Services & Fees (check box, add fee as appropriate) Return Receipt (hardcopy)	
ш	\$ 7	
7022	Sen' To Abuelo, LLC 21 Crook Dr. Artesia, NM 88210 Citi 23432-23434 Permian - Red Eagle	
	PS Form 3800, April 2015 PSN 7530-02-000-9047 See Reverse for Instructions	




Permian Resources Operating, LLC Case No. 23432 Exhibit C-3 Released to Imaging: 4/18/2023 4:58:46 PM



SENDER: COMPLETE THIS SECTION	COMPLETE THIS SECTION ON DELIVERY
 Complete items 1, 2, and 3. Print your name and address on the reverse so that we can return the card to you. Attach this card to the back of the mailpiece, or on the front if space permits. 	A. Signature X Agent Addressee B. Received by (Printed Name) C. Date of Delivery
COG Operating LLC 600 West Illing Avenue Midland, Texas 79701 23432-23434 Permian - Red Eagle	D. Is delivery address different from item 1? Yes If YES, enter delivery address below: No MAR 0 7 2023 APR
9590 9402 7635 2122 8897 75 2 Article Number (Temples for Lands & 767) 7022 1670 0002 1183 8767	3. Service Type Hinkle Snanor LL Priority Mail Express® □ Adult Signature Santa Fe NM 875th Registered Mail™ □ Adult Signature Restricted Delivery □ Certified Mail® □ Certified Mail® □ Certified Mail Restricted Delivery □ Collect on Delivery □ Collect on Delivery Restricted Delivery □ Insured Mail □ Insured Mail □ Insured Mail Restricted Delivery (over \$500)
PS Form 3811, July 2020 PSN 7530-02-000-9053	Domestic Return Receipt

	U.S. Postal Service™		
	CERTIFIED MAIL® RECEIPT		
34	Domestic Mail Only		
H	For delive	ry information visit	
m	T OF GENTE	ry information, visit our website at www.usps.com®.	
~	OFFICIALISE		
	Certified Mail F		
086	\$ (65)		
	Return Receipt (hardcopy) Return Receipt (electronic) Certified Mail Restricted Delivery Adult Signature Required Adult Signature Restricted Delivery \$		
0000			
	Postage	14 0 14	
0600	\$	7.	
	Total Postage	and Fees	
	\$	1	
	Sent To		
E I	Street and Ap	CRM 2018, L.P.	
7020	eoc. and rip	1999 Bryan St Ste 900 Dallas, TX 75201-3140	
	City, State, Zi	23432-23434 Permian – Red Eagle	
	PS Form 3800	April 2015 PSN 7530-02-000-9047 See Reverse for Instructions	



Record of Email Notice to Chevron U.S.A. Inc.



From: Moss, Grace < Grace. Davenport@chevron.com>

Sent: Tuesday, April 18, 2023 11:48 AM

To: Mark Hajdik < Mark. Hajdik @permianres.com>

Subject: RE: -EXTERNAL- FW: Uluru 121H, 122H, 131H, & 132H Wells

WARNING: The sender of this email could not be validated and may not match the person in the "From" field.

I'd say its acceptable given Chevron's lack of WI/options.

Thanks Mark,

Grace Davenport Moss

Land Representative- Transactions Tel 713-372-0575

From: Mark Hajdik < Mark. Hajdik@permianres.com >

Sent: Tuesday, April 18, 2023 11:36 AM

To: Moss, Grace < <u>Grace.Davenport@chevron.com</u>>

Subject: [**EXTERNAL**] RE: -EXTERNAL- FW: Uluru 121H, 122H, 131H, & 132H Wells

Be aware this external email contains an attachment and/or link.

Ensure the email and contents are expected. If there are concerns, please submit suspicious messages to the Cyber Intelligence Center using the Report Phishing button.

Are you all good with considering the email of the PDF sufficient notice?

Thanks,

Mark

Mark Hajdik

Permian Resources

From: Moss, Grace < <u>Grace.Davenport@chevron.com</u>>

Sent: Tuesday, April 18, 2023 11:00 AM

To: Mark Hajdik < <u>Mark. Hajdik@permianres.com</u>>

Subject: RE: -EXTERNAL- FW: Uluru 121H, 122H, 131H, & 132H Wells

WARNING: The sender of this email could not be validated and may not match the person in the "From" field.

Hi Mark,

We did send our pre-payment for the Uluru wells.

Thanks for the notice on the Red Eagle. I'll socialize for awareness.

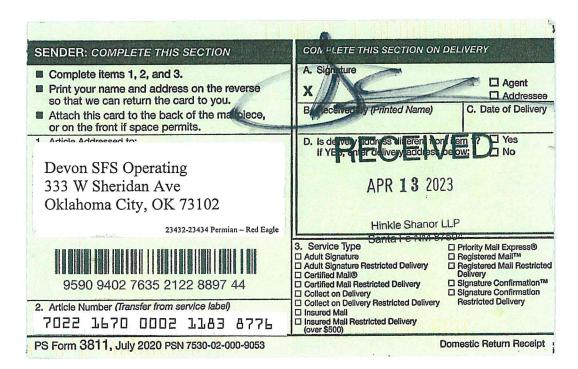
Thanks,

Grace Davenport MossLand Representative- Transactions
Tel 713-372-0575

EE	U.S. Postal Service™ CERTIFIED MAIL® RECEIPT Domestic Mail Only
TJ.	For delivery information, visit our website at www.usps.com®.
L-	OFFICIAL USE
1980	Certified Mail Fee
50	\$ 200
	Extra Services & Fees (check box, add fee as appropriate)
	Return Receipt (hardcopy) \$
0000	Certified Mail Restricted Delivery \$ Here
	Adult Signature Required \$
	Adult Signature Restricted Delivery \$
0600	Postage
	\$
H	Total Postage and Fees
	Total Postage and Fees \$ Sout To
	Sent 10
	Chi Energy, Inc. Street and Ap 212 N Main St # 212
7020	Midland, TX 79701
	City, State, Zl. 23432-23434 Permian - Red Eagle
	PS Form 3800, April 2015 PSN 7530-02-000-9047 See Reverse for Instructions

SENDER: COMPLETE THIS SECTION	COMPLETE THIS SECTION ON DELIVERY
 ■ Complete items 1, 2, and 3. ■ Print your name and address on the reverse so that we can return the card to you. ■ Attach this card to the back of the mailpiece, or on the front if space permits. 1. Article Addressed to: Chi Energy, Inc. 212 N Main St. # 212 Midland, TX 79701 	A. Signature X
9590 9402 7635 2122 8890 72 /	3. Service Type □ Adult Signature Restricted Delivery □ Certified Mail Restricted Delivery □ Certified Mail Restricted Delivery □ Collect on Delivery Restricted Delivery □ Insured Mail □ Insured Mail Restricted Delivery □ Signature Confirmation Restricted Delivery □ Insured Mail Restricted Delivery
PS Form 3811, July 2020 PSN 7530-02-000-9053	Domestic Return Receipt

ham and	
SENDER: COMPLETE THIS SECTION	COMPLETE THIS SECTION ON DELIVERY
 Complete items 1, 2, and 3. Print your name and address on the reverse so that we can return the card to you. Attach this card to the back of the mailpiece, or on the front if space permits. 	A. Signature X. C. Agent A Addressee B. Received by (Printed Name) C. Date of Delivery
1. Article Addressed to:	D. Is delivery address different from item 1? ☐ Yes If YES, enter delivery address below: ☐ No
Thomas A. Crow, Trustee of the Mark E. Joling Revocable Trust 8210 Louisiana Blvd NE, Suite B Albuquerque, NM 87113	RECEIVED AFR 0 7 2023
9590 9402 7635 2122 8888 15	3. Service Type □ Adult Signature Heating of University □ Adult Signature Heating of University □ Certified Mail® □ Certified Mail® Restricted Delivery □ Collect on Delivery Restricted Delivery □ Collect on Delivery Restricted Delivery □ Collect on Delivery Restricted Delivery
2. Article Number (Transfer from service label) 7022 1670 0002 1163 6691	☐ Insured Mail ☐ Insured Mail Restricted Delivery (over \$500)
PS Form 3811, July 2020 PSN 7530-02-000-9053	Domestic Return Receipt

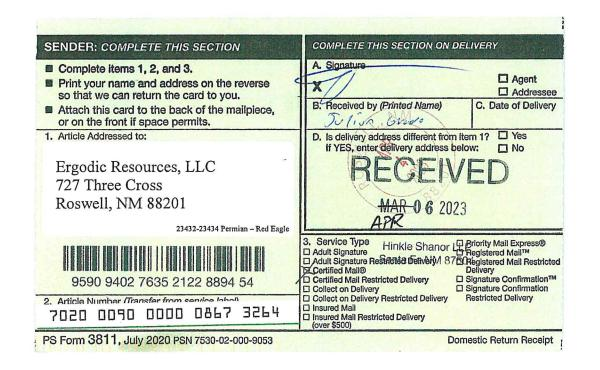


미디	U.S. Postal Service [™] CERTIFIED MAIL [®] RECEIPT Domestic Mail Only
85	For delivery information, visit our website at www.usps.com®.
0002 1183	Certified Mail Fee \$ Extra Services & Fees (check box, add fee as appropriate) Return Receipt (nardcopy) Return Receipt (electronic) Certified Mail Restricted Delivery \$
1670 OO	Adult Signature Required \$ Adult Signature Restricted Delivery \$ Postage
F	Total Postage and Fees
7022	Sent To EOG Resources Inc. 5509 Champions Dr Midland, TX 79706 23432-23434 Permian – Red Eagle
	PS Form 3800, April 2015 PSN 7530-02-000-9047 See Reverse for Instructions



Received by OCD: 4/18/2023 4:54:52 PM

7	U.S. Postal Service [™] CERTIFIED MAIL [®] RECEIPT Domestic Mail Only
7 32	For delivery information, visit our website at www.usps.com*.
0000 0867	Certified Mail Fee \$ Extra Services & Fees (check box, add fee as appropriate) Return Receipt (hardcopy) Return Receipt (electronic) \$ Certified Mail Restricted Delivery \$
30 OFOO	Adult Signature Required \$ Adult Signature Restricted Delivery \$ Postage \$ Total Postage and Fees
7020	Sent To Freedic Resources, LLC MAIN POS
7	227 Three Cross Roswell, NM 88201




8912	U.S. Postal Service™ CERTIFIED MAIL® RECEIPT Domestic Mail Only
=0	For delivery information, visit our website at www.usps.com®.
1183	OFFICIAL USE:
. 2000	Extra Services & Fees (check box, add fee as appropriate) Return Receipt (inardcopy) \$ Return Receipt (electronic) \$ Certified Mail Restricted Delivery \$ Adult Signature Required \$ Here
1670	Adult Signature Restricted Delivery \$
7022	Estates of Will Holt & Vina Holt 100 Stalling Ln Erwin, TN 37650 23432-23434 Permian – Red Eagle
	PS Form 3800, April 2015 PSN 7530-02-000-9047 See Reverse for Instructions

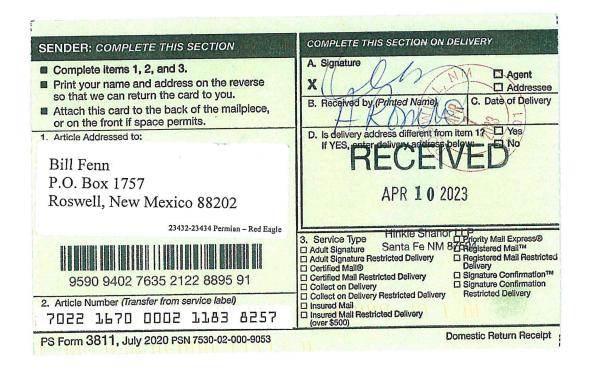
The state of the s		
SENDER: COMPLETE THIS SECTION	COMPLETE THIS SECTION ON DELIVERY	
 Complete items 1, 2, and 3. Print your name and address on the reverse so that we can return the card to you. Attach this card to the back of the mailpiece, or on the front if space permits. 	A. Signature X A Gent Addressee B. Received by (Printed Name) C. Date of Delivery C. Date of Delivery	
1. Article Addressed to: Estates of Will Holt & Vina Holt 100 Stalling Ln Erwin, TN 37650	D. Is delivery address different from item 1? Ves If YES extra delivery address below: No APR 11 2023	
23432-23434 Permian – Red Eagle		
9590 9402 7635 2122 8889 38	3. Service Type Stanor LTD Priority Mall Express® □ Adult Signature Santa Fe NM 87504 Registered Mall™ □ Adult Signature Restricted Delivery □ Certified Mall Restricted Delivery □ Collect on Delivery □ Collect on Delivery	
2. Article Number (Transfer from service label)	Collect on Delivery Restricted Delivery Restricted Delivery	
	☐ Insured Mail Restricted Delivery (over \$500)	
PS Form 3811, July 2020 PSN 7530-02-000-9053	Domestic Return Receipt	

57	U.S. Postal Service [™] CERTIFIED MAIL [®] RECEIPT Domestic Mail Only
Ē	For delivery information, visit our website at www.usps.com®.
E 2980	OFFICIAL USE
=0	(8)
	\$ Extra Services & Fees (check box, add fee as appropriate)
0000	Return Receipt (hardcopy) \$ Return Receipt (electronic) \$ Postmark Certified Mail Restricted Delivery \$ Adult Signature Required \$ Adult Signature Restricted Delivery \$ Adult Signature Restricted Delivery \$
	Postage / 47
0600	\$ / 6/
	Total Postage and Fees
	\$ Sent To
	Sent To
7020	Featherstone Development Co. 400 N Pennsylvania, Suite 850 Roswell, NM 88201 23432-23434 Permian - Red Eagle
	PS Form 3800, April 2015 PSN 7530-02-000-9047 See Reverse for Instructions



	U.S. Postal Service [™] CERTIFIED MAIL [®] RECEIPT
7. 10	Domestic Mail Only
m	For delivery information, visit our website at www.usps.com*.
2900 0000	\$ Extra Services & Fees (check box, add fee as appropriate) Return Receipt (hardcopy)
0600	Postage \$ Total Postage and Fees
7020	Sent To Terry Felter and w, Judith A. Felter Street and Ap 6623 Shinnecock Hills Dr Houston, TX, 77069 City, State, Zi. 23432-23434 Permian – Red Eagle
	PS Form 3800, April 2015 PSN 7530-02-000-9047 See Reverse for Instructions





1 0	U.S. Postal Service [™] CERTIFIED MAIL® RECEIPT Domestic Mail Only
Ę	For delivery information, visit our website at www.usps.com®.
	OFFICIALUSE
0867	Certified Mail Fee
20	\$ (6)
	Extra Services & Fees (check box, add fee as appropriate) Return Receipt (hardcopy) \$
0000	Return Receipt (electronic) \$Postmark
	Return Receipt (electronic) Postricit Here Here
	Adult Signature Required \$
0600	Postage
	s
	Total Postage and Fees
	5
7020	Sent To Free Ride, LLC, a NM LLC
	Street and At PO Box 429
~	Roswell, New Mexico 88202
	City, State, Zi
	PS Form 3800, April 2015 PSN 7530-02-000-9047 See Reverse for Instructions

SENDER: COMPLETE THIS SECTION	COMPLETE THIS SECTION ON DELIVERY
 Complete items 1, 2, and 3. Print your name and address on the reverse so that we can return the card to you. Attach this card to the back of the mailpiece, or on the front if space permits. 	A. Signature X
1. Article Addressed to: Free Ride, LLC, a NM LLC PO Box 429 Roswell, New Mexico 88202	D. Is delivery address different from item 1? Yes If YES, enter delivery address below: No RECEIVED ARR 0 6 2023
9590 9402 7635 2122 8894 61 2. Article Number (Transfer from service lebel)	3. Service Type
7020 0090 0000 0867 3240 PS Form 3811, July 2020 PSN 7530-02-000-9053	Insured Mail Restricted Delivery (over \$500) Domestic Return Receipt

1	U.S. Postal Service™ CERTIFIED MAIL® RECEIPT Domestic Mail Only
-Cu	For delivery information, visit our website at www.usps.com®.
ш	OFFICIAL USE
118	Certified Mail Fee
	Extra Services & Fees (check box, add fee as appropriate) Return Receipt (hardcopy) \$ Return Receipt (electronic) \$ Postmark
2000	Gertified Mall Restricted Delivery \$ Here
	Adult Signature Restricted Delivery \$ Postage
1670	\$ Total Postage and Fees
LI LI	Sent To
705	Harvard Petroleum Corporation P.O. Box 936 Roswell, New Mexico 88202 Z3432-23434 Pennian - Red Eagle
	PS Form 3800, April 2015 PSN 7530-02-000-9047 See Reverse for Instructions

SENDER: COMPLETE THIS SECTION	COMPLETE THIS SECTION ON DELIVERY
 Complete items 1, 2, and 3. Print your name and address on the reverse so that we can return the card to you. Attach this card to the back of the mailpiece, or on the front if space permits. 	A. Signature X Bull Dil Agent Di Addressee B. Received by (Printed Name) C. Date of Delivery
Harvard Petroleum Corporation P.O. Box 936 Poswell, New Mexico 88202 23432-23434 Permian - Red Eagle	D. Is delivery address different from Item 12 Yes If YES, enter delivery address below: No MAR 0 6 2023 A7R 4
9590 9402 7635 2122 8895 84 2. Article Number (Transfer from service label) 7022 1670 0002 1183 8264	3. Service Type Adult Signature Adult Signature Restricted Delivery Certified Mail® Certified Mail® Collect on Delivery Insured Mail Insured Mail Restricted Delivery (over \$500)
PS Form 3811, July 2020 PSN 7530-02-000-9053	Domestic Return Receipt

3271	U.S. Postal Service [™] CERTIFIED MAIL [®] RECEIPT Domestic Mail Only For delivery information, visit our website at www.usps.com [®] .
m	A TOTAL OF THE STATE OF THE STA
r-	UPFICIAL USE
	Certified Mail Fee
1980	S CAPITE MAY SE
	Extra Services & Fees (check box, add fee as appropriate)
	Return Receipt (hardcopy) \$ Return Receipt (electronic) \$
0000	Contilled Mail Part to 18 in
	Adult Signature Required
	Adult Signature Restricted Delivery \$
0600	5
	Total Postage and Fees
	s \@\
	Sent To
7020	Sent to JAP Oil Corp. Street and Apt. i clo E E Palmer
	Street and Apt. 1 c/o E E Palmer
1-	310 College Ave City State 715. Levelland, TX 79336-4106
	City, State, ZIP+ Levelland, 1X 79336-4106 23432-23434 Pennian - Red Eagle
	PS Form 3800, April 2015 PSN 7530-02-000-9047 See Reverse for Instructions
	PS Form 3800, April 2015 PSN 7590-02-000-9047 See Reverse for Instructions

SENDER: COMPLETE THIS SECTION	COMPLETE THIS SECTION ON DELIVERY
Complete items 1, 2, and 3. Print your name and address on the reverse so that we can return the card to you. Attach this card to the back of the mailpiece, or on the front if space permits. Article Addressed to: JAP Dil Corp. c/o EE Palmer 310 College Ave Levelland, TX 79336-4106 23432-23434 Permian - Red Eagle	A. Signature X
9590 9402 7635 2122 8894 30 2 Article Number Transfer from service Jahrell 7020 0090 0000 0867 3271	3. Service Type
PS Form 3811, July 2020 PSN 7530-02-000-9053	Domestic Return Receipt

SENDER: COMPLETE THIS SECTION	COMPLETE THIS SECTION ON DELIVERY
 Complete items 1, 2, and 3. Print your name and address on the reverse so that we can return the card to you. Attach this card to the back of the mailpiece, or on the front if space permits. 	A. Signature X. Oni a Pin O Agent D. Addressee B. Received by (Printed Name) C. Date of Delivery
Jalapeno Corporation 1429 Central Avenue NW Albuquerque, New Mexico 87104	D. Is delivery address different from item 17 No If YES, onter delivery address below: No AAR 0 5 2023
23432-23434 Permian – Red Eagle	Hinkle Shanor LLP
9590 9402 7635 2122 8888 60 2. Article Number (Transfer from service label)	3. Service Type Santa Fe NM 875 Priority Mail Express® ☐ Adult Signature ☐ Adult Signature Restricted Delivery ☐ Certified Mail® ☐ Certified Mail Restricted Delivery ☐ Collect on Delivery ☐ Collect on Delivery ☐ Collect on Delivery ☐ Insured Mail
7022 1670 0002 1183 8752	☐ Insured Mail Restricted Delivery (over \$500)
5 Form 3811, July 2020 PSN 7530-02-000-9053	Domestic Return Receipt

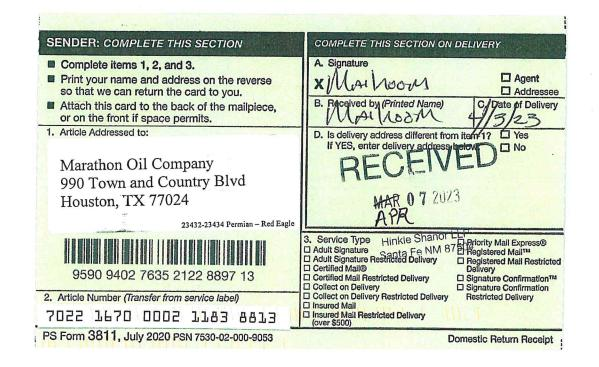


Received by OCD: 4/18/2023 4:54:52 PM


3747	U.S. Postal Service™ CERTIFIED MAIL® RECEIPT Domestic Mail Only
7	For delivery information, visit our website at www.usps.com®.
	OFFICIAL USE
L-	Certified Mail Fee
7980	\$
	Extra Services & Fees (check box, add fee as appropriéte) Return Receipt (hardcopy) \$
	Return Receipt (electronic) \$ Postmark
0000	
	Adult Signature Required \$
0600	Postage
	\$
	Total Postage and Fees
	\$ Sent To
7020	MCM Permian, LLC
2	Street and 3811 Turtle Creek Blvd, Ste 1100 Dallas, TX 75219-4487
•	City, State, 23432-23434 Permian – Red Eagle
	PS Form 3800, April 2015 PSN 7530-02-000-9047 See Reverse for Instructions
	PS Form 3800, April 2015 PSN 7530-02-000-9047 See Reverse for Instructions

SENDER: COMPLETE THIS SECTION	COMPLETE THIS SECTION ON DELIVERY
 Complete items 1, 2, and 3. Print your name and address on the reverse so that we can return the card to you. Attach this card to the back of the mailpiece, or on the front if space permits. 1. Article Addressed to: MCM Permian, LLC 3811 Turtle Creek Blvd, Ste 1100 Dallas, TX 75219-4487 	A. Signature X
23432-23434 Permian – Red Eagle 9590 9402 7635 2122 8895 22 2. Article Number (Transfer from service label) 7020 0090 0000 0867 3141	3. Service Type
PS Form 3811, July 2020 PSN 7530-02-000-9053	Domestic Return Receipt

113	U.S. Postal Service [™] CERTIFIED MAIL® RECEIPT Domestic Mail Only
=0	For delivery information, visit our website at www.usps.com®.
1183	OFFICIAL USE
0002	Extra Services & Fees (check box, add fee as appropriate) Return Receipt (hardcopy)
1670	Adult Signature Restricted Delivery \$
7022	Se-+ T- Marathon Oil Company 990 Town and Country Blvd Houston, TX 77024 Z3432-23434 Permian - Red Eagle
	PS Form 3800, April 2015 PSN 7500-02-000-9047 See Reverse for Instructions



83	Domestic Wall Uniy		
7	For delivery information, visit our website at www.usps.com®.		
m	OFFICIAL USE		
118	Certified Mail Fee \$		
2000	Extra Services & Fees (check box, add fee as appropriate) Return Receipt (leactcopy) Return Receipt (electronic) Certified Mall Restricted Delivery \$ Adult Signature Required Adult Signature Required		
1670	Postage		
一	Total Postage and Fees MAIN POS		
7022	Sent To		
7	S Mark Wilson Family Partnership, L.P., a TX LP PO Box 2415		
	Midland, TX 79702-2415 Z 23432-23434 Permian – Red Engle		
	PS Form 3800, April 2015 PSN 7530-02-000-9047 See Reverse for Instructions		



U.S. Postal Service™ CERTIFIED MAIL® RECEIPT Domestic Mail Only			
T.	For delivery information, visit our website at www.usps.com®.		
LTI	OFFICIAL USE		
7980	Certified Mail Fee		
	\$ 290		
	Extra Services & Fees (check box, add fee as appropriate) Return Receipt (hardcopy) \$ Return Receipt (electronic) \$ Postmark		
	Return Receipt (electronic) \$ Postmark		
	Certified Mail Restricted Delivery \$ Here		
	Adult Signature Required \$		
0000 0600	Adult Signature Restricted Delivery \$ 12 W. R 3 1 2023		
	Postage		
	\$ Total Postage and Fees		
	\$ Sent To		
Judyann Medeiros, Trustee of the Margaret			
	Sireet and Api 3350 Thunder Rd		
L -	Alamogordo, NM, 88310		
	City, State, Zli 23432-23434 Permian – Red Eagle		
	PS Form 3800, April 2015 PSN 7530-02-000-9047 See Reverse for Instructions		

	COMPLETE THIS SECTION ON DELIVERY	
SENDER: COMPLETE THIS SECTION	COMPLETE THIS SECTION ON DELIVERY	
 Complete items 1, 2, and 3. Print your name and address on the reverse so that we can return the card to you. Attach this card to the back of the mailpiece, or on the front if space permits. 	A. Signature Maccros Agent Addressee B. Received by (Printed Name) C. Date of Delivery	
Judyann Medeiros, Trustee of the Margaret Kersey Holcomb Trst dated March 22, 1993 3350 Thunder Rd	D. Is delivery address different from Item 1? Yes If YES, enter delivery address below: RECEIVED	
Alamogordo, NM, 88310 23432-23434 Permian – Red Eagle	MAR 0 6 2023	
9590 9402 7635 2122 8894 85	3. Service Type ☐ Adult Signature ☐ Adult Signature ☐ Restricted Delivery ☐ Certified Mail® ☐ Certified Mail Restricted Delivery ☐ Collect on Delivery ☐ Restricted Delivery ☐ Restricted Delivery ☐ Restricted Delivery	
7020 0090 0000 0867 2595	☐ Collect on Delivery Restricted Delivery ☐ Insured Mail ☐ Insured Mail Restricted Delivery (over \$500)	
PS Form 3811, July 2020 PSN 7530-02-000-9053	Domestic Return Receipt	

SENDER: COMPLETE THIS SECTION	COMPLETE THIS SECTION ON DELIVERY
 Complete items 1, 2, and 3. Print your name and address on the reverse so that we can return the card to you. Attach this card to the back of the mailpiece, or on the front if space permits. 	A. Signature Moder of Addressee B. Received by (Printed Name) C. Date of Delivery
Article Addressed to:	D. Is delivery address different from item 1? If YES, enter delivery address below:
Judyann Medeiros, Trustee of the Thelma Kersey Methvin Trust dated 04/30/1987 3350 Thunder Rd Alamogordo, NM, 88310	RECEIVED
9590 9402 7635 2122 8894 78	3. Service Type □ Adult Signature
2. Article Number (Transfer from service label) 7020 0090 0000 0867 2601	☐ Insured Mail Restricted Delivery (over \$500)
PS Form 3811, July 2020 PSN 7530-02-000-9053	Domestic Return Receipt

7.7	U.S. Postal Service™ CERTIFIED MAIL® RECEIPT Domestic Mail Only
5	For delivery information, visit our website at www.usps.com®.
1183	OFFICE S
2000	Extra Services & Fees (check box, add fee as eppropriate) Return Receipt (fleatcopy) Return Receipt (electronic) Certified Mail Restricted Delivery Adult Signature Required Adult Signature Restricted Delivery \$
1670	Postage \$ Total Postage and Fees
7022	\$ Sent To Mewbourne Oil Company \$Ireet and A Street and A Mewbourne Oil Company 500 W Texas #1020 Midland, TX 79701 City, State, 2 23432-23434 Permian – Red Eagle
	PS Form 3800, April 2015 PSN 7530-02-000-9047 See Reverse for Instructions

Account to the second of the s	
SENDER: COMPLETE THIS SECTION	COMPLETE THIS SECTION ON DELIVERY
 Complete items 1, 2, and 3. Print your name and address on the reverse so that we can return the card to you. Attach this card to the back of the mailpiece, or on the front if space permits. 	A. Signature X Agent Addressee B. Received by (Printed Name) C. Date of Delivery
1. Article Addressed to:	D, Is delivery address different from item 1? \ \ \ \ \ \ \ \ \ \ \ \ \ \ \ \ \ \
Mewbourne Oil Company 500 W Texas #1020 Midfand, TX 79701	RECEIVED 始发05 2023
9590 9402 7635 2122 8895 77	3. Service Type ☐ Adult Signature ☐ Hinkle Shanor ☐ Registered Mail™ ☐ Adult Signature Restricted Peliyet M 8 7 Registered Mail Restricted ☐ Certified Mail® ☐ Certified Mail Restricted Delivery ☐ Collect on Delivery ☐ Collect on Delivery Restricted Delivery ☐ Collect on Delivery Restricted Delivery ☐ Restricted Delivery
2. Article Number Gransfer from service Inhall 7022 1670 0002 1183 8271	☐ Collect on Delivery Restricted Delivery ☐ Insured Mail Restricted Delivery (over \$500)
PS Form 3811, July 2020 PSN 7530-02-000-9053	Domestic Return Receipt

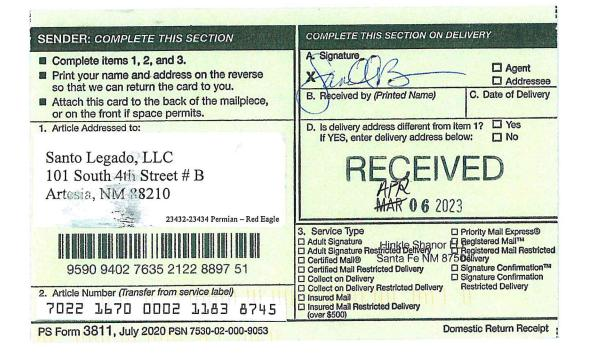
7]	U.S. Postal Service [™] CERTIFIED MAIL [®] RECEIPT Domestic Mail Only		
ĽΩ	For delivery information, visit our website at www.usps.com®.		
	OFFICIAL USE		
0867	Certified Mail Fee		
	\$.		
	Extra Services & Fees (check box, add fee as appropriate) Return Receipt (hardcopy) \$		
0000	Beturn Receipt (electronic)		
	Certified Mail Restricted Delivers		
	Adult Signature Required \$ 100		
	Adult Signature Restricted Delivery \$ 12 1974 3 1 2022		
0600	Postage		
	\$		
	Total Postage and Fees		
	\$ (7)		
7020	Sent To		
	Gary N. Pointer & w, Janie C. Pointer A IN POSTORE Street and Apr. No. 5497 FM 2867 E		
7	Henderson, TX, 75654		
	City, State, ZIP+4 23432-23434 Permian - Red Eagle		
	PS Form 3800, April 2015 PSN 7530-02-000-9047 See Reverse for Instructions		
	S. Histiactions		



00	U.S. Postal Service™ CERTIFIED MAIL® RECEIPT Domestic Mail Only
=0	For delivery information, visit our website at www.usps.com®.
m	OFFICIAL USE
118	Certified Mail Fee
1670 0002 1	Extra Services & Fees (check box, add fee as appropriate) Return Receipt (inardcopy) \$ Return Receipt (electronic) \$ Certified Mail Restricted Delivery \$ Adult Signature Required \$ Adult Signature Restricted Delivery \$ Postage \$ Total Postage and Fees
LI LI	Sent To Red River Energy Partners, LLC PO Box 2455 Midland, TX 79702 C 23432-23434 Permian – Red Eagle
	PS Form 3800, April 2015 PSN 7530-02-000-9047 See Reverse for Instructions



8745	U.S. Postal Service [™] CERTIFIED MAIL [®] RECEIPT Domestic Mail Only
5	For delivery information, visit our website at www.usps.com®.
1183	Certified Mail Fee \$ Extra Services & Fees (check box, add fee sa appropriate)
2000	Extra Services & Fees (check box, add fee a appropriate) Return Receipt (inardcopy) Return Receipt (electronic) Certifled Mail Restricted Delivery \$ Adult Signature Required Adult Signature Restricted Delivery \$
1670	Postage \$ Total Postage and Fees
7022	\$ Sent To Santo Legado, LLC 101 South 4th Street # B Artesia, NM 88210 23432-23434 Permian - Red Eagle PS Form 3800, April 2015 PSN 7530-02-000-9047 See Reverse for Instructions



8721	U.S. Postal Service™ CERTIFIED MAIL® RECEIPT Domestic Mail Only For delivery information, visit our website at www.usps.com®.
1,1,8,3	OFFIC A GANTA ME
2000	Extra Services & Fees (check box, add fee es appropriate) Return Receipt (hardcopy)
1670	Adult Signature Restricted Delivery \$ Postage \$ Total Postage and Fees \$ See 7.70
7022	Si Sharbro Energy LLC 327 West Main Street Artesia, New Mexico 88210 Ci 23432-23434 Pennian – Red Eagle
	PS Form 3800, April 2015 PSN 7530-02-000-9047 See Reverse for Instructions






U.S. Postal Service [™] CERTIFIED MAIL® RECEIPT Domestic Mail Only			
LTI	For delivery information, visit our website at www.usps.com®.		
0867	Certified Mail Fee \$ Extra Services & Fees (check box, add fee as abpropriate) Return Receipt (hardcopy) \$		
0000	Return Receipt (hardcopy) S Return Receipt (lectronic) S Return Receipt (electronic) Return Receipt (electronic) S Return Receipt (electronic) Return Receipt (e		
0600	Postage \$ Total Postage and Fees \$		
7020	Sent To Slayton Investments, LLC Street and Apt. P. O. Box 2035 Roswell, NM 88202 – 2035 City, State, ZIP4 23432-23434 Permian – Red Eagle		
	PS Form 3800, April 2015 PSN 7530-02-000-9047 See Reverse for Instructions		

SENDER: COMPLETE THIS SECTION	COMPLETE THIS SECTION ON DELIVERY
 Complete items 1, 2, and 3. Print your name and address on the reverse so that we can return the card to you. Attach this card to the back of the mailplece, or on the front if space permits. 	A. Signature X Life Xalue Agent Addressee B. Received by (Printed Name) C. Date of Delivery
Slayton Investments, LLC P. O. Box 2035 Roswell, NM 88202 – 2035 23432-23434 Permian - Red Eagle	D. Is delivery address different from item 1?
9590 9402 7635 2122 8894 92 2. Article Number (Transfer from service label) 7020 0090 0000 0667 2568	3. Service Type Hinkle Shanor LL⊡ Priority Mail Express® □ Adult Signature Restricted Belivery □ Cortified Mail® □ Certified Mail Restricted Delivery □ Collect on Delivery □ Collect on Delivery Restricted Delivery □ Insured Mail □ Insured Mail Restricted Delivery (over \$\$500\$)
PS Form 3811, July 2020 PSN 7530-02-000-9053	Domestic Return Receipt

95	U.S. Postal Service™ CERTIFIED MAIL® RECEIPT Domestic Mail Only		
5	For delivery information, visit our website at www.usps.com®.		
1183	OFFICIAL USE		
	\$ Extra Services & Fees (check box, add fee as xxpropriate)!		
2000	Return Receipt (hardcopy) Return Receipt (electronic) Certified Mail Restricted Delivery Adult Signature Required Adult Signature Required Adult Signature Restricted Delivery Restricte		
1670	Postage MAR 3 1 2023 Total Postage and Fees		
	\$ (2)		
7022	Sent To Street and Apt. 1 Springwood Minerals 6, IP PO Box 3579 Midland, TX 79702-3579 Midland, TX 79702-34349 Permian – Red Eagle 23432-23434 Permian – Red Eagle		
	PS Form 3800, April 2015 PSN 7530-02-000-9047 See Reverse for Instructions		

	A PARTY OF THE PAR
SENDER: COMPLETE THIS SECTION	COMPLETE THIS SECTION ON DELIVERY
 Complete items 1, 2, and 3. Print your name and address on the reverse so that we can return the card to you. Attach this card to the back of the mailpiece, or on the front if space permits. 	A. Signature Agent Addressee B. Received by (Printed Name) C. Date of Delivery
1. Article Addressed to:	D. is delivery address different from item 1?
Springwood Minerals 6, LP PO Box 3579 Midland, TX 79702-3579	RECEIVED
23432-23434 Permian – Red Eagle 9590 9402 7635 2122 8895 53	3. Service Type ☐ Adult Signature ☐ Adult Signature Restricted Delivery ☐ Ploying Mail Express® ☐ Adult Signature Restricted Delivery ☐ Ploying Mail Restricted Delivery ☐ Certified Mail Restricted Delivery ☐ Signature Confirmation ☐ Collect on Delivery ☐ Signature Confirmation ☐ ☐ Signature Confirmation ☐ Signature Co
2. Article Number Gransfer from service lebel 7022 1670 0002 1183 8295	Collect on Delivery Restricted Delivery Restricted Delivery Insured Mail Restricted Delivery (over \$500)
PS Form 3811, July 2020 PSN 7530-02-000-9053	Domestic Return Receipt

	U.S. Postal Service [™] CERTIFIED MAIL [®] RECEIPT
m	Domestic Mail Only
87	For delivery information, visit our website at www.usps.com®.
-	CANTAIN
m	OFFICIAL USES
118	Certified Mail Fee \$ Every Services & Fees (sheet by said for a reported)
7	\$ Extra Services & Fees (check box, add fee as appropriate)
п	Return Receipt (hardcopy) \$
	Return Receipt (electronic) \$ Positrark
2000	Certified Mail Restricted Delivery \$
	Adult Signature Restricted Delivery \$
1670	Postage
1	\$
7	\$ Total Postage and Fees MAIN POST
ГU	\$ Sent To
7022	Cura Francia Partners I D
7	S. 4201 FM 1960 Rd West, Suite 400
	Houston, Texas 77068 C 23432-23434 Permian – Red Eagle
	PS Form 3800, April 2015 PSN 7530-02-000-9047 See Reverse for Instructions



LI LI	U.S. Postal Service™ CERTIFIED MAIL® RECEIPT Domestic Mail Only
100	For delivery information, visit our website at www.usps.com®.
9980	OFFICIAL USE
õ	S Extra Services & Fees (check box, add tee as eppropriate) ☐ Return Receipt (nardcopy) \$
0000	Return Receipt (electronic) Postmark Certified Mail Restricted Delivery Here Adult Signature Required Adult Signature Restricted Delivery Adult Signature Restricted Delivery Restricted Delivery
0600	Postage MAK 3 1 2023 Stotal Postage and Fees
	\$ Sent To
7020	Street and 8111 Westchester Dr Ste 900 Dallas, TX 75225-6146
	City, State 23432-23434 Permian – Red Engle
	PS Form 3800, April 2015 PSN 7530-02-000-9047 See Reverse for Instructions



Record of Email Notice to WPX Permian, LLC



From: Bennett, Andy <Andy.Bennett@dvn.com>

Sent: Tuesday, April 18, 2023 1:15 PM

To: Mark Hajdik < Mark. Hajdik @permianres.com >

Subject: RE: [EXTERNAL] RE: -EXTERNAL- Red Eagle 18 State Com Pooling

WARNING: The sender of this email could not be validated and may not match the person in the "From" field.

Ya, based on the large size of the lease and since WPX owns under various tracts in other legal descriptions, I'm sure we won't assign the RT, so we can be listed as RT for pooling purposes and sign the CA's.



From: Mark Hajdik < <u>Mark. Hajdik@permianres.com</u> >

Sent: Tuesday, April 18, 2023 1:05 PM

To: Bennett, Andy <<u>Andy.Bennett@dvn.com</u>>

Subject: RE: [EXTERNAL] RE: -EXTERNAL- Red Eagle 18 State Com Pooling

Andy,

Do you have any objection to WPX being on our Red Eagle pooling cases for record title only? WPX has that 648 lease that you all typically do not prefer to assign out.

Thanks,

Mark

Mark Hajdik

Permian Resources

From: Bennett, Andy <<u>Andy.Bennett@dvn.com</u>>

75	U.S. Postal Service™ CERTIFIED MAIL® REC Domestic Mail Only	EIPT
88	For delivery information, visit our website	e at www.usps.com®.
1183	Certified Mail Fee \$ Extra Services & Fees (check box, add fee as appropriate)	ONTA MAYOR
000	Return Receipt (hardcopy) Return Receipt (electronic) SCHIFFE Adult Signature Required Adult Signature Restricted Delivery \$ Adult Signature Restricted Delivery	Postmark Here
1670	Postage \$ Total Postage and Fees	MAD 8 1 2823
7022	Yates Brothers, a partnership PO Box 1394 Artesia, NM 88211 23432-23434 Permian – Red Eagle	
	PS Form 3800, April 2015 PSN 7530-02-000-9047	See Reverse for Instructions



Received by OCD: 4/18/2023 4:54:52 PM

SENDER: COMPLETE THIS SECTION	COMPLETE THIS SECTION ON DELIVERY
 Complete items 1, 2, and 3. Print your name and address on the reverse so that we can return the card to you. Attach this card to the back of the mailpiece, or on the front if space permits. Article Addressed to: 	A. Signature X
ZPZ Delaware I LLC 2000 Post Oak Boulevard Houston, Texas 77056	APR 13 2023
23432-23434 Permian – Red Eagle	Hinkle Shanor LLP 3. Service Type Santa Fe NM 8750 Ariority Mall Express®
9590 9402 7635 2122 8887 85 2. Article Number (Transfer from senting label) 2. Article Number (Transfer from senting label) 2. Article Number (Transfer from senting label)	□ Adult Signature □ Adult Signature Restricted Delivery □ Certified Mail® □ Certified Mail Restricted Delivery □ Collect on Delivery □ Collect on Delivery Restricted Delivery □ Insured Mail
7022 1670 0002 1183 8844	Insured Mail Restricted Delivery (over \$500)
PS Form 3811, July 2020 PSN 7530-02-000-9053	Domestic Return Receipt



FAQs >

Remove X

Tracking Number:

70200090000008673134

Copy Add to Informed Delivery (https://informeddelivery.usps.com/)

Latest Update

Your item has been delivered to an agent for final delivery in DALLAS, TX 75201 on April 3, 2023 at 9:17 am.

Get More Out of USPS Tracking:

USPS Tracking Plus®

Delivered to AgentDelivered to Agent for Final Delivery

DALLAS, TX 75201 April 3, 2023, 9:17 am

Departed USPS Regional Facility

DALLAS TX DISTRIBUTION CENTER April 3, 2023, 4:55 am

Arrived at USPS Regional Facility

DALLAS TX DISTRIBUTION CENTER April 2, 2023, 9:46 am

In Transit to Next Facility

April 1, 2023

Departed USPS Facility

ALBUQUERQUE, NM 87101 March 31, 2023, 9:22 pm

Arrived at USPS Facility

ALBUQUERQUE, NM 87101 March 31, 2023, 8:33 pm

Hide Tracking History

Text & Email Updates	~
USPS Tracking Plus®	~
Product Information	~
See Less ^	
Track Another Package	
Enter tracking or barcode numbers	

Need More Help?

Contact USPS Tracking support for further assistance.



FAQs >

Remove X

Tracking Number:

70221670000211838851

Copy Schedule a Redelivery (https://tools.usps.com/redelivery.htm)

Latest Update

This is a reminder to arrange for redelivery of your item before April 21, 2023 or your item will be returned on April 22, 2023. You may arrange redelivery by using the Schedule a Redelivery feature on this page or may pick up the item at the Post Office indicated on the notice.

Get More Out of USPS Tracking:

USPS Tracking Plus®

Delivery Attempt: Action Needed

Reminder to Schedule Redelivery of your item before April 21, 2023

April 12, 2023

Notice Left (No Authorized Recipient Available)

MIRAMAR BEACH, FL 32550 April 7, 2023, 11:43 am

Out for Delivery

MIRAMAR BEACH, FL 32550 April 7, 2023, 8:21 am

Arrived at Post Office

MIRAMAR BEACH, FL 32550 April 7, 2023, 8:10 am

Departed USPS Regional Facility

PENSACOLA FL PROCESSING CENTER April 6, 2023, 7:31 pm

Arrived at USPS Regional Facility

PENSACOLA FL PROCESSING CENTER April 6, 2023, 2:26 am

In Transit to Next Facility

April 5, 2023

Arrived at USPS Regional Facility

WEST PALM BEACH FL DISTRIBUTION CENTER April 3, 2023, 8:07 pm

Departed USPS Facility

ALBUQUERQUE, NM 87101 March 31, 2023, 9:22 pm

Arrived at USPS Facility

ALBUQUERQUE, NM 87101 March 31, 2023, 8:34 pm

Hide Tracking History

Text & Email Updates	~
Schedule Redelivery	~
USPS Tracking Plus®	~
Product Information	~
See Less ^	
Track Another Package	
Enter tracking or barcode numbers	

Need More Help?

Contact USPS Tracking support for further assistance.



FAQs >

Remove X

Tracking Number:

70221670000211838707

Copy Add to Informed Delivery (https://informeddelivery.usps.com/)

Latest Update

Your item was delivered to the front desk, reception area, or mail room at 10:21 am on April 3, 2023 in DALLAS, TX 75240.

Get More Out of USPS Tracking:

USPS Tracking Plus®

Delivered

Delivered, Front Desk/Reception/Mail Room

DALLAS, TX 75240 April 3, 2023, 10:21 am

Departed USPS Regional Facility

DALLAS TX DISTRIBUTION CENTER April 3, 2023, 4:55 am

Arrived at USPS Regional Facility

DALLAS TX DISTRIBUTION CENTER April 2, 2023, 9:46 am

In Transit to Next Facility

April 1, 2023

Departed USPS Facility

ALBUQUERQUE, NM 87101 March 31, 2023, 9:22 pm

Arrived at USPS Facility

ALBUQUERQUE, NM 87101 March 31, 2023, 8:34 pm

Hide Tracking History

Text & Email Updates	~
USPS Tracking Plus®	~
Product Information	~
See Less ^	
Track Another Package	
Enter tracking or barcode numbers	

Need More Help?

Contact USPS Tracking support for further assistance.

U.S. Postal Service™ CERTIFIED MAIL® Domestic Mail Only	RECEIPT
For delivery information, visit our	website at www.usps.com®.
OFFICI	ASP USES
Certified Mail Fee \$	19/
Extra Services & Fees (check box, add fee as to the set of the set	propriate) AR 3 1 2023 Postmark Here
Postage \$	VM MAIN POS
Total Postage and Fees \$ Steve Sell, MSU Steve Sell, MSU	WAIN
Steve Sell, MSU 507 North Marienfeld, Suite 100 Midland, Texas 79701 23432-23434 Permian – Red I	agle

FAQs >

Remove X

Tracking Number:

70221670000211838806

Copy Add to Informed Delivery (https://informeddelivery.usps.com/)

Latest Update

Your item was delivered to an individual at the address at 11:37 am on April 3, 2023 in MIDLAND, TX 79701.

Get More Out of USPS Tracking:

USPS Tracking Plus®

Delivered

Delivered, Left with Individual

MIDLAND, TX 79701 April 3, 2023, 11:37 am

Departed USPS Regional Facility

MIDLAND TX DISTRIBUTION CENTER April 2, 2023, 10:48 pm

Arrived at USPS Regional Facility

MIDLAND TX DISTRIBUTION CENTER April 2, 2023, 4:41 pm

In Transit to Next Facility

April 1, 2023

Departed USPS Facility

ALBUQUERQUE, NM 87101 March 31, 2023, 9:22 pm

Arrived at USPS Facility

ALBUQUERQUE, NM 87101 March 31, 2023, 8:33 pm

Hide Tracking History

Text & Email Updates	~
USPS Tracking Plus®	~
Product Information	~
See Less ^	
Track Another Package	
Enter tracking or barcode numbers	

Need More Help?

Contact USPS Tracking support for further assistance.

8905	U.S. Postal Service™ CERTIFIED MAIL® RECEIPT Domestic Mail Only
Ш	For delivery information, visit our website at www.usps.com®.
000c 118	Certified Mail Fee \$ Extra Services & Fees (check box, add fee as appropriate) Return Receipt (hardcopy) Return Receipt (electronic) Certified Mail Restricted Delivery \$ Adult Signature Required Adult Signature Restricted Delivery \$
1670	Postage \$ Total Postage and Fees \$
7022	Sent To Heather Lynn Smith, SP 33268 N Falcon Trl Queen Creek, AZ, 85142 23432-23434 Permian - Red Eagle
1	PS Form 3800, April 2015 PSN 7530-02-000-9047 See Reverse for Instruction

FAQs >

Remove X

Tracking Number:

70221670000211838905

Copy Add to Informed Delivery (https://informeddelivery.usps.com/)

Latest Update

This is a reminder to arrange for redelivery of your item or your item will be returned to sender.

Get More Out of USPS Tracking:

USPS Tracking Plus®

Delivery Attempt

Reminder to Schedule Redelivery of your item

April 8, 2023

Notice Left (No Authorized Recipient Available)

QUEEN CREEK, AZ 85142 April 3, 2023, 11:29 am

Out for Delivery

QUEEN CREEK, AZ 85142 April 3, 2023, 8:03 am

Arrived at Post Office

QUEEN CREEK, AZ 85142 April 3, 2023, 7:52 am

Departed USPS Regional Facility

PHOENIX AZ DISTRIBUTION CENTER April 2, 2023, 12:12 pm

Arrived at USPS Regional Facility

PHOENIX AZ DISTRIBUTION CENTER

April 2, 2023, 7:28 am

In Transit to Next Facility

April 1, 2023

Departed USPS Facility

ALBUQUERQUE, NM 87101 March 31, 2023, 9:22 pm

Arrived at USPS Facility

ALBUQUERQUE, NM 87101 March 31, 2023, 8:34 pm

Hide Tracking History

Text & Email Updates	~
USPS Tracking Plus®	~
Product Information	~
See Less ^	
Track Another Package	
70221670000211838882	

Need More Help?

Contact USPS Tracking support for further assistance.

1183

2000

1670

7022

Ċ.

203 Anita Drive Holbrook, AZ 85025

PS Form 3800, April 2015 PSN 7530-02-000-9047

U.S. Postal Service CERTIFIED MAIL® RECEIPT Domestic Mail Only For delivery information, visit our website at www.usps.com®. Certified Mail Fee \$ Extra Services & Fees (check box, add fee as appropriate) Return Receipt (hardcopy) Return Receipt (electronic) Certified Mail Restricted Delivery Adult Signature Required Adult Signature Restricted Delivery \$ Postage \$ Total Postage and Fees \$ Sent To Si Heather Oakland Smith, SP

23432-23434 Permian - Red Eagle

FAQs >

Tracking Number:

Remove X

70221670000211838882

Copy Add to Informed Delivery (https://informeddelivery.usps.com/)

Latest Update

This is a reminder to arrange for redelivery of your item or your item will be returned to sender.

Get More Out of USPS Tracking:

USPS Tracking Plus®

Delivery Attempt

Reminder to Schedule Redelivery of your item

April 8, 2023

Available for Redelivery or Pickup

HOLBROOK

April 3, 2023, 5:21 pm

Notice Left (No Authorized Recipient Available)

HOLBROOK, AZ 86025 April 3, 2023, 10:45 am

Out for Delivery

HOLBROOK, AZ 86025 April 3, 2023, 7:42 am

Arrived at Post Office

HOLBROOK, AZ 86025 April 3, 2023, 7:31 am

Departed USPS Regional Facility

PHOENIX AZ DISTRIBUTION CENTER

Feedbacl

April 2, 2023, 6:27 pm

Arrived at USPS Regional Facility

PHOENIX AZ DISTRIBUTION CENTER April 2, 2023, 7:28 am

In Transit to Next Facility

April 1, 2023

Departed USPS Facility

ALBUQUERQUE, NM 87101 March 31, 2023, 9:22 pm

Arrived at USPS Facility

ALBUQUERQUE, NM 87101 March 31, 2023, 8:33 pm

Hide Tracking History

Text & Email Updates	~
USPS Tracking Plus®	~
Product Information	~
See Less ∧	
Track Another Package	
Enter tracking or barcode numbers	

Need More Help?

Contact USPS Tracking support for further assistance.

U.S. Postal Service CERTIFIED MAIL® RECEIPT Domestic Mail Only For delivery information, visit our website at www.usps.com®. Certified Mail Fee \$ Extra Services & Fees (check box, add fee as appropriate) Return Receipt (hardcopy) Return Receipt (electronic) Certified Mail Restricted Delivery Adult Signature Restricted Delivery Postage \$ Total Postage and Fees \$ Sant To Jennifer Nicole Smith, SP 1118 Centennial Rd Fort Collins, CO, 80525 (23432-23434 Permian - Red Eagle PS Form 3800, April 2015 PSN 7550-02-900-9047 See Reverse for Instructions

FAQs >

Tracking Number:

Remove X

70221670000211838929

Copy Add to Informed Delivery (https://informeddelivery.usps.com/)

Latest Update

Your package is moving within the USPS network and is on track to be delivered to its final destination. It is currently in transit to the next facility.

Get More Out of USPS Tracking:

USPS Tracking Plus®

Delivered

Out for Delivery

Preparing for Delivery

Moving Through Network

In Transit to Next Facility

April 7, 2023

Departed USPS Regional Facility

DENVER CO DISTRIBUTION CENTER April 3, 2023, 9:14 am

Arrived at USPS Regional Facility

DENVER CO DISTRIBUTION CENTER April 2, 2023, 8:31 am

Departed USPS Facility

ALBUQUERQUE, NM 87101 March 31, 2023, 9:22 pm Arrived at USPS Facility
ALBUQUERQUE, NM 87101
March 31, 2023, 8:34 pm

Hide Tracking History

Text & Email Updates	~
USPS Tracking Plus®	~
Product Information	~
See Less ^	
Track Another Package	
Enter tracking or barcode numbers	

Need More Help?

Contact USPS Tracking support for further assistance.



HINKLE SHANOR LLP ATTORNEYS AT LAW

POST OFFICE BOX 2068 SANTA FE. NEW MEXICO 87504

CERTIFIED MAIL



7022 1670 0002 1183 8868

ZIP 87501

RECEIVED

APR 14 2023

Hinkle Shanor LLP Santa Fe NM 87504 Diasu

600 Travis Street Suite Houston, TX 77002

23432-234

DE 1

0004/65/23

RETURN TO SENDER FTEMPTED NOT KNOWN UNABLE TO FORWARD

ANK # BC: 87504206868

*0268-00676-31-41 <u> Սուհիրհիրհիրինի հիրհիրհիրհիրի անհիրդիկիրի</u>



HINKLE SHANOR LLP
POST OFFICE BOX 2068
SANTA FE, NEW MEXICO 87504



RECEIVED

APR 14 2023

Hinkle Shanor LLP Santa Fe NM 87504 Meredith W. Jones and Betty Sue Jones, Trustees fbo Pamela Sue Jones, Deborah

Jones, and Mark M. Jones 520 Navajo Rd

Los Alamos, NM, 87544

Q / 244-KF2-TN

U47U37Z3

RETURN TO SENDER REFUSED

UNABLE TO FORWARD RETURN TO SENDER

 $01_{11}1_{$

F S

ereggenee cold



HINKLE SHANOR LLP ATTORNEYS AT LAW

POST OFFICE BOX 2068 SANTA FE, NEW MEXICO 87504

04/12/2023

RECEIVED

APR 14 2025

Hinkle Shanor! Santa Fe NM 97504

CERTIFIED MAIL



7022 1670 0002 1183 8288

ZIP 87501

02 7H

KMF Land, LLC 1144 15th St Ste 2650 Denver, CO 80202

23432-23434 Permian - Red Eagle

NIXIE

9094/08/23

RETURN TO SENDER INSUFFICIENT ADDRESS UNABLE TO FORWARD

BC: 87504206868

*0268-00635-31-41



HINKLE SHANOR LLP ATTORNEYS AT LAW

POST OFFICE BOX 2068 SANTA FE, NEW MEXICO 87504



APR 14 2023

Hinkle Shanor LLP Santa Fe NM 87504

CERTIFIED MAIL



7022 1670 0002 1183 8660



JS POSTAGE IMIPITNEY BOWES ZIP 87501 02 7H

Loco Hills Production Co, LLC

412 S 3rd St Artesia, NM 88

NIXIE

750

0004/06/23

RETURN TO SENDER VACANT UNABLE TO FORWARD

BC: 87504206868

Արդյիս)),իլիիգինԱիցկարեսկինինդրվկաիկեն

0006052409

Released to Imaging: 4/18/2023 4:58:46 PM