STATE OF NEW MEXICO DEPARTMENT OF ENERGY, MINERALS AND NATURAL RESOURCES OIL CONSERVATION DIVISION

APPLICATIONS OF TAP ROCK OPERATING, LLC FOR COMPULSORY POOLING, EDDY COUNTY, NEW MEXICO.

CASE NOS. 23458, 23459

NOTICE OF AMENDED EXHIBIT PACKET

Tap Rock Operating, LLC hereby submits the attached amended exhibit packet which amends the C-102s in Exhibit A-3 to include the Pool Name and Pool Code.

Respectfully submitted,

TAP ROCK OPERATING, LLC

/s/ Michael Rodriguez

Michael Rodriguez
523 Park Point Drive
Golden, CO 80401
(720) 245-2606
mdrodriguez@taprk.com
Attorney for Tap Rock Operating, LLC

District 1
1625 N. French Dr., Hobbs, NM 88240
Phone: (575) 393-6161 Fax: (575) 393-0720
District III
811 S. First St., Artesia, NM 88210
Phone: (575) 748-1283 Fax: (575) 748-9720
District III
1000 Rio Brazos Road, Aztec, NM 87410
Phone: (505) 334-6178 Fax: (505) 334-6170
District IV
1220 S. St. Francis Dr., Santa Fe, NM 87505
Phone: (505) 476-3460 Fax: (505) 476-3462

State of New Mexico
Energy, Minerals & Natural Resources
Department
OIL CONSERVATION DIVISION
1220 South St. Francis Dr.
Santa Fe, NM 87505

FORM C-102 Revised August 1, 2011 Submit one copy to appropriate District Office

AMENDED REPORT

WELL LOCATION AND ACREAGE DEDICATION PLAT


¹ API Numbe	er	² Pool Code 97841	³ Pool Name WILDCAT G-04 S252501H; BONE SPRING					
⁴ Property Code		⁵ Pr	operty Name	⁶ Well Number				
		HIGH LIFE FED COM						
⁷ OGRID №.		⁸ Operator Name						
372043		TAP ROCK OPERATING, LLC.						

¹⁰Surface Location

UL or lot no.	Section	Township	Range	Lot Idn	Feet from the	North/South line	Feet from the	East/West line	County
H	10	25-S	25-E	-	1803'	NORTH	275'	EAST	EDDY
•									

¹¹Bottom Hole Location If Different From Surface

UL or lot no.	Section	Township	Range	Lot Idn	Feet from the	North/South line	Feet from the	East/West line	County
A	12	25-S	25-E	-	392'	NORTH	5'	EAST	EDDY
12Dedicated Acres 640.00	¹³ Joint or I	nfill ¹⁴ Co	nsolidation Co	de ¹⁵ Ord	er No.				



<u>District I</u>
1625 N. French Dr., Hobbs, NM 88240
Phone: (575) 393-6161 Fax: (575) 393-0720
<u>District II</u>
811 S. First St., Artesia, NM 88210
Phone: (575) 748-1283 Fax: (575) 748-9720 Prione: (373) /48-128. Fax: (373) /48-9/20 Distriel III 1000 Rio Brazos Road, Aztec, NM 87410 Phone: (505) 334-6178 Fax: (505) 334-6170 Distriel IV 1220 S. St. Francis Dr., Santa Fe, NM 87505 Phone: (505) 476-3460 Fax: (505) 476-3462

State of New Mexico Energy, Minerals & Natural Resources Department OIL CONSERVATION DIVISION 1220 South St. Francis Dr. Santa Fe, NM 87505

FORM C-102 Revised August 1, 2011 Submit one copy to appropriate **District Office**

AMENDED REPORT

WELL LOCATION AND ACREAGE DEDICATION PLAT


		EL LOCITION IN ID	THE THE PERIOD OF THE PERIOD O					
¹ API Numbe	er	² Pool Code 97841	³ Pool Name WILDCAT G-04 \$252501H; BONE SPRING					
⁴ Property Code		⁵ Pr	operty Name	⁶ Well Number				
		HIGH L	IFE FED COM	152H				
⁷ OGRID №.		⁸ Operator Name						
372043	72043 TAP ROCK OPERATING, LLC.							

¹⁰Surface Location

UL or lot no.	Section	Township	Range	Lot Idn	Feet from the	North/South line	Feet from the	East/West line	County
H	10	25-S	25-E	-	1828'	NORTH	275'	EAST	EDDY
			11,			100	•		

¹¹Bottom Hole Location If Different From Surface

UL or lot no. H	Section 12	Township 25-S	25-E	Lot Idn —	Feet from the 1600'	North/South line	Feet from the 5'	East/West line EAST	EDDY
12Dedicated Acres 640.00	¹³ Joint or I	nfill ¹⁴ Co	onsolidation Co	de ¹⁵ Ord	er No.				



District 1
1625 N. French Dr., Hobbs, NM 88240
Phone: (575) 393-6161 Fax: (575) 393-0720
District III
811 S. First St., Artesia, NM 88210
Phone: (575) 748-1283 Fax: (575) 748-9720
District III
1000 Rio Brazos Road, Aztec, NM 87410
Phone: (505) 334-6178 Fax: (505) 334-6170
District IV
1220 S. St. Francis Dr., Santa Fe, NM 87505
Phone: (505) 476-3460 Fax: (505) 476-3462

State of New Mexico
Energy, Minerals & Natural Resources
Department
OIL CONSERVATION DIVISION
1220 South St. Francis Dr.
Santa Fe, NM 87505

FORM C-102
Revised August 1, 2011
Submit one copy to appropriate
District Office

AMENDED REPORT

WELL LOCATION AND ACREAGE DEDICATION PLAT

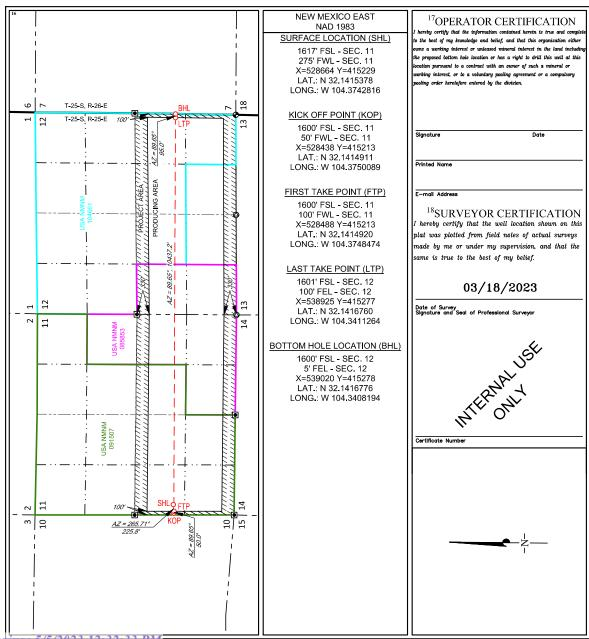
¹ API Numbe	er	² Pool Code 97841	³ Pool Name WILDCAT G-04 S252501H; BO1	NE SPRING				
⁴ Property Code		⁵ Pr	operty Name	⁶ Well Number				
		HIGH LIFE FED COM						
⁷ OGRID №.		⁸ Operator Name						
372043		3489'						

¹⁰Surface Location

UL or lot no.	Section	Township	Range	Lot Idn	Feet from the	North/South line	Feet from the	East/West line	County
L	11	25-S	25-E	_	1617'	SOUTH	275'	WEST	EDDY
			11						

¹¹Bottom Hole Location If Different From Surface

UL or lot no.	Section 12	Township 25-S	25-E	Lot Idn —	Feet from the 1600'	North/South line SOUTH	Feet from the 5'	East/West line EAST	EDDY
¹² Dedicated Acres 640.00	¹³ Joint or 1	nfill 14Co	onsolidation Co	de ¹⁵ Ord	er No.				



District 1
1625 N. French Dr., Hobbs, NM 88240
Phone: (575) 393-6161 Fax: (575) 393-0720
District III
811 S. First St., Artesia, NM 88210
Phone: (575) 748-1283 Fax: (575) 748-9720
District III
1000 Rio Brazos Road, Aztec, NM 87410
Phone: (505) 334-6178 Fax: (505) 334-6170
District IV
1220 S. St. Francis Dr., Santa Fe, NM 87505
Phone: (505) 476-3460 Fax: (505) 476-3462

State of New Mexico
Energy, Minerals & Natural Resources
Department
OIL CONSERVATION DIVISION
1220 South St. Francis Dr.

FORM C-102 Revised August 1, 2011 Submit one copy to appropriate District Office

AMENDED REPORT

WELL LOCATION AND ACREAGE DEDICATION PLAT

Santa Fe, NM 87505

¹ API Numbe	er	² Pool Code 97841	³ Pool Name WILDCAT G-04 S252501H; BONE SPRING			
⁴ Property Code		⁵ Pr	operty Name	⁶ Well Number		
		HIGH L	IFE FED COM	154H		
⁷ OGRID №.		⁸ O _F	perator Name	⁹ Elevation		
372043		TAP ROCK	3489'			

¹⁰Surface Location

UL or lot no.	Section	Township	Range	Lot Idn	Feet from the	North/South line	Feet from the	East/West line	County
L	11	25-S	25-E	-	1592'	SOUTH	275'	WEST	EDDY
			4.4						

¹¹Bottom Hole Location If Different From Surface

UL or lot no.	Section 12	Township 25-S	25-E	Lot Idn —	Feet from the 330'	North/South line SOUTH	Feet from the 5'	East/West line EAST	EDDY County
12Dedicated Acres		Infill 14Co	onsolidation Co	de ¹⁵ Ord	er No.				

