STATE OF NEW MEXICO DEPARTMENT OF ENERGY, MINERALS AND NATURAL RESOURCES OIL CONSERVATION DIVISION

APPLICATION OF COG OPERATING LLC FOR COMPULSORY POOLING AND APPROVAL OF AN OVERLAPPING SPACING UNIT, EDDY COUNTY, NEW MEXICO.

Case No. 23650

SUPPLEMENTAL SELF-AFFIRMED STATEMENT OF SHELLEY KLINGLER

1. My name is Shelley Klingler, and I am the Landman with COG Operating LLC ("COG") that filed my initial self-affirmed statement in this matter. I am submitting this supplemental self-affirmed statement to provide additional exhibits to the Division in advance of the scheduled pooling hearing.

2. **Supplemental COG Exhibit A-1** contains revised Form C-102s for each initial well COG has proposed for this standard spacing unit. These forms now contain the signature of the surveyor, which was not available when the initial set of forms were provided to the Division.

3. The well that COG intends to drill and complete as the proximity defining well for the proposed standard horizontal well spacing unit is the TLC 30 Federal Com 702H. The footages shown as the First Take Point and the Last Take Point on the Form C-102 for this well are correctly listed at 2660 feet from the west line and place the take points in Unit O of Section 31 and Unit K of Section 30. This unusual distance is the result of the Lots that form the W2W2 equivalent of irregular Sections 30 and 31.

4. **COG Exhibit A-5** is a copy of the letter and referenced plat sent to the Bureau of Land Management, the New Mexico State Land Office, and Devon Energy Production Company and Mewbourne Oil Company, the working interest owners affected by the proposed overlapping

horizontal well spacing unit. All of these mineral owners received this notice letter, and no objection was received to the proposed overlapping horizontal well spacing unit.

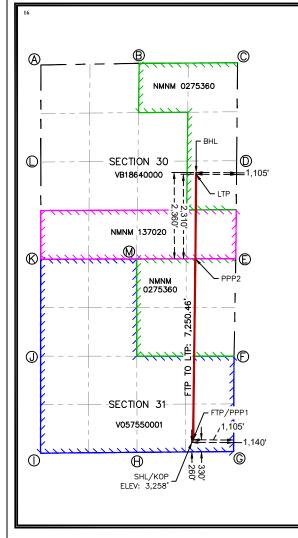
5. **COG Supplement Exhibit A-1** and **COG Exhibit A-5** were either prepared by me or compiled under my direction and supervision.

6. I affirm under penalty of perjury under the laws of the State of New Mexico that the foregoing statements are true and correct. I understand that this self-affirmed statement will be used as written testimony in this case. This statement is made on the date next to my signature below.

<u>8/14/2023</u> Date

BEFORE THE OIL CONSERVATION DIVISION Santa Fe, New Mexico Supplemental Exhibit No. D Case No. 23650 Submitted by: COG Operating LLC Hearing Date: August 17, 2023

ceived by OCD: 8/15	2023 11:56:	10 AM -				BEFORE THE O	L CONSER	VATION DI	VISION ^{Page 3 d}
istrict I 25 N. French Dr., Hobbs, N istrict II 11 S. First St., Artesia, NM 8 istrict III 100 Rio Brazon Road, Artec, istrict IV 120 S. St Francis Dr., NM 87 hone: (505) 476-3460 Fax (5	8210 NM 87410 505	0.	, Mineral OIL CO 1220		Resources De ON DIVISION Francis Dr.	Sant Supplen partment C	a Fe, New nental Exh Case No. 23	Mexico ibit No. A-1 3650 Revis Operating L Submit one c submit one c	Form C-102 sed August 1, 2011
	WEL	L LOC	CATION	AND ACR	EAGE DEDIC	ATION PLA	ΔT		
' API Numi 30-015-	er		² Pool Code 98220	2	^³ Pool Name Purple Sage; Wolfcamp				
⁴ Property Code		•		⁵ Property TLC 30 FEDE					ell Number 701H
⁷ OGRID No. 229137			со	⁸ Operator Name ⁹ Elevation CONOCOPHILLIPS COMPANY 3,258'					
				™ Surface	e Location				
UL or lot no. Section P 31	Township 23 S	Range 27 E	Lot Idn P	Feet from the 260'	North/South line SOUTH	Feet from the 1,140'	East/We		County EDDY
-		" Bo	ttom H	ole Locatio	on If Differer	nt From Su	irface		
UL or lot no. Section I 30	Township 23 S	Range 27 E	Lot Idn I	Feet from the 2,360'	North/South line SOUTH	Feet from the 1,105'	East/We		County EDDY
¹² Dedicated Acres ¹³ Joint 947	or Infill ¹⁴ Co	nsolidation	Code ¹⁵ Or	der No.					



SURFACE HOLE LOCATION 8 KICK OFF POINT 260' FSL & 1.140' FEL NEW MEXICO EAST-NAD 27 NORTH:456.277.42' EAST:533.780.32' LAT:32.25437632 LAT:32.25437632 LONG:-104.22405998 FIRST TAKE POINT & PENETRATION POINT 1 330' FSL & 1.105' FEL NEW MEXICO EAST-NAD 27 NORTH:456.347.72' EAST:533.815.66' LAT:32.25456948 LONG:-104.22394541 PENETRATION POINT 2 0' FSI & 1.105' FEL PENETRATION POINT 2 O'FSL & 1.105'FEL NEW MEXICO EAST-NAD 27 NORTH:461.287.51' EAST:533.876.80' LAT:32.26814868 LAI:32.26814868 LONG:-104.22373131 LAST TAKE POINT 2.310 'F5L & 1.105' FEL NEW MEXICO EAST-NAD 27 NORTH:463.597.51' EAST:533.897.98' LAT:32.27449873 LONG:-104.22365515 BOTTOM HOLE LOCATION 2.360' FSL & 1.105' FEL NEW MEXICO EAST-NAD 27 NORTH:463.647.51' EAST:533.898.44' LAT:32.27463618 2NG:-104 2020 LONG:-104.22365350 CORNER COORDINATES NEW MEXICO EAST - NAD 27 A-FOUND 2" IRON PIPE N:466.582.39 E:529.660.42" B-FOUND IRON ROD N:466.627.38' E:532.344.34' C-CALCULATED CORNER N-Biob DZ . 38 E:524 244 34 C-CALCULATED CORNER N-Bio 642 44 E:535 051 05 D-CALCOLATED CORNER N-Bio 2002 81 E:535 051 05 F-FOLIND IRON ROD -F-FOLIND IRON ROD -F-FOLIND IRON ROD -7458 629 J-14 E:534 931 90 G-CALCULATED CORNER N-455 020 CE E:534 919 08 H-CALCULATED CORNER N-455 032 45 E:529 650 72 I-COLUNT ST E:532 224 90 I-FOLIND 3" IRON PIPE N-455 032 45 E:529 650 72 I-CALCULATED CORNER N-455 032 45 E:529 650 72 J-CALCULA TED CORNER N:458, 633-33' E:529, 653, 16' K-FOUND 2" IRON PIPE N:461, 282, 21' E:529, 655, 60' L-CALCULA TED CORNER N:463, 932, 30' E:529, 658, 01' M-CALCULA TED CORNER N:461, 283, 49' E:532, 273, 67'

17 OPERATOR CERTIFICATION

I hereby certify that the information contained herein is true and complete to the best of my knowledge and belief, and that this organization either owns a working interest or unleased mineral interest in the land including the proposed bottom hole location or has a right to drill this well at this location pursuant to a contract with an owner of such a mineral or working interest, or to a voluntary poling agreement or a compulsory poling order hereto for entered by the division.

08/10/2023
Date
08/10/2023
Date


Robyn.M.Russell@conocophillips.com Date

Email Address

1

18 SURVEYOR CERTIFICATION

I hereby certify that the well location shown on thi plat was plotted from field notes of actual surveys made by me or under my supervision, and that the same is true and correct to the best of my belief.

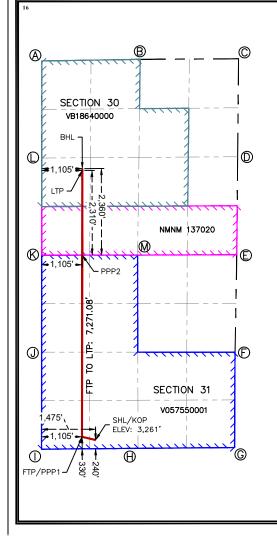


): 8/15/2	2023 11:5	6:10 AM						Page 4 o	
Uobba NIX	1 99710		St	tate of New 1	Mexico			Form C-102	
ŕ		Energy.	, Minera	ls & Natural	Resources De	partment	R	evised August 1, 2011	
			OIL CO	NSERVATI	ON DIVISION	N	Submit or	ne copy to appropriate	
ad, Artec, N	NM 87410		122	0 South St. H	Francis Dr.			District Office	
			S	anta Fe, NM	87505		A	MENDED REPORT	
0010100	c)								
		ELL LOC			EAGE DEDIC				
TLC 30 FEDERAL COM									
No.								⁹ Elevation	
7			CC					3,261'	
		-							
	-	Range							
31	23 5			_		,	_	EDDY	
Section	Township	-						County	
	· ·	6						EDDY	
				,		_,			
o o inte o		consonauton							
vill be as	signed to t	this comple	etion until	all interests hav	e been consolidate	ed or a non-stan	dard unit has be	en approved by	
						ODE		FICATION	
Ē)					herein is tr	ue and complete to a	the best of my	
	/							or unleased mineral	
TTTT I	XXXXX		SURFACE	HOLE LOCATION		interpet in			
	NMNM 027	5360	& KIC 240' FS	K OFF POINT	PENETRATION POINT 0' FSL & 2.660' FWL NEW MEXICO EAST-NAU	3 interest in hole location	the land including t i or has a right to o i pursuant to a cont	he proposed bottom Irill this well at	
	Hobbs, NN sia, NM 88 ad, Artec, 1 ., NM 875 60 Fax (50 PI Numbe -015- ode -015- ode -0 31 Section 30 1 ³ Joint o	Hobbs, NM 88240 sia, NM 88210 ad, Artec, NM 87410 ., NM 87505 60 Fax (505) 476-3462 WF PI Number I-015- ode 5 60 7 Section Township 31 23 S Section 23 S 13 Joint or Infill 14	Energy ia, NM 88210 id, Artec, NM 87410 i, NM 87505 60 Fax (505) 476-3462 WELL LOC PI Number -015- ode io. 7 Section Township Range 31 23 S 27 E ¹¹ BO Section Township Range 30 23 S 27 E ¹³ Joint or Infill ¹⁴ Consolidation ill be assigned to this completion	Hobbs, NM 88240 Si sia, NM 88210 OIL CO ad, Artec, NM 87410 122 ., NM 87505 S 60 Fax (505) 476-3462 S WELL LOCATION PI Number 2 Pool Cod -015- 98220 ode	Hobbs, NM 88240 Energy, Minerals & Natural ia, NM 88210 OIL CONSERVATI id, Artec, NM 87410 1220 South St. H is, NM 87505 Santa Fe, NM 60 Fax (505) 476-3462 Santa Fe, NM WELL LOCATION AND ACR PI Number 2 Pool Code isolation 98220 ode 5 Property CONOCOPHILLI OIL Idn Section 1 23 S South Range Lot Idn Section 1 23 S South St. H South St. H OIL CONSERVATI OIL COME ON South St. H South St. H South St. H ON South St. H ON South St. H South St. H ON South St. H South St. H South St. H South St. H South St. H <td colspa<="" td=""><td>Hobbs, NM 88240 State of New Mexico ia, NM 88210 Energy, Minerals & Natural Resources De id, Artec, NM 87410 OIL CONSERVATION DIVISION ia, NM 87505 Santa Fe, NM 87505 So Fax (505) 476-3462 Santa Fe, NM 87505 WELL LOCATION AND ACREAGE DEDIC PI Number ² Pool Code -015- 98220 ode ⁵ Property Name TLC 30 FEDERAL COM o. ⁸ Operator Name 7 CONOCOPHILLIPS COMPANY OUT 'S OPT NAME Township Range Lot Idn Feet from the North/South line 31 23 S 27 E N 240' SOUTH Bottom Hole Location If Differer Section Township Range Lot Idn Feet from the North/South line 30 23 S 27 E K 2,360' SOUTH I's Option until all interests have been consolidated</td><td>State of New Mexico State of New Mexico Internet State of New Mexico Internet State of New Mexico State of New Mexico Internet State of New Mexico Intea</td><td>State of New Mexico Intergy, Minerals & Natural Resources Department Submit of 1220 South St. Francis Dr. , NM 87505 WELL LOCATION AND ACREAGE DEDICATION PLAT Purple Sage; Wolfcamp of Code - 1 Pool Code - 1 Pool Name - 015- OProperty Name - 1 Pool Code - 1 Pool Code - 1 Pool Sage; Wolfcamp - 015- OProperty Name - 1 Surface Location Satt of DEDICATION PLAT - 1 Pool Code - 1 Pool Code</td></td>	<td>Hobbs, NM 88240 State of New Mexico ia, NM 88210 Energy, Minerals & Natural Resources De id, Artec, NM 87410 OIL CONSERVATION DIVISION ia, NM 87505 Santa Fe, NM 87505 So Fax (505) 476-3462 Santa Fe, NM 87505 WELL LOCATION AND ACREAGE DEDIC PI Number ² Pool Code -015- 98220 ode ⁵ Property Name TLC 30 FEDERAL COM o. ⁸ Operator Name 7 CONOCOPHILLIPS COMPANY OUT 'S OPT NAME Township Range Lot Idn Feet from the North/South line 31 23 S 27 E N 240' SOUTH Bottom Hole Location If Differer Section Township Range Lot Idn Feet from the North/South line 30 23 S 27 E K 2,360' SOUTH I's Option until all interests have been consolidated</td> <td>State of New Mexico State of New Mexico Internet State of New Mexico Internet State of New Mexico State of New Mexico Internet State of New Mexico Intea</td> <td>State of New Mexico Intergy, Minerals & Natural Resources Department Submit of 1220 South St. Francis Dr. , NM 87505 WELL LOCATION AND ACREAGE DEDICATION PLAT Purple Sage; Wolfcamp of Code - 1 Pool Code - 1 Pool Name - 015- OProperty Name - 1 Pool Code - 1 Pool Code - 1 Pool Sage; Wolfcamp - 015- OProperty Name - 1 Surface Location Satt of DEDICATION PLAT - 1 Pool Code - 1 Pool Code</td>	Hobbs, NM 88240 State of New Mexico ia, NM 88210 Energy, Minerals & Natural Resources De id, Artec, NM 87410 OIL CONSERVATION DIVISION ia, NM 87505 Santa Fe, NM 87505 So Fax (505) 476-3462 Santa Fe, NM 87505 WELL LOCATION AND ACREAGE DEDIC PI Number ² Pool Code -015- 98220 ode ⁵ Property Name TLC 30 FEDERAL COM o. ⁸ Operator Name 7 CONOCOPHILLIPS COMPANY OUT 'S OPT NAME Township Range Lot Idn Feet from the North/South line 31 23 S 27 E N 240' SOUTH Bottom Hole Location If Differer Section Township Range Lot Idn Feet from the North/South line 30 23 S 27 E K 2,360' SOUTH I's Option until all interests have been consolidated	State of New Mexico State of New Mexico Internet State of New Mexico Internet State of New Mexico State of New Mexico Internet State of New Mexico Intea	State of New Mexico Intergy, Minerals & Natural Resources Department Submit of 1220 South St. Francis Dr. , NM 87505 WELL LOCATION AND ACREAGE DEDICATION PLAT Purple Sage; Wolfcamp of Code - 1 Pool Code - 1 Pool Name - 015- OProperty Name - 1 Pool Code - 1 Pool Code - 1 Pool Sage; Wolfcamp - 015- OProperty Name - 1 Surface Location Satt of DEDICATION PLAT - 1 Pool Code - 1 Pool Code

	SECTION 30	EAST:531.185.93'	EAST:532.315.55'	voluntary pooling agreeme	nt or a compulsory
	VB18640000	LAT:32.25426793	LAT:32.26814220	pooling order hereto fore en	tered by the division.
		LONG:-104.23245248 FIRST TAKE POINT &	LONG:-104.22878245	Q L.U	
		PENETRATION POINT 1	2.310' FSL & 2.660' FWL	ture t	08/10/2023
D	<u> </u>	330' FSL & 2.610' FEL NEW MEXICO EAST-NAD 27	NEW MEXICO EAST-NAD 27 NORTH:463.593.55'	Signature	Date
		NORTH:456.334.98'	EAST:532.317.66' LAT:32.27449218	Robyn Russell	08/10/2023
		EAST:532.311.00' LAT:32.25453857	LAT:32.27449218	Printed Name	Date
		LONG:-104.22881277	LONG:-104.22876836 BOTTOM HOLE LOCATION	Printed Name	Date
		PENETRATION POINT 2 2.626' FSL & 2.619' FEL	2.360' FSL & 2.660' FWL		
	<u>3</u> 6	NEW MEXICO EAST-NAD 27	NEW MEXICO EAST-NAD 27 NORTH:463 643 55'	Robyn.M.Russell@cond	
	NMNM 137020	NORTH:458.630.72'	NORTH:463.643.55' EAST:532.317.70' LAT:32.27462962	Email Address	Date
		EAST:532.313.11' LAT:32.26084952	LAT:32.27462962 LONG:-104.22876805		
		LONG:-104.22879870	LUNG:-104.228/6805		DEFECTOR
\otimes	E			18 SURVEYOR CE	RIFICATION
	2,000 PPP3			I hereby certify that	t the well location
	l mo			shown on thi plat i	
	SECTION 31	CORNER COOI NEW MEXICO EA A-FOUND 2" I N:466,582,39' E	RDINATES	field notes of actual	
	NMNM 0275360	A-FOUND 2" I	RON PIPE	me or under my su	
	v057550001	N:466.582.39' E B-FOUND IR N:466.627.38' E	:529.660.42' ON ROD	the same is true an	
		N:466.627.38' E	532.344.34'	best of my belief.	
	V₽	N:466.642.44'E	535.031.03'	erer og mig erergi	
\bigcirc		C-CALCULATE C-CALCULATE N:466.642.44 D-CALCULATE N:463.66.36 E-CALCULATE N:463.966.36 E-CALCULATE	535.006.41'	Date: 7/31/2023	
		E-CALCULATEI N:461.290.28' E	D CORNER 534 981 78'	is Mus	1
	→ − −2,619' − − →	F-FOUND IR N:458.629.14' E	ON ROD	RA STAR	
		G-CALCULATE	D CORNER	A HOEX	710
	2,6	G-CALCULATE N:456.027.06 H-CALCULATE N:456.004.75	534.919.08'	1	
		N:456.004.75' E	532.284.90'		
		N:455.982.45' E	529.650.72'	(12177)	
		1-FOUND 3" If N:455.982.45' E J-CALCULATEI N:458.632.33' E	529.653.16'		MASHAN Nº N
	←	K-FOUND 2" I	RON PIPE		KAN V
		L-CALCULATE	D CORNER		STAL L
		L-CALCULATE N:463.932.30'E M-CALCULATE N:461.283.49'E	D CORNER	ACRESION 3	
		N:461.283.49' F	532.273.67		
	SHL/KOP				
	ELEV: 3,261'			MARK J. MURRAY	P.L.S. NO. 12177
	14 In 1999 1999 1999 1990 1990 1990 1990 199			V	V

Hobbs, NM sia, NM 882	[88240		C /								
ŕ	1 88240		St	ate of New I	of New Mexico				Form C-10		
19 NM VV		Energy,	Mineral	ls & Natural	Resources De	partment		Re	evised August 1, 20		
			OIL CO	NSERVATI	ON DIVISION	J		Submit or	ne copy to appropri		
ad, Artec, N	IM 87410		122	0 South St. I	Francis Dr.				District Off		
			S	anta Fe, NM	[87505			A	MENDED REPO		
	WE	LLLOC	ATION	AND ACR	EAGE DEDIC	ATION PLA	ΛT				
¹ API Number ² Pool Code ³ Pool Name											
30-015	-	98220 Purple Sage; Wolfcam						mp			
ode				⁵ Property	Name			6	Well Number		
				TLC 30 FED	ERAL COM			#703H			
lo.								⁹ Elevation			
7			CONOCOPHILLIPS COMPANY						3,261'		
				" Surface	e Location						
Section	Township	Range	Lot Idn	Feet from the	North/South line	Feet from the	East/We	est line	County		
31	23 S	27 E	Ν	240'	SOUTH	1,475'	WE	ST	EDDY		
		" Bo	ttom H	ole Locatio	on If Differer	nt From Su	urface				
Section	Township	Range	Lot Idn	Feet from the	North/South line	Feet from the			County		
30	23 S	27 E	L	2,360'	SOUTH	1,105'	WE	ST	EDDY		
¹³ Joint of	r Infill ¹⁴ C	onsolidation	Code ¹⁵ Or	der No.							
	r., NM 8750 60 Fax (50) PI Numbe 30-015 ode io. 7 Section 31 Section 30	PI Number 30-015- ode io. 7 Section Township 31 23 S Section Township 30 23 S ¹³ Joint or Infill	r., NM 87505 60 Fax (505) 476-3462 WELL LOC PI Number 30-015- ode io. 7 Section Township Range 31 23 S 27 E "BOT Section Township Range 30 23 S 27 E 13 Joint or Infill It Consolidation of	I 220 I 220 WELL LOCATION WELL LOCATION PI Number 2 Pool Code 30-015- Ode io. 7 CO Section Township Range Lot Idn 30 23 S 27 E N "Bottom He Section Township Range Lot Idn 30 23 S 27 E L 13 Joint or Infill 14 Consolidation Code 15 Or	1220 South St. I 1220 South St. I Santa Fe, NM WELL LOCATION AND ACR WELL LOCATION AND ACR PI Number 30-015- Ode * Property TLC 30 FEDI io. * Operator 7 CONOCOPHILL * Operator * Operator 7 Section Township Range Lot Idn Feet from the 31 23 S 27 E N 240' * Bottom Hole Locatic Section Township Range Lot Idn Feet from the 30 23 S 27 E L 2,360' 1* Joint or Infill 1* Consolidation Code 1* Order No.	1220 South St. Francis Dr. r., NM 87505 60 Fax (505) 476-3462 WELL LOCATION AND ACREAGE DEDIC WELL LOCATION AND ACREAGE DEDIC PI Number 30-015- Ode * Property Name TLC 30 FEDERAL COM No. * Operator Name 7 CONOCOPHILLIPS COMPANY * Surface Location Section Township Ange Lot Idn Feet from the North/South line 31 23 S 27 E N Section Township Barge Lot Idn Feet from the North/South line 30 23 S 27 E Lot Idn Feet from the	1220 South St. Francis Dr. r. NM 87505 Santa Fe, NM 87505 WELL LOCATION AND ACREAGE DEDICATION PLA Pool Code Pool Code 3 Pool Na 30-015- Ode * Property Name TLC 30 FEDERAL COM io. * Operator Name 7 CONOCOPHILLIPS COMPANY io. * Surface Location Section Township Range Lot Idn Feet from the North/South line Feet from the South St. Francis Dr. * Pool Code * Pool Code Supervise the South South South North/South line Section Township Range Lot Idn Southor Infill				

No allowable will be assigned to this completion until all interests have been consolidated or a non-standard unit has been approved by the division.



SURFACE HOLE LOCATION & KICK OFF POINT 240' FSL & 1.475' FWL NEW MEXICO EAST-NAD 27 NORTH:456.234.94' EAST:531.125.93' LAT:32.25426669 LONG:104.23264657 FIRST TAKE POINT & PENETRATION POINT 1 330' FSL & 1.105' FWL NEW MEXICO EAST-NAD 27 NORTH:456.321.81' EAST:530.756.02' LAT:32.25450644 LONG:-104.23384291 LAT:32.25450644 LONG:-104.23384291 **PENETRATION POINT 2** 0' FSL & 1.105' FWL NEW MEXICO EAST-NAD 27 NORTH:461.282.75' EAST:530.760.58' LAT:32.26814394 LONG:-104.23381327 LAT:32.26814394 LONG:-104.23381327 LAST TAKE POINT 2.310' FSL & 1.105' FWL NEW MEXICO EAST-NAD 27 NORTH:463.592.69' EAST:530.762.68' LAT:32.27449389 LONG:-104.23379953 BOTTOM HOLE LOCATION 2.360' FSL & 1.105' FWL NEW MEXICO EAST-NAD 27 NORTH:463.642.69' EAST:530.762.73' LAT:32.27463133 LONG:-104.23379924

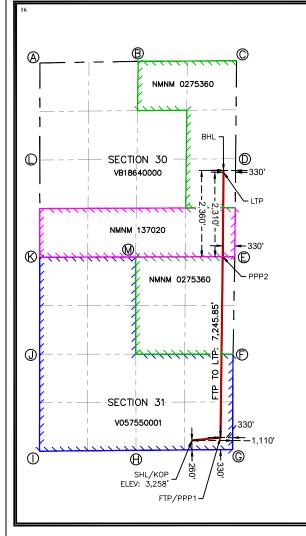
¹⁷**OPERATOR CERTIFICATION**

Signature Date Robyn Russell 08/10/2023 Printed Name Date Robyn.M.Russell@conocophillips.com Email Address Date *SURVEYOR CERTIFICATION I hereby certify that the well location shown on thi plat was plotted from field notes of actual surveys made by me or under my supervision, and that the same is true and correct to the best of my belief. Date: 7/31/2023 MARK J. MURRAY P.L.S. NO. 12177	I hereby certify that the information herein is true and complete to the knowledge and belief, and that is either owns a working interest in the land including the location or has a right to a this location pursuant to a control of such a mineral or working in voluntary pooling agreement or pooling are interest of the such a material such a mineral or working in the such as the suc	the best of my this organization or unleased mineral he proposed bottom trill this well at ract with an ouner nterest, or to a a compulsory
Printed Name Date Robyn.M.Russell@conocophillips.com Email Address Date *SURVEYOR CERTIFICATION I hereby certify that the well location shown on thi plat was plotted from field notes of actual surveys made by me or under my supervision, and that the same is true and correct to the best of my belief. Date: 7/31/2023	Signature	
Robyn.M.Russell@conocophillips.com Email Address Date *SURVEYOR CERTIFICATION I hereby certify that the well location shown on thi plat was plotted from field notes of actual surveys made by me or under my supervision, and that the same is true and correct to the best of my belief. Date: Date:	Robyn Russell	08/10/2023
Email Address Date *SURVEYOR CERTIFICATION I hereby certify that the well location shown on thi plat was plotted from field notes of actual surveys made by me or under my supervision, and that the same is true and correct to the best of my belief. Date: 7/31/2023 Date: 7/31/2023	Printed Name	Date
Email Address Date *SURVEYOR CERTIFICATION I hereby certify that the well location shown on thi plat was plotted from field notes of actual surveys made by me or under my supervision, and that the same is true and correct to the best of my belief. Date: 7/31/2023 Date: 7/31/2023	Robyn.M.Russell@conocopt	nillips.com
I hereby certify that the well location shown on thi plat was plotted from field notes of actual surveys made by me or under my supervision, and that the same is true and correct to the best of my belief. Date: 7/31/2023		
I hereby certify that the well location shown on thi plat was plotted from field notes of actual surveys made by me or under my supervision, and that the same is true and correct to the best of my belief. Date: 7/31/2023		
shown on thi plat was plotted from field notes of actual surveys made by me or under my supervision, and that the same is true and correct to the best of my belief. Date: 7/31/2023	18 SURVEYOR CERTI	FICATION
ALTIK J. MUROPA	shown on thi plat was p field notes of actual sur me or under my supervi the same is true and co	plotted from veys made by ision, and that
	ALCON J. MURCO MURCO MURCO 12177 Resources	5. NO. 12177

leceived by OCD	: 8/15/2	023 11:5 0	:10 AM							Page 6 of	
District I	T-11 ND/	1 992 40		St	ate of New]	Mexico			Form C-102		
1625 N. French Dr., F District II 811 S. First St., Artes District III 1000 Rio Brazon Roa District IV 1220 S. St Francis Dr. Phone: (505) 476-346	ia, NM 88 d, Artec, N ., NM 875	210 JM 87410 05	0.	, Minera OIL CO 122	erals & Natural Resources Department CONSERVATION DIVISION 220 South St. Francis Dr. Santa Fe, NM 87505				Revised August 1, 2011 Submit one copy to appropriate District Office AMENDED REPORT		
		WE	LL LOC	CATION	AND ACR	EAGE DEDIC	CATION PLA	АT			
	PI Numbe 0-015-			² Pool Cod 98220							
⁴ Property Co					⁵ Property	Name		,	•	Well Number	
					TLC 30 FEDI				#801H		
⁷ OGRID N	0.				⁸ Operator				⁹ Elevation		
22913	57			CC	CONOCOPHILLIPS COMPANY				3,258'		
					" Surface	e Location					
UL or lot no.	Section	Township	Range	Lot Idn	Feet from the	North/South line	Feet from the	East/We	est line	County	
P	31	23 S	27 E	Р	260'	SOUTH	1,110'	EA	ST	EDDY	
			" Bo	ttom H	ole Locatio	on If Differer	nt From Su	urface			
UL or lot no.	Section	Township	Range	Lot Idn	Feet from the	North/South line	Feet from the	East/We	est line	County	
	30	23 S	27 E	Ι	2,360'	SOUTH	330'	EA	AST EDDY		
¹² Dedicated Acres 947	¹³ Joint o	r Infill ¹⁴ (Consolidation	Code ¹⁵ O	der No.		-				

No allowable will be assigned to this completion until all interests have been consolidated or a non-standard unit has been approved by the division.

SURFACE HOLF LOCATION



SURFACE HOLE LOCATION & KICK OFF POINT 260' FSL & 1.110' FEL NEW MEXICO EAST-NAD 27 NORTH:456.277.67' EAST:533.810.32' LAT:32.25437694 LONG:-104.22396293 FIRST TAKE POINT & PENETRATION POINT 1 330' FFL & 330' FFL PENETRATION POINT 1 330' FSL & 330' FEL NEW MEXICO EAST-NAD 27 NORTH:456.354.28' EAST:534.590.69' LAT:32.25458532 LONG:-104.22143831 PENETRATION POINT 2 0' FSL & 330' FEL NEW MEXICO EAST-NAD 27 NORTH:461.289.46' EAST:534.651.79' LAT:32.26815182 LA1:32.26815182 LONG:-104,22122399 LAST TAKE POINT 2.310' FSL & 330' FEL NEW MEXICO EAST-NAD 27 NORTH:463.599.46' EAST:534.673.02' LAT:32.27450188 LONG: 104 23114749 LONG:-104.22114749 BOTTOM HOLE LOCATION 2.360' FSL & 330' FEL NEW MEXICO EAST-NAD 27 NORTH:463.649.46 EAST:534.673.48' LAT:32.27463932 LONG:-104.22114583 LONG:-104.22114583 CORNER COORDINATES NEW MEXICO FAST-NAD 27 A-FOUND 2" IRON PIPE N-466.582 39' ::529.66.42' B-FOUND IRON ROD N-466.627.38' ::532.344.34' C-CALCULATED CORNER N-466.424 42:535.031.03' D-CALCULATED CORNER N-463.636.63 E:535.006.41' E-CALCULATED CORNER N-463.636.63 E:535.006.41' E-CALCULATED CORNER N-463.630.28' E:534.981.78' F-FOUND IRON ROD C-CALCULATED CORNER N-456.004.25' E:532.846.30' LEODUND 3'' IRON BDE H-CALCULATED CORNER N:456.004.75' F:532.284.90' I-FOUND 3'' IRON PIPE N:455.982.45' F:529.650.72' J-CALCULATED CORNER N:458.632.33' F:529.653.16' K-FOUND 2'' IRON PIPE N:454.32.31 F:529.653.16' N:461.282.21 E:529.655.60' L-CALCULATED CORNER N:463.932.30' E:529.658.01' M-CALCULATED CORNER N:461.283.49' E:532.273.67'

17 OPERATOR CERTIFICATION

I hereby certify that the information contained herein is true and complete to the best of my knowledge and belief, and that this organization where ours a working interest or unleased mineral interest in the land including the proposed bottom hole location or has a right to drill this well at this location pursuant to a contract with an owner of such a mineral or working interest, or to a voluntary pooling agreement or a compulsory pooling order hereto bre entered by the division. tus 08/10/2023 a


Signature Date 08/10/2023 **Robyn Russell** Printed Name Date Robyn.M.Russell@conocophillips.com

Email Address

18 SURVEYOR CERTIFICATION

Date

I hereby certify that the well location shown on thi plat was plotted from field notes of actual surveys made by me or under my supervision, and that the same is true and correct to the best of my belief.



eived by OC.	D: 8/15/ 2	2023 11:5	6:10 AM							Page 7
istrict I	Habbe M	1 000 40		St	tate of New]	Mexico				Form C-102
25 N. French Dr.			Energy	, Minera	ls & Natural	Resources De	partment		Re	evised August 1, 201
1 S. First St., Art				OIL CO	NSERVATI	ON DIVISION	J		Submit or	ne copy to appropriate
istrict IV									_	District Office
20 S. St Francis I none: (505) 476-3				S	anta Fe, NM	[87505			A	MENDED REPOR
1,	API Numbe		ELL LOC	2 Pool Code		EAGE DEDIC	ATION PLA ³ Pool Na			
API NumberPool Code30-015-98220Purple Sage; Wo									mp	
⁴ Property (Code				⁵ Property TLC 30 FED				6	Well Number #802H
⁷ OGRID 22913					⁸ Operator	Name IPS COMPANY				[°] Elevation
2291	57					E Location				3,258'
UL or lot no.	Section	Township	Range	Lot Idn	Feet from the	North/South line	Feet from the	East/We	st line	County
Р	31	23 S	27 E	Р	260'	SOUTH	1,170'	EAS	ST	EDDY
	a				ole Locatio		nt From Su			~
UL or lot no. J	Section 30	Township 23 S	Range 27 E	Lot Idn J	Feet from the 2,360'	North/South line SOUTH	Feet from the 1,880'	East/We		County EDDY
² Dedicated Acres			Consolidation		rder No.		1,000	2/ (
		NMNM 027	75360	& KICI 260' FS NEW MEXI	HOLE LOCATION K OFF POINT L & 1.170' FEL CO EAST-NAD 27 H:456.277.16'	PENETRATION POINT O' FSL & 1.880' FEL NEW MEXICO EAST-NAI NORTH:461.285.57'	3 hole location this location of such a m	the land in 1 or has a 2 1 pursuant 1 ineral or 1	cluding t right to c to a cont xorking i	or unleased miner he proposed botton Irill this well at ract with an own nterest, or to a
		******	 I	EAST:	:533.750.31 32.25437571 104.22415703	EAST:533.101.82' LAT:32.26814549 LONG:-104.22623863	pooling arde			a compulsory by the division.
SECTIC VB1864		BHL]		FIRST T	AKE POINT &	LAST TAKE POINT 2.310' FSL & 1.880' FE		tux	<u> </u>	08/10/2023 Date
			D	NEW MEXI NORTH	CO EAST NAD 27	NORTH:463.595.57' EAST:533.122.94' LAT:32.27449554	27 Signature	ussell		08/10/2023
	Ì		P I	LAT:3 LONG:-	H:456.341.15' :533.040.63' 32.25455358 104.22645251	BOTTOM HOLE LOCATI	Printed Name			Date
NMNM 1		2,360'	*****	2.619' F NEW MEXI NORTH	CO EAST-NAD 27 1:458.630.27	2.360' FSL & 1.880' FE NEW MEXICO EAST-NAL NORTH:463.645.57' EAST:533.123.40' LAT:32.27463299			onocopł	n illips.com Date
®	<u> </u>		,880'	LAT:3 LONG:-	:533.068.96 32.26084622 104.22635350	LONG:-104.22616117		VEYOR	CERTI	FICATION
		255.08'	PPP3				I hereby	certify t	hat the	well location plotted from
+		_ ^ _	0275360		CORNER COORI	DINATES	field not	es of act	ual sur	veys made by ision, and that
	ł		PP2		NEW MEXICO EAS A-FOUND 2" IR N:466.582.39' E:5 B-FOUND IPO	NT - NAD 27 ON PIPE 29.660.42' N ROD	the same best of n	is true	and co	rrect to the
0+			,863'- D		NEW MICALCO FAS A-FOUND 2" IR N:466.582.39' E:5 B-FOUND IRO N:466.627.38' E:5 C-CALCULATED N:466.642.44' E:5 D-CALCULATED	32, 344, 34' CORNER 35, 031, 03'	Date: 7/31/2			13
SECTIO			,003		N.466.642.447.E5 D-CALCULATED N.463.966.367.E5 F-CALCULATED N.451.290.287.E5 F-FOLMD.RO N.455.420.287.E5 H-CALCULATED N.456.004.757.E5 H-CALCULATED N.456.004.757.E5 J-CALCULATED N.455.882.437.E5 J-CALCULATED N.455.8632.337.E5 K-FOUND 27 IIIE N.456.1282.271.E5 L-CALCULATED	CURNER 35.006.41' CORNER 34.981.78'		AXJ. MU	29	
V05755	50001	– 61			F-FOUND IRO N:458.629.14' E:5 G-CALCULATED	N ROD 34.931.90' CORNER		AN NULL	S/2	
	FTP/PPF		,1,880'		N:456.027.06' E:5 H-CALCULATED N:456.004.75' E:5	34.919.08' CORNER 32.284.90' N. DIFE	1	(12177		IN
		┥┙		170'	I-FOUND 3" IRC N:455.982.45' E:5 J-CALCULATED N:458.632.33' F:5	29.650.72' CORNER 29.653.16'	Here's	V		Mr. I
0	Ð	- 330'			K-FOUND 2" IR N:461.282.21' E:5 L-CALCULATED	ON PIPE 29.655.60' CORNER 20.659.01		ADRESO		
		0' 0'	ELEV: 3,2	58'	N:463.932.30' E:5 M-CALCULATED N:461_283_49' E:5	29,058,01 CORNER 32,273,67		T	71	V

V

MARK J. MURRAY P.L.S. NO. 12177

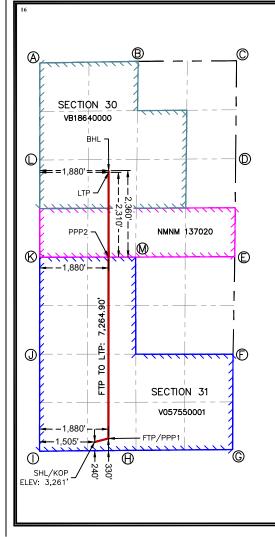
V

Released to Imaging: 8/16/2023 8:06:04 AM

District1 State of New Mexico Form C-102 Id25N, French Dr., Hobbs, NM 88240 District III Revised August 1, 2011 Strict III OIL CONSERVATION DIVISION Submit one copy to appropriate District Office District III OIL CONSERVATION DIVISION Submit one copy to appropriate District Office District III OIL CONSERVATION DIVISION Submit one copy to appropriate District Office District IV 1220 South St. Francis Dr. District Office 2205.St Francis Dr., NM 87505 Santa Fe, NM 87505 AMENDED REPORT WELL LOCATION AND ACREAGE DEDICATION PLAT * Well Number * API Number * Pool Code * Purple Sage; Wolfcamp * Property Code * Property Name * Well Number * OOR CONCOOPHILLIPS COMPANY 3,261' * * OGRID No. 27 E N 240' SOUTH Feet from the East/West line County N 31 23 S 27 E N 240' SOUTH 1,880' WEST EDDY * Dectrom tono Section Township Range Lot Idn Feet from the North/South line Feast/West line County <	eceived by OC	D: 8/15/2	2023 11:56 :	10 AM -								Page 8 of	
District II 811 S. First St., Artesia, NM 88210 Energy, Minerals & Natural Resources Department Revised August 1, 2011 811 S. First St., Artesia, NM 88210 OIL CONSERVATION DIVISION Submit one copy to appropriate District Office 1000 Rio Brazon Road, Artee, NM 87410 OIL CONSERVATION DIVISION Submit one copy to appropriate District Office 1220 S. St Francis Dr., NM 87505 Santa Fe, NM 87505 AMENDED REPORT WELL LOCATION AND ACREAGE DEDICATION PLAT ' API Number 'Pool Code Purple Sage; Wolfcamp ' Property Code 'Property Name 'Well Number ' OGRID No. 'OGRID No. 'Operator Name 'Well Number 229137 CONOCOPHILLIPS COMPANY 3,261' ''Surface Location UL or lot no. Section Township Range Lot Idn Feet from the County N 31 23 S 27 N 240' SOUTH 1,880' WEST EDDY '' Dedicated Acres '' Joint or Infill '' Consolidation Code '' Order No. SOUTH 1,880' WEST EDDY		Habba ND	1 99240		S	State of N	ew N	Mexico				Form C-102	
¹ API Number 30-015- ² Pool Code 98220 Purple Sage; Wolfcamp ⁴ Property Code ⁵ Property Name ⁶ Well Number #803H ⁷ OGRID No. 229137 ⁸ Operator Name ⁹ Elevation 3,261' ⁸ Operator Name ⁹ Elevation 3,261' ⁹ UL or lot no. N 31 23 S 27 E N 240' SOUTH 1,505' WEST EDDY "Bottom Hole Location If Different From Surface ¹⁰ Dedicated Acres ¹⁰ Order No. 27 E K 2,360' SOUTH 1,880' WEST EDDY	District II 811 S. First St., Art District III 1000 Rio Brazon R District IV 1220 S. St Francis	tesia, NM 88 .0ad, Artec, 1 Dr., NM 875	210 NM 87410 05	Energy, Minerals & Natural Resources Department OIL CONSERVATION DIVISION 1220 South St. Francis Dr.							Submit or	ne copy to appropriate District Office	
Burple Sage; Wolfcamp * Property Code * Property Name * Well Number * Property Code * TLC 30 FEDERAL COM #803H * Operator Name * Operator Name * Elevation 229137 CONOCOPHILLIPS COMPANY 3,261' * Surface Location * Elevation 10 L or lot no. Section Township Range Lot Idn Feet from the North/South line Feet from the East/West line County WEST EDDY * Bottom Hole Location If Different From the East/West line County WL or lot no. Section Township Range Lot Idn Feet from the North/South line Feet from the East/West line County UL or lot no. Section Township Range Lot Idn Feet from the North/South line Feet from the East/West line County UL or lot no. Section Township Range Lot Idn Feet from the North/South line Feet from the East/West line County '' Dedicated Acres '' Joint or Infill I			WEI	LL LOC	CATIO	N AND A	CRE	EAGE DEDIC	CATION PLA	ΑT			
TLC 30 FEDERAL COM #803H ⁷ OGRID No. ⁸ Operator Name ⁹ Elevation 229137 CONOCOPHILLIPS COMPANY 3,261' ¹⁰ Surface Location ¹⁰ Surface Location ¹⁰ Surface Location UL or lot no. Section Township Range Lot Idn Feet from the North/South line Feet from the East/West line County ¹¹ Bottom Hole Location If Different From Surface ¹² Dedicated Acres ¹³ Joint or Infill ¹⁴ Consolidation Code ¹⁵ Order No.			-								amp		
"Ite of the Location * Operator Name * Operator Name * Operator Name * Elevation 229137 CONOCOPHILLIPS COMPANY 3,261' "Surface Location UL or lot no. Section Township Range Lot Idn Feet from the North/South line Feet from the East/West line County N 31 23 S 27 E N 240' SOUTH 1,505' WEST EDDY "Bottom Hole Location If Different From Surface UL or lot no. Section Township Range Lot Idn Feet from the North/South line Feet from the East/West line County UL or lot no. Section Township Range Lot Idn Feet from the North/South line Feet from the East/West line County K 30 23 S 27 E K 2,360' SOUTH 1,880' WEST EDDY "Dedicated Acres 13 Joint or Infill 14 Consolidation Code 15 Order No.	⁴ Property	Code				⁵ Pro	perty N	Name			6	Well Number	
229137 CONOCOPHILLIPS COMPANY 3,261' "Surface Location UL or lot no. Section Township Range Lot Idn Feet from the North/South line Feet from the East/West line County N 31 23 S 27 E N 240' SOUTH 1,505' WEST EDDY · Bottom Hole Location If Different From Surface UL or lot no. Section Township Range Lot Idn Feet from the North/South line Feet from the East/West line County UL or lot no. Section Township Range Lot Idn Feet from the North/South line Feet from the East/West line County VL or lot no. Section Township Range Lot Idn Feet from the North/South line Feet from the East/West line County K 30 23 S 27 E K 2,360' SOUTH 1,880' WEST EDDY '' Dedicated Acres ''' Joint or Infill ''' Consolidation Code '''' Order No. '''' '''''' <t< td=""><td></td><td></td><td></td><td></td><td></td><td>TLC 30 F</td><td>EDE</td><td>RAL COM</td><td></td><td></td><td colspan="2">#803H</td></t<>						TLC 30 F	EDE	RAL COM			#803H		
"Surface Location UL or lot no. Section Township Range Lot Idn Feet from the North/South line Feet from the East/West line County N 31 23 S 27 E N 240' SOUTH 1,505' WEST EDDY "Bottom Hole Location If Different From Surface UL or lot no. Section Township Range Lot Idn Feet from the North/South line Feet from the East/West line County K 30 23 S 27 E K 2,360' SOUTH 1,880' WEST EDDY '' Dedicated Acres 1'' Joint or Infill 1'' Consolidation Code 1'' Order No.													
$ \begin{array}{ c c c c c c c c c c c c c c c c c c c$	22913	37			С	ONOCOPH	ILLII	PS COMPANY			3,261'		
N 31 23 S 27 E N 240' SOUTH 1,505' WEST EDDY " Bottom Hole Location If Different From Surface UL or lot no. Section Township Range Lot Idn Feet from the North/South line Feet from the East/West line County K 30 23 S 27 E K 2,360' SOUTH 1,880' WEST EDDY ¹² Dedicated Acres ¹³ Joint or Infill ¹⁴ Consolidation Code ¹⁵ Order No. ¹⁵ Order No.						[™] Surf	ace	Location					
" Bottom Hole Location If Different From Surface UL or lot no. Section Township Range Lot Idn Feet from the North/South line Feet from the East/West line County K 30 23 S 27 E K 2,360' SOUTH 1,880' WEST EDDY 12 Dedicated Acres 13 Joint or Infill 14 Consolidation Code 15 Order No.	UL or lot no.	Section	Township	Range	Lot Idn	Feet from	the	North/South line	Feet from the	East/We	est line	County	
UL or lot no. Section Township Range Lot Idn Feet from the North/South line Feet from the East/West line County K 30 23 S 27 E K 2,360' SOUTH 1,880' WEST EDDY 12 Dedicated Acres 13 Joint or Infill 14 Consolidation Code 15 Order No. 15 Order No.	Ν	31	23 S	27 E	Ν	240'		SOUTH	1,505'	WE	ST	EDDY	
K 30 23 S 27 E K 2,360' SOUTH 1,880' WEST EDDY ¹² Dedicated Acres ¹³ Joint or Infill ¹⁴ Consolidation Code ¹⁵ Order No. 50 Order No.				" Bo	ttom I	Hole Loc	atio	n If Differer	nt From Su	urface			
¹² Dedicated Acres ¹³ Joint or Infill ¹⁴ Consolidation Code ¹⁵ Order No.	UL or lot no.	Section	Township	Range	Lot Idn	Feet from	the				est line	County	
	K	30	23 S	27 E	K	2,360	•	SOUTH	1,880'	WE	ST	EDDY	
		s ¹³ Joint o	r Infill ¹⁴ Co	onsolidation	Code ¹⁵	Order No.	I						

No allowable will be assigned to this completion until all interests have been consolidated or a non-standard unit has been approved by the division.


SURFACE HOLE LOCATION



8 KICK OFF POINT 240' FSL & 1.505' FWL NEW MEXICO EAST-NAD 27 NORTH:456.235.19' EAST:531.155.93' LAT:32.25426731 LONG:-104.23254952 PENETRATION POINT 1 330' FSL & 1.880' FWL NEW MEXICO EAST-NAD 27 NORTH:456.328.37' EAST:531.531.01' LAT:32.25452248 LONC:104.23123200 LAT:32:25452248 LAT:32:25452248 LONG:-104.23133593 **PENETRATION POINT 2** 0' FSL & 1.880' FWL NEW MEXICO EAST-NAD 27 NORTH:461.283.13' EAST:531.535.57' LAT:32.26814298 LONG:-104.23130594 **LAST TAKE POINT** 2.310' FSL & 1.880' FWL NEW MEXICO EAST-NAD 27 NORTH:463.593.07' EAST:531.537.67' LAT:32.27449293 LONG:-104.23129203 LONG:-104.23129203 BOTTOM HOLE LOCATION 2.360' FSL & 1.880' FWL NEW MEXICO EAST-NAD 27 NORTH:463.643.07' EAST:531.537.72' LAT:32.27463307 LONG:-104.23129173 CORNER COORDINATES NEW MEXICO EAST - NAD 27 A-FOUND 2" IRON PIPE N-466, 582 - 39' E-529 66.042' B-FOUND IRON ROD N-466, 632 - 38' E-532, 344.34' C-CALCULATED CORNER N-466, 642 - 44' E-535, 031.03' D-CALCULATED CORNER N-463, 966, 36' E-535, 006, 41' E-CALCULATED CORNER N-463, 966, 36' E-535, 006, 41' E-CALCULATED CORNER N-461, 290, 28' E-534, 981, 78' E-CALCULA IED CORNER N-461 290 28 F:534 381,78' F-FOUND IRON ROD N-458,629 14' E:534 391,90' G-CALCULATED CORNER N-456 027,06' E:534,919,08' H-CALCULATED CORNER N-456 029,45' F:529 284,90' I-FOUND 3'' IRON PIPE N-455 029 45' F:529 650,72' 1-FÖUND 3" IRON PIPE N:455 982 45 I:529 650.72" J-CALCULATED CORNER N:458 632.33 I:529 653 16" K-FOUND 2" IRON PIPE N:461.282.21 I:529 658 60" L-CALCULATED CORNER N:463 932.30 I:529 658 01" M-CALCULATED CORNER N:461 283 49 I:532 273 67"

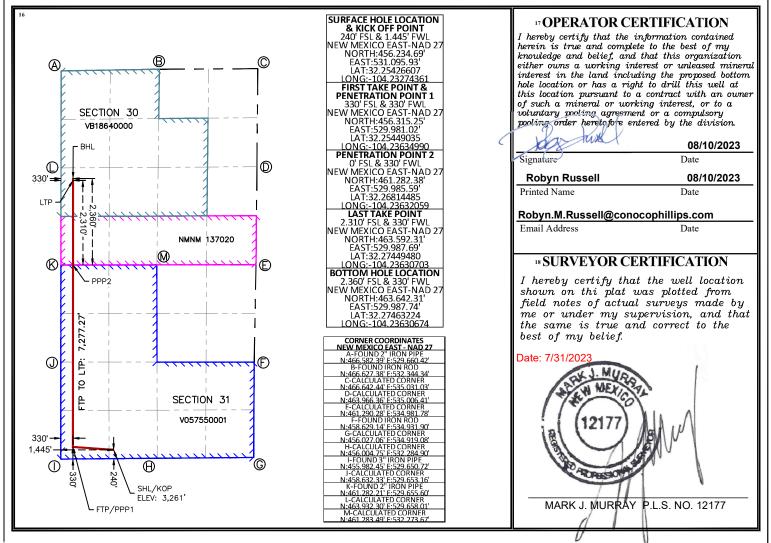
17 OPERATOR CERTIFICATION

I hereby certify that the information contained herein is true and complete to the best of my knowledge and belief, and that this organization where ours a working interest or unleased mineral interest in the land including the proposed bottom hole location or has a right to drill this well at this location pursuant to a contract with an owner of such a mineral or working interest, or to a voluntary pooling agreement or a compulsory pooling order heretojpre entered by the division. tux das 08/10/2023 Signature Date **Robyn Russell** 08/10/2023 Printed Name Date Robyn.M.Russell@conocophillips.com Email Address Date **18 SURVEYOR CERTIFICATION** I hereby certify that the well location shown on thi plat was plotted from field notes of actual surveys made by me or under my supervision, and that the same is true and correct to the best of my belief. Date: 7/31/202 ML NEXIC 1217



eceived by OCD:	8/15/2	023 11:56 .	10 AM							Page 9 o
District I	1.1. ND4	88240		S	tate of Nev	w Mexico				Form C-102
1625 N. French Dr., Ho <u>District II</u> 811 S. First St., Artesia <u>District III</u> 1000 Rio Brazon Road <u>District IV</u> 1220 S. St Francis Dr., Phone: (505) 476-3460	, NM 882 , Artec, N NM 8750	210 IM 87410 05		Energy, Minerals & Natural Resources Department OIL CONSERVATION DIVISION 1220 South St. Francis Dr. Santa Fe, NM 87505					Submit or	evised August 1, 2011 ne copy to appropriate District Office MENDED REPORT
		WEI	LL LOC	CATION	I AND AC	REAGE DEDIC	CATION PLA	ΑT		
	Number -015-	ſ		² Pool Cod 9822		P	^{³ Pool} Na urple Sage;		mp	
⁴ Property Cod	e				⁵ Prope	rty Name			6 1	Well Number
					TLC 30 FE	DERAL COM				#804H
⁷ OGRID No.					⁸ Operation	ator Name				⁹ Elevation
229137				CC	CONOCOPHILLIPS COMPANY 3,261'					3,261'
	•				[™] Surfa	ce Location				
UL or lot no.	Section	Township	Range	Lot Idn	Feet from the	e North/South line	Feet from the	East/W	est line	County
N	31	23 S	27 E	Ν	240'	SOUTH	1,445'	WE	ST	EDDY
•			" Bo	ttom H	iole Loca	tion If Differer	nt From Su	urface		
	Section	Township	Range	Lot Idn	Feet from th	e North/South line	Feet from the	East/We	est line	County
L (Lot 3)	30	23 S	27 E	L	2,360'	SOUTH	330'	WE	ST	EDDY
¹² Dedicated Acres 947	¹³ Joint or	Infill ¹⁴ Co	onsolidation	Code ¹⁵ O	order No.	L	•			1

No allowable will be assigned to this completion until all interests have been consolidated or a non-standard unit has been approved by the division.



Released to Imaging: 8/16/2023 8:06:04 AM



BEFORE THE OIL CONSERVATION DIVISION Santa Fe, New Mexico Supplemental Exhibit No. A-5 Case No. 23650 Submitted by: COG Operating LLC Hearing Date: August 17, 2023

Shelley C. Klingler, CPL Staff Land Negotiator ConocoPhillips 600 W. Illinois Ave Midland, TX 79701 www.conocophillips.com

July 26, 2023

TO ALL WORKING INTEREST OWNERS IN THE AGREAGE AFFECTED BY PROPOSED OVERLAPPING SPACING UNITS

Certified Mail tracking Number - 9589 0710 5270 0581 8675 25

Re: Notice of Overlapping Spacing Units Wolfcamp Formation TLC 30 Fed Com 701H-703H, 801H-804H 947-acres

To Mewbourne Oil Company:

COG Operating LLC has proposed wells for development in the Wolfcamp Formation underlying Lots 3, 4, E2SW, SE (effectively known as the S2) T23S-R27E, Section 30 and All T23S-R27E, Section 31, Eddy County, New Mexico. This letter is to advise you that this proposed development plan will require the formation of the following 947-acre spacing unit in which you will have a working interest:

S2 T23S-R27E, Section 30 and All T23S-R27E, Section 31, Eddy County, New Mexico, for TLC 30 Fed Com 701H and 801H SHLs at a legal location in Unit P of T23S-R27E, 31 and BHLs at legal locations in Unit I of T23S-R27E, 30 to approximate TVDs of 8940' and 9480' in the Wolfcamp Formation; 802H SHL at a legal location of Unit P of T23S-R27E, 31 and BHL at a location in Unit J of T23S-R27E, 30 to an approximate TVDs of 9480' in the Wolfcamp Formation; 702H and 803H SHLs at a legal location in Unit N of T23S-R27E, 31 and BHLs at legal locations in Unit K of T23S-R27E, 30 to approximate TVDs of 8940' and 9480' in the Wolfcamp Formation; 703H and 804H SHLs at a legal location in Unit N of T23S-R27E, 31 and BHLs at legal locations in Lot 3 of T23S-R27E, 30 to approximate TVDs of 8940' and 9480' in the Wolfcamp Formation; 703H and 804H SHLs at a legal location in Unit N of T23S-R27E, 31 and BHLs at legal locations in Lot 3 of T23S-R27E, 30 to approximate TVDs of 8940' and 9480' in the Wolfcamp Formation.

The proposed 947-acre spacing unit will overlap the following existing spacing unit and well in which you do not have a working interest:

315.80 acres, Lots 1, 2, E2NW, NE (effectively known as the N2) T23S-R27E, Section 31, Eddy County, New Mexico, TLC State Com 1, API: 30-015-33560, a vertical well producing from the Wolfcamp Formation, COG Operating LLC, Operator

A plat of the proposed and current spacing units has been provided on Exhibit "A" attached hereto.

Pursuant to NMAC 19.15.16.15.B(9) and 19.15.12.B, you have a right to object to the overlapping spacing units by delivering a written statement of objection to our office within twenty (20) days of the mailing of this notice. To expedite the approval of the overlapping spacing units, we ask that you execute the waiver provision below and return it to us via email and in the return envelope provided.

I am available to discuss via phone 432.688.9027 or email <u>shelley.c.klingler@conocophillips.com</u>.

Sincerely, Shelley C. Klingler

Staff Land Negotiator

Please execute, date, email to <u>shelley.c.klingler@conocophillips.com</u> and return original in the envelope provided.

Mewbourne Oil Company

This Waiver of objection to the above mentioned Overlapping Spacing Units for TLC 30 Fed Com 701H-703H, 801H-804H request is agreed to and accepted this _____ day of _____ 2023.

By: _____

Name: ______

Title: _____

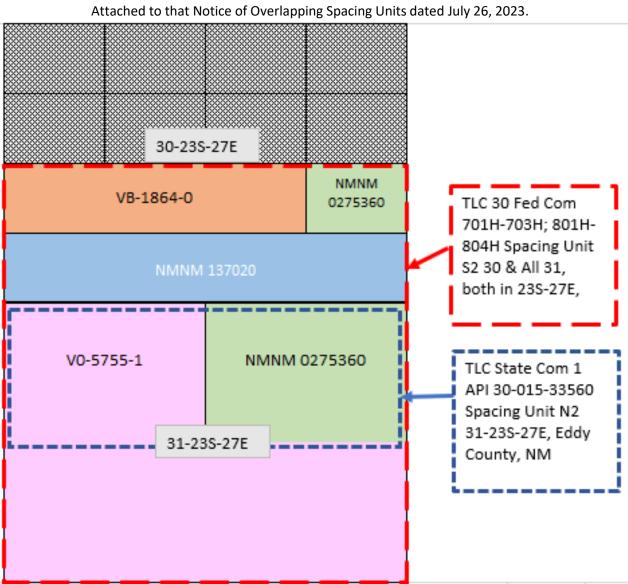


Exhibit "A" Plat Attached to that Notice of Overlapping Spacing Units dated July 26, 2023