BEFORE THE OIL CONSERVATION DIVISION EXAMINER HEARING NOVEMBER 2, 2023

APPLICATION OF DEVON ENERGY PRODUCTION COMPANY, L.P., FOR COMPULSORY POOLING, EDDY COUNTY, NEW MEXICO

Case No. 23910:

Burton Flat 3-1 Fed State Com 624H Well Burton Flat 3-1 Fed State Com 626H Well Burton Flat 3-1 Fed State Com 826H Well

DEVON ENERGY PRODUCTION COMPANY, L.P.

TABLE OF CONTENTS

TAB 1 Reference for Case No. 23910

Application Case No. 23910: **Burton Flat 3-1 Fed State Com 624H Well**

Burton Flat 3-1 Fed State Com 626H Well

Burton Flat 3-1 Fed State Com 826H Well

NMOCD Checklist Case No. 23910

TAB 2 Exhibit A: Self-Affirmed Statement of Andy Bennett, Landman

Exhibit A-1: C-102 Forms

Exhibit A-2: Ownership and Sectional Map Exhibit A-3: Well Proposal Letters and AFEs

Exhibit A-4: Chronology of Contacts with Uncommitted Owners

TAB 3 Exhibit B: Self-Affirmed Statement of Joseph Dixon, Geologist

Exhibit B-1: Structure Map
Exhibit B-2: Gross Isochore
Exhibit B-3: Cross-Section
Exhibit B-4: Gun Barrel View

Exhibit B-5: Generalized Cross-Section

TAB 4 Exhibit C: Self-Affirmed Statement of Notice, Darin C. Savage

Exhibit C-1: Notice Letter Exhibit C-2: Mailing List

Exhibit C-3: Affidavit of Publication

TAB 1

Reference for Case No. 23910 Application Case No. 23910:

Burton Flat 3-1 Fed State Com 624H Well Burton Flat 3-1 Fed State Com 626H Well Burton Flat 3-1 Fed State Com 826H Well

NMOCD Checklist Case No. 23910

STATE OF NEW MEXICO ENERGY, MINERALS AND NATURAL RESOURCES DEPARTMENT OIL CONSERVATION DIVISION

APPLICATION OF DEVON ENERGY PRODUCTION COMPANY, L.P., FOR COMPULSORY POOLING, EDDY COUNTY, NEW MEXICO

Case No. 23910

APPLICATION

Devon Energy Production Company, L.P., ("Devon"), OGRID No. 6137, through its undersigned attorneys, hereby files this Application with the Oil Conservation Division ("Division") pursuant to the provisions of NMSA 1978, Section 70-2-17, seeking an order pooling all uncommitted mineral interests in the Wolfcamp formation, designated as an oil pool, underlying a standard 960-acre, more or less, spacing and proration unit comprised of the S/2 of Sections 1, 2 and 3, Township 21 South, Range 27 East, NMPM, Eddy County, New Mexico. Sections 1, 2, and 3 are irregular sections containing correction lots.

In support of its Application, Devon states the following:

- 1. Devon is a working interest owner in the proposed horizontal spacing unit ("HSU") and has a right to drill a well thereon.
- 2. Devon proposes and dedicates to the HSU the Burton Flat 3-1 Fed State Com 624H Well, the Burton Flat 3-1 Fed State Com 626H Well, and the Burton Flat 3-1 Fed State Com 826H Well, as the initial wells, to be drilled to a sufficient depth to test the Wolfcamp formation.
- 3. Devon proposes the **Burton Flat 3-1 Fed State Com 624H Well,** an oil well, to be horizontally drilled from a surface location in NW/4 SW/4 (Unit L) of Section 3, Township 21

South, Range 27 East to a bottom hole location in NE/4 SE/4 (Unit I) of Section 1, Township 21 South, Range 27 East.

- 4. Devon proposes the **Burton Flat 3-1 Fed State Com 626H Well,** an oil well, to be horizontally drilled from a surface location in SW/4 SW/4 (Unit M) of Section 3, Township 21 South, Range 27 East to a bottom hole location in SE/4 SE/4 (Unit P) of Section 1, Township 21 South, Range 27 East. The **Burton Flat 3-1 Fed State Com 626H Well** is the proximity well that is positioned in the unit to allow for the use of proximity tracts in the N/2 S/2 of Sections 1, 2, and 3.
- 5. Devon proposes the **Burton Flat 3-1 Fed State Com 826H Well,** an oil well, to be horizontally drilled from a surface location in SW/4 SW/4 (Unit M) of Section 3, Township 21 South, Range 27 East to a bottom hole location in SE/4 SE/4 (Unit P) of Section 1, Township 21 South, Range 27 East.
- 6. The Burton Flat 3-1 Fed State Com 626H Well and Burton Flat 3-1 Fed State Com 826H Well are orthodox in their locations, and their take points and completed intervals comply with setback requirements under statewide rules; however, the Burton Flat 3-1 Fed State Com 624H Well is unorthodox in its location, and its take point and completed interval does not comply with setback requirements under statewide rules.
- 7. Devon will seek administrative approval for the non-standard location ("NSL") of the **Burton Flat 3-1 Fed State Com 624H Well.**
- 8. Devon has sought in good faith, but has been unable to obtain, voluntary agreement from all interest owners to participate in the drilling of the wells or in the commitment of their interests to the wells for their development within the proposed HSU.

- 9. The pooling of all interests in the Wolfcamp formation within the proposed HSU, and the establishment of the standard spacing unit, will avoid the drilling of unnecessary wells, prevent waste, and protect correlative rights.
- 10. In order to provide for its just and fair share of the oil and gas underlying the subject lands, Devon requests that all uncommitted interests in this HSU be pooled and that Devon be designated the operator of the proposed horizontal wells and HSU.

WHEREFORE, Devon requests that this Application be set for hearing on November 2, 2023, before an Examiner of the Oil Conservation Division, and after notice and hearing as required by law, the Division enter an order:

- A. Pooling all uncommitted mineral interests in the Wolfcamp formation, designated as an oil pool, underlying a standard 960-acre, more or less, spacing and proration unit comprised of the S/2 of Sections 1, 2 and 3, Township 21 South, Range 27 East, NMPM, Eddy County, New Mexico;
- B. Approving the Burton Flat 3-1 Fed State Com 624H Well, the Burton Flat 3-1 Fed State Com 626H Well, and the Burton Flat 3-1 Fed State Com 826H Well as the wells for the HSU.
- C. Designating Devon as operator of this HSU and the horizontal wells to be drilled thereon;
- D. Authorizing Devon to recover its costs of drilling, equipping, and completing the wells;
- E. Approving actual operating charges and costs of supervision, to the maximum extent allowable, while drilling and after completion, together with a provision adjusting the rates pursuant to the COPAS accounting procedures; and

F. Setting a 200% charge for the risk assumed by Devon in drilling and completing the wells in the event a working interest owner elects not to participate in the wells.

Respectfully submitted,

ABADIE & SCHILL, PC

/s/ Darin C. Savage

Darin C. Savage

Andrew D. Schill William E. Zimsky 214 McKenzie Street Santa Fe, New Mexico 87501 Telephone: 970.385.4401 Facsimile: 970.385.4901 darin@abadieschill.com andrew@abadieschill.com bill@abadieschill.com

Attorneys for Devon Energy Production Company, L.P.

Application of Devon Energy Production Company, L.P., for Compulsory Pooling, Eddy County, New Mexico. Applicant in the above-styled cause seeks an order from the Division pooling all uncommitted mineral interests in the Wolfcamp formation, designated as an oil pool, underlying a standard 960-acre, more or less, spacing and proration unit comprised of the S/2 of Sections 1, 2 and 3, Township 21 South, Range 27 East, NMPM, Eddy County, New Mexico. Sections 1, 2, and 3 are irregular sections containing correction lots. The proposed wells to be dedicated to the horizontal spacing unit are the Burton Flat 3-1 Fed State Com 624H Well an oil well, to be horizontally drilled from a surface location in NW/4 SW/4 (Unit L) of Section 3, Township 21 South, Range 27 East to a bottom hole location in NE/4 SE/4 (Unit I) of Section 1, Township 21 South, Range 27 East; the Burton Flat 3-1 Fed State Com 626H Well, an oil well, to be horizontally drilled from a surface location in SW/4 SW/4 (Unit M) of Section 3, Township 21 South, Range 27 East to a bottom hole location in SE/4 SE/4 (Unit P) of Section 1, Township 21 South, Range 27 East; and the Burton Flat 3-1 Fed State Com 826H Well, an oil well, to be horizontally drilled from a surface location in SW/4 SW/4 (Unit M) of Section 3, Township 21 South, Range 27 East to a bottom hole location in SE/4 SE/4 (Unit P) of Section 1, Township 21 South, Range 27 East. The 626H Well is the proximity well, and proximity tracts will be utilized for the unit. The 626H Well and 826H Well will be orthodox in their locations, and their take points and completed intervals will comply with the setback requirements under the statewide Rules; however, the 624H Well will be unorthodox in location, as its take points and completed intervals do not comply with the setback requirements under the statewide rules. Applicant will seek administrative approval of the unorthodox location. Also to be considered will be approval for the cost of drilling and completing the wells and the allocation of the costs thereof; actual operating costs and charges for supervision; the designation of the Applicant as Operator of the wells and unit; and a 200% charge for the risk involved in drilling and completing the wells. The wells and lands are located approximately 7 miles northeast of Carlsbad, New Mexico.

COMPULSORY POOLING APPLICATION CHECKLIST

ALL INFORMATION IN THE APPLICATION MUST BE SUPPORTED BY SIGNED AFFIDAVITS

Case: 23910	APPLICANT'S RESPONSE
Date	November 2, 2023
Applicant	Devon Energy Production Company, L.P.
Designated Operator & OGRID (affiliation if applicable)	6137
Applicant's Counsel:	Darin C. Savage, Abadie & Schill, P.C.
Case Title:	APPLICATION OF DEVON ENERGY PRODUCTION COMPANY, L.P., FOR COMPULSORY POOLING, EDDY COUNTY, NEW MEXICO
Entries of Appearance/Intervenors:	N/A
Well Family	Burton Flat 3-1 Fed State Com
Formation/Pool	
Formation Name(s) or Vertical Extent:	Wolfcamp formation
Primary Product (Oil or Gas):	Oil
Pooling this vertical extent:	Wolfcamp formation
Pool Name and Pool Code:	WC BURTON FLAT UPPER WC EAST; Pool Code: 98315
Well Location Setback Rules:	Statewide Rules
Spacing Unit	
Type (Horizontal/Vertical)	Horizontal
Size (Acres)	960
Building Blocks:	quarter-quarter sections
Orientation:	West to East
Description: TRS/County	S/2 of Sections 1, 2 and 3, Township 21 South, Range 27 East, NMPM, Eddy County, New Mexico
Standard Horizontal Well Spacing Unit (Y/N), If No, describe and is approval of non-standard unit requested in this application?	Yes
Other Situations	
Depth Severance: Y/N. If yes, description	No
Proximity Tracts: If yes, description	Yes - proximity tracts in N/2 S/2 pulled in by 626H Well
Proximity Defining Well: if yes, description	The Burton Flat 3-1 Fed State Com 626H Well is the proximity well that is positioned in the unit to allow for the use of proximity tracts in the N/2 S/2 of Sections 1, 2, and 3.
Applicant's Ownership in Each Tract	See exhibit A-2
Well(s)	
Name & API (if assigned), surface and bottom hole location, footages, completion target, orientation, completion status (standard or non-standard)	Add wells as needed

Received by OCD: 10/31/2023 6:00:29 PM	Page 10 of
Well #1	Burton Flat 3-1 Fed State Com 624H Well (API No. Pending), SHL: Unit L, 2126' FSL, 150' FWL, Section 3, T21S-R27E; BHL: Unit I, 2596' FSL, 20' FEL, Section 1, T21S-R27E, laydown, nonstandard location
Horizontal Well First and Last Take Points	Burton Flat 3-1 Fed State Com 624H Well: FTP 2596' FSL, 100' FWL, Section 3; LTP 2596' FSL, 100' FEL, Section 1
Completion Target (Formation, TVD and MD)	Burton Flat 3-1 Fed State Com 624H Well: Landing TVD approx. 8,915', Bottom Hole TVD approx. 9,131'; TMD 24,395'; Wolfcamp formation, See Exhibit A & B-2
Well #2	Burton Flat 3-1 Fed State Com 626H Well (API No. Pending), SHL: Unit M, 235' FSL, 205' FWL, Section 3, T21S-R27E; BHL: Unit P, 1,096' FSL, 20' FEL, Section 1, T21S-R27E, laydown, standard location
Horizontal Well First and Last Take Points	Burton Flat 3-1 Fed State Com 626H Well: FTP 1,096' FSL, 100' FWL, Section 3; LTP 1,096' FSL, 100' FEL, Section 1
Completion Target (Formation, TVD and MD)	Burton Flat 3-1 Fed State Com 626H Well: Landing TVD approx. 8,858', Bottom Hole TVD approx. 9,179'; TMD 24,338'; Wolfcamp formation, See Exhibit A & B-3
Well #3	Burton Flat 3-1 Fed State Com 826H Well (API No. Pending), SHL: Unit M, 175' FSL, 205' FWL, Section 3, T21S-R27E; BHL: Unit P, 721' FSL, 20' FEL, Section 1, T21S-R27E, laydown, standard location
Horizontal Well First and Last Take Points	Burton Flat 3-1 Fed State Com 826H Well: FTP 721' FSL, 100' FWL, Section 3; LTP 721' FSL, 100' FEL, Section 1
Completion Target (Formation, TVD and MD)	Burton Flat 3-1 Fed State Com 826H Well: Landing TVD approx. 9,280', Bottom Hole TVD approx. 9,572'; TMD 24,760'; Wolfcamp formation, See Exhibit A & B-3
AFE Capex and Operating Costs	
Drilling Supervision/Month \$	\$8,000, Exhibit A
Production Supervision/Month \$	\$800, Exhibit A
Justification for Supervision Costs	Exhibit A
Requested Risk Charge	200%, Exhibit A
Notice of Hearing	
Proposed Notice of Hearing	Exhibit C, C-1
Proof of Mailed Notice of Hearing (20 days before hearing)	Exhibit C-2
Proof of Published Notice of Hearing (10 days before hearing)	Exhibit C-3
Ownership Determination	
Land Ownership Schematic of the Spacing Unit Released to Imaging: 11/1/2023 7:58:58 AM	Exhibit A-2

Received by OCD: 10/31/2023 6:00:29 PM	Page 11 of
Tract List (including lease numbers and owners)	Exhibit A-2
If approval of Non-Standard Spacing Unit is requested, Tract List	
(including lease numbers and owners) of Tracts subject to notice requirements.	· N/A
Pooled Parties (including ownership type)	Exhibit A-2, includes Working Interest owners; Record Title owners; and ORRI owners.
Unlocatable Parties to be Pooled	Exhibit A: Para. 17
Ownership Depth Severance (including percentage above &	
below)	N/A
Joinder	
Sample Copy of Proposal Letter	Exhibit A-3
List of Interest Owners (ie Exhibit A of JOA)	Exhibit A-2
Chronology of Contact with Non-Joined Working Interests	Exhibit A-4
Overhead Rates In Proposal Letter	Exhibit A-3
Cost Estimate to Drill and Complete	Exhibit A-3
Cost Estimate to Equip Well	Exhibit A-3
Cost Estimate for Production Facilities	Exhibit A-3
Geology	
Summary (including special considerations)	Exhibit B
Spacing Unit Schematic	Exhbits B-1, B-2
Gunbarrel/Lateral Trajectory Schematic	Exhibit B-4
Well Orientation (with rationale)	Exhibit B, B-1, B-2
Target Formation	Exhibit B-3
HSU Cross Section	Exhibits B-3, B-5
Depth Severance Discussion	N/A
Forms, Figures and Tables	
C-102	Exhibit A-1
Tracts	Exhibit A-2
Summary of Interests, Unit Recapitulation (Tracts)	Exhibit A-2
General Location Map (including basin)	Exhibit A-2
Well Bore Location Map	Exhibit A-1, B-1
Structure Contour Map - Subsea Depth	Exhbiit B-1
Cross Section Location Map (including wells)	Exhibit B-3
Cross Section (including Landing Zone)	Exhbits B-3, B-5
Additional Information	
Special Provisions/Stipulations	
CERTIFICATION: I hereby certify that the information provid	ed in this checklist is complete and accurate.
Printed Name (Attorney or Party Representative):	Darin C. Savage
Signed Name (Attorney or Party Representative):	Darín C. Savage 10/31/23

TAB 2

Case No. 23910

Exhibit A: Self-Affirmed Statement of Andy Bennett, Landman

Exhibit A-1: C-102 Forms

Exhibit A-2: Ownership and Sectional Map Exhibit A-3: Well Proposal Letters and AFEs

Exhibit A-4: Chronology of Contacts with Uncommitted Owners

STATE OF NEW MEXICO DEPARTMENT OF ENERGY, MINERALS AND NATURAL RESOURCES OIL CONSERVATION DIVISION

APPLICATION OF DEVON ENERGY PRODUCTION COMPANY, L.P., FOR COMPULSORY POOLING, EDDY COUNTY, NEW MEXICO

Case No. 23910

SELF-AFFIRMED STATEMENT OF ANDY BENNETT

- I, being duly sworn on oath, state the following:
- 1. I am over the age of eighteen years and have the capacity to execute this Statement, which is based on my personal knowledge.
- 2. I am employed as a Landman with Devon Energy Production Company, L.P. ("Devon"), and I am familiar with the subject application and the lands involved.
- 3. I graduated from the University of Oklahoma with a Bachelor's degree in Business (Energy Management) in 2008. I have worked at Devon for approximately 14 years, and I have been working in New Mexico for 5 years. My credentials as a petroleum landman have been accepted by the New Mexico Oil Conservation Division ("Division") and made a matter of record.
- 4. This Statement is submitted in connection with the filing by Devon of the above-referenced spacing and compulsory pooling applications pursuant to 19.15.4.12.A(1).
- 5. Devon seeks an order pooling all uncommitted mineral interests in the Wolfcamp formation (specifically, the WC Burton Flat Upper Wolfcamp East [Pool Code: 98315]), designated as an oil pool, underlying a standard 960-acre, more or less, spacing and proration unit comprised of the S/2 of Sections 1, 2 and 3, Township 21 South, Range 27 East, NMPM, Eddy County, New Mexico. Sections 1, 2, and 3 are irregular sections containing correction lots.



- 6. Under <u>Case No. 23910</u>, Devon seeks to dedicate to the HSU the **Burton Flat 3-1**Fed State Com 624H Well, the Burton Flat 3-1 Fed State Com 626H Well, and the Burton Flat 3-1 Fed State Com 826H Well, as the initial wells, to be drilled to a sufficient depth to test the Wolfcamp formation.
- 7. The **Burton Flat 3-1 Fed State Com 624H Well,** an oil well (API No. pending), to be horizontally drilled from a surface location in the NW/4 SW/4 (Unit L) of Section 3, Township 21 South, Range 27 East to a bottom hole location in NE/4 SE/4 (Unit I) of Section 1, Township 21 South, Range 27 East; approximate landing TVD of 8,915', bottom hole TVD of 9,131'; approximate TMD of 24,395'; FTP in Section 3: 2,596' FSL, 100' FWL; LTP in Section 1: 2,596' FSL, 100' FEL.
- 8. The **Burton Flat 3-1 Fed State Com 626H Well**, an oil well (API No. pending), to be horizontally drilled from a surface location in the SW/4 SW/4 (Unit M) of Section 3, Township 21 South, Range 27 East to a bottom hole location in SE/4 SE/4 (Unit P) of Section 1, Township 21 South, Range 27 East; approximate landing TVD of 8,858', bottom hole TVD of 9,179'; approximate TMD of 24,338'; FTP in Section 3: 1,096' FSL, 100' FWL; LTP in Section 1: 1,096' FSL, 100' FEL. The **626H Well** is the proximity well that is positioned in the unit to allow for the use of proximity tracts in the N/2 S/2 of Sections 1, 2, and 3.
- 9. The **Burton Flat 3-1 Fed State Com 826H Well,** an oil well (API No. pending), to be horizontally drilled from a surface location in the SW/4 SW/4 (Unit M) of Section 3, Township 21 South, Range 27 East to a bottom hole location in SE/4 SE/4 (Unit P) of Section 1, Township 21 South, Range 27 East.; approximate landing TVD of 9,280', bottom hole TVD of 9,572'; approximate TMD of 24,760'; FTP in Section 3: 721' FSL, 100' FWL; LTP in Section 1: 721' FSL, 100' FEL.

- 10. The Burton Flat 3-1 Fed State Com 626H Well and Burton Flat 3-1 Fed State Com 826H Well are orthodox in their locations, and their take points and completed intervals comply with setback requirements under statewide rules; however, the Burton Flat 3-1 Fed State Com 624H Well is unorthodox in its location, and its take point and completed interval does not comply with setback requirements under statewide rules.
- 11. Devon will seek administrative approval for the non-standard location ("NSL") of the **Burton Flat 3-1 Fed State Com 624H Well.**
 - 12. The proposed C-102 for each well is attached as **Exhibit A-1**.
- 13. A general location plat and a plat outlining the unit being pooled is attached hereto as **Exhibit A-2**, which show the location of the proposed well within the unit. The well location is orthodox, and it meets the Division's setback requirements.
- 14. The parties being pooled, the nature of their interests, and their last known addresses are listed on **Exhibit A-2** attached hereto. **Exhibit A-2** includes information regarding the working interest owners, the overriding royalty interest owners, and the record title owners to be pooled.
 - 15. There are no depth severances in the Wolfcamp formation in this acreage.
 - 16. Our review of records did not reveal any overlapping units.
- 17. I provided the law firm of Abadie & Schill P.C. a list of names and addresses for the uncommitted interest owners shown on **Exhibit A-2**. In compiling these addresses, I conducted a diligent search of the public records in Eddy County, New Mexico, where the well is located, and of phone directories and did computer searches to locate the contact information for parties entitled to notification. All Working Interest owners were locatable and received notice. Notice for one Record Title owner, XTO Holdings LLC, is listed as To be Returned, and

thus unlocatable. Fourteen ORRI owners are listed as In-Transit or Forwarded, and two ORRI owners are unlocatable and listed as To Be Returned, as shown in Exhibit C-2. Devon published notice in the Carlsbad Current-Argus, a newspaper of general circulation in Eddy County, New Mexico, to account for any unlocatable parties and cover any contingencies regarding notice.

- 18. Devon has made a good faith effort to negotiate with the interest owners, but has been unable to obtain, voluntary agreement from all interest owners to participate in the drilling of the well or in the commitment of their interests to the well for its development within the proposed horizontal spacing unit. **Exhibit A-4** provides a chronology and history of contacts with the owners.
- 19. The interest owners being pooled have been contacted regarding the proposed wells but have failed or refused to voluntarily commit their interest in the well. However, Devon has been in ongoing discussions with some of the interest owners to voluntarily enter into a Joint Operating Agreement. If a mutually agreeable Joint Operating Agreement is reached between Devon and another interest owner or owners, Devon requests that the voluntary agreement become operative and supersede the Division's order for said parties, except to the extent the Division deems it necessary to maintain spacing criteria for the purpose of conservation, the prevention of waste, and protection of correlative rights.
- 20. **Exhibit A-3** is a sample proposal letter and the AFEs for the proposed well. The estimated cost of the well set forth in the AFEs is fair, reasonable, and comparable to the costs of other wells of similar depths and lengths drilled in this area of New Mexico.
- 21. Devon requests overhead and administrative rates of \$8,000/month for drilling each well and \$800/month for producing each well. These rates are fair and comparable to the rates

charged by other operators for wells of this type in this area of southeastern New Mexico. Devon requests that these rates be adjusted periodically as provided in the COPAS Accounting Procedure.

- 22. Devon requests the maximum cost, plus 200% risk charge be assessed against nonconsenting working interest owners to the extent needed.
 - 23. Devon requests that it be designated operator of the unit and wells.
- 24. The Exhibits to this Statement were prepared by me or compiled from Devon's company business records under my direct supervision.
- 25. The granting of this Application is in the best interests of conservation, the prevention of waste, and the protection of correlative rights, and will avoid the drilling of unnecessary wells.
 - 26. The foregoing is correct and complete to the best of my knowledge and belief.

[Signature page follows]

Signature page of Self-Affirmed Statement of Andy Bennett:

I understand that this Self-Affirmed Statement will be used as written testimony before the Division in Case No. 23910 and affirm that my testimony herein is true and correct, to the best of my knowledge and belief and made under penalty of perjury under the laws of the State of New Mexico.

Andy Bennett

10/26/2023

Date Signed

DISTRICT I
1625 N. FRENCH DR., HOBBS, NM 86240
Phone: (575) 393-6161 Fax: (575) 393-0720
DISTRICT II
811 S. FIRST ST., ARTESIA, NM 86210
Phone: (575) 748-1283 Fax: (575) 748-9720

State of New Mexico
Energy, Minerals & Natural Resources Department
OIL CONSERVATION DIVISION

1220 SOUTH ST. FRANCIS DR. Santa Fe, New Mexico 87505

Form C-102 Revised August 1, 2011 Submit one copy to appropriate District Office

DISTRICT III 1000 RIO BRAZOS RD., AZTEC, NM 87410 Phone: (505) 334-6178 Fax: (505) 334-6170

DISTRICT IV
1220 S. ST. FRANCIS DR., SANTA FE, NM 87505
Phone: (505) 476-3460 Fax: (505) 476-3462

□ AMENDED REPORT

WELL LOCATION AND ACREAGE DEDICATION PLAT

		TOTAL DEDICATION I BATT					
API Number	Pool Code	Pool Name	Pool Name				
	98315	WC BURTON FLAT UPPER WC					
Property Code	Prop	Property Name					
	BURTON FLAT 3-	BURTON FLAT 3-1 FED STATE COM					
OGRID No.	Oper	ator Name	Elevation				
6137	DEVON ENERGY PRO	DUCTION COMPANY, L.P.	3195.3'				


Surface Location

UL or lot No.	Section	Township	Range	Lot Idn	Feet from the	North/South line	Feet from the	East/West line	County
L	3	21-S	27-E		2126	SOUTH	150	WEST	EDDY

Bottom Hole Location If Different From Surface

UL or lot No.	Section	Township Range		Lot Idn	Feet from the	North/South line	Feet from the	East/West line	County
	1	21-S	27-E		2596	SOUTH	20	EAST	EDDY
Dedicated Acre	s Joint o	r Infill Co	nsolidation (Code Or	der No.				
960									

NO ALLOWABLE WILL BE ASSIGNED TO THIS COMPLETION UNTIL ALL INTERESTS HAVE BEEN CONSOLIDATED OR A NON-STANDARD UNIT HAS BEEN APPROVED BY THE DIVISION



Intent X As Drilled									
API#									
Operator Name: DEVON ENERGY PRODUCTION COMPANY, LP.		Property N BURTON		Г 3-1 FE	D ST	ATE	СОМ	Well Number 624H	
Kick Off Point (KOP)									
UL Section Township Range Lot	Feet 2595	From N		Feet	From		County	DDY	
Latitude	Longitu	sout ide	Н	43	WES	Т	NAD	וטטו	
32.50895250	20.18.00	-104.18605439					83	3	
First Take Point (FTP) UL Section Township Range Lot	Feet	From N	ı/s	Feet	From	E/M/	County		
	2596	SOUT		00	WE		County EDDY	•	
Latitude 32.509049	Longitu 104	.18578	9		•		NAD 83		
Last Take Point (LTP)									
	Feet 2596	From N/S SOUTH	Feet 100	From		County			
32.509213	Longitu 104	.13479	1			NAD 83			
Is this well the defining well for the Horizo	Is this well the defining well for the Horizontal Spacing Unit?								
Is this well an infill well? yes									
If infill is yes please provide API if available, Operator Name and well number for Defining well for Horizontal Spacing Unit.									
API#									
Operator Name:		Property N	ame:					Well Number	
DEVON ENERGY PRODUCTION.,LP		BURTON FLAT 3-1 FED STATE COM						626H	

KZ 06/29/2018

DISTRICT I
1625 N. FRENCH DR., HOBBS, NM 86240
Phone: (575) 393-6161 Fax: (575) 393-0720
DISTRICT II
811 S. FIRST ST., ARTESIA, NM 86210
Phone: (575) 748-1283 Fax: (575) 748-9720

State of New Mexico
Energy, Minerals & Natural Resources Department
OIL CONSERVATION DIVISION

1220 SOUTH ST. FRANCIS DR. Santa Fe, New Mexico 87505

Form C-102 Revised August 1, 2011 Submit one copy to appropriate District Office

DISTRICT III 1000 RIO BRAZOS RD., AZTEC, NM 87410 Phone: (505) 334-6178 Fax: (505) 334-6170

DISTRICT IV 1220 S. ST. FRANCIS DR., SANTA FE, NM 87505 Phone: (505) 476-3460 Fax: (505) 476-3462

☐ AMENDED REPORT

WELL LOCATION AND ACREAGE DEDICATION PLAT

API Number	Pool Code 98315	Pool Name WC BURTON FLAT UPPER WOLFCAMP EAST					
Property Code	-	erty Name -1 FED STATE COM	Well Number 626H				
ogrid No. 6137		ator Name DUCTION COMPANY, L.P.	Elevation 3206.9'				


Surface Location

UL or lot No.	Section	Township	Range	Lot Idn	Feet from the	North/South line	Feet from the	East/West line	County
М	3	21-S	27-E	13	235	SOUTH	205	WEST	EDDY

Bottom Hole Location If Different From Surface

UL or lot No.	Section	Township	Range	Lot Idn	Feet from the	North/South line	Feet from the	East/West line	County
Р	1	21-S	27-E	16	1096	SOUTH	20	EAST	EDDY
Dedicated Acre	s Joint o	r Infill Co	nsolidation (Code Or	der No.				
960									

NO ALLOWABLE WILL BE ASSIGNED TO THIS COMPLETION UNTIL ALL INTERESTS HAVE BEEN CONSOLIDATED OR A NON-STANDARD UNIT HAS BEEN APPROVED BY THE DIVISION



Inten	t X	As Dril	led											
API#	:													
DE\	rator Nar /ON EN MPANY	J	-	erty Na			-1 FE	D S	ГАТЕ	СОМ	Well Number 626H			
Kick (Off Point ((KOP)												
UL	Section	Township	Range	Lot	Feet		From N/S	5	Feet		From	n E/W	County	
	3	21S	27E	13		96	SOUTH		57		WES	Т	EDDY	
Latitu					Longitu	de							NAD	
32.	.50483007				-104	4.18608	3485						87	
	Take Poin												ı	
UL M	Section 3	Township 21-S	Range 27-E	Lot	Feet 1096		From N/S		Feet		From	ST	County	,
Latitu	1	2.0			Longitu						••-		NAD	
32.	5049	26			104.	.185	5864						83	
UL P Latitu	Section 1	Township 21-S	Range 27-E	Lot	Feet 1096 Longitu		n N/S UTH 1	Feet		From		Count EDI NAD		
	.5050	89			_		4785					83		
		defining v infill well?	vell for th	e Horiz	zontal Sp	pacing	Unit?		YES]				
	ng Unit.	lease prov	ide API if a	availab	ole, Oper	ator N	lame ar	nd w	vell n	umber	for I	Definiı	ng well fo	r Horizontal
, ι π														
Ope	rator Nar	ne:	1			Prop	erty Na	me:						Well Number
					1									

KZ 06/29/2018

DISTRICT I
1625 N. FRENCH DR., HOBBS, NM 86240
Phone: (575) 393-6161 Fax: (575) 393-0720
DISTRICT II
811 S. FIRST ST., ARTESIA, NM 86210
Phone: (575) 748-1283 Fax: (575) 748-9720

State of New Mexico
Energy, Minerals & Natural Resources Department
OIL CONSERVATION DIVISION

1220 SOUTH ST. FRANCIS DR. Santa Fe, New Mexico 87505 Form C-102 Revised August 1, 2011 Submit one copy to appropriate District Office

DISTRICT III 1000 RIO BRAZOS RD., AZTEC, NM 87410 Phone: (505) 334-6178 Fax: (505) 334-6170

DISTRICT IV 1220 S. ST. FRANCIS DR., SANTA FE, NM 87505 Phone: (505) 476-3460 Fax: (505) 476-3462

□ AMENDED REPORT

	WELL LOCATION AND	ACREAGE DEDICATION PLAT				
API Number	Pool Code	Pool Name				
	98315	WC BURTON FLAT UPPER WC				
Property Code	Prop	erty Name	Well Number			
	BURTON FLAT 3	-1 FED STATE COM	826H			
OGRID No.	0per	ator Name	Elevation			
6137	DEVON ENERGY PRO	DUCTION COMPANY, L.P.	3206.2			


Surface Location

UL or lot No.	Section	Township	Range	Lot Idn	Feet from the	North/South line	Feet from the	East/West line	County
М	3	21-S	27-E		175	SOUTH	205	WEST	EDDY

Bottom Hole Location If Different From Surface

UL or lot No.	Section	Township	Range	Lot Idn	Feet from the	North/South line	Feet from the	East/West line	County
Р	1	21-S	27-E		721	SOUTH	20	EAST	EDDY
Dedicated Acres Joint or Infill Consolidation Code		Code Or	der No.						
960									

NO ALLOWABLE WILL BE ASSIGNED TO THIS COMPLETION UNTIL ALL INTERESTS HAVE BEEN CONSOLIDATED OR A NON-STANDARD UNIT HAS BEEN APPROVED BY THE DIVISION



Inten	t x	As Dril	ed											
API#														
Operator Name:						Pro	perty N	lame	:					Well Number
	Off Point	(KOP)												
UL	Section	Township	Range	Lot	Feet 721		From N		Feet			n E/W	County	
M Latitu	3	215	27E		Longitu	ıdo	SOUTH	1	52		WI	EST	EDDY NAD	
					_		612090							
	32.5037991	15			-1	104.10	0012090						83	
	Гake Poin						T		T					
UL	Section	Township	Range	Lot	Feet		From N	N/S	Feet		Fron	n E/W	County	
Latitu	ıde				Longitu	ide							NAD	
Last T	Section	t (LTP) Township	Range	Lot	Feet	Fro	m N/S	Feet		From	E/W	Count	у	
Latitu	ıde				Longitu	ide						NAD		
Is this well the defining well for the Horizontal Spacing Unit?														
Is this	well an i	infill well?		YES										
Spaci	ng Unit.	lease provi	de API if	availab	ole, Oper	rator	Name	and v	vell nı	umber	for [Definir	ng well fo	r Horizontal
API#														
Ope	rator Nar	me:	<u> </u>			Pro	perty N	lame	:					Well Number
DEV	ON ENEF	RGY PRODU	JCTION C	ОМРА	NY.,LP	BURTON FLAT 3-1 FED STATE COM						626H		

KZ 06/29/2018

Exhibit "A-2"

S/2 of Sections 1, 2, and 3 of T21S-R27E, Eddy County, New Mexico, Wolfcamp
Formation

L4	L3	L2	L1	L4	L3	L2	L1	L4	L3	L2	L1
L5	L6	L7	L8	L5	L6	L7	L8	L5	L6	L7	L8
L12	L11	L10	L9	L12	L11	L10	L9	L12	L11	L10	L9
L13 Sec. 3	L14	L15	L16	L13 Sec. 2	L14	L15	L16	L13 Sec. 1	L14	L15	L16
•											—
											—

Tract 1: Tract 2: Tract 3: USA NMNM-0560290 ST of NM L0-3568 USA NMNM-17095 (SE/4)(N2S2; SWSW; S2SE) (SE/4)USA NMNM-0560289 ST of NM V0-6283 **USA NMNM-94154** (SESW) (SW/4)(W2SW4) USA NMNM-40256 (E2SW4)

(320 acres) (320 acres) (320 acres)

Burton Flat 3-1 Fed State Com 626H

SHL: Sec. 3-21S-27E; 235' FSL & 205' FWL BHL: Sec. 1-21S-27E; 1,096' FSL & 20' FEL



Burton Flat 3-1 Fed State Com 624H

SHL: Sec. 3-21S-27E; 2,126' FSL & 150' FWL BHL: Sec. 1-21S-27E; 2,596' FSL & 20' FEL

Burton Flat 3-1 Fed State Com 826H

SHL: Sec. 3-21S-27E; 175' FSL & 205' FWL BHL: Sec. 1-21S-27E; 721' FSL & 20' FEL

Exhibit "A-2" OWNERSHIP BREAKDOWN – Wolfcamp formation S/2 of Sections 1, 2, and 3 of Township 21 South, Range 27 East of Eddy County, NM

Burton Flat 3-1 Fed State Com 626H

TRACT 1 OWNERSHIP (encompassing the S/2 of Section 3-T21S-R27E, being 320 acres)

Owner	Net Acres	Unit WI	Status
Devon Energy Production Company, L.P. 333 W. Sheridan Avenue Oklahoma City, OK 73102	291.93671	30.410074%	Committed
Claremont Corporation PO Box 3326 Tulsa, OK 74101	0.120048	0.012505%	Uncommitted
Davoil Inc. PO Box 122269 Fort Worth, TX 76121	0.852912	0.088845%	Committed
GW Holdings Inc. (dba Great Western Drilling Ltd.) PO Box 1659 Midland, TX 79702	1.5480384	0.161254%	Uncommitted
Javelina Partners 616 Texas Street Fort Worth, TX 76102	3.2012672	0.3334653%	Committed
Redfern Enterprises Inc. PO Box 2127 Midland, TX 79702	1.1235904	0.1170407%	Uncommitted
Sabinal Energy, LLC 1780 Hughes Landing Blvd., Suite 1200 The Woodlands, TX 77380	17.4375072	1.816407%	Committed
Sieb Resources PO Box 1107 Richmond, TX 77046	0.578656	0.0602767%	Uncommitted
Zorro Partners, Ltd. 616 Texas Street Fort Worth, TX 76102	3.2012704	0.3334657%	Committed
TRACT 1 TOTAL	320	33.333333%	

TRACT 2 OWNERSHIP (S/2 of Section 2-T21S-R27E, being 320 acres)

Owner	Net Acres	Unit WI	Status
Devon Energy Production Company, L.P. 333 W. Sheridan Avenue Oklahoma City, OK 73102	291.93671	30.410074%	Committed
Claremont Corporation PO Box 3326 Tulsa, OK 74101	0.120048	0.012505%	Uncommitted
Davoil Inc. PO Box 122269 Fort Worth, TX 76121	0.852912	0.088845%	Committed
GW Holdings Inc. (dba Great Western Drilling Ltd.) PO Box 1659 Midland, TX 79702	1.5480384	0.161254%	Uncommitted
Javelina Partners 616 Texas Street Fort Worth, TX 76102	3.2012672	0.3334653%	Committed
Redfern Enterprises Inc. PO Box 2127 Midland, TX 79702	1.1235904	0.1170407%	Uncommitted
Sabinal Energy, LLC 1780 Hughes Landing Blvd., Suite 1200 The Woodlands, TX 77380	17.4375072	1.816407%	Committed
Sieb Resources PO Box 1107 Richmond, TX 77046	0.578656	0.0602767%	Uncommitted
Zorro Partners, Ltd. 616 Texas Street Fort Worth, TX 76102	3.2012704	0.3334657%	Committed
TRACT 2 TOTAL	320	33.333333%	

TRACT 3 OWNERSHIP (S/2 of Section 1-T21S-R27E, being 320 acres)

 Owner	Net Acres	Unit WI	Status
Devon Energy Production Company, L.P. 333 W. Sheridan Avenue Oklahoma City, OK 73102	240	25.00%	Committed
Magnum Hunter Production, Inc. 600 Marienfeld St., Suite 600 Midland, TX	80	8.33333%	Uncommitted
TRACT 3 TOTAL	320	33.333333%	

UNIT RECAPITULATION:

S/2 of Sections 1, 2, and 3 of T21S-R27E; being 960 acres

Devon Energy Production Company, L.P.	85.820148%	WI
Magnum Hunter Production, Inc.	8.333333%	WI
Claremont Corporation	0.02501%	WI
Davoil Inc.	0.17769%	WI
GW Holdings Inc. (dba Great Western Drilling Ltd.)	0.322508%	WI
Javelina Partners	0.6669307%	WI
Redfern Enterprises Inc.	0.2340813%	WI
Sabinal Energy, LLC	3.632814%	WI
Sieb Resources	0.1205533%	WI
Zorro Partners, Ltd.	0.6669313%	WI

UNIT TOTAL: 100% WI

Overriding Royalty Owners

JOHN W GATES LLC BRITT TROWBRIDGE PENASCO PETROLEUM LLC	
PENASCO PETROLEUM LIC	
I ENACO I ENIOLEONI LEC	
TYLER TROWBRIDGE	
Tomahawk I, LLC	
PATRICIA BOYLE YOUNG	
NORBERT M MCCAW	
BETH TROWBRIDGE CRAIG	
HUDSON NEW MEXICO MIN TRUST	
ARD OIL LTD	
ROBERTA MCCAW	
TER-MACK LP	
GENE EDWARD TROWBRIDGE III AKA TREY TROWBRIDGE	
ROLLA R HINKLE III	
SUDIE MARIE ADAMS	
WILLIAM EDWARD STEINMANN JR & PATRICIA ANNE STEINMANN JOINT TENANTS	
ESTATE OF GWENDOLYN P RUTLEDGE ALEXIS A SCOTT PERSONAL REP	
COLGATE ROYALTIES LP	
RONALD L MARCUM & SYLVIA G MARCUM	
CRM 2018 LP WINNIE HELEN HAYES	
CHESAPEAKE EXPLORATION, LLC IANET LEWIS	
ESTATE OF DEAN W. ROWELL	
SILVERADO OIL & GAS, LLP	
STARRETT ROYALTY, LLC	
•	
TAYBECS ROYALTIES, LLC	
PEGASUS RESOURCES, LLC	
MASON OAKS ENERGY HOLDINGS, LLC	
KANE RESOURCES, LLC	
SMP SIDECAR TITAN MINERAL HOLDINGS, LP	
MSH FAMILY REAL ESTATE PARTNERSHIP II, LLC	
SMP TITAN FLEX, LP	
KTO HOLDINGS	
ANN STOTT, WIFE OF HARRY W. STOTT	
CTO HOLDINGS ANN STOTT, WIFE OF HARRY W. STOTT	
KTO HOLDINGS	
KTO HOLDINGS ANN STOTT, WIFE OF HARRY W. STOTT ST. LUKE LUTHERAN CHURCH	
TO HOLDINGS ANN STOTT, WIFE OF HARRY W. STOTT ST. LUKE LUTHERAN CHURCH AMERIPERMIAN HOLDINGS, LLC PENNY MARIE PIEKARSKI	
KTO HOLDINGS ANN STOTT, WIFE OF HARRY W. STOTT ST. LUKE LUTHERAN CHURCH AMERIPERMIAN HOLDINGS, LLC	

Record Title Owners (Lessees of Record)

Magnum Hunter Production, Inc. XTO Holdings, LLC Devon Energy Production Company, LP Sabinal Energy Operating, LLC Aspen Energy Partners, Ltd.

Pooling List Recapitulation: Full List of Uncommitted Parties/Persons to be Pooled:

SIEB RESOURCES WI REDFERN ENTERPRISES INC WI	
MAGNUM HUNTER PRODUCTION INC., c/o CIMAREX ENERGY CO. RT /	WI
XTO HOLDINGS LLC RT/C	ORRI
ASPEN ENERGY PARTNERS, LTD RT	
STATE OF NEW MEXICO COMMISSION OF PUBLIC LANDS BUREAU OF LAND MANAGEMENT ONRR ROYALTY MANAGEMENT PROGRAM RI	
ANN T TOLLEFSON REV LVG TRUST DTD JUNE 7 2006, ANN TOLLEFSON TRUSTEE JOHN W GATES LLC BRITT TROWBRIDGE PENASCO PETROLEUM LLC TYLER TROWBRIDGE ORR TOMAHAWK I, LLC ORR TOMAHAWK I, LLC ORR NORBERT M MCCAW BETH TROWBRIDGE CRAIG HUDSON NEW MEXICO MIN TRUST ARD OIL LTD GRR ROBERTA MCCAW GENE EDWARD TROWBRIDGE III AKA TREY TROWBRIDGE ROLLA R HINKLE III ORR WILLIAM EDWARD STEINMANN JR & PATRICIA ANNE STEINMANN ESTATE OF GWENDOLYN P RUTLEDGE, ALEXIS A SCOTT PERSONAL REP COLGATE ROYALTIES LP ORR RONALD L MARCUM & SYLVIA G MARCUM CRM 2018 LP WINNIE HELEN HAYES ESTATE OF HAZEL W. BROOKS KIRKPATRICK ESTATE OF GORGE ROBERT HUNTER ESTATE OF GORGE ROBERT HUNTER ESTATE OF MAX HUNTER ESTATE OF JAMES MARK KIRKPATRICK, II ESTATE OF JAMES MARK KIRKPATRICK ORR HOWARD MORRIS KIRKPATRICK, II ORR ESTATE OF JAMES MARK KIRKPATRICK ORR HOWARD MORRIS KIRKPATRICK, II ORR CHESAPEAKE EXPLORATION, LLC ORR	

ESTATE OF DEAN W. ROWELL	ORRI
SILVERADO OIL & GAS, LLP	ORRI
STARRETT ROYALTY, LLC	ORRI
TAYBECS ROYALTIES, LLC	ORRI
PEGASUS RESOURCES, LLC	ORRI
MASON OAKS ENERGY HOLDINGS, LLC	ORRI
KANE RESOURCES, LLC	ORRI
SMP SIDECAR TITAN MINERAL HOLDINGS, LP	ORRI
MSH FAMILY REAL ESTATE PARTNERSHIP II, LLC	ORRI
SMP TITAN FLEX, LP	ORRI
ANN STOTT, WIFE OF HARRY W. STOTT	ORRI
ST. LUKE LUTHERAN CHURCH	ORRI
AMERIPERMIAN HOLDINGS, LLC	ORRI
PENNY MARIE PIEKARSKI	ORRI
C. EUGENE CORRIHER	ORRI
LIBERTY OIL AND GAS CORPORATION	ORRI
GAP EXPLORATION, LTD.	ORRI



Devon Energy Production Company LP 333 West Sheridan Avenue Oklahoma City, OK 73102 405 552 8002 Phone www.devonenergy.com

August 17, 2023

Sabinal Energy Operating 1780 Hughes Landing Blvd, Suite 1200 The Woodlands, TX 77380

RE: Well Proposals and AFE's
Burton Flat 3-1 Fed State Com 335H, 337H, 339H, 623H, 624H, 626H, 824H, 826H, and 827H
Located in Portions of Sections 1, 2, & 3, All in T21S-R27E
Eddy County, New Mexico

To whom it may concern:

Devon Energy Production Company, L.P. ("Devon"), as Operator, proposes to drill and complete the following nine (9) wells:

- Burton Flat 3-1 Fed State Com 335H as a horizontal well to an approximate landing TVD of 8,647', bottom hole TVD' of 8,852', and approximate TMD of 24,127' into the Bone Spring formation at an approximate SHL of 2,958' FSL and 150' FWL of Section 3-T21S-R27E and an approximate BHL of 3,346' FSL and 20' FEL of Section 1-T21S-R27E, Eddy County, New Mexico (collectively the "Wells"). Enclosed for your review is Devon's AFE.
- Burton Flat 3-1 Fed State Com 337H as a horizontal well to an approximate landing TVD of 8,722', bottom hole TVD' of 8,985', and approximate TMD of 24,202' into the Bone Spring formation at an approximate SHL of 2,156' FSL and 150' FWL of Section 3-T21S-R27E and an approximate BHL of 1,846' FSL and 20' FEL of Section 1-T21S-R27E, Eddy County, New Mexico (collectively the "Wells"). Enclosed for your review is Devon's AFE.
- Burton Flat 3-1 Fed State Com 339H as a horizontal well to an approximate landing TVD of 8,587', bottom hole TVD' of 8,907', and approximate TMD of 24,067' into the Bone Spring formation at an approximate SHL of 205' FSL and 205' FWL of Section 3-T21S-R27E and an approximate BHL of 346' FSL and 20' FEL of Section 1-T21S-R27E, Eddy County, New Mexico (collectively the "Wells"). Enclosed for your review is Devon's AFE.
- Burton Flat 3-1 Fed State Com 623H as a horizontal well to an approximate landing TVD of 8,915', bottom hole TVD' of 9,115', and approximate TMD of 24,395' into the Wolfcamp formation at an approximate SHL of 2,988' FSL and 150' FWL of Section 3-T21S-R27E and an approximate BHL of 3,400' FNL and 20' FEL of Section 1-T21S-R27E, Eddy County, New Mexico (collectively the "Wells"). Enclosed for your review is Devon's AFE.
- Burton Flat 3-1 Fed State Com 624H as a horizontal well to an approximate landing TVD of 8,915', bottom hole TVD' of 9,131', and approximate TMD of 24,395' into the Wolfcamp formation at an approximate SHL of 2,126' FSL and 150' FWL of Section 3-T21S-R27E and an approximate BHL of 2,596' FSL and 20' FEL of Section 1-T21S-R27E, Eddy County, New Mexico (collectively the "Wells"). Enclosed for your review is Devon's AFE.



- Burton Flat 3-1 Fed State Com 626H as a horizontal well to an approximate landing TVD of 8,858', bottom hole TVD' of 9,179', and approximate TMD of 24,338' into the Wolfcamp formation at an approximate SHL of 235' FSL and 205' FWL of Section 3-T21S-R27E and an approximate BHL of 1,096' FSL and 20' FEL of Section 1-T21S-R27E, Eddy County, New Mexico (collectively the "Wells"). Enclosed for your review is Devon's AFE.
- Burton Flat 3-1 Fed State Com 824H as a horizontal well to an approximate landing TVD of 9,244', bottom hole TVD' of 9,508', and approximate TMD of 24,724' into the Wolfcamp formation at an approximate SHL of 2,186' FSL and 150' FWL of Section 3-T21S-R27E and an approximate BHL of 2,221' FSL and 20' FEL of Section 1-T21S-R27E, Eddy County, New Mexico (collectively the "Wells"). Enclosed for your review is Devon's AFE.
- Burton Flat 3-1 Fed State Com 826H as a horizontal well to an approximate landing TVD of 9,280', bottom hole TVD' of 9,572', and approximate TMD of 24,760' into the Wolfcamp formation at an approximate SHL of 175' FSL and 205' FWL of Section 3-T21S-R27E and an approximate BHL of 721' FSL and 20' FEL of Section 1-T21S-R27E, Eddy County, New Mexico (collectively the "Wells"). Enclosed for your review is Devon's AFE.
- Burton Flat 3-1 Fed State Com 827H as a horizontal well to an approximate landing TVD of 9,260', bottom hole TVD' of 9,550', and approximate TMD of 24,740' into the Wolfcamp formation at an approximate SHL of 2,928' FSL and 150' FWL of Section 3-T21S-R27E and an approximate BHL of 3,711' FSL and 20' FEL of Section 1-T21S-R27E, Eddy County, New Mexico (collectively the "Wells"). Enclosed for your review is Devon's AFE.

Devon reserves the right to modify the locations, drilling plans, and total number of wells drilled as described above in order to address surface and subsurface concerns. Devon will advise of any such modifications.

Devon is proposing to drill the Wells under the terms of the modified 2015 AAPL form of Operating Agreement ("JOA"). The JOA(s) will be supplied to those parties interested in participating, upon request.

The JOA will have the following general provisions:

- Devon Energy Production Company, L.P. named as Operator
- 100/300% Non-Consenting Penalty
- Overhead rates of \$8,000 DWR/\$800 PWR
- Contract Areas to match up with NMOCD approved Pooling/Spacing units within portions of Sections 1, 2, and 3 of 21S-27E, Eddy County, NM
- Bone Spring and Wolfcamp formations

Please indicate your election to participate in the drilling and completion of the Wells in the spaces provided below, within 30 days of receipt, by signing and returning one (1) copy of this letter and AFE, along with your well data requirements sheet. A Communization Agreement for said Wells will be supplied for your review and execution at a later date.

Page 3

If an agreement cannot be reached within 30 days of receipt of this letter by all parties, Devon will apply to the New Mexico Oil Conversation Division for compulsory pooling of your interest into a spacing unit for the Wells, if uncommitted at such time.

Please do not hesitate to contact me at (405) 552-8002 or via email at Andy.Bennett@dvn.com if you have any questions concerning this proposal.

Very truly yours,

Devon Energy Production Company, L.P.

Andy Bennett, CPL Senior Staff Landman

Sabinal Energy Operating:

 To Participate in the proposal of the Burton Flat 3-1 Fed State Com 335H
 Not To Participate in the proposal of the Burton Flat 3-1 Fed State Com 335H
 To Participate in the proposal of the Burton Flat 3-1 Fed State Com 337H
 Not To Participate in the proposal of the Burton Flat 3-1 Fed State Com 337H
To Participate in the proposal of the Burton Flat 3-1 Fed State Com 339H
 Not To Participate in the proposal of the Burton Flat 3-1 Fed State Com 339H
To Participate in the proposal of the Burton Flat 3-1 Fed State Com 623H
Not To Participate in the proposal of the Burton Flat 3-1 Fed State Com 623H
To Participate in the proposal of the Burton Flat 3-1 Fed State Com 624H
Not To Participate in the proposal of the Burton Flat 3-1 Fed State Com 624H
To Participate in the proposal of the Burton Flat 3-1 Fed State Com 626H
Not To Participate in the proposal of the Burton Flat 3-1 Fed State Com 626H
To Participate in the proposal of the Burton Flat 3-1 Fed State Com 824H
Not To Participate in the proposal of the Burton Flat 3-1 Fed State Com 824H
To Participate in the proposal of the Burton Flat 3-1 Fed State Com 826H
Not To Participate in the proposal of the Burton Flat 3-1 Fed State Com 826H
To Participate in the proposal of the Burton Flat 3-1 Fed State Com 827H
 Not To Participate in the proposal of the Burton Flat 3-1 Fed State Com 827H

Page	5

Agreed to and Accepted this	day of	, 2023.
Sabinal Energy Operating:		
Signature:		
Name:		
m: d		



AFE # XX-140002.01

Well Name: BURTON FLAT 3-1 FED STATE COM 624H

Cost Center Number: 1094558001 Legal Description: SEC 3-21S-27E

Revision:

AFE Date: State:

8/15/2023

State: NM County/Parish: EDDY

Explanation and Justification:

AFE TO DRILL & COMPLETE THE BURTON FLAT 3-1 FED STATE COM 624H

Code	Intangible Description	Drilling Costs	Completion Costs	Dry Hole Costs	Total Costs
6010130	COMPANY LABOR-ADJ	7,357.75	0.00	0.00	7,357.75
6040110	CHEMICALS - OTHER	0.00	211,542.00	0.00	211,542.00
6060100	DYED LIQUID FUELS	256,703.82	444,499.00	0.00	701,202.82
6060130	GASEOUS FUELS	0.00	138,647.00	0.00	138,647.00
6080100	DISPOSAL - SOLIDS	179,856.18	5,354.00	0.00	185,210.18
6080110	DISP-SALTWATER & OTH	0.00	13,650.00	0.00	13,650.00
6080115	DISP VIA PIPELINE SW	0.00	130,380.00	0.00	130,380.00
6090100	FLUIDS - WATER	37,878.80	603,404.00	0.00	641,282.80
6100100	PERMIT SURVEY&TITLE	10,000.00	0.00	0.00	10,000.00
6100110	RIGHT OF WAY	4,500.00	0.00	0.00	4,500.00
6110120	ROAD&SITE PREP M&S	31,166.67	0.00	0.00	31,166.67
6110130	ROAD&SITE PREP SVC	62,333.33	60,181.00	0.00	122,514.33
6120100	& C SERVICES	0.00	124,162.75	0.00	124,162.75
	COMM SVCS - WAN	5,450.19	0.00	0.00	5,450.19
	RTOC - ENGINEERING	0.00	5,569.00	0.00	5,569.00
	RTOC - GEOSTEERING	14,988.01	0.00	0.00	14,988.01
	ENV-SERVICES	1,000.00	0.00	0.00	1,000.00
	CH LOG PERFRTG&WL SV	0.00	359,318.00	0.00	359,318.00
	MATERIALS & SUPPLIES	13,352.96	0.00	0.00	13,352.96
	PULLING&SWABBING SVC	0.00	2,250.00	0.00	2,250.00
	SNUBBG&COIL TUBG SVC	0.00	212,023.00	0.00	212,023.00
	TRCKG&HL-SOLID&FLUID	135,437.15	0.00	0.00	135,437.15
	TRUCKING&HAUL OF EQP	66,219.77	58,343.00	0.00	124,562.77
	CONSLT & PROJECT SVC	179,311.16	107,732.00	0.00	287,043.16
	SAFETY SERVICES	56,136.93	3,894.00	0.00	60,030.93
	SOLIDS CONTROL SRVCS	105,188.61	0.00	0.00	105,188.61
	STIMULATION SERVICES	0.00	1,595,093.00	0.00	1,595,093.00
	PROPPANT PURCHASE	0.00	1,293,914.00	0.00	1,293,914.00
	CASING & TUBULAR SVC	160,508.01	0.00	0.00	160,508.01
	CEMENTING SERVICES	150,000.00	0.00	0.00	150,000.00
	DAYWORK COSTS	1,094,169.70	0.00	0.00	1,094,169.70
	DIRECTIONAL SERVICES	434,379.92	0.00	0.00	434,379.92
	DRILL BITS	155,057.83	0.00	0.00	155,057.83
	DRILL&COMP FLUID&SVC	398,408.69	44,546.00	0.00	442,954.69
	MOB & DEMOBILIZATION	45,000.00	0.00	0.00	45,000.00
	OPEN HOLE EVALUATION	35,426.22	0.00	0.00	35,426.22
	TSTNG-WELL, PL & OTH	0.00	147,516.00	0.00	147,516.00
	MISC PUMPING SERVICE	0.00	67,175.00	0.00	67,175.00
	EQPMNT SVC-SRF RNTL	230,270.41	246,752.00	0.00	477,022.41
	EQUIP SVC - DOWNHOLE	129,169.44	46,460.00	0.00	175,629.44
	WELDING SERVICES	3,815.13	0.00	0.00	3,815.13
	WATER TRANSFER	0.00	168,461.00	0.00	168,461.00
	CONSTRUCTION SVC	0.00	294,817.71	0.00	294,817.71
	LEGAL FEES	1,000.00	0.00	0.00	1,000.00



AFE # XX-140002.01

Well Name: BURTON FLAT 3-1 FED STATE COM 624H

Cost Center Number: 1094558001 Legal Description: SEC 3-21S-27E

Revision:

AFE Date:

8/15/2023

State:

NM County/Parish: **EDDY**

Code	Intangible Description	Drilling Costs	Completion Costs	Dry Hole Costs	Total Costs
6550100	MISCS COSTS & SERVS	0.00	9,515.00	0.00	9,515.00
6550110	MISCELLANEOUS SVC	56,954.46	0.00	0.00	56,954.46
6550120	OTHER ROUSTABOUT SER	0.00	5,000.00	0.00	5,000.00
6630110	CAPITAL OVERHEAD	15,260.52	54,018.46	0.00	69,278.98
6740340	TAXES OTHER	0.00	33,052.92	0.00	33,052.92
	Total Intangibles	4,076,301.66	6,487,269.84	0.00	10,563,571.50

	Tangible	Drilling	Completion	Dry Hole	Total
Code	Description	Costs	Costs	Costs	Costs
6120110	I&C EQUIPMENT	0.00	135,891.34	0.00	135,891.34
6120120	MEASUREMENT EQUIP	0.00	41,815.54	0.00	41,815.54
6150110	LOG PERFORATG&WL EQP	0.00	11,250.00	0.00	11,250.00
6300150	SEPARATOR EQUIPMENT	0.00	391,228.06	0.00	391,228.06
6300220	STORAGE VESSEL&TANKS	0.00	96,915.00	0.00	96,915.00
6300230	PUMPS - SURFACE	0.00	24,711.63	0.00	24,711.63
6310130	ARTIFICIAL LIFT EQP	0.00	30,000.00	0.00	30,000.00
6310150	CASG-COND&DRIVE PIPE	25,000.00	0.00	0.00	25,000.00
6310420	TUBING & COMPONENTS	0.00	212,517.00	0.00	212,517.00
6310460	WELLHEAD EQUIPMENT	43,000.00	169,589.00	0.00	212,589.00
6310530	SURFACE CASING	79,310.00	0.00	0.00	79,310.00
6310540	INTERMEDIATE CASING	164,052.00	0.00	0.00	164,052.00
6310560	PROD LINERS&TIEBACKS	914,546.70	0.00	0.00	914,546.70
6310580	CASING COMPONENTS	47,416.63	0.00	0.00	47,416.63
6330100	PIPE,FIT,FLANG,CPLNG	0.00	489,818.75	0.00	489,818.75
	Total Tangibles	1,273,325.33	1,603,736.32	0.00	2,877,061.65

TOTAL ESTIMATED COST 5,349,626.99 8,091,006.16 0.00 13,440,633.15	TOTAL ESTIMATED COST	5,349,626.99	8,091,006.16	0.00	13,440,633.15
---	----------------------	--------------	--------------	------	---------------

WORKING INTEREST OWNER APPROVAL Company Name: Signature: **Print Name:** Title: Date: Email:

Note: Please include/attach well requirement data with ballot.



AFE # XX-150471.01

Well Name: BURTON FLAT 3-1 FED STATE COM 626H

Cost Center Number: 1094691201 Legal Description: SEC 3-21S-27E

Revision:

AFE Date: State:

8/15/2023

County/Parish: E

NM EDDY

Explanation and Justification:

AFE TO DRILL & COMPLETE THE BURTON FLAT 3-1 FED STATE COM 626H

Code	Intangible Description	Drilling Costs	Completion Costs	Dry Hole Costs	Total Costs
6010130	COMPANY LABOR-ADJ	7,666.03	0.00	0.00	7,666.03
	CHEMICALS - OTHER	0.00	211,542.00	0.00	211,542.00
6060100	DYED LIQUID FUELS	267,459.25	444,499.00	0.00	711,958.25
6060130	GASEOUS FUELS	0.00	138,647.00	0.00	138,647.00
6080100	DISPOSAL - SOLIDS	187,391.83	5,354.00	0.00	192,745.83
6080110	DISP-SALTWATER & OTH	0.00	13,650.00	0.00	13,650.00
6080115	DISP VIA PIPELINE SW	0.00	130,380.00	0.00	130,380.00
6090100	FLUIDS - WATER	39,465.85	603,404.00	0.00	642,869.85
6100100	PERMIT SURVEY&TITLE	10,000.00	0.00	0.00	10,000.00
6100110	RIGHT OF WAY	4,500.00	0.00	0.00	4,500.00
6110120	ROAD&SITE PREP M&S	31,166.67	0.00	0.00	31,166.67
6110130	ROAD&SITE PREP SVC	62,333.33	60,181.00	0.00	122,514.33
6120100	I & C SERVICES	0.00	124,162.75	0.00	124,162.75
6130170	COMM SVCS - WAN	5,678.54	0.00	0.00	5,678.54
6130360	RTOC - ENGINEERING	0.00	5,569.00	0.00	5,569.00
6130370	RTOC - GEOSTEERING	15,615.99	0.00	0.00	15,615.99
6140160	ENV-SERVICES	1,000.00	0.00	0.00	1,000.00
6150100	CH LOG PERFRTG&WL SV	0.00	359,318.00	0.00	359,318.00
6160100	MATERIALS & SUPPLIES	13,912.42	0.00	0.00	13,912.42
6170100	PULLING&SWABBING SVC	0.00	2,250.00	0.00	2,250.00
6170110	SNUBBG&COIL TUBG SVC	0.00	212,023.00	0.00	212,023.00
6190100	TRCKG&HL-SOLID&FLUID	141,111.73	0.00	0.00	141,111.73
6190110	TRUCKING&HAUL OF EQP	68,994.26	58,343.00	0.00	127,337.26
6200130	CONSLT & PROJECT SVC	186,823.97	107,732.00	0.00	294,555.97
6230120	SAFETY SERVICES	58,488.96	3,894.00	0.00	62,382.96
6300270	SOLIDS CONTROL SRVCS	109,595.83	0.00	0.00	109,595.83
6310120	STIMULATION SERVICES	0.00	1,595,093.00	0.00	1,595,093.00
6310190	PROPPANT PURCHASE	0.00	1,293,914.00	0.00	1,293,914.00
6310200	CASING & TUBULAR SVC	167,233.01	0.00	0.00	167,233.01
6310250	CEMENTING SERVICES	165,000.00	0.00	0.00	165,000.00
6310280	DAYWORK COSTS	1,007,787.88	0.00	0.00	1,007,787.88
6310300	DIRECTIONAL SERVICES	452,579.66	0.00	0.00	452,579.66
6310310	DRILL BITS	161,554.47	0.00	0.00	161,554.47
6310330	DRILL&COMP FLUID&SVC	415,101.29	44,546.00	0.00	459,647.29
6310370	MOB & DEMOBILIZATION	45,000.00	0.00	0.00	45,000.00
6310380	OPEN HOLE EVALUATION	36,910.51	0.00	0.00	36,910.51
6310480	TSTNG-WELL, PL & OTH	0.00	147,516.00	0.00	147,516.00
6310600	MISC PUMPING SERVICE	0.00	67,175.00	0.00	67,175.00
6320100	EQPMNT SVC-SRF RNTL	239,918.33	246,752.00	0.00	486,670.33
6320110	EQUIP SVC - DOWNHOLE	134,581.40	46,460.00	0.00	181,041.40
6320160	WELDING SERVICES	3,974.98	0.00	0.00	3,974.98
6320190	WATER TRANSFER	0.00	168,461.00	0.00	168,461.00
6350100	CONSTRUCTION SVC	0.00	294,817.71	0.00	294,817.71
6520100	LEGAL FEES	1,000.00	0.00	0.00	1,000.00



AFE # XX-150471.01

Well Name: BURTON FLAT 3-1 FED STATE COM 626H

Cost Center Number: 1094691201 Legal Description: SEC 3-21S-27E

Revision:

AFE Date:

8/152023

State: NM County/Parish:

EDDY

Code	Intangible Description	Drilling Costs	Completion Costs	Dry Hole Costs	Total Costs
6550100	MISCS COSTS & SERVS	0.00	9,515.00	0.00	9,515.00
6550110	MISCELLANEOUS SVC	59,340.75	0.00	0.00	59,340.75
6550120	OTHER ROUSTABOUT SER	0.00	5,000.00	0.00	5,000.00
6630110	CAPITAL OVERHEAD	15,899.91	54,018.46	0.00	69,918.37
6740340	TAXES OTHER	0.00	33,052.92	0.00	33,052.92
	Total Intangibles	4,117,086.85	6,487,269.84	0.00	10,604,356.69

Codo	Tangible	Drilling	Completion	Dry Hole	Total
Code	Description	Costs	Costs	Costs	Costs
6120110	I&C EQUIPMENT	0.00	135,891.34	0.00	135,891.34
6120120	MEASUREMENT EQUIP	0.00	41,815.54	0.00	41,815.54
6150110	LOG PERFORATG&WL EQP	0.00	11,250.00	0.00	11,250.00
6300150	SEPARATOR EQUIPMENT	0.00	391,228.06	0.00	391,228.06
6300220	STORAGE VESSEL&TANKS	0.00	96,915.00	0.00	96,915.00
6300230	PUMPS - SURFACE	0.00	24,711.63	0.00	24,711.63
6310130	ARTIFICIAL LIFT EQP	0.00	30,000.00	0.00	30,000.00
6310150	CASG-COND&DRIVE PIPE	25,000.00	0.00	0.00	25,000.00
6310420	TUBING & COMPONENTS	0.00	212,517.00	0.00	212,517.00
6310460	WELLHEAD EQUIPMENT	50,000.00	169,589.00	0.00	219,589.00
6310530	SURFACE CASING	19,215.00	0.00	0.00	19,215.00
6310540	INTERMEDIATE CASING	260,289.00	0.00	0.00	260,289.00
6310560	PROD LINERS&TIEBACKS	828,610.00	0.00	0.00	828,610.00
6310580	CASING COMPONENTS	49,403.30	0.00	0.00	49,403.30
6330100	PIPE,FIT,FLANG,CPLNG	0.00	489,818.75	0.00	489,818.75
	Total Tangibles	1,232,517.30	1,603,736.32	0.00	2,836,253.62

TOTAL ESTIMATED COST 5,349,604.15 8,091,006.16 0.00 13,440,610.31	TOTAL ESTIMATED COST	5,349,604.15	8,091,006.16	0.00	13,440,610.31
---	----------------------	--------------	--------------	------	---------------

WORKING INTEREST OWNER APPROVAL Company Name: Signature: **Print Name:** Title: Date: Email:

Note: Please include/attach well requirement data with ballot.



AFE # XX-150473.01

Well Name: BURTON FLAT 3-1 FED STATE COM 826H

Cost Center Number: 1094691401

Legal Description: SEC 3-21S-27E

Revision:

AFE Date: 8/15/2023

State: NM

County/Parish: EDDY

Explanation and Justification:

AFE TO DRILL & COMPLETE THE BURTON FLAT 3-1 FED STATE COM 826H

Code	Intangible Description	Drilling Costs	Completion Costs	Dry Hole Costs	Total Costs
6010130	COMPANY LABOR-ADJ	7,614.00	0.00	0.00	7,614.00
6040110	CHEMICALS - OTHER	0.00	264,428.00	0.00	264,428.00
6060100	DYED LIQUID FUELS	265,644.01	551,483.00	0.00	817,127.01
6060130	GASEOUS FUELS	0.00	172,697.00	0.00	172,697.00
6080100	DISPOSAL - SOLIDS	186,120.01	5,354.00	0.00	191,474.01
6080110	DISP-SALTWATER & OTH	0.00	13,650.00	0.00	13,650.00
6080115	DISP VIA PIPELINE SW	0.00	93,480.00	0.00	93,480.00
6090100	FLUIDS - WATER	39,198.00	746,689.00	0.00	785,887.00
6100100	PERMIT SURVEY&TITLE	10,000.00	0.00	0.00	10,000.00
6100110	RIGHT OF WAY	4,500.00	0.00	0.00	4,500.00
6110120	ROAD&SITE PREP M&S	26,166.67	0.00	0.00	26,166.67
6110130	ROAD&SITE PREP SVC	52,333.00	48,466.00	0.00	100,799.00
	I & C SERVICES	0.00	99,330.20	0.00	99,330.20
	COMM SVCS - WAN	5,640.00	0.00	0.00	5,640.00
	RTOC - ENGINEERING	0.00	6,961.00	0.00	6,961.00
6130370	RTOC - GEOSTEERING	15,510.00	0.00	0.00	15,510.00
	ENV-SERVICES	1,000.00	0.00	0.00	1,000.00
	CH LOG PERFRTG&WL SV	0.00	372,333.00	0.00	372,333.00
	MATERIALS & SUPPLIES	13,818.00	0.00	0.00	13,818.00
	PULLING&SWABBING SVC	0.00	2,250.00	0.00	2,250.00
	SNUBBG&COIL TUBG SVC	0.00	212,023.00	0.00	212,023.00
	TRCKG&HL-SOLID&FLUID	140,154.01	0.00	0.00	140,154.01
	TRUCKING&HAUL OF EQP	68,526.00	50,686.80	0.00	119,212.80
	CONSLT & PROJECT SVC	185,556.01	123,254.00	0.00	308,810.01
	SAFETY SERVICES	58,092.00	4,734.00	0.00	62,826.00
	SOLIDS CONTROL SRVCS	108,852.00	0.00	0.00	108,852.00
	STIMULATION SERVICES	0.00	1,967,089.00	0.00	1,967,089.00
	PROPPANT PURCHASE	0.00	1,613,861.00	0.00	1,613,861.00
	CASING & TUBULAR SVC	166,098.01	0.00	0.00	166,098.01
	CEMENTING SERVICES	165,000.00	0.00	0.00	165,000.00
	DAYWORK COSTS	1,007,787.88	0.00	0.00	1,007,787.88
	DIRECTIONAL SERVICES	449,508.02	0.00	0.00	449,508.02
	DRILL BITS	160,458.01	0.00	0.00	160,458.01
	DRILL&COMP FLUID&SVC	412,284.02	44,546.00	0.00	456,830.02
	MOB & DEMOBILIZATION	608,000.00	0.00	0.00	608,000.00
	OPEN HOLE EVALUATION	36,660.00	0.00	0.00	36,660.00
	TSTNG-WELL, PL & OTH	0.00	147,516.00	0.00	147,516.00
	MISC PUMPING SERVICE	0.00	83,969.00	0.00	83,969.00
	EQPMNT SVC-SRF RNTL	238,290.01	265,662.00	0.00	503,952.01
	EQUIP SVC - DOWNHOLE	133,668.01	46,460.00	0.00	180,128.01
	WELDING SERVICES	3,948.00	0.00	0.00	3,948.00
	WATER TRANSFER	0.00	206,079.00	0.00	206,079.00
	CONSTRUCTION SVC	0.00	235,854.17	0.00	235,854.17
	LEGAL FEES	1,000.00	0.00	0.00	1,000.00



AFE # XX-150473.01

Well Name: BURTON FLAT 3-1 FED STATE COM 826H

Cost Center Number: 1094691401

Legal Description: SEC 3-21S-27E

Revision:

AFE Date: 8/15/2023

State: NM

County/Parish: EDDY

Code	Intangible Description	Drilling Costs	Completion Costs	Dry Hole Costs	Total Costs
6550100	MISCS COSTS & SERVS	0.00	9,813.00	0.00	9,813.00
6550110	MISCELLANEOUS SVC	58,938.00	0.00	0.00	58,938.00
6550120	OTHER ROUSTABOUT SER	0.00	5,000.00	0.00	5,000.00
6630110	CAPITAL OVERHEAD	15,792.00	47,612.97	0.00	63,404.97
6740340	TAXES OTHER	0.00	31,196.52	0.00	31,196.52
	Total Intangibles	4,646,155.67	7,472,477.66	0.00	12,118,633.33
	T				

Code	Tangible Description	Drilling Costs	Completion	Dry Hole Costs	Total Costs	
	Description		Costs			
6120110	I&C EQUIPMENT	0.00	108,713.07	0.00	108,713.07	
6120120	MEASUREMENT EQUIP	0.00	33,452.43	0.00	33,452.43	
6150110	LOG PERFORATG&WL EQP	0.00	11,250.00	0.00	11,250.00	
6300150	SEPARATOR EQUIPMENT	0.00	312,982.45	0.00	312,982.45	
6300220	STORAGE VESSEL&TANKS	0.00	77,532.00	0.00	77,532.00	
6300230	PUMPS - SURFACE	0.00	19,769.30	0.00	19,769.30	
6310130	ARTIFICIAL LIFT EQP	0.00	30,000.00	0.00	30,000.00	
6310150	CASG-COND&DRIVE PIPE	25,000.00	0.00	0.00	25,000.00	
6310420	TUBING & COMPONENTS	0.00	218,477.00	0.00	218,477.00	
6310460	WELLHEAD EQUIPMENT	50,000.00	169,589.00	0.00	219,589.00	
6310530	SURFACE CASING	19,215.00	0.00	0.00	19,215.00	
6310540	INTERMEDIATE CASING	260,289.00	0.00	0.00	260,289.00	
6310550	PRODUCTION CASING	847,880.00	0.00	0.00	847,880.00	
6310580	CASING COMPONENTS	49,068.00	0.00	0.00	49,068.00	
6330100	PIPE,FIT,FLANG,CPLNG	0.00	395,455.00	0.00	395,455.00	
	Total Tangibles	1,251,452.00	1,377,220.25	0.00	2,628,672.25	

TOTAL ESTIMATED COST	5,897,607.67	8,849,697.91	0.00	14,747,305.58
		·	·	

WORKING INTEREST OWNER APPROVAL Company Name: Signature: Print Name: Title: Date: Email:

Note: Please include/attach well requirement data with ballot.

Exhibit A-4: Chronology of Contacts

All WI owners received the Well Proposals in August 2023

Owner	Timeline of Contacts/Discussion					
	Discussed Well Proposals and JOA with Chevron starting in mid-August all the way up through mid-September. Chevron advised that they would not sign Devon's proposed JOA form, which they have advised us many times in the past in other unitsand that Devon should proceed to compulsory pool Chevron's interest, since we were					
Chevron USA, Inc.	unable to reach a mutually agreeable JOA form.					
Javelina Partners	Devon and Javelina are committed to a JOA form that has written approval from both parties					
Zorro Partners, LTD	Devon and Zorro are committed to a JOA form that has written approval from both parties					
Sabinal Energy Operating, LLC	Devon and Sabinal are committed to a JOA form that has written approval from both parties					
	Discussed Well Proposals and JOA with Magnum Hunter starting in mid-August all the way up through mid-September, and a JOA was provided to them upon request. After the JOA was provided, I have not received any					
Magnum Hunter Production,	feedback from Magnum Hunter regarding our JOA form or any requested changes, nor have they indicated a desire					
Inc.	to sign or not sign the Devon propsoed JOA form.					
GW Holdings, Inc. (Great Western Drilling Ltd)	Provided copy of JOA. GW indicated they would sign, but waiting on returned copy					
Davoil Inc.	Provided copy of JOA. Davoil indicated they would sign, but waiting on returned copy					
Claremont Corporation	Provided copy of JOA. Claremont indicated they would sign, but waiting on returned copy					
MRC Permian Company	Discussed Well Proposals and JOA with MRC starting in mid-August all the way up through mid-September, and a JOA was provided to them upon request. After the JOA was provided, I have not received any feedback from MRC regarding our JOA form or any requested changes, nor have they indicated a desire to sign or not sign the Devon propsoed JOA form.					
Trince i cililaii company	*The other owners in these Cases have been largely non-responsive, likely due to the very small nature of their					
*Additional Owners	ownership.					



TAB 3

Case No. 23910

Exhibit B: Self-Affirmed Statement of Joseph Dixon, Geologist

Exhibit B-1: Structure Map
Exhibit B-2: Gross Isochore
Exhibit B-3: Cross-Section
Exhibit B-4: Gun Barrel View

Exhibit B-5: Generalized Cross-Section

STATE OF NEW MEXICO ENERGY, MINERALS AND NATURAL RESOURCES DEPARTMENT OIL CONSERVATION DIVISION

APPLICATIONS OF DEVON ENERGY PRODUCTION COMPANY, L.P. FOR COMPULSORY POOLING, EDDY COUNTY, NEW MEXICO

Case No. 23910

SELF-AFFIRMED STATEMENT OF JOSEPH DIXON

Joseph Dixon, of lawful age and being first duly sworn, declares as follows:

- 1. My name is Joseph Dixon, and I am employed by Devon Energy Production Company, L.P. ("Devon") as a petroleum geologist.
- 2. I have testified previously by affidavit before the Oil Conservation Division ("Division") as an expert witness in petroleum geology. I hold a Bachelor's degree in Geology from Purdue University and a Master's degree in Geology from Oklahoma State University. I have been employed as a petroleum geologist with Devon since June 2013.
- 3. I am familiar with the applications filed by Devon in these consolidated cases, and I have conducted a geologic study of the Bone Spring and Wolfcamp formations underlying the subject area.
- 4. The initial targets for Devon's proposed Burton Flat 3-1 wells in the sections of 3, 2 and 1 of 21S-27E are Third Bone Spring Sandstone interval of the Bone Spring formation, and the Wolfcamp XY Sands, A and B intervals of the Wolfcamp formation.
- 5. **Devon Exhibit B-1** is structure map at the top of the Wolfcamp Formation, with subsea depths marked by contour intervals every 50 feet. I have outlined the proposed spacing units and identified the orientation of the initial wellbores. This exhibit shows that the top of the Wolfcamp formation is gently dipping to the east in this area. I do not observe any faulting, pinch

outs, or other geologic impediments to developing the targeted Bone Spring or Wolfcamp intervals with horizontal wells.

- 6. **Devon Exhibit B-2** is a gross isochore thickness map for the Wolfcamp XY, A & B members of the Wolfcamp Formation with 20' contour interval. This exhibit shows that the reservoir interval targeted by Devon's development plan is of consistent thickness across the proposed unit.
- 7. **Devon Exhibit B-3** is a cross section for the Bone Spring and Wolfcamp formations using the representative wells depicted on Exhibit B-2. Each well log contains gamma ray, resistivity, and porosity logs. The target interval for the initial well is depicted on the exhibit. The cross-section demonstrates that the targeted interval is continuous across the proposed spacing units.
- 8. **Devon Exhibit B-4** is a gun barrel representation of the unit, and **Exhibit B-5** is a generalized structural cross section built along the wellbore trajectory.
- 9. In my opinion, the West-East orientation of the proposed wells is the preferred orientation for horizontal well development in the targeted intervals in this area. The preferred well orientation in this area is West-East so that the wells run sub-perpendicular to the inferred orientation of the maximum horizontal stress. This lay down orientation will efficiently and effectively develop the subject acreage.
- 10. In my opinion, the granting of Devon's applications is in the best interest of conservation, the prevention of waste, and protection of correlative rights.
- 11. **Devon Exhibits B-1** to **B-5** were either prepared by me or compiled under my direction and supervision.

[Signature page follows]

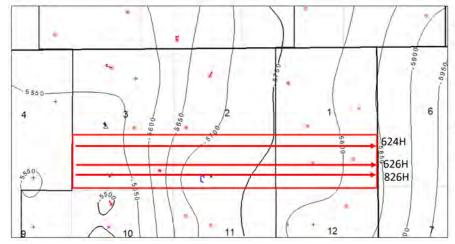
Signature page of Self-Affirmed Statement of Joseph Dixon:

I understand that this Self-Affirmed Statement will be used as written testimony before the Division in Case No. 23910 and affirm that my testimony herein is true and correct, to the best of my knowledge and belief and made under penalty of perjury under the laws of the State of New Mexico.

loseph Dixon

10/26/2023 Date Signed

Exhibit B-1



Top of Wolfcamp Formation Structure Map

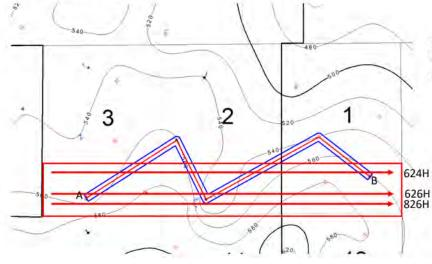
Contour Interval = 50'



Exhibit B-1 is a structure map showing the depth (subsea) to the top of the Wolfcamp formation, a marker that defines the top of the target interval for the proposed well.

EXHIBIT **B-1**

Exhibit B-2



Wolfcamp XY, A and B Gross Isochore



Contour Interval = 20'

North

Exhibit B-2 is a gross isochore of the Wolfcamp XY, A and B target members with a 20' contour interval. Map demonstrates continuity and consistent thickness of the target zone.

EXHIBIT **B-2**

Exhibit B-3

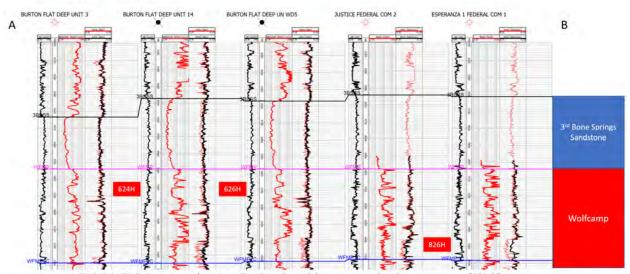


Exhibit B-3 Cross-section A to B. Stratigraphic cross-section hung on top of Wolfcamp.

Target interval indicated by well number.

B-3

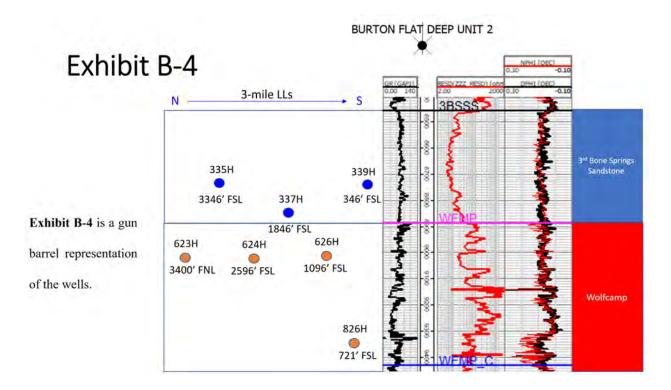
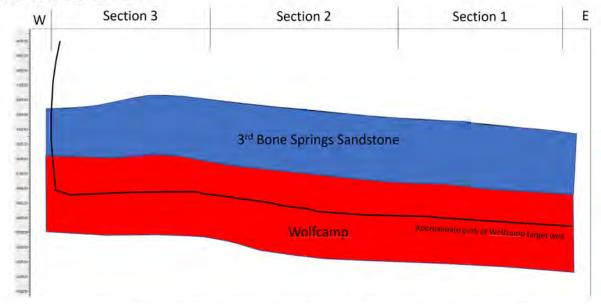


EXHIBIT **B-4**





B-5

TAB 4

Case No. 23910

Exhibit C: Self-Affirmed Statement of Notice, Darin C. Savage

Exhibit C-1: Notice Letter Exhibit C-2: Mailing List

Exhibit C-3: Affidavit of Publication

STATE OF NEW MEXICO ENERGY, MINERALS AND NATURAL RESOURCES DEPARTMENT OIL CONSERVATION DIVISION

APPLICATION OF DEVON ENERGY PRODUCTION COMPANY, L.P. FOR COMPULSORY POOLING, EDDY COUNTY, NEW MEXICO

Case No. 23910

SELF-AFFIRMED STATEMENT OF NOTICE

I, Darin C. Savage, attorney and authorized representative of Devon Energy Production Company, L.P. ("Devon"), the Applicant herein, being first duly sworn, upon oath, states the following:

- 1. Notice of the applications and hearing in the above-reference cases was timely sent by certified mail, return receipt requested, through the United States Postal Service on October 12, 2023, to all uncommitted mineral owners sought to be pooled in this proceeding. *See* Exhibit C-2, attached hereto. Copies of notice letters and evidence of mailing to parties are attached hereto as Exhibits C-1 and C-2.
- 2. Notice was sent to the Carlsbad Current Argus, a newspaper of general circulation in Eddy County, New Mexico, and timely published in said newspaper on October 18, 2023. *See* Exhibit C-3.

[Signature page follows]

EXHIBIT

Signature page of Self-Affirmed Statement of Darin C. Savage:

I understand that this Self-Affirmed Statement will be used as written testimony before the Division in Case No. 23910 and affirm that my testimony herein is true and correct, to the best of my knowledge and belief and made under penalty of perjury under the laws of the State of New Mexico.

Darin Savage

Date Signed

ABADIE I SCHILL PC



Colorado New Mexico
Louisiana Texas
Nebraska Kansas
Montana Wyoming
Oklahoma California
North Dakota

October 12, 2023

VIA CERTIFIED MAIL RETURN RECEIPT REQUESTED

TO: ALL INTEREST OWNERS SUBJECT TO POOLING PROCEEDINGS

Re: Application of Devon Energy Production Company, L.P., for a

horizontal spacing unit and compulsory pooling, Eddy County, New

Mexico

Burton Flat 3-1 Fed State Com 624H Well (Case No. 23910)

Burton Flat 3-1 Fed State Com 626H Well (Case No. 23910)

Burton Flat 3-1 Fed State Com 826H Well (Case No. 23910)

Case No. 23910:

Dear Interest Owners:

This letter is to advise you that Devon Energy Production Company, L.P. ("Devon"), has filed the enclosed application, Case No. 23910, with the New Mexico Oil Conservation Division ("Division") for the compulsory pooling of units in the Wolfcamp formation.

In Case No. 23910, Devon seeks to pool the Wolfcamp formation underlying the S/2 of Sections 1, 2 and 3, Township 21 South, Range 27 East, NMPM, Eddy County, New Mexico, a standard unit encompassing 960.00 acres, more or less, dedicated to the above-referenced 624H, 626H and 826H Wells.

A hearing has been requested before a Division Examiner on November 2, 2023, and the status of the hearing can be monitored through the Division's website. Division hearings will commence at 8:15 a.m., traditionally in Porter Hall at the Oil Conservation Division's Santa Fe Offices located at 1220 South Saint Francis Drive, Santa Fe, New Mexico 87505. However, under current Division policies, the hearing will be conducted remotely online.

abadieschill.com

214 McKenzie Street, Santa Fe, New Mexico, 87501

O: 970.385.4401 • F: 970.385.4901

l

For information about remote access and status of the case, you can visit the Division's website at: https://www.emnrd.nm.gov/ocd/hearing-info/ or call (505) 476-3441.

You are being notified as an interest owner (subject to title examination) and are not required to attend this hearing, but as an owner of an interest that may be affected by this application, you may appear and present testimony. Failure to appear at that time and become a party of record will preclude you from challenging the matter at a later date.

Parties appearing in cases are required by Division Rule 19.15.4.13.B NMAC to file a Prehearing Statement at least four business days in advance of a scheduled hearing, but in no event later than 5 p.m. mountain time on the Thursday preceding the scheduled hearing date. This statement must be filed at the Division's Santa Fe office at the above specified address and should include: The names of the parties and their attorneys; a concise statement of the case; the names of all witnesses the party will call to testify at the hearing; the approximate time the party will need to present its case; and identification of any procedural matters that are to be resolved prior to the hearing.

If you have any questions about this matter, please contact Andy Bennett at (405) 552-8002 or at Andy.Bennett@dvn.com.

Sincerely,

Darin C. Savage

Attorney for Devon Energy Production Company, L.P.

Mail Activity Report - CertifiedPro.net Mailed from 10/9/2023 to 10/15/2023 User Name: abadieschill Generated: 10/26/2023 1:58:12 PM											
USPS Article Number	Ownership Type	Date Mailed	Name 1	Name 2	Address 1	City	State	Zip	Mailing Status	Ser	vice Options
9314869904300113118702	WI	10/12/2023	CLAREMONT CORPORATION	Nume 2	PO BOX 3226	TULSA	OK	74101-3226			ctronic, Certified Mail
9314869904300113118719	WI	10/12/2023	GW HOLDINGS INC		PO BOX 1659	MIDLAND	TX	79702-1659	Delivered	Return Receipt - Elec	ctronic, Certified Mail
9314869904300113118726	WI	10/12/2023	ZORRO PARTNERS LTD		616 TEXAS ST	FT WORTH	TX	76102-4612	Delivered		ctronic, Certified Mail
9314869904300113118733	WI	10/12/2023	DAVOIL INC		PO BOX 122269	FORT WORTH	TX	76121-2269	Delivered	Return Receipt - Elec	ctronic, Certified Mail
9314869904300113118740	WI	10/12/2023	SIEB RESOURCES		PO BOX 1107	RICHMOND	TX		Delivered	Return Receipt - Elec	ctronic, Certified Mail
9314869904300113118757	RT, WI	10/12/2023	SABINAL ENERGY LLC	DBA SABINAL ENERGY OPERATING LLC	1780 HUGES LANDING BLVD STE 1200				Delivered		ctronic, Certified Mail
9314869904300113118764	WI	10/12/2023	JAVELINA PARTNERS		616 TEXAS ST	FT WORTH	TX	76102-4612		•	ctronic, Certified Mail
9314869904300113118771	WI	10/12/2023	REDFERN ENTERPRISES INC		PO BOX 2127	MIDLAND	TX	79702-2127			ctronic, Certified Mail
9314869904300113118788 9314869904300113118795	RI	10/12/2023 10/12/2023	STATE OF NEW MEXICO COMMISSION OF PUBLIC LANDS ONRR ROYALTY MANAGEMENT PROGRAM		PO BOX 1148 PO BOX 25627	SANTA FE DENVER	NM CO	87504-1148 80225-0627			ctronic, Certified Mail ctronic, Certified Mail
9314869904300113118801	ORRI	10/12/2023		ANN TOLLEFSON TRUSTEE	PO BOX 23627 PO BOX 639	STORY	WY		Delivered		ctronic, Certified Mail
9314869904300113118801	ORRI	10/12/2023	JOHN W GATES LLC	ANN TOLLETSON TROSTLE	706 WEST GRAND STREET	ARTESIA	NM		Delivered		ctronic, Certified Mail
9314869904300113118825	ORRI	10/12/2023	BRITT TROWBRIDGE		2509 23RD AVE SE	ROCHESTER	MN		Delivered		ctronic, Certified Mail
9314869904300113118832	ORRI	10/12/2023	PENASCO PETROLEUM LLC		PO BOX 2292	ROSWELL	NM				ctronic, Certified Mail
9314869904300113118849	ORRI	10/12/2023	TYLER TROWBRIDGE		9514 CIVIC WAY APT 301	PROSPECT	KY	40059-5100			ctronic, Certified Mail
9314869904300113118856	ORRI	10/12/2023	Tomahawk I, LLC		3330 LEE PARKWAY, SUITE 210	DALLAS	TX		In-Transit	Return Receipt - Elec	ctronic, Certified Mail
9314869904300113118863	ORRI	10/12/2023	PATRICIA BOYLE YOUNG		PO BOX 1639	SOLANA BEACH	CA	92075-7639			ctronic, Certified Mail
9314869904300113118870	ORRI	10/12/2023	NORBERT M MCCAW		202 CROSSBOW RD	ARTESIA	NM		Delivered		ctronic, Certified Mail
9314869904300113118887	ORRI	10/12/2023	BETH TROWBRIDGE CRAIG		5115 KIM LN	CHEYENNE	WY		In-Transit		ctronic, Certified Mail
9314869904300113118894	ORRI ORRI	10/12/2023	HUDSON NEW MEXICO MIN TRUST		616 TEXAS ST	FORT WORTH	TX	76102-4612			ctronic, Certified Mail
9314869904300113118900 9314869904300113118917	ORRI	10/12/2023 10/12/2023	ARD OIL LTD ROBERTA MCCAW		PO BOX 101027 202 CROSSBOW RD	FORT WORTH ARTESIA	TX NM		Delivered Delivered		ctronic, Certified Mail ctronic, Certified Mail
9314869904300113118917	ORRI	10/12/2023	TER-MACK LP		124 LARKSPUR LOOP	ARTESIA ALTO	NM		Delivered		ctronic, Certified Mail
9314869904300113118931	ORRI	10/12/2023	GENE EDWARD TROWBRIDGE III AKA TREY TROWBRIDGE		50000 215TH AVE	PLAINVIEW	MN		Delivered		ctronic, Certified Mail
9314869904300113118948	ORRI	10/12/2023	ROLLAR HINKLE III		PO BOX 2292	ROSWELL	NM	88202-2292			ctronic, Certified Mail
9314869904300113118955	ORRI	10/12/2023	SUDIE MARIE ADAMS		2351 WET PRONG RD	MULBERRY	TN		Delivered		ctronic, Certified Mail
9314869904300113118962	ORRI	10/12/2023	WILLIAM EDWARD STEINMANN JR	& PATRICIA ANNE STEINMANN	286 LINCOLN HILLS DR	ALTO	NM		Delivered		ctronic, Certified Mail
9314869904300113118979	ORRI	10/12/2023	ESTATE OF GWENDOLYN P RUTLEDGE	ALEXIS A SCOTT PERSONAL REP	28 SCOTT PL	SANTA FE	NM	87507-4396	Delivered	Return Receipt - Elec	ctronic, Certified Mail
9314869904300113118986	ORRI	10/12/2023	COLGATE ROYALTIES LP		300 N MARIENFIELD STE 1000	MIDLAND	TX		Delivered	Return Receipt - Elec	ctronic, Certified Mail
9314869904300113118993	ORRI	10/12/2023	RONALD L MARCUM & SYLVIA G MARCUM		4574 WEEPING WILLOW DR	EL PASO	TX		In-Transit		ctronic, Certified Mail
9314869904300113119006	ORRI	10/12/2023	CRM 2018 LP		PO BOX 51933	MIDLAND	TX		Delivered		ctronic, Certified Mail
9314869904300113119013	ORRI	10/12/2023	WINNIE HELEN HAYES	/ CHARDEY ENERGY CO	107 JADE CIRCLE	KNIGHTDALE	NC		In-Transit		ctronic, Certified Mail
9314869904300113119037 9314869904300113119082	RT, WI ORRI	10/12/2023 10/12/2023	MAGNUM HUNTER PRODUCTION INC., ESTATE OF HAZEL W. BROOKS KIRKPATRICK	c/o CIMAREX ENERGY CO.	600 MARIENFELD STREET, SUITE 600 2131 Pacific Ave Apt 6	MIDLAND Long Beach	TX CA		Delivered Delivered		ctronic, Certified Mail ctronic, Certified Mail
9314869904300113119082	ORRI	10/12/2023	ESTATE OF HOWARD MORRIS KIRKPATRICK		2131 Pacific Ave Apt 6	Long Beach	CA		Delivered		ctronic, Certified Mail
9314869904300113119105	ORRI	10/12/2023	ESTATE OF GEORGE ROBERT HUNTER		401 S. Bell Drivee	OKLAHOMA CITY	OK		Forwarded		ctronic, Certified Mail
9314869904300113119112	ORRI	10/12/2023	ESTATE OF MAX HUNTER		4490 Lubbock Dr, Apt D	Simi Valley	CA		In-Transit		ctronic, Certified Mail
9314869904300113119129	ORRI	10/12/2023	Howard Morris Kirkpatrick, II		2109 Terra Lane	High Ridge	MO	63049	Delivered	Return Receipt - Elec	ctronic, Certified Mail
9314869904300113119136	ORRI	10/12/2023	Estate of James Mark Kirkpatrick		219 Elm Street	Paw Paw	MI	49079	In-Transit	Return Receipt - Elec	ctronic, Certified Mail
9314869904300113119143	ORRI	10/12/2023	CHESAPEAKE EXPLORATION, LLC		6100 N. WESTERN AVE.	OKLAHOMA CITY	OK		Delivered	Return Receipt - Elec	ctronic, Certified Mail
9314869904300113119150	ORRI	10/12/2023	JANET LEWIS		910 DONNER WAY, #701	SALT LAKE CITY	UT		Forwarded		ctronic, Certified Mail
9314869904300113119167	ORRI	10/12/2023	ESTATE OF DEAN W. ROWELL		PO Box 27156	Salt Lake City	UT		Delivered		ctronic, Certified Mail
9314869904300113119174 9314869904300113119181	ORRI ORRI	10/12/2023	SILVERADO OIL & GAS, LLP STARRETT ROYALTY, LLC		320 S. Boston Ave, Ste 1504 PO Box 52308	Tulsa Tulsa	OK OK		In-Transit In-Transit		ctronic, Certified Mail
9314869904300113119181	ORRI	10/12/2023 10/12/2023	TAYBECS ROYALTIES, LLC		PO Box 52308 PO Box 220	Jenks	OK OK		Delivered		ctronic, Certified Mail ctronic, Certified Mail
9314869904300113119198	ORRI	10/12/2023	PEGASUS RESOURCES, LLC		PO BOX 123610	FORT WORTH	TX		In-Transit		ctronic, Certified Mail
9314869904300113119211	ORRI	10/12/2023	MASON OAKS ENERGY HOLDINGS, LLC		6125 LUTHER LANE. #188	DALLAS	TX		In-Transit		ctronic, Certified Mail
9314869904300113119228	ORRI	10/12/2023	KANE RESOURCES, LLC		PO BOX 471096	FORT WORTH	TX	76147	Delivered		ctronic, Certified Mail
9314869904300113119235	ORRI	10/12/2023	SMP SIDECAR TITAN MINERAL HOLDINGS, LP		4143 Maple Ave, Ste. 500	Dallas	TX	75219	In-Transit		ctronic, Certified Mail
9314869904300113119242	ORRI	10/12/2023	MSH FAMILY REAL ESTATE PARTNERSHIP II, LLC		4143 Maple Ave, Ste. 500	Dallas	TX	75219	In-Transit	Return Receipt - Elec	ctronic, Certified Mail
9314869904300113119259	ORRI	10/12/2023	SMP TITAN FLEX, LP		4143 Maple Ave, Ste. 500	Dallas	TX		In-Transit	Return Receipt - Elec	ctronic, Certified Mail
9314869904300113119266	ORRI	10/12/2023	ANN STOTT, WIFE OF HARRY W. STOTT		309 BRIDGEBORO ROAD	MOORESTOWN	NJ		Delivered		ctronic, Certified Mail
9314869904300113119273	ORRI	10/12/2023	ST. LUKE LUTHERAN CHURCH		2 REV DR. ML KING DRIVE	WILLINGBORO	NJ		Delivered		ctronic, Certified Mail
9314869904300113119280	ORRI	10/12/2023	AMERIPERMIAN HOLDINGS, LLC		1733 WOODSTEAD COURT	THE WOODLANDS			Delivered		ctronic, Certified Mail
9314869904300113119297	ORRI ORRI	10/12/2023	PENNY MARIE PIEKARSKI C. EUGENE CORRIHER		723 SADDLEWOOD CIRCLE	SHENANDOAH	TX AL		Delivered		ctronic, Certified Mail
9314869904300113119303 9314869904300113119310	ORRI	10/12/2023 10/12/2023	C. EUGENE CORRIHER LIBERTY OIL AND GAS CORPORATION		28875 PERIDO BEACH BLVD, I-1 PO BOX 430	ORANGE BEACH LIVONIA	AL LA		In-Transit		ctronic, Certified Mail ctronic, Certified Mail
9314869904300113119310	RT, ORRI	10/12/2023	XTO HOLDINGS LLC		810 HOUSTON STREET	FORT WORTH	TX				ctronic, Certified Mail
9314869904300113119334	ORRI	10/12/2023	GAP EXPLORATION, LTD.		1004 Collier Center Way, Suite 200	Naples	FL		Delivered		ctronic, Certified Mail
9314869904300113119341	RT	10/12/2023	ASPEN ENERGY PARTNERS, LTD		1004 Collier Center Way, 3utte 200	Naples	FL		Delivered		ctronic, Certified Mail
9314869904300113119358	RI	10/12/2023	Bureau of Land Management		620 E. Greene Street	Carlsbad	NM		Delivered		ctronic, Certified Mail
	•	•									





Dear Covius Document Services:

The following is in response to your request for proof of delivery on your item with the tracking number: 9314 8699 0430 0113 1193 58.

Item Details

Status: Delivered to Agent for Final Delivery

Status Date / Time: October 16, 2023, 02:27 p.m.

Location: CARLSBAD, NM 88220

Postal Product: First-Class Mail®
Extra Services: Certified Mail™

Return Receipt Electronic

Recipient Name: Bureau of Land Management

Shipment Details

Weight: 5.0oz

Recipient Signature

Signature of Recipient: (Authorized Agent)

LOSO (10 100 (M 1) 016

620 E GREENE ST, CARLSBAD, NM 88220

Address of Recipient:

Note: Scanned image may reflect a different destination address due to Intended Recipient's delivery instructions on file.

Thank you for selecting the United States Postal Service® for your mailing needs. If you require additional assistance, please contact your local Post Office™ or a Postal representative at 1-800-222-1811.

Sincerely, United States Postal Service® 475 L'Enfant Plaza SW Washington, D.C. 20260-0004

Information in this section provided by Covius Document Services, LLC.



Dear Covius Document Services:

The following is in response to your request for proof of delivery on your item with the tracking number: 9314 8699 0430 0113 1193 41.

Item Details

Status: Delivered, Front Desk/Reception/Mail Room

Status Date / Time: October 16, 2023, 11:41 a.m.

Location:NAPLES, FL 34110Postal Product:First-Class Mail®Extra Services:Certified Mail™

Return Receipt Electronic

Recipient Name: ASPEN ENERGY PARTNERS LTD

Shipment Details

Weight: 3.0oz

Destination Delivery Address

Street Address: 1004 COLLIER CENTER WAY STE 200

City, State ZIP Code: NAPLES, FL 34110-8469

Recipient Signature

Signature of Recipient:

Address of Recipient:

Note: Scanned image may reflect a different destination address due to Intended Recipient's delivery instructions on file.

Thank you for selecting the United States Postal Service® for your mailing needs. If you require additional assistance, please contact your local Post Office™ or a Postal representative at 1-800-222-1811.

Sincerely, United States Postal Service® 475 L'Enfant Plaza SW Washington, D.C. 20260-0004

Information in this section provided by Covius Document Services, LLC.



Dear Covius Document Services:

The following is in response to your request for proof of delivery on your item with the tracking number: 9314 8699 0430 0113 1193 34.

Item Details

Status: Delivered, Front Desk/Reception/Mail Room

Status Date / Time: October 16, 2023, 11:41 a.m.

Location:NAPLES, FL 34110Postal Product:First-Class Mail®Extra Services:Certified Mail™

Return Receipt Electronic

Recipient Name: GAP EXPLORATION LTD

Shipment Details

Weight: 2.0oz

Destination Delivery Address

Street Address: 1004 COLLIER CENTER WAY STE 200

City, State ZIP Code: NAPLES, FL 34110-8469

Recipient Signature

Signature of Recipient:

Address of Recipient:

Note: Scanned image may reflect a different destination address due to Intended Recipient's delivery instructions on file.

Thank you for selecting the United States Postal Service® for your mailing needs. If you require additional assistance, please contact your local Post Office™ or a Postal representative at 1-800-222-1811.

Sincerely, United States Postal Service® 475 L'Enfant Plaza SW Washington, D.C. 20260-0004

Information in this section provided by Covius Document Services, LLC.



Dear Covius Document Services:

The following is in response to your request for proof of delivery on your item with the tracking number: 9314 8699 0430 0113 1192 97.

Item Details

Status: Delivered, Left with Individual Status Date / Time: October 16, 2023, 02:30 p.m.

Location:SPRING, TX 77381Postal Product:First-Class Mail®Extra Services:Certified Mail™

Return Receipt Electronic

Recipient Name: PENNY MARIE PIEKARSKI

Shipment Details

Weight: 4.0oz

Destination Delivery Address

Street Address: 723 SADDLEWOOD CIR **City, State ZIP Code:** SPRING, TX 77381-1057

Recipient Signature

Signature of Recipient:

Rekerski

つとろ

Address of Recipient:

Note: Scanned image may reflect a different destination address due to Intended Recipient's delivery instructions on file.

Thank you for selecting the United States Postal Service® for your mailing needs. If you require additional assistance, please contact your local Post Office™ or a Postal representative at 1-800-222-1811.

Sincerely, United States Postal Service® 475 L'Enfant Plaza SW Washington, D.C. 20260-0004

Information in this section provided by Covius Document Services, LLC.



Dear Covius Document Services:

The following is in response to your request for proof of delivery on your item with the tracking number: **9314 8699 0430 0113 1192 80**.

Item Details

Status: Delivered, Front Desk/Reception/Mail Room

Status Date / Time: October 17, 2023, 11:13 a.m.

Location:SPRING, TX 77380Postal Product:First-Class Mail®Extra Services:Certified Mail™

Return Receipt Electronic

Recipient Name: AMERIPERMIAN HOLDINGS LLC

Shipment Details

Weight: 4.0oz

Destination Delivery Address

Street Address: 1733 WOODSTEAD CT **City, State ZIP Code:** SPRING, TX 77380-3401

Recipient Signature

Signature of Recipient:

Address of Recipient:

Note: Scanned image may reflect a different destination address due to Intended Recipient's delivery instructions on file.

Thank you for selecting the United States Postal Service® for your mailing needs. If you require additional assistance, please contact your local Post Office™ or a Postal representative at 1-800-222-1811.

Sincerely, United States Postal Service® 475 L'Enfant Plaza SW Washington, D.C. 20260-0004

Information in this section provided by Covius Document Services, LLC.



October 24, 2023

Dear Covius Document Services:

The following is in response to your request for proof of delivery on your item with the tracking number: 9314 8699 0430 0113 1192 66.

Item Details

Status: Delivered, Front Desk/Reception/Mail Room

Status Date / Time: October 23, 2023, 01:45 p.m.
Location: MOORESTOWN, NJ 08057

Postal Product: First-Class Mail®
Extra Services: Certified Mail™

Return Receipt Electronic

Recipient Name: ANN STOTT WIFE OF HARRY W STOTT

Shipment Details

Weight: 4.0oz

Destination Delivery Address

Street Address: 309 BRIDGEBORO RD

City, State ZIP Code: MOORESTOWN, NJ 08057-1419

Recipient Signature

Signature of Recipient:

Address of Recipient:

Note: Scanned image may reflect a different destination address due to Intended Recipient's delivery instructions on file.

Thank you for selecting the United States Postal Service® for your mailing needs. If you require additional assistance, please contact your local Post Office™ or a Postal representative at 1-800-222-1811.

Sincerely, United States Postal Service® 475 L'Enfant Plaza SW Washington, D.C. 20260-0004

Information in this section provided by Covius Document Services, LLC.



Dear Covius Document Services:

The following is in response to your request for proof of delivery on your item with the tracking number: 9314 8699 0430 0113 1192 28.

Item Details

Status: Delivered

Status Date / Time: October 16, 2023, 09:04 a.m.
Location: FORT WORTH, TX 76147

Postal Product: First-Class Mail®
Extra Services: Certified Mail™

Return Receipt Electronic

Recipient Name: KANE RESOURCES LLC

Shipment Details

Weight: 4.0oz

Destination Delivery Address

Street Address: PO BOX 471096

City, State ZIP Code: FORT WORTH, TX 76147-1096

Recipient Signature

Signature of Recipient:

Address of Recipient:

Note: Scanned image may reflect a different destination address due to Intended Recipient's delivery instructions on file.

Thank you for selecting the United States Postal Service® for your mailing needs. If you require additional assistance, please contact your local Post Office™ or a Postal representative at 1-800-222-1811.

Sincerely, United States Postal Service® 475 L'Enfant Plaza SW Washington, D.C. 20260-0004

Information in this section provided by Covius Document Services, LLC.



Dear Covius Document Services:

The following is in response to your request for proof of delivery on your item with the tracking number: 9314 8699 0430 0113 1191 98.

Item Details

Status: Delivered, PO Box

Status Date / Time: October 16, 2023, 12:38 p.m.

Location:JENKS, OK 74037Postal Product:First-Class Mail®Extra Services:Certified Mail™

Return Receipt Electronic

Recipient Name: TAYBECS ROYALTIES LLC

Shipment Details

Weight: 4.0oz

Destination Delivery Address

Street Address: PO BOX 220

City, State ZIP Code: JENKS, OK 74037-0220

Recipient Signature

Signature of Recipient:

Address of Recipient:

Note: Scanned image may reflect a different destination address due to Intended Recipient's delivery instructions on file.

Thank you for selecting the United States Postal Service® for your mailing needs. If you require additional assistance, please contact your local Post Office™ or a Postal representative at 1-800-222-1811.

Sincerely, United States Postal Service® 475 L'Enfant Plaza SW Washington, D.C. 20260-0004

Information in this section provided by Covius Document Services, LLC.



October 23, 2023

Dear Covius Document Services:

The following is in response to your request for proof of delivery on your item with the tracking number: **9314 8699 0430 0113 1191 67**.

Item Details

Status: Delivered, Individual Picked Up at Post Office

Status Date / Time: October 20, 2023, 09:52 a.m.
Location: SALT LAKE CITY, UT 84199

Postal Product: First-Class Mail®
Extra Services: Certified Mail™

Return Receipt Electronic

Recipient Name: ESTATE OF DEAN W ROWELL

Shipment Details

Weight: 4.0oz

Recipient Signature

Signature of Recipient:

Krystle Nelson

PO BOX 27156
SALT LAKE CITY, UT 84127-0156

Address of Recipient:

Note: Scanned image may reflect a different destination address due to Intended Recipient's delivery instructions on file.

Thank you for selecting the United States Postal Service® for your mailing needs. If you require additional assistance, please contact your local Post Office™ or a Postal representative at 1-800-222-1811.

Sincerely, United States Postal Service® 475 L'Enfant Plaza SW Washington, D.C. 20260-0004

Information in this section provided by Covius Document Services, LLC.



Dear Covius Document Services:

The following is in response to your request for proof of delivery on your item with the tracking number: **9314 8699 0430 0113 1191 29**.

Item Details

Status:Delivered, Left with IndividualStatus Date / Time:October 17, 2023, 10:19 a.m.Location:HIGH RIDGE, MO 63049

Postal Product: First-Class Mail®
Extra Services: Certified Mail™

Return Receipt Electronic

Recipient Name: Howard Morris Kirkpatrick II

Shipment Details

Weight: 4.0oz

Destination Delivery Address

Street Address: 2109 TERRA LN

City, State ZIP Code: HIGH RIDGE, MO 63049-1828

Recipient Signature

Signature of Recipient:

Address of Recipient:

Note: Scanned image may reflect a different destination address due to Intended Recipient's delivery instructions on file.

Thank you for selecting the United States Postal Service® for your mailing needs. If you require additional assistance, please contact your local Post Office™ or a Postal representative at 1-800-222-1811.

n Kickpatrick

Sincerely, United States Postal Service® 475 L'Enfant Plaza SW Washington, D.C. 20260-0004

Information in this section provided by Covius Document Services, LLC.



Dear Covius Document Services:

The following is in response to your request for proof of delivery on your item with the tracking number: **9314 8699 0430 0113 1190 99**.

Item Details

Status:Delivered, Left with IndividualStatus Date / Time:October 16, 2023, 10:26 a.m.Location:LONG BEACH, CA 90806

Postal Product: First-Class Mail®
Extra Services: Certified Mail™

Return Receipt Electronic

Recipient Name: ESTATE OF HOWARD MORRIS KIRKPATRICK SR

Shipment Details

Weight: 4.0oz

Destination Delivery Address

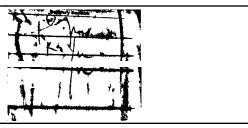
Street Address: 2131 PACIFIC AVE

City, State ZIP Code: LONG BEACH, CA 90806-4513

Recipient Signature

Signature of Recipient:

Address of Recipient:



Note: Scanned image may reflect a different destination address due to Intended Recipient's delivery instructions on file.

Thank you for selecting the United States Postal Service® for your mailing needs. If you require additional assistance, please contact your local Post Office™ or a Postal representative at 1-800-222-1811.

Sincerely, United States Postal Service® 475 L'Enfant Plaza SW Washington, D.C. 20260-0004

Information in this section provided by Covius Document Services, LLC.



Dear Covius Document Services:

The following is in response to your request for proof of delivery on your item with the tracking number: 9314 8699 0430 0113 1190 82.

Item Details

Status:Delivered, Left with IndividualStatus Date / Time:October 16, 2023, 10:26 a.m.Location:LONG BEACH, CA 90806

Postal Product: First-Class Mail®
Extra Services: Certified Mail™

Return Receipt Electronic

Recipient Name: ESTATE OF HAZEL W BROOKS KIRKPATRICK

Shipment Details

Weight: 4.0oz

Destination Delivery Address

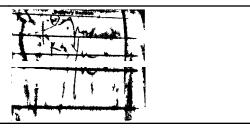
Street Address: 2131 PACIFIC AVE

City, State ZIP Code: LONG BEACH, CA 90806-4513

Recipient Signature

Signature of Recipient:

Address of Recipient:



Note: Scanned image may reflect a different destination address due to Intended Recipient's delivery instructions on file.

Thank you for selecting the United States Postal Service® for your mailing needs. If you require additional assistance, please contact your local Post Office™ or a Postal representative at 1-800-222-1811.

Sincerely, United States Postal Service® 475 L'Enfant Plaza SW Washington, D.C. 20260-0004

Information in this section provided by Covius Document Services, LLC.



October 20, 2023

Dear Covius Document Services:

The following is in response to your request for proof of delivery on your item with the tracking number: 9314 8699 0430 0113 1190 51.

Item Details

Status: Delivered

Status Date / Time: October 19, 2023, 12:52 p.m.

Location: MIDLAND, TX 79705 **Postal Product:** First-Class Mail® **Extra Services:**

Return Receipt Electronic

Certified Mail™

Recipient Name: G4 RESOURCES LP


Shipment Details

Weight: 3.0oz

Recipient Signature

Signature of Recipient:

Address of Recipient:



Note: Scanned image may reflect a different destination address due to Intended Recipient's delivery instructions on file.

Thank you for selecting the United States Postal Service® for your mailing needs. If you require additional assistance, please contact your local Post Office™ or a Postal representative at 1-800-222-1811.

Sincerely, United States Postal Service® 475 L'Enfant Plaza SW Washington, D.C. 20260-0004

Information in this section provided by Covius Document Services, LLC.



Dear Covius Document Services:

The following is in response to your request for proof of delivery on your item with the tracking number: 9314 8699 0430 0113 1190 37.

Item Details

Status: Delivered, Left with Individual Status Date / Time: October 18, 2023, 10:36 a.m.

Location: MIDLAND, TX 79706 **Postal Product:** First-Class Mail®

Extra Services: Certified Mail™

Return Receipt Electronic

Recipient Name: MAGNUM HUNTER PRODUCTION INC co CIMAREX

ENER

Shipment Details

Weight: 5.0oz

Recipient Signature

Signature of Recipient:

Address of Recipient:

Note: Scanned image may reflect a different destination address due to Intended Recipient's delivery instructions on file.

Thank you for selecting the United States Postal Service® for your mailing needs. If you require additional assistance, please contact your local Post Office™ or a Postal representative at 1-800-222-1811.

Sincerely, United States Postal Service® 475 L'Enfant Plaza SW Washington, D.C. 20260-0004

Information in this section provided by Covius Document Services, LLC.



Dear Covius Document Services:

The following is in response to your request for proof of delivery on your item with the tracking number: **9314 8699 0430 0113 1190 20**.

Item Details

Status: Delivered, Left with Individual Status Date / Time: October 17, 2023, 10:05 a.m.

Location: MIDLAND, TX 79706 **Postal Product:** First-Class Mail®

Certified Mail™

Return Receipt Electronic

Recipient Name: CHEVRON USA INC

Shipment Details

Extra Services:

Weight: 3.0oz

Destination Delivery Address

Street Address: 6301 DEAUVILLE

City, State ZIP Code: MIDLAND, TX 79706-2964

Recipient Signature

Signature of Recipient:

Address of Recipient:

Note: Scanned image may reflect a different destination address due to Intended Recipient's delivery instructions on file.

Thank you for selecting the United States Postal Service® for your mailing needs. If you require additional assistance, please contact your local Post Office™ or a Postal representative at 1-800-222-1811.

Sincerely, United States Postal Service® 475 L'Enfant Plaza SW Washington, D.C. 20260-0004

Information in this section provided by Covius Document Services, LLC.



Dear Covius Document Services:

The following is in response to your request for proof of delivery on your item with the tracking number: 9314 8699 0430 0113 1190 13.

Item Details

Status: Delivered, Individual Picked Up at Post Office

Status Date / Time: October 26, 2023, 04:13 p.m.
Location: KNIGHTDALE, NC 27545

Postal Product: First-Class Mail®
Extra Services: Certified Mail™

Return Receipt Electronic

Recipient Name: WINNIE HELEN HAYES

Shipment Details

Weight: 5.0oz

Destination Delivery Address

Street Address: 107 JADE CIR

City, State ZIP Code: KNIGHTDALE, NC 27545-7252

Recipient Signature

Signature of Recipient:

ART HAYES

107 JADE CIR

Address of Recipient:

KNIGHTDALE, NC 27545-7252

Note: Scanned image may reflect a different destination address due to Intended Recipient's delivery instructions on file.

Thank you for selecting the United States Postal Service® for your mailing needs. If you require additional assistance, please contact your local Post Office™ or a Postal representative at 1-800-222-1811.

Sincerely, United States Postal Service® 475 L'Enfant Plaza SW Washington, D.C. 20260-0004

Information in this section provided by Covius Document Services, LLC.



Dear Covius Document Services:

The following is in response to your request for proof of delivery on your item with the tracking number: **9314 8699 0430 0113 1190 06**.

Item Details

Status: Delivered

Status Date / Time: October 16, 2023, 12:20 p.m.

Location: MIDLAND, TX 79705 **Postal Product:** First-Class Mail®

Extra Services: Certified Mail™

Return Receipt Electronic

Recipient Name: CRM 2018 LP


Shipment Details

Weight: 5.0oz

Recipient Signature

Signature of Recipient:

Address of Recipient:



Note: Scanned image may reflect a different destination address due to Intended Recipient's delivery instructions on file.

Thank you for selecting the United States Postal Service® for your mailing needs. If you require additional assistance, please contact your local Post Office™ or a Postal representative at 1-800-222-1811.

Sincerely, United States Postal Service® 475 L'Enfant Plaza SW Washington, D.C. 20260-0004

Information in this section provided by Covius Document Services, LLC.



Dear Covius Document Services:

The following is in response to your request for proof of delivery on your item with the tracking number: 9314 8699 0430 0113 1189 86.

Item Details

Status: Delivered, Left with Individual Status Date / Time: October 16, 2023, 12:57 p.m.

Location:MIDLAND, TX 79701Postal Product:First-Class Mail®Extra Services:Certified Mail™

Return Receipt Electronic

Recipient Name: COLGATE ROYALTIES LP

Shipment Details

Weight: 5.0oz

Destination Delivery Address

Street Address: 300 N MARIENFELD ST STE 1000

City, State ZIP Code: MIDLAND, TX 79701-4688

Recipient Signature

Signature of Recipient:

Address of Recipient:

Note: Scanned image may reflect a different destination address due to Intended Recipient's delivery instructions on file.

Thank you for selecting the United States Postal Service® for your mailing needs. If you require additional assistance, please contact your local Post Office™ or a Postal representative at 1-800-222-1811.

Sincerely, United States Postal Service® 475 L'Enfant Plaza SW Washington, D.C. 20260-0004

Information in this section provided by Covius Document Services, LLC.



Dear Covius Document Services:

The following is in response to your request for proof of delivery on your item with the tracking number: 9314 8699 0430 0113 1189 62.

Item Details

Status: Delivered, Individual Picked Up at Post Office

Status Date / Time: October 17, 2023, 12:02 p.m.

Location:ALTO, NM 88312Postal Product:First-Class Mail®Extra Services:Certified Mail™

Return Receipt Electronic

Recipient Name: WILLIAM EDWARD STEINMANN JR PATRICIA ANNE

STEI

Shipment Details

Weight: 5.0oz

Destination Delivery Address

Street Address: 286 LINCOLN HILLS DR
City, State ZIP Code: ALTO, NM 88312-8137

Recipient Signature

Signature of Recipient:

7. STAIN MANY
286 LINCOLN HILLS DR

Address of Recipient:

Note: Scanned image may reflect a different destination address due to Intended Recipient's delivery instructions on file.

Thank you for selecting the United States Postal Service® for your mailing needs. If you require additional assistance, please contact your local Post Office™ or a Postal representative at 1-800-222-1811.

Sincerely, United States Postal Service® 475 L'Enfant Plaza SW Washington, D.C. 20260-0004

Information in this section provided by Covius Document Services, LLC.



October 20, 2023

Dear Covius Document Services:

The following is in response to your request for proof of delivery on your item with the tracking number: 9314 8699 0430 0113 1189 55.

Item Details

Status: Delivered, Left with Individual Status Date / Time: October 19, 2023, 12:53 p.m.

Location: MULBERRY, TN 37359

Postal Product: First-Class Mail®
Extra Services: Certified Mail™

Return Receipt Electronic

Recipient Name: SUDIE MARIE ADAMS

Shipment Details

Weight: 5.0oz

Destination Delivery Address

Street Address: 2351 WET PRONG RD

City, State ZIP Code: MULBERRY, TN 37359-5850

Recipient Signature

Signature of Recipient:

Suns Adams

Swen ag mo

2351 WET PRONG RD, MULBERRY, TN 37359

Address of Recipient:

Note: Scanned image may reflect a different destination address due to Intended Recipient's delivery instructions on file.

Thank you for selecting the United States Postal Service® for your mailing needs. If you require additional assistance, please contact your local Post Office™ or a Postal representative at 1-800-222-1811.

Sincerely, United States Postal Service® 475 L'Enfant Plaza SW Washington, D.C. 20260-0004

Information in this section provided by Covius Document Services, LLC.



Dear Covius Document Services:

The following is in response to your request for proof of delivery on your item with the tracking number: 9314 8699 0430 0113 1189 48.

Item Details

Status: Delivered, Individual Picked Up at Post Office

Status Date / Time: October 17, 2023, 10:31 a.m.

Location: ROSWELL, NM 88201

Postal Product: First-Class Mail®
Extra Services: Certified Mail™

Return Receipt Electronic

Recipient Name: ROLLA R HINKLE III

Shipment Details

Weight: 5.0oz

Recipient Signature

Signature of Recipient:

PO BOX 2292

Address of Recipient:

ROSWELL, NM 88202-2292

Note: Scanned image may reflect a different destination address due to Intended Recipient's delivery instructions on file.

Thank you for selecting the United States Postal Service® for your mailing needs. If you require additional assistance, please contact your local Post Office™ or a Postal representative at 1-800-222-1811.

Sincerely, United States Postal Service® 475 L'Enfant Plaza SW Washington, D.C. 20260-0004

Information in this section provided by Covius Document Services, LLC.



Dear Covius Document Services:

The following is in response to your request for proof of delivery on your item with the tracking number: 9314 8699 0430 0113 1189 31.

Item Details

Status:Delivered, Left with IndividualStatus Date / Time:October 17, 2023, 01:24 p.m.Location:PLAINVIEW, MN 55964

Postal Product: First-Class Mail®
Extra Services: Certified Mail™

Return Receipt Electronic

Recipient Name: GENE EDWARD TROWBRIDGE III AKA TREY

TROWBRIDGE

Shipment Details

Weight: 5.0oz

Destination Delivery Address

Street Address: 50000 215TH AVE

City, State ZIP Code: PLAINVIEW, MN 55964-1902

Recipient Signature

Signature of Recipient:

✓

Address of Recipient:

11

Note: Scanned image may reflect a different destination address due to Intended Recipient's delivery instructions on file.

Thank you for selecting the United States Postal Service® for your mailing needs. If you require additional assistance, please contact your local Post Office™ or a Postal representative at 1-800-222-1811.

Sincerely, United States Postal Service® 475 L'Enfant Plaza SW Washington, D.C. 20260-0004

Information in this section provided by Covius Document Services, LLC.



Dear Covius Document Services:

The following is in response to your request for proof of delivery on your item with the tracking number: 9314 8699 0430 0113 1189 17.

Item Details

Status: Delivered, Left with Individual Status Date / Time: October 17, 2023, 01:55 p.m.

Location: ARTESIA, NM 88210

Postal Product: First-Class Mail®
Extra Services: Certified Mail™

Return Receipt Electronic

Recipient Name: ROBERTA MCCAW

Shipment Details

Weight: 5.0oz

Destination Delivery Address

Street Address: 202 CROSSBOW RD

City, State ZIP Code: ARTESIA, NM 88210-9506

Recipient Signature

Signature of Recipient:

Address of Recipient:

Note: Scanned image may reflect a different destination address due to Intended Recipient's delivery instructions on file.

Thank you for selecting the United States Postal Service® for your mailing needs. If you require additional assistance, please contact your local Post Office™ or a Postal representative at 1-800-222-1811.

Sincerely, United States Postal Service® 475 L'Enfant Plaza SW Washington, D.C. 20260-0004

Information in this section provided by Covius Document Services, LLC.



Dear Covius Document Services:

The following is in response to your request for proof of delivery on your item with the tracking number: **9314 8699 0430 0113 1189 00**.

Item Details

Status: Delivered

Status Date / Time: October 16, 2023, 11:56 a.m.
Location: FORT WORTH, TX 76109

Postal Product: First-Class Mail®
Extra Services: Certified Mail™

Return Receipt Electronic

Recipient Name: ARD OIL LTD

Shipment Details

Weight: 5.0oz

Recipient Signature

Signature of Recipient:

Address of Recipient:

State
Bonnie Stackton

NGT

Note: Scanned image may reflect a different destination address due to Intended Recipient's delivery instructions on file.

Thank you for selecting the United States Postal Service® for your mailing needs. If you require additional assistance, please contact your local Post Office™ or a Postal representative at 1-800-222-1811.

Sincerely, United States Postal Service® 475 L'Enfant Plaza SW Washington, D.C. 20260-0004

Information in this section provided by Covius Document Services, LLC.



Dear Covius Document Services:

The following is in response to your request for proof of delivery on your item with the tracking number: 9314 8699 0430 0113 1188 94.

Item Details Status: Delivered, Front Desk/Reception/Mail Room Status Date / Time: October 16, 2023, 01:33 p.m. Location: FORT WORTH, TX 76102 **Postal Product:** First-Class Mail® **Extra Services:** Certified Mail™ Return Receipt Electronic **Recipient Name:** HUDSON NEW MEXICO MIN TRUST Shipment Details Weight: 5.0oz **Destination Delivery Address Street Address:** 616 TEXAS ST City, State ZIP Code: FORT WORTH, TX 76102-4612 Recipient Signature Signature of Recipient:

Note: Scanned image may reflect a different destination address due to Intended Recipient's delivery instructions on file.

Thank you for selecting the United States Postal Service® for your mailing needs. If you require additional assistance, please contact your local Post Office™ or a Postal representative at 1-800-222-1811.

Sincerely, United States Postal Service® 475 L'Enfant Plaza SW Washington, D.C. 20260-0004

Address of Recipient:

Information in this section provided by Covius Document Services, LLC.



Dear Covius Document Services:

The following is in response to your request for proof of delivery on your item with the tracking number: 9314 8699 0430 0113 1188 70.

Item Details

Status: Delivered, Left with Individual Status Date / Time: October 17, 2023, 01:55 p.m.

Location: ARTESIA, NM 88210

Postal Product: First-Class Mail®
Extra Services: Certified Mail™

Return Receipt Electronic

Recipient Name: NORBERT M MCCAW

Shipment Details

Weight: 5.0oz

Destination Delivery Address

Street Address: 202 CROSSBOW RD

City, State ZIP Code: ARTESIA, NM 88210-9506

Recipient Signature

Signature of Recipient:

Address of Recipient:

Note: Scanned image may reflect a different destination address due to Intended Recipient's delivery instructions on file.

Thank you for selecting the United States Postal Service® for your mailing needs. If you require additional assistance, please contact your local Post Office™ or a Postal representative at 1-800-222-1811.

Sincerely, United States Postal Service® 475 L'Enfant Plaza SW Washington, D.C. 20260-0004

Information in this section provided by Covius Document Services, LLC.



October 20, 2023

Dear Covius Document Services:

The following is in response to your request for proof of delivery on your item with the tracking number: **9314 8699 0430 0113 1188 63**.

Item Details

Status: Delivered

Status Date / Time: October 19, 2023, 10:34 a.m.
Location: SOLANA BEACH, CA 92075

Postal Product: First-Class Mail® Extra Services: Certified Mail™

Return Receipt Electronic

Recipient Name: PATRICIA BOYLE YOUNG

Shipment Details


Weight: 5.0oz

Destination Delivery Address

Street Address: PO BOX 1639

City, State ZIP Code: SOLANA BEACH, CA 92075-7639

Recipient Signature



Note: Scanned image may reflect a different destination address due to Intended Recipient's delivery instructions on file.

Thank you for selecting the United States Postal Service® for your mailing needs. If you require additional assistance, please contact your local Post Office™ or a Postal representative at 1-800-222-1811.

Sincerely, United States Postal Service® 475 L'Enfant Plaza SW Washington, D.C. 20260-0004

Information in this section provided by Covius Document Services, LLC.



Dear Covius Document Services:

The following is in response to your request for proof of delivery on your item with the tracking number: **9314 8699 0430 0113 1188 25**.

Item Details

Status: Delivered to Agent for Final Delivery

Status Date / Time: October 17, 2023, 12:50 p.m.
Location: ROCHESTER, MN 55904

Postal Product: First-Class Mail®
Extra Services: Certified Mail™

Return Receipt Electronic

Recipient Name: BRITT TROWBRIDGE


Shipment Details

Weight: 5.0oz

Recipient Signature

Signature of Recipient: (Authorized Agent)

Address of Recipient:



Note: Scanned image may reflect a different destination address due to Intended Recipient's delivery instructions on file.

Thank you for selecting the United States Postal Service® for your mailing needs. If you require additional assistance, please contact your local Post Office™ or a Postal representative at 1-800-222-1811.

Sincerely, United States Postal Service® 475 L'Enfant Plaza SW Washington, D.C. 20260-0004

Information in this section provided by Covius Document Services, LLC.



Dear Covius Document Services:

The following is in response to your request for proof of delivery on your item with the tracking number: 9314 8699 0430 0113 1188 01.

Item Details

Status: Delivered, Individual Picked Up at Post Office

Status Date / Time: October 17, 2023, 11:59 a.m.

Location:STORY, WY 82842Postal Product:First-Class Mail®Extra Services:Certified Mail™

Return Receipt Electronic

Recipient Name: ANN T TOLLEFSON REV LVG TRUST DTD JUNE 7 2006

ΑN

Shipment Details

Weight: 5.0oz

Destination Delivery Address

Street Address: PO BOX 639

City, State ZIP Code: STORY, WY 82842-0639

Recipient Signature

Signature of Recipient:

Ann Tolletson

PO BOX 639

Address of Recipient: STORY, WY 82842-0638

Note: Scanned image may reflect a different destination address due to Intended Recipient's delivery instructions on file.

Thank you for selecting the United States Postal Service® for your mailing needs. If you require additional assistance, please contact your local Post Office™ or a Postal representative at 1-800-222-1811.

Sincerely, United States Postal Service® 475 L'Enfant Plaza SW Washington, D.C. 20260-0004

Information in this section provided by Covius Document Services, LLC.



Dear Covius Document Services:

The following is in response to your request for proof of delivery on your item with the tracking number: 9314 8699 0430 0113 1187 71.

Item Details

Status: Delivered, Front Desk/Reception/Mail Room

Status Date / Time: October 18, 2023, 11:17 a.m.

Location:MIDLAND, TX 79701Postal Product:First-Class Mail®Extra Services:Certified Mail™

Return Receipt Electronic

Recipient Name: REDFERN ENTERPRISES INC

Shipment Details

Weight: 5.0oz

Recipient Signature

Signature of Recipient:

Address of Recipient:

2/27

Note: Scanned image may reflect a different destination address due to Intended Recipient's delivery instructions on file.

Thank you for selecting the United States Postal Service® for your mailing needs. If you require additional assistance, please contact your local Post Office™ or a Postal representative at 1-800-222-1811.

Sincerely, United States Postal Service® 475 L'Enfant Plaza SW Washington, D.C. 20260-0004

Information in this section provided by Covius Document Services, LLC.



Dear Covius Document Services:

The following is in response to your request for proof of delivery on your item with the tracking number: **9314 8699 0430 0113 1187 64**.

Item Details Status: Delivered, Front Desk/Reception/Mail Room Status Date / Time: October 16, 2023, 01:33 p.m. Location: FORT WORTH, TX 76102 **Postal Product:** First-Class Mail® **Extra Services:** Certified Mail™ Return Receipt Electronic **Recipient Name:** JAVELINA PARTNERS Shipment Details Weight: 5.0oz **Destination Delivery Address Street Address:** 616 TEXAS ST City, State ZIP Code: FORT WORTH, TX 76102-4612 Recipient Signature Signature of Recipient:

Note: Scanned image may reflect a different destination address due to Intended Recipient's delivery instructions on file.

Thank you for selecting the United States Postal Service® for your mailing needs. If you require additional assistance, please contact your local Post Office™ or a Postal representative at 1-800-222-1811.

Sincerely, United States Postal Service® 475 L'Enfant Plaza SW Washington, D.C. 20260-0004

Address of Recipient:

Information in this section provided by Covius Document Services, LLC.



Dear Covius Document Services:

The following is in response to your request for proof of delivery on your item with the tracking number: **9314 8699 0430 0113 1187 40**.

Item Details

Status: Delivered

Status Date / Time: October 18, 2023, 09:30 a.m.

Location: RICHMOND, TX 77469

Postal Product: First-Class Mail®
Extra Services: Certified Mail™

Return Receipt Electronic

Recipient Name: SIEB RESOURCES

Shipment Details

Weight: 5.0oz

Recipient Signature

Signature of Recipient:

Toppes PS reberthal

Address of Recipient:

Note: Scanned image may reflect a different destination address due to Intended Recipient's delivery instructions on file.

Thank you for selecting the United States Postal Service® for your mailing needs. If you require additional assistance, please contact your local Post Office™ or a Postal representative at 1-800-222-1811.

Sincerely, United States Postal Service® 475 L'Enfant Plaza SW Washington, D.C. 20260-0004

Information in this section provided by Covius Document Services, LLC.



October 20, 2023

Dear Covius Document Services:

The following is in response to your request for proof of delivery on your item with the tracking number: 9314 8699 0430 0113 1187 33.

Item Details

Status: Delivered

Status Date / Time: October 19, 2023, 09:36 a.m.
Location: FORT WORTH, TX 76116

Postal Product: First-Class Mail®
Extra Services: Certified Mail™

Return Receipt Electronic

Recipient Name: DAVOIL INC

Shipment Details

Weight: 5.0oz

Recipient Signature

Signature of Recipient:

Address of Recipient:



Note: Scanned image may reflect a different destination address due to Intended Recipient's delivery instructions on file.

Thank you for selecting the United States Postal Service® for your mailing needs. If you require additional assistance, please contact your local Post Office™ or a Postal representative at 1-800-222-1811.

Sincerely, United States Postal Service® 475 L'Enfant Plaza SW Washington, D.C. 20260-0004

Information in this section provided by Covius Document Services, LLC.



Dear Covius Document Services:

The following is in response to your request for proof of delivery on your item with the tracking number: 9314 8699 0430 0113 1187 26.

Item Details Status: Delivered, Front Desk/Reception/Mail Room Status Date / Time: October 16, 2023, 01:33 p.m. Location: FORT WORTH, TX 76102 **Postal Product:** First-Class Mail® **Extra Services:** Certified Mail™ Return Receipt Electronic **Recipient Name: ZORRO PARTNERS LTD** Shipment Details Weight: 5.0oz **Destination Delivery Address Street Address:** 616 TEXAS ST City, State ZIP Code: FORT WORTH, TX 76102-4612 Recipient Signature Signature of Recipient:

Note: Scanned image may reflect a different destination address due to Intended Recipient's delivery instructions on file.

Thank you for selecting the United States Postal Service® for your mailing needs. If you require additional assistance, please contact your local Post Office™ or a Postal representative at 1-800-222-1811.

Sincerely, United States Postal Service® 475 L'Enfant Plaza SW Washington, D.C. 20260-0004

Address of Recipient:

Information in this section provided by Covius Document Services, LLC.



October 20, 2023

Dear Covius Document Services:

The following is in response to your request for proof of delivery on your item with the tracking number: 9314 8699 0430 0113 1187 19.

Item Details

Status: Delivered, Front Desk/Reception/Mail Room

Status Date / Time: October 19, 2023, 11:01 a.m.

Location:MIDLAND, TX 79701Postal Product:First-Class Mail®Extra Services:Certified Mail™

Return Receipt Electronic

Recipient Name: GW HOLDINGS INC

Shipment Details

Weight: 5.0oz

Recipient Signature

Signature of Recipient:

Address of Recipient:

1659, 553, 3240

Note: Scanned image may reflect a different destination address due to Intended Recipient's delivery instructions on file.

Thank you for selecting the United States Postal Service® for your mailing needs. If you require additional assistance, please contact your local Post Office™ or a Postal representative at 1-800-222-1811.

Sincerely, United States Postal Service® 475 L'Enfant Plaza SW Washington, D.C. 20260-0004

Information in this section provided by Covius Document Services, LLC.



Dear Covius Document Services:

The following is in response to your request for proof of delivery on your item with the tracking number: 9314 8699 0430 0113 1187 02.

Item Details

Status: Delivered, Individual Picked Up at Post Office

Status Date / Time: October 17, 2023, 10:35 a.m.

Location:TULSA, OK 74103Postal Product:First-Class Mail®Extra Services:Certified Mail™

Return Receipt Electronic

Recipient Name: CLAREMONT CORPORATION

Shipment Details

Weight: 5.0oz

Recipient Signature

Signature of Recipient:

Address of Recipient:

Note: Scanned image may reflect a different destination address due to Intended Recipient's delivery instructions on file.

W. Wills

W Miller

Thank you for selecting the United States Postal Service® for your mailing needs. If you require additional assistance, please contact your local Post Office™ or a Postal representative at 1-800-222-1811.

Sincerely, United States Postal Service® 475 L'Enfant Plaza SW Washington, D.C. 20260-0004

Information in this section provided by Covius Document Services, LLC.

Carlsbad Current Argus.

Affidavit of Publication Ad # 0005845911 This is not an invoice

ABADIE SCHILL P.C. 555 RIVERGATE # B 4-180

DURANGO, CO 81301-7485

I, a legal clerk of the Carlsbad Current Argus, a newspaper published daily at the City of Carlsbad, in said county of Eddy, state of New Mexico and of general paid circulation in said county; that the same is a duly qualified newspaper under the laws of the State wherein legal notices and advertisements may be published; that the printed notice attached hereto was published in the regular and entire edition of said newspaper and not in supplement thereof in editions dated as follows:

10/18/2023

Subscribed and sworn before me this October 18,

State of WIL County of Brown

State of WI, County of Brown NOTARY PUBLIC

My commission expires

KATHLEEN ALLEN Notary Public State of Wisconsin

Ad # 0005845911 PO #: # of Affidavits1

This is not an invoice

CASE No. 23910: Notice -- to all parties and persons having any right, title, interest or claim in this case, including owners of working interest, overriding royalty interest, and record title, among others, whether such parties or persons are listed herein or not, as well as notice to all known and unknown heirs, devisees, assigns and successors of such affected parties and persons, which based on reasonable diligence include CLAREMONT CORPORATION; GW HOLDINGS INC GREAT WESTERN DRILLING LTD DBA GREAT WESTERN DRILLING COMPANY; ZORRO PARTNERS LTD; DAVOIL INC; SIEB RESOURCES; SABINAL ENERGY DELETING LCD DBA GREAT WESTERN DRILLING COMPANY; ZORRO PARTNERS LTD; DAVOIL INC; SIEB RESOURCES; SABINAL ENERGY LLC DBA SABINAL ENERGY OPERATING LLC; JAVELINA PARTNERS; REDFERN ENTERPRISES INC; ONRR ROYALTY MANAGEMENT PROGRAM; ANN T TOLLEFSON REV LVG TRUST DTD JUNE 7 2006 ANN TOLLEFSON TRUSTEE; JOHN W GATES LLC; BRITT TROWBRIDGE; PENASCO PETROLEUM LLC; TYLER TROWBRIDGE; TOMAHAWK I, LLC; PATRICIA BOYLE YOUNG; NORBERT M MCCAW; BETH TROWBRIDGE CRAIG; HUDSON NEW MEXICO MIN TRUST; ARD OIL LTD; ROBERTA MCCAW; TER-MACK LP; GENE EDWARD TROWBRIDGE III AKA TREY TROWBRIDGE; ROLLA R HINKLE III; SUDIE MARIE ADAMS; WILLIAM EDWARD STEINMANN JR & PATRICIA ANNE STEINMANN JOINT TENANTS; ESTATE OF GWENDOLYN P RUTLEDGE ALEXIS A SCOTT PERSONAL REP; COLGATE ROYALTIES LP; RONALD L MARCUM & SYLVIA G MARCUM; CRM 2018 LP; WINNIE HELEN HAYES; MAGNUM HUNTER PRODUCTION INC., C/O CIMAREX ENERGY CO.; ESTATE OF HAZEL W. BROOKS KIRKPATRICK; ESTATE OF HOWARD MORRIS KIRKPATRICK, II; ESTATE OF JAMES MARK KIRKPATRICK; CHESAPEAKE EXPLORATION, LLC; JANET LEWIS; ESTATE OF DEAN W. ROWELL; SILVERADO OIL & GAS, LLP; STARRETT ROYALTY, LLC; TAYBECS ROYALTIES, LLC; KANE RESOURCES, LLC; MASON OAKS ENREGY HOLDINGS, LLC; KANE RESOURCES, LLC; MASON OAKS ENREGY HOLDINGS, LC; KANE RESOURCES, LLC; MASON OAKS ENREGY HOLDINGS, LC; KANE RESOURCES, LCC; MASON OAKS ENREGY HOLDINGS, LCC; PENNY MARIE PIEKARSKI; C. EUGENE CORRIHER; LIBERTY OIL AND GAS CORPORATION; ASPEN ENERGY PARTNERS However, under current Division policies, the hearing will be conducted remotely online. For information about remote access and the status of the case, you can visit the Division's website at: https://www.emnrd.nm.gov/ocd/hearing-info/ or call (505) 476-3441. Devon Energy Production Company, L.P., at 333 W. Sheridan Ave, Oklahoma City, OK 73102, seeks an order from the Division pooling all uncommitted mineral interests in the Wolfcamp formation, designated as an oil pool, underlying a standard 960-acre, more or less, spacing and proration unit comprised of the S/2 of Sections 1, 2 and 3, Township 21 South, Range 27 East, NMPM, Eddy County, New Mexico. Sections 1, 2, and 3 are irregular sections containing correction lots. Said horizontal spacing unit is to be dedicated to the Burton Flat 3-1 Fed State Com 624H Well, an oil well, to be horizontally drilled from a surface location in the NW/4 SW/4 (Unit 1) of Section 1; the Burton Flat 3-1 Fed State Com 626H Well, an oil well, to be horizontally drilled from a surface location in the SW/4 SW/4 (Unit M) of Section 3 to a bottom hole location in the SE/4 SE/4 (Unit P) of Section 1; and the Burton Flat 3-1 Fed State Com 826H Well, an oil well, to be horizontally drilled from a surface location in the SE/4 SE/4 (Unit P) of Section 1; and the Burton Flat 3-1 Fed State Com 826H Well, an oil well, to be horizontally drilled from a bottom hole location in the SE/4 SE/4 (Unit P) of Section 1. The 626H Well is a proximity well, and proximity tracts will be utilized. The 626H well is a proximity well, and proximity tracts will be utilized. The 626H well swill be orthodox, and the take points and completed intervals will comply with the setback requirements under the statewide Rules; however, the 624H Well will be unorthodox in its location, and Devon will seek administrative approval for the non standard location. Also to be considered will be the cost of drilling the statewide Rules; however, the 624H Well will be unorthodox in its location, and Devon will seek administrative approval for the non)standard location. Also to be considered will be the cost of drilling and completing the wells and the allocation of the costs thereof; actual operating costs and charges for supervision; the designation of the Applicant as Operator of the wells and unit; and a 200% charge for the risk involved in drilling and completing the wells. The wells and lands are located approximately 7 miles northeast of Carlsbad, New Meyico. New Mexico. 10/18/23 Current Argus #5845911