STATE OF NEW MEXICO ENERGY, MINERALS AND NATURAL RESOURCES DEPARTMENT OIL CONSERVATION DIVISION

APPLICATION OF DEVON ENERGY PRODUCTION COMPANY, L.P., FOR COMPULSORY POOLING, EDDY COUNTY, NEW MEXICO

Case No. 23910

NOTICE OF FILING EXHIBIT 1 (AMENDED HEARING PACKET)

Devon Energy Production Company, L.P., ("Devon") through its undersigned attorneys, hereby submits for filing with the Oil Conservation Division the Amended Hearing Packet for the above-referenced case, attached hereto as Exhibit 1. In this Amended Hearing Packet, Devon has provided an Amended Exhibit A-2 in which it has listed Magnum Hunter Production, Inc. ("MHPI") as committed and has removed it from the list of pooled parties in said Exhibit, because MHPI has entered into a JOA with Devon. Also, in Amended Exhibit A-2, Devon has removed XTO Holdings LLC from the list of pooled parties as it is no longer a party to be pooled.

Respectfully submitted,

ABADIE & SCHILL, PC

/s/ Darin C. Savage
Darin C. Savage

Andrew D. Schill
William E. Zimsky
214 McKenzie Street
Santa Fe, New Mexico 87501
Telephone: 970.385.4401
Facsimile: 970.385.4901
darin@abadieschill.com
andrew@abadieschill.com
bill@abadieschill.com

Attorneys for Devon Energy Production Company, L.P.

CERTIFICATE OF SERVICE

I hereby certify that a true and correct copy of the foregoing was filed with the New Mexico Oil Conservation Division and was served on counsel of record via electronic mail on November 2, 2023:

Deana M. Bennett – deana.bennett@modrall.com Earl E. DeBrine, Jr. – earl.debrine@modrall.com Yarithza Peña – yarithza.pena@modrall.com Attorneys for Magnum Hunter Production, Inc.

/s/ Darin C. Savage
Darin C. Savage

BEFORE THE OIL CONSERVATION DIVISION EXAMINER HEARING NOVEMBER 2, 2023

APPLICATION OF DEVON ENERGY PRODUCTION COMPANY, L.P., FOR COMPULSORY POOLING, EDDY COUNTY, NEW MEXICO

Amended Hearing Packet for

Case No. 23910:

Burton Flat 3-1 Fed State Com 624H Well Burton Flat 3-1 Fed State Com 626H Well Burton Flat 3-1 Fed State Com 826H Well

Includes Amended Exhibit A-2

EXHIBIT 1

TABLE OF CONTENTS

TAB 1 Reference for Case No. 23910

Application Case No. 23910: Burton Flat 3-1 Fed State Com 624H Well

Burton Flat 3-1 Fed State Com 626H Well

Burton Flat 3-1 Fed State Com 826H Well

NMOCD Checklist Case No. 23910

TAB 2 Exhibit A: Self-Affirmed Statement of Andy Bennett, Landman

Exhibit A-1: C-102 Forms

Amended Exhibit A-2: Ownership and Sectional Map

Exhibit A-3: Well Proposal Letters and AFEs

Exhibit A-4: Chronology of Contacts with Uncommitted Owners

TAB 3 Exhibit B: Self-Affirmed Statement of Joseph Dixon, Geologist

Exhibit B-1: Structure Map
Exhibit B-2: Gross Isochore
Exhibit B-3: Cross-Section
Exhibit B-4: Gun Barrel View

Exhibit B-5: Generalized Cross-Section

TAB 4 Exhibit C: Self-Affirmed Statement of Notice, Darin C. Savage

Exhibit C-1: Notice Letter Exhibit C-2: Mailing List

Exhibit C-3: Affidavit of Publication

TAB 1

Reference for Case No. 23910 Application Case No. 23910:

Burton Flat 3-1 Fed State Com 624H Well Burton Flat 3-1 Fed State Com 626H Well Burton Flat 3-1 Fed State Com 826H Well

NMOCD Checklist Case No. 23910

STATE OF NEW MEXICO ENERGY, MINERALS AND NATURAL RESOURCES DEPARTMENT OIL CONSERVATION DIVISION

APPLICATION OF DEVON ENERGY PRODUCTION COMPANY, L.P., FOR COMPULSORY POOLING, EDDY COUNTY, NEW MEXICO

Case No. 23910

APPLICATION

Devon Energy Production Company, L.P., ("Devon"), OGRID No. 6137, through its undersigned attorneys, hereby files this Application with the Oil Conservation Division ("Division") pursuant to the provisions of NMSA 1978, Section 70-2-17, seeking an order pooling all uncommitted mineral interests in the Wolfcamp formation, designated as an oil pool, underlying a standard 960-acre, more or less, spacing and proration unit comprised of the S/2 of Sections 1, 2 and 3, Township 21 South, Range 27 East, NMPM, Eddy County, New Mexico. Sections 1, 2, and 3 are irregular sections containing correction lots.

In support of its Application, Devon states the following:

- 1. Devon is a working interest owner in the proposed horizontal spacing unit ("HSU") and has a right to drill a well thereon.
- 2. Devon proposes and dedicates to the HSU the Burton Flat 3-1 Fed State Com 624H Well, the Burton Flat 3-1 Fed State Com 626H Well, and the Burton Flat 3-1 Fed State Com 826H Well, as the initial wells, to be drilled to a sufficient depth to test the Wolfcamp formation.
- 3. Devon proposes the **Burton Flat 3-1 Fed State Com 624H Well,** an oil well, to be horizontally drilled from a surface location in NW/4 SW/4 (Unit L) of Section 3, Township 21

South, Range 27 East to a bottom hole location in NE/4 SE/4 (Unit I) of Section 1, Township 21 South, Range 27 East.

- 4. Devon proposes the **Burton Flat 3-1 Fed State Com 626H Well,** an oil well, to be horizontally drilled from a surface location in SW/4 SW/4 (Unit M) of Section 3, Township 21 South, Range 27 East to a bottom hole location in SE/4 SE/4 (Unit P) of Section 1, Township 21 South, Range 27 East. The **Burton Flat 3-1 Fed State Com 626H Well** is the proximity well that is positioned in the unit to allow for the use of proximity tracts in the N/2 S/2 of Sections 1, 2, and 3.
- 5. Devon proposes the **Burton Flat 3-1 Fed State Com 826H Well,** an oil well, to be horizontally drilled from a surface location in SW/4 SW/4 (Unit M) of Section 3, Township 21 South, Range 27 East to a bottom hole location in SE/4 SE/4 (Unit P) of Section 1, Township 21 South, Range 27 East.
- 6. The Burton Flat 3-1 Fed State Com 626H Well and Burton Flat 3-1 Fed State Com 826H Well are orthodox in their locations, and their take points and completed intervals comply with setback requirements under statewide rules; however, the Burton Flat 3-1 Fed State Com 624H Well is unorthodox in its location, and its take point and completed interval does not comply with setback requirements under statewide rules.
- 7. Devon will seek administrative approval for the non-standard location ("NSL") of the **Burton Flat 3-1 Fed State Com 624H Well.**
- 8. Devon has sought in good faith, but has been unable to obtain, voluntary agreement from all interest owners to participate in the drilling of the wells or in the commitment of their interests to the wells for their development within the proposed HSU.

- 9. The pooling of all interests in the Wolfcamp formation within the proposed HSU, and the establishment of the standard spacing unit, will avoid the drilling of unnecessary wells, prevent waste, and protect correlative rights.
- 10. In order to provide for its just and fair share of the oil and gas underlying the subject lands, Devon requests that all uncommitted interests in this HSU be pooled and that Devon be designated the operator of the proposed horizontal wells and HSU.

WHEREFORE, Devon requests that this Application be set for hearing on November 2, 2023, before an Examiner of the Oil Conservation Division, and after notice and hearing as required by law, the Division enter an order:

- A. Pooling all uncommitted mineral interests in the Wolfcamp formation, designated as an oil pool, underlying a standard 960-acre, more or less, spacing and proration unit comprised of the S/2 of Sections 1, 2 and 3, Township 21 South, Range 27 East, NMPM, Eddy County, New Mexico;
- B. Approving the Burton Flat 3-1 Fed State Com 624H Well, the Burton Flat 3-1 Fed State Com 626H Well, and the Burton Flat 3-1 Fed State Com 826H Well as the wells for the HSU.
- C. Designating Devon as operator of this HSU and the horizontal wells to be drilled thereon;
- D. Authorizing Devon to recover its costs of drilling, equipping, and completing the wells;
- E. Approving actual operating charges and costs of supervision, to the maximum extent allowable, while drilling and after completion, together with a provision adjusting the rates pursuant to the COPAS accounting procedures; and

F. Setting a 200% charge for the risk assumed by Devon in drilling and completing the wells in the event a working interest owner elects not to participate in the wells.

Respectfully submitted,

ABADIE & SCHILL, PC

/s/ Darin C. Savage

Darin C. Savage

Andrew D. Schill William E. Zimsky 214 McKenzie Street Santa Fe, New Mexico 87501 Telephone: 970.385.4401 Facsimile: 970.385.4901 darin@abadieschill.com andrew@abadieschill.com bill@abadieschill.com

Attorneys for Devon Energy Production Company, L.P.

Application of Devon Energy Production Company, L.P., for Compulsory Pooling, Eddy County, New Mexico. Applicant in the above-styled cause seeks an order from the Division pooling all uncommitted mineral interests in the Wolfcamp formation, designated as an oil pool, underlying a standard 960-acre, more or less, spacing and proration unit comprised of the S/2 of Sections 1, 2 and 3, Township 21 South, Range 27 East, NMPM, Eddy County, New Mexico. Sections 1, 2, and 3 are irregular sections containing correction lots. The proposed wells to be dedicated to the horizontal spacing unit are the Burton Flat 3-1 Fed State Com 624H Well an oil well, to be horizontally drilled from a surface location in NW/4 SW/4 (Unit L) of Section 3, Township 21 South, Range 27 East to a bottom hole location in NE/4 SE/4 (Unit I) of Section 1, Township 21 South, Range 27 East; the Burton Flat 3-1 Fed State Com 626H Well, an oil well, to be horizontally drilled from a surface location in SW/4 SW/4 (Unit M) of Section 3, Township 21 South, Range 27 East to a bottom hole location in SE/4 SE/4 (Unit P) of Section 1, Township 21 South, Range 27 East; and the Burton Flat 3-1 Fed State Com 826H Well, an oil well, to be horizontally drilled from a surface location in SW/4 SW/4 (Unit M) of Section 3, Township 21 South, Range 27 East to a bottom hole location in SE/4 SE/4 (Unit P) of Section 1, Township 21 South, Range 27 East. The 626H Well is the proximity well, and proximity tracts will be utilized for the unit. The 626H Well and 826H Well will be orthodox in their locations, and their take points and completed intervals will comply with the setback requirements under the statewide Rules; however, the 624H Well will be unorthodox in location, as its take points and completed intervals do not comply with the setback requirements under the statewide rules. Applicant will seek administrative approval of the unorthodox location. Also to be considered will be approval for the cost of drilling and completing the wells and the allocation of the costs thereof; actual operating costs and charges for supervision; the designation of the Applicant as Operator of the wells and unit; and a 200% charge for the risk involved in drilling and completing the wells. The wells and lands are located approximately 7 miles northeast of Carlsbad, New Mexico.

COMPULSORY POOLING APPLICATION CHECKLIST

ALL INFORMATION IN THE APPLICATION MUST BE SUPPORTED BY SIGNED AFFIDAVITS

| Case: 23910 | APPLICANT'S RESPONSE |
|--|---|
| Date | November 2, 2023 |
| | |
| Applicant Company (Company Company Com | Devon Energy Production Company, L.P. |
| Designated Operator & OGRID (affiliation if applicable) | 6137 |
| Applicant's Counsel: Case Title: | Darin C. Savage, Abadie & Schill, P.C. APPLICATION OF DEVON ENERGY PRODUCTION COMPANY, L.P., FOR COMPULSORY POOLING, EDDY COUNTY, NEW MEXICO |
| Entries of Appearance/Intervenors: | N/A |
| Well Family | Burton Flat 3-1 Fed State Com |
| Formation/Pool | |
| Formation Name(s) or Vertical Extent: | Wolfcamp formation |
| Primary Product (Oil or Gas): | Oil |
| Pooling this vertical extent: | Wolfcamp formation |
| Pool Name and Pool Code: | WC BURTON FLAT UPPER WC EAST; Pool Code: 98315 |
| Well Location Setback Rules: | Statewide Rules |
| Spacing Unit | |
| Type (Horizontal/Vertical) | Horizontal |
| Size (Acres) | 960 |
| Building Blocks: | quarter-quarter sections |
| Orientation: | West to East |
| Description: TRS/County | S/2 of Sections 1, 2 and 3, Township 21 South, Range 27 East, NMPM, Eddy County, New Mexico |
| Standard Horizontal Well Spacing Unit (Y/N), If No, describe and is approval of non-standard unit requested in this application? | Yes |
| Other Situations | |
| Depth Severance: Y/N. If yes, description | No |
| Proximity Tracts: If yes, description | Yes - proximity tracts in N/2 S/2 pulled in by 626H Well |
| Proximity Defining Well: if yes, description | The Burton Flat 3-1 Fed State Com 626H Well is the proximity well that is positioned in the unit to allow for the use of proximity tracts in the N/2 S/2 of Sections 1, 2, and 3. |
| Applicant's Ownership in Each Tract | See exhibit A-2 |
| Well(s) | |
| Name & API (if assigned), surface and bottom hole location, footages, completion target, orientation, completion status (standard or non-standard) | Add wells as needed |

| Received by OCD: 11/2/2023 4:44:04 PM | Page 12 of |
|--|---|
| Well #1 | Burton Flat 3-1 Fed State Com 624H Well (API No. Pending), SHL: Unit L, 2126' FSL, 150' FWL, Section 3, T21S-R27E; BHL: Unit I, 2596' FSL, 20' FEL, Section 1, T21S-R27E, laydown, nonstandard location |
| Horizontal Well First and Last Take Points | Burton Flat 3-1 Fed State Com 624H Well: FTP 2596' FSL, 100' FWL, Section 3; LTP 2596' FSL, 100' FEL, Section 1 |
| Completion Target (Formation, TVD and MD) | Burton Flat 3-1 Fed State Com 624H Well: Landing TVD approx. 8,915', Bottom Hole TVD approx. 9,131'; TMD 24,395'; Wolfcamp formation, See Exhibit A & B-2 |
| Well #2 | Burton Flat 3-1 Fed State Com 626H Well (API No. Pending), SHL: Unit M, 235' FSL, 205' FWL, Section 3, T21S-R27E; BHL: Unit P, 1,096' FSL, 20' FEL, Section 1, T21S-R27E, laydown, standard location |
| Horizontal Well First and Last Take Points | Burton Flat 3-1 Fed State Com 626H Well: FTP 1,096' FSL, 100' FWL, Section 3; LTP 1,096' FSL, 100' FEL, Section 1 |
| Completion Target (Formation, TVD and MD) | Burton Flat 3-1 Fed State Com 626H Well: Landing TVD approx. 8,858', Bottom Hole TVD approx. 9,179'; TMD 24,338'; Wolfcamp formation, See Exhibit A & B-3 |
| Well #3 | Burton Flat 3-1 Fed State Com 826H Well (API No. Pending), SHL: Unit M, 175' FSL, 205' FWL, Section 3, T21S-R27E; BHL: Unit P, 721' FSL, 20' FEL, Section 1, T21S-R27E, laydown, standard location |
| Horizontal Well First and Last Take Points | Burton Flat 3-1 Fed State Com 826H Well: FTP 721' FSL, 100' FWL, Section 3; LTP 721' FSL, 100' FEL, Section 1 |
| Completion Target (Formation, TVD and MD) | Burton Flat 3-1 Fed State Com 826H Well: Landing TVD approx. 9,280', Bottom Hole TVD approx. 9,572'; TMD 24,760'; Wolfcamp formation, See Exhibit A & B-3 |
| AFE Capex and Operating Costs | |
| Drilling Supervision/Month \$ | \$8,000, Exhibit A |
| Production Supervision/Month \$ | \$800, Exhibit A |
| Justification for Supervision Costs | Exhibit A |
| Requested Risk Charge | 200%, Exhibit A |
| Notice of Hearing | |
| Proposed Notice of Hearing | Exhibit C, C-1 |
| Proof of Mailed Notice of Hearing (20 days before hearing) | Exhibit C-2 |
| Proof of Published Notice of Hearing (10 days before hearing) | Exhibit C-3 |
| Ownership Determination | |
| Land Ownership Schematic of the Spacing Unit Released to Imaging: 11/2/2023 4:45:34 PM | Exhibit A-2 |

| Received by OCD: 11/2/2023 4:44:04 PM | Page 13 of |
|--|--|
| Tract List (including lease numbers and owners) | Exhibit A-2 |
| If approval of Non-Standard Spacing Unit is requested, Tract List (including lease numbers and owners) of Tracts subject to notice | |
| requirements. | N/A |
| Pooled Parties (including ownership type) | Exhibit A-2, includes Working Interest owners; Record Title owners; and ORRI owners. |
| Unlocatable Parties to be Pooled | Exhibit A: Para. 17 |
| Ownership Depth Severance (including percentage above & | |
| below) | N/A |
| Joinder | |
| Sample Copy of Proposal Letter | Exhibit A-3 |
| List of Interest Owners (ie Exhibit A of JOA) | Exhibit A-2 |
| Chronology of Contact with Non-Joined Working Interests | Exhibit A-4 |
| Overhead Rates In Proposal Letter | Exhibit A-3 |
| Cost Estimate to Drill and Complete | Exhibit A-3 |
| Cost Estimate to Equip Well | Exhibit A-3 |
| Cost Estimate for Production Facilities | Exhibit A-3 |
| Geology | |
| Summary (including special considerations) | Exhibit B |
| Spacing Unit Schematic | Exhbits B-1, B-2 |
| Gunbarrel/Lateral Trajectory Schematic | Exhibit B-4 |
| Well Orientation (with rationale) | Exhibit B, B-1, B-2 |
| Target Formation | Exhibit B-3 |
| HSU Cross Section | Exhibits B-3, B-5 |
| Depth Severance Discussion | N/A |
| Forms, Figures and Tables | |
| C-102 | Exhibit A-1 |
| Tracts | Exhibit A-2 |
| Summary of Interests, Unit Recapitulation (Tracts) | Exhibit A-2 |
| General Location Map (including basin) | Exhibit A-2 |
| Well Bore Location Map | Exhibit A-1, B-1 |
| Structure Contour Map - Subsea Depth | Exhbiit B-1 |
| Cross Section Location Map (including wells) | Exhibit B-3 |
| Cross Section (including Landing Zone) | Exhbits B-3, B-5 |
| Additional Information | |
| Special Provisions/Stipulations | |
| CERTIFICATION: I hereby certify that the information provide | ed in this checklist is complete and accurate. |
| Printed Name (Attorney or Party Representative): | Darin C. Savage |
| Signed Name (Attorney or Party Representative): | <i>Darín C. Savage</i> 10/31/23 |

TAB 2

Case No. 23910

Exhibit A: Self-Affirmed Statement of Andy Bennett, Landman

Exhibit A-1: C-102 Forms

Amended Exhibit A-2: Ownership and Sectional Map

Exhibit A-3: Well Proposal Letters and AFEs

Exhibit A-4: Chronology of Contacts with Uncommitted Owners

STATE OF NEW MEXICO DEPARTMENT OF ENERGY, MINERALS AND NATURAL RESOURCES OIL CONSERVATION DIVISION

APPLICATION OF DEVON ENERGY PRODUCTION COMPANY, L.P., FOR COMPULSORY POOLING, EDDY COUNTY, NEW MEXICO

Case No. 23910

SELF-AFFIRMED STATEMENT OF ANDY BENNETT

- I, being duly sworn on oath, state the following:
- 1. I am over the age of eighteen years and have the capacity to execute this Statement, which is based on my personal knowledge.
- 2. I am employed as a Landman with Devon Energy Production Company, L.P. ("Devon"), and I am familiar with the subject application and the lands involved.
- 3. I graduated from the University of Oklahoma with a Bachelor's degree in Business (Energy Management) in 2008. I have worked at Devon for approximately 14 years, and I have been working in New Mexico for 5 years. My credentials as a petroleum landman have been accepted by the New Mexico Oil Conservation Division ("Division") and made a matter of record.
- 4. This Statement is submitted in connection with the filing by Devon of the above-referenced spacing and compulsory pooling applications pursuant to 19.15.4.12.A(1).
- 5. Devon seeks an order pooling all uncommitted mineral interests in the Wolfcamp formation (specifically, the WC Burton Flat Upper Wolfcamp East [Pool Code: 98315]), designated as an oil pool, underlying a standard 960-acre, more or less, spacing and proration unit comprised of the S/2 of Sections 1, 2 and 3, Township 21 South, Range 27 East, NMPM, Eddy County, New Mexico. Sections 1, 2, and 3 are irregular sections containing correction lots.

EXHIBIT

- 6. Under <u>Case No. 23910</u>, Devon seeks to dedicate to the HSU the **Burton Flat 3-1**Fed State Com 624H Well, the Burton Flat 3-1 Fed State Com 626H Well, and the Burton

 Flat 3-1 Fed State Com 826H Well, as the initial wells, to be drilled to a sufficient depth to test the Wolfcamp formation.
- 7. The **Burton Flat 3-1 Fed State Com 624H Well,** an oil well (API No. pending), to be horizontally drilled from a surface location in the NW/4 SW/4 (Unit L) of Section 3, Township 21 South, Range 27 East to a bottom hole location in NE/4 SE/4 (Unit I) of Section 1, Township 21 South, Range 27 East; approximate landing TVD of 8,915', bottom hole TVD of 9,131'; approximate TMD of 24,395'; FTP in Section 3: 2,596' FSL, 100' FWL; LTP in Section 1: 2,596' FSL, 100' FEL.
- 8. The **Burton Flat 3-1 Fed State Com 626H Well**, an oil well (API No. pending), to be horizontally drilled from a surface location in the SW/4 SW/4 (Unit M) of Section 3, Township 21 South, Range 27 East to a bottom hole location in SE/4 SE/4 (Unit P) of Section 1, Township 21 South, Range 27 East; approximate landing TVD of 8,858', bottom hole TVD of 9,179'; approximate TMD of 24,338'; FTP in Section 3: 1,096' FSL, 100' FWL; LTP in Section 1: 1,096' FSL, 100' FEL. The **626H Well** is the proximity well that is positioned in the unit to allow for the use of proximity tracts in the N/2 S/2 of Sections 1, 2, and 3.
- 9. The **Burton Flat 3-1 Fed State Com 826H Well,** an oil well (API No. pending), to be horizontally drilled from a surface location in the SW/4 SW/4 (Unit M) of Section 3, Township 21 South, Range 27 East to a bottom hole location in SE/4 SE/4 (Unit P) of Section 1, Township 21 South, Range 27 East.; approximate landing TVD of 9,280', bottom hole TVD of 9,572'; approximate TMD of 24,760'; FTP in Section 3: 721' FSL, 100' FWL; LTP in Section 1: 721' FSL, 100' FEL.

- 10. The Burton Flat 3-1 Fed State Com 626H Well and Burton Flat 3-1 Fed State Com 826H Well are orthodox in their locations, and their take points and completed intervals comply with setback requirements under statewide rules; however, the Burton Flat 3-1 Fed State Com 624H Well is unorthodox in its location, and its take point and completed interval does not comply with setback requirements under statewide rules.
- 11. Devon will seek administrative approval for the non-standard location ("NSL") of the **Burton Flat 3-1 Fed State Com 624H Well.**
 - 12. The proposed C-102 for each well is attached as **Exhibit A-1**.
- 13. A general location plat and a plat outlining the unit being pooled is attached hereto as **Exhibit A-2**, which show the location of the proposed well within the unit. The well location is orthodox, and it meets the Division's setback requirements.
- 14. The parties being pooled, the nature of their interests, and their last known addresses are listed on **Exhibit A-2** attached hereto. **Exhibit A-2** includes information regarding the working interest owners, the overriding royalty interest owners, and the record title owners to be pooled.
 - 15. There are no depth severances in the Wolfcamp formation in this acreage.
 - 16. Our review of records did not reveal any overlapping units.
- 17. I provided the law firm of Abadie & Schill P.C. a list of names and addresses for the uncommitted interest owners shown on **Exhibit A-2**. In compiling these addresses, I conducted a diligent search of the public records in Eddy County, New Mexico, where the well is located, and of phone directories and did computer searches to locate the contact information for parties entitled to notification. All Working Interest owners were locatable and received notice. Notice for one Record Title owner, XTO Holdings LLC, is listed as To be Returned, and

thus unlocatable. Fourteen ORRI owners are listed as In-Transit or Forwarded, and two ORRI owners are unlocatable and listed as To Be Returned, as shown in Exhibit C-2. Devon published notice in the Carlsbad Current-Argus, a newspaper of general circulation in Eddy County, New Mexico, to account for any unlocatable parties and cover any contingencies regarding notice.

- 18. Devon has made a good faith effort to negotiate with the interest owners, but has been unable to obtain, voluntary agreement from all interest owners to participate in the drilling of the well or in the commitment of their interests to the well for its development within the proposed horizontal spacing unit. **Exhibit A-4** provides a chronology and history of contacts with the owners.
- 19. The interest owners being pooled have been contacted regarding the proposed wells but have failed or refused to voluntarily commit their interest in the well. However, Devon has been in ongoing discussions with some of the interest owners to voluntarily enter into a Joint Operating Agreement. If a mutually agreeable Joint Operating Agreement is reached between Devon and another interest owner or owners, Devon requests that the voluntary agreement become operative and supersede the Division's order for said parties, except to the extent the Division deems it necessary to maintain spacing criteria for the purpose of conservation, the prevention of waste, and protection of correlative rights.
- 20. **Exhibit A-3** is a sample proposal letter and the AFEs for the proposed well. The estimated cost of the well set forth in the AFEs is fair, reasonable, and comparable to the costs of other wells of similar depths and lengths drilled in this area of New Mexico.
- 21. Devon requests overhead and administrative rates of \$8,000/month for drilling each well and \$800/month for producing each well. These rates are fair and comparable to the rates

charged by other operators for wells of this type in this area of southeastern New Mexico. Devon requests that these rates be adjusted periodically as provided in the COPAS Accounting Procedure.

- 22. Devon requests the maximum cost, plus 200% risk charge be assessed against nonconsenting working interest owners to the extent needed.
 - 23. Devon requests that it be designated operator of the unit and wells.
- 24. The Exhibits to this Statement were prepared by me or compiled from Devon's company business records under my direct supervision.
- 25. The granting of this Application is in the best interests of conservation, the prevention of waste, and the protection of correlative rights, and will avoid the drilling of unnecessary wells.
 - 26. The foregoing is correct and complete to the best of my knowledge and belief.

[Signature page follows]

Signature page of Self-Affirmed Statement of Andy Bennett:

I understand that this Self-Affirmed Statement will be used as written testimony before the Division in Case No. 23910 and affirm that my testimony herein is true and correct, to the best of my knowledge and belief and made under penalty of perjury under the laws of the State of New Mexico.

Andy Bennett

10/26/2023

Date Signed

DISTRICT I
1625 N. FRENCH DR., HOBBS, NM 86240
Phone: (575) 393-6161 Fax: (575) 393-0720
DISTRICT II
811 S. FIRST ST., ARTESIA, NM 86210
Phone: (575) 748-1283 Fax: (575) 748-9720

State of New Mexico
Energy, Minerals & Natural Resources Department
OIL CONSERVATION DIVISION

1220 SOUTH ST. FRANCIS DR. Santa Fe, New Mexico 87505

Form C-102 Revised August 1, 2011 Submit one copy to appropriate District Office

DISTRICT III 1000 RIO BRAZOS RD., AZTEC, NM 87410 Phone: (505) 334-6178 Fax: (505) 334-6170

DISTRICT IV 1220 S. ST. FRANCIS DR., SANTA FE, NM 87505 Phone: (505) 476-3460 Fax: (505) 476-3462

□ AMENDED REPORT

| | WELL LOCATION AND | ACREAGE DEDICATION PLAT | | | | | |
|---------------|-------------------|----------------------------|-------------|--|--|--|--|
| API Number | Pool Code | Pool Name | | | | | |
| | 98315 | WC BURTON FLAT UPPER WC | | | | | |
| Property Code | Prop | erty Name | Well Number | | | | |
| | BURTON FLAT 3 | 624H | | | | | |
| OGRID No. | Oper | Operator Name | | | | | |
| 6137 | DEVON ENERGY PRO | DUCTION COMPANY, L.P. 3195 | | | | | |


Surface Location

| UL or lot No. | Section | Township | Range | Lot Idn | Feet from the | North/South line | Feet from the | East/West line | County |
|---------------|---------|----------|-------|---------|---------------|------------------|---------------|----------------|--------|
| L | 3 | 21-S | 27-E | | 2126 | SOUTH | 150 | WEST | EDDY |

Bottom Hole Location If Different From Surface

| UL or lot No. | Section | Township | Range | Lot Idn | Feet from the | North/South line | Feet from the | East/West line | County |
|----------------|-----------|-------------|---------------|---------|---------------|------------------|---------------|----------------|--------|
| | 1 | 21-S | -S 27-E | | 2596 | SOUTH | 20 | EAST | EDDY |
| Dedicated Acre | s Joint o | r Infill Co | nsolidation (| Code Or | der No. | | | | |
| 960 | | | | | | | | | |

NO ALLOWABLE WILL BE ASSIGNED TO THIS COMPLETION UNTIL ALL INTERESTS HAVE BEEN CONSOLIDATED OR A NON-STANDARD UNIT HAS BEEN APPROVED BY THE DIVISION



| Intent X As Drilled | | | | | | | | | | |
|--|---|----------------------|-------------|----------|------|------------------|------------------|---------------------|--|--|
| API# | | | | | | | | | | |
| Operator Name: DEVON ENERGY PRODUCTION COMPANY, LP. | | Property N BURTON | | Г 3-1 FE | D ST | ATE | СОМ | Well Number 624H | | |
| Kick Off Point (KOP) | | | | | | | | | | |
| UL Section Township Range Lot | Feet 2595 | From N | | Feet | From | | County | DDY | | |
| Latitude | Longitu | sout ide | Н | 43 | WES | Т | NAD | וטטו | | |
| 32.50895250 | 20.18.00 | -104.18605439 | | | | | 83 | 3 | | |
| First Take Point (FTP) UL Section Township Range Lot | Feet | From N | ı/s | Feet | From | E/M/ | County | | | |
| | 2596 | SOUT | | 00 | WE | | County EDDY | • | | |
| Latitude 32.509049 | Longitu 104 | .18578 | 9 | | 1 | | NAD 83 | | | |
| Last Take Point (LTP) | | | | | | | | | | |
| | Feet 2596 | From N/S SOUTH | Feet 100 | From | | County | | | | |
| 32.509213 | Longitu 104 | .13479 | 1 | | | NAD 83 | | | | |
| Is this well the defining well for the Horizo | Is this well the defining well for the Horizontal Spacing Unit? | | | | | | | | | |
| Is this well an infill well? yes | | | | | | | | | | |
| If infill is yes please provide API if available, Operator Name and well number for Defining well for Horizontal Spacing Unit. | | | | | | | | | | |
| API# | | | | | | | | | | |
| Operator Name: | | Property N | ame: | | | | | Well Number | | |
| DEVON ENERGY PRODUCTION.,LP | | BURTON FL | AT 3-1 | FED STAT | E CO | M | | 626H | | |

KZ 06/29/2018

DISTRICT I 1625 N. FRENCH DR., HOBBS, NM 88240 Phone: (575) 393-6161 Fax: (575) 393-0720 State of New Mexico
Energy, Minerals & Natural Resources Department
OIL CONSERVATION DIVISION

1220 SOUTH ST. FRANCIS DR. Santa Fe, New Mexico 87505

Form C-102 Revised August 1, 2011 Submit one copy to appropriate District Office

DISTRICT II 811 S. FIRST ST., ARTESIA, NM 88210 Phone: (575) 748-1283 Fax: (575) 748-9720 DISTRICT III

DISTRICT III 1000 RIO BRAZOS RD., AZTEC, NM 87410 Phone: (505) 334-6178 Fax: (505) 334-6170

□ AMENDED REPORT

DISTRICT IV 1220 S. ST. FRANCIS DR., SANTA FE, NM 87505 Phone: (505) 476-3460 Fax: (505) 476-3462

| | WELL LOCATION AND . | ACREAGE DEDICATION PLAT | | | | | |
|---------------|---------------------|------------------------------------|-------------|--|--|--|--|
| API Number | Pool Code 98315 | WC BURTON FLAT UPPER WOLFCAMP EAST | | | | | |
| Property Code | Prop | erty Name | Well Number | | | | |
| | BURTON FLAT 3- | -1 FED STATE COM | 626H | | | | |
| OGRID No. | Opera | ator Name | Elevation | | | | |
| 61.37 | DEVON ENERGY PROI | OUCTION COMPANY, L.P. | 3206.9 | | | | |


Surface Location

| UL or lot No. | Section | Township | Range | Lot Idn | Feet from the | North/South line | Feet from the | East/West line | County |
|---------------|---------|----------|-------|---------|---------------|------------------|---------------|----------------|--------|
| М | 3 | 21-S | 27-E | 13 | 235 | SOUTH | 205 | WEST | EDDY |

Bottom Hole Location If Different From Surface

| UL or lot No. | Section | Township | Range | Lot Idn | Feet from the | North/South line | Feet from the | East/West line | County |
|----------------|-----------|-------------|---------------|---------|---------------|------------------|---------------|----------------|--------|
| P | 1 | 21-S | 27-E | 16 | 1096 | SOUTH | 20 | EAST | EDDY |
| Dedicated Acre | s Joint o | r Infill Co | nsolidation (| Code Or | der No. | | | • | |
| 960 | | | | | | | | | |

NO ALLOWABLE WILL BE ASSIGNED TO THIS COMPLETION UNTIL ALL INTERESTS HAVE BEEN CONSOLIDATED OR A NON-STANDARD UNIT HAS BEEN APPROVED BY THE DIVISION



| Intent | X | As Dril | led | | | | | | | | | | | |
|----------------|-----------------------------|---------------|---------------|---------|---------------------|--|------------|-------------|---------|--------|-------------|-----------|-------------|---------------------|
| API# | | | | | | | | | | | | | | |
| DEV | rator Nar ON EN MPANY | IERGY F | PRODUC | CTION | N | Property Name: BURTON FLAT 3-1 FED STATE COM | | | | | | | СОМ | Well Number 626H |
| Kick C | Off Point | (KOP) | | | | | | | | | | | | |
| UL | Section | Township | Range | Lot | Feet | | From N/ | S | Feet | | From | n E/W | County | |
| 1 -4:4 | 3 | 215 | 27E | 13 | L | 96 | SOUTH | | 57 | | WES | Т | EDDY | |
| Latitu | oe 50483007 | | | | Longitu | | | | | | | | NAD | |
| 32. | 50483007 | | | | -104 | 4.18608 | 485 | | | | | | 87 | |
| | ake Poir | · · | T | Γ | | | | | | Ţ | | | | |
| M | Section 3 | Township 21-S | Range 27-E | Lot | Feet 1096 | | From N/ | | Feet | | From | ST | County EDDY | • |
| Latitu | L | 210 | <i></i> | | Longitu | | | | | | | NAD | | |
| 32. | 5049 | 26 | | | | 4.185864 83 | | | | | | 83 | | |
| UL P | Section | Township 21-S | Range 27-E | Lot | Feet 1096 | From | N/S UTH | Feet 100 |) | From I | | Count | | |
| Latitu | 5050 | <u> </u> | | | Longitu | de | 1785 | | | | | NAD 83 | <u> </u> | |
| | | defining v | vell for th | e Hori | zontal Sp | pacing | Unit? | | YES |] | | | | |
| | l is yes p ng Unit. | lease prov | ide API if a | availak | ole, Oper | ator N | lame a | nd w | vell ni | umber | for [| Definir | ng well fo | r Horizontal |
| Operator Name: | | | | | Property Name: | | | | | | Well Number | | | |
| | | | | | | | | | | | | | | K7 06/20/201 |

KZ 06/29/2018

DISTRICT I
1625 N. FRENCH DR., HOBBS, NM 86240
Phone: (575) 393-6161 Fax: (575) 393-0720
DISTRICT II
811 S. FIRST ST., ARTESIA, NM 86210
Phone: (575) 748-1283 Fax: (575) 748-9720

State of New Mexico
Energy, Minerals & Natural Resources Department
OIL CONSERVATION DIVISION

1220 SOUTH ST. FRANCIS DR. Santa Fe, New Mexico 87505

Form C-102 Revised August 1, 2011 Submit one copy to appropriate District Office

DISTRICT III 1000 RIO BRAZOS RD., AZTEC, NM 87410 Phone: (505) 334-6178 Fax: (505) 334-6170

DISTRICT IV 1220 S. ST. FRANCIS DR., SANTA FE, NM 87505 Phone: (505) 476-3460 Fax: (505) 476-3462

□ AMENDED REPORT

WELL LOCATION AND ACREAGE DEDICATION PLAT

| | WEEE BOOMING! MILE | NEWENGE BEBICHTION TENT | | | | | |
|---------------|--------------------|---------------------------------------|-----------|--|--|--|--|
| API Number | Pool Code | Pool Name | | | | | |
| | 98315 | WC BURTON FLAT UPPER WC | | | | | |
| Property Code | Prop | Property Name | | | | | |
| | BURTON FLAT 3- | BURTON FLAT 3-1 FED STATE COM | | | | | |
| OGRID No. | Oper | ator Name | Elevation | | | | |
| 6137 | DEVON ENERGY PRO | DEVON ENERGY PRODUCTION COMPANY, L.P. | | | | | |


Surface Location

| UL or lot No. | Section | Township | Range | Lot Idn | Feet from the | North/South line | Feet from the | East/West line | County |
|---------------|---------|----------|-------|---------|---------------|------------------|---------------|----------------|--------|
| М | 3 | 21-S | 27-E | | 175 | SOUTH | 205 | WEST | EDDY |

Bottom Hole Location If Different From Surface

| UL or lot No. | Section | Township | Range | Lot Idn | Feet from the | North/South line | Feet from the | East/West line | County |
|--|---------|---------------|---------|---------|---------------|------------------|---------------|----------------|--------|
| Р | 1 | 21-S | 27-E | | 721 | SOUTH | 20 | EAST | EDDY |
| Dedicated Acres Joint or Infill Consolid | | nsolidation (| Code Or | der No. | | | | | |
| 960 | | | | | | | | | |

NO ALLOWABLE WILL BE ASSIGNED TO THIS COMPLETION UNTIL ALL INTERESTS HAVE BEEN CONSOLIDATED OR A NON-STANDARD UNIT HAS BEEN APPROVED BY THE DIVISION



| Inten | t x | As Drill | ed | | | | | | | | | | | |
|---|------------|--------------|-----------|---------|-------------|----------------|---------|-------|--------------|--------|-------|---------|-------------|--------------|
| API# | | | | | | | | | | | | | | |
| Operator Name: | | | | | | Property Name: | | | | | | | Well Number | |
| Kick C | Off Point | (KOP) | | | | | | | | | | | | |
| UL | Section | Township | Range | Lot | Feet 721 | | From N | | Feet | | | n E/W | County | |
| M Latitu | ide | 215 | 27E | | Longitu | ıde | SOUTH | 1 | 52 | | W | EST | EDDY NAD | |
| | 32.5037991 | 15 | | | | | 612090 | | | | | | 83 | |
| | ake Poin | | Page | 1 | | | From N | ı/c | - | | F | - 5/\ | Country | |
| UL | Section | Township | Range | Lot | Feet | | From N | N/S | Feet | | From | n E/W | County | |
| Latitu | ıde | | | | Longitu | ide | | | | | | | NAD | |
| Last T | ake Poin | t (LTP) | | | | | | | | | | | | |
| UL | Section | Township | Range | Lot | Feet | Fro | m N/S | Feet | | From | E/W | Count | У | |
| Latitu | ıde | | | | Longitu | ide | | 1 | | | | NAD | | |
| Is this well the defining well for the Horizontal Spacing Unit? | | | | | | | | | | | | | | |
| Is this | well an | infill well? | | YES | | | | | | | | | | |
| Spaci | ng Unit. | ease provi | de API if | availak | ole, Oper | rator | Name | and v | vell ni | umber | for I | Definir | ng well fo | r Horizontal |
| API# | | | | | | | | | | | | | | |
| Ope | rator Nar | me: | 1 | | | Pro | perty N | lame | | | | | | Well Number |
| DEV | ON ENEF | RGY PRODU | JCTION C | ОМРА | NY.,LP | BU | RTON | FLAT | 3-1 FE | ED STA | ATE C | ОМ | | 626H |

KZ 06/29/2018

Amended Exhibit "A-2"

S/2 of Sections 1, 2, and 3 of T21S-R27E, Eddy County, New Mexico, Wolfcamp Formation

| L4 | L3 | L2 | L1 | L4 | L3 | L2 | L1 | L4 | L3 | L2 | L1 |
|------------|-----|-----|-----|------------|-----|-----|-----|------------|-----|-----|----------|
| L5 | L6 | L7 | L8 | L5 | L6 | L7 | L8 | L5 | L6 | L7 | L8 |
| L12 | L11 | L10 | L9 | L12 | L11 | L10 | L9 | L12 | L11 | L10 | L9 |
| L13 Sec. 3 | L14 | L15 | L16 | L13 Sec. 2 | L14 | L15 | L16 | L13 Sec. 1 | L14 | L15 | L16 |
| | | | | | | | | | | | — |
| | | | | | | | | | | | → |

Tract 1: USA NMNM-0560290 (SE/4)

USA NMNM-0560289 (SW/4) Tract 2:

ST of NM L0-3568 (N2S2; SWSW; S2SE)

ST of NM V0-6283 (SESW)

Tract 3:

USA NMNM-17095 (SE/4)

USA NMNM-94154 (W2SW4)

USA NMNM-40256 (E2SW4)

(320 acres)



(320 acres)



(320 acres)



Burton Flat 3-1 Fed State Com 626H

SHL: Sec. 3-21S-27E; 235' FSL & 205' FWL BHL: Sec. 1-21S-27E; 1,096' FSL & 20' FEL



Burton Flat 3-1 Fed State Com 624H

SHL: Sec. 3-21S-27E; 2,126' FSL & 150' FWL BHL: Sec. 1-21S-27E; 2,596' FSL & 20' FEL

Burton Flat 3-1 Fed State Com 826H

SHL: Sec. 3-21S-27E; 175' FSL & 205' FWL BHL: Sec. 1-21S-27E; 721' FSL & 20' FEL

Amended Exhibit "A-2"

OWNERSHIP BREAKDOWN – Wolfcamp formation S/2 of Sections 1, 2, and 3 of Township 21 South, Range 27 East of Eddy County, NM

Burton Flat 3-1 Fed State Com 626H

TRACT 1 OWNERSHIP (encompassing the S/2 of Section 3-T21S-R27E, being 320 acres)

| Owner | Net Acres | Unit WI | Status |
|---|------------|------------|-------------|
| Devon Energy Production Company, L.P. 333 W. Sheridan Avenue Oklahoma City, OK 73102 | 291.93671 | 30.410074% | Committed |
| Claremont Corporation PO Box 3326 Tulsa, OK 74101 | 0.120048 | 0.012505% | Uncommitted |
| Davoil Inc. PO Box 122269 Fort Worth, TX 76121 | 0.852912 | 0.088845% | Committed |
| GW Holdings Inc. (dba Great Western Drilling Ltd.) PO Box 1659 Midland, TX 79702 | 1.5480384 | 0.161254% | Uncommitted |
| Javelina Partners 616 Texas Street Fort Worth, TX 76102 | 3.2012672 | 0.3334653% | Committed |
| Redfern Enterprises Inc. PO Box 2127 Midland, TX 79702 | 1.1235904 | 0.1170407% | Uncommitted |
| Sabinal Energy, LLC 1780 Hughes Landing Blvd., Suite 1200 The Woodlands, TX 77380 | 17.4375072 | 1.816407% | Committed |
| Sieb Resources PO Box 1107 Richmond, TX 77046 | 0.578656 | 0.0602767% | Uncommitted |
| Zorro Partners, Ltd. 616 Texas Street Fort Worth, TX 76102 | 3.2012704 | 0.3334657% | Committed |
| TRACT 1 TOTAL | 320 | 33.333333% | |

TRACT 2 OWNERSHIP (S/2 of Section 2-T21S-R27E, being 320 acres)

| Owner | Net Acres | Unit WI | Status |
|--|------------|------------|-------------|
| Devon Energy Production Company, L.P. 333 W. Sheridan Avenue Oklahoma City, OK 73102 | 291.93671 | 30.410074% | Committed |
| Claremont Corporation PO Box 3326 Tulsa, OK 74101 | 0.120048 | 0.012505% | Uncommitted |
| Davoil Inc. PO Box 122269 Fort Worth, TX 76121 | 0.852912 | 0.088845% | Committed |
| GW Holdings Inc. (dba Great Western Drilling Ltd.) PO Box 1659 Midland, TX 79702 | 1.5480384 | 0.161254% | Uncommitted |
| Javelina Partners 616 Texas Street Fort Worth, TX 76102 | 3.2012672 | 0.3334653% | Committed |
| Redfern Enterprises Inc. PO Box 2127 Midland, TX 79702 | 1.1235904 | 0.1170407% | Uncommitted |
| Sabinal Energy, LLC 1780 Hughes Landing Blvd., Suite 1200 The Woodlands, TX 77380 | 17.4375072 | 1.816407% | Committed |
| Sieb Resources PO Box 1107 Richmond, TX 77046 | 0.578656 | 0.0602767% | Uncommitted |
| Zorro Partners, Ltd. 616 Texas Street Fort Worth, TX 76102 | 3.2012704 | 0.3334657% | Committed |
| TRACT 2 TOTAL | 320 | 33.333333% | |

TRACT 3 OWNERSHIP (S/2 of Section 1-T21S-R27E, being 320 acres)

| Owner | Net Acres | Unit WI | Status |
|--|-----------|------------|-----------|
| Devon Energy Production Company, L.P. 333 W. Sheridan Avenue Oklahoma City, OK 73102 | 240 | 25.00% | Committed |
| Magnum Hunter Production, Inc. 600 Marienfeld St., Suite 600 Midland, TX | 80 | 8.33333% | Committed |
| TRACT 3 TOTAL | 320 | 33.333333% | |

UNIT RECAPITULATION:

S/2 of Sections 1, 2, and 3 of T21S-R27E; being 960 acres

| Devon Energy Production Company, L.P. | 85.820148% | WI |
|--|------------|----|
| Magnum Hunter Production, Inc. | 8.333333% | WI |
| Claremont Corporation | 0.02501% | WI |
| Davoil Inc. | 0.17769% | WI |
| GW Holdings Inc. (dba Great Western Drilling Ltd.) | 0.322508% | WI |
| Javelina Partners | 0.6669307% | WI |
| Redfern Enterprises Inc. | 0.2340813% | WI |
| Sabinal Energy, LLC | 3.632814% | WI |
| Sieb Resources | 0.1205533% | WI |
| Zorro Partners, Ltd. | 0.6669313% | WI |

UNIT TOTAL: 100% WI

Overriding Royalty Owners

| ANN T TOLLEFSON REV LVG TRUST DTD JUNE 7 2006 ANN TOLLEFSON TRUSTEE | |
|---|--|
| JOHN W GATES LLC | |
| BRITT TROWBRIDGE | |
| PENASCO PETROLEUM LLC | |
| TYLER TROWBRIDGE | |
| Tomahawk I, LLC | |
| PATRICIA BOYLE YOUNG | |
| NORBERT M MCCAW | |
| BETH TROWBRIDGE CRAIG | |
| HUDSON NEW MEXICO MIN TRUST | |
| ARD OIL LTD | |
| ROBERTA MCCAW | |
| TER-MACK LP | |
| GENE EDWARD TROWBRIDGE III AKA TREY TROWBRIDGE | |
| ROLLA R HINKLE III | |
| SUDIE MARIE ADAMS | |
| WILLIAM EDWARD STEINMANN JR & PATRICIA ANNE STEINMANN JOINT TENANTS | |
| ESTATE OF GWENDOLYN P RUTLEDGE ALEXIS A SCOTT PERSONAL REP | |
| COLGATE ROYALTIES LP | |
| RONALD L MARCUM & SYLVIA G MARCUM | |
| CRM 2018 LP WINNIE HELEN HAYES | |
| ESTATE OF HAZEL W. BROOKS KIRKPATRICK CHESAPEAKE EXPLORATION, LLC IANET LEWIS | |
| ESTATE OF DEAN W. ROWELL | |
| | |
| SILVERADO OIL & GAS, LLP | |
| STARRETT ROYALTY, LLC | |
| TANDESS BOWLETES IIIS | |
| - | |
| PEGASUS RESOURCES, LLC | |
| PEGASUS RESOURCES, LLC MASON OAKS ENERGY HOLDINGS, LLC | |
| PEGASUS RESOURCES, LLC MASON OAKS ENERGY HOLDINGS, LLC KANE RESOURCES, LLC | |
| PEGASUS RESOURCES, LLC MASON OAKS ENERGY HOLDINGS, LLC KANE RESOURCES, LLC | |
| PEGASUS RESOURCES, LLC MASON OAKS ENERGY HOLDINGS, LLC KANE RESOURCES, LLC SMP SIDECAR TITAN MINERAL HOLDINGS, LP | |
| TAYBECS ROYALTIES, LLC PEGASUS RESOURCES, LLC MASON OAKS ENERGY HOLDINGS, LLC KANE RESOURCES, LLC SMP SIDECAR TITAN MINERAL HOLDINGS, LP MSH FAMILY REAL ESTATE PARTNERSHIP II, LLC SMP TITAN FLEX, LP | |
| PEGASUS RESOURCES, LLC MASON OAKS ENERGY HOLDINGS, LLC KANE RESOURCES, LLC SMP SIDECAR TITAN MINERAL HOLDINGS, LP MSH FAMILY REAL ESTATE PARTNERSHIP II, LLC | |
| PEGASUS RESOURCES, LLC MASON OAKS ENERGY HOLDINGS, LLC KANE RESOURCES, LLC SMP SIDECAR TITAN MINERAL HOLDINGS, LP MSH FAMILY REAL ESTATE PARTNERSHIP II, LLC SMP TITAN FLEX, LP ANN STOTT, WIFE OF HARRY W. STOTT | |
| PEGASUS RESOURCES, LLC MASON OAKS ENERGY HOLDINGS, LLC KANE RESOURCES, LLC SMP SIDECAR TITAN MINERAL HOLDINGS, LP MSH FAMILY REAL ESTATE PARTNERSHIP II, LLC SMP TITAN FLEX, LP ANN STOTT, WIFE OF HARRY W. STOTT ST. LUKE LUTHERAN CHURCH | |
| PEGASUS RESOURCES, LLC MASON OAKS ENERGY HOLDINGS, LLC KANE RESOURCES, LLC SMP SIDECAR TITAN MINERAL HOLDINGS, LP MSH FAMILY REAL ESTATE PARTNERSHIP II, LLC SMP TITAN FLEX, LP | |
| PEGASUS RESOURCES, LLC MASON OAKS ENERGY HOLDINGS, LLC KANE RESOURCES, LLC SMP SIDECAR TITAN MINERAL HOLDINGS, LP MSH FAMILY REAL ESTATE PARTNERSHIP II, LLC SMP TITAN FLEX, LP ANN STOTT, WIFE OF HARRY W. STOTT ST. LUKE LUTHERAN CHURCH AMERIPERMIAN HOLDINGS, LLC | |
| PEGASUS RESOURCES, LLC MASON OAKS ENERGY HOLDINGS, LLC KANE RESOURCES, LLC SMP SIDECAR TITAN MINERAL HOLDINGS, LP MSH FAMILY REAL ESTATE PARTNERSHIP II, LLC SMP TITAN FLEX, LP ANN STOTT, WIFE OF HARRY W. STOTT ST. LUKE LUTHERAN CHURCH AMERIPERMIAN HOLDINGS, LLC PENNY MARIE PIEKARSKI | |
| PEGASUS RESOURCES, LLC MASON OAKS ENERGY HOLDINGS, LLC KANE RESOURCES, LLC SMP SIDECAR TITAN MINERAL HOLDINGS, LP MSH FAMILY REAL ESTATE PARTNERSHIP II, LLC SMP TITAN FLEX, LP ANN STOTT, WIFE OF HARRY W. STOTT ST. LUKE LUTHERAN CHURCH AMERIPERMIAN HOLDINGS, LLC PENNY MARIE PIEKARSKI C. EUGENE CORRIHER | |

Record Title Owners (Lessees of Record)

Magnum Hunter Production, Inc. Devon Energy Production Company, LP Sabinal Energy Operating, LLC Aspen Energy Partners, Ltd.

Pooling List Recapitulation: Full List of Uncommitted Parties/Persons to be Pooled:

| CLAREMONT CORPORATION. | WI |
|--|------|
| GW HOLDINGS INC | WI |
| SIEB RESOURCES | WI |
| REDFERN ENTERPRISES INC | WI |
| | |
| ASPEN ENERGY PARTNERS, LTD | RT |
| | |
| STATE OF NEW MEXICO COMMISSION OF PUBLIC LANDS | RI |
| BUREAU OF LAND MANAGEMENT | RI |
| ONRR ROYALTY MANAGEMENT PROGRAM | RI |
| ANN T TOLLEFSON REV LVG TRUST DTD JUNE 7 2006, ANN TOLLEFSON TRUSTEE | ORRI |
| JOHN W GATES LLC | ORRI |
| | |
| BRITT TROWBRIDGE | ORRI |
| PENASCO PETROLEUM LLC | ORRI |
| TYLER TROWBRIDGE | ORRI |
| TOMAHAWK I, LLC | ORRI |
| PATRICIA BOYLE YOUNG | ORRI |
| NORBERT M MCCAW | ORRI |
| BETH TROWBRIDGE CRAIG | ORRI |
| HUDSON NEW MEXICO MIN TRUST | ORRI |
| ARD OIL LTD | ORRI |
| ROBERTA MCCAW | ORRI |
| TER-MACK LP | ORRI |
| GENE EDWARD TROWBRIDGE III AKA TREY TROWBRIDGE | ORRI |
| ROLLA R HINKLE III | ORRI |
| SUDIE MARIE ADAMS | ORRI |
| WILLIAM EDWARD STEINMANN JR & PATRICIA ANNE STEINMANN | ORRI |
| ESTATE OF GWENDOLYN P RUTLEDGE, ALEXIS A SCOTT PERSONAL REP | ORRI |
| COLGATE ROYALTIES LP | ORRI |
| RONALD L MARCUM & SYLVIA G MARCUM | ORRI |
| CRM 2018 LP | ORRI |
| WINNIE HELEN HAYES | ORRI |
| ESTATE OF HAZEL W. BROOKS KIRKPATRICK | ORRI |
| ESTATE OF HOWARD MORRIS KIRKPATRICK, SR | ORRI |
| ESTATE OF GEORGE ROBERT HUNTER | ORRI |
| ESTATE OF MAX HUNTER | ORRI |
| HOWARD MORRIS KIRKPATRICK, II | ORRI |
| ESTATE OF JAMES MARK KIRKPATRICK | ORRI |
| CHESAPEAKE EXPLORATION, LLC | ORRI |
| JANET LEWIS | ORRI |
| ESTATE OF DEAN W. ROWELL | ORRI |
| SILVERADO OIL & GAS, LLP | ORRI |
| STARRETT ROYALTY, LLC | ORRI |
| TAYBECS ROYALTIES, LLC | ORRI |
| PEGASUS RESOURCES, LLC | ORRI |
| The state of the section of the sect | 5144 |

| MASON OAKS ENERGY HOLDINGS, LLC | ORRI |
|--|------|
| KANE RESOURCES, LLC | ORRI |
| SMP SIDECAR TITAN MINERAL HOLDINGS, LP | ORRI |
| MSH FAMILY REAL ESTATE PARTNERSHIP II, LLC | ORRI |
| SMP TITAN FLEX, LP | ORRI |
| ANN STOTT, WIFE OF HARRY W. STOTT | ORRI |
| ST. LUKE LUTHERAN CHURCH | ORRI |
| AMERIPERMIAN HOLDINGS, LLC | ORRI |
| PENNY MARIE PIEKARSKI | ORRI |
| C. EUGENE CORRIHER | ORRI |
| LIBERTY OIL AND GAS CORPORATION | ORRI |
| GAP EXPLORATION, LTD. | ORRI |



Devon Energy Production Company LP 333 West Sheridan Avenue Oklahoma City, OK 73102 405 552 8002 Phone www.devonenergy.com

August 17, 2023

Sabinal Energy Operating 1780 Hughes Landing Blvd, Suite 1200 The Woodlands, TX 77380

RE: Well Proposals and AFE's
Burton Flat 3-1 Fed State Com 335H, 337H, 339H, 623H, 624H, 626H, 824H, 826H, and 827H
Located in Portions of Sections 1, 2, & 3, All in T21S-R27E
Eddy County, New Mexico

To whom it may concern:

Devon Energy Production Company, L.P. ("Devon"), as Operator, proposes to drill and complete the following nine (9) wells:

- Burton Flat 3-1 Fed State Com 335H as a horizontal well to an approximate landing TVD of 8,647', bottom hole TVD' of 8,852', and approximate TMD of 24,127' into the Bone Spring formation at an approximate SHL of 2,958' FSL and 150' FWL of Section 3-T21S-R27E and an approximate BHL of 3,346' FSL and 20' FEL of Section 1-T21S-R27E, Eddy County, New Mexico (collectively the "Wells"). Enclosed for your review is Devon's AFE.
- Burton Flat 3-1 Fed State Com 337H as a horizontal well to an approximate landing TVD of 8,722', bottom hole TVD' of 8,985', and approximate TMD of 24,202' into the Bone Spring formation at an approximate SHL of 2,156' FSL and 150' FWL of Section 3-T21S-R27E and an approximate BHL of 1,846' FSL and 20' FEL of Section 1-T21S-R27E, Eddy County, New Mexico (collectively the "Wells"). Enclosed for your review is Devon's AFE.
- Burton Flat 3-1 Fed State Com 339H as a horizontal well to an approximate landing TVD of 8,587', bottom hole TVD' of 8,907', and approximate TMD of 24,067' into the Bone Spring formation at an approximate SHL of 205' FSL and 205' FWL of Section 3-T21S-R27E and an approximate BHL of 346' FSL and 20' FEL of Section 1-T21S-R27E, Eddy County, New Mexico (collectively the "Wells"). Enclosed for your review is Devon's AFE.
- Burton Flat 3-1 Fed State Com 623H as a horizontal well to an approximate landing TVD of 8,915', bottom hole TVD' of 9,115', and approximate TMD of 24,395' into the Wolfcamp formation at an approximate SHL of 2,988' FSL and 150' FWL of Section 3-T21S-R27E and an approximate BHL of 3,400' FNL and 20' FEL of Section 1-T21S-R27E, Eddy County, New Mexico (collectively the "Wells"). Enclosed for your review is Devon's AFE.
- Burton Flat 3-1 Fed State Com 624H as a horizontal well to an approximate landing TVD of 8,915', bottom hole TVD' of 9,131', and approximate TMD of 24,395' into the Wolfcamp formation at an approximate SHL of 2,126' FSL and 150' FWL of Section 3-T21S-R27E and an approximate BHL of 2,596' FSL and 20' FEL of Section 1-T21S-R27E, Eddy County, New Mexico (collectively the "Wells"). Enclosed for your review is Devon's AFE.



- Burton Flat 3-1 Fed State Com 626H as a horizontal well to an approximate landing TVD of 8,858', bottom hole TVD' of 9,179', and approximate TMD of 24,338' into the Wolfcamp formation at an approximate SHL of 235' FSL and 205' FWL of Section 3-T21S-R27E and an approximate BHL of 1,096' FSL and 20' FEL of Section 1-T21S-R27E, Eddy County, New Mexico (collectively the "Wells"). Enclosed for your review is Devon's AFE.
- Burton Flat 3-1 Fed State Com 824H as a horizontal well to an approximate landing TVD of 9,244', bottom hole TVD' of 9,508', and approximate TMD of 24,724' into the Wolfcamp formation at an approximate SHL of 2,186' FSL and 150' FWL of Section 3-T21S-R27E and an approximate BHL of 2,221' FSL and 20' FEL of Section 1-T21S-R27E, Eddy County, New Mexico (collectively the "Wells"). Enclosed for your review is Devon's AFE.
- Burton Flat 3-1 Fed State Com 826H as a horizontal well to an approximate landing TVD of 9,280', bottom hole TVD' of 9,572', and approximate TMD of 24,760' into the Wolfcamp formation at an approximate SHL of 175' FSL and 205' FWL of Section 3-T21S-R27E and an approximate BHL of 721' FSL and 20' FEL of Section 1-T21S-R27E, Eddy County, New Mexico (collectively the "Wells"). Enclosed for your review is Devon's AFE.
- Burton Flat 3-1 Fed State Com 827H as a horizontal well to an approximate landing TVD of 9,260', bottom hole TVD' of 9,550', and approximate TMD of 24,740' into the Wolfcamp formation at an approximate SHL of 2,928' FSL and 150' FWL of Section 3-T21S-R27E and an approximate BHL of 3,711' FSL and 20' FEL of Section 1-T21S-R27E, Eddy County, New Mexico (collectively the "Wells"). Enclosed for your review is Devon's AFE.

Devon reserves the right to modify the locations, drilling plans, and total number of wells drilled as described above in order to address surface and subsurface concerns. Devon will advise of any such modifications.

Devon is proposing to drill the Wells under the terms of the modified 2015 AAPL form of Operating Agreement ("JOA"). The JOA(s) will be supplied to those parties interested in participating, upon request.

The JOA will have the following general provisions:

- Devon Energy Production Company, L.P. named as Operator
- 100/300% Non-Consenting Penalty
- Overhead rates of \$8,000 DWR/\$800 PWR
- Contract Areas to match up with NMOCD approved Pooling/Spacing units within portions of Sections 1, 2, and 3 of 21S-27E, Eddy County, NM
- Bone Spring and Wolfcamp formations

Please indicate your election to participate in the drilling and completion of the Wells in the spaces provided below, within 30 days of receipt, by signing and returning one (1) copy of this letter and AFE, along with your well data requirements sheet. A Communization Agreement for said Wells will be supplied for your review and execution at a later date.

Page 3

If an agreement cannot be reached within 30 days of receipt of this letter by all parties, Devon will apply to the New Mexico Oil Conversation Division for compulsory pooling of your interest into a spacing unit for the Wells, if uncommitted at such time.

Please do not hesitate to contact me at (405) 552-8002 or via email at Andy.Bennett@dvn.com if you have any questions concerning this proposal.

Very truly yours,

Devon Energy Production Company, L.P.

Andy Bennett, CPL Senior Staff Landman

Sabinal Energy Operating:

| To Participate in the proposal of the Burton Flat 3-1 Fed State Com 335H |
|---|
| Not To Participate in the proposal of the Burton Flat 3-1 Fed State Com 335H |
| To Participate in the proposal of the Burton Flat 3-1 Fed State Com 337H |
| Not To Participate in the proposal of the Burton Flat 3-1 Fed State Com 337H |
| To Participate in the proposal of the Burton Flat 3-1 Fed State Com 339H |
| Not To Participate in the proposal of the Burton Flat 3-1 Fed State Com 339H |
| To Participate in the proposal of the Burton Flat 3-1 Fed State Com 623H |
| Not To Participate in the proposal of the Burton Flat 3-1 Fed State Com 623H |
| To Participate in the proposal of the Burton Flat 3-1 Fed State Com 624H |
| Not To Participate in the proposal of the Burton Flat 3-1 Fed State Com 624H |
| To Participate in the proposal of the Burton Flat 3-1 Fed State Com 626H |
| Not To Participate in the proposal of the Burton Flat 3-1 Fed State Com 626H |
| To Participate in the proposal of the Burton Flat 3-1 Fed State Com 824H |
| Not To Participate in the proposal of the Burton Flat 3-1 Fed State Com 824H |
| To Participate in the proposal of the Burton Flat 3-1 Fed State Com 826H |
| Not To Participate in the proposal of the Burton Flat 3-1 Fed State Com 826H |
| To Participate in the proposal of the Burton Flat 3-1 Fed State Com 827H |
| Not To Participate in the proposal of the Burton Flat 3-1 Fed State Com 827H |

| Page | 5 |
|------|---|
| | |

| Agreed to and Accepted this | day of | , 2023. |
|-----------------------------|--------|---------|
| Sabinal Energy Operating: | | |
| Signature: | | |
| Name: | | |
| Title: | | |



AFE # XX-140002.01

Well Name: BURTON FLAT 3-1 FED STATE COM 624H

Cost Center Number: 1094558001 Legal Description: SEC 3-21S-27E

Revision:

AFE Date: State:

8/15/2023

NM County/Parish:

EDDY

Explanation and Justification:

AFE TO DRILL & COMPLETE THE BURTON FLAT 3-1 FED STATE COM 624H

| 6040110 C 6060100 D 6060130 G 6080100 D 6080110 D | COMPANY LABOR-ADJ CHEMICALS - OTHER OYED LIQUID FUELS GASEOUS FUELS OISPOSAL - SOLIDS | 7,357.75 0.00 256,703.82 0.00 | 0.00 211,542.00 | 0.00 | 7,357.75 |
|---|---|--|--------------------|------|--------------|
| 6060100 D 6060130 G 6080100 D 6080110 D | YED LIQUID FUELS ASEOUS FUELS | 256,703.82 | 211,542.00 | | |
| 6060130 G 6080100 D 6080110 D | ASEOUS FUELS | · | | 0.00 | 211,542.00 |
| 6080100 D 6080110 D | | 0.00 | 444,499.00 | 0.00 | 701,202.82 |
| 6080110 D | ISPOSAL - SOLIDS | 0.00 | 138,647.00 | 0.00 | 138,647.00 |
| | | 179,856.18 | 5,354.00 | 0.00 | 185,210.18 |
| 6080115 D | ISP-SALTWATER & OTH | 0.00 | 13,650.00 | 0.00 | 13,650.00 |
| | ISP VIA PIPELINE SW | 0.00 | 130,380.00 | 0.00 | 130,380.00 |
| 6090100 F | LUIDS - WATER | 37,878.80 | 603,404.00 | 0.00 | 641,282.80 |
| 6100100 P | ERMIT SURVEY&TITLE | 10,000.00 | 0.00 | 0.00 | 10,000.00 |
| 6100110 R | IGHT OF WAY | 4,500.00 | 0.00 | 0.00 | 4,500.00 |
| 6110120 R | OAD&SITE PREP M&S | 31,166.67 | 0.00 | 0.00 | 31,166.67 |
| 6110130 R | OAD&SITE PREP SVC | 62,333.33 | 60,181.00 | 0.00 | 122,514.33 |
| | & C SERVICES | 0.00 | 124,162.75 | 0.00 | 124,162.75 |
| | OMM SVCS - WAN | 5,450.19 | 0.00 | 0.00 | 5,450.19 |
| | TOC - ENGINEERING | 0.00 | 5,569.00 | 0.00 | 5,569.00 |
| | TOC - GEOSTEERING | 14,988.01 | 0.00 | 0.00 | 14,988.01 |
| 6140160 E | NV-SERVICES | 1,000.00 | 0.00 | 0.00 | 1,000.00 |
| 6150100 C | H LOG PERFRTG&WL SV | 0.00 | 359,318.00 | 0.00 | 359,318.00 |
| | IATERIALS & SUPPLIES | 13,352.96 | 0.00 | 0.00 | 13,352.96 |
| | ULLING&SWABBING SVC | 0.00 | 2,250.00 | 0.00 | 2,250.00 |
| | NUBBG&COIL TUBG SVC | 0.00 | 212,023.00 | 0.00 | 212,023.00 |
| | RCKG&HL-SOLID&FLUID | 135,437.15 | 0.00 | 0.00 | 135,437.15 |
| | RUCKING&HAUL OF EQP | 66,219.77 | 58,343.00 | 0.00 | 124,562.77 |
| | ONSLT & PROJECT SVC | 179,311.16 | 107,732.00 | 0.00 | 287,043.16 |
| | AFETY SERVICES | 56,136.93 | 3,894.00 | 0.00 | 60,030.93 |
| | OLIDS CONTROL SRVCS | 105,188.61 | 0.00 | 0.00 | 105,188.61 |
| | TIMULATION SERVICES | 0.00 | 1,595,093.00 | 0.00 | 1,595,093.00 |
| | ROPPANT PURCHASE | 0.00 | 1,293,914.00 | 0.00 | 1,293,914.00 |
| | ASING & TUBULAR SVC | 160,508.01 | 0.00 | 0.00 | 160,508.01 |
| | EMENTING SERVICES | 150,000.00 | 0.00 | 0.00 | 150,000.00 |
| | AYWORK COSTS | 1,094,169.70 | 0.00 | 0.00 | 1,094,169.70 |
| | IRECTIONAL SERVICES | 434,379.92 | 0.00 | 0.00 | 434,379.92 |
| 6310310 D | | 155,057.83 | 0.00 | 0.00 | 155,057.83 |
| | RILL&COMP FLUID&SVC | 398,408.69 | 44,546.00 | 0.00 | 442,954.69 |
| | IOB & DEMOBILIZATION | 45,000.00 | 0.00 | 0.00 | 45,000.00 |
| | PEN HOLE EVALUATION | 35,426.22 | 0.00 | 0.00 | 35,426.22 |
| | STNG-WELL, PL & OTH | 0.00 | 147,516.00 | 0.00 | 147,516.00 |
| | IISC PUMPING SERVICE | 0.00 | 67,175.00 | 0.00 | 67,175.00 |
| | QPMNT SVC-SRF RNTL | 230,270.41 | 246,752.00 | 0.00 | 477,022.41 |
| | QUIP SVC - DOWNHOLE | 129,169.44 | 46,460.00 | 0.00 | 175,629.44 |
| | VELDING SERVICES | 3,815.13 | 0.00 | 0.00 | 3,815.13 |
| | ATER TRANSFER | 0.00 | 168,461.00 | 0.00 | 168,461.00 |
| | CONSTRUCTION SVC | 0.00 | 294,817.71 | 0.00 | 294,817.71 |
| | EGAL FEES | 1,000.00 | 0.00 | 0.00 | 1,000.00 |



AFE # XX-140002.01

Well Name: BURTON FLAT 3-1 FED STATE COM 624H

Cost Center Number: 1094558001 Legal Description: SEC 3-21S-27E

Revision:

AFE Date:

8/15/2023

State: NM County/Parish:

EDDY

| Code | Intangible Description | Drilling Costs | Completion Costs | Dry Hole Costs | Total Costs |
|---------|---------------------------|-------------------|---------------------|-------------------|----------------|
| 6550100 | MISCS COSTS & SERVS | 0.00 | 9,515.00 | 0.00 | 9,515.00 |
| 6550110 | MISCELLANEOUS SVC | 56,954.46 | 0.00 | 0.00 | 56,954.46 |
| 6550120 | OTHER ROUSTABOUT SER | 0.00 | 5,000.00 | 0.00 | 5,000.00 |
| 6630110 | CAPITAL OVERHEAD | 15,260.52 | 54,018.46 | 0.00 | 69,278.98 |
| 6740340 | TAXES OTHER | 0.00 | 33,052.92 | 0.00 | 33,052.92 |
| · | Total Intangibles | 4,076,301.66 | 6,487,269.84 | 0.00 | 10,563,571.50 |

| | Tangible | Drilling | Completion | Dry Hole | Total |
|---------|----------------------|--------------|--------------|----------|--------------|
| Code | Description | Costs | Costs | Costs | Costs |
| 6120110 | I&C EQUIPMENT | 0.00 | 135,891.34 | 0.00 | 135,891.34 |
| 6120120 | MEASUREMENT EQUIP | 0.00 | 41,815.54 | 0.00 | 41,815.54 |
| 6150110 | LOG PERFORATG&WL EQP | 0.00 | 11,250.00 | 0.00 | 11,250.00 |
| 6300150 | SEPARATOR EQUIPMENT | 0.00 | 391,228.06 | 0.00 | 391,228.06 |
| 6300220 | STORAGE VESSEL&TANKS | 0.00 | 96,915.00 | 0.00 | 96,915.00 |
| 6300230 | PUMPS - SURFACE | 0.00 | 24,711.63 | 0.00 | 24,711.63 |
| 6310130 | ARTIFICIAL LIFT EQP | 0.00 | 30,000.00 | 0.00 | 30,000.00 |
| 6310150 | CASG-COND&DRIVE PIPE | 25,000.00 | 0.00 | 0.00 | 25,000.00 |
| 6310420 | TUBING & COMPONENTS | 0.00 | 212,517.00 | 0.00 | 212,517.00 |
| 6310460 | WELLHEAD EQUIPMENT | 43,000.00 | 169,589.00 | 0.00 | 212,589.00 |
| 6310530 | SURFACE CASING | 79,310.00 | 0.00 | 0.00 | 79,310.00 |
| 6310540 | INTERMEDIATE CASING | 164,052.00 | 0.00 | 0.00 | 164,052.00 |
| 6310560 | PROD LINERS&TIEBACKS | 914,546.70 | 0.00 | 0.00 | 914,546.70 |
| 6310580 | CASING COMPONENTS | 47,416.63 | 0.00 | 0.00 | 47,416.63 |
| 6330100 | PIPE,FIT,FLANG,CPLNG | 0.00 | 489,818.75 | 0.00 | 489,818.75 |
| | Total Tangibles | 1,273,325.33 | 1,603,736.32 | 0.00 | 2,877,061.65 |

| TOTAL ESTIMATED COST | 5,349,626.99 | 8,091,006.16 | 0.00 | 13,440,633.15 |
|----------------------|--------------|--------------|------|---------------|
| | | | | |

WORKING INTEREST OWNER APPROVAL Company Name: Signature: **Print Name:** Title: Date: Email:

Note: Please include/attach well requirement data with ballot.



AFE # XX-150471.01

Well Name: BURTON FLAT 3-1 FED STATE COM 626H

Cost Center Number: 1094691201 Legal Description: SEC 3-21S-27E

Revision:

AFE Date: State:

8/15/2023

County/Parish: E

NM EDDY

Explanation and Justification:

AFE TO DRILL & COMPLETE THE BURTON FLAT 3-1 FED STATE COM 626H

| Code | Intangible Description | Drilling Costs | Completion Costs | Dry Hole Costs | Total Costs |
|---------|---------------------------|-------------------|---------------------|-------------------|----------------|
| 6010130 | COMPANY LABOR-ADJ | 7,666.03 | 0.00 | 0.00 | 7,666.03 |
| | CHEMICALS - OTHER | 0.00 | 211,542.00 | 0.00 | 211,542.00 |
| | DYED LIQUID FUELS | 267,459.25 | 444,499.00 | 0.00 | 711,958.25 |
| 6060130 | GASEOUS FUELS | 0.00 | 138,647.00 | 0.00 | 138,647.00 |
| 6080100 | DISPOSAL - SOLIDS | 187,391.83 | 5,354.00 | 0.00 | 192,745.83 |
| 6080110 | DISP-SALTWATER & OTH | 0.00 | 13,650.00 | 0.00 | 13,650.00 |
| 6080115 | DISP VIA PIPELINE SW | 0.00 | 130,380.00 | 0.00 | 130,380.00 |
| 6090100 | FLUIDS - WATER | 39,465.85 | 603,404.00 | 0.00 | 642,869.85 |
| 6100100 | PERMIT SURVEY&TITLE | 10,000.00 | 0.00 | 0.00 | 10,000.00 |
| 6100110 | RIGHT OF WAY | 4,500.00 | 0.00 | 0.00 | 4,500.00 |
| 6110120 | ROAD&SITE PREP M&S | 31,166.67 | 0.00 | 0.00 | 31,166.67 |
| 6110130 | ROAD&SITE PREP SVC | 62,333.33 | 60,181.00 | 0.00 | 122,514.33 |
| 6120100 | & C SERVICES | 0.00 | 124,162.75 | 0.00 | 124,162.75 |
| 6130170 | COMM SVCS - WAN | 5,678.54 | 0.00 | 0.00 | 5,678.54 |
| 6130360 | RTOC - ENGINEERING | 0.00 | 5,569.00 | 0.00 | 5,569.00 |
| 6130370 | RTOC - GEOSTEERING | 15,615.99 | 0.00 | 0.00 | 15,615.99 |
| 6140160 | ENV-SERVICES | 1,000.00 | 0.00 | 0.00 | 1,000.00 |
| 6150100 | CH LOG PERFRTG&WL SV | 0.00 | 359,318.00 | 0.00 | 359,318.00 |
| 6160100 | MATERIALS & SUPPLIES | 13,912.42 | 0.00 | 0.00 | 13,912.42 |
| 6170100 | PULLING&SWABBING SVC | 0.00 | 2,250.00 | 0.00 | 2,250.00 |
| 6170110 | SNUBBG&COIL TUBG SVC | 0.00 | 212,023.00 | 0.00 | 212,023.00 |
| 6190100 | TRCKG&HL-SOLID&FLUID | 141,111.73 | 0.00 | 0.00 | 141,111.73 |
| 6190110 | TRUCKING&HAUL OF EQP | 68,994.26 | 58,343.00 | 0.00 | 127,337.26 |
| 6200130 | CONSLT & PROJECT SVC | 186,823.97 | 107,732.00 | 0.00 | 294,555.97 |
| 6230120 | SAFETY SERVICES | 58,488.96 | 3,894.00 | 0.00 | 62,382.96 |
| 6300270 | SOLIDS CONTROL SRVCS | 109,595.83 | 0.00 | 0.00 | 109,595.83 |
| 6310120 | STIMULATION SERVICES | 0.00 | 1,595,093.00 | 0.00 | 1,595,093.00 |
| 6310190 | PROPPANT PURCHASE | 0.00 | 1,293,914.00 | 0.00 | 1,293,914.00 |
| 6310200 | CASING & TUBULAR SVC | 167,233.01 | 0.00 | 0.00 | 167,233.01 |
| 6310250 | CEMENTING SERVICES | 165,000.00 | 0.00 | 0.00 | 165,000.00 |
| 6310280 | DAYWORK COSTS | 1,007,787.88 | 0.00 | 0.00 | 1,007,787.88 |
| 6310300 | DIRECTIONAL SERVICES | 452,579.66 | 0.00 | 0.00 | 452,579.66 |
| 6310310 | DRILL BITS | 161,554.47 | 0.00 | 0.00 | 161,554.47 |
| 6310330 | DRILL&COMP FLUID&SVC | 415,101.29 | 44,546.00 | 0.00 | 459,647.29 |
| 6310370 | MOB & DEMOBILIZATION | 45,000.00 | 0.00 | 0.00 | 45,000.00 |
| 6310380 | OPEN HOLE EVALUATION | 36,910.51 | 0.00 | 0.00 | 36,910.51 |
| 6310480 | TSTNG-WELL, PL & OTH | 0.00 | 147,516.00 | 0.00 | 147,516.00 |
| 6310600 | MISC PUMPING SERVICE | 0.00 | 67,175.00 | 0.00 | 67,175.00 |
| 6320100 | EQPMNT SVC-SRF RNTL | 239,918.33 | 246,752.00 | 0.00 | 486,670.33 |
| | EQUIP SVC - DOWNHOLE | 134,581.40 | 46,460.00 | 0.00 | 181,041.40 |
| | WELDING SERVICES | 3,974.98 | 0.00 | 0.00 | 3,974.98 |
| 6320190 | WATER TRANSFER | 0.00 | 168,461.00 | 0.00 | 168,461.00 |
| 6350100 | CONSTRUCTION SVC | 0.00 | 294,817.71 | 0.00 | 294,817.71 |
| 6520100 | LEGAL FEES | 1,000.00 | 0.00 | 0.00 | 1,000.00 |



AFE # XX-150471.01

Well Name: BURTON FLAT 3-1 FED STATE COM 626H

Cost Center Number: 1094691201 Legal Description: SEC 3-21S-27E

Revision:

AFE Date:

8/152023

State: N County/Parish: E

NM EDDY

Intangible **Drilling** Completion **Dry Hole** Total Description Costs Code Costs Costs Costs 6550100 MISCS COSTS & SERVS 0.00 9,515.00 0.00 9,515.00 6550110 MISCELLANEOUS SVC 59,340.75 0.00 0.00 59,340.75 6550120 OTHER ROUSTABOUT SER 0.00 5,000.00 0.00 5,000.00 6630110 CAPITAL OVERHEAD 15,899.91 54,018.46 0.00 69,918.37 6740340 TAXES OTHER 0.00 33,052.92 0.00 33,052.92 **Total Intangibles** 4,117,086.85 6,487,269.84 0.00 10,604,356.69

| | Tangible | Drilling | Completion | Dry Hole | Total |
|---------|----------------------|--------------|--------------|----------|--------------|
| Code | Description | Costs | Costs | Costs | Costs |
| 6120110 | I&C EQUIPMENT | 0.00 | 135,891.34 | 0.00 | 135,891.34 |
| 6120120 | MEASUREMENT EQUIP | 0.00 | 41,815.54 | 0.00 | 41,815.54 |
| 6150110 | LOG PERFORATG&WL EQP | 0.00 | 11,250.00 | 0.00 | 11,250.00 |
| 6300150 | SEPARATOR EQUIPMENT | 0.00 | 391,228.06 | 0.00 | 391,228.06 |
| 6300220 | STORAGE VESSEL&TANKS | 0.00 | 96,915.00 | 0.00 | 96,915.00 |
| 6300230 | PUMPS - SURFACE | 0.00 | 24,711.63 | 0.00 | 24,711.63 |
| 6310130 | ARTIFICIAL LIFT EQP | 0.00 | 30,000.00 | 0.00 | 30,000.00 |
| 6310150 | CASG-COND&DRIVE PIPE | 25,000.00 | 0.00 | 0.00 | 25,000.00 |
| 6310420 | TUBING & COMPONENTS | 0.00 | 212,517.00 | 0.00 | 212,517.00 |
| 6310460 | WELLHEAD EQUIPMENT | 50,000.00 | 169,589.00 | 0.00 | 219,589.00 |
| 6310530 | SURFACE CASING | 19,215.00 | 0.00 | 0.00 | 19,215.00 |
| 6310540 | INTERMEDIATE CASING | 260,289.00 | 0.00 | 0.00 | 260,289.00 |
| 6310560 | PROD LINERS&TIEBACKS | 828,610.00 | 0.00 | 0.00 | 828,610.00 |
| 6310580 | CASING COMPONENTS | 49,403.30 | 0.00 | 0.00 | 49,403.30 |
| 6330100 | PIPE,FIT,FLANG,CPLNG | 0.00 | 489,818.75 | 0.00 | 489,818.75 |
| | Total Tangibles | 1,232,517.30 | 1,603,736.32 | 0.00 | 2,836,253.62 |

| TOTAL ESTIMATED COST 5,349,604.15 | 8,091,006.16 | 0.00 | 13,440,610.31 |
|-----------------------------------|--------------|------|---------------|
|-----------------------------------|--------------|------|---------------|

WORKING INTEREST OWNER APPROVAL Company Name: Signature: Print Name: Title: Date: Email:

Note: Please include/attach well requirement data with ballot.



AFE # XX-150473.01

Well Name: BURTON FLAT 3-1 FED STATE COM 826H

Cost Center Number: 1094691401

Legal Description: SEC 3-21S-27E

Revision:

AFE Date: 8/15/2023

State: NM

County/Parish: EDDY

Explanation and Justification:

AFE TO DRILL & COMPLETE THE BURTON FLAT 3-1 FED STATE COM 826H

| Code | Intangible Description | Drilling Costs | Completion Costs | Dry Hole Costs | Total Costs |
|---------|---------------------------|-------------------|---------------------|-------------------|----------------|
| 6010130 | COMPANY LABOR-ADJ | 7,614.00 | 0.00 | 0.00 | 7,614.00 |
| 6040110 | CHEMICALS - OTHER | 0.00 | 264,428.00 | 0.00 | 264,428.00 |
| 6060100 | DYED LIQUID FUELS | 265,644.01 | 551,483.00 | 0.00 | 817,127.01 |
| 6060130 | GASEOUS FUELS | 0.00 | 172,697.00 | 0.00 | 172,697.00 |
| 6080100 | DISPOSAL - SOLIDS | 186,120.01 | 5,354.00 | 0.00 | 191,474.01 |
| 6080110 | DISP-SALTWATER & OTH | 0.00 | 13,650.00 | 0.00 | 13,650.00 |
| 6080115 | DISP VIA PIPELINE SW | 0.00 | 93,480.00 | 0.00 | 93,480.00 |
| 6090100 | FLUIDS - WATER | 39,198.00 | 746,689.00 | 0.00 | 785,887.00 |
| 6100100 | PERMIT SURVEY&TITLE | 10,000.00 | 0.00 | 0.00 | 10,000.00 |
| 6100110 | RIGHT OF WAY | 4,500.00 | 0.00 | 0.00 | 4,500.00 |
| 6110120 | ROAD&SITE PREP M&S | 26,166.67 | 0.00 | 0.00 | 26,166.67 |
| 6110130 | ROAD&SITE PREP SVC | 52,333.00 | 48,466.00 | 0.00 | 100,799.00 |
| | I & C SERVICES | 0.00 | 99,330.20 | 0.00 | 99,330.20 |
| | COMM SVCS - WAN | 5,640.00 | 0.00 | 0.00 | 5,640.00 |
| | RTOC - ENGINEERING | 0.00 | 6,961.00 | 0.00 | 6,961.00 |
| 6130370 | RTOC - GEOSTEERING | 15,510.00 | 0.00 | 0.00 | 15,510.00 |
| | ENV-SERVICES | 1,000.00 | 0.00 | 0.00 | 1,000.00 |
| | CH LOG PERFRTG&WL SV | 0.00 | 372,333.00 | 0.00 | 372,333.00 |
| | MATERIALS & SUPPLIES | 13,818.00 | 0.00 | 0.00 | 13,818.00 |
| | PULLING&SWABBING SVC | 0.00 | 2,250.00 | 0.00 | 2,250.00 |
| | SNUBBG&COIL TUBG SVC | 0.00 | 212,023.00 | 0.00 | 212,023.00 |
| | TRCKG&HL-SOLID&FLUID | 140,154.01 | 0.00 | 0.00 | 140,154.01 |
| | TRUCKING&HAUL OF EQP | 68,526.00 | 50,686.80 | 0.00 | 119,212.80 |
| | CONSLT & PROJECT SVC | 185,556.01 | 123,254.00 | 0.00 | 308,810.01 |
| | SAFETY SERVICES | 58,092.00 | 4,734.00 | 0.00 | 62,826.00 |
| | SOLIDS CONTROL SRVCS | 108,852.00 | 0.00 | 0.00 | 108,852.00 |
| | STIMULATION SERVICES | 0.00 | 1,967,089.00 | 0.00 | 1,967,089.00 |
| | PROPPANT PURCHASE | 0.00 | 1,613,861.00 | 0.00 | 1,613,861.00 |
| | CASING & TUBULAR SVC | 166,098.01 | 0.00 | 0.00 | 166,098.01 |
| | CEMENTING SERVICES | 165,000.00 | 0.00 | 0.00 | 165,000.00 |
| | DAYWORK COSTS | 1,007,787.88 | 0.00 | 0.00 | 1,007,787.88 |
| | DIRECTIONAL SERVICES | 449,508.02 | 0.00 | 0.00 | 449,508.02 |
| | DRILL BITS | 160,458.01 | 0.00 | 0.00 | 160,458.01 |
| | DRILL&COMP FLUID&SVC | 412,284.02 | 44,546.00 | 0.00 | 456,830.02 |
| | MOB & DEMOBILIZATION | 608,000.00 | 0.00 | 0.00 | 608,000.00 |
| | OPEN HOLE EVALUATION | 36,660.00 | 0.00 | 0.00 | 36,660.00 |
| | TSTNG-WELL, PL & OTH | 0.00 | 147,516.00 | 0.00 | 147,516.00 |
| | MISC PUMPING SERVICE | 0.00 | 83,969.00 | 0.00 | 83,969.00 |
| | EQPMNT SVC-SRF RNTL | 238,290.01 | 265,662.00 | 0.00 | 503,952.01 |
| | EQUIP SVC - DOWNHOLE | 133,668.01 | 46,460.00 | 0.00 | 180,128.01 |
| | WELDING SERVICES | 3,948.00 | 0.00 | 0.00 | 3,948.00 |
| | WATER TRANSFER | 0.00 | 206,079.00 | 0.00 | 206,079.00 |
| | CONSTRUCTION SVC | 0.00 | 235,854.17 | 0.00 | 235,854.17 |
| | LEGAL FEES | 1,000.00 | 0.00 | 0.00 | 1,000.00 |



AFE # XX-150473.01

Well Name: BURTON FLAT 3-1 FED STATE COM 826H

Cost Center Number: 1094691401

Legal Description: SEC 3-21S-27E

Revision:

AFE Date: 8/15/2023

State: NM

County/Parish: EDDY

| Code | Intangible Description | Drilling Costs | Completion Costs | Dry Hole Costs | Total Costs |
|---------|---------------------------|-------------------|---------------------|-------------------|----------------|
| 6550100 | MISCS COSTS & SERVS | 0.00 | 9,813.00 | 0.00 | 9,813.00 |
| 6550110 | MISCELLANEOUS SVC | 58,938.00 | 0.00 | 0.00 | 58,938.00 |
| 6550120 | OTHER ROUSTABOUT SER | 0.00 | 5,000.00 | 0.00 | 5,000.00 |
| 6630110 | CAPITAL OVERHEAD | 15,792.00 | 47,612.97 | 0.00 | 63,404.97 |
| 6740340 | TAXES OTHER | 0.00 | 31,196.52 | 0.00 | 31,196.52 |
| | Total Intangibles | 4,646,155.67 | 7,472,477.66 | 0.00 | 12,118,633.33 |
| | | | | | |

| Code | Tangible Description | Drilling Costs | Completion Costs | Dry Hole Costs | Total Costs |
|---------|-------------------------|-------------------|---------------------|-------------------|----------------|
| | • | | | | |
| 6120110 | I&C EQUIPMENT | 0.00 | 108,713.07 | 0.00 | 108,713.07 |
| 6120120 | MEASUREMENT EQUIP | 0.00 | 33,452.43 | 0.00 | 33,452.43 |
| 6150110 | LOG PERFORATG&WL EQP | 0.00 | 11,250.00 | 0.00 | 11,250.00 |
| 6300150 | SEPARATOR EQUIPMENT | 0.00 | 312,982.45 | 0.00 | 312,982.45 |
| 6300220 | STORAGE VESSEL&TANKS | 0.00 | 77,532.00 | 0.00 | 77,532.00 |
| 6300230 | PUMPS - SURFACE | 0.00 | 19,769.30 | 0.00 | 19,769.30 |
| 6310130 | ARTIFICIAL LIFT EQP | 0.00 | 30,000.00 | 0.00 | 30,000.00 |
| 6310150 | CASG-COND&DRIVE PIPE | 25,000.00 | 0.00 | 0.00 | 25,000.00 |
| 6310420 | TUBING & COMPONENTS | 0.00 | 218,477.00 | 0.00 | 218,477.00 |
| 6310460 | WELLHEAD EQUIPMENT | 50,000.00 | 169,589.00 | 0.00 | 219,589.00 |
| 6310530 | SURFACE CASING | 19,215.00 | 0.00 | 0.00 | 19,215.00 |
| 6310540 | INTERMEDIATE CASING | 260,289.00 | 0.00 | 0.00 | 260,289.00 |
| 6310550 | PRODUCTION CASING | 847,880.00 | 0.00 | 0.00 | 847,880.00 |
| 6310580 | CASING COMPONENTS | 49,068.00 | 0.00 | 0.00 | 49,068.00 |
| 6330100 | PIPE,FIT,FLANG,CPLNG | 0.00 | 395,455.00 | 0.00 | 395,455.00 |
| | Total Tangibles | 1,251,452.00 | 1,377,220.25 | 0.00 | 2,628,672.25 |

| TOTAL ESTIMATED COST 5,897,607.6 | 7 8,849,697.91 | 0.00 | 14,747,305.58 |
|----------------------------------|----------------|------|---------------|
|----------------------------------|----------------|------|---------------|

WORKING INTEREST OWNER APPROVAL Company Name: Signature: Print Name: Title: Date: Email:

Note: Please include/attach well requirement data with ballot.

Exhibit A-4: Chronology of Contacts

All WI owners received the Well Proposals in August 2023

| Owner | Timeline of Contacts/Discussion | | | | | |
|--|--|--|--|--|--|--|
| | Discussed Well Proposals and JOA with Chevron starting in mid-August all the way up through mid-September. Chevron advised that they would not sign Devon's proposed JOA form, which they have advised us many times in the past in other unitsand that Devon should proceed to compulsory pool Chevron's interest, since we were | | | | | |
| Chevron USA, Inc. | unable to reach a mutually agreeable JOA form. | | | | | |
| Javelina Partners | Devon and Javelina are committed to a JOA form that has written approval from both parties | | | | | |
| Zorro Partners, LTD | Devon and Zorro are committed to a JOA form that has written approval from both parties | | | | | |
| Sabinal Energy Operating, LLC | Devon and Sabinal are committed to a JOA form that has written approval from both parties | | | | | |
| | Discussed Well Proposals and JOA with Magnum Hunter starting in mid-August all the way up through mid-September, and a JOA was provided to them upon request. After the JOA was provided, I have not received any | | | | | |
| Magnum Hunter Production, | feedback from Magnum Hunter regarding our JOA form or any requested changes, nor have they indicated a desire | | | | | |
| Inc. | to sign or not sign the Devon propsoed JOA form. | | | | | |
| GW Holdings, Inc. (Great Western Drilling Ltd) | Provided copy of JOA. GW indicated they would sign, but waiting on returned copy | | | | | |
| Davoil Inc. | Provided copy of JOA. Davoil indicated they would sign, but waiting on returned copy | | | | | |
| Claremont Corporation | Provided copy of JOA. Claremont indicated they would sign, but waiting on returned copy | | | | | |
| MRC Permian Company | Discussed Well Proposals and JOA with MRC starting in mid-August all the way up through mid-September, and a JOA was provided to them upon request. After the JOA was provided, I have not received any feedback from MRC regarding our JOA form or any requested changes, nor have they indicated a desire to sign or not sign the Devon propsoed JOA form. | | | | | |
| | *The other owners in these Cases have been largely non-responsive, likely due to the very small nature of their | | | | | |
| *Additional Owners | ownership. | | | | | |



TAB 3

Case No. 23910

Exhibit B: Self-Affirmed Statement of Joseph Dixon, Geologist

Exhibit B-1: Structure Map
Exhibit B-2: Gross Isochore
Exhibit B-3: Cross-Section
Exhibit B-4: Gun Barrel View

Exhibit B-5: Generalized Cross-Section

STATE OF NEW MEXICO ENERGY, MINERALS AND NATURAL RESOURCES DEPARTMENT OIL CONSERVATION DIVISION

APPLICATIONS OF DEVON ENERGY PRODUCTION COMPANY, L.P. FOR COMPULSORY POOLING, EDDY COUNTY, NEW MEXICO

Case No. 23910

SELF-AFFIRMED STATEMENT OF JOSEPH DIXON

Joseph Dixon, of lawful age and being first duly sworn, declares as follows:

- 1. My name is Joseph Dixon, and I am employed by Devon Energy Production Company, L.P. ("Devon") as a petroleum geologist.
- 2. I have testified previously by affidavit before the Oil Conservation Division ("Division") as an expert witness in petroleum geology. I hold a Bachelor's degree in Geology from Purdue University and a Master's degree in Geology from Oklahoma State University. I have been employed as a petroleum geologist with Devon since June 2013.
- 3. I am familiar with the applications filed by Devon in these consolidated cases, and I have conducted a geologic study of the Bone Spring and Wolfcamp formations underlying the subject area.
- 4. The initial targets for Devon's proposed Burton Flat 3-1 wells in the sections of 3, 2 and 1 of 21S-27E are Third Bone Spring Sandstone interval of the Bone Spring formation, and the Wolfcamp XY Sands, A and B intervals of the Wolfcamp formation.
- 5. **Devon Exhibit B-1** is structure map at the top of the Wolfcamp Formation, with subsea depths marked by contour intervals every 50 feet. I have outlined the proposed spacing units and identified the orientation of the initial wellbores. This exhibit shows that the top of the Wolfcamp formation is gently dipping to the east in this area. I do not observe any faulting, pinch

outs, or other geologic impediments to developing the targeted Bone Spring or Wolfcamp intervals with horizontal wells.

- 6. **Devon Exhibit B-2** is a gross isochore thickness map for the Wolfcamp XY, A & B members of the Wolfcamp Formation with 20' contour interval. This exhibit shows that the reservoir interval targeted by Devon's development plan is of consistent thickness across the proposed unit.
- 7. **Devon Exhibit B-3** is a cross section for the Bone Spring and Wolfcamp formations using the representative wells depicted on Exhibit B-2. Each well log contains gamma ray, resistivity, and porosity logs. The target interval for the initial well is depicted on the exhibit. The cross-section demonstrates that the targeted interval is continuous across the proposed spacing units.
- 8. **Devon Exhibit B-4** is a gun barrel representation of the unit, and **Exhibit B-5** is a generalized structural cross section built along the wellbore trajectory.
- 9. In my opinion, the West-East orientation of the proposed wells is the preferred orientation for horizontal well development in the targeted intervals in this area. The preferred well orientation in this area is West-East so that the wells run sub-perpendicular to the inferred orientation of the maximum horizontal stress. This lay down orientation will efficiently and effectively develop the subject acreage.
- 10. In my opinion, the granting of Devon's applications is in the best interest of conservation, the prevention of waste, and protection of correlative rights.
- 11. **Devon Exhibits B-1** to **B-5** were either prepared by me or compiled under my direction and supervision.

[Signature page follows]

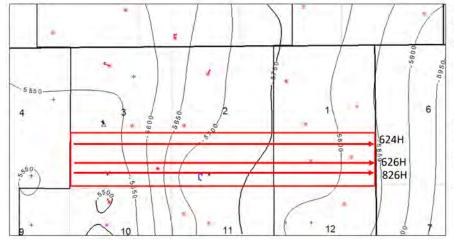
Signature page of Self-Affirmed Statement of Joseph Dixon:

I understand that this Self-Affirmed Statement will be used as written testimony before the Division in Case No. 23910 and affirm that my testimony herein is true and correct, to the best of my knowledge and belief and made under penalty of perjury under the laws of the State of New Mexico.

loseph Dixon

10/26/2023 Date Signed

Exhibit B-1



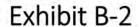
Top of Wolfcamp Formation Structure Map

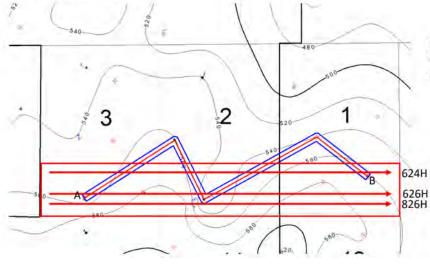
Contour Interval = 50'



Exhibit B-1 is a structure map showing the depth (subsea) to the top of the Wolfcamp formation, a marker that defines the top of the target interval for the proposed well.

EXHIBIT **B-1**





Wolfcamp XY, A and B Gross Isochore



Contour Interval = 20'

Exhibit B-2 is a gross isochore of the Wolfcamp XY, A and B target members with a 20' contour interval. Map demonstrates continuity and consistent thickness of the target zone.

B-2

Exhibit B-3

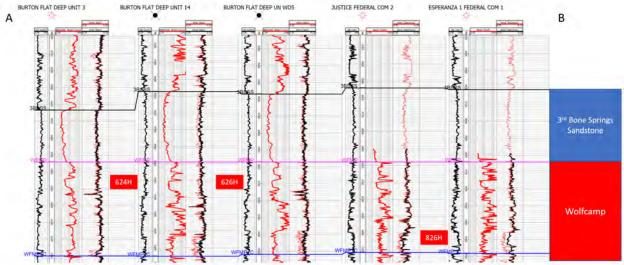
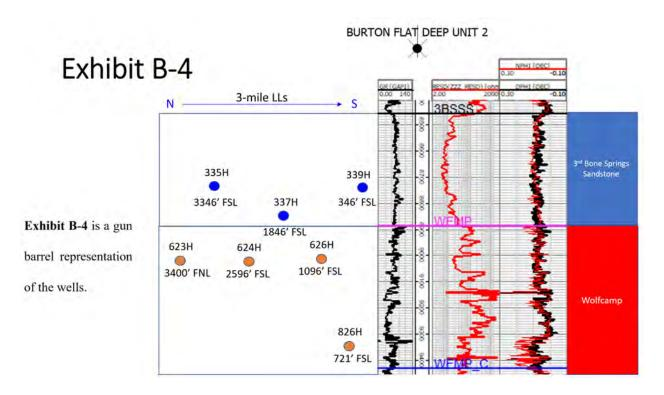


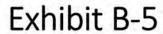
Exhibit B-3 Cross-section A to B. Stratigraphic cross-section hung on top of Wolfcamp.

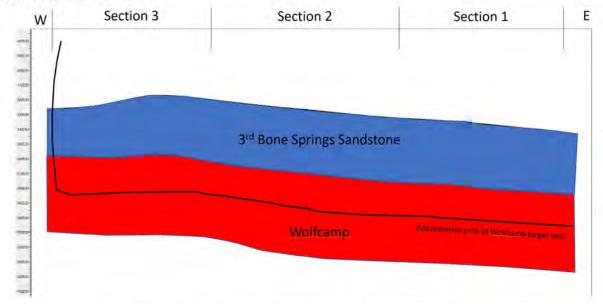
Target interval indicated by well number.

B-3



B-4





B-5

TAB 4

Case No. 23910

Exhibit C: Self-Affirmed Statement of Notice, Darin C. Savage

Exhibit C-1: Notice Letter Exhibit C-2: Mailing List

Exhibit C-3: Affidavit of Publication

STATE OF NEW MEXICO ENERGY, MINERALS AND NATURAL RESOURCES DEPARTMENT OIL CONSERVATION DIVISION

APPLICATION OF DEVON ENERGY PRODUCTION COMPANY, L.P. FOR COMPULSORY POOLING, EDDY COUNTY, NEW MEXICO

Case No. 23910

SELF-AFFIRMED STATEMENT OF NOTICE

I, Darin C. Savage, attorney and authorized representative of Devon Energy Production Company, L.P. ("Devon"), the Applicant herein, being first duly sworn, upon oath, states the following:

- 1. Notice of the applications and hearing in the above-reference cases was timely sent by certified mail, return receipt requested, through the United States Postal Service on October 12, 2023, to all uncommitted mineral owners sought to be pooled in this proceeding. *See* Exhibit C-2, attached hereto. Copies of notice letters and evidence of mailing to parties are attached hereto as Exhibits C-1 and C-2.
- 2. Notice was sent to the Carlsbad Current Argus, a newspaper of general circulation in Eddy County, New Mexico, and timely published in said newspaper on October 18, 2023. *See* Exhibit C-3.

[Signature page follows]

EXHIBIT

Signature page of Self-Affirmed Statement of Darin C. Savage:

I understand that this Self-Affirmed Statement will be used as written testimony before the Division in Case No. 23910 and affirm that my testimony herein is true and correct, to the best of my knowledge and belief and made under penalty of perjury under the laws of the State of New Mexico.

Darin Savage

Date Signed

ABADIE I SCHILL PC





October 12, 2023

VIA CERTIFIED MAIL RETURN RECEIPT REQUESTED

TO: ALL INTEREST OWNERS SUBJECT TO POOLING PROCEEDINGS

Re: Application of Devon Energy Production Company, L.P., for a

horizontal spacing unit and compulsory pooling, Eddy County, New

Mexico

Burton Flat 3-1 Fed State Com 624H Well (Case No. 23910)

Burton Flat 3-1 Fed State Com 626H Well (Case No. 23910)

Burton Flat 3-1 Fed State Com 826H Well (Case No. 23910)

Case No. 23910:

Dear Interest Owners:

This letter is to advise you that Devon Energy Production Company, L.P. ("Devon"), has filed the enclosed application, Case No. 23910, with the New Mexico Oil Conservation Division ("Division") for the compulsory pooling of units in the Wolfcamp formation.

In Case No. 23910, Devon seeks to pool the Wolfcamp formation underlying the S/2 of Sections 1, 2 and 3, Township 21 South, Range 27 East, NMPM, Eddy County, New Mexico, a standard unit encompassing 960.00 acres, more or less, dedicated to the above-referenced 624H, 626H and 826H Wells.

A hearing has been requested before a Division Examiner on November 2, 2023, and the status of the hearing can be monitored through the Division's website. Division hearings will commence at 8:15 a.m., traditionally in Porter Hall at the Oil Conservation Division's Santa Fe Offices located at 1220 South Saint Francis Drive, Santa Fe, New Mexico 87505. However, under current Division policies, the hearing will be conducted remotely online.

abadieschill.com

214 McKenzie Street, Santa Fe, New Mexico, 87501

O: 970.385.4401 • F: 970.385.4901

C-1

For information about remote access and status of the case, you can visit the Division's website at: https://www.emnrd.nm.gov/ocd/hearing-info/ or call (505) 476-3441.

You are being notified as an interest owner (subject to title examination) and are not required to attend this hearing, but as an owner of an interest that may be affected by this application, you may appear and present testimony. Failure to appear at that time and become a party of record will preclude you from challenging the matter at a later date.

Parties appearing in cases are required by Division Rule 19.15.4.13.B NMAC to file a Prehearing Statement at least four business days in advance of a scheduled hearing, but in no event later than 5 p.m. mountain time on the Thursday preceding the scheduled hearing date. This statement must be filed at the Division's Santa Fe office at the above specified address and should include: The names of the parties and their attorneys; a concise statement of the case; the names of all witnesses the party will call to testify at the hearing; the approximate time the party will need to present its case; and identification of any procedural matters that are to be resolved prior to the hearing.

If you have any questions about this matter, please contact Andy Bennett at (405) 552-8002 or at Andy.Bennett@dvn.com.

Sincerely,

Darin C. Savage

Attorney for Devon Energy Production Company, L.P.

| Mail Activity Report - CertifiedPro.net Mailed from 10/9/2023 to 10/15/2023 User Name: abadieschill Generated: 10/26/2023 1:58:12 PM | | | | | | | | | | |
|---|----------------|--------------------------|---|----------------------------------|---|----------------------------|----------|---------------------|-------------------------|--|
| USPS Article Number | Ownership Type | Date Mailed | Name 1 | Name 2 | Address 1 | City | State | Zip | Mailing Status | s Service Options |
| 9314869904300113118702 | WI | 10/12/2023 | CLAREMONT CORPORATION | Nume 2 | PO BOX 3226 | TULSA | OK | 74101-3226 | | Return Receipt - Electronic, Certified Mail |
| 9314869904300113118719 | WI | 10/12/2023 | GW HOLDINGS INC | | PO BOX 1659 | MIDLAND | TX | 79702-1659 | | Return Receipt - Electronic, Certified Mail |
| 9314869904300113118726 | WI | 10/12/2023 | ZORRO PARTNERS LTD | | 616 TEXAS ST | FT WORTH | TX | 76102-4612 | | Return Receipt - Electronic, Certified Mail |
| 9314869904300113118733 | WI | 10/12/2023 | DAVOIL INC | | PO BOX 122269 | FORT WORTH | TX | 76121-2269 | Delivered | Return Receipt - Electronic, Certified Mail |
| 9314869904300113118740 | WI | 10/12/2023 | SIEB RESOURCES | | PO BOX 1107 | RICHMOND | TX | 77406 | Delivered | Return Receipt - Electronic, Certified Mail |
| 9314869904300113118757 | RT, WI | 10/12/2023 | SABINAL ENERGY LLC | DBA SABINAL ENERGY OPERATING LLC | | | | 77380 | Delivered | Return Receipt - Electronic, Certified Mail |
| 9314869904300113118764 | WI | 10/12/2023 | JAVELINA PARTNERS | | 616 TEXAS ST | FT WORTH | TX | 76102-4612 | | Return Receipt - Electronic, Certified Mail |
| 9314869904300113118771 | WI | 10/12/2023 | REDFERN ENTERPRISES INC | | PO BOX 2127 | MIDLAND | TX | 79702-2127 | | Return Receipt - Electronic, Certified Mail |
| 9314869904300113118788 | | 10/12/2023 | STATE OF NEW MEXICO COMMISSION OF PUBLIC LANDS | | PO BOX 1148 | SANTA FE | NM | 87504-1148 | | Return Receipt - Electronic, Certified Mail |
| 9314869904300113118795 | ORRI | 10/12/2023 10/12/2023 | ONRR ROYALTY MANAGEMENT PROGRAM ANN T TOLLEFSON REV LVG TRUST DTD JUNE 7 2006 | ANN TOLLEFSON TRUSTEE | PO BOX 25627 | DENVER STORY | CO WY | 80225-0627 82842 | Delivered Delivered | Return Receipt - Electronic, Certified Mail |
| 9314869904300113118801 9314869904300113118818 | ORRI | 10/12/2023 | JOHN W GATES LLC | ANN TOLLEFSON TRUSTEE | PO BOX 639 706 WEST GRAND STREET | ARTESIA | NM | 82842 88210 | Delivered | Return Receipt - Electronic, Certified Mail Return Receipt - Electronic, Certified Mail |
| 9314869904300113118825 | ORRI | 10/12/2023 | BRITT TROWBRIDGE | | 2509 23RD AVE SE | ROCHESTER | MN | 55904 | Delivered | Return Receipt - Electronic, Certified Mail |
| 9314869904300113118832 | ORRI | 10/12/2023 | PENASCO PETROLEUM LLC | | PO BOX 2292 | ROSWELL | NM | | | Return Receipt - Electronic, Certified Mail |
| 9314869904300113118849 | • · · · · · | 10/12/2023 | TYLER TROWBRIDGE | | 9514 CIVIC WAY APT 301 | PROSPECT | KY | 40059-5100 | | Return Receipt - Electronic, Certified Mail |
| 9314869904300113118856 | ORRI | 10/12/2023 | Tomahawk I, LLC | | 3330 LEE PARKWAY, SUITE 210 | DALLAS | TX | 75219 | In-Transit | Return Receipt - Electronic, Certified Mail |
| 9314869904300113118863 | ORRI | 10/12/2023 | PATRICIA BOYLE YOUNG | | PO BOX 1639 | SOLANA BEACH | CA | 92075-7639 | Delivered | Return Receipt - Electronic, Certified Mail |
| 9314869904300113118870 | ORRI | 10/12/2023 | NORBERT M MCCAW | | 202 CROSSBOW RD | ARTESIA | NM | 88210 | Delivered | Return Receipt - Electronic, Certified Mail |
| 9314869904300113118887 | ORRI | 10/12/2023 | BETH TROWBRIDGE CRAIG | | 5115 KIM LN | CHEYENNE | WY | 82009 | In-Transit | Return Receipt - Electronic, Certified Mail |
| 9314869904300113118894 | ORRI | 10/12/2023 | HUDSON NEW MEXICO MIN TRUST | | 616 TEXAS ST | FORT WORTH | TX | 76102-4612 | | Return Receipt - Electronic, Certified Mail |
| 9314869904300113118900 | ORRI | 10/12/2023 | ARD OIL LTD | | PO BOX 101027 | FORT WORTH | TX | 76185 | Delivered | Return Receipt - Electronic, Certified Mail |
| 9314869904300113118917 | ORRI | 10/12/2023 | ROBERTA MCCAW | | 202 CROSSBOW RD | ARTESIA | NM | 88210 | Delivered | Return Receipt - Electronic, Certified Mail |
| 9314869904300113118924 | ORRI | 10/12/2023 | TER-MACK LP | | 124 LARKSPUR LOOP | ALTO | NM | 88312 | Delivered | Return Receipt - Electronic, Certified Mail |
| 9314869904300113118931 | ORRI | 10/12/2023 | GENE EDWARD TROWBRIDGE III AKA TREY TROWBRIDGE | | 50000 215TH AVE | PLAINVIEW | MN | 55964 | Delivered | Return Receipt - Electronic, Certified Mail |
| 9314869904300113118948 9314869904300113118955 | | 10/12/2023 10/12/2023 | ROLLA R HINKLE III SUDIE MARIE ADAMS | | PO BOX 2292 2351 WET PRONG RD | ROSWELL MULBERRY | NM TN | 88202-2292 37359 | Delivered Delivered | Return Receipt - Electronic, Certified Mail Return Receipt - Electronic, Certified Mail |
| 9314869904300113118962 | ORRI | 10/12/2023 | WILLIAM EDWARD STEINMANN JR | & PATRICIA ANNE STEINMANN | 286 LINCOLN HILLS DR | ALTO | NM | 88312 | Delivered | Return Receipt - Electronic, Certified Mail |
| 9314869904300113118979 | ORRI | 10/12/2023 | ESTATE OF GWENDOLYN P RUTLEDGE | ALEXIS A SCOTT PERSONAL REP | 28 SCOTT PL | SANTA FE | NM | 87507-4396 | | Return Receipt - Electronic, Certified Mail |
| 9314869904300113118979 | ORRI | 10/12/2023 | COLGATE ROYALTIES LP | ALEXIS A SCOTT FERSONAL REP | 300 N MARIENFIELD STE 1000 | MIDLAND | TX | 79701 | Delivered | Return Receipt - Electronic, Certified Mail |
| 9314869904300113118993 | ORRI | 10/12/2023 | RONALD L MARCUM & SYLVIA G MARCUM | | 4574 WEEPING WILLOW DR | EL PASO | TX | 79922 | In-Transit | Return Receipt - Electronic, Certified Mail |
| 9314869904300113119006 | ORRI | 10/12/2023 | CRM 2018 LP | | PO BOX 51933 | MIDLAND | TX | 79710 | Delivered | Return Receipt - Electronic, Certified Mail |
| 9314869904300113119013 | ORRI | 10/12/2023 | WINNIE HELEN HAYES | | 107 JADE CIRCLE | KNIGHTDALE | NC | 27545 | In-Transit | Return Receipt - Electronic, Certified Mail |
| 9314869904300113119037 | RT, WI | 10/12/2023 | MAGNUM HUNTER PRODUCTION INC., | c/o CIMAREX ENERGY CO. | 600 MARIENFELD STREET, SUITE 600 | MIDLAND | TX | 79701 | Delivered | Return Receipt - Electronic, Certified Mail |
| 9314869904300113119082 | ORRI | 10/12/2023 | ESTATE OF HAZEL W. BROOKS KIRKPATRICK | | 2131 Pacific Ave Apt 6 | Long Beach | CA | 90806 | Delivered | Return Receipt - Electronic, Certified Mail |
| 9314869904300113119099 | ORRI | 10/12/2023 | ESTATE OF HOWARD MORRIS KIRKPATRICK, SR | | 2131 Pacific Ave Apt 6 | Long Beach | CA | 90806 | Delivered | Return Receipt - Electronic, Certified Mail |
| 9314869904300113119105 | | 10/12/2023 | ESTATE OF GEORGE ROBERT HUNTER | | 401 S. Bell Drivee | OKLAHOMA CITY | OK | 73110 | Forwarded | Return Receipt - Electronic, Certified Mail |
| 9314869904300113119112 | | 10/12/2023 | ESTATE OF MAX HUNTER | | 4490 Lubbock Dr, Apt D | Simi Valley | CA | 93063 | In-Transit | Return Receipt - Electronic, Certified Mail |
| 9314869904300113119129 | ORRI | 10/12/2023 | Howard Morris Kirkpatrick, II | | 2109 Terra Lane | High Ridge | MO | 63049 | Delivered | Return Receipt - Electronic, Certified Mail |
| 9314869904300113119136 9314869904300113119143 | ORRI ORRI | 10/12/2023 10/12/2023 | Estate of James Mark Kirkpatrick CHESAPEAKE EXPLORATION, LLC | | 219 Elm Street 6100 N. WESTERN AVE. | Paw Paw OKLAHOMA CITY | MI OK | 49079 73118 | In-Transit Delivered | Return Receipt - Electronic, Certified Mail Return Receipt - Electronic, Certified Mail |
| 9314869904300113119143 | ORRI | | JANET LEWIS | | 910 DONNER WAY, #701 | SALT LAKE CITY | UT | 73118 84111 | Forwarded | Return Receipt - Electronic, Certified Mail |
| 9314869904300113119167 | ORRI | 10/12/2023 | ESTATE OF DEAN W. ROWELL | | PO Box 27156 | Salt Lake City | UT | 84127 | Delivered | Return Receipt - Electronic, Certified Mail |
| 9314869904300113119174 | ORRI | 10/12/2023 | SILVERADO OIL & GAS, LLP | | 320 S. Boston Ave, Ste 1504 | Tulsa | OK | 74103 | In-Transit | Return Receipt - Electronic, Certified Mail |
| 9314869904300113119181 | | 10/12/2023 | STARRETT ROYALTY, LLC | | PO Box 52308 | Tulsa | OK | 74152 | In-Transit | Return Receipt - Electronic, Certified Mail |
| 9314869904300113119198 | ORRI | 10/12/2023 | TAYBECS ROYALTIES, LLC | | PO Box 220 | Jenks | OK | 74037 | Delivered | Return Receipt - Electronic, Certified Mail |
| 9314869904300113119204 | ORRI | 10/12/2023 | PEGASUS RESOURCES, LLC | | PO BOX 123610 | FORT WORTH | TX | 76121 | In-Transit | Return Receipt - Electronic, Certified Mail |
| 9314869904300113119211 | ORRI | 10/12/2023 | MASON OAKS ENERGY HOLDINGS, LLC | | 6125 LUTHER LANE, #188 | DALLAS | TX | 75225 | In-Transit | Return Receipt - Electronic, Certified Mail |
| 9314869904300113119228 | ORRI | 10/12/2023 | KANE RESOURCES, LLC | | PO BOX 471096 | FORT WORTH | TX | 76147 | Delivered | Return Receipt - Electronic, Certified Mail |
| 9314869904300113119235 | ORRI | 10/12/2023 | SMP SIDECAR TITAN MINERAL HOLDINGS, LP | | 4143 Maple Ave, Ste. 500 | Dallas | TX | 75219 | In-Transit | Return Receipt - Electronic, Certified Mail |
| 9314869904300113119242 | ORRI | 10/12/2023 | MSH FAMILY REAL ESTATE PARTNERSHIP II, LLC | | 4143 Maple Ave, Ste. 500 | Dallas | TX | 75219 | In-Transit | Return Receipt - Electronic, Certified Mail |
| 9314869904300113119259 | ORRI | 10/12/2023 | SMP TITAN FLEX, LP | | 4143 Maple Ave, Ste. 500 | Dallas | TX | 75219 | In-Transit | Return Receipt - Electronic, Certified Mail |
| 9314869904300113119266 | ORRI | 10/12/2023 | ANN STOTT, WIFE OF HARRY W. STOTT | | 309 BRIDGEBORO ROAD | MOORESTOWN | NJ | 08057 | Delivered | Return Receipt - Electronic, Certified Mail |
| 9314869904300113119273 | ORRI ORRI | 10/12/2023 | ST. LUKE LUTHERAN CHURCH | | 2 REV DR. ML KING DRIVE | WILLINGBORO | NJ | 08046 | Delivered | Return Receipt - Electronic, Certified Mail |
| 9314869904300113119280 | | 10/12/2023 | AMERIPERMIAN HOLDINGS, LLC | | 1733 WOODSTEAD COURT | THE WOODLANDS | TX TX | 77380 77381 | Delivered | Return Receipt - Electronic, Certified Mail |
| 9314869904300113119297 9314869904300113119303 | ORRI | 10/12/2023 10/12/2023 | PENNY MARIE PIEKARSKI C. EUGENE CORRIHER | | 723 SADDLEWOOD CIRCLE 28875 PERIDO BEACH BLVD, I-1 | SHENANDOAH ORANGE BEACH | AL | 7/381 36561 | Delivered | Return Receipt - Electronic, Certified Mail Return Receipt - Electronic, Certified Mail |
| 9314869904300113119303 | | 10/12/2023 | LIBERTY OIL AND GAS CORPORATION | | PO BOX 430 | LIVONIA | LA | 70755 | In-Transit | Return Receipt - Electronic, Certified Mail |
| 9314869904300113119327 | | 10/12/2023 | XTO HOLDINGS LLC | | 810 HOUSTON STREET | FORT WORTH | TX | 76102 | | Return Receipt - Electronic, Certified Mail |
| 9314869904300113119334 | ORRI | 10/12/2023 | GAP EXPLORATION, LTD. | | 1004 Collier Center Way, Suite 200 | Naples | FL | 34110 | Delivered | Return Receipt - Electronic, Certified Mail |
| 9314869904300113119341 | | 10/12/2023 | ASPEN ENERGY PARTNERS, LTD | | 1004 Collier Center Way, #200 | Naples | FL | 34110 | Delivered | Return Receipt - Electronic, Certified Mail |
| 9314869904300113119358 | RI | 10/12/2023 | Bureau of Land Management | | 620 E. Greene Street | Carlsbad | NM | 88220 | Delivered | Return Receipt - Electronic, Certified Mail |





Dear Covius Document Services:

The following is in response to your request for proof of delivery on your item with the tracking number: 9314 8699 0430 0113 1193 58.

Item Details

Status: Delivered to Agent for Final Delivery

Status Date / Time: October 16, 2023, 02:27 p.m.

Location: CARLSBAD, NM 88220

Postal Product: First-Class Mail®
Extra Services: Certified Mail™

Return Receipt Electronic

Recipient Name: Bureau of Land Management

Shipment Details

Weight: 5.0oz

Recipient Signature

Signature of Recipient: (Authorized Agent)

POSO 11 & NOTUR 19 CM

620 E GREENE ST, CARLSBAD,

Address of Recipient:

Note: Scanned image may reflect a different destination address due to Intended Recipient's delivery instructions on file.

Thank you for selecting the United States Postal Service® for your mailing needs. If you require additional assistance, please contact your local Post Office™ or a Postal representative at 1-800-222-1811.

Sincerely, United States Postal Service® 475 L'Enfant Plaza SW Washington, D.C. 20260-0004

Information in this section provided by Covius Document Services, LLC.



Dear Covius Document Services:

The following is in response to your request for proof of delivery on your item with the tracking number: 9314 8699 0430 0113 1193 41.

Item Details

Status: Delivered, Front Desk/Reception/Mail Room

Status Date / Time: October 16, 2023, 11:41 a.m.

Location:NAPLES, FL 34110Postal Product:First-Class Mail®Extra Services:Certified Mail™

Return Receipt Electronic

Recipient Name: ASPEN ENERGY PARTNERS LTD

Shipment Details

Weight: 3.0oz

Destination Delivery Address

Street Address: 1004 COLLIER CENTER WAY STE 200

City, State ZIP Code: NAPLES, FL 34110-8469

Recipient Signature

Signature of Recipient:

Address of Recipient:

Note: Scanned image may reflect a different destination address due to Intended Recipient's delivery instructions on file.

Thank you for selecting the United States Postal Service® for your mailing needs. If you require additional assistance, please contact your local Post Office™ or a Postal representative at 1-800-222-1811.

Sincerely, United States Postal Service® 475 L'Enfant Plaza SW Washington, D.C. 20260-0004

Information in this section provided by Covius Document Services, LLC.



Dear Covius Document Services:

The following is in response to your request for proof of delivery on your item with the tracking number: 9314 8699 0430 0113 1193 34.

Item Details

Status: Delivered, Front Desk/Reception/Mail Room

Status Date / Time: October 16, 2023, 11:41 a.m.

Location:NAPLES, FL 34110Postal Product:First-Class Mail®Extra Services:Certified Mail™

Return Receipt Electronic

Recipient Name: GAP EXPLORATION LTD

Shipment Details

Weight: 2.0oz

Destination Delivery Address

Street Address: 1004 COLLIER CENTER WAY STE 200

City, State ZIP Code: NAPLES, FL 34110-8469

Recipient Signature

Signature of Recipient:

Address of Recipient:

Note: Scanned image may reflect a different destination address due to Intended Recipient's delivery instructions on file.

Thank you for selecting the United States Postal Service® for your mailing needs. If you require additional assistance, please contact your local Post Office™ or a Postal representative at 1-800-222-1811.

Sincerely, United States Postal Service® 475 L'Enfant Plaza SW Washington, D.C. 20260-0004

Information in this section provided by Covius Document Services, LLC.



Dear Covius Document Services:

The following is in response to your request for proof of delivery on your item with the tracking number: 9314 8699 0430 0113 1192 97.

Item Details

Delivered, Left with Individual Status: Status Date / Time: October 16, 2023, 02:30 p.m.

Location: SPRING, TX 77381 **Postal Product:** First-Class Mail® **Extra Services:** Certified Mail™

Return Receipt Electronic

Recipient Name: PENNY MARIE PIEKARSKI

Shipment Details

Weight: 4.0oz

Destination Delivery Address

Street Address: 723 SADDLEWOOD CIR City, State ZIP Code: SPRING, TX 77381-1057

Recipient Signature

Piekarski Signature of Recipient:

Rekerski

フとろ

Address of Recipient: SALDIOWER

Note: Scanned image may reflect a different destination address due to Intended Recipient's delivery instructions on file.

Thank you for selecting the United States Postal Service® for your mailing needs. If you require additional assistance, please contact your local Post Office™ or a Postal representative at 1-800-222-1811.

Sincerely, United States Postal Service® 475 L'Enfant Plaza SW Washington, D.C. 20260-0004

Information in this section provided by Covius Document Services, LLC.



Dear Covius Document Services:

The following is in response to your request for proof of delivery on your item with the tracking number: **9314 8699 0430 0113 1192 80**.

Item Details

Status: Delivered, Front Desk/Reception/Mail Room

Status Date / Time: October 17, 2023, 11:13 a.m.

Location:SPRING, TX 77380Postal Product:First-Class Mail®Extra Services:Certified Mail™

Return Receipt Electronic

Recipient Name: AMERIPERMIAN HOLDINGS LLC

Shipment Details

Weight: 4.0oz

Destination Delivery Address

Street Address: 1733 WOODSTEAD CT **City, State ZIP Code:** SPRING, TX 77380-3401

Recipient Signature

Signature of Recipient:

Address of Recipient:

Note: Scanned image may reflect a different destination address due to Intended Recipient's delivery instructions on file.

Thank you for selecting the United States Postal Service® for your mailing needs. If you require additional assistance, please contact your local Post Office™ or a Postal representative at 1-800-222-1811.

Sincerely, United States Postal Service® 475 L'Enfant Plaza SW Washington, D.C. 20260-0004

Information in this section provided by Covius Document Services, LLC.



October 24, 2023

Dear Covius Document Services:

The following is in response to your request for proof of delivery on your item with the tracking number: 9314 8699 0430 0113 1192 66.

Item Details

Status: Delivered, Front Desk/Reception/Mail Room

Status Date / Time: October 23, 2023, 01:45 p.m.
Location: MOORESTOWN, NJ 08057

Postal Product: First-Class Mail®
Extra Services: Certified Mail™

Return Receipt Electronic

Recipient Name: ANN STOTT WIFE OF HARRY W STOTT

Shipment Details

Weight: 4.0oz

Destination Delivery Address

Street Address: 309 BRIDGEBORO RD

City, State ZIP Code: MOORESTOWN, NJ 08057-1419

Recipient Signature

Signature of Recipient:

Address of Recipient:

Note: Scanned image may reflect a different destination address due to Intended Recipient's delivery instructions on file.

Thank you for selecting the United States Postal Service® for your mailing needs. If you require additional assistance, please contact your local Post Office™ or a Postal representative at 1-800-222-1811.

Sincerely, United States Postal Service® 475 L'Enfant Plaza SW Washington, D.C. 20260-0004

Information in this section provided by Covius Document Services, LLC.



Dear Covius Document Services:

The following is in response to your request for proof of delivery on your item with the tracking number: 9314 8699 0430 0113 1192 28.

Item Details

Status: Delivered

Status Date / Time: October 16, 2023, 09:04 a.m.
Location: FORT WORTH, TX 76147

Postal Product: First-Class Mail® Extra Services: Certified Mail™

Return Receipt Electronic

Recipient Name: KANE RESOURCES LLC

Shipment Details

Weight: 4.0oz

Destination Delivery Address

Street Address: PO BOX 471096

City, State ZIP Code: FORT WORTH, TX 76147-1096

Recipient Signature

Signature of Recipient:

Address of Recipient:

Note: Scanned image may reflect a different destination address due to Intended Recipient's delivery instructions on file.

Thank you for selecting the United States Postal Service® for your mailing needs. If you require additional assistance, please contact your local Post Office™ or a Postal representative at 1-800-222-1811.

Sincerely, United States Postal Service® 475 L'Enfant Plaza SW Washington, D.C. 20260-0004

Information in this section provided by Covius Document Services, LLC.



Dear Covius Document Services:

The following is in response to your request for proof of delivery on your item with the tracking number: 9314 8699 0430 0113 1191 98.

Item Details

Status: Delivered, PO Box

Status Date / Time: October 16, 2023, 12:38 p.m.

Location:JENKS, OK 74037Postal Product:First-Class Mail®Extra Services:Certified Mail™

Return Receipt Electronic

Recipient Name: TAYBECS ROYALTIES LLC

Shipment Details

Weight: 4.0oz

Destination Delivery Address

Street Address: PO BOX 220

City, State ZIP Code: JENKS, OK 74037-0220

Recipient Signature

Signature of Recipient:

Dalvey 7. U. Bux 229

Address of Recipient:

Note: Scanned image may reflect a different destination address due to Intended Recipient's delivery instructions on file.

Thank you for selecting the United States Postal Service® for your mailing needs. If you require additional assistance, please contact your local Post Office™ or a Postal representative at 1-800-222-1811.

Sincerely, United States Postal Service® 475 L'Enfant Plaza SW Washington, D.C. 20260-0004

Information in this section provided by Covius Document Services, LLC.



October 23, 2023

Dear Covius Document Services:

The following is in response to your request for proof of delivery on your item with the tracking number: 9314 8699 0430 0113 1191 67.

Item Details

Status: Delivered, Individual Picked Up at Post Office

Status Date / Time: October 20, 2023, 09:52 a.m.
Location: SALT LAKE CITY, UT 84199

Postal Product: First-Class Mail®
Extra Services: Certified Mail™

Return Receipt Electronic

Recipient Name: ESTATE OF DEAN W ROWELL

Shipment Details

Weight: 4.0oz

Recipient Signature

Signature of Recipient:

Krystle Nelson

PO BOX 27156

Address of Recipient:

SALT LAKE CITY, UT 84127-0156

Note: Scanned image may reflect a different destination address due to Intended Recipient's delivery instructions on file.

Thank you for selecting the United States Postal Service® for your mailing needs. If you require additional assistance, please contact your local Post Office™ or a Postal representative at 1-800-222-1811.

Sincerely, United States Postal Service® 475 L'Enfant Plaza SW Washington, D.C. 20260-0004

Information in this section provided by Covius Document Services, LLC.



Dear Covius Document Services:

The following is in response to your request for proof of delivery on your item with the tracking number: **9314 8699 0430 0113 1191 29**.

Item Details

Status:Delivered, Left with IndividualStatus Date / Time:October 17, 2023, 10:19 a.m.Location:HIGH RIDGE, MO 63049

Postal Product: First-Class Mail®
Extra Services: Certified Mail™

Return Receipt Electronic

Recipient Name: Howard Morris Kirkpatrick II

Shipment Details

Weight: 4.0oz

Destination Delivery Address

Street Address: 2109 TERRA LN

City, State ZIP Code: HIGH RIDGE, MO 63049-1828

Recipient Signature

Signature of Recipient:

Address of Recipient:

Note: Scanned image may reflect a different destination address due to Intended Recipient's delivery instructions on file.

Thank you for selecting the United States Postal Service® for your mailing needs. If you require additional assistance, please contact your local Post Office™ or a Postal representative at 1-800-222-1811.

n Kickpatrick

Sincerely, United States Postal Service® 475 L'Enfant Plaza SW Washington, D.C. 20260-0004

Information in this section provided by Covius Document Services, LLC.



Dear Covius Document Services:

The following is in response to your request for proof of delivery on your item with the tracking number: **9314 8699 0430 0113 1190 99**.

Item Details

Status:Delivered, Left with IndividualStatus Date / Time:October 16, 2023, 10:26 a.m.Location:LONG BEACH, CA 90806

Postal Product: First-Class Mail®
Extra Services: Certified Mail™

Return Receipt Electronic

Recipient Name: ESTATE OF HOWARD MORRIS KIRKPATRICK SR

Shipment Details

Weight: 4.0oz

Destination Delivery Address

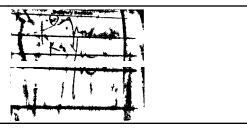
Street Address: 2131 PACIFIC AVE

City, State ZIP Code: LONG BEACH, CA 90806-4513

Recipient Signature

Signature of Recipient:

Address of Recipient:



Note: Scanned image may reflect a different destination address due to Intended Recipient's delivery instructions on file.

Thank you for selecting the United States Postal Service® for your mailing needs. If you require additional assistance, please contact your local Post Office™ or a Postal representative at 1-800-222-1811.

Sincerely, United States Postal Service® 475 L'Enfant Plaza SW Washington, D.C. 20260-0004

Information in this section provided by Covius Document Services, LLC.



Dear Covius Document Services:

The following is in response to your request for proof of delivery on your item with the tracking number: 9314 8699 0430 0113 1190 82.

Item Details

Status:Delivered, Left with IndividualStatus Date / Time:October 16, 2023, 10:26 a.m.Location:LONG BEACH, CA 90806

Postal Product: First-Class Mail®
Extra Services: Certified Mail™

Return Receipt Electronic

Recipient Name: ESTATE OF HAZEL W BROOKS KIRKPATRICK

Shipment Details

Weight: 4.0oz

Destination Delivery Address


Street Address: 2131 PACIFIC AVE

City, State ZIP Code: LONG BEACH, CA 90806-4513

Recipient Signature

Signature of Recipient:

Address of Recipient:



Note: Scanned image may reflect a different destination address due to Intended Recipient's delivery instructions on file.

Thank you for selecting the United States Postal Service® for your mailing needs. If you require additional assistance, please contact your local Post Office™ or a Postal representative at 1-800-222-1811.

Sincerely, United States Postal Service® 475 L'Enfant Plaza SW Washington, D.C. 20260-0004

Information in this section provided by Covius Document Services, LLC.



Dear Covius Document Services:

The following is in response to your request for proof of delivery on your item with the tracking number: 9314 8699 0430 0113 1190 51.

Item Details

Status: Delivered

Status Date / Time: October 19, 2023, 12:52 p.m.

Location: MIDLAND, TX 79705 **Postal Product:** First-Class Mail®

Extra Services: Certified Mail™

Return Receipt Electronic

Recipient Name: G4 RESOURCES LP


Shipment Details

Weight: 3.0oz

Recipient Signature

Signature of Recipient:

Address of Recipient:



Note: Scanned image may reflect a different destination address due to Intended Recipient's delivery instructions on file.

Thank you for selecting the United States Postal Service® for your mailing needs. If you require additional assistance, please contact your local Post Office™ or a Postal representative at 1-800-222-1811.

Sincerely, United States Postal Service® 475 L'Enfant Plaza SW Washington, D.C. 20260-0004

Information in this section provided by Covius Document Services, LLC.



Dear Covius Document Services:

The following is in response to your request for proof of delivery on your item with the tracking number: **9314 8699 0430 0113 1190 37**.

Item Details

Status: Delivered, Left with Individual Status Date / Time: October 18, 2023, 10:36 a.m.

Location: MIDLAND, TX 79706 **Postal Product:** First-Class Mail®

Extra Services: Certified Mail™

Return Receipt Electronic

Recipient Name: MAGNUM HUNTER PRODUCTION INC co CIMAREX

ENER

Shipment Details

Weight: 5.0oz

Recipient Signature

Signature of Recipient:

Address of Recipient:

Note: Scanned image may reflect a different destination address due to Intended Recipient's delivery instructions on file.

Thank you for selecting the United States Postal Service® for your mailing needs. If you require additional assistance, please contact your local Post Office™ or a Postal representative at 1-800-222-1811.

Sincerely, United States Postal Service® 475 L'Enfant Plaza SW Washington, D.C. 20260-0004

Information in this section provided by Covius Document Services, LLC.



Dear Covius Document Services:

The following is in response to your request for proof of delivery on your item with the tracking number: **9314 8699 0430 0113 1190 20**.

Item Details

Status: Delivered, Left with Individual Status Date / Time: October 17, 2023, 10:05 a.m.

Location: MIDLAND, TX 79706 **Postal Product:** First-Class Mail®

Certified Mail™

Return Receipt Electronic
Recipient Name: CHEVRON USA INC

Shipment Details

Extra Services:

Weight: 3.0oz

Destination Delivery Address

Street Address: 6301 DEAUVILLE

City, State ZIP Code: MIDLAND, TX 79706-2964

Recipient Signature

Signature of Recipient:

Address of Recipient:

Note: Scanned image may reflect a different destination address due to Intended Recipient's delivery instructions on file.

Thank you for selecting the United States Postal Service® for your mailing needs. If you require additional assistance, please contact your local Post Office™ or a Postal representative at 1-800-222-1811.

Sincerely, United States Postal Service® 475 L'Enfant Plaza SW Washington, D.C. 20260-0004

Information in this section provided by Covius Document Services, LLC.



Dear Covius Document Services:

The following is in response to your request for proof of delivery on your item with the tracking number: 9314 8699 0430 0113 1190 13.

Item Details

Status: Delivered, Individual Picked Up at Post Office

Status Date / Time: October 26, 2023, 04:13 p.m. Location: KNIGHTDALE, NC 27545

Postal Product: First-Class Mail®
Extra Services: Certified Mail™

Return Receipt Electronic

Recipient Name: WINNIE HELEN HAYES

Shipment Details

Weight: 5.0oz

Destination Delivery Address

Street Address: 107 JADE CIR

City, State ZIP Code: KNIGHTDALE, NC 27545-7252

Recipient Signature

Signature of Recipient:

ART HAYES

107 JADE CIR

Address of Recipient:

Note: Scanned image may reflect a different destination address due to Intended Recipient's delivery instructions on file.

Thank you for selecting the United States Postal Service® for your mailing needs. If you require additional assistance, please contact your local Post Office™ or a Postal representative at 1-800-222-1811.

Sincerely, United States Postal Service® 475 L'Enfant Plaza SW Washington, D.C. 20260-0004

Information in this section provided by Covius Document Services, LLC.



Dear Covius Document Services:

The following is in response to your request for proof of delivery on your item with the tracking number: **9314 8699 0430 0113 1190 06**.

Item Details

Status: Delivered

Status Date / Time: October 16, 2023, 12:20 p.m.

Location: MIDLAND, TX 79705 **Postal Product:** First-Class Mail®

Extra Services: Certified Mail™

Return Receipt Electronic

Recipient Name: CRM 2018 LP


Shipment Details

Weight: 5.0oz

Recipient Signature

Signature of Recipient:

Address of Recipient:



Note: Scanned image may reflect a different destination address due to Intended Recipient's delivery instructions on file.

Thank you for selecting the United States Postal Service® for your mailing needs. If you require additional assistance, please contact your local Post Office™ or a Postal representative at 1-800-222-1811.

Sincerely, United States Postal Service® 475 L'Enfant Plaza SW Washington, D.C. 20260-0004

Information in this section provided by Covius Document Services, LLC.



Dear Covius Document Services:

The following is in response to your request for proof of delivery on your item with the tracking number: **9314 8699 0430 0113 1189 86**.

Item Details

Status: Delivered, Left with Individual Status Date / Time: October 16, 2023, 12:57 p.m.

Location:MIDLAND, TX 79701Postal Product:First-Class Mail®Extra Services:Certified Mail™

Return Receipt Electronic

Recipient Name: COLGATE ROYALTIES LP

Shipment Details

Weight: 5.0oz

Destination Delivery Address

Street Address: 300 N MARIENFELD ST STE 1000

City, State ZIP Code: MIDLAND, TX 79701-4688

Recipient Signature

Signature of Recipient:

Address of Recipient:

Note: Scanned image may reflect a different destination address due to Intended Recipient's delivery instructions on file.

Thank you for selecting the United States Postal Service® for your mailing needs. If you require additional assistance, please contact your local Post Office™ or a Postal representative at 1-800-222-1811.

Sincerely, United States Postal Service® 475 L'Enfant Plaza SW Washington, D.C. 20260-0004

Information in this section provided by Covius Document Services, LLC.



Dear Covius Document Services:

The following is in response to your request for proof of delivery on your item with the tracking number: 9314 8699 0430 0113 1189 62.

Item Details

Status: Delivered, Individual Picked Up at Post Office

Status Date / Time: October 17, 2023, 12:02 p.m.

Location:ALTO, NM 88312Postal Product:First-Class Mail®Extra Services:Certified Mail™

Return Receipt Electronic

Recipient Name: WILLIAM EDWARD STEINMANN JR PATRICIA ANNE

STEI

Shipment Details

Weight: 5.0oz

Destination Delivery Address

Street Address: 286 LINCOLN HILLS DR
City, State ZIP Code: ALTO, NM 88312-8137

Recipient Signature

Signature of Recipient:

7. STAIN MANY
286 LINCOLN HILLS DR

Address of Recipient:

Note: Scanned image may reflect a different destination address due to Intended Recipient's delivery instructions on file.

Thank you for selecting the United States Postal Service® for your mailing needs. If you require additional assistance, please contact your local Post Office™ or a Postal representative at 1-800-222-1811.

Sincerely, United States Postal Service® 475 L'Enfant Plaza SW Washington, D.C. 20260-0004

Information in this section provided by Covius Document Services, LLC.



Dear Covius Document Services:

The following is in response to your request for proof of delivery on your item with the tracking number: **9314 8699 0430 0113 1189 55**.

Item Details

Status: Delivered, Left with Individual

Status Date / Time: October 19, 2023, 12:53 p.m.
Location: MULBERRY, TN 37359

Postal Product: First-Class Mail®
Extra Services: Certified Mail™

Return Receipt Electronic

Recipient Name: SUDIE MARIE ADAMS

Shipment Details

Weight: 5.0oz

Destination Delivery Address

Street Address: 2351 WET PRONG RD

City, State ZIP Code: MULBERRY, TN 37359-5850

Recipient Signature

Signature of Recipient:

Suno Adams

Swen ag mo

2351 WET PRONG RD, MULBERRY, TN 37359

Address of Recipient:

Note: Scanned image may reflect a different destination address due to Intended Recipient's delivery instructions on file.

Thank you for selecting the United States Postal Service® for your mailing needs. If you require additional assistance, please contact your local Post Office™ or a Postal representative at 1-800-222-1811.

Sincerely, United States Postal Service® 475 L'Enfant Plaza SW Washington, D.C. 20260-0004

Information in this section provided by Covius Document Services, LLC.



Dear Covius Document Services:

The following is in response to your request for proof of delivery on your item with the tracking number: 9314 8699 0430 0113 1189 48.

Item Details

Status: Delivered, Individual Picked Up at Post Office

Status Date / Time: October 17, 2023, 10:31 a.m.

Location: ROSWELL, NM 88201

Postal Product: First-Class Mail®
Extra Services: Certified Mail™

Return Receipt Electronic

Recipient Name: ROLLA R HINKLE III

Shipment Details

Weight: 5.0oz

Recipient Signature

Signature of Recipient:

PO BOX 2292

Address of Recipient:

ROSWELL, NM 88202-2292

Note: Scanned image may reflect a different destination address due to Intended Recipient's delivery instructions on file.

Thank you for selecting the United States Postal Service® for your mailing needs. If you require additional assistance, please contact your local Post Office™ or a Postal representative at 1-800-222-1811.

Sincerely, United States Postal Service® 475 L'Enfant Plaza SW Washington, D.C. 20260-0004

Information in this section provided by Covius Document Services, LLC.



Dear Covius Document Services:

The following is in response to your request for proof of delivery on your item with the tracking number: 9314 8699 0430 0113 1189 31.

Item Details

Status:Delivered, Left with IndividualStatus Date / Time:October 17, 2023, 01:24 p.m.Location:PLAINVIEW, MN 55964

Postal Product: First-Class Mail®
Extra Services: Certified Mail™

Return Receipt Electronic

Recipient Name: GENE EDWARD TROWBRIDGE III AKA TREY

TROWBRIDGE

Shipment Details

Weight: 5.0oz

Destination Delivery Address

Street Address: 50000 215TH AVE

City, State ZIP Code: PLAINVIEW, MN 55964-1902

Recipient Signature

Signature of Recipient:

) <u>\</u>

Address of Recipient:

110

Note: Scanned image may reflect a different destination address due to Intended Recipient's delivery instructions on file.

Thank you for selecting the United States Postal Service® for your mailing needs. If you require additional assistance, please contact your local Post Office™ or a Postal representative at 1-800-222-1811.

Sincerely, United States Postal Service® 475 L'Enfant Plaza SW Washington, D.C. 20260-0004

Information in this section provided by Covius Document Services, LLC.



Dear Covius Document Services:

The following is in response to your request for proof of delivery on your item with the tracking number: 9314 8699 0430 0113 1189 17.

Item Details

Status: Delivered, Left with Individual Status Date / Time: October 17, 2023, 01:55 p.m.

Location: ARTESIA, NM 88210

Postal Product: First-Class Mail® Extra Services: Certified Mail™

Return Receipt Electronic

Recipient Name: ROBERTA MCCAW

Shipment Details

Weight: 5.0oz

Destination Delivery Address

Street Address: 202 CROSSBOW RD

City, State ZIP Code: ARTESIA, NM 88210-9506

Recipient Signature

Signature of Recipient:

Address of Recipient:

Note: Scanned image may reflect a different destination address due to Intended Recipient's delivery instructions on file.

Thank you for selecting the United States Postal Service® for your mailing needs. If you require additional assistance, please contact your local Post Office™ or a Postal representative at 1-800-222-1811.

Sincerely, United States Postal Service® 475 L'Enfant Plaza SW Washington, D.C. 20260-0004

Information in this section provided by Covius Document Services, LLC.



Dear Covius Document Services:

The following is in response to your request for proof of delivery on your item with the tracking number: **9314 8699 0430 0113 1189 00**.

Item Details

Status: Delivered

Status Date / Time: October 16, 2023, 11:56 a.m.
Location: FORT WORTH, TX 76109

Postal Product: First-Class Mail®
Extra Services: Certified Mail™

Return Receipt Electronic

Recipient Name: ARD OIL LTD

Shipment Details

Weight: 5.0oz

Recipient Signature

Signature of Recipient:

Address of Recipient:

State
Bunie States

Note: Scanned image may reflect a different destination address due to Intended Recipient's delivery instructions on file.

Thank you for selecting the United States Postal Service® for your mailing needs. If you require additional assistance, please contact your local Post Office™ or a Postal representative at 1-800-222-1811.

Sincerely, United States Postal Service® 475 L'Enfant Plaza SW Washington, D.C. 20260-0004

Information in this section provided by Covius Document Services, LLC.



Dear Covius Document Services:

The following is in response to your request for proof of delivery on your item with the tracking number: **9314 8699 0430 0113 1188 94**.

Item Details Status: Delivered, Front Desk/Reception/Mail Room Status Date / Time: October 16, 2023, 01:33 p.m. Location: FORT WORTH, TX 76102 **Postal Product:** First-Class Mail® **Extra Services:** Certified Mail™ Return Receipt Electronic **Recipient Name:** HUDSON NEW MEXICO MIN TRUST Shipment Details Weight: 5.0oz **Destination Delivery Address Street Address:** 616 TEXAS ST City, State ZIP Code: FORT WORTH, TX 76102-4612 Recipient Signature Signature of Recipient:

Note: Scanned image may reflect a different destination address due to Intended Recipient's delivery instructions on file.

Thank you for selecting the United States Postal Service® for your mailing needs. If you require additional assistance, please contact your local Post Office™ or a Postal representative at 1-800-222-1811.

Sincerely, United States Postal Service® 475 L'Enfant Plaza SW Washington, D.C. 20260-0004

Address of Recipient:

Information in this section provided by Covius Document Services, LLC.



Dear Covius Document Services:

The following is in response to your request for proof of delivery on your item with the tracking number: **9314 8699 0430 0113 1188 70**.

Item Details

Status: Delivered, Left with Individual Status Date / Time: October 17, 2023, 01:55 p.m.

Location: ARTESIA, NM 88210 **Postal Product:** First-Class Mail®

Extra Services: First-Class Mail™

Certified Mail™

Return Receipt Electronic

Recipient Name: NORBERT M MCCAW

Shipment Details

Weight: 5.0oz

Destination Delivery Address

Street Address: 202 CROSSBOW RD

City, State ZIP Code: ARTESIA, NM 88210-9506

Recipient Signature

Signature of Recipient:

Address of Recipient:

Note: Scanned image may reflect a different destination address due to Intended Recipient's delivery instructions on file.

Thank you for selecting the United States Postal Service® for your mailing needs. If you require additional assistance, please contact your local Post Office™ or a Postal representative at 1-800-222-1811.

Sincerely, United States Postal Service® 475 L'Enfant Plaza SW Washington, D.C. 20260-0004

Information in this section provided by Covius Document Services, LLC.



Dear Covius Document Services:

The following is in response to your request for proof of delivery on your item with the tracking number: **9314 8699 0430 0113 1188 63**.

Item Details

Status: Delivered

Status Date / Time: October 19, 2023, 10:34 a.m.
Location: SOLANA BEACH, CA 92075

Postal Product: First-Class Mail®
Extra Services: Certified Mail™

Return Receipt Electronic

Recipient Name: PATRICIA BOYLE YOUNG

Shipment Details


Weight: 5.0oz

Destination Delivery Address

Street Address: PO BOX 1639

City, State ZIP Code: SOLANA BEACH, CA 92075-7639

Recipient Signature



Note: Scanned image may reflect a different destination address due to Intended Recipient's delivery instructions on file.

Thank you for selecting the United States Postal Service® for your mailing needs. If you require additional assistance, please contact your local Post Office™ or a Postal representative at 1-800-222-1811.

Sincerely, United States Postal Service® 475 L'Enfant Plaza SW Washington, D.C. 20260-0004

Information in this section provided by Covius Document Services, LLC.



Dear Covius Document Services:

The following is in response to your request for proof of delivery on your item with the tracking number: **9314 8699 0430 0113 1188 25**.

Item Details

Status: Delivered to Agent for Final Delivery

Status Date / Time: October 17, 2023, 12:50 p.m.
Location: ROCHESTER, MN 55904

Postal Product: First-Class Mail®
Extra Services: Certified Mail™

Return Receipt Electronic

Recipient Name: BRITT TROWBRIDGE


Shipment Details

Weight: 5.0oz

Recipient Signature

Signature of Recipient: (Authorized Agent)

Address of Recipient:



Note: Scanned image may reflect a different destination address due to Intended Recipient's delivery instructions on file.

Thank you for selecting the United States Postal Service® for your mailing needs. If you require additional assistance, please contact your local Post Office™ or a Postal representative at 1-800-222-1811.

Sincerely, United States Postal Service® 475 L'Enfant Plaza SW Washington, D.C. 20260-0004

Information in this section provided by Covius Document Services, LLC.



Dear Covius Document Services:

The following is in response to your request for proof of delivery on your item with the tracking number: 9314 8699 0430 0113 1188 01.

Item Details

Status: Delivered, Individual Picked Up at Post Office

Status Date / Time: October 17, 2023, 11:59 a.m.

Location:STORY, WY 82842Postal Product:First-Class Mail®Extra Services:Certified Mail™

Return Receipt Electronic

Recipient Name: ANN T TOLLEFSON REV LVG TRUST DTD JUNE 7 2006

ΑN

Shipment Details

Weight: 5.0oz

Destination Delivery Address

Street Address: PO BOX 639

City, State ZIP Code: STORY, WY 82842-0639

Recipient Signature

Signature of Recipient:

Ann Tollation

PO BOX 639

Address of Recipient: STORY, WY 82842-0638

Note: Scanned image may reflect a different destination address due to Intended Recipient's delivery instructions on file.

Thank you for selecting the United States Postal Service® for your mailing needs. If you require additional assistance, please contact your local Post Office™ or a Postal representative at 1-800-222-1811.

Sincerely, United States Postal Service® 475 L'Enfant Plaza SW Washington, D.C. 20260-0004

Information in this section provided by Covius Document Services, LLC.



Dear Covius Document Services:

The following is in response to your request for proof of delivery on your item with the tracking number: 9314 8699 0430 0113 1187 71.

Item Details

Status: Delivered, Front Desk/Reception/Mail Room

Status Date / Time: October 18, 2023, 11:17 a.m.

Location:MIDLAND, TX 79701Postal Product:First-Class Mail®Extra Services:Certified Mail™

Return Receipt Electronic

Recipient Name: REDFERN ENTERPRISES INC

Shipment Details

Weight: 5.0oz

Recipient Signature

Signature of Recipient:

Address of Recipient:

~

Note: Scanned image may reflect a different destination address due to Intended Recipient's delivery instructions on file.

Thank you for selecting the United States Postal Service® for your mailing needs. If you require additional assistance, please contact your local Post Office™ or a Postal representative at 1-800-222-1811.

Sincerely, United States Postal Service® 475 L'Enfant Plaza SW Washington, D.C. 20260-0004

Information in this section provided by Covius Document Services, LLC.



Dear Covius Document Services:

The following is in response to your request for proof of delivery on your item with the tracking number: 9314 8699 0430 0113 1187 64.

Item Details Status: Delivered, Front Desk/Reception/Mail Room Status Date / Time: October 16, 2023, 01:33 p.m. Location: FORT WORTH, TX 76102 **Postal Product:** First-Class Mail® **Extra Services:** Certified Mail™ Return Receipt Electronic **Recipient Name:** JAVELINA PARTNERS Shipment Details Weight: 5.0oz **Destination Delivery Address Street Address:** 616 TEXAS ST City, State ZIP Code: FORT WORTH, TX 76102-4612 Recipient Signature

Signature of Recipient:

Address of Recipient:

Note: Scanned image may reflect a different destination address due to Intended Recipient's delivery instructions on file.

Thank you for selecting the United States Postal Service® for your mailing needs. If you require additional assistance, please contact your local Post Office™ or a Postal representative at 1-800-222-1811.

Sincerely, United States Postal Service® 475 L'Enfant Plaza SW Washington, D.C. 20260-0004

Information in this section provided by Covius Document Services, LLC.



Dear Covius Document Services:

The following is in response to your request for proof of delivery on your item with the tracking number: **9314 8699 0430 0113 1187 40**.

Item Details

Status: Delivered

Status Date / Time: October 18, 2023, 09:30 a.m.

Location: RICHMOND, TX 77469

Postal Product: First-Class Mail®
Extra Services: Certified Mail™

Return Receipt Electronic

Recipient Name: SIEB RESOURCES

Shipment Details

Weight: 5.0oz

Recipient Signature

Signature of Recipient:

Jones PSicherthal

Address of Recipient:

Note: Scanned image may reflect a different destination address due to Intended Recipient's delivery instructions on file.

Thank you for selecting the United States Postal Service® for your mailing needs. If you require additional assistance, please contact your local Post Office™ or a Postal representative at 1-800-222-1811.

Sincerely, United States Postal Service® 475 L'Enfant Plaza SW Washington, D.C. 20260-0004

Information in this section provided by Covius Document Services, LLC.



Dear Covius Document Services:

The following is in response to your request for proof of delivery on your item with the tracking number: 9314 8699 0430 0113 1187 33.

Item Details

Status: Delivered

Status Date / Time: October 19, 2023, 09:36 a.m.
Location: FORT WORTH, TX 76116

Postal Product: First-Class Mail®
Extra Services: Certified Mail™

Return Receipt Electronic

Recipient Name: DAVOIL INC

Shipment Details

Weight: 5.0oz

Recipient Signature

Signature of Recipient:

Address of Recipient:

Symbol S. Cally ward

Address S. Cally ward

Note: Scanned image may reflect a different destination address due to Intended Recipient's delivery instructions on file.

Thank you for selecting the United States Postal Service® for your mailing needs. If you require additional assistance, please contact your local Post Office™ or a Postal representative at 1-800-222-1811.

Sincerely, United States Postal Service® 475 L'Enfant Plaza SW Washington, D.C. 20260-0004

Information in this section provided by Covius Document Services, LLC.



Dear Covius Document Services:

The following is in response to your request for proof of delivery on your item with the tracking number: 9314 8699 0430 0113 1187 26.

Item Details Status: Delivered, Front Desk/Reception/Mail Room Status Date / Time: October 16, 2023, 01:33 p.m. Location: FORT WORTH, TX 76102 **Postal Product:** First-Class Mail® **Extra Services:** Certified Mail™ Return Receipt Electronic **Recipient Name: ZORRO PARTNERS LTD** Shipment Details Weight: 5.0oz **Destination Delivery Address Street Address:** 616 TEXAS ST City, State ZIP Code: FORT WORTH, TX 76102-4612 Recipient Signature Signature of Recipient:

Note: Scanned image may reflect a different destination address due to Intended Recipient's delivery instructions on file.

Thank you for selecting the United States Postal Service® for your mailing needs. If you require additional assistance, please contact your local Post Office™ or a Postal representative at 1-800-222-1811.

Sincerely, United States Postal Service® 475 L'Enfant Plaza SW Washington, D.C. 20260-0004

Address of Recipient:

Information in this section provided by Covius Document Services, LLC.



Dear Covius Document Services:

The following is in response to your request for proof of delivery on your item with the tracking number: 9314 8699 0430 0113 1187 19.

Item Details

Status: Delivered, Front Desk/Reception/Mail Room

Status Date / Time: October 19, 2023, 11:01 a.m.

Location:MIDLAND, TX 79701Postal Product:First-Class Mail®Extra Services:Certified Mail™

Return Receipt Electronic

Recipient Name: GW HOLDINGS INC

Shipment Details

Weight: 5.0oz

Recipient Signature

Signature of Recipient:

Address of Recipient:

11.59 552 2745

Note: Scanned image may reflect a different destination address due to Intended Recipient's delivery instructions on file.

Thank you for selecting the United States Postal Service® for your mailing needs. If you require additional assistance, please contact your local Post Office™ or a Postal representative at 1-800-222-1811.

Sincerely, United States Postal Service® 475 L'Enfant Plaza SW Washington, D.C. 20260-0004

Information in this section provided by Covius Document Services, LLC.



Dear Covius Document Services:

The following is in response to your request for proof of delivery on your item with the tracking number: **9314 8699 0430 0113 1187 02**.

Item Details

Status: Delivered, Individual Picked Up at Post Office

Status Date / Time: October 17, 2023, 10:35 a.m.

Location:TULSA, OK 74103Postal Product:First-Class Mail®Extra Services:Certified Mail™

Return Receipt Electronic

Recipient Name: CLAREMONT CORPORATION

Shipment Details

Weight: 5.0oz

Recipient Signature

Signature of Recipient:

W. miller

Address of Recipient:

3166

Note: Scanned image may reflect a different destination address due to Intended Recipient's delivery instructions on file.

Thank you for selecting the United States Postal Service® for your mailing needs. If you require additional assistance, please contact your local Post Office™ or a Postal representative at 1-800-222-1811.

Sincerely, United States Postal Service® 475 L'Enfant Plaza SW Washington, D.C. 20260-0004

Information in this section provided by Covius Document Services, LLC.

Carlsbad Current Argus.

Affidavit of Publication Ad # 0005845911 This is not an invoice

ABADIE SCHILL P.C. 555 RIVERGATE # B 4-180

DURANGO, CO 81301-7485

I, a legal clerk of the Carlsbad Current Argus, a newspaper published daily at the City of Carlsbad, in said county of Eddy, state of New Mexico and of general paid circulation in said county; that the same is a duly qualified newspaper under the laws of the State wherein legal notices and advertisements may be published; that the printed notice attached hereto was published in the regular and entire edition of said newspaper and not in supplement thereof in editions dated as follows:

10/18/2023

Subscribed and sworn before me this October 18,

State of WI, County of Brown NOTARY PUBLIC

My commission expires

KATHLEEN ALLEN Notary Public State of Wisconsin

Ad # 0005845911 PO #: # of Affidavits1

This is not an invoice

CASE No. 23910: Notice -- to all parties and persons having any right, title, interest or claim in this case, including owners of working interest, overriding royalty interest, and record title, among others, whether such parties or persons are listed herein or not, as well as notice to all known and unknown heirs, devisees, assigns and successors of such affected parties and persons, which based on reasonable diligence include CLAREMONT CORPORATION; GW HOLDINGS INC GREAT WESTERN DRILLING LTD DBA GREAT WESTERN DRILLING COMPANY; ZORRO PARTNERS LTD; DAVOIL INC; SIEB RESOURCES; SABINAL ENERGY DELETING LCD DBA GREAT WESTERN DRILLING COMPANY; ZORRO PARTNERS LTD; DAVOIL INC; SIEB RESOURCES; SABINAL ENERGY LLC DBA SABINAL ENERGY OPERATING LLC; JAVELINA PARTNERS; REDFERN ENTERPRISES INC; ONRR ROYALTY MANAGEMENT PROGRAM; ANN T TOLLEFSON REV LVG TRUST DTD JUNE 7 2006 ANN TOLLEFSON TRUSTEE; JOHN W GATES LLC; BRITT TROWBRIDGE; PENASCO PETROLEUM LLC; TYLER TROWBRIDGE; TOMAHAWK I, LLC; PATRICIA BOYLE YOUNG; NORBERT M MCCAW; BETH TROWBRIDGE CRAIG; HUDSON NEW MEXICO MIN TRUST; ARD OIL LTD; ROBERTA MCCAW; TER-MACK LP; GENE EDWARD TROWBRIDGE III AKA TREY TROWBRIDGE; ROLLA R HINKLE III; SUDIE MARIE ADAMS; WILLIAM EDWARD STEINMANN JR & PATRICIA ANNE STEINMANN JOINT TENANTS; ESTATE OF GWENDOLYN P RUTLEDGE ALEXIS A SCOTT PERSONAL REP; COLGATE ROYALTIES LP; RONALD L MARCUM & SYLVIA G MARCUM; CRM 2018 LP; WINNIE HELEN HAYES; MAGNUM HUNTER PRODUCTION INC., C/O CIMAREX ENERGY CO.; ESTATE OF HAZEL W. BROOKS KIRKPATRICK; ESTATE OF HOWARD MORRIS KIRKPATRICK, II; ESTATE OF JAMES MARK KIRKPATRICK; CHESAPEAKE EXPLORATION, LLC; JANET LEWIS; ESTATE OF DEAN W. ROWELL; SILVERADO OIL & GAS, LLP; STARRETT ROYALTY, LLC; TAYBECS ROYALTIES, LLC; KANE RESOURCES, LLC; MASON OAKS ENREGY HOLDINGS, LLC; KANE RESOURCES, LLC; MASON OAKS ENREGY HOLDINGS, LC; FENNY MARIE PIEKARSKI; C. EUGENE CORRIHER; LIBERTY OIL AND GAS CORPORATION; ASPEN ENERGY PARTNERS, LID and GAP EXPLORATION, LTD. -- of Devon Energy Production Company, L.P,'s application for approval of a However, under current Division policies, the hearing will be conducted remotely online. For information about remote access and the status of the case, you can visit the Division's website at: https://www.emnrd.nm.gov/ocd/hearing-info/ or call (505) 476-3441. Devon Energy Production Company, L.P., at 333 W. Sheridan Ave, Oklahoma City, OK 73102, seeks an order from the Division pooling all uncommitted mineral interests in the Wolfcamp formation, designated as an oil pool, underlying a standard 960-acre, more or less, spacing and proration unit comprised of the S/2 of Sections 1, 2 and 3, Township 21 South, Range 27 East, NMPM, Eddy County, New Mexico. Sections 1, 2, and 3 are irregular sections containing correction lots. Said horizontal spacing unit is to be dedicated to the Burton Flat 3-1 Fed State Com 624H Well, an oil well, to be horizontally drilled from a surface location in the NW/4 SW/4 (Unit 1) of Section 1; the Burton Flat 3-1 Fed State Com 626H Well, an oil well, to be horizontally drilled from a surface location in the SW/4 SW/4 (Unit M) of Section 3 to a bottom hole location in the SE/4 SE/4 (Unit P) of Section 1; and the Burton Flat 3-1 Fed State Com 826H Well, an oil well, to be horizontally drilled from a surface location in the SE/4 SE/4 (Unit P) of Section 1; and the Burton Flat 3-1 Fed State Com 826H Well, an oil well, to be horizontally drilled from a bottom hole location in the SE/4 SE/4 (Unit P) of Section 1. The 626H Well is a proximity well, and proximity tracts will be utilized. The 626H well is a proximity well, and proximity tracts will be utilized. The 626H well swill be orthodox, and the take points and completed intervals will comply with the setback requirements under the statewide Rules; however, the 624H Well will be unorthodox in its location, and Devon will seek administrative approval for the non standard location. Also to be considered will be the cost of drilling the statewide Rules; however, the 624H Well will be unorthodox in its location, and Devon will seek administrative approval for the non)standard location. Also to be considered will be the cost of drilling and completing the wells and the allocation of the costs thereof; actual operating costs and charges for supervision; the designation of the Applicant as Operator of the wells and unit; and a 200% charge for the risk involved in drilling and completing the wells. The wells and lands are located approximately 7 miles northeast of Carlsbad, New Mexico. New Mexico. 10/18/23 Current Argus #5845911