STATE OF NEW MEXICO ENERGY, MINERALS AND NATURAL RESOURCES DEPARTMENT OIL CONSERVATION DIVISION

APPLICATION OF DEVON ENERGY PRODUCTION COMPANY, L.P., FOR COMPULSORY POOLING, EDDY COUNTY, NEW MEXICO

Case No. 23910

NOTICE OF FILING EXHIBIT 6: SECOND AMENDED HEARING PACKET

Devon Energy Production Company, L.P., ("Devon") through its undersigned attorneys, hereby submits for filing with the Oil Conservation Division the Second Amended Hearing Packet for the above-referenced case, attached hereto as Exhibit 6. In this Second Amended Hearing Packet, Devon has provided an Amended Compulsory Pooling Checklist in which it has listed the "Formation Names(s) or Vertical Extent" and "Pooling this Vertical Extent" as Upper Wolfcamp Formation in said Checklist.

Respectfully submitted,

ABADIE & SCHILL, PC

/s/ Darin C. Savage Darin C. Savage

Andrew D. Schill William E. Zimsky 214 McKenzie Street Santa Fe, New Mexico 87501 Telephone: 970.385.4401 Facsimile: 970.385.4901 darin@abadieschill.com andrew@abadieschill.com bill@abadieschill.com

Attorneys for Devon Energy Production Company, L.P.

CERTIFICATE OF SERVICE

I hereby certify that a true and correct copy of the foregoing was filed with the New Mexico

Oil Conservation Division and was served on counsel of record via electronic mail on December

5, 2023:

Deana M. Bennett – deana.bennett@modrall.com Earl E. DeBrine, Jr. – earl.debrine@modrall.com Yarithza Peña – yarithza.pena@modrall.com *Attorneys for Magnum Hunter Production, Inc.*

/s/ Darin C. Savage

Darin C. Savage

BEFORE THE OIL CONSERVATION DIVISION EXAMINER HEARING DECEMBER 7, 2023

APPLICATION OF DEVON ENERGY PRODUCTION COMPANY, L.P., FOR COMPULSORY POOLING, EDDY COUNTY, NEW MEXICO

Second Amended Hearing Packet for

Case No. 23910:

Burton Flat 3-1 Fed State Com 624H Well Burton Flat 3-1 Fed State Com 626H Well Burton Flat 3-1 Fed State Com 826H Well

Includes Amended Compulsory Pooling Checklist



•

TABLE OF CONTENTS

TAB 1	Application C	Bu	rton Flat 3-1 Fed State Com 624H Well rton Flat 3-1 Fed State Com 626H Well rton Flat 3-1 Fed State Com 826H Well 23910
TAB 2	Exhibit A: Exhibit A-1: Amended Exh Exhibit A-3: Exhibit A-4:	C-102 Forms ibit A-2: Ownership Well Proposal Letters and	of Andy Bennett, Landman o and Sectional Map 1 AFEs vith Uncommitted Owners
TAB 3		Structure Map Gross Isochore Cross-Section Gun Barrel View	of Joseph Dixon, Geologist n
TAB 4	Exhibit C: Exhibit C-1: Exhibit C-2: Exhibit C-3:	Notice Letter	of Notice, Darin C. Savage

TAB 1

Reference for Case No. 23910 Application Case No. 23910:

Burton Flat 3-1 Fed State Com 624H Well Burton Flat 3-1 Fed State Com 626H Well Burton Flat 3-1 Fed State Com 826H Well

Amended NMOCD Checklist Case No. 23910

STATE OF NEW MEXICO ENERGY, MINERALS AND NATURAL RESOURCES DEPARTMENT OIL CONSERVATION DIVISION

APPLICATION OF DEVON ENERGY PRODUCTION COMPANY, L.P., FOR COMPULSORY POOLING, EDDY COUNTY, NEW MEXICO

Case No. 23910

APPLICATION

Devon Energy Production Company, L.P., ("Devon"), OGRID No. 6137, through its undersigned attorneys, hereby files this Application with the Oil Conservation Division ("Division") pursuant to the provisions of NMSA 1978, Section 70-2-17, seeking an order pooling all uncommitted mineral interests in the Wolfcamp formation, designated as an oil pool, underlying a standard 960-acre, more or less, spacing and proration unit comprised of the S/2 of Sections 1, 2 and 3, Township 21 South, Range 27 East, NMPM, Eddy County, New Mexico. Sections 1, 2, and 3 are irregular sections containing correction lots.

In support of its Application, Devon states the following:

1. Devon is a working interest owner in the proposed horizontal spacing unit ("HSU") and has a right to drill a well thereon.

2. Devon proposes and dedicates to the HSU the **Burton Flat 3-1 Fed State Com** 624H Well, the **Burton Flat 3-1 Fed State Com 626H Well**, and the **Burton Flat 3-1 Fed State Com 826H Well**, as the initial wells, to be drilled to a sufficient depth to test the Wolfcamp formation.

3. Devon proposes the **Burton Flat 3-1 Fed State Com 624H Well**, an oil well, to be horizontally drilled from a surface location in NW/4 SW/4 (Unit L) of Section 3, Township 21

South, Range 27 East to a bottom hole location in NE/4 SE/4 (Unit I) of Section 1, Township 21 South, Range 27 East.

4. Devon proposes the **Burton Flat 3-1 Fed State Com 626H Well,** an oil well, to be horizontally drilled from a surface location in SW/4 SW/4 (Unit M) of Section 3, Township 21 South, Range 27 East to a bottom hole location in SE/4 SE/4 (Unit P) of Section 1, Township 21 South, Range 27 East. The **Burton Flat 3-1 Fed State Com 626H Well** is the proximity well that is positioned in the unit to allow for the use of proximity tracts in the N/2 S/2 of Sections 1, 2, and 3.

5. Devon proposes the **Burton Flat 3-1 Fed State Com 826H Well,** an oil well, to be horizontally drilled from a surface location in SW/4 SW/4 (Unit M) of Section 3, Township 21 South, Range 27 East to a bottom hole location in SE/4 SE/4 (Unit P) of Section 1, Township 21 South, Range 27 East.

6. The Burton Flat 3-1 Fed State Com 626H Well and Burton Flat 3-1 Fed State Com 826H Well are orthodox in their locations, and their take points and completed intervals comply with setback requirements under statewide rules; however, the Burton Flat 3-1 Fed State Com 624H Well is unorthodox in its location, and its take point and completed interval does not comply with setback requirements under statewide rules.

7. Devon will seek administrative approval for the non-standard location ("NSL") of

the Burton Flat 3-1 Fed State Com 624H Well.

8. Devon has sought in good faith, but has been unable to obtain, voluntary agreement from all interest owners to participate in the drilling of the wells or in the commitment of their interests to the wells for their development within the proposed HSU.

2

9. The pooling of all interests in the Wolfcamp formation within the proposed HSU, and the establishment of the standard spacing unit, will avoid the drilling of unnecessary wells, prevent waste, and protect correlative rights.

10. In order to provide for its just and fair share of the oil and gas underlying the subject lands, Devon requests that all uncommitted interests in this HSU be pooled and that Devon be designated the operator of the proposed horizontal wells and HSU.

WHEREFORE, Devon requests that this Application be set for hearing on November 2, 2023, before an Examiner of the Oil Conservation Division, and after notice and hearing as required by law, the Division enter an order:

A. Pooling all uncommitted mineral interests in the Wolfcamp formation, designated as an oil pool, underlying a standard 960-acre, more or less, spacing and proration unit comprised of the S/2 of Sections 1, 2 and 3, Township 21 South, Range 27 East, NMPM, Eddy County, New Mexico;

B. Approving the Burton Flat 3-1 Fed State Com 624H Well, the Burton Flat 3-1
 Fed State Com 626H Well, and the Burton Flat 3-1 Fed State Com 826H Well as the wells for the HSU.

C. Designating Devon as operator of this HSU and the horizontal wells to be drilled thereon;

D. Authorizing Devon to recover its costs of drilling, equipping, and completing the wells;

E. Approving actual operating charges and costs of supervision, to the maximum extent allowable, while drilling and after completion, together with a provision adjusting the rates pursuant to the COPAS accounting procedures; and

3

F. Setting a 200% charge for the risk assumed by Devon in drilling and completing

the wells in the event a working interest owner elects not to participate in the wells.

Respectfully submitted,

ABADIE & SCHILL, PC

/s/ Darin C. Savage

Darin C. Savage

Andrew D. Schill William E. Zimsky 214 McKenzie Street Santa Fe, New Mexico 87501 Telephone: 970.385.4401 Facsimile: 970.385.4901 darin@abadieschill.com andrew@abadieschill.com

Attorneys for Devon Energy Production Company, L.P. Application of Devon Energy Production Company, L.P., for Compulsory Pooling, Eddy County, New Mexico. Applicant in the above-styled cause seeks an order from the Division pooling all uncommitted mineral interests in the Wolfcamp formation, designated as an oil pool, underlying a standard 960-acre, more or less, spacing and proration unit comprised of the S/2 of Sections 1, 2 and 3, Township 21 South, Range 27 East, NMPM, Eddy County, New Mexico. Sections 1, 2, and 3 are irregular sections containing correction lots. The proposed wells to be dedicated to the horizontal spacing unit are the Burton Flat 3-1 Fed State Com 624H Well an oil well, to be horizontally drilled from a surface location in NW/4 SW/4 (Unit L) of Section 3, Township 21 South, Range 27 East to a bottom hole location in NE/4 SE/4 (Unit I) of Section 1, Township 21 South, Range 27 East; the Burton Flat 3-1 Fed State Com 626H Well, an oil well, to be horizontally drilled from a surface location in SW/4 SW/4 (Unit M) of Section 3, Township 21 South, Range 27 East to a bottom hole location in SE/4 SE/4 (Unit P) of Section 1, Township 21 South, Range 27 East; and the Burton Flat 3-1 Fed State Com 826H Well, an oil well, to be horizontally drilled from a surface location in SW/4 SW/4 (Unit M) of Section 3, Township 21 South, Range 27 East to a bottom hole location in SE/4 SE/4 (Unit P) of Section 1, Township 21 South, Range 27 East. The 626H Well is the proximity well, and proximity tracts will be utilized for the unit. The 626H Well and 826H Well will be orthodox in their locations, and their take points and completed intervals will comply with the setback requirements under the statewide Rules; however, the 624H Well will be unorthodox in location, as its take points and completed intervals do not comply with the setback requirements under the statewide rules. Applicant will seek administrative approval of the unorthodox location. Also to be considered will be approval for the cost of drilling and completing the wells and the allocation of the costs thereof; actual operating costs and charges for supervision; the designation of the Applicant as Operator of the wells and unit; and a 200% charge for the risk involved in drilling and completing the wells. The wells and lands are located approximately 7 miles northeast of Carlsbad, New Mexico.

ALL INFORMATION IN THE APPLICATION MUST BE SUPPORTED BY SIGNED AFFIDAVITS

Case: 23910	APPLICANT'S RESPONSE
Date	November 2, 2023
Applicant	Devon Energy Production Company, L.P.
Designated Operator & OGRID (affiliation if applicable)	6137
Applicant's Counsel: Case Title:	Darin C. Savage, Abadie & Schill, P.C. APPLICATION OF DEVON ENERGY PRODUCTION COMPANY, L.P., FOR COMPULSORY POOLING, EDDY COUNTY, NEW MEXICO
Entries of Appearance/Intervenors:	N/A
Well Family	Burton Flat 3-1 Fed State Com
Formation/Pool	
Formation Name(s) or Vertical Extent:	Upper Wolfcamp formation
Primary Product (Oil or Gas):	Oil
Pooling this vertical extent:	Upper Wolfcamp formation
Pool Name and Pool Code:	WC BURTON FLAT UPPER WC EAST; Pool Code: 98315
Well Location Setback Rules:	Statewide Rules
Spacing Unit	
Type (Horizontal/Vertical)	Horizontal
Size (Acres)	960
Building Blocks:	quarter-quarter sections
Orientation:	West to East
Description: TRS/County	S/2 of Sections 1, 2 and 3, Township 21 South, Range 27 East, NMPM, Eddy County, New Mexico
Standard Horizontal Well Spacing Unit (Y/N), If No, describe <u>and</u> is approval of non-standard unit requested in this application?	Yes
Other Situations	
Depth Severance: Y/N. If yes, description	No
Proximity Tracts: If yes, description	Yes - proximity tracts in N/2 S/2 pulled in by 626H Well
Proximity Defining Well: if yes, description	The Burton Flat 3-1 Fed State Com 626H Well is the proximity well that is positioned in the unit to allow for the use of proximity tracts in the N/2 S/2 of Sections 1, 2, and 3.
Applicant's Ownership in Each Tract	See exhibit A-2
Well(s)	
Name & API (if assigned), surface and bottom hole location, footages, completion target, orientation, completion status (standard or non-standard)	Add wells as needed

Received by OCD: 12/5/2023 4:38:52 PM	Page 12 of
Well #1	Burton Flat 3-1 Fed State Com 624H Well (API No. Pending), SHL: Unit L, 2126' FSL, 150' FWL, Section 3, T21S-R27E; BHL: Unit I, 2596' FSL, 20' FEL, Section 1, T21S-R27E, laydown, nonstandard location
Horizontal Well First and Last Take Points	Burton Flat 3-1 Fed State Com 624H Well: FTP 2596' FSL, 100' FWL, Section 3; LTP 2596' FSL, 100' FEL, Section 1
Completion Target (Formation, TVD and MD)	Burton Flat 3-1 Fed State Com 624H Well: Landing TVD approx. 8,915', Bottom Hole TVD approx. 9,131'; TMD 24,395'; Wolfcamp formation, See Exhibit A & B-2
Well #2	Burton Flat 3-1 Fed State Com 626H Well (API No. Pending), SHL: Unit M, 235' FSL, 205' FWL, Section 3, T21S-R27E; BHL: Unit P, 1,096' FSL, 20' FEL, Section 1, T21S-R27E, laydown, standard location
Horizontal Well First and Last Take Points	Burton Flat 3-1 Fed State Com 626H Well: FTP 1,096' FSL, 100' FWL, Section 3; LTP 1,096' FSL, 100' FEL, Section 1
Completion Target (Formation, TVD and MD)	Burton Flat 3-1 Fed State Com 626H Well: Landing TVD approx. 8,858', Bottom Hole TVD approx. 9,179'; TMD 24,338'; Wolfcamp formation, See Exhibit A & B-3
Well #3	Burton Flat 3-1 Fed State Com 826H Well (API No. Pending), SHL: Unit M, 175' FSL, 205' FWL, Section 3, T21S-R27E; BHL: Unit P, 721' FSL, 20' FEL, Section 1, T21S-R27E, laydown, standard location
Horizontal Well First and Last Take Points	Burton Flat 3-1 Fed State Com 826H Well: FTP 721' FSL, 100' FWL, Section 3; LTP 721' FSL, 100' FEL, Section 1
Completion Target (Formation, TVD and MD)	Burton Flat 3-1 Fed State Com 826H Well: Landing TVD approx. 9,280', Bottom Hole TVD approx. 9,572'; TMD 24,760'; Wolfcamp formation, See Exhibit A & B-3
AFE Capex and Operating Costs	
Drilling Supervision/Month \$	\$8,000, Exhibit A
Production Supervision/Month \$	\$800, Exhibit A
Justification for Supervision Costs	Exhibit A
Requested Risk Charge	200%, Exhibit A
Notice of Hearing	
Proposed Notice of Hearing	Exhibit C, C-1
Proof of Mailed Notice of Hearing (20 days before hearing)	Exhibit C-2
Proof of Published Notice of Hearing (10 days before hearing)	Exhibit C-3
Ownership Determination	
Land Ownership Schematic of the Spacing Unit Released to Imaging: 12/6/2023 7:56:08 AM	Exhibit A-2

Received	hv	OCD	· 12/4	/2023	1.38.4	52 PM

Acceived by OCD. 12/3/2025 4.30.32 FM	Tuge 13 0j
Tract List (including lease numbers and owners)	Exhibit A-2
If approval of Non-Standard Spacing Unit is requested, Tract List (including lease numbers and owners) of Tracts subject to notice	
requirements.	N/A
	Exhibit A-2, includes Working Interest owners;
Pooled Parties (including ownership type)	Record Title owners; and ORRI owners.
Unlocatable Parties to be Pooled	Exhibit A: Para. 17
Ownership Depth Severance (including percentage above & below)	N/A
Joinder	
Sample Copy of Proposal Letter	Exhibit A-3
List of Interest Owners (ie Exhibit A of JOA)	Exhibit A-2
Chronology of Contact with Non-Joined Working Interests	Exhibit A-4
Overhead Rates In Proposal Letter	Exhibit A-3
Cost Estimate to Drill and Complete	Exhibit A-3
Cost Estimate to Equip Well	Exhibit A-3
Cost Estimate for Production Facilities	Exhibit A-3
Geology	
Summary (including special considerations)	Exhibit B
Spacing Unit Schematic	Exhbits B-1, B-2
Gunbarrel/Lateral Trajectory Schematic	Exhibit B-4
Well Orientation (with rationale)	Exhibit B, B-1, B-2
Target Formation	Exhibit B-3
HSU Cross Section	Exhibits B-3, B-5
Depth Severance Discussion	N/A
Forms, Figures and Tables	
C-102	Exhibit A-1
Tracts	Exhibit A-2
Summary of Interests, Unit Recapitulation (Tracts)	Exhibit A-2
General Location Map (including basin)	Exhibit A-2
Well Bore Location Map	Exhibit A-1, B-1
Structure Contour Map - Subsea Depth	Exhbiit B-1
Cross Section Location Map (including wells)	Exhibit B-3
Cross Section (including Landing Zone)	Exhbits B-3, B-5
Additional Information	
Special Provisions/Stipulations	
CERTIFICATION: I hereby certify that the information provid	led in this checklist is complete and accurate.
Printed Name (Attorney or Party Representative):	Darin C. Savage
Signed Name (Attorney or Party Representative):	Darín C. Savage
Aplensed to Imaging: 12/6/2023 7:56:08 AM	10/31/23

TAB 2

Case No. 23910

Exhibit A: Self-Affirmed Statement of Andy Bennett, Landman
Exhibit A-1: C-102 Forms
Amended Exhibit A-2: Ownership and Sectional Map
Exhibit A-3: Well Proposal Letters and AFEs
Exhibit A-4: Chronology of Contacts with Uncommitted Owners

STATE OF NEW MEXICO DEPARTMENT OF ENERGY, MINERALS AND NATURAL RESOURCES OIL CONSERVATION DIVISION

APPLICATION OF DEVON ENERGY PRODUCTION COMPANY, L.P., FOR COMPULSORY POOLING, EDDY COUNTY, NEW MEXICO

Case No. 23910

SELF-AFFIRMED STATEMENT OF ANDY BENNETT

I, being duly sworn on oath, state the following:

1. I am over the age of eighteen years and have the capacity to execute this Statement, which is based on my personal knowledge.

2. I am employed as a Landman with Devon Energy Production Company, L.P. ("Devon"), and I am familiar with the subject application and the lands involved.

3. I graduated from the University of Oklahoma with a Bachelor's degree in Business (Energy Management) in 2008. I have worked at Devon for approximately 14 years, and I have been working in New Mexico for 5 years. My credentials as a petroleum landman have been accepted by the New Mexico Oil Conservation Division ("Division") and made a matter of record.

4. This Statement is submitted in connection with the filing by Devon of the abovereferenced spacing and compulsory pooling applications pursuant to 19.15.4.12.A(1).

5. Devon seeks an order pooling all uncommitted mineral interests in the Wolfcamp formation (specifically, the WC Burton Flat Upper Wolfcamp East [Pool Code: 98315]), designated as an oil pool, underlying a standard 960-acre, more or less, spacing and proration unit comprised of the S/2 of Sections 1, 2 and 3, Township 21 South, Range 27 East, NMPM, Eddy County, New Mexico. Sections 1, 2, and 3 are irregular sections containing correction lots.



6. Under <u>Case No. 23910</u>, Devon seeks to dedicate to the HSU the **Burton Flat 3-1 Fed State Com 624H Well**, the **Burton Flat 3-1 Fed State Com 626H Well**, and the **Burton Flat 3-1 Fed State Com 826H Well**, as the initial wells, to be drilled to a sufficient depth to test the Wolfcamp formation.

7. The **Burton Flat 3-1 Fed State Com 624H Well**, an oil well (API No. pending), to be horizontally drilled from a surface location in the NW/4 SW/4 (Unit L) of Section 3, Township 21 South, Range 27 East to a bottom hole location in NE/4 SE/4 (Unit I) of Section 1, Township 21 South, Range 27 East; approximate landing TVD of 8,915', bottom hole TVD of 9,131'; approximate TMD of 24,395'; FTP in Section 3: 2,596' FSL, 100' FWL; LTP in Section 1: 2,596' FSL, 100' FEL.

8. The **Burton Flat 3-1 Fed State Com 626H Well**, an oil well (API No. pending), to be horizontally drilled from a surface location in the SW/4 SW/4 (Unit M) of Section 3, Township 21 South, Range 27 East to a bottom hole location in SE/4 SE/4 (Unit P) of Section 1, Township 21 South, Range 27 East; approximate landing TVD of 8,858', bottom hole TVD of 9,179'; approximate TMD of 24,338'; FTP in Section 3: 1,096' FSL, 100' FWL; LTP in Section 1: 1,096' FSL, 100' FEL. The **626H Well** is the proximity well that is positioned in the unit to allow for the use of proximity tracts in the N/2 S/2 of Sections 1, 2, and 3.

9. The **Burton Flat 3-1 Fed State Com 826H Well**, an oil well (API No. pending), to be horizontally drilled from a surface location in the SW/4 SW/4 (Unit M) of Section 3, Township 21 South, Range 27 East to a bottom hole location in SE/4 SE/4 (Unit P) of Section 1, Township 21 South, Range 27 East.; approximate landing TVD of 9,280', bottom hole TVD of 9,572'; approximate TMD of 24,760'; FTP in Section 3: 721' FSL, 100' FWL; LTP in Section 1: 721' FSL, 100' FEL.

10. The Burton Flat 3-1 Fed State Com 626H Well and Burton Flat 3-1 Fed State

Com 826H Well are orthodox in their locations, and their take points and completed intervals comply with setback requirements under statewide rules; however, the **Burton Flat 3-1 Fed State Com 624H Well** is unorthodox in its location, and its take point and completed interval does not comply with setback requirements under statewide rules.

11. Devon will seek administrative approval for the non-standard location ("NSL") of

the Burton Flat 3-1 Fed State Com 624H Well.

12. The proposed C-102 for each well is attached as **Exhibit A-1**.

13. A general location plat and a plat outlining the unit being pooled is attached hereto as **Exhibit A-2**, which show the location of the proposed well within the unit. The well location is orthodox, and it meets the Division's setback requirements.

14. The parties being pooled, the nature of their interests, and their last known addresses are listed on **Exhibit A-2** attached hereto. **Exhibit A-2** includes information regarding the working interest owners, the overriding royalty interest owners, and the record title owners to be pooled.

15. There are no depth severances in the Wolfcamp formation in this acreage.

16. Our review of records did not reveal any overlapping units.

17. I provided the law firm of Abadie & Schill P.C. a list of names and addresses for the uncommitted interest owners shown on **Exhibit A-2**. In compiling these addresses, I conducted a diligent search of the public records in Eddy County, New Mexico, where the well is located, and of phone directories and did computer searches to locate the contact information for parties entitled to notification. All Working Interest owners were locatable and received notice. Notice for one Record Title owner, XTO Holdings LLC, is listed as To be Returned, and thus unlocatable. Fourteen ORRI owners are listed as In-Transit or Forwarded, and two ORRI owners are unlocatable and listed as To Be Returned, as shown in Exhibit C-2. Devon published notice in the Carlsbad Current-Argus, a newspaper of general circulation in Eddy County, New Mexico, to account for any unlocatable parties and cover any contingencies regarding notice.

18. Devon has made a good faith effort to negotiate with the interest owners, but has been unable to obtain, voluntary agreement from all interest owners to participate in the drilling of the well or in the commitment of their interests to the well for its development within the proposed horizontal spacing unit. **Exhibit A-4** provides a chronology and history of contacts with the owners.

19. The interest owners being pooled have been contacted regarding the proposed wells but have failed or refused to voluntarily commit their interest in the well. However, Devon has been in ongoing discussions with some of the interest owners to voluntarily enter into a Joint Operating Agreement. If a mutually agreeable Joint Operating Agreement is reached between Devon and another interest owner or owners, Devon requests that the voluntary agreement become operative and supersede the Division's order for said parties, except to the extent the Division deems it necessary to maintain spacing criteria for the purpose of conservation, the prevention of waste, and protection of correlative rights.

20. **Exhibit A-3** is a sample proposal letter and the AFEs for the proposed well. The estimated cost of the well set forth in the AFEs is fair, reasonable, and comparable to the costs of other wells of similar depths and lengths drilled in this area of New Mexico.

21. Devon requests overhead and administrative rates of \$8,000/month for drilling each well and \$800/month for producing each well. These rates are fair and comparable to the rates

charged by other operators for wells of this type in this area of southeastern New Mexico. Devon requests that these rates be adjusted periodically as provided in the COPAS Accounting Procedure.

22. Devon requests the maximum cost, plus 200% risk charge be assessed against nonconsenting working interest owners to the extent needed.

23. Devon requests that it be designated operator of the unit and wells.

24. The Exhibits to this Statement were prepared by me or compiled from Devon's company business records under my direct supervision.

25. The granting of this Application is in the best interests of conservation, the prevention of waste, and the protection of correlative rights, and will avoid the drilling of unnecessary wells.

26. The foregoing is correct and complete to the best of my knowledge and belief.

[Signature page follows]

Signature page of Self-Affirmed Statement of Andy Bennett:

I understand that this Self-Affirmed Statement will be used as written testimony before the Division in Case No. 23910 and affirm that my testimony herein is true and correct, to the best of my knowledge and belief and made under penalty of perjury under the laws of the State of New Mexico.

Andy Bennett

10/26/2023

Date Signed

DISTRICT I 1625 N. FRENCH DR., HI Phone: (575) 393-6161 Fa DISTRICT II 611 S. FIRST ST., AR Phone: (576) 748-1283 f DISTRICT III 1000 RIO BRAZOS RD	TESIA, NM 8 Fax: (575) 748 ., AZTEC, NI	38210 -9720 M 87410	1		k Natu ERV DUTH	ural F ATIC ST. FI) N D RANCIS	es De IVIS DR.	partm SION		ubmit one copy	Form C-102 August 1, 2011 to appropriate rict Office
Phone: (505) 334-6178 DISTRICT IV 1220 S. ST. FRANCIS DR. Phone: (505) 476-3460	. ,											DED REPORT
r			WELL LO		AND	ACREA	GE DEI	DICATI				
API N	umber		9831	Pool Code 5		WC	BURTC	N FLA	T UPPE			
Property Co	ode		Property NameWell NumberBURTON FLAT 3-1 FED STATE COM624H									
OGRID No. 6137			DEVON	ENERGY	(PRO		ON COM	IPANY	, L.P.		Elevat 319	ion 95.3'
						ce Loca						
UL or lot No.	Section 3	Township 21–S	Range 27-F	Lot Idn	Feet fro		North/Sou SOU		Feet from 150		East/West line WEST	County EDDY
	0	21-0		Hole Loo							VV LUI	
UL or lot No.	Section	Township	Range	Lot Idn	Feet from		North/Sou		Feet from	n the	East/West line	County
I	1	21-S	27-E		25	96	SOU		20)	EAST	EDDY
Dedicated Acres	Joint or	r Infill Co	onsolidation	Code Or	der No.							
N 89'44'21" E 894.43 N:553913.18 E:586791.01 w % 98 8 8 8 8 8 8 8 8 8 8 8 8 8 8 8 8 8 8	1746.44' N 89756'44' Lot 4/Lot 3 Lot 5'Lot 6 15 15 15 15 15 17 12 Lot 11 17 13 Lot 14 17	OR A	NON−STAN 2641.90' K:55 89°44'23" E 0 0 0 0 0 0 0 0 0 0 0 0 0 0 0 0 0 0 0	IDARD UN 3923.24 2640 2073.77 2640 N 89'56 S	IIT HAS 45' N:55 121' E or 3 .or 6 .or 11 .or 14 .or 14 .or 1215	BEEN 3926.04 14714.22 N 85 Lor Lor 086 01Lor 0NLY Lor 2	APPROVE	D BY 7 553930.60 997358.11 906.00' N 89'56'25' N 89'56'25' NM 046275 NM 046275 NM N:549053.94 E:597332.28 (PPP 4) NM 04154	YHE DIVI. N:553931.55 ::::::::::::::::::::::::::::::::::::	SION N:553935 E:59992. 913.81' N 89'53'16 WINSTON & BALLARD L N WINSTON & D/C '' 481906 1 S R27E	LICT 21 LOT 1 E N 89'54'58' E L LOT 2 LOT 1 LOT 7' LOT 8 017095 JAN 017095 JAN 017095 JAN 017095 JAN 017095 00 01715 LOT 16 01715 LOT 16 0175 LOT 16	1:549074.50 602640.53
z	L <u>BOTTO</u> N:5490 E:6022 D 83 LAT:32 TION LON:10 <u>2586</u> N:548 E:5899 LAT:32 JON:14 <u>2579</u> N:548 E:5972 <u>2586</u> N:5497 N:	N:546381.76 E:58342.82 J39,77 J39,77 J39,77 J39,77 J39,77 J39,77 J39,77 J39,77 J30,75 J30,75 J30,75 J4,134532 J4,134532 J50,9077 J4,134532 J50,9077 J4,134506 J51,07 FNL SEC. J52,523 J55,23 J5	LE:592 PPP_5 2588' FS N:549018 LON:104. SEC. 3 PPP_6 2591' FS N:549025 E:599968 LAT:32.50 LON:104. 2591' SAMPA	5 89'45' 5403.39 2659.3 5000.86 1 1336 FWL SEC. .54 147353 147353 12 654 FWL SEC. .96 .97	54" W 24' N:546 E:594	S 89 3414.30 26 1660.07 20 OPEH I her herein is i my knowle or has a r location pri owner of s or to a vo. compulsory by the divi Signature ARIA Printed N	ATOR CEL eby certify the rue and comp dge and belief a mineral inte the proposed I ight to drill t ursuant to a c untary pooling order ision. MA CVA	S Bi 6425.57 2 7318.64 RTIFICAT at the infol lete to the sat the infol lete to the sat the infol lete to the sat the infol te to the sat the infol lete to the sat the infol lete to the sat the infol lete to the sat the infol lete to the sat the infol	FION mation best of land location this neterest, t or a e location then to a location then to a location then then to a location then then to a location then then then then to a location then	I here shown on the notes of ac under my as true and co ignature, i ignature, i ignature, i ignature, i ignature, i ignature, i ignature, i i i i i i i i i i i i i i i i i i i	s Seal of porcession N METCO 22404 DNAL SURV DNAL SURV	3.85 .88 CATION from field by me or t the same is f my belief. (10/2022
LAT:32:509213 LON:104.134791	10///	2022 7.50	-09 414			E-mail Ad				Certificate	<u>No. 22404</u>	EXHIBIT

Released to Imaging: 12/6/2023 7:56:08 AM

Received by OCD: 12/5/2023 4:38:52 PM

Х

API	#

Operator Name:	Property Name:	Well Number
DEVON ENERGY PRODUCTION COMPANY, LP.	BURTON FLAT 3-1 FED STATE COM	624H

Kick Off Point (KOP)

UL	Section	Township	Range	Lot	Feet	From N/S	Feet	From E/W	County
L	3	215	27E		2595	SOUTH	43	WEST	EDDY
Latitude					Longitude		NAD		
32.50895250				-104.1	8605439			83	

First Take Point (FTP)

ul L	Section 3	Township 21-S	Range 27-E	Lot	Feet 2596	From N/S SOUTH	Feet 100	From E/W	EDDY
Latitude 32.509049			Longitude 104.18	5789			NAD 83		

Last Take Point (LTP)

UL 	Section 1	Township 21-S	Range 27-E	Lot	Feet 2596	From N/S SOUTH	Feet 100	From E/W	County EDDY
Latitu 32 .	^{de} 5092	13			Longitud 104.	13479	1		NAD 83

Is this well the defining well for the Horizontal Spacing Unit?

Is this well an infill well?

yes

If infill is yes please provide API if available, Operator Name and well number for Defining well for Horizontal Spacing Unit.

API #		
Operator Name:	Property Name:	Well Number
DEVON ENERGY PRODUCTION., LP	BURTON FLAT 3-1 FED STATE COM	626H
	·	V7 06/20/2019

KZ 06/29/2018

DISTRICT I 1625 N. FRENCH DR., Phone: (575) 393-6161 DISTRICT II 811 S. FIRST ST., Phone: (575) 748-128: DISTRICT III 1000 RIO BRAZOS J Phone: (505) 334-61	Fax: (575) 393-0 ARTESIA, NM 3 Fax: (575) 74 RD., AZTEC, N	88210 8-9720		nerals CONS 1220 S Santa	& Nat ERV OUTH	ural I ATIC ST. F	ON I Rancis	ces De DIVIS DR.	epartm SION		Revised A ubmit one copy t	Form C-102 ugust 1, 2011 io appropriate ict Office
DISTRICT IV 1220 S. ST. FRANCIS 1 Phone: (505) 476-34											□ AMEND	ED REPORT
Phone: (505) 476-34	DR., SANTA FE, 60 Fax: (505)	NM 87505 476-3462	WELL LO	OCATION	J AND	ACREA	GE DE	DICATI	ON PL	Υ		
API	API Number Pool Code 98315								Pool	Name	OLFCAMP	EAST
Property Code P BURTON FLAT					perty Nam			1.6		Well Nur		
OGRID N	0.		BU	RION I		i T FF		TE CO	M		62 Elevation	
6137			DEVON	ENERG				MPANY	, L.P.		320	
L					Surfa	ace Loca	ation					
UL or lot No.	Section	Township	Range	Lot Idn 13		rom the	North/So	uth line	Feet fro	m the	East/West line	County
M	3	21-S	27-E	15	2	35	SOL	JTH	20	5	WEST	EDDY
			Bottom	Hole Lo	ocation	If Diffe	rent Fr	om Sur	face			
UL or lot No.	Section	Township	Range	Lot Idn		rom the	North/So		Feet fro		East/West line	County
P	1	21-S	27-E	16)96	SOL	JIH	20		EAST	EDDY
Dedicated Acre 960	s Joint o	r Infill Co	onsolidation	Code 0	rder No.							
NO ALLO	OWABLE W		SSIGNED NON-STAI								EN CONSOLID	ATED
N 89°44'21" E 894.43'		UK A I					Г	1557070.00	N:553931.55 E:598264.11	N:553935. E:599992.	00 N:000900.01	
N:553913.18 E:586791.01	17 <u>46.44</u> N 89'56'44		2641.90' N:5 E:59 89*54'23" E		10.45' N:5 E:5 56'21" E		643.90' 9*54'04" E	906.00'	E:598264.11 1728.89' E N 89'53'05"	913.81'	1721.86' N:	553939.33 602628.66
	:	:		*	:	:	:		:	:		
	LOT 4 LOT 3	· · · Lo	T 2 LOT 1	2264.08" 20134.09	LOT 3		2 LOT 1 7 LOT 8		OT 4 LOT 3		LOT 2 LOT 1 LOT 7 LOT 8	
N 00'44'43"				2260		-		Ì		:	μ . μ	
	 	· · ·		N:551659.26 E:592051.29		 	· ⊥ · · _ · ·	<u>33.</u> <u>v</u>	· · ـ		00°08'23" 4864.85	
	-	:	:	E.392031.29	:			4876.75	:		v 480	
ا س این: این:	-	:	:		:		:	w	: 	WINSTON & BALLARD	JAN :	
00.53'00 2634.45 	LOT 12 LOT 11		10 LOT 9 15 LOT 16		LOT 11		10 LOT 9 15 LOT 16		12 LOT 11 13 LOT 14	· — · · — i	OT 15 LOT 16	
z				2627.64	:	:	-		WINSTON & BALLARD	WINSTON &	JAN WINSTON & JAN	
N:548992.96 E:586720.66		3 T215-R27E		N:548992.96 E:586720.66		2 5-R27E		N:549053.9 E:597332.2	14 8 T.	1 BALLARD 21S-R27E	BALLARD N:	549074.50 602640.53
			:		:	-	-		:			
3'09" E	:	-		 			J I	8.41, W	L_K	İ.	0.39 E	
2.9297 87,000 v 626	H FTP :	+	. C	M W	N			262	MN		626H LTP-98	
	325H SHL 526H SHL			262		:					:	
N:546357.03	339H SHL 326H SHL S 89*28'01" W	N:546381.76 24	9'32'02" W 658.13' N:54	\$ 89*4 46403.39 265	9.24' N:5		*45'25" W 558.59' N:		9*48'05"_W	546434.80 599982.26	89*48'20" W 2666.43' N:546443. E:602648.	85
E:586683.74	2659.19'	E:589342.82	Eibs	2000.86	E.03		RATOR CH			SURVE	YOR CERTIFICA	ATION
BURTON FLAT FED STATE COM LAT:32.502561		<u>LAST TAKE 1</u> 1096' FSL 1	<u>P<i>OINT</i></u> 100'FEL SEC.	. 1		herein is	reby certify t true and com dge and beli	plete to the		shown on H	by eertify that the r his plat was plotted it tual surveys made by	from field
LON:104.185566 N:546593.97		LAT:32.5050 LON:104.134	4785			organizatio	on either own d mineral in	s a working terest in the	interest land	under my su true and co	that surveys made by unervision and that proof to the best of	the same is my belief.
E:586892.08		N:547539.2 E:602545.28	3			or has a 1 location p	the proposed right to drill ursuant to a	this well at contract wit	this th an		Seal of Proression	3/2022
<u>FIRST TAKE POINT</u> 1096' FSL 100' F		<u>BOTTOM OF</u> LAT:32.5050	89			or to a vo compulsor	uch mineral luntary pooli v pooling ord	ng agreemen	tora		22404)	
LAT:32.504926 LON:104.185864 N:547454.15		LON:104.13 N:547539.32 E:602625.28	2			by the div	ision.		/1/22			5//
E:586799.11			-			Signatur	ina Evar	Dat Dat	e	1	₹. Ò	7 7
Note: All bearings are based on the	New Mexico					Printed 2	Name				SVONAL SUP	11/20/02
State Plane Coordii NAD 83,New Mexico 3001, US Survey F	nate System, 5 East Zone Feet, all						na.evans	@dvn.c	om	Certificate	No. 22404 B.I	11/29/22 L. LAMAN
distances are grid.						E-mail Ad	aress				DRAW	N BY: CM

Released to Imaging: 12/6/2023 7:56:08 AM

Received by OCD: 12/5/2023 4:38:52 PM

Х

Intent

As Drilled	

API #

Operator Name:	Property Name:	Well Number
DEVON ENERGY PRODUCTION COMPANY, LP.	BURTON FLAT 3-1 FED STATE COM	626H

Kick Off Point (KOP)

UL	Section	Township	Range	Lot	Feet	From N/S	Feet	From E/W	County
	3	21S	27E	13	1096	SOUTH	57	WEST	EDDY
Latitu	Latitude				Longitude		NAD		
32.	32.50483007			-104.1860)8485	87			

First Take Point (FTP)

UL M	Section 3	Township 21-S	Range 27-E	Lot	Feet 1096	From N/S	Feet 100	From E/W	EDDY
Latitu 32 .	^{de} 5049	26			Longitude 104.18	5864			NAD 83

Last Take Point (LTP)

UL P	Section 1	Township 21-S	Range 27-E	Lot	Feet 1096	From N/S	Feet 100	From E/W	County EDDY
Latitude 32.505089				Longitud 104.	։ 13478։	5		NAD 83	

Is this well the defining well for the Horizontal Spacing Unit? YES

Is this well an infill well?

NO

If infill is yes please provide API if available, Operator Name and well number for Defining well for Horizontal Spacing Unit.

API #		
Operator Name:	Property Name:	Well Number
	•	• • •

KZ 06/29/2018

DISTRICT I 1025 N. FRENCH DR., 1 Phone: (576) 393-6161 F DISTRICT II 811 S. FIRST ST., A Phone: (575) 748-1203 DISTRICT III 1000 RIO BRZZOS R	RTESIA, NM Fax: (575) 74 D., AZTEC, N	88210 8-9720	DIL C	nerals & CONSI 1220 SC	State of N & Natural ERVATI OUTH ST. Fe, New M	Resource ON DI FRANCIS I	IVIŜIO DR.	N	Revised Au Submit one copy to	form C-102 1gust 1, 2011 o appropriate ct Office
Phone: (505) 334-617 DISTRICT IV 1220 S. ST. FRANCIS D Phone: (505) 476-346	()									ED REPORT
	Number	+10-3402		OCATION Pool Code	AND ACRI	EAGE DEDI		PLAT		
AIT	Number		983		W	C BURTON				
Property C	Code		BUI	RTON F	Property Na LAT 3–1 H		E COM		Well Num 826	
OGRID No 6137).		DEVON	ENERGY	Operator Na 7 PRODUCT		PANY, L.I	2.	Elevatio 3206	
		1			Surface Lo					
UL or lot No.	Section 3	Township 21-S	Range	Lot Idn	Feet from the	North/South SOUT		from the 205	East/West line WFST	EDDY
				Hole Lo	ation If Dif			200		
UL or lot No.	Section	Township	Range	Lot Idn	Feet from the	North/South		from the	East/West line	County
P	1	21-S	27-E		721	SOUT	Ή	20	EAST	EDDY
Dedicated Acres	Joint o	or Infill Co	nsolidation	Code Or	der No.					
	WABLE V	VILL BE AS	SSIGNED	TO THIS	COMPLETION	UNTIL ALL	INTERESTS	HAVE BE	EN CONSOLIDA	ATED
N 89'44'21" E		ORAN	NON-STAN	NDARD UN	IT HAS BEED				5.02	
894.43' N:553913.18 E:586791.01	17 <u>46.44</u> N 89 * 56'4		2641.90' N:55 E:59 89*54'23" E	2073.24 N 89'56		2643.90'	906.00' N:553931. E:598264. 906.00' 1728 89'56'25' E N 89'50	.89' 913.81	1721.86' N:5	53939.33 02628.66
E N 0044'43" E			T 2 LOT 1 5 T 7 LOT 8 6 6 6	Lot 4 5 5 5 5 5 5 5 5 5 5 5 5 5		LOT 2 LOT 1 LOT 7 LOT 8 				
N 00'53'00"	LOT 12 LOT 11 LOT 13 LOT 14			2627 64	OT 14	LOT 10 LOT 9		BALLAR	LOT 10 LOT 9 LOT 15 LOT 16	
N:548992.96 E:586720.66	· · · · · · –	1215-R27E		N:548992.96 E:586720.66	2 		N:549053.94 E:597332.28	T21S-R27E		49074.50 02640.53
N 00048003, E		-	s 00°32	1	v	$\begin{array}{c c} & & & \\ & & & & \\ & & & \\ & & & & \\ & & & & \\ & & & & \\ & & & & \\ & & & & \\ & & & & \\ & & & & \\ & & & & \\ & & & & \\ & & & & \\ & & & &$		 	<u>у</u> <i>у</i> <i>у</i> <i>у</i> <i>у</i> <i>у</i> <i>у</i> <i>у</i> <i>у</i>	
N:546357.03 E:586683.74	2 <u>6H_SHL</u> S_89*28'01" W 2659.19'		658.13' N:54 E:59:	<u>S</u> 89'4\$' 6403.39 2000.86		89'45'25" W 2658.59' N:5464 E:5973	<u>5 89*48'05" W</u> 25.57 2663.64' 18.64	N:546434.80 E:599982.26	2666.43, W E:602648.6	8
FED_STAT LAT:32.51 LON:104 N:54653 E:58689 FIRST TA 721'FSL LAT:32.51 LON:104 N:547070 E:586793	.185569 3.96 1.23 <u>KE POINT</u> _ 100' FWL S 03893 .185882 8.63 3.85	1 721' LAT: LON N:54 E:60 SEC. 3 LAT: LON: N:54 E:60	<u>TAKE POINT</u> FSL 100' FEL 32.504058 :104.134784 i7164.21 i2546.44 <u>OM OF HOLE</u> 32.504058 i104.134524 i7164.32 i2626.44	_ SEC. 1	I herein my kno or ganiz or unie includii or has location owner c or to a comput by the Signat	ERATOR CER' hereby certify that is true and comple wiedge and belief, tion either owns a ased mineral intere g the proposed bot a right to drill thi pursuant to a con r voluntary pooling or voluntar	the information te to the best of and that this working interest st in the land tom hole locations s well at this utract with an working interest, agreement or a	I her shows of a under my true and c Signature		ell location from field me or the same is my belief. 5/2022 hat Surveyor
Note: All bearings r are based on the N State Plane Coordin NAD 83,New Mexico 3001, US Survey Fe distances are grid.	lew Mexico ate System	1			Printe aria	d Name <u>INNA.CVANS@</u> Address	dvn.com		e No. 22404 B.L	5/19/22 . LAMAN N BY: CM

Released to Imaging: 12/6/2023 7:56:08 AM

Intent x As Drilled		
API #		
Operator Name:	Property Name:	Well Number

Kick Off Point (KOP)

UL	Section	Township	Range	Lot	Feet	From N/S	Feet	From E/W	County
М	3	21S	27E		721	SOUTH	52	WEST	EDDY
Latitu	de				Longitude				NAD
Э	32.5037991	.5			-104.18	612090			83

First Take Point (FTP)

UL	Section	Township	Range	Lot	Feet	From N/S	Feet	From E/W	County
Latitu	de				Longitude				NAD

Last Take Point (LTP)

UL	Section	Township	Range	Lot	Feet	From N/S	Feet	From E/W	County
Latitu	de				Longitud	le			NAD

Is this well an infill well?

YES

If infill is yes please provide API if available, Operator Name and well number for Defining well for Horizontal Spacing Unit.

API #		
Operator Name:	Property Name:	Well Number
DEVON ENERGY PRODUCTION COMPANY.,LP	BURTON FLAT 3-1 FED STATE COM	626H
		V7 06/20/2019

KZ 06/29/2018

Amended Exhibit "A-2"

S/2 of Sections 1, 2, and 3 of T21S-R27E, Eddy County, New Mexico, Wolfcamp Formation

L4	L3	L2	L1	L4	L3	L2	L1	L4	L3	L2	L1
L5	L6	L7	L8	L5	L6	L7	L8	L5	L6	L7	L8
L12	L11	L10	L9	L12	L11	L10	L9	L12	L11	L10	L9
L13 Sec. 3	L14	L15	L16	L13 Sec. 2	L14	L15	L16	L13 Sec. 1	L14	L15	L16
•											→
											\rightarrow

Tract 1:	Tract 2:	Tract 3:
USA NMNM-0560290	ST of NM L0-3568	USA NMNM-17095
(SE/4)	(N2S2; SWSW; S2SE)	(SE/4)
USA NMNM-0560289	ST of NM V0-6283	USA NMNM-94154
(SW/4)	(SESW)	(W2SW4)
		USA NMNM-40256 (E2SW4)
(320 acres)	(320 acres)	(320 acres)





Burton Flat 3-1 Fed State Com 626H SHL: Sec. 3-21S-27E; 235' FSL & 205' FWL BHL: Sec. 1-21S-27E; 1,096' FSL & 20' FEL

> AMENDED EXHIBIT **A-2**

Burton Flat 3-1 Fed State Com 624H

SHL: Sec. 3-21S-27E; 2,126' FSL & 150' FWL BHL: Sec. 1-21S-27E; 2,596' FSL & 20' FEL

Burton Flat 3-1 Fed State Com 826H

SHL: Sec. 3-21S-27E; 175' FSL & 205' FWL BHL: Sec. 1-21S-27E; 721' FSL & 20' FEL

Amended Exhibit "A-2" OWNERSHIP BREAKDOWN – Wolfcamp formation S/2 of Sections 1, 2, and 3 of Township 21 South, Range 27 East of Eddy County, NM Burton Flat 3-1 Fed State Com 626H

TRACT 1 OWNERSHIP (encompassing the S/2 of Section 3-T21S-R27E, being 320 acres)

OwnerNet AcresUnit WIStatusDevon Energy Production Company, L.P. 333 W. Sheridan Avenue Oklahoma City, OK 73102291.9367130.410074%CommittedClaremont Corporation PO Box 3326 Tulsa, OK 741010.1200480.012505%UncommittedDavoil Inc. PO Box 122269 Fort Worth, TX 761210.8529120.088845%CommittedGW Holdings Inc. (dba Great Western Drilling Ltd.)1.54803840.161254%UncommittedOD Box 1659 Midland, TX 797023.20126720.3334653%CommittedJavelina Partners 616 Texas Street Fort Worth, TX 761021.12359040.1170407%UncommittedSabinal Energy, LLC T780 Hughes Landing Blvd., Suite 1200 The Woodlands, TX 773800.5786560.0602767%UncommittedSieb Resources PO Box 1107 Richmond, TX 770463.20127040.3334657%CommittedZorro Partners, Ltd. 616 Texas Street Fort Worth, TX 761023.20127040.3334657%Committed				
333 W. Sheridan Avenue Oklahoma City, OK 731020.1200480.012505%UncommittedPO Box 3326 Tulsa, OK 741010.8529120.088845%CommittedDavoil Inc. PO Box 122269 Fort Worth, TX 761210.8529120.088845%CommittedGW Holdings Inc. (dba Great Western Drilling Ltd.)1.54803840.161254%UncommittedPO Box 1659 Midland, TX 797023.20126720.3334653%CommittedJavelina Partners 616 Texas Street Fort Worth, TX 761023.20126720.334653%CommittedRedfern Enterprises Inc. PO Box 2127 Midland, TX 797021.12359040.1170407%UncommittedPO Box 2127 Midland, TX 7970217.43750721.816407%CommittedSabinal Energy, LLC 1780 Hughes Landing Blvd., Suite 1200 The Woodlands, TX 773800.5786560.0602767%UncommittedSieb Resources PO Box 1107 Richmond, TX 770463.20127040.3334657%CommittedZorro Partners, Ltd. 616 Texas Street Fort Worth, TX 761023.20127040.3334657%Committed	Owner	Net Acres	Unit WI	Status
PO Box 3326 'Tulsa, OK 74101Davoil Inc.0.8529120.088845%CommitteePO Box 122269Fort Worth, TX 76121GW Holdings Inc. (dba Great Western Drilling Ltd.)1.54803840.161254%UncommitteePO Box 1659Midland, TX 79702Javelina Partners3.20126720.3334653%Committee616 Texas StreetFort Worth, TX 761021.12359040.1170407%UncommitteePO Box 21271.12359040.1170407%UncommitteeMidland, TX 797021.816407%CommitteeSabinal Energy, LLC17.43750721.816407%Committee1780 Hughes Landing Blvd., Suite 12000.5786560.0602767%UncommitteeSieb Resources0.5786560.0602767%UncommitteePO Box 11073.20127040.3334657%CommitteeCorro Partners, Ltd.3.20127040.3334657%CommitteeFort Worth, TX 761021.127040.3334657%Committee	333 W. Sheridan Avenue	291.93671	30.410074%	Committed
PO Box 122269 Fort Worth, TX 76121 GW Holdings Inc. (dba Great Western Drilling Ltd.) 1.5480384 0.161254% Uncommitted PO Box 1659 Midland, TX 79702 Javelina Partners 3.2012672 0.3334653% Committed 616 Texas Street Fort Worth, TX 76102 Redfern Enterprises Inc. 1.1235904 0.1170407% Uncommitted PO Box 2127 Midland, TX 79702 Sabinal Energy, LLC 17.4375072 1.816407% Committed 1780 Hughes Landing Blvd., Suite 1200 The Woodlands, TX 77380 Sieb Resources 0.578656 0.0602767% Uncommitted PO Box 1107 Richmond, TX 77046 Zorro Partners, Ltd. 3.2012704 0.3334657% Committed 616 Texas Street Fort Worth, TX 76102	PO Box 3326	0.120048	0.012505%	Uncommitted
PO Box 1659 Midland, TX 79702CommitteeJavelina Partners 616 Texas Street Fort Worth, TX 761023.20126720.3334653%CommitteeRedfern Enterprises Inc. PO Box 2127 Midland, TX 797021.12359040.1170407%UncommittedSabinal Energy, LLC 1780 Hughes Landing Blvd., Suite 1200 The Woodlands, TX 7738017.43750721.816407%CommitteeSieb Resources PO Box 1107 Richmond, TX 770460.5786560.0602767%UncommitteeZorro Partners, Ltd. 616 Texas Street Fort Worth, TX 761023.20127040.3334657%Committee	PO Box 122269	0.852912	0.088845%	Committed
616 Texas Street Fort Worth, TX 761021.12359040.1170407%UncommittedRedfern Enterprises Inc. PO Box 2127 Midland, TX 797021.12359040.1170407%UncommittedSabinal Energy, LLC 1780 Hughes Landing Blvd., Suite 1200 The Woodlands, TX 7738017.43750721.816407%CommittedSieb Resources PO Box 1107 Richmond, TX 770460.5786560.0602767%UncommittedZorro Partners, Ltd. 616 Texas Street Fort Worth, TX 761023.20127040.3334657%Committed	PO Box 1659	1.5480384	0.161254%	Uncommitted
PO Box 2127Midland, TX 79702Sabinal Energy, LLC17.43750721780 Hughes Landing Blvd., Suite 1200The Woodlands, TX 77380Sieb Resources0.578656PO Box 1107Richmond, TX 77046Zorro Partners, Ltd.616 Texas StreetFort Worth, TX 76102	516 Texas Street	3.2012672	0.3334653%	Committed
1780 Hughes Landing Blvd., Suite 1200 The Woodlands, TX 77380Sieb Resources0.578656PO Box 1107 Richmond, TX 77046Zorro Partners, Ltd.3.2012704616 Texas Street Fort Worth, TX 76102	PO Box 2127	1.1235904	0.1170407%	Uncommitted
PO Box 1107 Richmond, TX 77046 Zorro Partners, Ltd. 3.2012704 0.3334657% Committed 616 Texas Street Fort Worth, TX 76102	1780 Hughes Landing Blvd., Suite 1200	17.4375072	1.816407%	Committed
616 Texas Street Fort Worth, TX 76102	PO Box 1107	0.578656	0.0602767%	Uncommitted
TRACT 1 TOTAL 320 33.333333%	516 Texas Street	3.2012704	0.3334657%	Committed
	FRACT 1 TOTAL	320	33.333333%	

Owner []	Net Acres	Unit WI	Status
Devon Energy Production Company, L.P. 333 W. Sheridan Avenue Oklahoma City, OK 73102	291.93671	30.410074%	Committed
Claremont Corporation PO Box 3326 Tulsa, OK 74101	0.120048	0.012505%	Uncommitted
Davoil Inc. PO Box 122269 Fort Worth, TX 76121	0.852912	0.088845%	Committed
GW Holdings Inc. (dba Great Western Drilling Ltd.) PO Box 1659 Midland, TX 79702	1.5480384	0.161254%	Uncommitted
Javelina Partners 616 Texas Street Fort Worth, TX 76102	3.2012672	0.3334653%	Committed
Redfern Enterprises Inc. PO Box 2127 Midland, TX 79702	1.1235904	0.1170407%	Uncommitted
Sabinal Energy, LLC 1780 Hughes Landing Blvd., Suite 1200 The Woodlands, TX 77380	17.4375072	1.816407%	Committed
Sieb Resources PO Box 1107 Richmond, TX 77046	0.578656	0.0602767%	Uncommitted
Zorro Partners, Ltd. 616 Texas Street Fort Worth, TX 76102	3.2012704	0.3334657%	Committed

TRACT 2 OWNERSHIP (S/2 of Section 2-T21S-R27E, being 320 acres)

TRACT 2 TOTAL	320	33.333333%
---------------	-----	------------

Owner	Net Acres	Unit WI	Status
Devon Energy Production Company, L.P. 333 W. Sheridan Avenue Oklahoma City, OK 73102	240	25.00%	Committed
Magnum Hunter Production, Inc. 600 Marienfeld St., Suite 600 Midland, TX	80	8.33333%	Committed
TRACT 3 TOTAL	320	33.333333%	

TRACT 3 OWNERSHIP (S/2 of Section 1-T21S-R27E, being 320 acres)

Released to Imaging: 12/6/2023 7:56:08 AM
--

UNIT RECAPITULATION:

S/2 of Sections 1, 2, and 3 of T21S-R27E; being 960 acres

Devon Energy Production Company, L.P.	85.820148%	WI
Magnum Hunter Production, Inc.	8.333333%	WI
Claremont Corporation	0.02501%	WI
Davoil Inc.	0.17769%	WI
GW Holdings Inc. (dba Great Western Drilling Ltd.)	0.322508%	WI
Javelina Partners	0.6669307%	WI
Redfern Enterprises Inc.	0.2340813%	WI
Sabinal Energy, LLC	3.632814%	WI
Sieb Resources	0.1205533%	WI
Zorro Partners, Ltd.	0.6669313%	WI

UNIT TOTAL: 100% WI

Overriding Royalty Owners

ANINET TO LEEGON DEVITOR TRUCT DTD JUNE 7 2006 ANIN TO LEEGON TRUCTEE
ANN T TOLLEFSON REV LVG TRUST DTD JUNE 7 2006 ANN TOLLEFSON TRUSTEE
BRITT TROWBRIDGE
PENASCO PETROLEUM LLC
TYLER TROWBRIDGE
Tomahawk I, LLC
PATRICIA BOYLE YOUNG
NORBERT M MCCAW
BETH TROWBRIDGE CRAIG
HUDSON NEW MEXICO MIN TRUST
ARD OIL LTD
ROBERTA MCCAW
TER-MACK LP
GENE EDWARD TROWBRIDGE III AKA TREY TROWBRIDGE
ROLLA R HINKLE III
SUDIE MARIE ADAMS
WILLIAM EDWARD STEINMANN JR & PATRICIA ANNE STEINMANN JOINT TENANTS
ESTATE OF GWENDOLYN P RUTLEDGE ALEXIS A SCOTT PERSONAL REP
COLGATE ROYALTIES LP
RONALD L MARCUM & SYLVIA G MARCUM
CRM 2018 LP
WINNIE HELEN HAYES
ESTATE OF HAZEL W. BROOKS KIRKPATRICK
CHESAPEAKE EXPLORATION, LLC
JANET LEWIS
JANET LEWIS ESTATE OF DEAN W. ROWELL
JANET LEWIS ESTATE OF DEAN W. ROWELL SILVERADO OIL & GAS, LLP
JANET LEWIS ESTATE OF DEAN W. ROWELL SILVERADO OIL & GAS, LLP STARRETT ROYALTY, LLC
JANET LEWIS ESTATE OF DEAN W. ROWELL SILVERADO OIL & GAS, LLP STARRETT ROYALTY, LLC TAYBECS ROYALTIES, LLC
JANET LEWIS ESTATE OF DEAN W. ROWELL SILVERADO OIL & GAS, LLP STARRETT ROYALTY, LLC TAYBECS ROYALTIES, LLC PEGASUS RESOURCES, LLC
JANET LEWIS ESTATE OF DEAN W. ROWELL SILVERADO OIL & GAS, LLP STARRETT ROYALTY, LLC TAYBECS ROYALTIES, LLC PEGASUS RESOURCES, LLC MASON OAKS ENERGY HOLDINGS, LLC
JANET LEWIS ESTATE OF DEAN W. ROWELL SILVERADO OIL & GAS, LLP STARRETT ROYALTY, LLC TAYBECS ROYALTIES, LLC PEGASUS RESOURCES, LLC MASON OAKS ENERGY HOLDINGS, LLC KANE RESOURCES, LLC
JANET LEWIS ESTATE OF DEAN W. ROWELL SILVERADO OIL & GAS, LLP STARRETT ROYALTY, LLC TAYBECS ROYALTIES, LLC PEGASUS RESOURCES, LLC MASON OAKS ENERGY HOLDINGS, LLC KANE RESOURCES, LLC SMP SIDECAR TITAN MINERAL HOLDINGS, LP
JANET LEWIS ESTATE OF DEAN W. ROWELL SILVERADO OIL & GAS, LLP STARRETT ROYALTY, LLC TAYBECS ROYALTIES, LLC PEGASUS RESOURCES, LLC MASON OAKS ENERGY HOLDINGS, LLC KANE RESOURCES, LLC SMP SIDECAR TITAN MINERAL HOLDINGS, LP MSH FAMILY REAL ESTATE PARTNERSHIP II, LLC
JANET LEWIS ESTATE OF DEAN W. ROWELL SILVERADO OIL & GAS, LLP STARRETT ROYALTY, LLC TAYBECS ROYALTIES, LLC PEGASUS RESOURCES, LLC MASON OAKS ENERGY HOLDINGS, LLC KANE RESOURCES, LLC SMP SIDECAR TITAN MINERAL HOLDINGS, LP
JANET LEWIS ESTATE OF DEAN W. ROWELL SILVERADO OIL & GAS, LLP STARRETT ROYALTY, LLC TAYBECS ROYALTIES, LLC PEGASUS RESOURCES, LLC MASON OAKS ENERGY HOLDINGS, LLC KANE RESOURCES, LLC SMP SIDECAR TITAN MINERAL HOLDINGS, LP MSH FAMILY REAL ESTATE PARTNERSHIP II, LLC
JANET LEWIS ESTATE OF DEAN W. ROWELL SILVERADO OIL & GAS, LLP STARRETT ROYALTY, LLC TAYBECS ROYALTIES, LLC PEGASUS RESOURCES, LLC MASON OAKS ENERGY HOLDINGS, LLC KANE RESOURCES, LLC SMP SIDECAR TITAN MINERAL HOLDINGS, LP MSH FAMILY REAL ESTATE PARTNERSHIP II, LLC
JANET LEWIS ESTATE OF DEAN W. ROWELL SILVERADO OIL & GAS, LLP STARRETT ROYALTY, LLC TAYBECS ROYALTIES, LLC PEGASUS RESOURCES, LLC MASON OAKS ENERGY HOLDINGS, LLC KANE RESOURCES, LLC SMP SIDECAR TITAN MINERAL HOLDINGS, LP MSH FAMILY REAL ESTATE PARTNERSHIP II, LLC SMP TITAN FLEX, LP
JANET LEWIS ESTATE OF DEAN W. ROWELL SILVERADO OIL & GAS, LLP STARRETT ROYALTY, LLC TAYBECS ROYALTIES, LLC PEGASUS RESOURCES, LLC MASON OAKS ENERGY HOLDINGS, LLC KANE RESOURCES, LLC SMP SIDECAR TITAN MINERAL HOLDINGS, LP MSH FAMILY REAL ESTATE PARTNERSHIP II, LLC SMP TITAN FLEX, LP
JANET LEWIS ESTATE OF DEAN W. ROWELL SILVERADO OIL & GAS, LLP STARRETT ROYALTY, LLC TAYBECS ROYALTIES, LLC PEGASUS RESOURCES, LLC MASON OAKS ENERGY HOLDINGS, LLC KANE RESOURCES, LLC SMP SIDECAR TITAN MINERAL HOLDINGS, LP MSH FAMILY REAL ESTATE PARTNERSHIP II, LLC SMP TITAN FLEX, LP ANN STOTT, WIFE OF HARRY W. STOTT ST. LUKE LUTHERAN CHURCH
JANET LEWIS ESTATE OF DEAN W. ROWELL SILVERADO OIL & GAS, LLP STARRETT ROYALTY, LLC TAYBECS ROYALTIES, LLC PEGASUS RESOURCES, LLC MASON OAKS ENERGY HOLDINGS, LLC KANE RESOURCES, LLC SMP SIDECAR TITAN MINERAL HOLDINGS, LP MSH FAMILY REAL ESTATE PARTNERSHIP II, LLC SMP TITAN FLEX, LP ANN STOTT, WIFE OF HARRY W. STOTT ST. LUKE LUTHERAN CHURCH AMERIPERMIAN HOLDINGS, LLC
JANET LEWIS ESTATE OF DEAN W. ROWELL SILVERADO OIL & GAS, LLP STARRETT ROYALTY, LLC TAYBECS ROYALTIES, LLC PEGASUS RESOURCES, LLC MASON OAKS ENERGY HOLDINGS, LLC KANE RESOURCES, LLC SMP SIDECAR TITAN MINERAL HOLDINGS, LP MSH FAMILY REAL ESTATE PARTNERSHIP II, LLC SMP TITAN FLEX, LP ANN STOTT, WIFE OF HARRY W. STOTT ST. LUKE LUTHERAN CHURCH AMERIPERMIAN HOLDINGS, LLC PENNY MARIE PIEKARSKI
JANET LEWIS ESTATE OF DEAN W. ROWELL SILVERADO OIL & GAS, LLP STARRETT ROYALTY, LLC TAYBECS ROYALTIES, LLC PEGASUS RESOURCES, LLC MASON OAKS ENERGY HOLDINGS, LLC KANE RESOURCES, LLC SMP SIDECAR TITAN MINERAL HOLDINGS, LP MSH FAMILY REAL ESTATE PARTNERSHIP II, LLC SMP TITAN FLEX, LP ANN STOTT, WIFE OF HARRY W. STOTT ST. LUKE LUTHERAN CHURCH AMERIPERMIAN HOLDINGS, LLC PENNY MARIE PIEKARSKI C. EUGENE CORRIHER

Record Title Owners (Lessees of Record)

Magnum Hunter Production, Inc. Devon Energy Production Company, LP Sabinal Energy Operating, LLC Aspen Energy Partners, Ltd.

Pooling List Recapitulation: Full List of Uncommitted Parties/Persons to be Pooled:

CLAREMONT CORPORATION.	WI
GW HOLDINGS INC	WI
SIEB RESOURCES	WI
REDFERN ENTERPRISES INC	WI
ASPEN ENERGY PARTNERS, LTD	RT
STATE OF NEW MEXICO COMMISSION OF PUBLIC LANDS	RI
BUREAU OF LAND MANAGEMENT	RI
ONRR ROYALTY MANAGEMENT PROGRAM	RI
ANN T TOLLEFSON REV LVG TRUST DTD JUNE 7 2006, ANN TOLLEFSON TRUSTEE	ORRI
JOHN W GATES LLC	ORRI
BRITT TROWBRIDGE	ORRI
PENASCO PETROLEUM LLC	ORRI
TYLER TROWBRIDGE	ORRI
TOMAHAWK I, LLC	ORRI
PATRICIA BOYLE YOUNG	ORRI
NORBERT M MCCAW	ORRI
BETH TROWBRIDGE CRAIG	ORRI
HUDSON NEW MEXICO MIN TRUST	ORRI
ARD OIL LTD	ORRI
ROBERTA MCCAW	ORRI
TER-MACK LP	ORRI
GENE EDWARD TROWBRIDGE III AKA TREY TROWBRIDGE	ORRI
ROLLA R HINKLE III	ORRI
SUDIE MARIE ADAMS	ORRI
WILLIAM EDWARD STEINMANN JR & PATRICIA ANNE STEINMANN	ORRI
ESTATE OF GWENDOLYN P RUTLEDGE, ALEXIS A SCOTT PERSONAL REP	ORRI
COLGATE ROYALTIES LP	ORRI
RONALD L MARCUM & SYLVIA G MARCUM	ORRI
CRM 2018 LP	ORRI
WINNIE HELEN HAYES	ORRI
ESTATE OF HAZEL W. BROOKS KIRKPATRICK	ORRI
ESTATE OF HOWARD MORRIS KIRKPATRICK, SR	ORRI
ESTATE OF GEORGE ROBERT HUNTER	ORRI
ESTATE OF MAX HUNTER	ORRI
HOWARD MORRIS KIRKPATRICK, II	ORRI
ESTATE OF JAMES MARK KIRKPATRICK	ORRI
CHESAPEAKE EXPLORATION, LLC	ORRI
JANET LEWIS	ORRI
ESTATE OF DEAN W. ROWELL	ORRI
SILVERADO OIL & GAS, LLP	ORRI
STARRETT ROYALTY, LLC	ORRI
TAYBECS ROYALTIES, LLC	ORRI
PEGASUS RESOURCES, LLC	ORRI
	orad

•



Devon Energy Production Company LP 333 West Sheridan Avenue Oklahoma City, OK 73102 405 552 8002 Phone www.devonenergy.com

August 17, 2023

Sabinal Energy Operating 1780 Hughes Landing Blvd, Suite 1200 The Woodlands, TX 77380

RE: Well Proposals and AFE's Burton Flat 3-1 Fed State Com 335H, 337H, 339H, 623H, 624H, 626H, 824H, 826H, and 827H Located in Portions of Sections 1, 2, & 3, All in T21S-R27E Eddy County, New Mexico

To whom it may concern:

Devon Energy Production Company, L.P. ("Devon"), as Operator, proposes to drill and complete the following nine (9) wells:

- Burton Flat 3-1 Fed State Com 335H as a horizontal well to an approximate landing TVD of 8,647', bottom hole TVD' of 8,852', and approximate TMD of 24,127' into the Bone Spring formation at an approximate SHL of 2,958' FSL and 150' FWL of Section 3-T21S-R27E and an approximate BHL of 3,346' FSL and 20' FEL of Section 1-T21S-R27E, Eddy County, New Mexico (collectively the "Wells"). Enclosed for your review is Devon's AFE.
- Burton Flat 3-1 Fed State Com 337H as a horizontal well to an approximate landing TVD of 8,722', bottom hole TVD' of 8,985', and approximate TMD of 24,202' into the Bone Spring formation at an approximate SHL of 2,156' FSL and 150' FWL of Section 3-T21S-R27E and an approximate BHL of 1,846' FSL and 20' FEL of Section 1-T21S-R27E, Eddy County, New Mexico (collectively the "Wells"). Enclosed for your review is Devon's AFE.
- Burton Flat 3-1 Fed State Com 339H as a horizontal well to an approximate landing TVD of 8,587', bottom hole TVD' of 8,907', and approximate TMD of 24,067' into the Bone Spring formation at an approximate SHL of 205' FSL and 205' FWL of Section 3-T21S-R27E and an approximate BHL of 346' FSL and 20' FEL of Section 1-T21S-R27E, Eddy County, New Mexico (collectively the "Wells"). Enclosed for your review is Devon's AFE.
- Burton Flat 3-1 Fed State Com 623H as a horizontal well to an approximate landing TVD of 8,915', bottom hole TVD' of 9,115', and approximate TMD of 24,395' into the Wolfcamp formation at an approximate SHL of 2,988' FSL and 150' FWL of Section 3-T21S-R27E and an approximate BHL of 3,400' FNL and 20' FEL of Section 1-T21S-R27E, Eddy County, New Mexico (collectively the "Wells"). Enclosed for your review is Devon's AFE.
- Burton Flat 3-1 Fed State Com 624H as a horizontal well to an approximate landing TVD of 8,915', bottom hole TVD' of 9,131', and approximate TMD of 24,395' into the Wolfcamp formation at an approximate SHL of 2,126' FSL and 150' FWL of Section 3-T21S-R27E and an approximate BHL of 2,596' FSL and 20' FEL of Section 1-T21S-R27E, Eddy County, New Mexico (collectively the "Wells"). Enclosed for your review is Devon's AFE.



- Burton Flat 3-1 Fed State Com 626H as a horizontal well to an approximate landing TVD of 8,858', bottom hole TVD' of 9,179', and approximate TMD of 24,338' into the Wolfcamp formation at an approximate SHL of 235' FSL and 205' FWL of Section 3-T21S-R27E and an approximate BHL of 1,096' FSL and 20' FEL of Section 1-T21S-R27E, Eddy County, New Mexico (collectively the "Wells"). Enclosed for your review is Devon's AFE.
- Burton Flat 3-1 Fed State Com 824H as a horizontal well to an approximate landing TVD of 9,244', bottom hole TVD' of 9,508', and approximate TMD of 24,724' into the Wolfcamp formation at an approximate SHL of 2,186' FSL and 150' FWL of Section 3-T21S-R27E and an approximate BHL of 2,221' FSL and 20' FEL of Section 1-T21S-R27E, Eddy County, New Mexico (collectively the "Wells"). Enclosed for your review is Devon's AFE.
- Burton Flat 3-1 Fed State Com 826H as a horizontal well to an approximate landing TVD of 9,280', bottom hole TVD' of 9,572', and approximate TMD of 24,760' into the Wolfcamp formation at an approximate SHL of 175' FSL and 205' FWL of Section 3-T21S-R27E and an approximate BHL of 721' FSL and 20' FEL of Section 1-T21S-R27E, Eddy County, New Mexico (collectively the "Wells"). Enclosed for your review is Devon's AFE.
- Burton Flat 3-1 Fed State Com 827H as a horizontal well to an approximate landing TVD of 9,260', bottom hole TVD' of 9,550', and approximate TMD of 24,740' into the Wolfcamp formation at an approximate SHL of 2,928' FSL and 150' FWL of Section 3-T21S-R27E and an approximate BHL of 3,711' FSL and 20' FEL of Section 1-T21S-R27E, Eddy County, New Mexico (collectively the "Wells"). Enclosed for your review is Devon's AFE.

Devon reserves the right to modify the locations, drilling plans, and total number of wells drilled as described above in order to address surface and subsurface concerns. Devon will advise of any such modifications.

Devon is proposing to drill the Wells under the terms of the modified 2015 AAPL form of Operating Agreement ("JOA"). The JOA(s) will be supplied to those parties interested in participating, upon request.

The JOA will have the following general provisions:

- Devon Energy Production Company, L.P. named as Operator
- 100/300% Non-Consenting Penalty
- Overhead rates of \$8,000 DWR/\$800 PWR
- Contract Areas to match up with NMOCD approved Pooling/Spacing units within portions of Sections 1, 2, and 3 of 21S-27E, Eddy County, NM
- Bone Spring and Wolfcamp formations

Please indicate your election to participate in the drilling and completion of the Wells in the spaces provided below, within 30 days of receipt, by signing and returning one (1) copy of this letter and AFE, along with your well data requirements sheet. A Communization Agreement for said Wells will be supplied for your review and execution at a later date.

If an agreement cannot be reached within 30 days of receipt of this letter by all parties, Devon will apply to the New Mexico Oil Conversation Division for compulsory pooling of your interest into a spacing unit for the Wells, if uncommitted at such time.

Please do not hesitate to contact me at (405) 552-8002 or via email at Andy.Bennett@dvn.com if you have any questions concerning this proposal.

Very truly yours,

Devon Energy Production Company, L.P.

argent

Andy Bennett, CPL Senior Staff Landman

•

Page 4

Sabinal Energy Operating:

To Participate in the proposal of the Burton Flat 3-1 Fed State Com 335H
Not To Participate in the proposal of the Burton Flat 3-1 Fed State Com 335H
To Participate in the proposal of the Burton Flat 3-1 Fed State Com 337H
Not To Participate in the proposal of the Burton Flat 3-1 Fed State Com 337H
To Participate in the proposal of the Burton Flat 3-1 Fed State Com 339H
Not To Participate in the proposal of the Burton Flat 3-1 Fed State Com 339H
To Participate in the proposal of the Burton Flat 3-1 Fed State Com 623H
Not To Participate in the proposal of the Burton Flat 3-1 Fed State Com 623H
To Participate in the proposal of the Burton Flat 3-1 Fed State Com 624H
Not To Participate in the proposal of the Burton Flat 3-1 Fed State Com 624H
To Participate in the proposal of the Burton Flat 3-1 Fed State Com 626H
Not To Participate in the proposal of the Burton Flat 3-1 Fed State Com 626H
To Participate in the proposal of the Burton Flat 3-1 Fed State Com 824H
Not To Participate in the proposal of the Burton Flat 3-1 Fed State Com 824H
To Participate in the proposal of the Burton Flat 3-1 Fed State Com 826H
Not To Participate in the proposal of the Burton Flat 3-1 Fed State Com 826H
To Participate in the proposal of the Burton Flat 3-1 Fed State Com 827H
Not To Participate in the proposal of the Burton Flat 3-1 Fed State Com 827H

.

Page 5

Agreed to and Accepted this _____ day of _____, 2023.

Sabinal Energy Operating:

Signature: _____

Name: ______

Title: _____



AFE # XX-140002.01 Well Name: BURTON FLAT 3-1 FED STATE COM 624H Cost Center Number: 1094558001 Legal Description: SEC 3-21S-27E Revision:

AFE Date: 8/15/2023 State: NM County/Parish: EDDY

Explanation and Justification:

AFE TO DRILL & COMPLETE THE BURTON FLAT 3-1 FED STATE COM 624H

Code	Intangible Description	Drilling Costs	Completion Costs	Dry Hole Costs	Total Costs
6010130	COMPANY LABOR-ADJ	7,357.75	0.00	0.00	7,357.75
6040110	CHEMICALS - OTHER	0.00	211,542.00	0.00	211,542.00
6060100	DYED LIQUID FUELS	256,703.82	444,499.00	0.00	701,202.82
6060130	GASEOUS FUELS	0.00	138,647.00	0.00	138,647.00
6080100	DISPOSAL - SOLIDS	179,856.18	5,354.00	0.00	185,210.18
6080110	DISP-SALTWATER & OTH	0.00	13,650.00	0.00	13,650.00
6080115	DISP VIA PIPELINE SW	0.00	130,380.00	0.00	130,380.00
6090100	FLUIDS - WATER	37,878.80	603,404.00	0.00	641,282.80
6100100	PERMIT SURVEY&TITLE	10,000.00	0.00	0.00	10,000.00
6100110	RIGHT OF WAY	4,500.00	0.00	0.00	4,500.00
6110120	ROAD&SITE PREP M&S	31,166.67	0.00	0.00	31,166.67
6110130	ROAD&SITE PREP SVC	62,333.33	60,181.00	0.00	122,514.33
6120100	I & C SERVICES	0.00	124,162.75	0.00	124,162.75
6130170	COMM SVCS - WAN	5,450.19	0.00	0.00	5,450.19
6130360	RTOC - ENGINEERING	0.00	5,569.00	0.00	5,569.00
6130370	RTOC - GEOSTEERING	14,988.01	0.00	0.00	14,988.01
6140160	ENV-SERVICES	1,000.00	0.00	0.00	1,000.00
6150100	CH LOG PERFRTG&WL SV	0.00	359,318.00	0.00	359,318.00
6160100	MATERIALS & SUPPLIES	13,352.96	0.00	0.00	13,352.96
6170100	PULLING&SWABBING SVC	0.00	2,250.00	0.00	2,250.00
6170110	SNUBBG&COIL TUBG SVC	0.00	212,023.00	0.00	212,023.00
6190100	TRCKG&HL-SOLID&FLUID	135,437.15	0.00	0.00	135,437.15
6190110	TRUCKING&HAUL OF EQP	66,219.77	58,343.00	0.00	124,562.77
6200130	CONSLT & PROJECT SVC	179,311.16	107,732.00	0.00	287,043.16
6230120	SAFETY SERVICES	56,136.93	3,894.00	0.00	60,030.93
6300270	SOLIDS CONTROL SRVCS	105,188.61	0.00	0.00	105,188.61
6310120	STIMULATION SERVICES	0.00	1,595,093.00	0.00	1,595,093.00
6310190	PROPPANT PURCHASE	0.00	1,293,914.00	0.00	1,293,914.00
6310200	CASING & TUBULAR SVC	160,508.01	0.00	0.00	160,508.01
6310250	CEMENTING SERVICES	150,000.00	0.00	0.00	150,000.00
6310280	DAYWORK COSTS	1,094,169.70	0.00	0.00	1,094,169.70
6310300	DIRECTIONAL SERVICES	434,379.92	0.00	0.00	434,379.92
6310310	DRILL BITS	155,057.83	0.00	0.00	155,057.83
6310330	DRILL&COMP FLUID&SVC	398,408.69	44,546.00	0.00	442,954.69
6310370	MOB & DEMOBILIZATION	45,000.00	0.00	0.00	45,000.00
6310380	OPEN HOLE EVALUATION	35,426.22	0.00	0.00	35,426.22
6310480	TSTNG-WELL, PL & OTH	0.00	147,516.00	0.00	147,516.00
6310600	MISC PUMPING SERVICE	0.00	67,175.00	0.00	67,175.00
6320100	EQPMNT SVC-SRF RNTL	230,270.41	246,752.00	0.00	477,022.41
6320110	EQUIP SVC - DOWNHOLE	129,169.44	46,460.00	0.00	175,629.44
6320160	WELDING SERVICES	3,815.13	0.00	0.00	3,815.13
6320190	WATER TRANSFER	0.00	168,461.00	0.00	168,461.00
6350100	CONSTRUCTION SVC	0.00	294,817.71	0.00	294,817.71
6520100	LEGAL FEES	1,000.00	0.00	0.00	1,000.00

Costs on this form are estimates only. Working Interest Owners should not consider these estimates as establishing any limit on the monies which will be required to perform the proposed operation.



AFE # XX-140002.01 Well Name: BURTON FLAT 3-1 FED STATE COM 624H Cost Center Number: 1094558001 Legal Description: SEC 3-21S-27E Revision:

AFE Date: 8/15/ State: NM County/Parish: EDD

8/15/2023 NM EDDY

Code	Intangible Description	Drilling Costs	Completion Costs	Dry Hole Costs	Total Costs
6550100	MISCS COSTS & SERVS	0.00	9,515.00	0.00	9,515.00
6550110	MISCELLANEOUS SVC	56,954.46	0.00	0.00	56,954.46
6550120	OTHER ROUSTABOUT SER	0.00	5,000.00	0.00	5,000.00
6630110	CAPITAL OVERHEAD	15,260.52	54,018.46	0.00	69,278.98
6740340	TAXES OTHER	0.00	33,052.92	0.00	33,052.92
	Total Intangibles	4,076,301.66	6,487,269.84	0.00	10,563,571.50

Code	Tangible Description	Drilling Costs	Completion Costs	Dry Hole Costs	Total Costs
	I&C EQUIPMENT	0.00	135,891.34	0.00	135,891.34
		0.00	41,815.54	0.00	41,815.54
	LOG PERFORATG&WL EQP	0.00	11,250.00	0.00	11,250.00
	SEPARATOR EQUIPMENT	0.00		0.00	
		0.00	391,228.06		391,228.06
	STORAGE VESSEL&TANKS		96,915.00	0.00	96,915.00
		0.00	24,711.63	0.00	24,711.63
		0.00	30,000.00	0.00	30,000.00
	CASG-COND&DRIVE PIPE	25,000.00	0.00	0.00	25,000.00
	TUBING & COMPONENTS	0.00	212,517.00	0.00	212,517.00
6310460	WELLHEAD EQUIPMENT	43,000.00	169,589.00	0.00	212,589.00
6310530	SURFACE CASING	79,310.00	0.00	0.00	79,310.00
6310540	INTERMEDIATE CASING	164,052.00	0.00	0.00	164,052.00
6310560	PROD LINERS&TIEBACKS	914,546.70	0.00	0.00	914,546.70
6310580	CASING COMPONENTS	47,416.63	0.00	0.00	47,416.63
6330100	PIPE,FIT,FLANG,CPLNG	0.00	489,818.75	0.00	489,818.75
	Total Tangibles	1,273,325.33	1,603,736.32	0.00	2,877,061.65

TOTAL ESTIMATED COST

8,091,006.16

0.00

13,440,633.15

WORKING INTEREST OWNER APPROVAL

Company Name:

Signature: Print Name:
Title:
Date:
Email:

5,349,626.99

Note: Please include/attach well requirement data with ballot.



AFE # XX-150471.01 Well Name: BURTON FLAT 3-1 FED STATE COM 626H Cost Center Number: 1094691201 Legal Description: SEC 3-21S-27E Revision:

AFE Date: 8/15/2023 State: NM County/Parish: EDDY

Explanation and Justification:

AFE TO DRILL & COMPLETE THE BURTON FLAT 3-1 FED STATE COM 626H

Code	Intangible Description	Drilling Costs	Completion Costs	Dry Hole Costs	Total Costs
6010130	COMPANY LABOR-ADJ	7,666.03	0.00	0.00	7,666.03
6040110	CHEMICALS - OTHER	0.00	211,542.00	0.00	211,542.00
6060100	DYED LIQUID FUELS	267,459.25	444,499.00	0.00	711,958.25
6060130	GASEOUS FUELS	0.00	138,647.00	0.00	138,647.00
6080100	DISPOSAL - SOLIDS	187,391.83	5,354.00	0.00	192,745.83
6080110	DISP-SALTWATER & OTH	0.00	13,650.00	0.00	13,650.00
6080115	DISP VIA PIPELINE SW	0.00	130,380.00	0.00	130,380.00
6090100	FLUIDS - WATER	39,465.85	603,404.00	0.00	642,869.85
6100100	PERMIT SURVEY&TITLE	10,000.00	0.00	0.00	10,000.00
6100110	RIGHT OF WAY	4,500.00	0.00	0.00	4,500.00
6110120	ROAD&SITE PREP M&S	31,166.67	0.00	0.00	31,166.67
6110130	ROAD&SITE PREP SVC	62,333.33	60,181.00	0.00	122,514.33
6120100	I & C SERVICES	0.00	124,162.75	0.00	124,162.75
6130170	COMM SVCS - WAN	5,678.54	0.00	0.00	5,678.54
6130360	RTOC - ENGINEERING	0.00	5,569.00	0.00	5,569.00
6130370	RTOC - GEOSTEERING	15,615.99	0.00	0.00	15,615.99
6140160	ENV-SERVICES	1,000.00	0.00	0.00	1,000.00
6150100	CH LOG PERFRTG&WL SV	0.00	359,318.00	0.00	359,318.00
6160100	MATERIALS & SUPPLIES	13,912.42	0.00	0.00	13,912.42
6170100	PULLING&SWABBING SVC	0.00	2,250.00	0.00	2,250.00
6170110	SNUBBG&COIL TUBG SVC	0.00	212,023.00	0.00	212,023.00
6190100	TRCKG&HL-SOLID&FLUID	141,111.73	0.00	0.00	141,111.73
6190110	TRUCKING&HAUL OF EQP	68,994.26	58,343.00	0.00	127,337.26
6200130	CONSLT & PROJECT SVC	186,823.97	107,732.00	0.00	294,555.97
6230120	SAFETY SERVICES	58,488.96	3,894.00	0.00	62,382.96
6300270	SOLIDS CONTROL SRVCS	109,595.83	0.00	0.00	109,595.83
6310120	STIMULATION SERVICES	0.00	1,595,093.00	0.00	1,595,093.00
6310190	PROPPANT PURCHASE	0.00	1,293,914.00	0.00	1,293,914.00
6310200	CASING & TUBULAR SVC	167,233.01	0.00	0.00	167,233.01
6310250	CEMENTING SERVICES	165,000.00	0.00	0.00	165,000.00
6310280	DAYWORK COSTS	1,007,787.88	0.00	0.00	1,007,787.88
6310300	DIRECTIONAL SERVICES	452,579.66	0.00	0.00	452,579.66
6310310	DRILL BITS	161,554.47	0.00	0.00	161,554.47
6310330	DRILL&COMP FLUID&SVC	415,101.29	44,546.00	0.00	459,647.29
6310370	MOB & DEMOBILIZATION	45,000.00	0.00	0.00	45,000.00
6310380	OPEN HOLE EVALUATION	36,910.51	0.00	0.00	36,910.51
	TSTNG-WELL, PL & OTH	0.00	147,516.00	0.00	147,516.00
6310600	MISC PUMPING SERVICE	0.00	67,175.00	0.00	67,175.00
6320100	EQPMNT SVC-SRF RNTL	239,918.33	246,752.00	0.00	486,670.33
6320110	EQUIP SVC - DOWNHOLE	134,581.40	46,460.00	0.00	181,041.40
6320160	WELDING SERVICES	3,974.98	0.00	0.00	3,974.98
6320190	WATER TRANSFER	0.00	168,461.00	0.00	168,461.00
	CONSTRUCTION SVC	0.00	294,817.71	0.00	294,817.71
6520100	LEGAL FEES	1,000.00	0.00	0.00	1,000.00

Costs on this form are estimates only. Working Interest Owners should not consider these estimates as establishing any limit on the monies which will be required to perform the proposed operation.



AFE # XX-150471.01 Well Name: BURTON FLAT 3-1 FED STATE COM 626H Cost Center Number: 1094691201 Legal Description: SEC 3-21S-27E Revision:

AFE Date: 8/152023 State: NM County/Parish:

EDDY

Code	Intangible Description	Drilling Costs	Completion Costs	Dry Hole Costs	Total Costs
6550100	MISCS COSTS & SERVS	0.00	9,515.00	0.00	9,515.00
6550110	MISCELLANEOUS SVC	59,340.75	0.00	0.00	59,340.75
6550120	OTHER ROUSTABOUT SER	0.00	5,000.00	0.00	5,000.00
6630110	CAPITAL OVERHEAD	15,899.91	54,018.46	0.00	69,918.37
6740340	TAXES OTHER	0.00	33,052.92	0.00	33,052.92
	Total Intangibles	4,117,086.85	6,487,269.84	0.00	10,604,356.69

	Tangible	Drilling	Completion	Dry Hole	Total
Code	Description	Costs	Costs	Costs	Costs
6120110	I&C EQUIPMENT	0.00	135,891.34	0.00	135,891.34
6120120	MEASUREMENT EQUIP	0.00	41,815.54	0.00	41,815.54
6150110	LOG PERFORATG&WL EQP	0.00	11,250.00	0.00	11,250.00
6300150	SEPARATOR EQUIPMENT	0.00	391,228.06	0.00	391,228.06
6300220	STORAGE VESSEL&TANKS	0.00	96,915.00	0.00	96,915.00
6300230	PUMPS - SURFACE	0.00	24,711.63	0.00	24,711.63
6310130	ARTIFICIAL LIFT EQP	0.00	30,000.00	0.00	30,000.00
6310150	CASG-COND&DRIVE PIPE	25,000.00	0.00	0.00	25,000.00
6310420	TUBING & COMPONENTS	0.00	212,517.00	0.00	212,517.00
6310460	WELLHEAD EQUIPMENT	50,000.00	169,589.00	0.00	219,589.00
6310530	SURFACE CASING	19,215.00	0.00	0.00	19,215.00
6310540	INTERMEDIATE CASING	260,289.00	0.00	0.00	260,289.00
6310560	PROD LINERS&TIEBACKS	828,610.00	0.00	0.00	828,610.00
6310580	CASING COMPONENTS	49,403.30	0.00	0.00	49,403.30
6330100	PIPE,FIT,FLANG,CPLNG	0.00	489,818.75	0.00	489,818.75
	Total Tangibles	1,232,517.30	1,603,736.32	0.00	2,836,253.62

TOTAL ESTIMATED COST

5,349,604.15

8,091,006.16

0.00

13,440,610.31

WORKING INTEREST OWNER APPROVAL

Company Name:

Signature: Print Name: Title: Date: Email:

Note: Please include/attach well requirement data with ballot.



.

Authorization for Expenditure

AFE # XX-150473.01 Well Name: BURTON FLAT 3-1 FED STATE COM 826H Cost Center Number: 1094691401 Legal Description: SEC 3-21S-27E Revision:

AFE Date: 8/15/2023 State: NM County/Parish: EDDY

Explanation and Justification:

AFE TO DRILL & COMPLETE THE BURTON FLAT 3-1 FED STATE COM 826H

Code	Intangible Description	Drilling Costs	Completion Costs	Dry Hole Costs	Total Costs
6010130	COMPANY LABOR-ADJ	7,614.00	0.00	0.00	7,614.00
6040110	CHEMICALS - OTHER	0.00	264,428.00	0.00	264,428.00
6060100	DYED LIQUID FUELS	265,644.01	551,483.00	0.00	817,127.01
6060130	GASEOUS FUELS	0.00	172,697.00	0.00	172,697.00
6080100	DISPOSAL - SOLIDS	186,120.01	5,354.00	0.00	191,474.01
6080110	DISP-SALTWATER & OTH	0.00	13,650.00	0.00	13,650.00
6080115	DISP VIA PIPELINE SW	0.00	93,480.00	0.00	93,480.00
6090100	FLUIDS - WATER	39,198.00	746,689.00	0.00	785,887.00
6100100	PERMIT SURVEY&TITLE	10,000.00	0.00	0.00	10,000.00
6100110	RIGHT OF WAY	4,500.00	0.00	0.00	4,500.00
6110120	ROAD&SITE PREP M&S	26,166.67	0.00	0.00	26,166.67
6110130	ROAD&SITE PREP SVC	52,333.00	48,466.00	0.00	100,799.00
6120100	I & C SERVICES	0.00	99,330.20	0.00	99,330.20
6130170	COMM SVCS - WAN	5,640.00	0.00	0.00	5,640.00
6130360	RTOC - ENGINEERING	0.00	6,961.00	0.00	6,961.00
6130370	RTOC - GEOSTEERING	15,510.00	0.00	0.00	15,510.00
6140160	ENV-SERVICES	1,000.00	0.00	0.00	1,000.00
6150100	CH LOG PERFRTG&WL SV	0.00	372,333.00	0.00	372,333.00
6160100	MATERIALS & SUPPLIES	13,818.00	0.00	0.00	13,818.00
6170100	PULLING&SWABBING SVC	0.00	2,250.00	0.00	2,250.00
6170110	SNUBBG&COIL TUBG SVC	0.00	212,023.00	0.00	212,023.00
6190100	TRCKG&HL-SOLID&FLUID	140,154.01	0.00	0.00	140,154.01
6190110	TRUCKING&HAUL OF EQP	68,526.00	50,686.80	0.00	119,212.80
6200130	CONSLT & PROJECT SVC	185,556.01	123,254.00	0.00	308,810.01
6230120	SAFETY SERVICES	58,092.00	4,734.00	0.00	62,826.00
6300270	SOLIDS CONTROL SRVCS	108,852.00	0.00	0.00	108,852.00
6310120	STIMULATION SERVICES	0.00	1,967,089.00	0.00	1,967,089.00
6310190	PROPPANT PURCHASE	0.00	1,613,861.00	0.00	1,613,861.00
6310200	CASING & TUBULAR SVC	166,098.01	0.00	0.00	166,098.01
6310250	CEMENTING SERVICES	165,000.00	0.00	0.00	165,000.00
6310280	DAYWORK COSTS	1,007,787.88	0.00	0.00	1,007,787.88
6310300	DIRECTIONAL SERVICES	449,508.02	0.00	0.00	449,508.02
6310310	DRILL BITS	160,458.01	0.00	0.00	160,458.01
6310330	DRILL&COMP FLUID&SVC	412,284.02	44,546.00	0.00	456,830.02
6310370	MOB & DEMOBILIZATION	608,000.00	0.00	0.00	608,000.00
6310380	OPEN HOLE EVALUATION	36,660.00	0.00	0.00	36,660.00
6310480	TSTNG-WELL, PL & OTH	0.00	147,516.00	0.00	147,516.00
6310600	MISC PUMPING SERVICE	0.00	83,969.00	0.00	83,969.00
	EQPMNT SVC-SRF RNTL	238,290.01	265,662.00	0.00	503,952.01
6320110	EQUIP SVC - DOWNHOLE	133,668.01	46,460.00	0.00	180,128.01
6320160	WELDING SERVICES	3,948.00	0.00	0.00	3,948.00
6320190	WATER TRANSFER	0.00	206,079.00	0.00	206,079.00
6350100	CONSTRUCTION SVC	0.00	235,854.17	0.00	235,854.17
6520100	LEGAL FEES	1,000.00	0.00	0.00	1,000.00

Costs on this form are estimates only. Working Interest Owners should not consider these estimates as establishing any limit on the monies which will be required to perform the proposed operation.





AFE # XX-150473.01 Well Name: BURTON FLAT 3-1 FED STATE COM 826H Cost Center Number: 1094691401 Legal Description: SEC 3-21S-27E Revision:

AFE Date: 8/15/2023 State: NM County/Parish: EDDY

Code	Intangible Description	Drilling Costs	Completion Costs	Dry Hole Costs	Total Costs
6550100	MISCS COSTS & SERVS	0.00	9,813.00	0.00	9,813.00
6550110	MISCELLANEOUS SVC	58,938.00	0.00	0.00	58,938.00
6550120	OTHER ROUSTABOUT SER	0.00	5,000.00	0.00	5,000.00
6630110	CAPITAL OVERHEAD	15,792.00	47,612.97	0.00	63,404.97
6740340	TAXES OTHER	0.00	31,196.52	0.00	31,196.52
	Total Intangibles	4,646,155.67	7,472,477.66	0.00	12,118,633.33

Code	Tangible Description	Drilling Costs	Completion Costs	Dry Hole Costs	Total Costs
6120110	I&C EQUIPMENT	0.00	108,713.07	0.00	108,713.07
6120120	MEASUREMENT EQUIP	0.00	33,452.43	0.00	33,452.43
6150110	LOG PERFORATG&WL EQP	0.00	11,250.00	0.00	11,250.00
6300150	SEPARATOR EQUIPMENT	0.00	312,982.45	0.00	312,982.45
6300220	STORAGE VESSEL&TANKS	0.00	77,532.00	0.00	77,532.00
6300230	PUMPS - SURFACE	0.00	19,769.30	0.00	19,769.30
6310130	ARTIFICIAL LIFT EQP	0.00	30,000.00	0.00	30,000.00
6310150	CASG-COND&DRIVE PIPE	25,000.00	0.00	0.00	25,000.00
6310420	TUBING & COMPONENTS	0.00	218,477.00	0.00	218,477.00
6310460	WELLHEAD EQUIPMENT	50,000.00	169,589.00	0.00	219,589.00
6310530	SURFACE CASING	19,215.00	0.00	0.00	19,215.00
6310540	INTERMEDIATE CASING	260,289.00	0.00	0.00	260,289.00
6310550	PRODUCTION CASING	847,880.00	0.00	0.00	847,880.00
6310580	CASING COMPONENTS	49,068.00	0.00	0.00	49,068.00
6330100	PIPE,FIT,FLANG,CPLNG	0.00	395,455.00	0.00	395,455.00
	Total Tangibles	1,251,452.00	1,377,220.25	0.00	2,628,672.25

TOTAL ESTIMATED COST

5,897,607.67

8,849,697.91

0.00

14,747,305.58

WORKING INTEREST OWNER APPROVAL

Company Name:

Signature: Print Name:
Title:
Date:
Email:

Note: Please include/attach well requirement data with ballot.

Exhibit A-4: Chronology of Contacts

All WI owners received the Well Proposals in August 2023

Owner	Timeline of Contacts/Discussion
Chevron USA, Inc.	Discussed Well Proposals and JOA with Chevron starting in mid-August all the way up through mid-September. Chevron advised that they would not sign Devon's proposed JOA form, which they have advised us many times in the past in other unitsand that Devon should proceed to compulsory pool Chevron's interest, since we were unable to reach a mutually agreeable JOA form.
Javelina Partners	Devon and Javelina are committed to a JOA form that has written approval from both parties
Zorro Partners, LTD	Devon and Zorro are committed to a JOA form that has written approval from both parties
Sabinal Energy Operating, LLC	Devon and Sabinal are committed to a JOA form that has written approval from both parties
Magnum Hunter Production, Inc.	Discussed Well Proposals and JOA with Magnum Hunter starting in mid-August all the way up through mid- September, and a JOA was provided to them upon request. After the JOA was provided, I have not received any feedback from Magnum Hunter regarding our JOA form or any requested changes, nor have they indicated a desire to sign or not sign the Devon propsoed JOA form.
GW Holdings, Inc. (Great Western Drilling Ltd)	Provided copy of JOA. GW indicated they would sign, but waiting on returned copy
Davoil Inc.	Provided copy of JOA. Davoil indicated they would sign, but waiting on returned copy
Claremont Corporation	Provided copy of JOA. Claremont indicated they would sign, but waiting on returned copy
MRC Permian Company	Discussed Well Proposals and JOA with MRC starting in mid-August all the way up through mid-September, and a JOA was provided to them upon request. After the JOA was provided, I have not received any feedback from MRC regarding our JOA form or any requested changes, nor have they indicated a desire to sign or not sign the Devon propsoed JOA form.
*Additional Owners	*The other owners in these Cases have been largely non-responsive, likely due to the very small nature of their ownership.



TAB 3

Case No. 23910

- Exhibit B: Self-Affirmed Statement of Joseph Dixon, Geologist
- Exhibit B-1: Structure Map
- Exhibit B-2: Gross Isochore
- Exhibit B-3: Cross-Section
- Exhibit B-4: Gun Barrel View
- Exhibit B-5: Generalized Cross-Section

STATE OF NEW MEXICO ENERGY, MINERALS AND NATURAL RESOURCES DEPARTMENT OIL CONSERVATION DIVISION

APPLICATIONS OF DEVON ENERGY PRODUCTION COMPANY, L.P. FOR COMPULSORY POOLING, EDDY COUNTY, NEW MEXICO

Case No. 23910

SELF-AFFIRMED STATEMENT OF JOSEPH DIXON

Joseph Dixon, of lawful age and being first duly sworn, declares as follows:

1. My name is Joseph Dixon, and I am employed by Devon Energy Production Company, L.P. ("Devon") as a petroleum geologist.

2. I have testified previously by affidavit before the Oil Conservation Division ("Division") as an expert witness in petroleum geology. I hold a Bachelor's degree in Geology from Purdue University and a Master's degree in Geology from Oklahoma State University. I have been employed as a petroleum geologist with Devon since June 2013.

3. I am familiar with the applications filed by Devon in these consolidated cases, and I have conducted a geologic study of the Bone Spring and Wolfcamp formations underlying the subject area.

4. The initial targets for Devon's proposed Burton Flat 3-1 wells in the sections of 3, 2 and 1 of 21S-27E are Third Bone Spring Sandstone interval of the Bone Spring formation, and the Wolfcamp XY Sands, A and B intervals of the Wolfcamp formation.

5. **Devon Exhibit B-1** is structure map at the top of the Wolfcamp Formation, with subsea depths marked by contour intervals every 50 feet. I have outlined the proposed spacing units and identified the orientation of the initial wellbores. This exhibit shows that the top of the Wolfcamp formation is gently dipping to the east in this area. I do not observe any faulting, pinch

EXHIBIT	
R	

1

outs, or other geologic impediments to developing the targeted Bone Spring or Wolfcamp intervals with horizontal wells.

6. **Devon Exhibit B-2** is a gross isochore thickness map for the Wolfcamp XY, A & B members of the Wolfcamp Formation with 20' contour interval. This exhibit shows that the reservoir interval targeted by Devon's development plan is of consistent thickness across the proposed unit.

7. **Devon Exhibit B-3** is a cross section for the Bone Spring and Wolfcamp formations using the representative wells depicted on Exhibit B-2. Each well log contains gamma ray, resistivity, and porosity logs. The target interval for the initial well is depicted on the exhibit. The cross-section demonstrates that the targeted interval is continuous across the proposed spacing units.

8. **Devon Exhibit B-4** is a gun barrel representation of the unit, and **Exhibit B-5** is a generalized structural cross section built along the wellbore trajectory.

9. In my opinion, the West-East orientation of the proposed wells is the preferred orientation for horizontal well development in the targeted intervals in this area. The preferred well orientation in this area is West-East so that the wells run sub-perpendicular to the inferred orientation of the maximum horizontal stress. This lay down orientation will efficiently and effectively develop the subject acreage.

10. In my opinion, the granting of Devon's applications is in the best interest of conservation, the prevention of waste, and protection of correlative rights.

11. **Devon Exhibits B-1** to **B-5** were either prepared by me or compiled under my direction and supervision.

[Signature page follows]

2

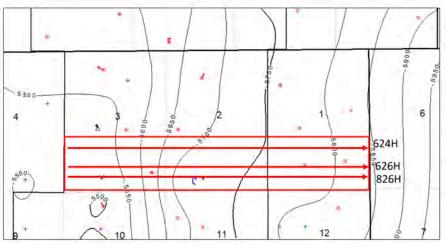
Signature page of Self-Affirmed Statement of Joseph Dixon:

I understand that this Self-Affirmed Statement will be used as written testimony before the Division in Case No. 23910 and affirm that my testimony herein is true and correct, to the best of my knowledge and belief and made under penalty of perjury under the laws of the State of New Mexico.

Joseph Dixon

10/26/2023 Date Signed

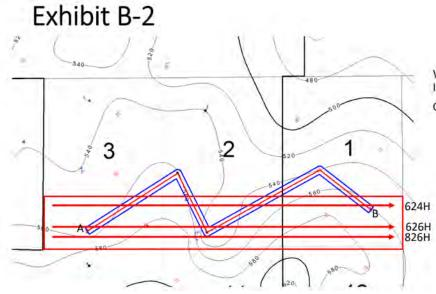
Exhibit B-1



Top of Wolfcamp Formation Structure Map Contour Interval = 50' North

Exhibit B-1 is a structure map showing the depth (subsea) to the top of the Wolfcamp formation, a marker that defines the top of the target interval for the proposed well.





Wolfcamp XY, A and B Gross Isochore Contour Interval = 20'



Exhibit B-2 is a gross isochore of the Wolfcamp XY, A and B target members with a 20' contour interval. Map demonstrates continuity and consistent thickness of the target zone.



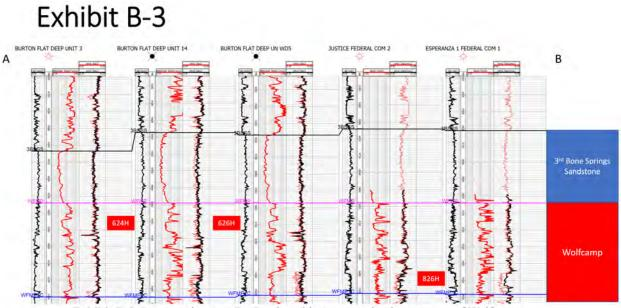


Exhibit B-3 Cross-section A to B. Stratigraphic cross-section hung on top of Wolfcamp. Target interval indicated by well number.

E	XH	IBIT	
	B	-3	
			_

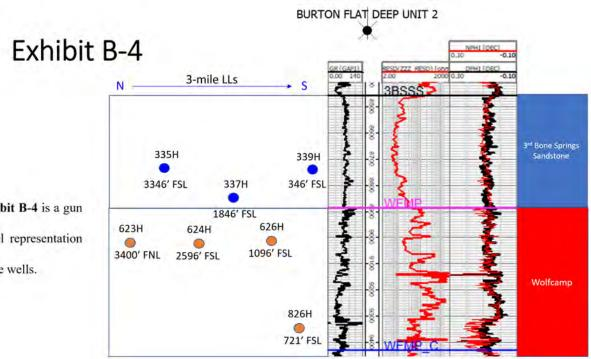



EXHIBIT	
D /	
(D-4	

Exhibit B-4 is a gun barrel representation of the wells.





TAB 4

Case No. 23910

- Exhibit C: Self-Affirmed Statement of Notice, Darin C. Savage
- Exhibit C-1: Notice Letter
- Exhibit C-2: Mailing List
- Exhibit C-3: Affidavit of Publication

STATE OF NEW MEXICO ENERGY, MINERALS AND NATURAL RESOURCES DEPARTMENT OIL CONSERVATION DIVISION

APPLICATION OF DEVON ENERGY PRODUCTION COMPANY, L.P. FOR COMPULSORY POOLING, EDDY COUNTY, NEW MEXICO

Case No. 23910

SELF-AFFIRMED STATEMENT OF NOTICE

I, Darin C. Savage, attorney and authorized representative of Devon Energy Production Company, L.P. ("Devon"), the Applicant herein, being first duly sworn, upon oath, states the following:

1. Notice of the applications and hearing in the above-reference cases was timely sent by certified mail, return receipt requested, through the United States Postal Service on October 12, 2023, to all uncommitted mineral owners sought to be pooled in this proceeding. *See* Exhibit C-2, attached hereto. Copies of notice letters and evidence of mailing to parties are attached hereto as Exhibits C-1 and C-2.

2. Notice was sent to the Carlsbad Current Argus, a newspaper of general circulation in Eddy County, New Mexico, and timely published in said newspaper on October 18, 2023. *See* Exhibit C-3.

[Signature page follows]



Signature page of Self-Affirmed Statement of Darin C. Savage:

I understand that this Self-Affirmed Statement will be used as written testimony before the Division in Case No. 23910 and affirm that my testimony herein is true and correct, to the best of my knowledge and belief and made under penalty of perjury under the laws of the State of New Mexico.

Darin Savage

2023 30/ 101

Date Signed

Received by OCD: 12/5/2023 4:38:52 PM



ABADIE I SCHILL PC

Page 58 of 97

Colorado New Mexico Louisiana Texas Nebraska Kansas Montana Wyoming Oklahoma California North Dakota

October 12, 2023

VIA CERTIFIED MAIL RETURN RECEIPT REQUESTED

TO: ALL INTEREST OWNERS SUBJECT TO POOLING PROCEEDINGS

Re: Application of Devon Energy Production Company, L.P., for a horizontal spacing unit and compulsory pooling, Eddy County, New Mexico
 <u>Burton Flat 3-1 Fed State Com 624H Well</u> (Case No. 23910)
 <u>Burton Flat 3-1 Fed State Com 626H Well</u> (Case No. 23910)
 <u>Burton Flat 3-1 Fed State Com 826H Well</u> (Case No. 23910)

Case No. 23910:

Dear Interest Owners:

This letter is to advise you that Devon Energy Production Company, L.P. ("Devon"), has filed the enclosed application, Case No. 23910, with the New Mexico Oil Conservation Division ("Division") for the compulsory pooling of units in the Wolfcamp formation.

In Case No. 23910, Devon seeks to pool the Wolfcamp formation underlying the S/2 of Sections 1, 2 and 3, Township 21 South, Range 27 East, NMPM, Eddy County, New Mexico, a standard unit encompassing 960.00 acres, more or less, dedicated to the above-referenced 624H, 626H and 826H Wells.

A hearing has been requested before a Division Examiner on November 2, 2023, and the status of the hearing can be monitored through the Division's website. Division hearings will commence at 8:15 a.m., traditionally in Porter Hall at the Oil Conservation Division's Santa Fe Offices located at 1220 South Saint Francis Drive, Santa Fe, New Mexico 87505. However, under current Division policies, the hearing will be conducted remotely online.

For information about remote access and status of the case, you can visit the Division's website at: <u>https://www.emnrd.nm.gov/ocd/hearing-info/</u> or call (505) 476-3441.

You are being notified as an interest owner (subject to title examination) and are not required to attend this hearing, but as an owner of an interest that may be affected by this application, you may appear and present testimony. Failure to appear at that time and become a party of record will preclude you from challenging the matter at a later date.

Parties appearing in cases are required by Division Rule 19.15.4.13.B NMAC to file a Prehearing Statement at least four business days in advance of a scheduled hearing, but in no event later than 5 p.m. mountain time on the Thursday preceding the scheduled hearing date. This statement must be filed at the Division's Santa Fe office at the above specified address and should include: The names of the parties and their attorneys; a concise statement of the case; the names of all witnesses the party will call to testify at the hearing; the approximate time the party will need to present its case; and identification of any procedural matters that are to be resolved prior to the hearing.

If you have any questions about this matter, please contact Andy Bennett at (405) 552-8002 or at Andy.Bennett@dvn.com.

Sincerely,

Darin C. Savage

Attorney for Devon Energy Production Company, L.P.

Net Antoine December Cont (Cont (Con											
	Mail Activity Report - CertifiedPro.net Mailed from 10/9/2023 to 10/15/2023										
	Mailed from 10/9/2023 to 10/15/2023 User Name: abadieschill										
			Generated: 10/26/20								
USPS Article Number 9314869904300113118702	Ownership Type	Date Mailed 10/12/2023	Name 1 CLAREMONT CORPORATION	Name 2	Address 1 PO BOX 3226	City TULSA	State OK	Zip 74101-3226	Mailing Status		Service Options
9314869904300113118702 9314869904300113118719	WI	10/12/2023	GW HOLDINGS INC		PO BOX 3226 PO BOX 1659	MIDLAND	UK TX	79702-1659			Electronic, Certified Mail Electronic, Certified Mail
9314869904300113118726	WI	10/12/2023	ZORRO PARTNERS LTD		616 TEXAS ST	FT WORTH	тх	76102-4612			Electronic, Certified Mail
9314869904300113118733	WI	10/12/2023	DAVOILINC		PO BOX 122269	FORT WORTH	ТΧ	76121-2269			Electronic, Certified Mail
9314869904300113118740	WI	10/12/2023	SIEB RESOURCES		PO BOX 1107	RICHMOND	ТΧ	77406	Delivered		Electronic, Certified Mail
9314869904300113118757	RT, WI	10/12/2023	SABINAL ENERGY LLC	DBA SABINAL ENERGY OPERATING LLC	1780 HUGES LANDING BLVD STE 1200			77380	Delivered		Electronic, Certified Mail
9314869904300113118764 9314869904300113118771	WI	10/12/2023 10/12/2023	JAVELINA PARTNERS REDFERN ENTERPRISES INC		616 TEXAS ST PO BOX 2127	FT WORTH MIDLAND	TX TX	76102-4612 79702-2127			Electronic, Certified Mail Electronic, Certified Mail
9314869904300113118771 9314869904300113118788	RI	10/12/2023	STATE OF NEW MEXICO COMMISSION OF PUBLIC LANDS		PO BOX 2127 PO BOX 1148	SANTA FE	NM	87504-1148			Electronic, Certified Mail
9314869904300113118795	RI	10/12/2023	ONRR ROYALTY MANAGEMENT PROGRAM		PO BOX 25627	DENVER	со	80225-0627			Electronic, Certified Mail
9314869904300113118801		10/12/2023	ANN T TOLLEFSON REV LVG TRUST DTD JUNE 7 2006	ANN TOLLEFSON TRUSTEE	PO BOX 639	STORY	WY	82842	Delivered		Electronic, Certified Mail
9314869904300113118818	ORRI	10/12/2023	JOHN W GATES LLC		706 WEST GRAND STREET	ARTESIA	NM	88210	Delivered		Electronic, Certified Mail
9314869904300113118825	ORRI	10/12/2023	BRITT TROWBRIDGE		2509 23RD AVE SE	ROCHESTER	MN NM	55904	Delivered		Electronic, Certified Mail
9314869904300113118832 9314869904300113118849	ORRI	10/12/2023 10/12/2023	PENASCO PETROLEUM LLC TYLER TROWBRIDGE		PO BOX 2292 9514 CIVIC WAY APT 301	ROSWELL PROSPECT	NM KY	88202-2292 40059-5100			Electronic, Certified Mail Electronic, Certified Mail
9314869904300113118849	ORRI	10/12/2023	Tomahawk I, LLC		3330 LEE PARKWAY, SUITE 210	DALLAS	TX	40059-5100 75219	In-Transit		Electronic, Certified Mail
9314869904300113118863	ORRI	10/12/2023	PATRICIA BOYLE YOUNG		PO BOX 1639	SOLANA BEACH	CA	92075-7639			Electronic, Certified Mail
9314869904300113118870	ORRI	10/12/2023	NORBERT M MCCAW		202 CROSSBOW RD	ARTESIA	NM	88210	Delivered	Return Receipt	Electronic, Certified Mail
9314869904300113118887	ORRI	10/12/2023	BETH TROWBRIDGE CRAIG		5115 KIM LN	CHEYENNE	WY	82009	In-Transit		Electronic, Certified Mail
9314869904300113118894	ORRI	10/12/2023	HUDSON NEW MEXICO MIN TRUST		616 TEXAS ST	FORT WORTH	TX		Delivered		Electronic, Certified Mail
9314869904300113118900 9314869904300113118917	ORRI ORRI	10/12/2023 10/12/2023	ARD OIL LTD ROBERTA MCCAW		PO BOX 101027 202 CROSSBOW RD	FORT WORTH ARTESIA	TX NM	76185 88210	Delivered Delivered		Electronic, Certified Mail Electronic, Certified Mail
9314869904300113118917 9314869904300113118924	ORRI	10/12/2023	TER-MACK LP		124 LARKSPUR LOOP	ARTESIA ALTO	NM	88210 88312	Delivered		Electronic, Certified Mail
9314869904300113118931	-	10/12/2023	GENE EDWARD TROWBRIDGE III AKA TREY TROWBRIDGE		50000 215TH AVE	PLAINVIEW	MN	55964	Delivered		Electronic, Certified Mail
9314869904300113118948	ORRI	10/12/2023	ROLLA R HINKLE III		PO BOX 2292	ROSWELL	NM	88202-2292	Delivered		Electronic, Certified Mail
9314869904300113118955	ORRI	10/12/2023	SUDIE MARIE ADAMS		2351 WET PRONG RD	MULBERRY	TN		Delivered		Electronic, Certified Mail
9314869904300113118962	ORRI	10/12/2023	WILLIAM EDWARD STEINMANN JR	& PATRICIA ANNE STEINMANN	286 LINCOLN HILLS DR	ALTO	NM	88312	Delivered		Electronic, Certified Mail
9314869904300113118979 9314869904300113118986	ORRI	10/12/2023	ESTATE OF GWENDOLYN P RUTLEDGE COLGATE ROYALTIES LP	ALEXIS A SCOTT PERSONAL REP	28 SCOTT PL 300 N MARIENFIELD STE 1000	SANTA FE	NM TX	87507-4396 79701	Delivered		Electronic, Certified Mail
9314869904300113118986 9314869904300113118993		10/12/2023 10/12/2023	COLGATE ROYALTIES LP RONALD L MARCUM & SYLVIA G MARCUM		4574 WEEPING WILLOW DR	MIDLAND EL PASO	TX	79701 79922	Delivered In-Transit		Electronic, Certified Mail Electronic, Certified Mail
9314869904300113119006	ORRI	10/12/2023	CRM 2018 LP		PO BOX 51933	MIDLAND	TX	79710	Delivered		Electronic, Certified Mail
9314869904300113119013	ORRI	10/12/2023	WINNIE HELEN HAYES		107 JADE CIRCLE	KNIGHTDALE	NC	27545	In-Transit		Electronic, Certified Mail
9314869904300113119037	RT, WI	10/12/2023	MAGNUM HUNTER PRODUCTION INC.,	c/o CIMAREX ENERGY CO.	600 MARIENFELD STREET, SUITE 600	MIDLAND	TX	79701	Delivered		Electronic, Certified Mail
9314869904300113119082	ORRI	10/12/2023	ESTATE OF HAZEL W. BROOKS KIRKPATRICK		2131 Pacific Ave Apt 6	Long Beach	CA	90806	Delivered		Electronic, Certified Mail
9314869904300113119099	ORRI	10/12/2023	ESTATE OF HOWARD MORRIS KIRKPATRICK, SR		2131 Pacific Ave Apt 6	Long Beach	CA	90806	Delivered		Electronic, Certified Mail
9314869904300113119105 9314869904300113119112	ORRI ORRI	10/12/2023 10/12/2023	ESTATE OF GEORGE ROBERT HUNTER ESTATE OF MAX HUNTER		401 S. Bell Drivee 4490 Lubbock Dr, Apt D	OKLAHOMA CITY Simi Valley	OK CA	73110 93063	Forwarded In-Transit		Electronic, Certified Mail Electronic, Certified Mail
9314869904300113119112	ORRI	10/12/2023	Howard Morris Kirkpatrick, II		2109 Terra Lane	High Ridge	MO	93063 63049	Delivered		Electronic, Certified Mail
9314869904300113119136	ORRI	10/12/2023	Estate of James Mark Kirkpatrick		219 Elm Street	Paw Paw	MI	49079	In-Transit		Electronic, Certified Mail
9314869904300113119143	ORRI	10/12/2023	CHESAPEAKE EXPLORATION, LLC		6100 N. WESTERN AVE.	OKLAHOMA CITY	OK	73118	Delivered		Electronic, Certified Mail
9314869904300113119150	ORRI	10/12/2023	JANET LEWIS		910 DONNER WAY, #701	SALT LAKE CITY	UT	84111	Forwarded		Electronic, Certified Mail
9314869904300113119167	ORRI	10/12/2023	ESTATE OF DEAN W. ROWELL		PO Box 27156	Salt Lake City	UT	84127	Delivered		Electronic, Certified Mail
9314869904300113119174 9314869904300113119181	ORRI	10/12/2023 10/12/2023	SILVERADO OIL & GAS, LLP STARRETT ROYALTY, LLC		320 S. Boston Ave, Ste 1504 PO Box 52308	Tulsa	OK OK	74103 74152	In-Transit		Electronic, Certified Mail
9314869904300113119181 9314869904300113119198	ORRI	10/12/2023	TAYBECS ROYALTIES, LLC		PO Box 52308 PO Box 220	Tulsa Jenks	OK	74152 74037	In-Transit Delivered		Electronic, Certified Mail Electronic, Certified Mail
9314869904300113119198	ORRI	10/12/2023	PEGASUS RESOURCES, LLC		PO BOX 220 PO BOX 123610	FORT WORTH	TX	76121	In-Transit		Electronic, Certified Mail
9314869904300113119211	ORRI	10/12/2023	MASON OAKS ENERGY HOLDINGS, LLC		6125 LUTHER LANE, #188	DALLAS	ТΧ	75225	In-Transit		Electronic, Certified Mail
9314869904300113119228	ORRI	10/12/2023	KANE RESOURCES, LLC		PO BOX 471096	FORT WORTH	TX	76147	Delivered	Return Receipt	Electronic, Certified Mail
9314869904300113119235		10/12/2023	SMP SIDECAR TITAN MINERAL HOLDINGS, LP		4143 Maple Ave, Ste. 500	Dallas	ТΧ	75219	In-Transit		Electronic, Certified Mail
9314869904300113119242	ORRI	10/12/2023	MSH FAMILY REAL ESTATE PARTNERSHIP II, LLC		4143 Maple Ave, Ste. 500	Dallas	TX	75219	In-Transit		Electronic, Certified Mail
9314869904300113119259 9314869904300113119266	ORRI	10/12/2023 10/12/2023	SMP TITAN FLEX, LP ANN STOTT, WIFE OF HARRY W. STOTT		4143 Maple Ave, Ste. 500 309 BRIDGEBORO ROAD	Dallas MOORESTOWN	TX NJ	75219 08057	In-Transit Delivered		Electronic, Certified Mail Electronic, Certified Mail
9314869904300113119266	ORRI	10/12/2023	ST. LUKE LUTHERAN CHURCH		2 REV DR. ML KING DRIVE	WILLINGBORO	NJ	08057	Delivered		Electronic, Certified Mail
9314869904300113119280	ORRI	10/12/2023	AMERIPERMIAN HOLDINGS, LLC		1733 WOODSTEAD COURT	THE WOODLANDS		77380	Delivered		Electronic, Certified Mail
9314869904300113119297	ORRI	10/12/2023	PENNY MARIE PIEKARSKI		723 SADDLEWOOD CIRCLE	SHENANDOAH	TX		Delivered		Electronic, Certified Mail
9314869904300113119303	ORRI	10/12/2023	C. EUGENE CORRIHER		28875 PERIDO BEACH BLVD, I-1	ORANGE BEACH	AL	36561			Electronic, Certified Mail
9314869904300113119310	ORRI	10/12/2023	LIBERTY OIL AND GAS CORPORATION		PO BOX 430	LIVONIA	LA	70755	In-Transit		Electronic, Certified Mail
9314869904300113119327	RT, ORRI	10/12/2023	XTO HOLDINGS LLC		810 HOUSTON STREET	FORT WORTH	TX	76102			Electronic, Certified Mail
9314869904300113119334 9314869904300113119341	ORRI RT	10/12/2023 10/12/2023	GAP EXPLORATION, LTD. ASPEN ENERGY PARTNERS. LTD		1004 Collier Center Way, Suite 200 1004 Collier Center Way, #200	Naples Naples	FL FL	34110 34110	Delivered Delivered		Electronic, Certified Mail Electronic, Certified Mail
9314869904300113119341		10/12/2023	Bureau of Land Management		620 E. Greene Street	Carlsbad	NM	88220	Delivered		Electronic, Certified Mail
	1 1	.,, 2020								neec.pt	



.

October 17, 2023

Dear Covius Document Services:

The following is in response to your request for proof of delivery on your item with the tracking number: **9314 8699 0430 0113 1193 58**.

Item Details			
Status:	Delivered to Agent for Final Delivery		
Status Date / Time:	October 16, 2023, 02:27 p.m.		
Location:	CARLSBAD, NM 88220		
Postal Product:	First-Class Mail [®]		
Extra Services:	Certified Mail™		
	Return Receipt Electronic		
Recipient Name:	Bureau of Land Management		
Shipment Details			
Weight:	5.0oz		
Recipient Signature			
Signature of Recipient: (Authorized Agent)	Roso II & Roche Burg 620 E GREENE ST, CARLSBAD,		
Address of Recipient:	NM 88220		

Note: Scanned image may reflect a different destination address due to Intended Recipient's delivery instructions on file.

Thank you for selecting the United States Postal Service[®] for your mailing needs. If you require additional assistance, please contact your local Post Office[™] or a Postal representative at 1-800-222-1811.

Sincerely, United States Postal Service[®] 475 L'Enfant Plaza SW Washington, D.C. 20260-0004

Information in this section provided by Covius Document Services, LLC.

October 17, 2023

Dear Covius Document Services:

The following is in response to your request for proof of delivery on your item with the tracking number: **9314 8699 0430 0113 1193 41**.

Item Details	
Status: Status Date / Time: Location: Postal Product: Extra Services:	Delivered, Front Desk/Reception/Mail Room October 16, 2023, 11:41 a.m. NAPLES, FL 34110 First-Class Mail [®] Certified Mail [™] Return Receipt Electronic ASPEN ENERGY PARTNERS_LTD
Recipient Name: Shipment Details	ASI EN ENERGI I ANTINENS ETD
Weight:	3.0oz
Destination Delivery Address	
Street Address: City, State ZIP Code:	1004 COLLIER CENTER WAY STE 200 NAPLES, FL 34110-8469
Recipient Signature	
Signature of Recipient:	
Address of Recipient:	

Note: Scanned image may reflect a different destination address due to Intended Recipient's delivery instructions on file.

Thank you for selecting the United States Postal Service[®] for your mailing needs. If you require additional assistance, please contact your local Post Office[™] or a Postal representative at 1-800-222-1811.

Sincerely, United States Postal Service® 475 L'Enfant Plaza SW Washington, D.C. 20260-0004

Information in this section provided by Covius Document Services, LLC.

October 17, 2023

Dear Covius Document Services:

The following is in response to your request for proof of delivery on your item with the tracking number: **9314 8699 0430 0113 1193 34**.

Item Details	
Status:	Delivered, Front Desk/Reception/Mail Room
Status Date / Time:	October 16, 2023, 11:41 a.m.
Location:	NAPLES, FL 34110
Postal Product:	First-Class Mail®
Extra Services:	Certified Mail™
	Return Receipt Electronic
Recipient Name:	GAP EXPLORATION LTD
Shipment Details	
Weight:	2.0oz
Destination Delivery Address	
Street Address:	1004 COLLIER CENTER WAY STE 200
City, State ZIP Code:	NAPLES, FL 34110-8469
Recipient Signature	
Signature of Recipient:	
Address of Recipient:	

Note: Scanned image may reflect a different destination address due to Intended Recipient's delivery instructions on file.

Thank you for selecting the United States Postal Service[®] for your mailing needs. If you require additional assistance, please contact your local Post Office[™] or a Postal representative at 1-800-222-1811.

Sincerely, United States Postal Service® 475 L'Enfant Plaza SW Washington, D.C. 20260-0004

Information in this section provided by Covius Document Services, LLC.

October 17, 2023

Dear Covius Document Services:

The following is in response to your request for proof of delivery on your item with the tracking number: **9314 8699 0430 0113 1192 97**.

Item Details	
Status:	Delivered, Left with Individual
Status Date / Time:	October 16, 2023, 02:30 p.m.
Location:	SPRING, TX 77381
Postal Product:	First-Class Mail®
Extra Services:	Certified Mail™
	Return Receipt Electronic
Recipient Name:	PENNY MARIE PIEKARSKI
Shipment Details	
Weight:	4.0oz
Destination Delivery Address	
Street Address:	723 SADDLEWOOD CIR
City, State ZIP Code:	SPRING, TX 77381-1057
Recipient Signature	
Signature of Recipient:	Piekerski
Address of Recipient:	TLJ SATH JÅ WUUS

Note: Scanned image may reflect a different destination address due to Intended Recipient's delivery instructions on file.

Thank you for selecting the United States Postal Service[®] for your mailing needs. If you require additional assistance, please contact your local Post Office[™] or a Postal representative at 1-800-222-1811.

Sincerely, United States Postal Service® 475 L'Enfant Plaza SW Washington, D.C. 20260-0004

Information in this section provided by Covius Document Services, LLC.

October 18, 2023

Dear Covius Document Services:

The following is in response to your request for proof of delivery on your item with the tracking number: **9314 8699 0430 0113 1192 80**.

Item Details	
Status:	Delivered, Front Desk/Reception/Mail Room
Status Date / Time:	October 17, 2023, 11:13 a.m.
Location:	SPRING, TX 77380
Postal Product:	First-Class Mail®
Extra Services:	Certified Mail™
	Return Receipt Electronic
Recipient Name:	AMERIPERMIAN HOLDINGS LLC
Shipment Details	
Weight:	4.0oz
Destination Delivery Address	
Street Address:	1733 WOODSTEAD CT
City, State ZIP Code:	SPRING, TX 77380-3401
Recipient Signature	
Signature of Recipient:	Peterson
Address of Recipient:	1733 204

Note: Scanned image may reflect a different destination address due to Intended Recipient's delivery instructions on file.

Thank you for selecting the United States Postal Service[®] for your mailing needs. If you require additional assistance, please contact your local Post Office[™] or a Postal representative at 1-800-222-1811.

Sincerely, United States Postal Service® 475 L'Enfant Plaza SW Washington, D.C. 20260-0004

Information in this section provided by Covius Document Services, LLC.

October 24, 2023

Dear Covius Document Services:

The following is in response to your request for proof of delivery on your item with the tracking number: **9314 8699 0430 0113 1192 66**.

Item Details	
Status:	Delivered, Front Desk/Reception/Mail Room
Status Date / Time:	October 23, 2023, 01:45 p.m.
Location:	MOORESTOWN, NJ 08057
Postal Product:	First-Class Mail®
Extra Services:	Certified Mail™
	Return Receipt Electronic
Recipient Name:	ANN STOTT WIFE OF HARRY W STOTT
Shipment Details	
Weight:	4.0oz
Destination Delivery Address	
Street Address:	309 BRIDGEBORO RD
City, State ZIP Code:	MOORESTOWN, NJ 08057-1419
Recipient Signature	
Signature of Recipient:	
Address of Recipient:	

Note: Scanned image may reflect a different destination address due to Intended Recipient's delivery instructions on file.

Thank you for selecting the United States Postal Service[®] for your mailing needs. If you require additional assistance, please contact your local Post Office[™] or a Postal representative at 1-800-222-1811.

Sincerely, United States Postal Service® 475 L'Enfant Plaza SW Washington, D.C. 20260-0004

Information in this section provided by Covius Document Services, LLC.

October 17, 2023

Dear Covius Document Services:

The following is in response to your request for proof of delivery on your item with the tracking number: **9314 8699 0430 0113 1192 28**.

Item Details				
Status:	Delivered			
Status Date / Time:	October 16, 2023, 09:04 a.m.			
Location:	FORT WORTH, TX 76147			
Postal Product:	First-Class Mail [®]			
Extra Services:	Certified Mail™			
	Return Receipt Electronic			
Recipient Name:	KANE RESOURCES LLC			
Shipment Details				
Weight:	4.0oz			
Destination Delivery Address				
Street Address:	PO BOX 471096			
City, State ZIP Code:	FORT WORTH, TX 76147-1096			
Recipient Signature				
Signature of Recipient:	Name Laboratoria de la Contra de Laboratoria d			
Address of Recipient:	Ready VI Lot 471100 11.11			

Note: Scanned image may reflect a different destination address due to Intended Recipient's delivery instructions on file.

Thank you for selecting the United States Postal Service[®] for your mailing needs. If you require additional assistance, please contact your local Post Office[™] or a Postal representative at 1-800-222-1811.

Sincerely, United States Postal Service® 475 L'Enfant Plaza SW Washington, D.C. 20260-0004

Information in this section provided by Covius Document Services, LLC.

October 17, 2023

Dear Covius Document Services:

The following is in response to your request for proof of delivery on your item with the tracking number: **9314 8699 0430 0113 1191 98**.

Item Details	
Status: Status Date / Time: Location: Postal Product: Extra Services: Recipient Name:	Delivered, PO Box October 16, 2023, 12:38 p.m. JENKS, OK 74037 First-Class Mail [®] Certified Mail [™] Return Receipt Electronic TAYBECS ROYALTIES LLC
Shipment Details	
Weight:	4.0oz
Destination Delivery Address	
Street Address: City, State ZIP Code:	PO BOX 220 JENKS, OK 74037-0220
Recipient Signature	
Signature of Recipient:	Signature X Prind Kans Land Aller
Address of Recipient:	Adding P.U. Bux 220

Note: Scanned image may reflect a different destination address due to Intended Recipient's delivery instructions on file.

Thank you for selecting the United States Postal Service[®] for your mailing needs. If you require additional assistance, please contact your local Post Office[™] or a Postal representative at 1-800-222-1811.

Sincerely, United States Postal Service® 475 L'Enfant Plaza SW Washington, D.C. 20260-0004

Information in this section provided by Covius Document Services, LLC.

October 23, 2023

Dear Covius Document Services:

The following is in response to your request for proof of delivery on your item with the tracking number: **9314 8699 0430 0113 1191 67**.

Item Details			
Status:	Delivered, Individual Picked Up at Post Office		
Status Date / Time:	October 20, 2023, 09:52 a.m.		
Location:	SALT LAKE CITY, UT 84199		
Postal Product:	First-Class Mail [®]		
Extra Services:	Certified Mail™		
	Return Receipt Electronic		
Recipient Name:	ESTATE OF DEAN W ROWELL		
Shipment Details			
Weight:	4.0oz		
Recipient Signature			
	Knystle Nelrin		
Signature of Recipient:	Krystle Nelson		
	PO BOX 27156		
Address of Recipient:	SALT LAKE CITY, UT 84122-0156		

Note: Scanned image may reflect a different destination address due to Intended Recipient's delivery instructions on file.

Thank you for selecting the United States Postal Service[®] for your mailing needs. If you require additional assistance, please contact your local Post Office[™] or a Postal representative at 1-800-222-1811.

Sincerely, United States Postal Service[®] 475 L'Enfant Plaza SW Washington, D.C. 20260-0004

Information in this section provided by Covius Document Services, LLC.

October 18, 2023

Dear Covius Document Services:

The following is in response to your request for proof of delivery on your item with the tracking number: **9314 8699 0430 0113 1191 29**.

Item Details		
Status:	Delivered, Left with Individual	
Status Date / Time:	October 17, 2023, 10:19 a.m.	
Location:	HIGH RIDGE, MO 63049	
Postal Product:	First-Class Mail®	
Extra Services:	Certified Mail™	
	Return Receipt Electronic	
Recipient Name:	Howard Morris Kirkpatrick II	
Shipment Details		
Weight:	4.0oz	
Destination Delivery Address		
Street Address:	2109 TERRA LN	
City, State ZIP Code:	HIGH RIDGE, MO 63049-1828	
Recipient Signature		
Signature of Recipient:	Um Kim Kickpatrick	
Address of Recipient:	2/09 Tenad	

Note: Scanned image may reflect a different destination address due to Intended Recipient's delivery instructions on file.

Thank you for selecting the United States Postal Service[®] for your mailing needs. If you require additional assistance, please contact your local Post Office[™] or a Postal representative at 1-800-222-1811.

Sincerely, United States Postal Service® 475 L'Enfant Plaza SW Washington, D.C. 20260-0004

Information in this section provided by Covius Document Services, LLC.

October 17, 2023

Dear Covius Document Services:

The following is in response to your request for proof of delivery on your item with the tracking number: **9314 8699 0430 0113 1190 99**.

Item Details	
Status: Status Date / Time: Location: Postal Product: Extra Services: Recipient Name:	Delivered, Left with Individual October 16, 2023, 10:26 a.m. LONG BEACH, CA 90806 First-Class Mail [®] Certified Mail [™] Return Receipt Electronic ESTATE OF HOWARD MORRIS KIRKPATRICK SR
Shipment Details	
Weight:	4.0oz
Destination Delivery Address	
Street Address: City, State ZIP Code:	2131 PACIFIC AVE LONG BEACH, CA 90806-4513
Recipient Signature	
Signature of Recipient:	A HOME AND A
Address of Recipient:	

Note: Scanned image may reflect a different destination address due to Intended Recipient's delivery instructions on file.

Thank you for selecting the United States Postal Service[®] for your mailing needs. If you require additional assistance, please contact your local Post Office[™] or a Postal representative at 1-800-222-1811.

Sincerely, United States Postal Service® 475 L'Enfant Plaza SW Washington, D.C. 20260-0004

Information in this section provided by Covius Document Services, LLC.

October 17, 2023

Dear Covius Document Services:

The following is in response to your request for proof of delivery on your item with the tracking number: **9314 8699 0430 0113 1190 82**.

Item Details	
Status:	Delivered, Left with Individual
Status Date / Time:	October 16, 2023, 10:26 a.m.
Location:	LONG BEACH, CA 90806
Postal Product: Extra Services:	First-Class Mail®
Extra Services:	Certified Mail™ Return Respiret Electronic
Recipient Name:	Return Receipt Electronic ESTATE OF HAZEL W BROOKS KIRKPATRICK
Shipment Details	
Weight:	4.0oz
Destination Delivery Address	
Street Address:	2131 PACIFIC AVE
City, State ZIP Code:	LONG BEACH, CA 90806-4513
Recipient Signature	
Signature of Recipient:	A Production of the second sec
Address of Recipient:	

Note: Scanned image may reflect a different destination address due to Intended Recipient's delivery instructions on file.

Thank you for selecting the United States Postal Service[®] for your mailing needs. If you require additional assistance, please contact your local Post Office[™] or a Postal representative at 1-800-222-1811.

Sincerely, United States Postal Service® 475 L'Enfant Plaza SW Washington, D.C. 20260-0004

Information in this section provided by Covius Document Services, LLC.

October 20, 2023

Dear Covius Document Services:

The following is in response to your request for proof of delivery on your item with the tracking number: **9314 8699 0430 0113 1190 51**.

Item Details	
Status:	Delivered
Status Date / Time:	October 19, 2023, 12:52 p.m.
Location:	MIDLAND, TX 79705
Postal Product:	First-Class Mail®
Extra Services:	Certified Mail™
	Return Receipt Electronic
Recipient Name:	G4 RESOURCES LP
Shipment Details	
Weight:	3.0oz
Recipient Signature	
Signature of Recipient:	X X Solution Josh wa Gonor
Address of Recipient:	Many Mana Mana

Note: Scanned image may reflect a different destination address due to Intended Recipient's delivery instructions on file.

Thank you for selecting the United States Postal Service[®] for your mailing needs. If you require additional assistance, please contact your local Post Office[™] or a Postal representative at 1-800-222-1811.

Sincerely, United States Postal Service® 475 L'Enfant Plaza SW Washington, D.C. 20260-0004

Information in this section provided by Covius Document Services, LLC.

October 19, 2023

Dear Covius Document Services:

The following is in response to your request for proof of delivery on your item with the tracking number: **9314 8699 0430 0113 1190 37**.

Item Details	
Status:	Delivered, Left with Individual
Status Date / Time:	October 18, 2023, 10:36 a.m.
Location:	MIDLAND, TX 79706
Postal Product:	First-Class Mail®
Extra Services:	Certified Mail™
	Return Receipt Electronic
Recipient Name:	MAGNUM HUNTER PRODUCTION INC coCIMAREX
Shipment Details	
Weight:	5.0oz
Recipient Signature	
Signature of Recipient:	
Address of Recipient:	601

Note: Scanned image may reflect a different destination address due to Intended Recipient's delivery instructions on file.

Thank you for selecting the United States Postal Service[®] for your mailing needs. If you require additional assistance, please contact your local Post Office[™] or a Postal representative at 1-800-222-1811.

Sincerely, United States Postal Service[®] 475 L'Enfant Plaza SW Washington, D.C. 20260-0004

Information in this section provided by Covius Document Services, LLC.

October 18, 2023

Dear Covius Document Services:

The following is in response to your request for proof of delivery on your item with the tracking number: **9314 8699 0430 0113 1190 20**.

Item Details	
Status:	Delivered, Left with Individual
Status Date / Time:	October 17, 2023, 10:05 a.m.
Location:	MIDLAND, TX 79706
Postal Product:	First-Class Mail®
Extra Services:	Certified Mail™
	Return Receipt Electronic
Recipient Name:	CHEVRON USA INC
Shipment Details	
Weight:	3.0oz
Destination Delivery Address	
Street Address:	6301 DEAUVILLE
City, State ZIP Code:	MIDLAND, TX 79706-2964
Recipient Signature	
Signature of Recipient:	MARTIN NEST'A BREM
Address of Recipient:	

Note: Scanned image may reflect a different destination address due to Intended Recipient's delivery instructions on file.

Thank you for selecting the United States Postal Service[®] for your mailing needs. If you require additional assistance, please contact your local Post Office[™] or a Postal representative at 1-800-222-1811.

Sincerely, United States Postal Service® 475 L'Enfant Plaza SW Washington, D.C. 20260-0004

Information in this section provided by Covius Document Services, LLC.

October 27, 2023

Dear Covius Document Services:

The following is in response to your request for proof of delivery on your item with the tracking number: **9314 8699 0430 0113 1190 13**.

Item Details	
Status: Status Date / Time: Location: Postal Product: Extra Services: Recipient Name:	Delivered, Individual Picked Up at Post Office October 26, 2023, 04:13 p.m. KNIGHTDALE, NC 27545 First-Class Mail [®] Certified Mail [™] Return Receipt Electronic WINNIE HELEN HAYES
Shipment Details	
Weight:	5.0oz
Destination Delivery Address	
Street Address: City, State ZIP Code:	107 JADE CIR KNIGHTDALE, NC 27545-7252
Recipient Signature	
Signature of Recipient:	Art HAYES
Address of Recipient:	107 JADE CIR KNIGHTDALE, NG 27545-7252

Note: Scanned image may reflect a different destination address due to Intended Recipient's delivery instructions on file.

Thank you for selecting the United States Postal Service[®] for your mailing needs. If you require additional assistance, please contact your local Post Office[™] or a Postal representative at 1-800-222-1811.

Sincerely, United States Postal Service® 475 L'Enfant Plaza SW Washington, D.C. 20260-0004

Information in this section provided by Covius Document Services, LLC.

October 17, 2023

Dear Covius Document Services:

The following is in response to your request for proof of delivery on your item with the tracking number: **9314 8699 0430 0113 1190 06**.

Item Details	
Status:	Delivered
Status Date / Time:	October 16, 2023, 12:20 p.m.
Location:	MIDLAND, TX 79705
Postal Product:	First-Class Mail®
Extra Services:	Certified Mail™
	Return Receipt Electronic
Recipient Name:	CRM 2018 LP
Shipment Details	
Weight:	5.0oz
Recipient Signature	
Signature of Recipient:	Martin X. <u>Albui ficha forn</u> Min Ellenie Richarden
Address of Recipient:	Callery Addimer Fold 35, 514 33, 52 INJ, 52 IN

Note: Scanned image may reflect a different destination address due to Intended Recipient's delivery instructions on file.

Thank you for selecting the United States Postal Service[®] for your mailing needs. If you require additional assistance, please contact your local Post Office[™] or a Postal representative at 1-800-222-1811.

Sincerely, United States Postal Service® 475 L'Enfant Plaza SW Washington, D.C. 20260-0004

Information in this section provided by Covius Document Services, LLC.

October 17, 2023

Dear Covius Document Services:

The following is in response to your request for proof of delivery on your item with the tracking number: **9314 8699 0430 0113 1189 86**.

Item Details	
Status: Status Date / Time: Location: Postal Product: Extra Services:	Delivered, Left with Individual October 16, 2023, 12:57 p.m. MIDLAND, TX 79701 First-Class Mail®
Recipient Name: Shipment Details	Certified Mail™ Return Receipt Electronic COLGATE ROYALTIES LP
Weight:	5.0oz
Destination Delivery Address	
Street Address: City, State ZIP Code:	300 N MARIENFELD ST STE 1000 MIDLAND, TX 79701-4688
Recipient Signature	
Signature of Recipient:	C.K.d. C.Kalad
Address of Recipient:	706 Man

Note: Scanned image may reflect a different destination address due to Intended Recipient's delivery instructions on file.

Thank you for selecting the United States Postal Service[®] for your mailing needs. If you require additional assistance, please contact your local Post Office[™] or a Postal representative at 1-800-222-1811.

Sincerely, United States Postal Service® 475 L'Enfant Plaza SW Washington, D.C. 20260-0004

Information in this section provided by Covius Document Services, LLC.

October 18, 2023

Dear Covius Document Services:

The following is in response to your request for proof of delivery on your item with the tracking number: **9314 8699 0430 0113 1189 62**.

Item Details	
Status:	Delivered, Individual Picked Up at Post Office
Status Date / Time:	October 17, 2023, 12:02 p.m.
Location:	ALTO, NM 88312
Postal Product:	First-Class Mail®
Extra Services:	Certified Mail™
	Return Receipt Electronic
Recipient Name:	WILLIAM EDWARD STEINMANN JR PATRICIA ANNE STEI
Shipment Details	
Weight:	5.0oz
Destination Delivery Address	
Street Address:	286 LINCOLN HILLS DR
City, State ZIP Code:	ALTO, NM 88312-8137
Recipient Signature	
Signature of Recipient:	Va
	P. Steinmany
	286 LINCOLN HILLS DR ALTO, NM 88312-8137
Address of Recipient:	

Note: Scanned image may reflect a different destination address due to Intended Recipient's delivery instructions on file.

Thank you for selecting the United States Postal Service[®] for your mailing needs. If you require additional assistance, please contact your local Post Office[™] or a Postal representative at 1-800-222-1811.

Sincerely, United States Postal Service[®] 475 L'Enfant Plaza SW Washington, D.C. 20260-0004

Information in this section provided by Covius Document Services, LLC.

October 20, 2023

Dear Covius Document Services:

The following is in response to your request for proof of delivery on your item with the tracking number: **9314 8699 0430 0113 1189 55**.

Item Details	
Status:	Delivered, Left with Individual
Status Date / Time:	October 19, 2023, 12:53 p.m.
Location:	MULBERRY, TN 37359
Postal Product:	First-Class Mail®
Extra Services:	Certified Mail™
	Return Receipt Electronic
Recipient Name:	SUDIE MARIE ADAMS
Shipment Details	
Weight:	5.0oz
Destination Delivery Address	
Street Address:	2351 WET PRONG RD
City, State ZIP Code:	MULBERRY, TN 37359-5850
Recipient Signature	
	Swan Roy and
Signature of Recipient:	Surve Adams
Address of Recipient:	2351 WET PRONG RD, MULBERRY, TN 37359

Note: Scanned image may reflect a different destination address due to Intended Recipient's delivery instructions on file.

Thank you for selecting the United States Postal Service[®] for your mailing needs. If you require additional assistance, please contact your local Post Office[™] or a Postal representative at 1-800-222-1811.

Sincerely, United States Postal Service® 475 L'Enfant Plaza SW Washington, D.C. 20260-0004

Information in this section provided by Covius Document Services, LLC.

October 18, 2023

Dear Covius Document Services:

The following is in response to your request for proof of delivery on your item with the tracking number: **9314 8699 0430 0113 1189 48**.

Item Details	
Status:	Delivered, Individual Picked Up at Post Office
Status Date / Time:	October 17, 2023, 10:31 a.m.
Location:	ROSWELL, NM 88201
Postal Product:	First-Class Mail®
Extra Services:	Certified Mail™
	Return Receipt Electronic
Recipient Name:	ROLLA R HINKLE III
Shipment Details	
Weight:	5.0oz
Recipient Signature	
Signature of Recipient:	
Address of Recipient:	PO BOX 2292 Roswell, NM 88202-2282

Note: Scanned image may reflect a different destination address due to Intended Recipient's delivery instructions on file.

Thank you for selecting the United States Postal Service[®] for your mailing needs. If you require additional assistance, please contact your local Post Office[™] or a Postal representative at 1-800-222-1811.

Sincerely, United States Postal Service[®] 475 L'Enfant Plaza SW Washington, D.C. 20260-0004

Information in this section provided by Covius Document Services, LLC.

October 18, 2023

Dear Covius Document Services:

The following is in response to your request for proof of delivery on your item with the tracking number: **9314 8699 0430 0113 1189 31**.

Item Details	
Status:	Delivered, Left with Individual
Status Date / Time:	October 17, 2023, 01:24 p.m.
Location:	PLAINVIEW, MN 55964
Postal Product:	First-Class Mail®
Extra Services:	Certified Mail™
Recipient Name:	Return Receipt Electronic GENE EDWARD TROWBRIDGE III AKA TREY TROWBRIDGE
Shipment Details	
Weight:	5.0oz
Destination Delivery Address	
Street Address:	50000 215TH AVE
City, State ZIP Code:	PLAINVIEW, MN 55964-1902
Recipient Signature	
Signature of Recipient:	
Address of Recipient:	$\langle \rangle \rangle \langle \rangle$

Note: Scanned image may reflect a different destination address due to Intended Recipient's delivery instructions on file.

Thank you for selecting the United States Postal Service[®] for your mailing needs. If you require additional assistance, please contact your local Post Office[™] or a Postal representative at 1-800-222-1811.

Sincerely, United States Postal Service[®] 475 L'Enfant Plaza SW Washington, D.C. 20260-0004

Information in this section provided by Covius Document Services, LLC.

October 18, 2023

Dear Covius Document Services:

The following is in response to your request for proof of delivery on your item with the tracking number: **9314 8699 0430 0113 1189 17**.

Item Details	
Status: Status Date / Time: Location: Postal Product: Extra Services:	Delivered, Left with Individual October 17, 2023, 01:55 p.m. ARTESIA, NM 88210 First-Class Mail [®] Certified Mail [™] Return Receipt Electronic
Recipient Name: Shipment Details	ROBERTA MCCAW
Weight:	5.0oz
Destination Delivery Address	
Street Address: City, State ZIP Code:	202 CROSSBOW RD ARTESIA, NM 88210-9506
Recipient Signature	
Signature of Recipient:	Mush Me. w Norbent Mar 2029.Nost
Address of Recipient:	202 CNOST

Note: Scanned image may reflect a different destination address due to Intended Recipient's delivery instructions on file.

Thank you for selecting the United States Postal Service[®] for your mailing needs. If you require additional assistance, please contact your local Post Office[™] or a Postal representative at 1-800-222-1811.

Sincerely, United States Postal Service® 475 L'Enfant Plaza SW Washington, D.C. 20260-0004

Information in this section provided by Covius Document Services, LLC.

October 17, 2023

Dear Covius Document Services:

The following is in response to your request for proof of delivery on your item with the tracking number: **9314 8699 0430 0113 1189 00**.

Item Details	
Status:	Delivered
Status Date / Time:	October 16, 2023, 11:56 a.m.
Location:	FORT WORTH, TX 76109
Postal Product:	First-Class Mail®
Extra Services:	Certified Mail™
	Return Receipt Electronic
Recipient Name:	ARD OIL LTD
Shipment Details	
Weight:	5.0oz
Recipient Signature	
Signature of Recipient:	Bunnie Stackton
Address of Recipient:	NIGT A

Note: Scanned image may reflect a different destination address due to Intended Recipient's delivery instructions on file.

Thank you for selecting the United States Postal Service[®] for your mailing needs. If you require additional assistance, please contact your local Post Office[™] or a Postal representative at 1-800-222-1811.

Sincerely, United States Postal Service® 475 L'Enfant Plaza SW Washington, D.C. 20260-0004

Information in this section provided by Covius Document Services, LLC.

October 17, 2023

Dear Covius Document Services:

The following is in response to your request for proof of delivery on your item with the tracking number: **9314 8699 0430 0113 1188 94**.

Item Details	
Status:	Delivered, Front Desk/Reception/Mail Room
Status Date / Time:	October 16, 2023, 01:33 p.m.
Location:	FORT WORTH, TX 76102
Postal Product:	First-Class Mail®
Extra Services:	Certified Mail™
	Return Receipt Electronic
Recipient Name:	HUDSON NEW MEXICO MIN TRUST
Shipment Details	
Weight:	5.0oz
Destination Delivery Address	
Street Address:	616 TEXAS ST
City, State ZIP Code:	FORT WORTH, TX 76102-4612
Recipient Signature	
Signature of Recipient:	
Address of Recipient:	

Note: Scanned image may reflect a different destination address due to Intended Recipient's delivery instructions on file.

Thank you for selecting the United States Postal Service[®] for your mailing needs. If you require additional assistance, please contact your local Post Office[™] or a Postal representative at 1-800-222-1811.

Sincerely, United States Postal Service® 475 L'Enfant Plaza SW Washington, D.C. 20260-0004

Information in this section provided by Covius Document Services, LLC.

October 18, 2023

Dear Covius Document Services:

The following is in response to your request for proof of delivery on your item with the tracking number: **9314 8699 0430 0113 1188 70**.

Item Details	
Status: Status Date / Time: Location: Postal Product: Extra Services: Recipient Name:	Delivered, Left with Individual October 17, 2023, 01:55 p.m. ARTESIA, NM 88210 First-Class Mail [®] Certified Mail [™] Return Receipt Electronic NORBERT M MCCAW
Shipment Details	
Weight:	5.0oz
Destination Delivery Address	
Street Address: City, State ZIP Code:	202 CROSSBOW RD ARTESIA, NM 88210-9506
Recipient Signature	
Signature of Recipient:	Mush Me. w Norbent Man 2029 Nost
Address of Recipient:	202 CNOSIL

Note: Scanned image may reflect a different destination address due to Intended Recipient's delivery instructions on file.

Thank you for selecting the United States Postal Service[®] for your mailing needs. If you require additional assistance, please contact your local Post Office[™] or a Postal representative at 1-800-222-1811.

Sincerely, United States Postal Service® 475 L'Enfant Plaza SW Washington, D.C. 20260-0004

Information in this section provided by Covius Document Services, LLC.

October 20, 2023

Dear Covius Document Services:

The following is in response to your request for proof of delivery on your item with the tracking number: **9314 8699 0430 0113 1188 63**.

Item Details	
Status:	Delivered
Status Date / Time:	October 19, 2023, 10:34 a.m.
Location:	SOLANA BEACH, CA 92075
Postal Product:	First-Class Mail®
Extra Services:	Certified Mail™
	Return Receipt Electronic
Recipient Name:	PATRICIA BOYLE YOUNG
Shipment Details	
Weight:	5.0oz
Destination Delivery Address	
Street Address:	PO BOX 1639
City, State ZIP Code:	SOLANA BEACH, CA 92075-7639
Recipient Signature	
Signature of Recipient:	Delivery Section Spream X Pread Kans K K K K K K K K K
Address of Recipient:	Leley Address

Note: Scanned image may reflect a different destination address due to Intended Recipient's delivery instructions on file.

Thank you for selecting the United States Postal Service[®] for your mailing needs. If you require additional assistance, please contact your local Post Office[™] or a Postal representative at 1-800-222-1811.

Sincerely, United States Postal Service® 475 L'Enfant Plaza SW Washington, D.C. 20260-0004

Information in this section provided by Covius Document Services, LLC.

October 18, 2023

Dear Covius Document Services:

The following is in response to your request for proof of delivery on your item with the tracking number: **9314 8699 0430 0113 1188 25**.

Item Details	
Status:	Delivered to Agent for Final Delivery
Status Date / Time:	October 17, 2023, 12:50 p.m.
Location:	ROCHESTER, MN 55904
Postal Product:	First-Class Mail®
Extra Services:	Certified Mail™
	Return Receipt Electronic
Recipient Name:	BRITT TROWBRIDGE
Shipment Details	
Weight:	5.0oz
Recipient Signature	
Signature of Recipient: (Authorized Agent)	
Address of Recipient:	1 750% 73 July

Note: Scanned image may reflect a different destination address due to Intended Recipient's delivery instructions on file.

Thank you for selecting the United States Postal Service[®] for your mailing needs. If you require additional assistance, please contact your local Post Office[™] or a Postal representative at 1-800-222-1811.

Sincerely, United States Postal Service[®] 475 L'Enfant Plaza SW Washington, D.C. 20260-0004

Information in this section provided by Covius Document Services, LLC.

October 18, 2023

Dear Covius Document Services:

The following is in response to your request for proof of delivery on your item with the tracking number: **9314 8699 0430 0113 1188 01**.

Item Details	
Status:	Delivered, Individual Picked Up at Post Office
Status Date / Time:	October 17, 2023, 11:59 a.m.
Location:	STORY, WY 82842
Postal Product:	First-Class Mail®
Extra Services:	Certified Mail™
	Return Receipt Electronic
Recipient Name:	ANN T TOLLEFSON REV LVG TRUST DTD JUNE 7 2006 AN
Shipment Details	
Weight:	5.0oz
Destination Delivery Address	
Street Address:	PO BOX 639
City, State ZIP Code:	STORY, WY 82842-0639
Recipient Signature	
Signature of Recipient:	4
	Ann Tolletson
	PO BOX 639
Address of Recipient:	STORY, WY 82842-0639

Note: Scanned image may reflect a different destination address due to Intended Recipient's delivery instructions on file.

Thank you for selecting the United States Postal Service[®] for your mailing needs. If you require additional assistance, please contact your local Post Office[™] or a Postal representative at 1-800-222-1811.

Sincerely, United States Postal Service[®] 475 L'Enfant Plaza SW Washington, D.C. 20260-0004

Information in this section provided by Covius Document Services, LLC.

October 19, 2023

Dear Covius Document Services:

The following is in response to your request for proof of delivery on your item with the tracking number: **9314 8699 0430 0113 1187 71**.

Item Details	
Status:	Delivered, Front Desk/Reception/Mail Room
Status Date / Time:	October 18, 2023, 11:17 a.m.
Location:	MIDLAND, TX 79701
Postal Product:	First-Class Mail®
Extra Services:	Certified Mail™
	Return Receipt Electronic
Recipient Name:	REDFERN ENTERPRISES INC
Shipment Details	
Weight:	5.0oz
Recipient Signature	
Signature of Recipient:	Maria Daria Maria Parra
Address of Recipient:	2127

Note: Scanned image may reflect a different destination address due to Intended Recipient's delivery instructions on file.

Thank you for selecting the United States Postal Service[®] for your mailing needs. If you require additional assistance, please contact your local Post Office[™] or a Postal representative at 1-800-222-1811.

Sincerely, United States Postal Service[®] 475 L'Enfant Plaza SW Washington, D.C. 20260-0004

Information in this section provided by Covius Document Services, LLC.

October 17, 2023

Dear Covius Document Services:

The following is in response to your request for proof of delivery on your item with the tracking number: **9314 8699 0430 0113 1187 64**.

Item Details	
Status: Status Date / Time: Location: Postal Product: Extra Services:	Delivered, Front Desk/Reception/Mail Room October 16, 2023, 01:33 p.m. FORT WORTH, TX 76102 First-Class Mail [®] Certified Mail™
Recipient Name:	Return Receipt Electronic JAVELINA PARTNERS
Shipment Details	
Weight:	5.0oz
Destination Delivery Address	
Street Address: City, State ZIP Code:	616 TEXAS ST FORT WORTH, TX 76102-4612
Recipient Signature	
Signature of Recipient:	
Address of Recipient:	

Note: Scanned image may reflect a different destination address due to Intended Recipient's delivery instructions on file.

Thank you for selecting the United States Postal Service[®] for your mailing needs. If you require additional assistance, please contact your local Post Office[™] or a Postal representative at 1-800-222-1811.

Sincerely, United States Postal Service® 475 L'Enfant Plaza SW Washington, D.C. 20260-0004

Information in this section provided by Covius Document Services, LLC.

October 19, 2023

Dear Covius Document Services:

The following is in response to your request for proof of delivery on your item with the tracking number: **9314 8699 0430 0113 1187 40**.

Item Details	
Status:	Delivered
Status Date / Time:	October 18, 2023, 09:30 a.m.
Location:	RICHMOND, TX 77469
Postal Product:	First-Class Mail®
Extra Services:	Certified Mail™
	Return Receipt Electronic
Recipient Name:	SIEB RESOURCES
Shipment Details	
Weight:	5.0oz
Recipient Signature	
Signature of Recipient:	X Denus Philinth
Address of Recipient:	

Note: Scanned image may reflect a different destination address due to Intended Recipient's delivery instructions on file.

Thank you for selecting the United States Postal Service[®] for your mailing needs. If you require additional assistance, please contact your local Post Office[™] or a Postal representative at 1-800-222-1811.

Sincerely, United States Postal Service[®] 475 L'Enfant Plaza SW Washington, D.C. 20260-0004

Information in this section provided by Covius Document Services, LLC.

October 20, 2023

Dear Covius Document Services:

The following is in response to your request for proof of delivery on your item with the tracking number: **9314 8699 0430 0113 1187 33**.

Item Details	
Status:	Delivered
Status Date / Time:	October 19, 2023, 09:36 a.m.
Location:	FORT WORTH, TX 76116
Postal Product:	First-Class Mail®
Extra Services:	Certified Mail™
	Return Receipt Electronic
Recipient Name:	DAVOIL INC
Shipment Details	
Weight:	5.0oz
Recipient Signature	
Signature of Recipient:	Signation X 3
Address of Recipient:	Adamy 16 fox 1977,19 18/3

Note: Scanned image may reflect a different destination address due to Intended Recipient's delivery instructions on file.

Thank you for selecting the United States Postal Service[®] for your mailing needs. If you require additional assistance, please contact your local Post Office[™] or a Postal representative at 1-800-222-1811.

Sincerely, United States Postal Service® 475 L'Enfant Plaza SW Washington, D.C. 20260-0004

Information in this section provided by Covius Document Services, LLC.

October 17, 2023

Dear Covius Document Services:

The following is in response to your request for proof of delivery on your item with the tracking number: **9314 8699 0430 0113 1187 26**.

Item Details	
Status: Status Date / Time: Location: Postal Product: Extra Services: Recipient Name:	Delivered, Front Desk/Reception/Mail Room October 16, 2023, 01:33 p.m. FORT WORTH, TX 76102 First-Class Mail [®] Certified Mail [™] Return Receipt Electronic ZORRO PARTNERS LTD
Shipment Details	
Weight:	5.0oz
Destination Delivery Address	
Street Address: City, State ZIP Code:	616 TEXAS ST FORT WORTH, TX 76102-4612
Recipient Signature	
Signature of Recipient:	
Address of Recipient:	

Note: Scanned image may reflect a different destination address due to Intended Recipient's delivery instructions on file.

Thank you for selecting the United States Postal Service[®] for your mailing needs. If you require additional assistance, please contact your local Post Office[™] or a Postal representative at 1-800-222-1811.

Sincerely, United States Postal Service® 475 L'Enfant Plaza SW Washington, D.C. 20260-0004

Information in this section provided by Covius Document Services, LLC.

October 20, 2023

Dear Covius Document Services:

The following is in response to your request for proof of delivery on your item with the tracking number: **9314 8699 0430 0113 1187 19**.

Item Details	
Status:	Delivered, Front Desk/Reception/Mail Room
Status Date / Time:	October 19, 2023, 11:01 a.m.
Location:	MIDLAND, TX 79701
Postal Product:	First-Class Mail®
Extra Services:	Certified Mail™
	Return Receipt Electronic
Recipient Name:	GW HOLDINGS INC
Shipment Details	
Weight:	5.0oz
Recipient Signature	
Signature of Recipient:	Crystal -
Address of Recipient:	1659, 553, 7240

Note: Scanned image may reflect a different destination address due to Intended Recipient's delivery instructions on file.

Thank you for selecting the United States Postal Service[®] for your mailing needs. If you require additional assistance, please contact your local Post Office[™] or a Postal representative at 1-800-222-1811.

Sincerely, United States Postal Service[®] 475 L'Enfant Plaza SW Washington, D.C. 20260-0004

Information in this section provided by Covius Document Services, LLC.

October 18, 2023

Dear Covius Document Services:

The following is in response to your request for proof of delivery on your item with the tracking number: **9314 8699 0430 0113 1187 02**.

Item Details	
Status: Status Date / Time: Location:	Delivered, Individual Picked Up at Post Office October 17, 2023, 10:35 a.m. TULSA, OK 74103
Postal Product: Extra Services: Recipient Name:	First-Class Mail [®] Certified Mail™ Return Receipt Electronic CLAREMONT CORPORATION
Shipment Details	
Weight:	5.0oz
Recipient Signature	
Signature of Recipient:	W. miller W Miller
Address of Recipient:	3166

Note: Scanned image may reflect a different destination address due to Intended Recipient's delivery instructions on file.

Thank you for selecting the United States Postal Service[®] for your mailing needs. If you require additional assistance, please contact your local Post Office[™] or a Postal representative at 1-800-222-1811.

Sincerely, United States Postal Service® 475 L'Enfant Plaza SW Washington, D.C. 20260-0004

Information in this section provided by Covius Document Services, LLC.

Carlsbad Current Argus.

Affidavit of Publication Ad # 0005845911 This is not an invoice

ABADIE SCHILL P.C. 555 RIVERGATE # B 4-180

DURANGO, CO 81301-7485

I, a legal clerk of the **Carlsbad Current Argus**, a newspaper published daily at the City of Carlsbad, in said county of Eddy, state of New Mexico and of general paid circulation in said county; that the same is a duly qualified newspaper under the laws of the State wherein legal notices and advertisements may be published; that the printed notice attached hereto was published in the regular and entire edition of said newspaper and not in supplement thereof in editions dated as follows:

10/18/2023

Clerk

Subscribed and sworn before me this October 18,

2023

State of WI, County of Brown NOTARY PUBLIC

30

My commission expires

KATHLEEN ALLEN Notary Public State of Wisconsin

Ad # 0005845911 PO #: # of Affidavits1 This is not an invoice CASE No. 23910: Notice -- to all parties and persons having any right, title, interest or claim in this case, including owners of working inter-est, overriding royalty interest, and record title, among others, whether such parties or persons are listed herein or not, as well as notice to all known and unknown heirs, devisees, assigns and successors of such affected parties and persons, which based on reasonable diligence include CLAREMONT CORPORATION; GW HOLDINGS INC GREAT WESTERN DRILLING COMPANY; ZORRO PARTNERS LTD; DAVOIL INC; SIEB RESOURCES; SABINAL ENERGY LLC DBA SABINAL ENERGY OPERATING LLC; JAVELINA PARTNERS; REDFERN ENTERPRISES INC; ONRR ROYALTY MANAGEMENT PROGRAM; ANN T TOLLEFSON REV LVG TRUST DTD JUNE 7 2006 ANN TOLLEFSON TRUSTE; JOHN W GATES LLC; BRITT TROWBRIDGE; PENASCO PERROLEUM LLC; TYLER TROWBRIDGE; TOMAHAWK I, LLC; PATRICIA BOYLE YOUNG; NORBERT M MCCAW; BETH TROWBRIDGE; CRAIG; HUDSON NEW MEXICO MIN TRUST; ARD OLL TD; ROBERTA MCCAW; TER-MACK LP; GENE EDWARD TROVBRIDGE III AKA TREY TROWBRIDGE; ROLLA R HINKLE III; SUDIE MARIE ADAMS; WILLIAM EDWARD STEINMANN JR & PATRICIA ANNE STEINMANN JOINT TENANTS; ESTATE OF GWENDOLYN P RUTLEDGE ALEXIS A SCOTT PERSONAL REP; COLGATE ROYALTIES LP; RONALD L MARCUM & STLVIA G MARCUM; CRM 2018 LP; WINNIE HELEN HAYES; MAGNUM HUNTER PRODUCTION INC., C/O GIMAREX ENERGY CO.; ESTATE OF HAZEL W. BROOKS KIRKPATRICK; ESTATE OF HOWARD MORRIS KIRKPATRICK, STATE OF GEORGE ROBERT HUNTER; ESTATE OF MAX HUNTER; HOWARD MORRIS KIRKPATRICK, II; ESTATE OF MAX HUNTER; HOWARD MORRIS KIRKPATRICK, II; ESTATE OF JAMES MARK KIRKPATRICK; CHESAPEAKE EXPLORA-TION, LLC; JANET LEWIS; ESTATE OF DEAN W. ROWELL; SILVERADO OIL & GAS, LLP; STAREETT ROYALTY, LLC; TAYBECS ROYALTIES, LLC; PEGASUS RESOURCES, LLC; MASON OAKS ENERGY HOLDINGS, LLC; KANE RESOURCES, LLC; MASON OAKS SENEGGY HOLDINGS, LLC; PENNY MARIE PIEKARSKI; C. EUGENE CORNIHER; LIBERTY OIL AND GAS CORPORATION; ASPEN ENERGY PARTNERS, LTD and GAP EXPLORATION, LCJ JANET LEWIS; ESTATE OF NERGY PARTNERS, LLD AND GAP EXPLORATION, LTP, -- of DEVO However, under current Division policies, the hearing will be con-ducted remotely online. For information about remote access and the status of the case, you can visit the Division's website at: https://w www.emnrd.nm.gov/ocd/hearing-info/ or call (505) 476-3441. Devon Energy Production Company, L.P., at 333 W. Sheridan Ave, Oklahoma City, OK 73102, seeks an order from the Division pooling all uncom-mitted mineral interests in the Wolfcamp formation, designated as an oil pool, underlying a standard 960-acre, more or less, spacing and proration unit comprised of the S/2 of Sections 1, 2 and 3, Township 21 South, Range 27 East, NMPM, Eddy County, New Mexico. Sections 1, 2, and 3 are irregular sections containing correction lots. Said hori-zontal spacing unit is to be dedicated to the Burton Flat 3-1 Fed State Com 624H Well, an oil well, to be horizontally drilled from a surface location in the NW/4 SW/4 (Unit L) of Section 1; the Burton Flat 3-1 Fed State Com 626H Well, an oil well, to be horizontally drilled from a surface location in the SW/4 SW/4 (Unit M) of Section 3 to a bottom hole location in the SW/4 SW/4 (Unit M) of Section 1; and the Burton Flat 3-1 Fed State Com 826H Well, an oil well, to be horizontally drilled from a surface location in the SW/4 SW/4 (Unit M) of Section 3 to a bottom hole location in the SW/4 SW/4 (Unit M) of Section 1. The 626H Well is a proximity well, and proximity tracts will be utilized. The 626H well swill comply with the setback requirements under the statewide Rules; however, the 624H Well will be unorthodox in its location, and Devon will seek administrative approval for the non standard location of be considered will be the cost of drilling the statewide Rules, however, the 624H Well will be unorthoddx in its location, and Devon will seek administrative approval for the non Standard location. Also to be considered will be the cost of drilling and completing the wells and the allocation of the costs thereof; ac-tual operating costs and charges for supervision; the designation of the Applicant as Operator of the wells and unit; and a 200% charge for the risk involved in drilling and completing the wells. The wells and lands are located approximately 7 miles northeast of Carlsbad, New Mexico. New Mexico.

10/18/23 Current Argus #5845911

