STATE OF NEW MEXICO DEPARTMENT OF ENERGY, MINERALS AND NATURAL RESOURCES OIL CONSERVATION DIVISION

APPLICATION OF COLGATE PRODUCTION, LLC FOR COMPULSORY POOLING AND APPROVAL OF NON-STANDARD SPACING UNIT, EDDY COUNTY, NEW MEXICO

CASE NO. 23985

SECOND NOTICE OF AMENDED EXHIBITS

Colgate Production, LLC is providing the attached amended exhibit packet, which

includes additional notice information.

Respectfully submitted,

HINKLE SHANOR, LLP

/s/ Dana S. Hardy Dana S. Hardy Jaclyn M. McLean P.O. Box 2068 Santa Fe, NM 87504-2068 Phone: (505) 982-4554 Facsimile: (505) 982-8623 dhardy@hinklelawfirm.com jmclean@hinklelawfirm.com *Counsel for Colgate Production, LLC and Permian Resources Operating, LLC*

STATE OF NEW MEXICO DEPARTMENT OF ENERGY, MINERALS AND NATURAL RESOURCES OIL CONSERVATION DIVISION

APPLICATION OF COLGATE PRODUCTION, LLC FOR COMPULSORY POOLING AND APPROVAL OF NON-STANDARD SPACING UNIT, EDDY COUNTY, NEW MEXICO.

CASE NO. 23985

EXHIBIT INDEX

Compulsory Pooling Checklist

Exhibit A	Self-Affirmed Statement of Mason Maxwell
A-1	Application & Proposed Notice of Hearing
A-2	C-102s
A-3	Plat of Tracts, Tract Ownership, Applicable Lease Numbers, Unit Recapitulation, Pooled Parties
A-4	Offset Ownership Map
A-5	Sample Well Proposal Letters & AFEs
A-6	Chronology of Contact
Exhibit B	Self-Affirmed Statement of Christopher Cantin
B-1	Regional Locator Map
B-2	Cross-Section Location Map
B-3	Second Bone Spring Subsea Structure Map
B-4	Third Bone Spring Subsea Structure Map
B-5	Stratigraphic Cross-Section
B-6	Gun Barrel Diagram
Exhibit C	Self-Affirmed Statement of Dana S. Hardy
C-1	Notice Letters to Interested Parties
C-2	Chart of Notice to Interested Parties
C-3	Copies of Certified Mail Receipts and Returns

- C-4 Notice Letters to Additional Parties Offsetting Non-Standard Spacing Unit
- C-5 Chart of Notice to Additional Parties Offsetting Non-Standard Spacing Unit
- C-6 Copies of Certified Mail Receipts and Returns
- C-7 Communication with Additional Offset Interests
- C-8 Affidavit of Publication for November 14, 2023

COMPULSORY POOLING APPLICATION CHECKLIST

ALL INFORMATION IN THE APPLICATION MUST BE SUPPORTED BY SIGNED AFFIDAVITS

Case: 23985	APPLICANT'S RESPONSE
Date	January 4, 2024
Applicant	Colgate Production, LLC
Designated Operator & OGRID (affiliation if applicable)	OGRID No. 372165 (Permian Resources Operating, LLC)
Applicant's Counsel:	Hinkle Shanor LLP
Case Title:	Application of Colgate Production, LLC for Compulsory Pooling and Approval of Non-Standard Spacing Unit, Eddy County, New Mexico.
Entries of Appearance/Intervenors:	None.
Well Family	Michelada
Formation/Pool	
Formation Name(s) or Vertical Extent:	Bone Spring Formation
Primary Product (Oil or Gas):	Oil
Pooling this vertical extent:	Bone Spring Formation
Pool Name and Pool Code:	Parkway; Bone Spring Pool (Code 49622)
Well Location Setback Rules:	Statewide
Spacing Unit	
Type (Horizontal/Vertical)	Horizontal
Size (Acres)	798.54 acres
Building Blocks:	quarter-quarter
Orientation:	West to East
Description: TRS/County	N/2 of irregular Sections 3 and 4, and NE/4 of irregular Section 5, Township 20 South, Range 30 East, Eddy County
Standard Horizontal Well Spacing Unit (Y/N), If No, describe and is	No. Approval of a non-standard horizontal spacing
approval of non-standard unit requested in this application?	unit is requested in this application.
Other Situations	N/0
Depth Severance: Y/N. If yes, description	N/A
Proximity Tracts: If yes, description	N/A
Proximity Defining Well: if yes, description	N/A
Applicant's Ownership in Each Tract	Exhibit A-3
Well(s)	
Name & API (if assigned), surface and bottom hole location, footages, completion target, orientation, completion status (standard or non-standard)	Add wells as needed
Well #1	Michelada 5 Fed Com 132H (API #) 418' FNL & 1578' FWL (Lot 3), Section 5, T20S, R30E 2310' FNL & 10' FEL (Unit H), Section 3, T20S, R30E Completion Target: Bone Spring (Approx. 9,410' TVD)
Well #2 Released to Imaging: 1/3/2024 3:54:51 PM	Michelada 5 Fed Com 122H (API #) 432' FNL & 1636' FWL (Lot 3), Section 5, T20S, R30E 1980' FNL & 10' FEL (Unit H), Section 3, T20S, R30E Completion Target: Bone Spring (Approx. 8,142' TVD)

	Page 5 of 125
<u>Received by OCD: 1/3/2024 2:50:28 PM</u> Well #3	Michelada 5 Fed Com 121H (API #) 425' FNL & 1607' FWL (Lot 3), Section 5, T20S, R30E 660' FNL & 10' FEL (Lot 1), Section 3, T20S, R30E Completion Target: Bone Spring (Approx. 8,142' TVD)
Well #4	Michelada 5 Fed Com 131H (API #) 411' FNL & 1549' FWL (Lot 3), Section 5, T20S, R30E 990' FNL & 10' FEL (Lot 1), Section 3, T20S, R30E Completion Target: Bone Spring (Approx. 9,410' TVD)
Horizontal Well First and Last Take Points	Exhibit A-2
Completion Target (Formation, TVD and MD)	Exhibit A-5
AFE Capex and Operating Costs	
Drilling Supervision/Month \$	\$10,000.00
Production Supervision/Month \$	\$1,000.00
Justification for Supervision Costs	Exhibit A
Requested Risk Charge	200%
Notice of Hearing	
Proposed Notice of Hearing	Exhibit A-1
Proof of Mailed Notice of Hearing (20 days before hearing)	Exhibit C- through Exhibit C-7
Proof of Published Notice of Hearing (10 days before hearing)	Exhibit C-8
Ownership Determination	
Land Ownership Schematic of the Spacing Unit	Exhibit A-3
Tract List (including lease numbers and owners)	Exhibit A-3
If approval of Non-Standard Spacing Unit is requested, Tract List (including lease numbers and owners) of Tracts subject to notice requirements.	Exhibit A-4
Pooled Parties (including ownership type)	Exhibit A-3
Unlocatable Parties to be Pooled	N/A
Ownership Depth Severance (including percentage above & below)	N/A N/A
Joinder	
Sample Copy of Proposal Letter	Exhibit A-5
List of Interest Owners (ie Exhibit A of JOA)	Exhibit A-3
Chronology of Contact with Non-Joined Working Interests	Exhibit A-6
Overhead Rates In Proposal Letter	Exhibit A-5
Cost Estimate to Drill and Complete	Exhibit A-5
Cost Estimate to Equip Well	Exhibit A-5
Cost Estimate for Production Facilities	Exhibit A-5
Geology	
Geology	Exhibit B
Summary (including special considerations)	
	Exhibit B-1
Summary (including special considerations)	
Summary (including special considerations) Spacing Unit Schematic	Exhibit B-1

Received by OCD: 1/3/2024 2:50:28 PM		Page 6 of 125
HSU Cross Section	Exhibit B-2	- 9 9
Depth Severance Discussion	N/A	
Forms, Figures and Tables		
C-102	Exhibit A-2	
Tracts	Exhibit A-3	
Summary of Interests, Unit Recapitulation (Tracts)	Exhibit A-3	
General Location Map (including basin)	Exhibit B-1	
Well Bore Location Map	Exhibit B-2	
Structure Contour Map - Subsea Depth	Exhibit B-3, B-4	
Cross Section Location Map (including wells)	Exhibit B-2	
Cross Section (including Landing Zone)	Exhibit B-5	
Additional Information		
Special Provisions/Stipulations	N/A	
CERTIFICATION: I hereby certify that the information provid	led in this checklist is complete and a	accurate.
Printed Name (Attorney or Party Representative):	Dana S. Hardy	
Signed Name (Attorney or Party Representative):	/s/ Dana S. Hardy	
Date:	1/2/2024	

STATE OF NEW MEXICO DEPARTMENT OF ENERGY, MINERALS AND NATURAL RESOURCES OIL CONSERVATION DIVISION

APPLICATION OF COLGATE PRODUCTION, LLC FOR COMPULSORY POOLING AND APPROVAL OF NON-STANDARD SPACING UNIT, EDDY COUNTY, NEW MEXICO.

CASE NO. 23985

SELF-AFFIRMED STATEMENT OF MASON MAXWELL

1. I am a landman with Permian Resources Operating, LLC ("Permian Resources"). I am over 18 years of age, have personal knowledge of the matters addressed herein, and am competent to provide this Self-Affirmed Statement. I have previously testified before the New Mexico Oil Conservation Division ("Division") and my credentials as an expert in petroleum land matters were accepted and made a matter of record.

2. Copies of Colgate Production, LLC's ("Colgate") application and proposed hearing notice are attached as **Exhibit A-1**.

3. None of the parties proposed to be pooled in this case indicated opposition to this matter proceeding by affidavit; therefore I do not expect any opposition at hearing.

4. Colgate seeks an order pooling all uncommitted interests in the Bone Spring formation underlying a 798.54-acre, more or less, non-standard horizontal spacing unit comprised of the N/2 of irregular Sections 3 and 4, and NE/4 of irregular Section 5, Township 20 South, Range 30 East, Eddy County, New Mexico ("Unit").

5. The Unit will be dedicated to the following wells ("Wells"):

a. Michelada 5 Fed Com 121H and Michelada 5 Fed Com 131H wells, which will be drilled from surface hole locations in Lot 3 (NE/4 NW/4 equivalent) of Section 5 to bottom hole locations in the NE/4 NE/4 (Unit A) of Section 3; and

Colgate Production, LLC Case No. 23985 Exhibit A

- b. Michelada 5 Fed Com 122H and Michelada 5 Fed Com 132H wells, which will be drilled from surface hole locations in Lot 3 (NE/4 NW/4 equivalent) of Section 5 to bottom hole locations in the SE/4 NE/4 (Unit H) of Section 3.
- 6. The Wells will be completed in the Parkway; Bone Spring Pool (Code 49622).
 - 7. The completed intervals of the Wells will be orthodox.
 - 8. **Exhibit A-2** contains the C-102s for the Wells.

9. **Exhibit A-3** contains a plat identifying ownership by tract in the Unit. This exhibit also includes any applicable lease numbers, a unit recapitulation, and the interests Colgate seeks to pool highlighted in yellow. All of the parties are locatable in that Colgate believes it located valid addresses for them.

10. Colgate seeks approval of a non-standard spacing unit to optimally locate its proposed wells and surface facilities. The proposed non-standard unit will allow Colgate to consolidate surface facilities and thereby reduce costs and environmental impacts. Colgate's comprehensive development plan best protects correlative rights and prevents the drilling of unnecessary wells. As a result, approval of a non-standard spacing unit is necessary to prevent waste and protect correlative rights.

11. **Exhibit A-4** is a map that depicts the non-standard spacing unit in relation to the outline of a standard spacing unit. The map also identifies the interest owners in the tracts surrounding the proposed Unit, who were provided notice of Colgate's application.

12. Colgate has conducted a diligent search of all county public records, including phone directories and computer databases, as well as internet searches, to locate the interest owners it seeks to pool.

13. **Exhibit A-5** contains sample well proposal letters and AFEs sent to working interest owners for the Wells. The estimated costs reflected on the AFEs are fair and reasonable and comparable to the cost of other wells of similar depth and length drilled in the subject formation in the area.

14. In my opinion, Colgate made a good-faith effort to reach voluntary joinder of uncommitted interests in the Wells as indicated by the chronology of contact described in **Exhibit A-6**.

15. Colgate also requests that Permian Resources Operating, LLC ("Permian Resources") (OGRID No. 372165) be designated operator of the Wells and the Unit.

16. Permian Resources requests overhead and administrative rates of \$10,000 per month while the Wells are being drilled and \$1,000 per month while the Wells are producing. These rates are fair and are comparable to the rates charged by Permian and other operators in the vicinity.

17. The attached exhibits were either prepared by me or under my supervision or were compiled from company business records.

18. In my opinion, the granting of Colgate's application would serve the interests of conservation, the protection of correlative rights, and the prevention of waste.

19. I understand this Self-Affirmed Statement will be used as written testimony in this case. I affirm that my testimony above is true and correct and is made under penalty of perjury under the laws of the State of New Mexico. My testimony is made as of the date next to my electronic signature below.

3

•

Mony Mound

Mason Maxwell

<u>12/1/2023</u> Date

STATE OF NEW MEXICO DEPARTMENT OF ENERGY, MINERALS AND NATURAL RESOURCES OIL CONSERVATION DIVISION

APPLICATION OF COLGATE PRODUCTION, LLC FOR COMPULSORY POOLING AND APPROVAL OF NON-STANDARD SPACING UNIT, EDDY COUNTY, NEW MEXICO.

CASE NO. 23985

APPLICATION

Pursuant to NMSA § 70-2-17, Colgate Production, LLC ("Applicant") applies for an order pooling all uncommitted interests in the Bone Spring formation underlying a 798.54-acre, more or less, non-standard horizontal spacing unit comprised of the N/2 of irregular Sections 3 and 4, and NE/4 of irregular Section 5, Township 20, Range 30 East, Eddy County, New Mexico ("Unit"). In support of its application, Applicant states the following:

1. Applicant is a working interest owner in the Unit and has the right to drill wells thereon.

- 2. The Unit will be dedicated to the following wells ("Wells"):
 - a. Michelada 5 Fed Com 121H and Michelada 5 Fed Com 131H, which will be drilled from surface hole locations in Lot 3 (NE/4 NW/4 equivalent) of Section 5 to bottom hole locations in the NE/4 NE/4 (Unit A) of Section 3; and
 - b. Michelada 5 Fed Com 122H and Michelada 5 Fed Com 132H, which will be drilled from surface hole locations in Lot 3 (NE/4 NW/4 equivalent) of Section 5 to bottom hole locations in the SE/4 NE/4 (Unit H) of Section 3.
- 3. The completed intervals of the Wells will be orthodox.

Colgate Production, LLC Case No. 23985 Exhibit A-1 4. Applicant has undertaken diligent, good faith efforts to obtain voluntary agreements from all interest owners to participate in the drilling of the Wells but has been unable to obtain voluntary agreements from all interest owners.

5. The pooling of uncommitted interests will avoid the drilling of unnecessary wells, prevent waste, and protect correlative rights.

6. Approval of a non-standard horizontal spacing unit is necessary to prevent waste and protect correlative rights.

7. In order to allow Applicant to obtain its just and fair share of the oil and gas underlying the subject lands, all uncommitted interests in the Unit should be pooled and Permian Resources Operating, LLC (OGRID No. 372165) should be designated the operator of the Wells and the Unit.

WHEREFORE, Applicant requests that this application be set for hearing before an Examiner of the Oil Conservation Division on December 7, 2023, and, after notice and hearing as required by law, the Division enter an order:

- A. Pooling all uncommitted interests in the Unit;
- B. Approving the Wells in the Unit;
- C. Approving a non-standard horizontal spacing unit pursuant to 19.15.16.15(B)(5) NMAC;
- D. Designating Permian Resources Operating, LLC as the operator of the Unit and the Wells to be drilled thereon;
- E. Authorizing Permian Resources Operating, LLC to recover its costs of drilling, equipping, and completing the Wells;

- F. Approving the actual operating charges and costs of supervision while drilling and after completion, together with a provision adjusting the rates pursuant to the COPAS accounting procedures; and
- G. Imposing a 200% charge for the risk assumed by Permian Resources Operating,
 LLC in drilling and completing the Wells against any working interest owner who
 does not voluntarily participate in the drilling of the Wells.

Respectfully submitted,

HINKLE SHANOR LLP

<u>/s/ Dana S. Hardy</u> Dana S. Hardy Jaclyn M. McLean P.O. Box 2068 Santa Fe, NM 87504-2068 Phone: (505) 982-4554 dhardy@hinklelawfirm.com jmclean@hinklelawfirm.com *Counsel for Colgate Production, LLC and Permian Resources Operating, LLC*

Application of Colgate Production, LLC for Compulsory Pooling and Approval of Non-Standard Spacing Unit, Eddy County, New Mexico. Applicant applies for an order pooling all uncommitted interests in the Bone Spring formation underlying a 798.54-acre, more or less, nonstandard horizontal spacing unit comprised of the N/2 of irregular Sections 3 and 4, and NE/4 of irregular Section 5, Township 20, Range 30 East, Eddy County, New Mexico ("Unit"). The Unit will be dedicated to the following wells ("Wells"): Michelada 5 Fed Com 121H and Michelada 5 Fed Com 131H, which will be drilled from surface hole locations in Lot 3 (NE/4 NW/4 equivalent) of Section 5 to bottom hole locations in the NE/4 NE/4 (Unit A) of Section 3; and Michelada 5 Fed Com 122H and Michelada 5 Fed Com 132H, which will be drilled from surface hole locations in Lot 3 (NE/4 NW/4 equivalent) of Section 5 to bottom hole locations in the SE/4 NE/4 (Unit H) of Section 3. The completed interval of the Wells will be orthodox. Also to be considered will be the cost of drilling and completing the Wells and the allocation of the costs, the designation of Permian Resources Operating LLC as operator of the Wells, and a 200% charge for the risk involved in drilling and completing the Wells. Applicant also requests approval of a nonstandard spacing unit. The Wells are located approximately 21 miles northeast of Carlsbad, New Mexico.

Colgate Production, LLC Case No. 23985 Exhibit A-2

District I 1625 N. French Dr., Hobbs, NM 88240 Phone: (575) 393-6161 Fax: (575) 393-0720 District II 811 S. First St., Artesia, NM 88210 Phone: (575) 748-1283 Fax: (575) 748-9720 District III 1000 Rio Brazos Road, Aztec, NM 87410 Phone: (505) 334-6178 Fax: (505) 334-6170 District IV 1220 S. St. Francis Dr., Santa Fe, NM 87505 Phone: (505) 476-3460 Fax: (505) 476-3462

State of New Mexico Energy, Minerals & Natural Resources Department OIL CONSERVATION DIVISION 1220 South St. Francis Dr. Santa Fe, NM 87505

Form C-102 Revised August 1, 2011 Submit one copy to appropriate District Office

AMENDED REPORT

WELL LOCATION AND ACREAGE DEDICATION PLAT

1 A	PI Number	er 2 Pool Code 3 Pool Name								
		49622 PARKWAY; BONE SPRING								
4 Property C	Code				5 Proper	ty Name			6	Well Number
					MICHELADA	5 FED COM				132H
7 OGRID	No.				8 Operate	or Name				9 Elevation
371449				PERMIA	N RESOURCES O	OPERATING, LLC				3258'
	¹⁰ Surface Location									
UL or lot no.	Section	Township	Range	Lot Idn	Feet from the	North/South line	Feet from the	East/We	est line	County
L3	5	20-S	30-E	3	418'	NORTH	1578'	WES	ST	EDDY
30 (Å			и Вo	ttom Ho	le Location	If Different Fro	om Surface			
UL or lot no.	Section	Township	Range	Lot Idn	Feet from the	North/South line	Feet from the	East/We	est line	County
н	3	20-S	20-S 30-E 2310' NORTH 10' EAST EDDY							EDDY
12 Dedicated Acres	i 13 Joint o	or Infill 14 Consolidation Code 15 Order No.								
798.54										

16 50 5						17 OPED ATOD CEDTIFICATION
					2310'	17 OPERATOR CERTIFICATION <i>I hereby certify that the information contained herein is true and complete</i>
	С	D	E	F	G	
1578'- 5 -	4		3			to the best of my knowledge and belief, and that this organization either
15/8			-	BHL-	ù i	owns a working interest or unleased mineral interest in the land including
				LTP	1	the proposed bottom hole location or has a right to drill this well at this
				LIF	100'	location pursuant to a contract with an owner of such a mineral or working
2450'	FTP TO L1	'P = 13,318.92'	12000		4- 10'	interest, or to a voluntary pooling agreement or a compulsory pooling
н 1	J	К	L	М	N	
FTP-						order heretofore entered by the division.
					_	
O P	Q	R	s	т	U	Signature Date
	~			R DATA		
			NEW MEXICO	EAST - NAD 83 ED CORNER		Printed Name
			A - N:585686.61	l' E:643126.32		Printed Name
			FOUND 1/2	' IRON PIPE 9' E:645 770 .71'		
				N PIPE W/ BRASS CAP 1' E:648417.64'	·	E-mail Address
2				ED CORNER	I	E-mail Address
			FOUND 2" E	" E:651062.15' DISTURBED IRON PIPE		
				3' E:653706.08' ED CORNER		¹⁸ SURVEYOR CERTIFICATION
SURFACE HOLE LOCATION (SHL) NEW MEXICO EAST - NAD 83	FIRST TAKE I NEW MEXICO E		F - N:585704.6	2' E:656347.81'	CAR	
	=645583.80 LAT.=		G - N:585709.24	"E:658994.70	CAF	I hereby certify that the well location shown on this
Y=585270.60 LONG.= 103.99763941° W Y	=583378.98 LONG	.= 103.99480743°	W H - N:583045.3	ED CORNER 1' E:643134.87'		plat was plotted from field notes of actual surveys
NEW MEXICO EAST - NAD 27 X=603525.57 LAT.= 32.60839287° N X	NEW MEXICO E			E :DORNER 7 E:645778.16		
Y=585208.53 LONG.= -103.99713619° W Y	=604403.60 LAT.= =583316.93 LONG		CALCULAT	ED CORNER		made by me or under my supervision, and that the
418' FNL, 1578' FWL - SECTION 5	2311' FNL, 2450' F		K_ CALCULAT	3' E:648421.46' ED CORNER		same is true and greet to the best of my belief.
			CALCULATI	5' E:651059.10' ED CORNER		RLEUCUP
				7' E:653696.74' ED CORNER		same is initial and some in the best of my belle.
LAST TAKE POINT (LTP)	BOTTOM HOLE L		N:583062.08	ED CORNER		Date of Survey
NEW MEXICO EAST - NAD 83	NEW MEXICO E		N - N:583059.9	D'E:659003.89'		Signature and seal of Professional Surveyor:
	=658992.71 LAT.=		N:580404.0	0N PIPE W/ BRASS CAP 2' E:643143_42'	,	(25490)
Y=583399.08 LONG.= 103.95155661° W Y NEW MEXICO EAST - NAD 27	=583399.24 LONG NEW MEXICO E			ED CORNER 7' E:645786.18'		
	=617812.54 LAT.=		CALCULAT	ED CORNER		X A lat
Y=583336.96 LONG.= -103.95105452° W Y	=583337.12 LONG.	= -103.95076227°	W R CALCULAT	1' E:648423.76' ED CORNER		
2310' FNL, 100' FEL - SECTION 3	2310' FNL, 10' FE	L - SECTION 3		1' E:651067.10' IN PIPE W/ BRASS CAP		How with min
			N:580428.70)' E:653686.82' ED CORNER		A DOROCHONNESS MUCH
			N:580419.63	3' E:656356.32'		Certificate Number
				N PIPE LAYED OVER 5' E:659013.08'		
L						

District I 1625 N. French Dr., Hobbs, NM 88240 Phone: (575) 393-6161 Fax: (575) 393-0720 District II 811 S. First St., Artesia, NM 88210 Phone: (575) 748-1283 Fax: (575) 748-9720 District III 1000 Rio Brazos Road, Aztec, NM 87410 Phone: (505) 334-6178 Fax: (505) 334-6170 District IV 1220 S. St. Francis Dr., Santa Fe, NM 87505 Phone: (505) 476-3460 Fax: (505) 476-3462

State of New Mexico Energy, Minerals & Natural Resources Department OIL CONSERVATION DIVISION 1220 South St. Francis Dr. Santa Fe, NM 87505

Form C-102 Revised August 1, 2011 Submit one copy to appropriate District Office

AMENDED REPORT

WELL LOCATION AND ACREAGE DEDICATION PLAT

1.	API Number	nber 2 Pool Code 3 Pool Name							2	
			49622 PARKWAY; BONE SPRING							
4 Property	Code				5 Property	v Name			6	Well Number
					MICHELADA	5 FED COM				122H
7 OGRID	No.				8 Operato	r Name			÷.	9 Elevation
371449)			PERMIA	N RESOURCES O	PERATING, LLC				3258'
					¹⁰ Surface	Location				
UL or lot no.	Section	Township	Range	Lot Idn	Feet from the	North/South line	Feet from the	East/We	est line	County
L3	5	20-S	30-E	3	432'	NORTH	1636'	WES	ST	EDDY
30 TA			и Во	ttom Ho	le Location	If Different Fro	om Surface			
UL or lot no.	Section	Township	Range	Lot Idn	Feet from the	North/South line	Feet from the	East/We	est line	County
Н	3	20-S	20-S 30-E 1980' NORTH 10' EAST EDDY						EDDY	
12 Dedicated Acre 798.54	s 13 Joint o	or Infill 14 Consolidation Code 15 Order No.								

¹⁶ SHL A 5 	C D 4 FTP TO LTP = 13,318.85' J K	E F G 3 LTP 100' -10' L M BHL N	17 OPERATOR CERTIFICATION I hereby certify that the information contained herein is true and complete to the best of my knowledge and belief, and that this organization either owns a working interest or unleased mineral interest in the land including the proposed bottom hole location or has a right to drill this well at this location pursuant to a contract with an owner of such a mineral or working interest, or to a voluntary pooling agreement or a compulsory pooling order heretofore entered by the division.
Y=585256.23 LONG.= 103.99745037° W <u>NEW MEXICO EAST - NAD 27</u> X=603583.82 LAT.= 32.60835286° N Y=585194.16 LONG.= -103.99694717° W 432' FNL, 1636' FWL - SECTION 5 <u>LAST TAKE POINT (LTP)</u> <u>NEW MEXICO EAST - NAD 83</u> X=658901.57 LAT.= 32.60414313° N Y=583729.07 LONG.= 103.95155648° W <u>NEW MEXICO EAST - NAD 27</u> X=617721.40 LAT.= 32.60402359° N X=	Q R FIRST TAKE POINT (FTP) NEW MEXICO EAST - NAD 83 =645582.74 LAT.= 32.60421188° N =583708.98 LONG.= 103.99480749° NEW MEXICO EAST - NAD 27 =604402.54 LAT.= 32.6040272° N =653864.63 LONG.= 103.99430749° =804402.54 LAT.= 32.60403272° N =658364.63 LONG.= 103.99430448° 1981' FNL, 2450' FWL - SECTION (BHL) NEW MEXICO EAST - NAD 83 :=658991.57 LAT.= 32.60413268° N :=638729.23 LONG.= 103.95126422° NEW MEXICO EAST - NAD 23 =617811.40 =583664.02.11 LONG.= 103.95076211° =583671.11.40 LAT.= 32.60402314° N =58367.11 LONG.= 103.95076211° =58367.11 LONG.= 103.95076211° =58367.11 LONG.= 103.95076211° =980' FNL, 10' FEL - SECTION 3	I. CALCULATED CORNER I. CALCULATED CORNER N:530367.77 E 645778.16' J. CALCULATED CORNER N:533062.37 E 645421.46' K. CALCULATED CORNER N:533062.37 E 65506.74' CALCULATED CORNER N:533062.08' E 655305.31' N. CALCULATED CORNER N:583062.08' E 656350.31' N. CALCULATED CORNER N:583059.90' E 656350.31' N. CALCULATED CORNER N:583064.02' E 65630.38' O. FOUND IRON PIPE W/ BRASS CAP N:58040.42' E 65431.34.22' P. CALCULATED CORNER N:58041.42' E 645766.18' CALCULATED CORNER N:58041.42' E 64576.18' Q. ACULATED CORNER N:58041.42' E 647676.19' CALCULATED CORNER N:58041.42' E 647676.19' CALCULATED CORNER N:58041.42' E 647676.19' CALCULATED CORNER N:58042.31'' E 648423 70''	Signature Date Printed Name E-mail Address ¹⁸ SURVEYOR CERTIFICATION I hereby certify that the well location shown on this plat was plotted from field notes of actual surveys made by me or under my supervision, and that the same is true and corrective tile peet of my belief. Date of Survey Signature and Seal of Professional Surveyor: 25490 Certificate Number Certificate Number

District I 1625 N. French Dr., Hobbs, NM 88240 Phone: (575) 393-6161 Fax: (575) 393-0720 District II 811 S. First St., Artesia, NM 88210 Phone: (575) 748-1283 Fax: (575) 748-9720 District III 1000 Rio Brazos Road, Aztec, NM 87410 Phone: (505) 334-6178 Fax: (505) 334-6170 District IV 1220 S. St. Francis Dr., Santa Fe, NM 87505 Phone: (505) 476-3460 Fax: (505) 476-3462

State of New Mexico Energy, Minerals & Natural Resources Department OIL CONSERVATION DIVISION 1220 South St. Francis Dr. Santa Fe, NM 87505

Form C-102 Revised August 1, 2011 Submit one copy to appropriate District Office

AMENDED REPORT

WELL LOCATION AND ACREAGE DEDICATION PLAT

14	API Number		2 Pool Code 3 Pool Name								
				49622	9622 PARKWAY; BONE SPRING						
4 Property C	Code		5 Property Name 6 Well Number								
					MICHELADA	5 FED COM				121H	
7 OGRID	No.				8 Operato	or Name				9 Elevation	
371449				PERMIA	N RESOURCES C	PERATING, LLC				3258'	
	¹⁰ Surface Location										
UL or lot no.	Section	Township	Range	Lot Idn	Feet from the	North/South line	Feet from the	East/We	est line	County	
L3	5	20-S	30-E	3	425'	NORTH	1607'	WES	ST	EDDY	
a. 16			¹¹ Bo	ottom Ho	le Location	If Different Fro	m Surface				
UL or lot no.	Section	Township	Range	Lot Idn	Feet from the	North/South line	Feet from the	East/We	est line	County	
L1	3	20-S	D-S 30-E 1 660' NORTH 10' EAST EDDY							EDDY	
12 Dedicated Acres 798.54	s 13 Joint o	r Infill 14 Consolidation Code 15 Order No.									

16 16 15 16 16 16 16 16 16 16 16 16 16 16 16 16	661				100	.000	17 OPERATOR CERTIFICATION
	¥в	с	D	E	F I	G	I hereby certify that the information contained herein is true and complete
1607' 5 _ 1			D LTP = 13,318.54	3			to the best of my knowledge and belief, and that this organization either
2450'						-10'	owns a working interest or unleased mineral interest in the land including
	FTP		· · · · · · · · ·		1.70		the proposed bottom hole location or has a right to drill this well at this
					LTP	BHL	location pursuant to a contract with an owner of such a mineral or working
н	I.	J	к	L	М	N	interest, or to a voluntary pooling agreement or a compulsory pooling
							order heretofore entered by the division.
17							
	_				-	l	Signature Date
0	P	Q	R	S	ER DATA	U	
				NEW MEXICO	EAST - NAD 83 ED CORNER		Printed Name
		1		A - N:585686.6	1' E:643126.32' " IRON PIPE		
				^{B -} N:585689.7	9' E:645770.71' ON PIPE W/ BRASS CAP	5	
				N:585691.7	1' E:648417.64' ED CORNER		E-mail Address
					7' E:651062.15' DISTURBED IRON PIPE		
				E - N:585699.8	3' E:653706.08' ED CORNER		¹⁸ SURVEYOR CERTIFICATION
SURFACE HOLE LOCA		FIRST TAKE F		FOUND IRC	9' E:656347.81' ON PIPE W/ ALUMINUM	CAP	<i>I hereby certify that the well location shown on this</i>
X=644734.86 LAT.= 32.6 Y=585263.42 LONG.= 10		15578.46 LAT.=		CALCULAT	4' E:658994.70' ED CORNER		5 55
NEW MEXICO EAST		NEW MEXICO E	= 103.99480771° AST - NAD 27	CALCULAT	1' E:643134.87' ED CORNER		plat was plotted from field notes of actual surveys
X=603554.70 LAT.= 32.60 Y=585201.34 LONG.= -10		4398.29 LAT.=			7' E:645778.16' 'ED CORNER		made by me or inder my supervision, and that the
425' FNL, 1607' FWL -		61' FNL, 2450' FV		K CALCULAT	3' E:648421.46' ED CORNER		made by me or many supervision, and that the same is true way correct to the pest of my belief.
	14			, CALCULAT	5' E:651059.10' ED CORNER		31 W MET/0 7 02/10/2023
				M_CALCULAT	7' E:653696.74' ED CORNER		Date of Survey
		BOTTOM HOLE L		N _ CALCULAT	8' E:656350.31' ED CORNER 0' E:659003.89'		
NEW MEXICO EAST X=658896.99 LAT.= 32.6		NEW MEXICO E 58986.99 LAT.=		O_FOUND IRC	0' E:659003.89 DN PIPE W/ BRASS CAF 2' E:643143.42'	0	Signature and Seal of 25490 nal Surveyor:
Y=585049.07 LONG.= 10 NEW MEXICO EAST)3.95155596° W Y=58	35049.23 LONG	= 103.95126369°	W P_CALCULAT	2 E:643143.42 ED CORNER 7' E:645786.18'		
X=617716.85 LAT.= 32.6	0765191° N X=61	NEW MEXICO E 7806.85 LAT.= 3	32.60765146° N	Q - CALCULAT	ED CORNER 1' E:648423.76'		
Y=584986.92 LONG.= -10 660' FNL, 100' FEL - 5	03.95105373° W Y=58 SECTION 3	4987.08 LONG. 660' FNL, 10' FE		W R_CALCULAT	ED CORNER 1' E:651067.10'		A SIGNAL SORT
		000 I NE, 10 I E		FOUND IRC	ON PIPE W/ BRASS CAP 0' E:653686.82'	5	Parts of UNAL SUBMIT
				T_CALCULAT	ED CORNER 3' E:656358.32'		Certificate Number
				LI _ FOUND IRC	ON PIPE LAYED OVER 6' E:659013.08'		Certificate Number

District I 1625 N. French Dr., Hobbs, NM 88240 Phone: (575) 393-6161 Fax: (575) 393-0720 District II 811 S. First St., Artesia, NM 88210 Phone: (575) 748-1283 Fax: (575) 748-9720 District III 1000 Rio Brazos Road, Aztec, NM 87410 Phone: (505) 334-6178 Fax: (505) 334-6170 District IV 1220 S. St. Francis Dr., Santa Fe, NM 87505 Phone: (505) 476-3460 Fax: (505) 476-3462

State of New Mexico Energy, Minerals & Natural Resources Department OIL CONSERVATION DIVISION 1220 South St. Francis Dr. Santa Fe, NM 87505

Form C-102 Revised August 1, 2011 Submit one copy to appropriate District Office

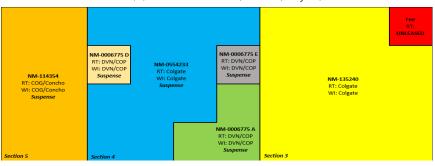
AMENDED REPORT

WELL LOCATION AND ACREAGE DEDICATION PLAT

14	API Number	•		2 Pool Cod	Pool Code 3 Pool Name					
			4	49622 PARKWAY; BONE SPRING						
4 Property C	Code	5 Property Name 6 Well Number								
					MICHELADA	5 FED COM				131H
7 OGRID	No.				8 Operato	or Name				9 Elevation
371449	-			PERMIA	N RESOURCES O	OPERATING, LLC			-	3258'
	¹⁰ Surface Location									
UL or lot no.	Section	Township	Range	Lot Idn	Feet from the	North/South line	Feet from the	East/We	est line	County
L3	5	20-S	30-E	3	411'	NORTH	1549'	WES	ST	EDDY
50 fil		n	иBo	ttom Ho	le Location	If Different Fro	om Surface			
UL or lot no.	Section	Township	Range	Lot Idn	Feet from the	North/South line	Feet from the	East/We	est line	County
L1	3	20-S	5 30-E 1 990' NORTH 10' EAST EDDY						EDDY	
12 Dedicated Acres	s 13 Joint o	or Infill 14 (Infill 14 Consolidation Code 15 Order No.							
798.54										

16 SHL A 1549'- 2450'- H	C D 4 FTP TO LTP = 13,318.62' J K	E F LTP G 3 BHL N	17 OPERATOR CERTIFICATION I hereby certify that the information contained herein is true and complete to the best of my knowledge and belief, and that this organization either owns a working interest or unleased mineral interest in the land including the proposed bottom hole location or has a right to drill this well at this location pursuant to a contract with an owner of such a mineral or working interest, or to a voluntary pooling agreement or a compulsory pooling
O P SURFACE HOLE LOCATION (SHL) NEW MEXICO EAST - NAD 83 X=644676.61 LAT.= 32.60853196° N X=58 Y=585277.79 LONG.= 103.99773392° W Y=58 NEW MEXICO EAST - NAD 27 X=603496.44 LAT.= 32.60841287° N X=60 Y=585215.71 LONG.= -103.99723071° W Y=58 411' FNL,1549' FWL - SE CTION 5 9 LAST TAKE POINT (LTP) NEW MEXICO EAST - NAD 83 X=658898.13 LAT.= 32.60686434° N X=65 Y=584719.07 LONG.= 103.95155609° W Y=58 NEW MEXICO EAST - NAD 27 X=617717.99 LAT.= 32.60674483° N X=61 Y=58456.93 LONG.= -103.95105388° W Y=58	Q R FIRST TAKE POINT (FTP) NEW MEXICO EAST - NAD 83 5579.53 LAT = 32.60693311° N 4698.97 LONG = 103.99480766° · NEW MEXICO EAST - NAD 27 4399.35 LAT = 32.60681397° N 4636.90 LONG = -103.99430456° 91' FNL, 2450' FWL - SECTION 5 OTTOM HOLE LOCATION (BHL) NEW MEXICO EAST - NAD 83 8988.13 LAT = 32.60686389° N 44719.23 LONG = 103.95126382° · NEW MEXICO EAST - NAD 27 7807.99 LAT = 32.60674438° N	S T U CORNER DATA NEWME XICO EAST - NAD 83 COLULATED CORNER A' N:585688.671 E:643126.32' FOUND IRON PIPE BW IBRASS CAP B' N:585688.771 E:646417.641 COLULATED CORNER N:585689.771 E:646417.641 COLULATED CORNER N:585689.771 E:646417.641 COLULATED CORNER N:585698.87 E:653694.871 COLULATED CORNER N:585706.491 E:65894.701 CALCULATED CORNER N:585706.291 E:65894.701 CALCULATED CORNER N:585706.291 E:65894.701 CALCULATED CORNER N:585706.491 E:65894.701 CALCULATED CORNER N:585706.491 E:65894.701 CALCULATED CORNER N:585066.291 E:64821.467 NESSIGE 2:7 E:65109.101 CALCULATED CORNER N:58306.292 E:65509.101 CALCULATED CORNER N:58306.292 E:65	order heretofore entered by the division. Signature Date Printed Name E-mail Address 18 SURVEYOR CERTIFICATION I hereby certify that the well location shown on this plat was plotted from field notes of actual surveys made by me or under my supervision, and that the same is true and Server with the test of my belief. Date of Surver Signature and Seal of Professional Surveyor Output Signature and Seal of Professional Surveyor
		U - FOUND IRON PIPE LAYE DOVER N:580410.56' E :659013.08'	Certificate Number

Land Exhibit: Michelada 5 Fed Com #121H, #131H, #122H, & #132H N/2 of Sections 3, 4, & the NE/4 of Section 5, T20S-R3E, Eddy Co., NM



	Michelada 5 Fed C	om 121H & 131H
	Michelada 5 Fed C	om 122H & 132H
	Michelada 3 Fed C	om 123H & 133H
Section 5	Michelada 3 Fed C	om 124H & 134H Section 3

		D	ocuments S	ent	
Owner	Pooling?	Proposal	JOA	Com Agmt	Notes
Colgate Production, LLC	N/A	N/A	N/A	N/A	
Ellipsis U.S. Onshore	N	Y	Y	Y	Executed All docs
Xplor Resources, LLC	Y	Y	Y	Y	
ConocoPhillips Company	N	Y	Y	Y	Executed All docs
COG Operating, LLC	N	Y	Y	Y	Executed All docs
Concho Oil & Gas, LLC	N	Y	Y	Y	Executed All docs
Geronimo Holding Coporation	N	Y	Y	Y	Executed All docs
Julia Ann Hightower Barnett	Y	Y	Y	Y	
Osprey Oil & Gas, LLC	Y	Y	Y	Y	
Prospector, LLC	Y	Y	Y	Y	
Parrothead Properties, LLC	Y	Y	Y	Y	
Big Three Energy Group, LLC	Y	Y	Y	Y	

	easehold Ownership				
Owner	easehold Ownership Section 3: Lots 2-4 NW/4NE/4 & N/2NW/4), S/2N/2				
Colgate Production, LLC					
Colgate Production, LLC	100.00000%				
	easehold Ownership				
Owner	Section 3: Lot 1 (NE/4NE/4)				
Ellipsis U.S. Onshore	88.88889%				
Xplor Resources, LLC					
Aptor Resources, LLC	11.111111%				
	easehold Ownership				
Owner	Section 4: Lots 1-4 (N/2N/2), SW/4NE/4, SE/4NW/4				
Colgate Production, LLC	100.00000%				
l	easehold Ownership				
Owner	Section 4: SW/4NW/4				
Colgate Production, LLC	50.00000%				
ConocoPhillips Company	50.00000%				
l	easehold Ownership				
Owner	Section 4: SE/4NE/4				
Colgate Production, LLC	50.00000%				
ConocoPhillips Company	50.00000%				
l	easehold Ownership				
Owner	Section 5: NE/4				
COG Operating, LLC	71.250000%				
Concho Oil & Gas, LLC	3.750000%				
Geronimo Holding Coporation	12.000000%				
Julia Ann Hightower Barnett	1.500000%				
Osprey Oil & Gas, LLC	1.500000%				
Prospector, LLC	7.00000%				
Parrothead Properties, LLC	1.500000%				
Big Three Energy Group, LLC	1.500000%				

Unit Capitulation	
Owner	WI
Colgate Production, LLC	69.966439%
Ellipsis U.S. Onshore	4.484852%
Xplor Resources, LLC	0.560606%
ConocoPhillips Company	5.009142%
COG Operating, LLC	14.235010%
Concho Oil & Gas, LLC	0.749211%
Geronimo Holding Coporation	2.397475%
Julia Ann Hightower Barnett	0.299684%
Osprey Oil & Gas, LLC	0.299684%
Prospector, LLC	1.398527%
Parrothead Properties, LLC	0.299684%
Big Three Energy Group, LLC	0.299684%
TOTAL	100.000000%

Colgate Production, LLC Case No. 23985 Exhibit A-3

.

Notice Par Permian Resor COG Opera Concho Oi Section 32 SW/4:	nurces (N/A) ating, LLC il & Gas	Notice Party(ies): Permian Resources (N/A) Section 32: SE/4	Section 33: S/2	Notice Party(ies): Permian Resources (N/A)	Section 34: S/2	Notice Party(ies): XTO Holdings LLC	Notice Party(ies): Occidental Permian LP Section 35 SW/4:
Notice Par COG Opera Concho Oi Parrot H Pitch En	rty(ies): ting, LLC il & Gas Head			Michelada N/2			Notice Party(ies): COG Operating, LLC Concho Oil & Gas
Pricinen Prospecto Rojo, I M Zimmerm Section 5 W/2:	or, LLC LLC nan Trust	Section 5: E/2	Section 4	Michelada S/2	Section 3		Section 2 W/2:
	Notice P Devon	arty(ies): Energy		Notice Party(ies): Permian Resources (N/A)		Notice Party(ies): Permian Resources (N/A)	Notice Party(ies): EOG Resources, Inc.
Section 8 N/2:			Section 9 N/2:		Section 10 N/2:		Section 11 NW/4:

Section 4

Colgate Production, LLC Case No. 23985 Exhibit A-4

.

Received by OCD: 1/3/2024 2:50:28 PM



300 N. MARIENFELD STREET, SUITE 1000 MIDLAND, TX 79701

OFFICE 432.695.4222 **FAX** 432.695.4063

August 24, 2023

Via Certified Mail

ConocoPhillips Company Attn: NM – OBO 600 W. Illinois Ave. Midland, TX 79701

RE: Well Proposals - Michelada 3 & 5 Fed Com

All of Sections 3, 4 & the E/2 of Section 5, T20S-R30E, Eddy County, New Mexico

To Whom It May Concern:

Permian Resources Operating, LLC ("Permian"), as operator for Colgate Production, LLC, hereby proposes the drilling and completion of the following eight (8) wells, the Michelada 3 Federal Com and the Michelada 5 Federal Com wells at the following approximate locations within Township 20 South, Range 30 East, Eddy Co., NM:

1. Michelada 5 Fed Com 121H

SHL: 425' FNL & 1,607' FWL of Section 5 (or at a legal location within Lot 3, Unit C) BHL: 660' FNL & 10' FEL of Section 3 FTP: 661' FNL & 2,450' FWL of Section 5 LTP: 660' FNL & 100' FEL of Section 3 TVD: Approximately 8,142' TMD: Approximately 20,927' Proration Unit: N/2 of Sections 3 & 4 & NE/4 of Section 5, T20S-R30E Targeted Interval: 2nd Bone Spring Total Cost: See attached AFE

2. Michelada 5 Fed Com 122H

SHL: 432' FNL & 1,636' FWL of Section 5 (or at a legal location within Lot 3, Unit C)
BHL: 1,980' FNL & 10' FEL of Section 3
FTP: 1,981' FNL & 2,450' FWL of Section 5
LTP: 1,980' FNL & 10' FEL of Section 3
TVD: Approximately 8,142'
TMD: Approximately 20,927'
Proration Unit: N/2 of Sections 3 & 4 & NE/4 of Section 5, T20S-R30E
Targeted Interval: 2nd Bone Spring
Total Cost: See attached AFE

3. Michelada 3 Fed Com 123H

SHL: 412' FNL & 1,150' FWL of Section 11 (or at a legal location within Unit D) BHL: 1,980' FSL & 2,560' FEL of Section 5 FTP: 1,980' FSL & 100' FEL of Section 3 LTP: 1,980' FSL & 2,540' FEL of Section 5 TVD: Approximately 8,132' TMD: Approximately 20,917' Proration Unit: S/2 of Sections 3 & 4 & SE/4 of Section 5, T20S-R30E Targeted Interval: 2nd Bone Spring Total Cost: See attached AFE

> Colgate Production, LLC Case No. 23985 Exhibit A-5

4. Michelada 3 Fed Com 124H

SHL: 402' FNL & 1,122' FWL of Section 11 (or at a legal location within Unit D) BHL: 660' FSL & 2,560' FEL of Section 5 FTP: 660' FSL & 100' FEL of Section 3 LTP: 660' FSL & 2,540' FEL of Section 5 TVD: Approximately 8,163' TMD: Approximately 20,948' Proration Unit: S/2 of Sections 3 & 4 & SE/4 of Section 5, T20S-R30E Targeted Interval: 2nd Bone Spring Total Cost: See attached AFE

5. Michelada 5 Fed Com 131H

SHL: 411' FNL & 1,549' FWL of Section 5 (or at a legal location within Lot 3, Unit C) BHL: 990' FNL & 10' FEL of Section 3 FTP: 991' FNL & 2,450' FWL of Section 5 LTP: 990' FNL & 100' FEL of Section 3 TVD: Approximately 9,410' TMD: Approximately 22,195' Proration Unit: N/2 of Sections 3 & 4 & NE/4 of Section 5, T20S-R30E Targeted Interval: 3rd Bone Spring Total Cost: See attached AFE

6. Michelada 5 Fed Com 132H

SHL: 418' FNL & 1,578' FWL of Section 5 (or at a legal location within Lot 3, Unit C) BHL: 2,310' FNL & 10' FEL of Section 3 FTP: 2,311' FNL & 2,450' FWL of Section 5 LTP: 2,310' FNL & 100' FEL of Section 3 TVD: Approximately 9,410' TMD: Approximately 22,195' Proration Unit: N/2 of Sections 3 & 4 & NE/4 of Section 5, T20S-R30E Targeted Interval: 3rd Bone Spring Total Cost: See attached AFE

7. Michelada 3 Fed Com 133H

SHL: 430' FNL & 1,207' FWL of Section 11 (or at a legal location within Unit D) BHL: 1,650' FSL & 2,560' FEL of Section 5 FTP: 1,650' FSL & 100' FEL of Section 3 LTP: 1,650' FSL & 2,540' FEL of Section 5 TVD: Approximately 9,410' TMD: Approximately 22,195' Proration Unit: S/2 of Sections 3 & 4 & SE/4 of Section 5, T20S-R30E Targeted Interval: 3rd Bone Spring Total Cost: See attached AFE

8. Michelada 3 Fed Com 134H

SHL: 421' FNL & 1,179' FWL of Section 11 (or at a legal location within Unit D) BHL: 330' FSL & 2,560' FEL of Section 5 FTP: 330' FSL & 100' FEL of Section 3 LTP: 330' FSL & 2,540' FEL of Section 5 TVD: Approximately 9,541' TMD: Approximately 22,326' Proration Unit: S/2 of Sections 3 & 4 & SE/4 of Section 5, T20S-R30E Targeted Interval: 3rd Bone Spring Total Cost: See attached AFE The locations, TVDs, and targets are approximate and subject to change dependent on surface or subsurface issues encountered. Permian is proposing to drill these wells under the modified terms of the 1989 AAPL Operating Agreement and a form of said Operating Agreement is enclosed. The Operating Agreement has the following general provisions:

- 100%/300%/300% non-consent provisions
- \$10,000/\$1,000 drilling and producing rates
- Permian Resources Operating, LLC named as Operator

Please note that Permian will be applying for non-standard spacing units covering the full N/2 of and S/2 of Sections 3 and 4 and the NE/4 and SE/4 of Section 5 respectively for the purpose of consolidating facility locations, minimizing surface disturbance and preventing economic waste.

Please indicate your election to participate in the drilling and completion of the proposed wells on the enclosed ballot. Please sign and return one copy of this letter, signed copies of the proposed AFEs, a signed copy of the enclosed insurance declaration, and your geologic well requirements.

In the interest of time, should we not reach an agreement within thirty (30) days of the date of your receipt of this letter, Permian will apply to the New Mexico Oil Conservation Division for compulsory pooling of your interest into spacing units for the proposed wells. If you do not wish to participate, Permian would be interested in acquiring your interest in the subject lands which is subject to further mutually agreeable negotiation.

Please further note that it is the intention of Colgate Production, LLC to relinquish all interest in this unit unto its parent company, Permian Resources Operating, LLC in the near future.

Thank you for your time and consideration, if you have any questions at all, please don't hesitate to contact me at 432.400.1037 or by email at travis.macha@permianres.com

Respectfully,

Travis Macha Senior Landman

Enclosures

ELECTIONS ON PAGE TO FOLLOW.

Michelada Fed Com Elections:

<i>Well Elections:</i> (Please indicate your responses in the spaces below)							
Well(s) Elect to Participate Elect to <u>NOT</u> Participate							
Michelada 5 Fed Com 121H							
Michelada 5 Fed Com 122H							
Michelada 3 Fed Com 123H							
Michelada 3 Fed Com 124H							
Michelada 5 Fed Com 131H							
Michelada 5 Fed Com 132H							
Michelada 3 Fed Com 133H							
Michelada 3 Fed Com 134H							

Company Name (If Applicable):

Ву: _____

Printed Name: _____

Date: _____

Participate / Rejection Declaration

Please return this page to Permian Resources Operating, LLC ("Permian") by the date specified in the letter, signed indicating your election to either participate in or reject this insurance program. If you reject the insurance coverage arranged by Permian, then, to the extent that Permian has an obligation to secure any such insurance on your behalf under any applicable agreements or otherwise, Permian will be relieved of such obligation, and Permian will assume that you maintain appropriate levels of insurance and will provide a current Certificate of Insurance upon request. If you fail to make an election within 30 days from receipt of this notice, you will be deemed a participant in the program as detailed on the attached and billed for your percentage participation as such.

- I hereby elect to participate in the insurance coverage arranged by Permian Resources
 Operating, LLC and understand that I will be charged for such participation.
- I hereby elect to reject the insurance coverage arranged by Permian Resources Operating, LLC.

Company Name (If Applicable):

Ву: _____

Printed Name:

Date:_____



300 N. MARIENFELD STREET, SUITE 1000 MIDLAND, TX 79701

OFFICE 432.695.4222 **FAX** 432.695.4063

October 3, 2023

Via Certified Mail

COG Operating LLC Attn: NM – OBO 600 W. Illinois Ave. Midland, TX 79701

RE: Well Proposals - Michelada 3 & 5 Fed Com Correction All of Sections 3, 4 & the E/2 of Section 5, T20S-R30E, Eddy County, New Mexico

To Whom It May Concern:

Permian Resources Operating, LLC ("Permian"), as operator for Colgate Production, LLC, previously proposed the drilling and completion of the following four (4) wells in the Michelada Unit at the following approximate locations within Township 20 South, Range 30 East, Eddy Co., NM. The purpose of this letter is to give notice of a correction as it relates to the Total Vertical Depth & Total Measured Depth (TVD's & TMD's) on the below captioned wells:

1. Michelada 5 Fed Com 121H

SHL: 425' FNL & 1,607' FWL of Section 5 (or at a legal location within Lot 3, Unit C)
BHL: 660' FNL & 10' FEL of Section 3
FTP: 661' FNL & 2,450' FWL of Section 5
LTP: 660' FNL & 100' FEL of Section 3
TVD: Approximately 8,413'
TMD: Approximately 21,198'
Proration Unit: N/2 of Sections 3 & 4 & NE/4 of Section 5, T20S-R30E
Targeted Interval: 2nd Bone Spring
Total Cost: See AFE in previous proposal packet

2. Michelada 5 Fed Com 122H

SHL: 432' FNL & 1,636' FWL of Section 5 (or at a legal location within Lot 3, Unit C)
BHL: 1,980' FNL & 10' FEL of Section 3
FTP: 1,981' FNL & 2,450' FWL of Section 5
LTP: 1,980' FNL & 10' FEL of Section 3
TVD: Approximately 8,413'
TMD: Approximately 21,198'
Proration Unit: N/2 of Sections 3 & 4 & NE/4 of Section 5, T20S-R30E
Targeted Interval: 2nd Bone Spring
Total Cost: See AFE in previous proposal packet

3. Michelada 3 Fed Com 123H

SHL: 412' FNL & 1,150' FWL of Section 11 (or at a legal location within Unit D) BHL: 1,980' FSL & 2,560' FEL of Section 5 FTP: 1,980' FSL & 100' FEL of Section 3 LTP: 1,980' FSL & 2,540' FEL of Section 5 TVD: Approximately 8,554' TMD: Approximately 21,339' Proration Unit: S/2 of Sections 3 & 4 & SE/4 of Section 5, T20S-R30E Targeted Interval: 2nd Bone Spring Total Cost: See AFE in previous proposal packet

4. Michelada 3 Fed Com 124H

SHL: 402' FNL & 1,122' FWL of Section 11 (or at a legal location within Unit D) BHL: 660' FSL & 2,560' FEL of Section 5 FTP: 660' FSL & 100' FEL of Section 3 LTP: 660' FSL & 2,540' FEL of Section 5 TVD: Approximately 8,554' TMD: Approximately 21,339' Proration Unit: S/2 of Sections 3 & 4 & SE/4 of Section 5, T20S-R30E Targeted Interval: 2nd Bone Spring Total Cost: See AFE in previous proposal packet

WHEREAS, the TVD's and TMD's of the four captioned wells contained incorrect depths and is corrected herein above. Thank you for your time and consideration, if you have any questions at all, please don't hesitate to contact me at 432.400.1037 or by email at travis.macha@permianres.com

Respectfully,

Travis Macha Senior Landman



300 N. MARIENFELD STREET, SUITE 1000 MIDLAND, TX 79701

OFFICE 432.695.4222 **FAX** 432.695.4063

August 23, 2023

Via Certified Mail

Devon Energy Co. LP 333 W. Sheridan Avenue Oklahoma City, OK 73102

RE: Michelada Fed Com – Offset Well Notice – Non-Standard Unit Sections 3 & 4, & the E/2 of Section 5, T20S-R30E, All Target Zones Eddy County, New Mexico

To Whom It May Concern:

Permian Resources Operating, LLC, as operator for Colgate Production, LLC ("Permian"), has proposed the drilling and completion of the following eight (8) wells, the Michelada 3 & 5 Federal Com wells (the "Wells") at approximate locations within Township 20 South, Range 30 East, Eddy Co., NM.

The purpose of this letter is to notice you as an offset owner to the Wells that Permian plans on forming <u>a</u> single non-standard unit for the purpose of minimizing surface disturbance, preventing resource and economic waste, as well as the protection of correlative rights. Please be aware, all Wells are standard locations not within 330' from any exterior lease line, we are however noticing you in accordance with the rules and guidelines set forth by the New Mexico Oil Conservation Division.

Non Standard Unit Legal Descriptions :

North Unit:

Township 20 South, Range 30 East, Eddy Co., NM

Section 5: Lots 1, 2, S2NE Section 4: Lots 1-4, S2N2 Section 3: Lots 1-4, S2N2

South Unit:

Township 20 South, Range 30 East, Eddy Co., NM Section 5: SE Section 4: S2 Section 3: S2

Wells:

1. Michelada 5 Fed Com 121H

SHL: 425' FNL & 1,607' FWL of Section 5 (or at a legal location of Lot 3) BHL: 660' FNL & 10' FEL of Section 3 FTP: 661' FNL & 2,450' FWL of Section 5 LTP: 660' FNL & 100' FEL of Section 3 TVD: Approximately 8,142' TMD: Approximately 20,927' Proration Unit: N2 of Sections 3 & 4, & NE/4 of Section 5, T20S-R30E Targeted Interval: 2nd Bone Spring Unit: North

2. Michelada 5 Fed Com 122H

SHL: 432' FNL & 1,636' FWL of Section 5 (or at a legal location of Lot 3) BHL: 1,980' FNL & 10' FEL of Section 3 FTP: 1,981' FNL & 2,450' FWL of Section 5 LTP: 1,980' FNL & 10' FEL of Section 3 TVD: Approximately 8,142' TMD: Approximately 20,927' Proration Unit: N2 of Sections 3 & 4, & NE/4 of Section 5, T20S-R30E Targeted Interval: 2nd Bone Spring Unit: North

3. Michelada 5 Fed Com 131H

SHL: 411' FNL & 1,549' FWL of Section 5 (or at a legal location of Lot 3) BHL: 990' FNL & 10' FEL of Section 3 FTP: 991' FNL & 2,450' FWL of Section 5 LTP: 990' FNL & 100' FEL of Section 3 TVD: Approximately 9,410' TMD: Approximately 22,195' Proration Unit: N/2 of Sections 3 & 4, & NE/4 of Section 5, T20S-R30E Targeted Interval: 3rd Bone Spring Unit: North

4. Michelada 3 Fed Com 132H

SHL: 418' FNL & 1,578' FWL of Section 5 (or at a legal location of Lot 3) BHL: 2,310' FNL & 10' FEL of Section 3 FTP: 2,311' FNL & 2,450' FWL of Section 5 LTP: 2,310' FNL & 100' FEL of Section 3 TVD: Approximately 9,410' TMD: Approximately 22,195' Proration Unit: N/2 of Sections 3 & 4, & NE/4 of Section 5, T20S-R30E Targeted Interval: 3rd Bone Spring Unit: North

5. Michelada 3 Fed Com 123H

SHL: 412' FNL & 1,150' FWL of Section 11 (or at a legal location of Unit D) BHL: 1,980' FSL & 2,560' FEL of Section 5 FTP: 1,980' FSL & 100' FEL of Section 3 LTP: 1,980' FSL & 2,560' FEL of Section 5 TVD: Approximately 8,132' TMD: Approximately 20,917' Proration Unit: S2 of Sections 3 & 4, & SE/4 of Section 5, T20S-R30E Targeted Interval: 2nd Bone Spring Unit: South

6. Michelada 3 Fed Com 124H

SHL: 402' FNL & 1,122' FWL of Section 11 (or at a legal location of Unit D) BHL: 660' FSL & 2,560' FEL of Section 5 FTP: 660' FSL & 100' FEL of Section 3 LTP: 660' FSL & 2,540' FEL of Section 5 TVD: Approximately 8,163' TMD: Approximately 20,948' Proration Unit: S2 of Sections 3 & 4, & SE/4 of Section 5, T20S-R30E Targeted Interval: 2nd Bone Spring Unit: South

7. Michelada 3 Fed Com 133H

SHL: 430' FNL & 1,207' FWL of Section 11 (or at a legal location of Unit D) BHL: 1,650' FSL & 2,560' FEL of Section 5 FTP: 1,650' FSL & 100' FEL of Section 3 LTP: 1,650' FSL & 2,540' FEL of Section 5 TVD: Approximately 9,410' TMD: Approximately 22,195' Proration Unit: S/2 of Sections 3 & 4, SE/4 of Section 5, T20S-R30E Targeted Interval: 3rd Bone Spring Unit: South

 Michelada 3 Fed Com 134H SHL: 421' FNL & 1,179' FWL of Section 11 (or at a legal location of Unit D) BHL: 330' FSL & 2,560' FEL of Section 5 FTP: 330' FSL & 100' FEL of Section 3 LTP: 330' FSL & 2,540' FEL of Section 5 TVD: Approximately 9,541' TMD: Approximately 22,326' Proration Unit: S/2 of Sections 3 & 4, & SE/4 of Section 5, T20S-R30E Targeted Interval: 3rd Bone Spring Unit: South

Permian will apply to the New Mexico Oil Conservation Division for compulsory pooling of the Wells as well as approval for the Non-Standard Unit sizing. Thank you for your time and consideration, if you have any questions or objections at all, please don't hesitate to contact me at 432.400.1037 or by email at travis.macha@permianres.com

Respectfully,

Travis Macha NM Land Lead

.

Permian Resources Operating, LLC 300 N. Marienfeld St., Ste. 1000 Midland, TX 79701 Phone (432) 695-4222 • Fax (432) 695-4063 ESTIMATE OF COSTS AND AUTHORIZATION FOR EXPENDITURE

DATE:	7.31.2023	AFE NO.:	1
WELL NAME:	Michelada Federal Com 121H	FIELD:	Parkway; Bone Spring
LOCATION:	Section 5, T20S-R30E	MD/TVD:	8,142' / 20,927'
COUNTY/STATE:	Eddy County, New Mexico	LATERAL LENGTH:	15,000'
Permian WI:		DRILLING DAYS:	19.6
GEOLOGIC TARGET:	SBSG	COMPLETION DAYS:	18.6
	Drill a horizontal SBSG well and complete wi	ith 44 stages. AFE includes drilling, completions	s, flowback and Initial
REMARKS:	AL install cost		

REMARKS:

	DRILLING	COMPLETION	PRODUCTION	TOTAL
INTANGIBLE COSTS	COSTS	COSTS	COSTS	COSTS
1 Land / Legal / Regulatory \$	54,351	-	-	54,351
2 Location, Surveys & Damages	265,083	16,625	-	281,708
4 Freight / Transportation	43,826	40,284	20,000	104,110
5 Rental - Surface Equipment	114,402	198,221	95,000	407,624
6 Rental - Downhole Equipment	189,026	55,031	-	244,057
7 Rental - Living Quarters	44,244	50,131	-	94,375
10 Directional Drilling, Surveys 11 Drilling	395,255 693,647			395,255 693,647
12 Drill Bits	92,179			92,179
13 Fuel & Power	173,853	667,183		841,036
14 Cementing & Float Equip	223,875		<u>_</u>	223,875
15 Completion Unit, Swab, CTU	-		15,000	15,000
16 Perforating, Wireline, Slickline		361,754		361,754
17 High Pressure Pump Truck		113,434		113,434
18 Completion Unit, Swab, CTU	-	134,791		134,791
20 Mud Circulation System	96,811	-		96,811
21 Mud Logging	16,130			16,130
22 Logging / Formation Evaluation	6,690	7,673		14,363
23 Mud & Chemicals	332,951	403,207	10,000	746,158
24 Water	39,990	608,810	250,000	898,800
25 Stimulation		749,053		749,053
26 Stimulation Flowback & Disp	-	111,899	150,000	261,899
28 Mud / Wastewater Disposal	177,689	56,269		233,959
30 Rig Supervision / Engineering	111,522	122,769	15,000	249,291
32 Drlg & Completion Overhead	9,591			9,591
35 Labor	141,116	63,942	15,000	220,058
54 Proppant	-	1,155,029	-	1,155,029
95 Insurance	13,489		-	13,489
97 Contingency	-	22,472	-	22,472
99 Plugging & Abandonment	-	-	-	
TOTAL INTANGIBLES >	3,235,720	4,938,578	570,000	8,744,298
	DRILLING	COMPLETION	PRODUCTION	TOTAL
TANGIBLE COSTS	COSTS	COSTS	COSTS	COSTS
60 Surface Casing \$	112,477	-	-	\$ 112,477
61 Intermediate Casing	316,801			316,801
62 Drilling Liner	-	-		
63 Production Casing	632,196	-		632,196
64 Production Liner				
65 Tubing	-		140,000	140,000
66 Wellhead	59,645		40,000	99,645
67 Packers, Liner Hangers	13,556	-	20,000	33,556
68 Tanks	-			-
69 Production Vessels	-		-	
70 Flow Lines	-		-	
71 Rod string	-		-	
72 Artificial Lift Equipment	-	-	90,000	90,000
73 Compressor	-	-	-	-
74 Installation Costs	-	-	-	-
75 Surface Pumps	-	-	-	-
76 Downhole Pumps	-	-	-	-
77 Measurement & Meter Installation	-		30,000	30,000
78 Gas Conditioning / Dehydration	-			-
79 Interconnecting Facility Piping	-	-	20,000	20,000
80 Gathering / Bulk Lines	-	-	-	
81 Valves, Dumps, Controllers	-	-	-	
82 Tank / Facility Containment	-	-	-	
			-	-
83 Flare Stack	-			
83 Flare Stack 84 Electrical / Grounding	-		-	-
83 Flare Stack 84 Electrical / Grounding 85 Communications / SCADA	- - -			-
83 Flare Stack 84 Electrical / Grounding 85 Communications / SCADA 86 Instrumentation / Safety	- - - -			
83 Flare Stack 84 Electrical / Grounding 85 Communications / SCADA	1,134,676	- - - 0	340,000	1,474,676

PREPARED BY Permian Resources Operating, LLC:

Drilling Engineer:	PS		
Completions Engineer:	ML		
Production Engineer:	DC		
Permian Resources Operating, Ll	LC APPROVAL:		
Co-CEO		Co-CEO	VP - Operations
	WH	JW	CRM
VP - Land & Legal	BG	VP - Geosciences SO	
NON OPERATING PARTNER A	.PPROVAL:		
Company Name:		Working Interest (%):	Tax ID:
Signed by:		Date:	
Title:		Approval: Ye	es No (mark one)

n any specific item or the total cost of the project. Tubing installation a AFE, the Pa I well costs under the terms of the applicable joint operating agreement, req wn insurance in an amount acceptable to the Operator by the date of spud.

•

Permian Resources Operating, LLC

300 N. Marienfeld St., Ste. 1000 Midland, TX 79701

Phone (432) 695-4222 • Fax (432) 695-4063

ESTIMATE OF COSTS AND AUTHORIZATION FOR EXPENDITURE

DATE:	7.31.2023	AFE NO.:	1
WELL NAME:	Michelada Federal Com 122H	FIELD:	Parkway; Bone Spring
LOCATION:	Section 5, T20S-R30E	MD/TVD:	8,142' / 20,927'
COUNTY/STATE:	Eddy County, New Mexico	LATERAL LENGTH:	15,000'
Permian WI:		DRILLING DAYS:	19.6
GEOLOGIC TARGET:	SBSG	COMPLETION DAYS:	18.6
	Drill a horizontal SBSG well and complete	with 44 stages. AFE includes drilling, completions,	flowback and Initial AL
REMARKS:	install cost		

	DRILLING	COMPLETION	PRODUCTION	TOTAL
INTANGIBLE COSTS	COSTS	COSTS	COSTS	COSTS
1 Land / Legal / Regulatory \$	54,351		-	\$ 54,351
2 Location, Surveys & Damages	265,083	16,625		281,708
4 Freight / Transportation	43,826	40,284	20,000	104,110
5 Rental - Surface Equipment	114,402	198,221	95,000	407,624
6 Rental - Downhole Equipment	189,026	55,031	-	244,057
7 Rental - Living Quarters	44,244	50,131	-	94,375
10 Directional Drilling, Surveys	395,255	-	-	395,255
11 Drilling	693,647			693,647
12 Drill Bits	92,179		-	92,179
13 Fuel & Power	173,853	667,183	-	841,036
14 Cementing & Float Equip	223,875		-	223,875
15 Completion Unit, Swab, CTU	-	-	15,000	15,000
16 Perforating, Wireline, Slickline	-	361,754	-	361,754
17 High Pressure Pump Truck	-	113,434	-	113,434
18 Completion Unit, Swab, CTU	-	134,791	-	134,791
20 Mud Circulation System	96,811	-	-	96,811
21 Mud Logging	16,130	-	-	16,130
22 Logging / Formation Evaluation	6,690	7,673	-	14,363
23 Mud & Chemicals	332,951	403,207	10,000	746,158
24 Water	39,990	608,810	250,000	898,800
25 Stimulation	-	749,053	-	749,053
26 Stimulation Flowback & Disp	-	111,899	150,000	261,899
28 Mud/Wastewater Disposal	177,689	56,269	-	233,959
30 Rig Supervision / Engineering	111,522	122,769	15,000	249,291
32 Drlg & Completion Overhead	9,591	-	-	9,591
35 Labor	141,116	63,942	15,000	220,058
54 Proppant	-	1,155,029	-	1,155,029
95 Insurance	13,489	-	-	13,489
97 Contingency	-	22,472	-	22,472
99 Plugging & Abandonment	-	-		-
TOTAL INTANGIBLES >	3,235,720	4,938,578	570,000	8,744,298
	DRILLING	COMPLETION	PRODUCTION	TOTAL
TANGIBLE COSTS	COSTS	COSTS	COSTS	COSTS
60 Surface Casing \$	112,477	-	-	\$ 112,477
61 Intermediate Casing	316,801	-	-	316,801
62 Drilling Liner	-		-	-
63 Production Casing	632,196	-	-	632,196
64 Production Liner	-	-	-	-
65 Tubing	-	-	140,000	140,000
66 Wellhead	59,645	-	40,000	99,645
67 Packers, Liner Hangers	13,556	-	20,000	33,556
68 Tanks	-	-	-	-
69 Production Vessels	-	-	-	-
70 Flow Lines	-	-	-	-
71 Rod string	-	-	-	-
72 Artificial Lift Equipment	-	-	90,000	90,000
73 Compressor	-	-	-	-
74 Installation Costs		-	-	-
	-			
75 Surface Pumps	-	-	-	-
76 Downhole Pumps		-		-
76 Downhole Pumps 77 Measurement & Meter Installation				- - 30,000
76 Downhole Pumps 77 Measurement & Meter Installation 78 Gas Conditioning / Dehydration	- - - - - -		-	-
76 Downhole Pumps 77 Measurement & Meter Installation 78 Gas Conditioning / Dehydration 79 Interconnecting Facility Piping	- - - - - - -	- - - - - -	30,000	20,000
76 Downhole Pumps 77 Measurement & Meter Installation 78 Gas Conditioning / Dehydration 79 Interconnecting Facility Piping 80 Gathering / Bulk Lines	- - - - - - - - -	- - - - - - -	-	- 20,000
76 Downhole Pumps 77 Measurement & Meter Installation 78 Gas Conditioning / Dehydration 79 Interconnecting Facility Piping	- - - - - - - - - - - - - -	- - - - - - - -	-	20,000

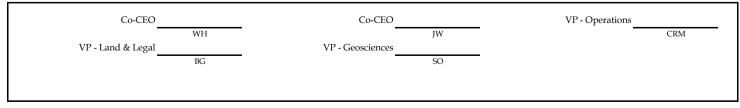
82 Tank / Facility Containment		-	-	-	-
83 Flare Stack		-	-	-	-
84 Electrical / Grounding		-	-	-	-
85 Communications / SCADA		-	-	-	-
86 Instrumentation / Safety		-	-	-	-
	TOTAL TANGIBLES >	1,134,676	0	340,000	1,474,676
	TOTAL COSTS >	4,370,396	4,938,578	910,000	10,218,974

PREPARED BY Permian Resources Operating, LLC:

 \mathbf{PS} MLDC

Drilling Engineer:	
Completions Engineer:	
Production Engineer:	

Permian Resources Operating, LLC APPROVAL:



NON OPERATING PARTNER APPROVAL:

Company Name:	Working Interest (%):	Tax ID:
Signed by:	Date:	
Title:	Approval: Yes	No (mark one)

The costs on this AFE are estimates only and may not be construed as ceilings on any specific item or the total cost of the project. Tubing installation approved under the AFE may be delayed up to a year after the well has been completed. In executing this AFE, the Participant agrees to pay its proportionate share of actual costs incurred, including, legal, curative, regulatory, brokerage and well costs under the terms of the applicable joint operating agreement, regulatory order or other agreement covering this well. Participants shall be covered by and billed proportionately for Operator's well control and general liability insurance unless participant provides Operator a certificate evidencing its own insurance in an amount acceptable to the Operator by the date of spud.

Released to Imaging: 1/3/2024 3:54:51 PM

Permian Resources Operating, LLC

300 N. Marienfeld St., Ste. 1000 Midland, TX 79701

Phone (432) 695-4222 • Fax (432) 695-4063

ESTIMATE OF COSTS AND AUTHORIZATION FOR EXPENDITURE

DATE:	3.31.2023	AFE NO.:	1
WELL NAME:	Michelada Federal Com 131H	FIELD:	Parkway; Bone Spring
LOCATION:	Section 5, T20S-R30E	MD/TVD:	9,410' / 22,195'
COUNTY/STATE:	Lea County, New Mexico	LATERAL LENGTH:	15,000'
Permian WI:		DRILLING DAYS:	19.6
GEOLOGIC TARGET:	TBSG	COMPLETION DAYS:	18.6
	Drill a horizontal TBSG well and complete	with 44 stages. AFE includes drilling, completions,	flowback and Initial AL
REMARKS:	install cost		

	DRILLING	COMPLETION	PRODUCTION	TOTAL
INT ANOTH F COSTS	COSTS	COSTS	COSTS	COSTS
INTANGIBLE COSTS		20010		
1 Land / Legal / Regulatory \$	57,069	-	- \$	57,069
2 Location, Surveys & Damages	278,338	17,456		295,794
4 Freight / Transportation	46,017	42,298	20,000	108,315
5 Rental - Surface Equipment	120,122	208,133	95,000	423,255
6 Rental - Downhole Equipment	198,477	57,783		256,260
7 Rental - Living Quarters	46,457	52,637		99,094
10 Directional Drilling, Surveys	415,018	-		415,018
11 Drilling 12 Drill Bits	728,329 96,788	-		728,329
12 Driff Bits	182,546	- 700,542		96,788 883,088
_	235,069	-	-	235,069
14 Cementing & Float Equip 15 Completion Unit, Swab, CTU	235,009		15,000	15,000
16 Perforating, Wireline, Slickline		379,842	15,000	379,842
17 High Pressure Pump Truck		119,106		119,106
18 Completion Unit, Swab, CTU		141,530		141,530
20 Mud Circulation System	101,651	-		101,651
21 Mud Logging	16,936			16,936
22 Logging / Formation Evaluation	7,024	8,057		15,081
23 Mud & Chemicals	349,599	423,367	10,000	782,966
24 Water	41,989	639,251	300,000	981,240
25 Stimulation	41,505	786,506	300,000	786,506
26 Stimulation Flowback & Disp		117,494	150,000	267,494
28 Mud / Wastewater Disposal	186,574	59,083	150,000	245,657
30 Rig Supervision / Engineering	117,098	128,908	15,000	243,007
32 Drlg & Completion Overhead	10,071	-	10,000	10,071
35 Labor	148,172	67,140	15,000	230,311
54 Proppant	140,172	1,212,780	13,000	1,212,780
95 Insurance	14,164	1,212,700		14,164
97 Contingency	-	23,595		23,595
99 Plugging & Abandonment				-
TOTAL INTANGIBLES >	3,397,506	5,185,507	620,000	9,203,013
			PRODUCTION	
	DRILLING COSTS	COMPLETION COSTS	COSTS	TOTAL COSTS
TANGIBLE COSTS		0515		
60 Surface Casing \$	118,101	-	- \$	118,101
61 Intermediate Casing	332,642	-	-	332,642
62 Drilling Liner	-	-	-	-
63 Production Casing	663,806	-	-	663,806
64 Production Liner	-	-	-	-
65 Tubing	-	-	140,000	140,000
66 Wellhead	62,628	-	40,000	102,628
67 Packers, Liner Hangers	14,234	-	20,000	34,234
68 Tanks	-	-	-	-
69 Production Vessels	-	-	-	-
70 Flow Lines	-	-	-	-
71 Rod string	-	-	-	-
72 Artificial Lift Equipment				90,000
	-	-	90,000	,
73 Compressor	-		90,000	-
74 Installation Costs	-		90,000	-
74 Installation Costs 75 Surface Pumps	- - - -		90,000	-
74 Installation Costs 75 Surface Pumps 76 Downhole Pumps	- - - - - -			
74 Installation Costs 75 Surface Pumps 76 Downhole Pumps 77 Measurement & Meter Installation	- - - - - - -		90,000	
74 Installation Costs 75 Surface Pumps 76 Downhole Pumps 77 Measurement & Meter Installation 78 Gas Conditioning / Dehydration	- - - - - - -			
74 Installation Costs 75 Surface Pumps 76 Downhole Pumps 77 Measurement & Meter Installation 78 Gas Conditioning / Dehydration 79 Interconnecting Facility Piping	- - - - - - - - -			
74 Installation Costs 75 Surface Pumps 76 Downhole Pumps 77 Measurement & Meter Installation 78 Gas Conditioning / Dehydration 79 Interconnecting Facility Piping 80 Gathering / Bulk Lines	- - - - - - - - - - - - -			
74 Installation Costs 75 Surface Pumps 76 Downhole Pumps 77 Measurement & Meter Installation 78 Gas Conditioning / Dehydration 79 Interconnecting Facility Piping 80 Gathering / Bulk Lines 81 Valves, Dumps, Controllers	- - - - - - - - - - - - - -			
74 Installation Costs 75 Surface Pumps 76 Downhole Pumps 77 Measurement & Meter Installation 78 Gas Conditioning / Dehydration 79 Interconnecting Facility Piping 80 Gathering / Bulk Lines	- - - - - - - - - - - - -			

86 Instrumentation / Safety	-	-	-	
	FOTAL TANGIBLES >	1,191,410	0	
	TOTAL COSTS >	4,588,916	5,185,507	

PREPARED BY Permian Resources Operating, LLC:


PS ML DC

Drilling Engineer:	
Completions Engineer:	
Production Engineer:	

83 Flare Stack

84 Electrical / Grounding 85 Communications / SCADA

Permian Resources Operating, LLC APPROVAL:



340,000

960,000

1,531,410

10,734,423

•

NON OPERATING PARTNER APPROVAL:

Company Name:	Working Interest (%):	Tax ID:
Signed by:	Date:	
Title:	Approval: Yes	No (mark one)

The costs on this AFE are estimates only and may not be construed as ceilings on any specific item or the total cost of the project. Tubing installation approved under the AFE may be delayed up to a year after the well has been completed. In executing this AFE, the Participant agrees to pay its proportionate share of actual costs incurred, including, legal, curative, regulatory, brokerage and well costs under the terms of the applicable joint operating agreement, regulatory order or other agreement covering this well. Participants shall be covered by and billed proportionately for Operator's well control and general liability insurance unless participant provides Operator a certificate evidencing its own insurance in an amount acceptable to the Operator by the date of spud.

Released to Imaging: 1/3/2024 3:54:51 PM

Permian Resources Operating, LLC

300 N. Marienfeld St., Ste. 1000 Midland, TX 79701

Phone (432) 695-4222 • Fax (432) 695-4063

ESTIMATE OF COSTS AND AUTHORIZATION FOR EXPENDITURE

DATE:	3.31.2023	AFE NO.:	1
WELL NAME:	Michelada Federal Com 132H	FIELD:	Parkway; Bone Spring
LOCATION:	Section 5, T20S-R30E	MD/TVD:	9,410' / 22,195'
COUNTY/STATE:	Lea County, New Mexico	LATERAL LENGTH:	15,000'
Permian WI:		DRILLING DAYS:	19.6
GEOLOGIC TARGET:	TBSG	COMPLETION DAYS:	18.6
	Drill a horizontal TBSG well and complete	with 44 stages. AFE includes drilling, completions,	flowback and Initial AL
REMARKS:	install cost		

	DRILLING	COMPLETION	PRODUCTION	TOTAL
INTANGIBLE COSTS	COSTS	COSTS	COSTS	COSTS
1 Land / Legal / Regulatory \$	57,069		- \$	57,069
2 Location, Surveys & Damages	278,338	17,456		295,794
4 Freight / Transportation	46,017	42,298	20,000	108,315
5 Rental - Surface Equipment	120,122	208,133	95,000	423,255
6 Rental - Downhole Equipment	198,477		93,000	
		57,783		256,260
7 Rental - Living Quarters	46,457	52,637		99,094
10 Directional Drilling, Surveys	415,018	-		415,018
11 Drilling 12 Drill Bits	728,329 96,788	-		728,329
12 Driff Bits –		700 542		96,788 883,088
	182,546	700,542		
14 Cementing & Float Equip	235,069	-		235,069
15 Completion Unit, Swab, CTU	-	-	15,000	15,000
16 Perforating, Wireline, Slickline	-	379,842		379,842
17 High Pressure Pump Truck	-	119,106		119,106
18 Completion Unit, Swab, CTU		141,530		141,530
20 Mud Circulation System	101,651	-		101,651
21 Mud Logging	16,936	-	-	16,936
22 Logging / Formation Evaluation	7,024	8,057		15,081
23 Mud & Chemicals	349,599	423,367	10,000	782,966
24 Water	41,989	639,251	300,000	981,240
25 Stimulation	-	786,506	-	786,506
26 Stimulation Flowback & Disp	-	117,494	150,000	267,494
28 Mud/Wastewater Disposal	186,574	59,083	-	245,657
30 Rig Supervision / Engineering	117,098	128,908	15,000	261,006
32 Drlg & Completion Overhead	10,071	-	-	10,071
35 Labor	148,172	67,140	15,000	230,311
54 Proppant	-	1,212,780	-	1,212,780
95 Insurance	14,164	-	-	14,164
97 Contingency	-	23,595		23,595
97 Contingency 99 Plugging & Abandonment	-	23,595		23,595 -
0,	- - 3,397,506	23,595 - - 5,185,507	- - 620,000	23,595 - 9,203,013
99 Plugging & Abandonment	- - 3,397,506 DRILLING	-	- - 620,000 PRODUCTION	-
99 Plugging & Abandonment TOTAL INTANGIBLES >		5,185,507	,	9,203,013
99 Plugging & Abandonment TOTAL INTANGIBLES > TANGIBLE COSTS	DRILLING COSTS	- 5,185,507 COMPLETION COSTS	PRODUCTION COSTS	- 9,203,013 TOTAL COSTS
99 Plugging & Abandonment TOTAL INTANGIBLES > TANGIBLE COSTS 60 Surface Casing	DRILLING COSTS 118,101	- 5,185,507 COMPLETION	PRODUCTION	- 9,203,013 TOTAL COSTS 118,101
99 Plugging & Abandonment TOTAL INTANGIBLES > TANGIBLE COSTS 60 Surface Casing 61 Intermediate Casing	DRILLING COSTS	- 5,185,507 COMPLETION COSTS -	PRODUCTION COSTS	- 9,203,013 TOTAL COSTS
99 Plugging & Abandonment TOTAL INTANGIBLES > TANGIBLE COSTS 60 Surface Casing 61 Intermediate Casing 62 Drilling Liner	DRILLING COSTS 118,101 332,642	- 5,185,507 COMPLETION COSTS -	PRODUCTION COSTS	9,203,013 TOTAL COSTS 118,101 332,642
99 Plugging & Abandonment TOTAL INTANGIBLES > TANGIBLE COSTS 60 Surface Casing 61 Intermediate Casing 62 Drilling Liner 63 Production Casing	DRILLING COSTS 118,101	- 5,185,507 COMPLETION COSTS -	PRODUCTION COSTS	- 9,203,013 TOTAL COSTS 118,101 332,642
99 Plugging & Abandonment TOTAL INTANGIBLES > TANGIBLE COSTS 60 Surface Casing 61 Intermediate Casing 62 Drilling Liner 63 Production Casing 64 Production Liner	DRILLING COSTS 118,101 332,642	- 5,185,507 COMPLETION COSTS -	PRODUCTION COSTS \$	9,203,013 TOTAL COSTS 118,101 332,642
99 Plugging & Abandonment TOTAL INTANGIBLES > TANGIBLE COSTS 60 Surface Casing 61 Intermediate Casing 62 Drilling Liner 63 Production Casing 64 Production Liner 65 Tubing	DRILLING COSTS 118,101 332,642 - 663,806 - -	- 5,185,507 COMPLETION COSTS -	PRODUCTION COSTS \$	- 9,203,013 TOTAL COSTS 118,101 332,642 - 663,806 - 140,000
99 Plugging & Abandonment TOTAL INTANGIBLES > TANGIBLE COSTS 60 Surface Casing 61 Intermediate Casing 62 Drilling Liner 63 Production Casing 64 Production Liner 65 Tubing 66 Wellhead	DRILLING COSTS 118,101 332,642 - - - 663,806 - - - - 62,628	- 5,185,507 COMPLETION COSTS -	PRODUCTION COSTS	- 9,203,013 TOTAL COSTS 118,101 332,642 - 663,806 - 140,000 102,628
99 Plugging & Abandonment TOTAL INTANGIBLES > TANGIBLE COSTS 60 Surface Casing 61 Intermediate Casing 62 Drilling Liner 63 Production Casing 64 Production Liner 65 Tubing 66 Wellhead 67 Packers, Liner Hangers	DRILLING COSTS 118,101 332,642 - 663,806 - -	- 5,185,507 COMPLETION COSTS -	PRODUCTION COSTS \$	- 9,203,013 TOTAL COSTS 118,101 332,642 - 663,806 - 140,000
99 Plugging & Abandonment TOTAL INTANGIBLES > CANGIBLE COSTS 60 Surface Casing 61 Intermediate Casing 62 Drilling Liner 63 Production Casing 64 Production Liner 65 Tubing 66 Wellhead 67 Packers, Liner Hangers 68 Tanks	DRILLING COSTS 118,101 332,642 - - - - - - - - - - - - - - - - - - -	- 5,185,507 COMPLETION COSTS - - - - - - - - - - - - - - - - - -	PRODUCTION COSTS	- 9,203,013 TOTAL COSTS 118,101 332,642 - 663,806 - 140,000 102,628
99 Plugging & Abandonment TOTAL INTANGIBLES > CONTINUE COSTS 60 Surface Casing 61 Intermediate Casing 62 Drilling Liner 63 Production Casing 64 Production Liner 65 Tubing 66 Wellhead 67 Packers, Liner Hangers 68 Tanks 69 Production Vessels	DRILLING COSTS 118,101 332,642 - - - - - - - - - - - - - - - - - - -	- 5,185,507 COMPLETION COSTS -	PRODUCTION COSTS	- 9,203,013 TOTAL COSTS 118,101 332,642 - - 663,806 - - 140,000 102,628 34,234 - -
99 Plugging & Abandonment TOTAL INTANGIBLES > CONTINUE COSTS 60 Surface Casing 61 Intermediate Casing 62 Drilling Liner 63 Production Casing 64 Production Liner 65 Tubing 66 Wellhead 67 Packers, Liner Hangers 68 Tanks 69 Production Vessels 70 Flow Lines	DRILLING COSTS 118,101 332,642 - - - - - - - - - - - - - - - - - - -	- 5,185,507 COMPLETION COSTS - - - - - - - - - - - - - - - - - -	PRODUCTION COSTS	- 9,203,013 TOTAL COSTS 118,101 332,642 - 663,806 - 140,000 102,628
99 Plugging & Abandonment TOTAL INTANGIBLES > CONTINUE COSTS 60 Surface Casing 61 Intermediate Casing 62 Drilling Liner 63 Production Casing 64 Production Liner 65 Tubing 66 Wellhead 67 Packers, Liner Hangers 68 Tanks 69 Production Vessels 70 Flow Lines 71 Rod string	DRILLING COSTS 118,101 332,642 - - - - - - - - - - - - - - - - - - -	- 5,185,507 COMPLETION COSTS - - - - - - - - - - - - - - - - - -	PRODUCTION COSTS	- 9,203,013 TOTAL COSTS 118,101 332,642 - - 663,806 - - 140,000 102,628 34,234 - - - - - - - -
99 Plugging & Abandonment TOTAL INTANGIBLES > CONTINUE COSTS 60 Surface Casing 61 Intermediate Casing 62 Drilling Liner 63 Production Casing 64 Production Liner 65 Tubing 66 Wellhead 67 Packers, Liner Hangers 68 Tanks 69 Production Vessels 70 Flow Lines 71 Rod string 72 Artificial Lift Equipment	DRILLING COSTS 118,101 332,642 - - - - - - - - - - - - - - - - - - -	- 5,185,507 COMPLETION COSTS - - - - - - - - - - - - - - - - - -	PRODUCTION COSTS	- 9,203,013 TOTAL COSTS 118,101 332,642 - - 663,806 - - 140,000 102,628 34,234 - -
99 Plugging & Abandonment TOTAL INTANGIBLES > CONTACTIONAL INTANGIBLES > CONTACTIONAL INTANGIBLES > CONTACTIONAL INTANGIBLES > CONTACTIONAL INTERNIES CONTACTIONAL INTER	DRILLING COSTS 118,101 332,642 - - - - - - - - - - - - - - - - - - -	- 5,185,507 COMPLETION COSTS - - - - - - - - - - - - - - - - - -	PRODUCTION COSTS	- 9,203,013 TOTAL COSTS 118,101 332,642 - - 663,806 - - 140,000 102,628 34,234 - - - - - - - -
99 Plugging & Abandonment TOTAL INTANGIBLES > TANGIBLE COSTS 60 Surface Casing 61 Intermediate Casing 62 Drilling Liner 63 Production Casing 64 Production Liner 65 Tubing 66 Wellhead 67 Packers, Liner Hangers 68 Tanks 69 Production Vessels 70 Flow Lines 71 Rod string 72 Artificial Lift Equipment 73 Compressor 74 Installation Costs	DRILLING COSTS 118,101 332,642 - - - - - - - - - - - - - - - - - - -	- 5,185,507 COMPLETION COSTS - - - - - - - - - - - - - - - - - -	PRODUCTION COSTS	- 9,203,013 TOTAL COSTS 118,101 332,642 - - 663,806 - - 140,000 102,628 34,234 - - - - - - - -
99 Plugging & Abandonment TOTAL INTANGIBLES > CONTINUE COSTS 60 Surface Casing 61 Intermediate Casing 62 Drilling Liner 63 Production Casing 64 Production Liner 65 Tubing 66 Wellhead 67 Packers, Liner Hangers 68 Tanks 69 Production Vessels 70 Flow Lines 71 Rod string 72 Artificial Lift Equipment 73 Compressor 74 Installation Costs 75 Surface Pumps	DRILLING COSTS 118,101 332,642 - - - - - - - - - - - - - - - - - - -	- 5,185,507 COMPLETION COSTS - - - - - - - - - - - - - - - - - -	PRODUCTION COSTS	- 9,203,013 TOTAL COSTS 118,101 332,642 - - 663,806 - - 140,000 102,628 34,234 - - - - - - - -
99 Plugging & Abandonment TOTAL INTANGIBLES > CALINTANGIBLE COSTS 60 Surface Casing 61 Intermediate Casing 62 Drilling Liner 63 Production Casing 64 Production Liner 65 Tubing 66 Wellhead 67 Packers, Liner Hangers 68 Tanks 69 Production Vessels 70 Flow Lines 71 Rod string 72 Artificial Lift Equipment 73 Compressor 74 Installation Costs 75 Surface Pumps 76 Downhole Pumps	DRILLING COSTS 118,101 332,642 - - - - - - - - - - - - - - - - - - -	- 5,185,507 COMPLETION COSTS - - - - - - - - - - - - - - - - - -	PRODUCTION COSTS	- 9,203,013 TOTAL COSTS 118,101 332,642 - 663,806 - - 663,806 - - 140,000 102,628 34,234 - - - - - - - - - - - - - - - - - - -
99 Plugging & Abandonment TOTAL INTANGIBLES > CONTINUE COSTS 60 Surface Casing 61 Intermediate Casing 62 Drilling Liner 63 Production Casing 64 Production Liner 65 Tubing 66 Wellhead 67 Packers, Liner Hangers 68 Tanks 69 Production Vessels 70 Flow Lines 71 Rod string 72 Artificial Lift Equipment 73 Compressor 74 Installation Costs 75 Surface Pumps 76 Downhole Pumps 77 Measurement & Meter Installation	DRILLING COSTS 118,101 332,642 - - - - - - - - - - - - - - - - - - -	- 5,185,507 COMPLETION COSTS - - - - - - - - - - - - - - - - - -	PRODUCTION COSTS	- 9,203,013 TOTAL COSTS 118,101 332,642 - - 663,806 - - 140,000 102,628 34,234 - - - - - - - -
99 Plugging & Abandonment TOTAL INTANGIBLES > CONTINUE COSTS 60 Surface Casing 61 Intermediate Casing 62 Drilling Liner 63 Production Casing 64 Production Liner 65 Tubing 66 Wellhead 67 Packers, Liner Hangers 68 Tanks 69 Production Vessels 70 Flow Lines 71 Rod string 72 Artificial Lift Equipment 73 Compressor 74 Installation Costs 75 Surface Pumps 76 Downhole Pumps 77 Measurement & Meter Installation 78 Gas Conditioning / Dehydration	DRILLING COSTS 118,101 332,642 - - - - - - - - - - - - - - - - - - -	- 5,185,507 COMPLETION COSTS - - - - - - - - - - - - - - - - - -	PRODUCTION COSTS	- 9,203,013 TOTAL COSTS 118,101 332,642 - - 663,806 - - 140,000 102,628 34,234 - - - - - - 90,000 - - - - - - - - - - - - - - - - -
99 Plugging & Abandonment TOTAL INTANGIBLES > TANGIBLE COSTS 60 Surface Casing \$ 61 Intermediate Casing \$ 62 Drilling Liner \$ 63 Production Casing \$ 64 Production Liner \$ 65 Tubing \$ 66 Wellhead \$ 67 Packers, Liner Hangers \$ 68 Tanks \$ 69 Production Vessels \$ 70 How Lines \$ 71 Rod string \$ 72 Artificial Lift Equipment \$ 73 Compressor \$ 74 Installation Costs \$ 75 Surface Pumps \$ 76 Downhole Pumps \$ 77 Measurement & Meter Installation \$ 78 Gas Conditioning / Dehydration \$ 79 Interconnecting Facility Piping \$	DRILLING COSTS 118,101 332,642 - - - - - - - - - - - - - - - - - - -	- 5,185,507 COMPLETION COSTS - - - - - - - - - - - - - - - - - -	PRODUCTION COSTS	- 9,203,013 TOTAL COSTS 118,101 332,642 - 663,806 - 140,000 102,628 34,234 - - - - - - - 90,000 - - - - - - - - - - - - - - - - -
99 Plugging & Abandonment TOTAL INTANGIBLES > CONTINUE COSTS 60 Surface Casing 61 Intermediate Casing 62 Drilling Liner 63 Production Casing 64 Production Liner 65 Tubing 66 Wellhead 67 Packers, Liner Hangers 68 Tanks 69 Production Vessels 70 Flow Lines 71 Rod string 72 Artificial Lift Equipment 73 Compressor 74 Installation Costs 75 Surface Pumps 76 Downhole Pumps 77 Measurement & Meter Installation 78 Gas Conditioning / Dehydration 79 Interconnecting Facility Piping 80 Gathering / Bulk Lines	DRILLING COSTS 118,101 332,642 - - - - - - - - - - - - - - - - - - -	- 5,185,507 COMPLETION COSTS	PRODUCTION COSTS	- 9,203,013 TOTAL COSTS 118,101 332,642 - - - - - - - - - - - - - - - - - - -
99 Plugging & Abandonment TOTAL INTANGIBLES > TANGIBLE COSTS 60 Surface Casing \$ 61 Intermediate Casing \$ 62 Drilling Liner \$ 63 Production Casing \$ 64 Production Liner \$ 65 Tubing \$ 66 Wellhead \$ 67 Packers, Liner Hangers \$ 68 Tanks \$ 69 Production Vessels \$ 70 How Lines \$ 71 Rod string \$ 72 Artificial Lift Equipment \$ 73 Compressor \$ 74 Installation Costs \$ 75 Surface Pumps \$ 76 Downhole Pumps \$ 77 Measurement & Meter Installation \$ 78 Gas Conditioning / Dehydration \$ 79 Interconnecting Facility Piping \$	DRILLING COSTS 118,101 332,642 - - - - - - - - - - - - - - - - - - -	- 5,185,507 COMPLETION COSTS - - - - - - - - - - - - - - - - - -	PRODUCTION COSTS	- 9,203,013 TOTAL COSTS 118,101 332,642 - - - - - - - - - - - - - - - - - - -

85 Communications / SCADA 86 Instrumentation / Safety	_			
	TOTAL TANGIBLES >	1,191,410	0	
	TOTAL COSTS >	4,588,916	5,185,507	

PREPARED BY Permian Resources Operating, LLC:


PS ML DC

Drilling Engineer:	
Completions Engineer:	
Production Engineer:	

83 Flare Stack

84 Electrical / Grounding

Permian Resources Operating, LLC APPROVAL:



340,000

960,000

1,531,410

10,734,423

•

NON OPERATING PARTNER APPROVAL:

Company Name:	Working Interest (%):	Tax ID:
Signed by:	Date:	
Title:	Approval: Yes	No (mark one)

The costs on this AFE are estimates only and may not be construed as ceilings on any specific item or the total cost of the project. Tubing installation approved under the AFE may be delayed up to a year after the well has been completed. In executing this AFE, the Participant agrees to pay its proportionate share of actual costs incurred, including, legal, curative, regulatory, brokerage and well costs under the terms of the applicable joint operating agreement, regulatory order or other agreement covering this well. Participants shall be covered by and billed proportionately for Operator's well control and general liability insurance unless participant provides Operator a certificate evidencing its own insurance in an amount acceptable to the Operator by the date of spud.

Released to Imaging: 1/3/2024 3:54:51 PM



Michelada N/2 & S/2 - Chronology of Communication

August 23, 2023 - Offset Notice sent to all parties outside Michelada Non-Standard Units

August 24, 2023 – Well proposals, JOAs, Com Agreements sent to all parties

August 28, 2023 – Sent lease offers to potential unleased interest in NENE of Section 3 (interest was leased by other party, leases not yet recorded)

August 28, 2023 - Correspondence with Prospector, Parrot Head, Featherstone

August 29, 2023 – Correspondence with ConocoPhillips

August 30, 2023 - Correspondence with Xplor Resources

September 12, 2023 – Correspondence with Geronimo (Purchase offer made)

October 18, 2023 - Correspondence with Xplor Resources

October 24, 2023 – Correspondence with Fortuna (purchased Geronimo interest)

November 6, 2023 – Correspondence with Ellipsis (purchased DENM interest)

Colgate Production, LLC Case No. 23985 Exhibit A-6

STATE OF NEW MEXICO DEPARTMENT OF ENERGY, MINERALS AND NATURAL RESOURCES OIL CONSERVATION DIVISION

APPLICATION OF COLGATE PRODUCTION, LLC FOR COMPULSORY POOLING AND APPROVAL OF A NON-STANDARD SPACING UNIT, EDDY COUNTY, NEW MEXICO. CASE NOS. 23985 & 23986

SELF-AFFIRMED STATEMENT OF CHRISTOPHER CANTIN

I am a geologist with Permian Resources Operating, LLC ("Permian Resources").
 I am over 18 years of age, have personal knowledge of the matters addressed herein, and am competent to provide this Self-Affirmed Statement. I have previously testified before the New Mexico Oil Conservation Division ("Division") and my credentials as an expert in geology were accepted and made a matter of record.

2. I am familiar with the geological matters that pertain to the above-referenced cases.

3. **Exhibit B-1** is a regional locator map that identifies the Michelada project area, in proximity to the Capitan Reef within the Delaware Basin, for the Bone Spring horizontal spacing units that are the subject of this application.

4. Exhibit B-2 is a cross section location map for the proposed horizontal spacing units ("Units") within the Bone Spring formation. The approximate wellbore paths for the proposed Michelada 5 Fed Com 121H, Michelada 5 Fed Com 131H, Michelada 5 Fed Com 122H, Michelada 5 Fed Com 132H, Michelada 5 Fed Com 132H, Michelada 5 Fed Com 133H, Michelada 5 Fed Com 124H, and Michelada 5 Fed Com 134H wells ("Wells") are represented by dashed lines. Existing producing wells in the targeted interval are represented by solid lines. This map identifies the cross-section running from A-A' with the cross-section wells name and a

Colgate Production, LLC Case No. 23985 Exhibit B black line in proximity to the proposed Wells. The pooling units area is defined by blue boxes and are labeled with their respective case numbers.

5. **Exhibit B-3** is a Subsea Structure map on the base of the Second Bone Spring formation in TVD subsea with a contour interval of 50 ft. The map identifies the approximate wellbore paths for the proposed Wells with a orange dashed line. It also identifies the location of the cross-section running from A-A' in proximity to the proposed Wells. The data points are indicated by red stars. The map demonstrates the formation is gently dipping to the east-southeast in this area. I do not observe any faulting, pinch-outs, or geologic impediments to developing the targeted intervals with horizontal wells.

6. **Exhibit B-4** is a Subsea Structure map on the Third Bone Spring formation in TVD subsea with a contour interval of 50 ft. The map identifies the approximate wellbore paths for the proposed Wells with a red dashed line. It also identifies the location of the cross-section running from A-A' in proximity to the proposed Wells. The data points are indicated by red stars. The map demonstrates the formation is gently dipping to the east-southeast in this area. I do not observe any faulting, pinch-outs, or geologic impediments to developing the targeted intervals with horizontal wells.

7. **Exhibit B-5** is a stratigraphic cross-section from A to A' using the representative wells identified on Exhibit B-4. It contains gamma ray, resistivity, and porosity logs. The cross section is oriented from west to east and is hung on the top of the Wolfcamp formation. The proposed landing zones for the Wells are labeled on the exhibit. The approximate well-paths for the proposed Wells are indicated by dashed lines with arrows indicating the drill direction across the unit. This cross-section demonstrates the target intervals are continuous across the Unit.

8. **Exhibit B-6** is a gun barrel diagram that shows the proposed Wells in the Bone Spring formation.

9. In my opinion, a laydown orientation for the Wells is appropriate to properly develop the subject acreage because of consistent rock properties throughout the Unit and is the preferred fracture orientation in this portion of the trend.

10. Based on my geologic study of the area, the targeted interval underlying the Unit is suitable for development by horizontal wells and the tracts comprising the Unit will contribute more or less equally to the production of the Wells.

11. In my opinion, the granting of Colgate's application will serve the interests of conservation, the protection of correlative rights, and the prevention of waste.

12. The exhibits attached hereto were either prepared by me or under my supervision or were compiled from company business records.

13. I understand this Self-Affirmed Statement will be used as written testimony in this case. I affirm my testimony above is true and correct and is made under penalty of perjury under the laws of the State of New Mexico. My testimony is made as of the date identified next to my signature below.

Christopher Cantin

12/4/2023

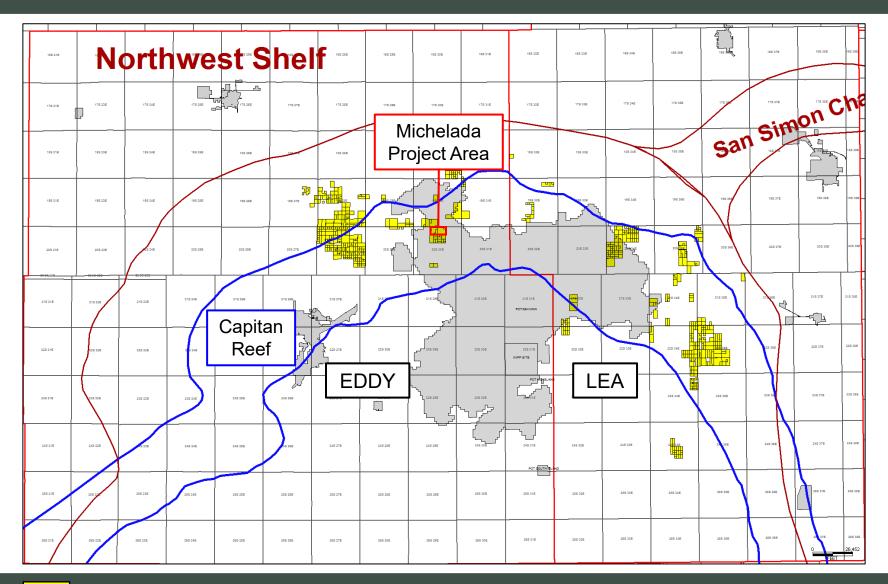
Date

Received by OCD: 1/3/2024 2:50:28 PM

Regional Locator Map Michelada 5 Fed Com

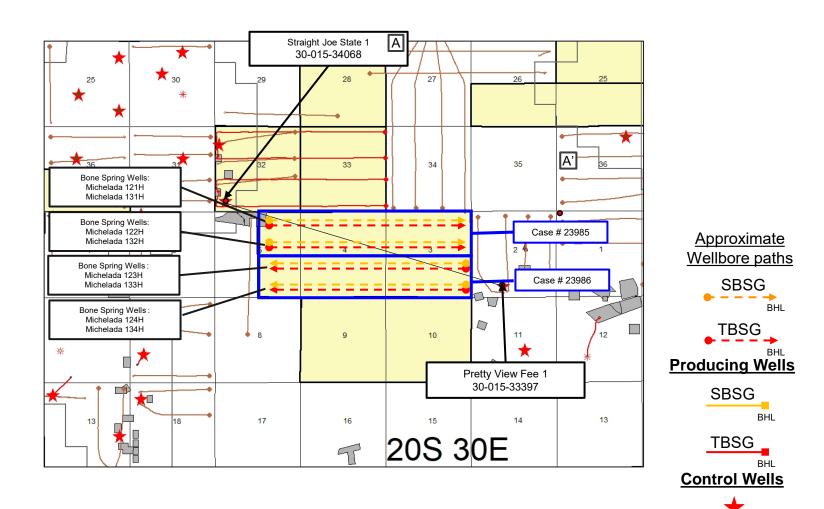
Colgate Production, LLC Case No. 23985 Exhibit B-1





Cross-Section Locator Map Michelada 5 Fed Com Colgate Production, LLC Case No. 23985 Exhibit B-2





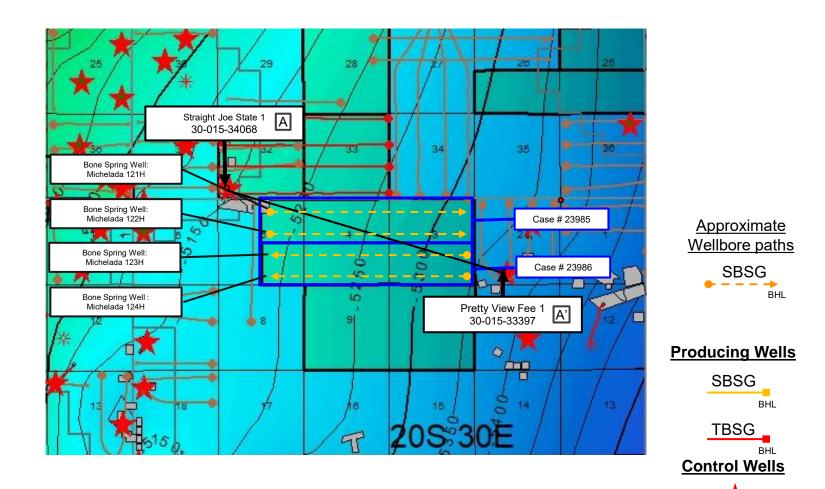
Permian Resources

4

Received by OCD: 1/3/2024 2:50:28 PM

Base Second Bone Spring– Structure Map (50' CI) Michelada 5 Fed Com

Colgate Production, LLC Case No. 23985 Exhibit B-3

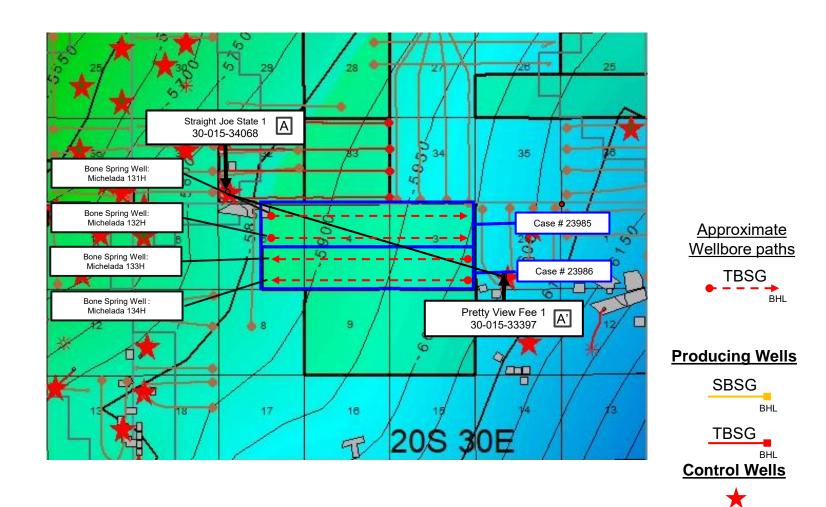


Permian Resources Page 41 of 125

Received by OCD: 1/3/2024 2:50:28 PM

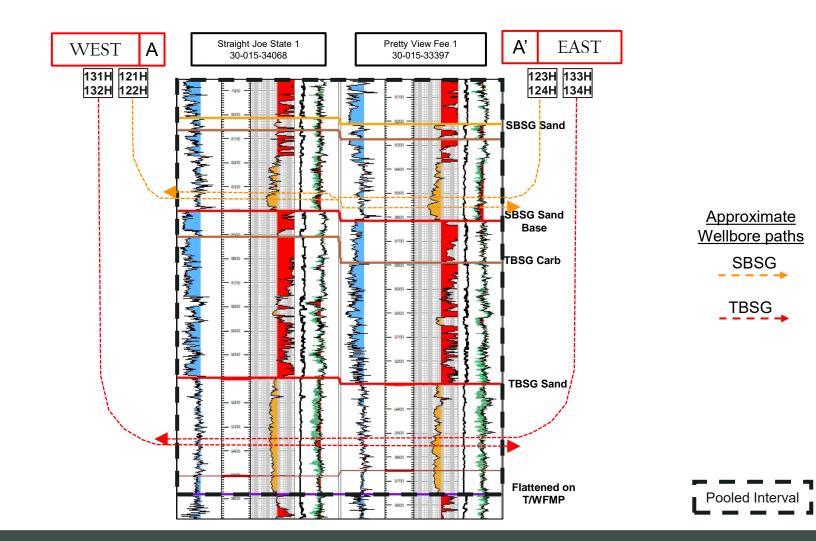
Top Third Bone Spring– Structure Map Michelada 5 Fed Com Colgate Production, LLC Case No. 23985 Exhibit B-4





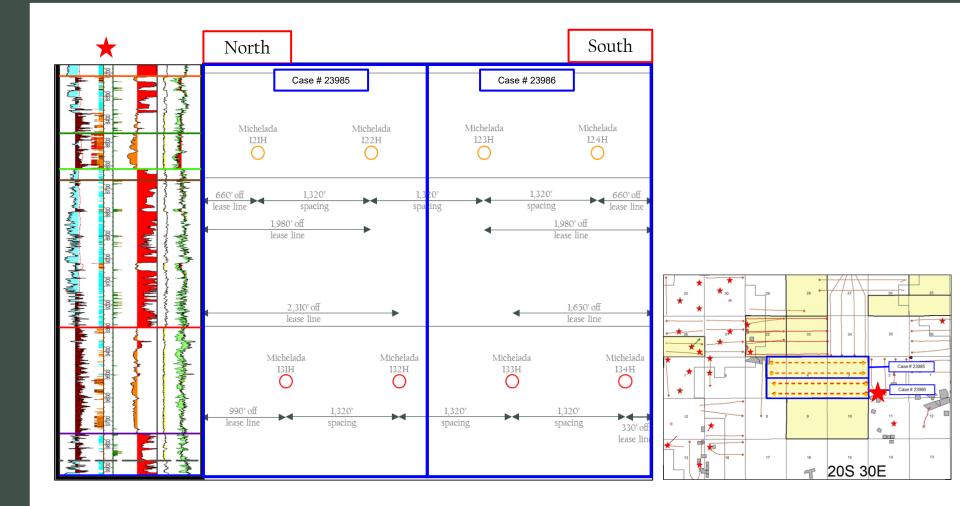
Permian Resources Stratigraphic Cross-Section A-A' Michelada 5 Fed Com Colgate Production, LLC Case No. 23985 Exhibit B-5





Gun Barrel Development Plan Michelada 5 Fed State Com Colgate Production, LLC Case No. 23985 Exhibit B-6





STATE OF NEW MEXICO DEPARTMENT OF ENERGY, MINERALS AND NATURAL RESOURCES OIL CONSERVATION DIVISION

APPLICATION OF COLGATE PRODUCTION, LLC FOR COMPULSORY POOLING AND APPROVAL OF NON-STANDARD SPACING UNIT, EDDY COUNTY, NEW MEXICO.

CASE NO. 23985

SELF-AFFIRMED STATEMENT OF DANA S. HARDY

1. I am attorney in fact and authorized representative of Colgate Production, LLC, the Applicant herein.

2. I am familiar with the Notice Letter attached as **Exhibit C-1** and caused the Notice Letter, along with the Application in this case, to be sent to the parties set out in the chart attached as **Exhibit C-2**.

3. Exhibit C-2 also provides the date each Notice Letter was sent and the date each return was received.

4. Copies of the certified mail green cards and white slips are attached as Exhibit C-3 as supporting documentation for proof of mailing and the information provided on Exhibit C-2.

5. I also caused the Notice Letter attached as **Exhibit C-4**, along with the Application in this case, to be sent to the parties offsetting the non-standard spacing unit.

6. The chart attached as **Exhibit C-5** lists the parties who were sent the Notice Letter attached as Exhibit C-4.

7. Exhibit C-5 also provides the date each Notice Letter was sent and the date each return was received.

Copies of the certified mail green cards and white slips are attached as Exhibit C 6 as supporting documentation for proof of mailing and the information provided on Exhibit C-5.

9. Attached as **Exhibit C-7** are waivers of notice from the additional offset interests.

Colgate Production, LLC Case No. 23985 Exhibit C 10. On November 14, 2023, I caused a notice to be published to all interested parties in the Carlsbad Current Argus. An Affidavit of Publication from the Legal Clerk of the Carlsbad Current Argus, along with a copy of the notice publication, is attached as **Exhibit C-8**.

11. I understand this Self-Affirmed Statement will be used as written testimony in the subject cases. I affirm that my testimony above is true and correct and it made under penalty of perjury under the laws of the State of New Mexico. My testimony is made as of the date handwritten next to my signature below.

/s/ Dana S. Hardy Dana S. Hardy January 1, 2024 Date



HINKLE SHANOR LLP

ATTORNEYS AT LAW P.O. BOX 2068 SANTA FE, NEW MEXICO 87504 505-982-4554 (FAX) 505-982-8623

November 15, 2023

WRITER: Dana S. Hardy, Partner dhardy@hinklelawfirm.com

VIA CERTIFIED MAIL RETURN RECEIPT REQUESTED

TO ALL PARTIES ENTITLED TO NOTICE

Re: Case Nos. 23985 – 23986 – Applications of Colgate Production, LLC for Compulsory Pooling and Approval of Non-Standard Spacing Unit, Eddy County, New Mexico

To whom it may concern:

This letter is to advise you that the enclosed applications were filed with the New Mexico Oil Conservation Division. The hearing will be conducted on **December 7, 2023**, beginning at 8:15 a.m.

Hearings are currently conducted remotely. To participate in the electronic hearing, see the instructions posted on the OCD Hearings website: <u>https://www.emnrd.nm.gov/ocd/hearing-info/</u>. You are not required to attend this hearing, but as an owner of an interest that may be affected by this application, you may appear and present testimony. Failure to appear at that time and become a party of record will preclude you from challenging the matter at a later date.

Pursuant to Division Rule 19.15.4.13.B, a party who intends to present evidence at the hearing shall file a pre-hearing statement and serve copies on other parties, or the attorneys of parties who are represented by counsel, at least four business days in advance of a scheduled hearing, but in no event later than 5:00 p.m. Mountain Time, on the Thursday preceding the scheduled hearing The statement must be submitted the OCD E-Permitting date. through system (https://wwwapps.emnrd.nm.gov/ocd/ocdpermitting/) or via e-mail to ocd.hearings@emnrd.nm.gov and should include: the names of the parties and their attorneys, a concise statement of the case, the names of all witnesses the party will call to testify at the hearing, the approximate time the party will need to present its case, and identification of any procedural matters that are to be resolved prior to the hearing.

If you have any questions about this application, please contact Mason Maxwell, New Mexico Landman, Permian Resources – 432-400-0188, mason.maxwell@permianres.com.

Sincerely,

/s/ Dana S. Hardy Dana S. Hardy Colgate Production, LLC Case No. 23985 Exhibit C-1

Enclosure

PO BOX 10 ROSWELL, NEW MEXICO 88202 (575) 622-6510 FAX (575) 623-9332 7601 JEFFERSON ST NE · SUITE 180 ALBUQUERQUE, NEW MEXICO 87109 505-858-8320 (FAX) 505-858-8321 PO BOX 2068 SANTA FE, NEW MEXICO 87504 (505) 982-4554 FAX (505) 982-8623

STATE OF NEW MEXICO DEPARTMENT OF ENERGY, MINERALS AND NATURAL RESOURCES OIL CONSERVATION DIVISION

APPLICATIONS OF COLGATE PRODUCTION, LLC FOR COMPULSORY POOLING AND APPROVAL OF NON-STANDARD SPACING UNIT, EDDY COUNTY, NEW MEXICO.

CASE NOS. 23985 & 23986

NOTICE LETTER CHART

PARTY	NOTICE LETTER SENT	RETURN RECEIVED
Julia Ann Hightower Barnett	11/15/23	Per USPS Tracking
2502 Auburn Pl		(Last Checked 12/28/23):
Midland, TX 79705		
		12/14/23 – Item being
		returned to sender.
Julia Ann Hightower Barnett	11/15/23	11/27/23
905 Pine Ct		
Midland, TX 79705		
Big Three Energy Group, LLC	11/15/23	11/27/23
PO Box 429		
Roswell, NM 88202		
Bureau of Land Management	11/15/23	11/20/23
301 Dinosaur Trl		
Santa Fe, NM 87508		
COG Operating LLC	11/15/23	11/27/23
Attn: NM - OBO		
600 W. Illinois Ave.		
Midland, TX 79701		
Concho Oil & Gas LLC	11/15/23	12/01/23
Attn: NM - OBO		
600 W. Illinois Ave.		
Midland, TX 79701		
ConocoPhillips Company	11/15/23	11/29/23
Attn: NM - OBO		
600 W. Illinois Ave.		
Midland, TX 79701		
Ellipsis U.S. Onshore	11/15/23	Per USPS Tracking
3500 Maple Avenue, Suite 1080		(Last Checked 12/28/23):
Dallas, Texas 75219		
		11/20/23 – Delivery
		attempted.
Diane Farrell	11/15/23	12/20/23
19 McLennan Oak		
San Antonio, TX 78240		Return to sender.

Colgate Production, LLC Case No. 23985 Exhibit C-2

STATE OF NEW MEXICO DEPARTMENT OF ENERGY, MINERALS AND NATURAL RESOURCES OIL CONSERVATION DIVISION


APPLICATIONS OF COLGATE PRODUCTION, LLC FOR COMPULSORY POOLING AND APPROVAL OF NON-STANDARD SPACING UNIT, EDDY COUNTY, NEW MEXICO.

CASE NOS. 23985 & 23986


NOTICE LETTER CHART

William L. Farrell	11/15/23	11/21/23
1501 Calling CIR		_
Rockwall, TX 75087		
Occidental Permian LP	11/15/23	12/18/23
5 Greenwood Plaza, Suite 110		
Houston, TX 77046		Return to sender.
Osprey Oil & Gas LLC	11/15/23	Per USPS Tracking
707 N. Carrizo St.		(Last Checked 12/28/23):
Midland, TX 79701		
		11/18/23 – Delivered to
		individual at the address.
Parrothead Properties, LLC	11/15/23	11/27/23
PO Box 429		
Roswell, NM 88202		
Pitch Energy Corp	11/15/23	12/04/23
PO Box 304		
Artesia, NM 88210-1963		Return to sender.
Prospector, LLC	11/15/23	11/27/23
PO Box 429		
Roswell, NM 88202		
Rojo LLC	11/15/23	12/11/23
PO Box 429		
Roswell, NM 88202		Return to sender.
State Land Office	11/15/23	11/27/23
310 Old Santa Fe Trl		
Santa Fe, NM 87501		
XTO Holdings, LLC	11/15/23	11/27/23
22777 Springwoods Village Pkwy		
Spring, TX 77389-1425		
Xplor Resources, LLC	11/15/23	11/27/23
1104 North Shore Dr		
Carlsbad, NM 88220		
Zimmerman M Trust	11/15/23	12/04/23
15 E 15th St Ste 3300		
Tulsa, OK 74119-4001		Return to sender.

ረትፒት	CERTIFIED MAIL® RECEIPT
+	For delivery information, visit our website at www.usps.com [®] .
	OFFICIAL USE
1.1.89	Certified Mail Fee
0005	Extra Services & Fees (check box, add fee as appropriate) Return Receipt (hardcopy) Return Receipt (leadronic) Certified Mail Restricted Delivery Adult Signature Required Adult Signature Restricted Delivery
1670	Postage \$ \$ Total Postage and Fees
	Scont T
7022	Julia Ann Hightower Barnett 905 Pine Ct Midland, TX 79705 C 23985-86 Permian – Michelada



4154	CERTIFIED MAIL [®] RECEIPT
F	For delivery information, visit our website at www.usps.com [®] .
Г	OFFICIAL USE
1.1.49	Certified Mail Fee
2000	Extra Services & Fees (check box, add fee as appropriate)
1670	Adult Signature Restricted Delivery \$ Postage S Total Postage and Fees
7022	\$ Sent To Big Three Energy Group, LLC PO Box 429
	Roswell, NM 88202 23985-86 Pennian – Michelada PS Form 3800, April 2015 PSN 7530-02-000-9047 See Reverse for Instructions



Released to Imaging: 1/3/2024 3:54:51 PM


5
\sim
-
4
0
2
5
0
0.0
8
₽.

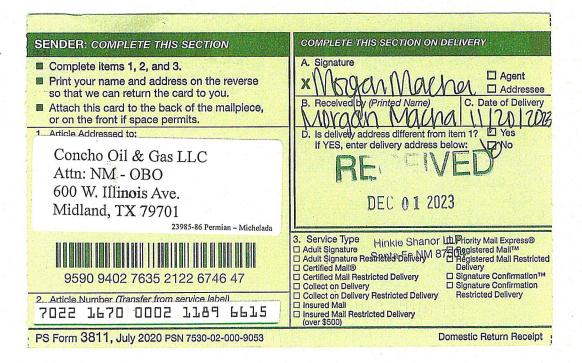
CERTIFIED MAI	
Domestic Mail Only	
For delivery information, visit	our website at <i>www.usps.com</i> [®] .
J OFFIC	IAL HISE
Certified Mail Fee	1 J The Brank
다 \$ 다 Extra Services & Fees (check box, add fee	
Return Receipt (hardcopy) \$	
Certified Mail Bestricted Delivery	Postmark
Adult Signature Required \$	
Postage	
Total Postage and Fees	
ru Sent.To	and the second sec
Bureau of Land Management	
Santa Fe, NM 87508	
23985-86 Permian –	
PS Form 3800, April 2015 PSN 7530-	02-000-9047 See Reverse for Instructions
SENDER: COMPLETE THIS SECTION	COMPLETE THIS SECTION ON DELIVERY
Complete items 1, 2, and 3.	A. Signature
 Print your name and address on the reverse 	
so that we can return the card to you.	Achausn Mi Kobwitts DAddressee
Attach this card to the back of the mailpiece,	B. Received by (Printed Name) C. Date of Delivery
or on the front if space permits.	
······································	D. Is delivery address different from item 1? Yes If YES, enter delivery address below: No
Dungen of I and I ar	
Bureau of Land Management	
301 Dinosaur Trl	
Santa Fe, NM 87508	NOV 2 0 2023
23985-86 Permian – Michelada	NOV 2 0 2023
	3. Service Type
	Adult Signature Hinkle Shanor LLD Registered Mail TM Adult Signature Restricted Delivery Certified Mail® Santa Fe NW 8750 Delivery Certified Mail® Control of the State o
9590 9402 7635 2122 6746 09	Certified Main Resultied Delivery
2. Article Number (Transfer from service label)	Collect on Delivery Signature Confirmation Collect on Delivery Restricted Delivery Signature Confirmation Restricted Delivery
7022 1670 0002 1189 6608	- control y recentery restricted belivery
	Insured Mail Insured Mail Insured Mail Restricted Delivery (over \$500)

2
-
4
0
53
0
00
8
2

For delivery information, visit our website at www.usps.com [®] .
OFFICIAL USE
Certified Mail Fee
Extra Services & Fees (check box, add fee as appropriate) Return Receipt (hardcopy)
Return Receipt (ladcopy) \$ Postmark
Certified Mail Restricted Delivery \$
Adult Signature Required \$
Adult Signature Restricted Delivery \$
Postage
S II II
Total Postage and Fees
S
Sont To
COG Operating LLC
S Attn: NM - OBO 600 W. Illinois Ave.
Midland, TX 79701

SENDER: COMPLETE THIS SECTION	COMPLETE THIS SECTION ON DELIVERY
 Complete items 1, 2, and 3. Print your name and address on the reverse so that we can return the card to you. Attach this card to the back of the mailpiece, or on the front if space permits. 1. Article Addressed to: COG Operating LLC Attn: NM - OBO 600 W. Himois Ave. Midland, TX 79701 	A. Signature X Agent A Agent A Addressee B) Received by (Printed Name) C. Date of Delivery C. Date of Delive
23985-86 Permian – Michelada	
9590 9402 7635 2122 6745 93 2. Article Number (Transfer from service label) 7022 1670 0002 1189 6622	Service Type Adult Signature Restricted Delivery Collect on Delivery Insured Mail Insured Mail Insured Mail Insured Mail Content Content Mail Content Mail Content Content Co
PS Form 3811, July 2020 PSN 7530-02-000-9053	Domestic Return Receipt





4079	For delivery information, visit our website at www.usps.com [®] .
11.69	OFFICIAL USE Certified Mail Fee \$ Extra Services & Fees (check box, add fee as appropriate)
1670 0002	Return Receipt (hardcopy) \$
7022 Jb	Sent To ConocoPhillips Company Attn: NM - OBO 600 W. Illinois Ave. Midland, TX 79701 1 23985-86 Pennian – Michelada



H H T T F	CERTIFIED MAIL® Domestic Mail Only	RECEIPT	
5	For delivery information, visit our	r website at <i>www.usps.com</i> ®.	a.
0 0002 1189 10000000000000000000000000000000000	Control Contro	ALUSE	
2052 167 2022 2023	stage tal Postage and Fees mit To William L. Farrell 1501 Calling CIR Rockwall, TX 75087 23985-86 Permian – Michela S Form 38000, April 2015 PSN 7530-02-000		
SENDER: COMPLET	TE THIS SECTION	COMPLETE THIS SECTION ON DEL	MERY
Complete items 1, 1 Print your name and so that we can retu	2, and 3. d address on the reverse irn the card to you. the back of the mailpiece, ace permits.	A. Signature X B. Received by (Printed Name) Comparison D. Is delivery address different from iter If YES, enter delivery address below	Agent Addressee C. Date of Delivery n 1? Yes v: No
1501 Calling (Rockwall, TX	CIR 75087	NOV 21 2023)
	23985-86 Permian – Michelada		
2 Article Number (Transfe 7022 1670 0	1002 1189 4116	Certified Mail Restricted Delivery Si Collect on Delivery Si	iority Mall Express® egistered Mail™ goistered Mail Restricted livery gnature Confirmation gnature Confirmation sstricted Delivery
PS Form 3811, July 20	020 PSN 7530-02-000-9053		stic Return Receipt

1	
\sim	
-	
4	
0	
5	
Se	
Pa	

For delivery informatio	n, visit our website at <i>www.usps.com</i> [®] .
Certified Mail Fee	VIAL USE
1 \$	
Extra Services & Fees (check bo)	x, add fee as appropriate)
Return Receipt (electronic)	\$Postmark
Certified Mall Restricted Delivery	SHere
Adult Signature Restricted Delive	ny \$
Postage	
\$ Total Postage and Fees	
total Postage and Pees	and an an an and a start of the
Sent To	and the second sec
Si Parrothead Properties, LL	C
Si Parrothead Properties, LL PO Box 429 Roswell, NM 88202	
10	Permian – Michelada
PS Form 3800, April 2015 PS	N 7530-02-000-9047 See Reverse for Instruction



ru 📕	CERTIFIED MAIL [®] R Domestic Mail Only	ECEIPT
-	For delivery information, visit our we	bsite at www.usps.com®
r	OFFICIA	LUSE
मि मि मि		
EX	tra Services & Fees (check box, add fee as appropri	tate)
꼬 누	Return Receipt (hardcopy) \$ Return Receipt (electronic) \$	- Contractor
	Certified Mail Restricted Delivery \$	Postmark
5 5	Adult Signature Required \$	Here
	Adult Signature Restricted Delivery \$	$=$ $1/2$, $1/\sqrt{2}$
	olugo	1 Suit 7 x
Tot	al Postage and Fees	0. 20
\$		N
		A CONTRACTOR
	Prospector, LLC PO Box 429	- in the second second
īč	Roswell, NM 88202	2.08
C	23985-86 Permian - Michelada	

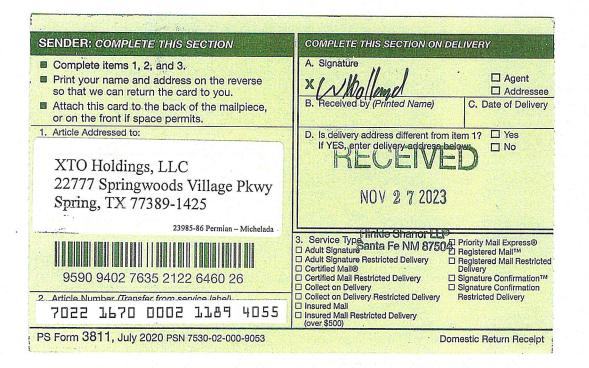


U.S. Postal Service [™] CERTIFIED MAIL [®]	BECEIPT
Domestic Mail Only	
For delivery information, visit our	website at www.usps.com®.
r OFFICI	AL USE
다 Certified Mail Fee	A CONTRACT VIEW STATE
다 등 Extra Services & Fees (check box, add fee as app) 다 다 문eturn Receipt (hardcopy) \$	ropriate)
Return Receipt (electronic) S	Postmark
Adult Signature Required \$	Here
Adult Signature Restricted Delivery \$	
다. - 말 Total Postage and Fees	
\$	
CU SF State Land Office	- US - I
Santa Fe Trl Santa Fe, NM 87501	Section and a section of the section
Ci 23985-86 Permian – Michela	
PS Form 3800, April 2015 PSN 7530-02-000-9	047 See Reverse for Instructions
SENDER: COMPLETE THIS SECTION	COMPLETE THIS SECTION ON DELIVERY
Complete Items 1, 2, and 3.	A. Signature
Print your name and address on the reverse so that we can return the card to you.	Addressee
Attach this card to the back of the mailpiece,	B. Received by (Printed Name) C. Date of Delivery BIL/20/23
or on the front if space permits.	D Is delivery address different from item 1?
1_AIICH AUUESSEU.U.	If YES, enter delivery address below:
State Land Office	RECEIVED
310 Old Santa Fe Trl	and the second second second
Santa Fe, NM 87501	NOV 27 2023
23985-86 Permian – Michelada	
	3. Service Type Hinkle Shanor LLP Priority Mall Express® Adult Signature Santa For Market Registered Mail [™] Adult Signature Restricted Bell Registered Mail Restricted
	□ Addit Signature Restricted Delivery □ Delivery □ Delivery □ Delivery □ Signature Confirmation™
9590 9402 7635 2122 6460 71	Collect on Delivery Signature Confirmation Collect on Delivery Signature Confirmation Restricted Delivery
7022 1670 0002 1189 4048	Insured Mail Insured Mail Restricted Delivery (over \$500)
PS Form 3811, July 2020 PSN 7530-02-000-9053	Domestic Return Receipt

Page 59 of 125

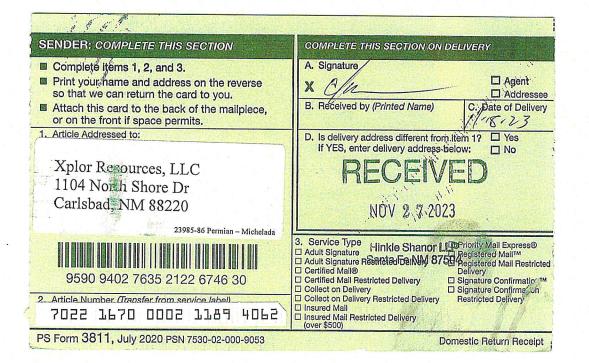
Released to Imaging: 1/3/2024 3:54:51 PM

55	U.S. Postal Service [™] CERTIFIED MAIL [®] RECEIPT Domestic Mail Only
ЦЦ	For delivery information, visit our website at www.usps.com [®] .
11.89	OFFICIAL USE
0002 J	S Extra Services & Fees (check box, add fee as appropriate) Return Receipt (hardcopy)
1670	\$
F	Total Postage and Fees
7022	\$ Sf XTO Holdings, LLC
2	Si 22777 Springwoods Village Pkwy Spring, TX 77389-1425 C 23985-86 Permian – Michelada
	PS Form 3800 April 2015 PSN 7530.02-000-9047 See Reverse for Instructions



Released to Imaging: 1/3/2024 3:54:51 PM

	Domestic Mail Only For delivery information, visit our website	at www.usps.com®
	OFFICIAL	USE
רסדיד שחחח חופי	Certified Mail Fee	Postmark Here
	\$ Sr Xplor Resources, LLC 5 1104 North Shore Dr Carlsbad, NM 88220 C 23985-86 Permian – Mickelada	



THEY BOWES

15 2023


0

ZIP 87501 02 7H

Certified Mail Fee	ropriate) Postmark Here
Postage Total Postage and Fees Scott 70 Pitch Energy Corp PO Box 304 Artesia, NM 88210-1963	
Artesia, NM 88210-1963 C 23985-86 Permian – Michel PS Form 3800, April 2015 PSN 7530-02-000	

7022 1670 0002 1189 4017

HINKLE SHANOR LLP ATTORNEYS AT LAW POST OFFICE BOX 2068 SANTA FE, NEW MEXICO 87504



FIRST-CI

3966	CERTIFIED MAIL [®] RECEIPT Domestic Mail Only For delivery information, visit our website at www.usps.com [®] .		
m	For delivery information, visit our website	e at www.usps.com*.	
11.8J	OFFICIAL Certified Mail Fee	USE	
F	¢		
F	Extra Services & Fees (check box, add fee as appropriate)		
	Return Receipt (hardcopy) \$		
	Return Receipt (electronic) \$	Postmark	
2000	Certified Mall Restricted Delivery \$	Here	
	Adult Signature Required \$		
_	Adult Signature Restricted Delivery \$	15.	
2	Postage	6075	
1670	\$	and the second se	
F	Total Postage and Fees	The second second second second	
-	\$	~	
7022	Sent To		
	S Zimmerman M Trust		
5	15 E 15th St Ste 3300		
	C Tulsa, OK 74119-4001 23985-86 Permian – Michelada		
	PS Form 3800, April 2015 PSN 7530-02-000-9047	See Reverse for Instructions	



0	
-	
4	
0	
-	
Ó	
6	
0.0	
8	
2	

5

7506	U.S. Postal Service [™] CERTIFIED MAIL [®] RECEIPT Domestic Mail Only
52	For delivery information, visit our website at www.usps.com®.
	OFFICIAL USE
1189	Certified Mail Fee
7	\$
	Extra Services & Fees (check box, add fee as appropriate) Beturn Receipt (hardcopy)
2000	Beturn Receipt (electronic) \$ Postmark
	Certified Mail Restricted Delivery \$ Here
	Adult Signature Required Adult Signature Restricted Delivery
_	Postage
2	\$
1670	Total Postage and Fees
F	\$
п	S
702	Julia Ann Hightower Barnett
2	Midland, TX 79705
	Z 23985-86 Permian – Michelada
	PS Form 3800, April 2015 PSN 7530-02-000-9047 See Reverse for Instructions

USPS Tracking[®]

Tracking Number:

Remove X

70221670000211897506

Copy Add to Informed Delivery (https://informeddelivery.usps.com/)

Latest Update

This is a reminder to arrange for redelivery of your item or your item will be returned to sender.

Get More Out of USPS Tracking:

USPS Tracking Plus[®]

Delivery Attempt Reminder to Schedule Redelivery of your item November 23, 2023

Notice Left (No Authorized Recipient Available) MIDLAND, TX 79705 November 18, 2023, 2:38 pm

Arrived at USPS Regional Facility

MIDLAND TX DISTRIBUTION CENTER November 17, 2023, 5:06 pm

Departed USPS Facility

ALBUQUERQUE, NM 87101 November 16, 2023, 8:05 am

Arrived at USPS Facility

ALBUQUERQUE, NM 87101 November 15, 2023, 10:35 pm

Hide Tracking History

What Do USPS Tracking Statuses Mean? (https://faq.usps.com/s/article/Where-is-my-package)

\checkmark
\checkmark
\checkmark

Need More Help?

Contact USPS Tracking support for further assistance.

FAQs

.

4086	U.S. Postal Service [™] CERTIFIED MAIL [®] RECEIPT Domestic Mail Only For delivery information, visit our website at www.usps.com [®] .
1.1.8.9	OFFICIAL USE Certified Mail Fee
2000	Extra Services & Fees (check box, add fee as appropriate) Return Receipt (hardcopy) Return Receipt (leatronic) Certified Mail Restricted Delivery Adult Signature Required Adult Signature Restricted Delivery \$
1670	Postage \$ Total Postage and Fees \$
2022	Ellipsis U.S. Onshore 3500 Maple Avenue, Suite 1080 Dallas, Texas 75219 23985-86 Permian – Michelada PS.Form 3800, April 2015 PSN 7530-02-000-9047. See Reverse for Instructions

USPS Tracking[®]

Tracking Number:

Remove X

70221670000211894086

Сору

Add to Informed Delivery (https://informeddelivery.usps.com/)

Latest Update

We were unable to deliver your package at 5:03 pm on November 20, 2023 in DALLAS, TX 75219 because the business was closed. We will redeliver on the next business day. No action needed.

Get More Out of USPS Tracking:

USPS Tracking Plus[®]

Delivery Attempt

Redelivery Scheduled for Next Business Day

DALLAS, TX 75219 November 20, 2023, 5:03 pm

Redelivery Scheduled for Next Business Day

DALLAS, TX 75219 November 20, 2023, 4:27 pm

In Transit to Next Facility November 19, 2023

Departed USPS Regional Facility

DALLAS TX DISTRIBUTION CENTER November 18, 2023, 5:06 am

Arrived at USPS Regional Facility

DALLAS TX DISTRIBUTION CENTER November 17, 2023, 9:27 am

Departed USPS Facility

ALBUQUERQUE, NM 87101

November 16, 2023, 8:05 am

Arrived at USPS Facility ALBUQUERQUE, NM 87101 November 15, 2023, 10:35 pm

Hide Tracking History

What Do USPS Tracking Statuses Mean? (https://faq.usps.com/s/article/Where-is-my-package)

Text & Email Updates	\sim
USPS Tracking Plus®	\checkmark
Product Information	\checkmark
See Less 🔨	
Frack Another Package	
Enter tracking or barcode numbers	

Need More Help?

Contact USPS Tracking support for further assistance.

FAQs

.

- C -
0
-
4
6
2
0
00
8

ELOH	U.S. Postal Service [™] CERTIFIED MAIL [®] RECEIPT Domestic Mail Only For delivery information, visit our website at www.usps.com [®] .
Poli 11.89	OFFICIALUSE Certified Mail Fee \$ Extra Services & Fees (check box, add fee as appropriate) Return Receipt (nardcopy) \$ Return Receipt (electronic) Certified Mail Restricted Delivery Cartified Mail Restricted Delivery Cartified Mail Restricted Delivery
5	Adult Signature Restricted Delivery \$ Postage \$ Total Postage and Fees
2022	S T T Diane Farrell Diane Farrell Di McLennan Oak San Antonio, TX 78240 C Z3985-86 Pernian – Mielelada PS Form 3800, April 2015 PSN 7530-02-000-9047 See Reverse for Instructions

USPS Tracking[®]

Remove \times

Tracking Number:

70221670000211894093

Сору

Add to Informed Delivery (https://informeddelivery.usps.com/)

Latest Update

The customer has requested that the Postal Service redeliver this item on December 1, 2023 in SAN ANTONIO, TX 78240.

Get More Out of USPS Tracking:

USPS Tracking Plus[®]

Processing at Destination Redelivery Scheduled

SAN ANTONIO, TX 78240 November 28, 2023

Reminder to Schedule Redelivery of your item November 23, 2023

Notice Left (No Authorized Recipient Available)

SAN ANTONIO, TX 78240 November 18, 2023, 12:42 pm

Arrived at USPS Regional Facility

SAN ANTONIO TX DISTRIBUTION CENTER November 17, 2023, 10:44 am

Departed USPS Facility

ALBUQUERQUE, NM 87101 November 16, 2023, 8:05 am

Arrived at USPS Facility

ALBUQUERQUE, NM 87101 November 15, 2023, 10:35 pm

Hide Tracking History

What Do USPS Tracking Statuses Mean? (https://faq.usps.com/s/article/Where-is-my-package)

Text & Email Updates	\checkmark		
USPS Tracking Plus®	\checkmark		
Product Information	\checkmark		
See Less 🔨			
Track Another Package			
Enter tracking or barcode numbers			

Need More Help?

Contact USPS Tracking support for further assistance.

FAQs

.

41.09	U.S. Postal Service [™] CERTIFIED MAIL [®] RECEIPT Domestic Mail Only					
1	For delivery information, visit our website at www.usps.com [®] .					
11.69	OFFICIAL USE					
리	Certified Mail Fee					
F-1	\$					
1,670 0002	Extra Services & Fees (check box, add fee as appropriate) Return Receipt (intercorp) Return Receipt (intercornic) Certified Mail Restricted Delivery Adult Signature Required Adult Signature Restricted Delivery S Total Postage and Fees					
	e service state and an a service state of the servi					
2202	Sent To Sent To Si Sceenwood Plaza, Suite 110 Houston, TX 77046 Ci 23985-86 Pennian - Michelada PS Form 3800, April 2015 PSN 7530-02-000-9047 See Reverse for Instructions					

Tracking Number:

Remove X

70221670000211894109

Сору

Add to Informed Delivery (https://informeddelivery.usps.com/)

Latest Update

We could not access the delivery location to deliver your package at 4:24 pm on November 20, 2023 in HOUSTON, TX 77011. We will redeliver on the next delivery day. No action needed.

Get More Out of USPS Tracking:

USPS Tracking Plus[®]

Alert

No Access to Delivery Location

HOUSTON, TX 77011 November 20, 2023, 4:24 pm

Arrived at USPS Regional Facility

NORTH HOUSTON TX DISTRIBUTION CENTER November 18, 2023, 4:09 pm

In Transit to Next Facility

November 17, 2023

Departed USPS Facility

ALBUQUERQUE, NM 87101 November 16, 2023, 8:05 am

Arrived at USPS Facility

ALBUQUERQUE, NM 87101 November 15, 2023, 10:35 pm Hide Tracking History

What Do USPS Tracking Statuses Mean? (https://faq.usps.com/s/article/Where-is-my-package)

Text & Email Updates	\sim
USPS Tracking Plus®	\checkmark
Product Information	\checkmark

See Less ∧

Track Another Package

Enter tracking or barcode numbers

Need More Help?

Contact USPS Tracking support for further assistance.

FAQs

U.S. Postal Service [™] CERTIFIED MAIL [®] RECEIPT Domestic Mail Only				
For delivery information, visit our website at www.usps.com [®] ,				
Certified Mail Fee				
Extra Services & Fees (check box, add fee as appropriate) Return Receipt (fleardcopy) Certified Mail Restricted Delivery Adult Signature Required Adult Signature Restricted Delivery \$				
S Total Postage and Fees				
\$ Sant To				
S Osprey Oil & Gas LLC 707 N. Carrizo St. Midland, TX 79701 C 23985-86 Permian – Michelada				

Remove X

70221670000211894130

Сору

Tracking Number:

Add to Informed Delivery (https://informeddelivery.usps.com/)

Latest Update

Your item was delivered to an individual at the address at 9:07 am on November 18, 2023 in MIDLAND, TX 79701.

Get More Out of USPS Tracking:

USPS Tracking Plus[®]

Delivered Delivered, Left with Individual MIDLAND, TX 79701

November 18, 2023, 9:07 am

Arrived at USPS Regional Facility MIDLAND TX DISTRIBUTION CENTER November 17, 2023, 5:05 pm

Departed USPS Facility

ALBUQUERQUE, NM 87101 November 16, 2023, 8:05 am

Arrived at USPS Facility

ALBUQUERQUE, NM 87101 November 15, 2023, 10:35 pm

Hide Tracking History

What Do USPS Tracking Statuses Mean? (https://faq.usps.com/s/article/Where-is-my-package)

Text & Email Updates	\checkmark
USPS Tracking Plus®	\checkmark
Product Information	\checkmark
See Less 🔨	
Track Another Package	

Enter tracking or barcode numbers

Need More Help?

Contact USPS Tracking support for further assistance.

FAQs

щ1 ПП	U.S. Postal Service [™] CERTIFIED MAIL [®] RECEIPT Domestic Mail Only
	For delivery information, visit our website at www.usps.com%.
Г	OFFICIAL USE
118	Certified Mall Fee
1670 0002 J	Extra Services & Fees (check box, add fee as appropriate)
	\$ Sont To
2	S Rojo LLC PO Box 429

Page 79 of 125

Tracking Number:

Remove X

70221670000211894031

Сору

Add to Informed Delivery (https://informeddelivery.usps.com/)

Latest Update

Your package is moving within the USPS network and is on track to be delivered to its final destination. It is currently in transit to the next facility.

Get More Out of USPS Tracking:

USPS Tracking Plus[®]

Moving Through Network In Transit to Next Facility

December 1, 2023

Arrived at USPS Regional Facility

COPPELL TX DISTRIBUTION CENTER November 27, 2023, 5:33 pm

Addressee Unknown

ROSWELL, NM 88201 November 20, 2023, 11:23 am

Departed USPS Regional Facility

LUBBOCK TX DISTRIBUTION CENTER November 18, 2023, 5:50 am

Arrived at USPS Regional Facility

LUBBOCK TX DISTRIBUTION CENTER November 17, 2023, 7:55 am

Departed USPS Facility

ALBUQUERQUE, NM 87101 November 16, 2023, 8:05 am

Arrived at USPS Facility ALBUQUERQUE, NM 87101 November 15, 2023, 10:35 pm

Hide Tracking History

What Do USPS Tracking Statuses Mean? (https://faq.usps.com/s/article/Where-is-my-package)

Text & Email Updates	\checkmark
USPS Tracking Plus®	\checkmark
Product Information	\checkmark
See Less 🔨	
Track Another Package	
Enter tracking or barcode numbers	

Need More Help?

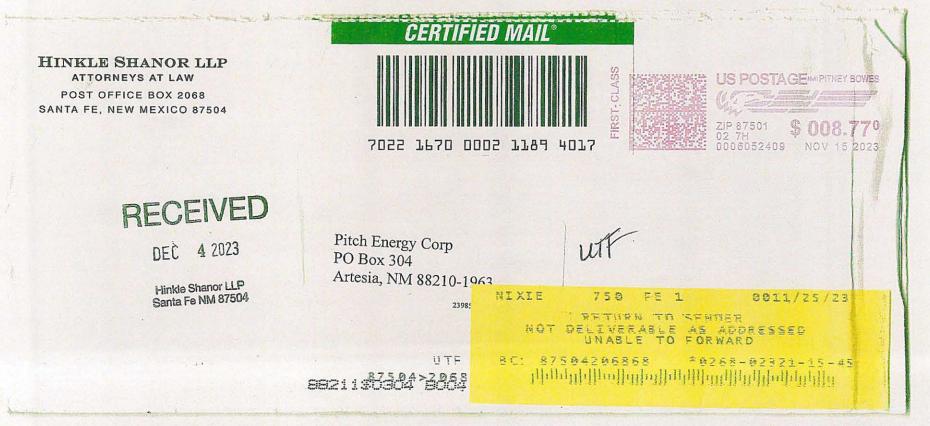
Contact USPS Tracking support for further assistance.

FAQs

Page 82 of 125



Domestic Mail Only					
ACCIPIAL	u sps.com [®] . USE				
Certified Mail Fee					
Image: Control of the control of th	Postmark Here				
Postage S Total Postage and Fees					
Pitch Energy Corp P D Box 304 Artesia, NM 88210-1963 C 23985-86 Permian – Michelada					
PS Form 3800, April 2015 PSN 7530-02-000-9047	See Reverse for Instructions				





CERTIFIED MAIL® RECEIPT 3966 Domestic Mail Only For delivery information, visit our website at www.usps.com®. 1189 Certified Mail Fee Extra Services & Fees (check box, add fee as appropriate) Return Receipt (hardcopy) 2000 Return Receipt (electronic) Postmark Certified Mall Restricted Delivery Here Adult Signature Required Adult Signature Restricted Delivery \$ Postage 5 71 **Total Postage and Fees** п п Sent To 20 Zimmerman M Trust Š 15 E 15th St Ste 3300 Tulsa, OK 74119-4001 23985-86 Permian - Michelada PS Form 3800, April 2015 PSN 7530-02-000-9047 See Reverse for Instructions

Page 85 of 125



e.		U.S. Postal Service [™] CERTIFIED MAIL [®] RECEIPT Domestic Mail Only
	U T	For delivery information, visit our website at www.usps.com*.
		Certified Mail Fee Certified Mail Fee Return Receipt (hardcopy) Return Receipt (electronic) Certified Mail Restricted Delivery Adult Signature Required Adult Signature Restricted Delivery
	חר זו בבתר חר זו	Image: Total Postage and Fees Image: State St

PS Form 3800, April 2015 PSN 7530-02-000-9047 See Reverse for Instructions

FAQs >

Tracking Number:

Remove X

70221670000211897506

Сору

Add to Informed Delivery (https://informeddelivery.usps.com/)

Latest Update

Your item could not be delivered on December 14, 2023 at 1:56 pm in MIDLAND, TX 79705. It was held for the required number of days and is being returned to the sender.

Get More Out of USPS Tracking:

USPS Tracking Plus[®]

Alert

Unclaimed/Being Returned to Sender

MIDLAND, TX 79705 December 14, 2023, 1:56 pm

Reminder to Schedule Redelivery of your item

November 23, 2023

Notice Left (No Authorized Recipient Available)

MIDLAND, TX 79705 November 18, 2023, 2:38 pm

Arrived at USPS Regional Facility

MIDLAND TX DISTRIBUTION CENTER November 17, 2023, 5:06 pm

Departed USPS Facility

ALBUQUERQUE, NM 87101 November 16, 2023, 8:05 am

Arrived at USPS Facility ALBUQUERQUE, NM 87101

November 15, 2023, 10:35 pm

Hide Tracking History

What Do USPS Tracking Statuses Mean? (https://faq.usps.com/s/article/Where-is-my-package)

Text & Email Updates	\checkmark
USPS Tracking Plus®	\checkmark
Product Information	\checkmark
See Less 🔨	
Track Another Package	
Enter tracking or barcode numbers	

Need More Help?

Contact USPS Tracking support for further assistance.

FAQs

Deserved	1	OCD.	1/2/20	21 2.	50.20	DM
Received	UY	UUD	1/3/40	24 2	0.20	E IVI

4086	U.S. Postal Service [™] CERTIFIED MAIL [®] RECEIPT Domestic Mail Only				
1	For delivery information, visit our website at www.usps.com®.				
LLBJ	OFFICIAL USE				
2000					
1670	Postage				
7022	Ellipsis U.S. Onshore 3500 Maple Avenue, Suite 1080 Dallas, Texas 75219 Z 23985-86 Permian – Michelada				
	PS Form 3800, April 2015 PSN 7530-02-000-9047 See Reverse for Instructions				

Tracking Number:

Remove X

70221670000211894086

Сору

Add to Informed Delivery (https://informeddelivery.usps.com/)

Latest Update

We were unable to deliver your package at 5:03 pm on November 20, 2023 in DALLAS, TX 75219 because the business was closed. We will redeliver on the next business day. No action needed.

Get More Out of USPS Tracking:

USPS Tracking Plus[®]

Delivery Attempt

Redelivery Scheduled for Next Business Day

DALLAS, TX 75219 November 20, 2023, 5:03 pm

Redelivery Scheduled for Next Business Day

DALLAS, TX 75219 November 20, 2023, 4:27 pm

In Transit to Next Facility November 19, 2023

Departed USPS Regional Facility

DALLAS TX DISTRIBUTION CENTER November 18, 2023, 5:06 am

Arrived at USPS Regional Facility

DALLAS TX DISTRIBUTION CENTER November 17, 2023, 9:27 am

Departed USPS Facility

ALBUQUERQUE, NM 87101

November 16, 2023, 8:05 am

Arrived at USPS Facility ALBUQUERQUE, NM 87101 November 15, 2023, 10:35 pm

Hide Tracking History

What Do USPS Tracking Statuses Mean? (https://faq.usps.com/s/article/Where-is-my-package)

Text & Email Updates	\checkmark
USPS Tracking Plus®	\checkmark
Product Information	\sim
See Less 🔨	
rack Another Package	
Enter tracking or barcode numbers	

Need More Help?

Contact USPS Tracking support for further assistance.

FAQs

1730 H	U.S. Postal Service [™] CERTIFIED MAIL [®] RECEIPT Domestic Mail Only			
H_	For delivery information, visit our website at www.usps.com®.			
1189	OFFICIAL Certified Mail Fee	USE		
	\$ Extra Services & Fees (check box, add fee as appropriate)			
2000		Postmark Here		
1670	Postage			
	Total Postage and Fees \$ Sant To	Ser 1		
7022	Sant. 70 S Osprey Oil & Gas LLC 707 N. Carrizo St. Midland, TX 79701 Z 23985-86 Permian – Michelada			
	PS Form 3800, April 2015 PSN 7530-02-000-9047	See Reverse for Instructions		

Remove X

70221670000211894130

Сору

Tracking Number:

Add to Informed Delivery (https://informeddelivery.usps.com/)

Latest Update

Your item was delivered to an individual at the address at 9:07 am on November 18, 2023 in MIDLAND, TX 79701.

Get More Out of USPS Tracking:

USPS Tracking Plus[®]

Delivered Delivered, Left with Individual MIDLAND, TX 79701

November 18, 2023, 9:07 am

Arrived at USPS Regional Facility MIDLAND TX DISTRIBUTION CENTER November 17, 2023, 5:05 pm

Departed USPS Facility

ALBUQUERQUE, NM 87101 November 16, 2023, 8:05 am

Arrived at USPS Facility

ALBUQUERQUE, NM 87101 November 15, 2023, 10:35 pm

Hide Tracking History

What Do USPS Tracking Statuses Mean? (https://faq.usps.com/s/article/Where-is-my-package)

\checkmark
\checkmark
\checkmark

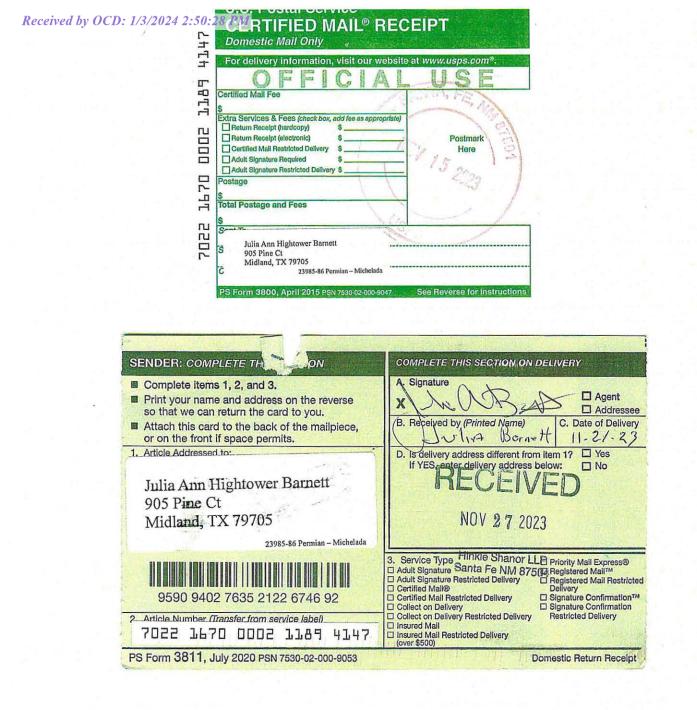
Track Another Package

Enter tracking or barcode numbers

Need More Help?

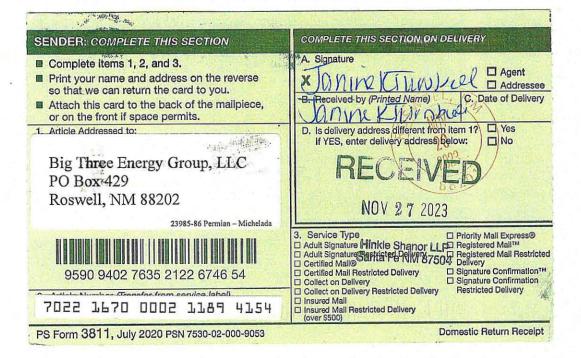
Contact USPS Tracking support for further assistance.

FAQs



Page 95 of 125



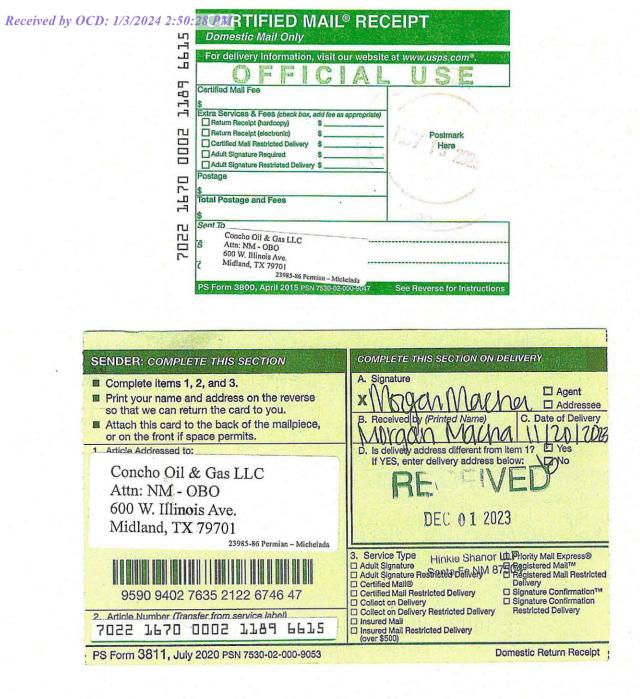


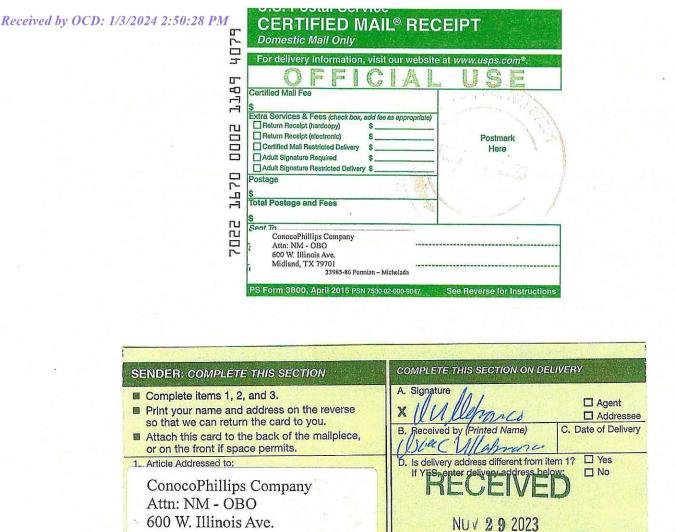


Received by OCD: 1/3/2024 2:50:28 PM	CENTIFIED WAIL	RECEIPT	
8099 607. 2000 0291 2202	Certified Mail Fee S Extra Services & Fees (check box, add fee as Return Receipt (hardcopy) Return Receipt (electronic) Cortified Mail Restricted Delivery Adult Signature Restricted Delivery S Total Postage S Sent To.	ar website at www.usps.com [®] .	
so that we can re Attach this card to or on the front if s 1. Article Addressed to Bureau of La 301 Dinosau Santa Fe, NN 9590 9402 2. Article Number (Trat 7022 1670	, 2, and 3. and address on the reverse turn the card to you. o the back of the mailplece, space permits. o: and Management r Trl M 87508 23985-86 Permian - Michelada	COMPLETE THIS SECTION ON DEL A. Signature X. Shaw Milelwidt B. Received by (Printed Name) D. Is delivery address different from ite If YES, enter delivery address belo RECEIVE NOV 2 0 2023 3. Service Type Adult Signature Hinkle Shanor LLD Adult Signature Hinkle Shanor LLD Adult Signature Hinkle Shanor LLD Certified Malle Santa Fe NW 87504 Certified Malle Santa Fe NW 87504 Collect on Delivery Collect on Delivery Restricted Delivery Collect on Delivery Restricted Delivery Insured Mall Insured Mall	Agent Addressee C. Date of Delivery m 1? Yes W: No

Received by OCD: 1/3/2024 2:50:28 PM	U.S. Postal Service	
1	CERTIFIED MAIL [®] REC Domestic Mail Only	EIPT
ם ה ב ב	For delivery information, visit our website	e at www.usps.com®.
_	OFFICIAL Certified Mail Fee	USE
8 7 7	\$ Extra Services & Fees (check box, add fee as appropriate)	12/
200		Postmark Here
	Postage \$	1
고 구	Total Postage and Fees \$	1
2 2 2 2 2 2	Sent Ta COG Operating LLC S Attn: NM - OBO 600 W. Illinois Ave. Midland, TX 79701 23985-86 Permian – Mickelada	
	PS Form 3800, April 2015 PSN 7530-02-000-9047	See Reverse for Instructions

SENDER: COMPLETE THIS SECTION	COMPLETE THIS SECTION ON DELIVERY
 Complete items 1, 2, and 3. Print your name and address on the reverse so that we can return the card to you. Attach this card to the back of the mailpiece, or on the front if space permits. 	A. Signature
1. Article Addressed to:	D. Is delivery address different from item 1? Ses If YES, enter delivery address below: No
COG Operating LLC Attn: NM - OBO	RECEIVED
600 W. Hlinois Ave.	
Midland, TX 79701	NO / 2 7 2023
23985-86 Permian – Michelada	3. Service Type
9590 9402 7635 2122 6745 93	Service Type Adult Signature Hinkle Shanor L Prority Mail Express® Adult Signature Restricted PeliveM 8750 Agistered Mail [™] Certified Mail® Certified Mail® Restricted Delivery Collect on Delivery Restricted Delivery Collect on Delivery Restricted Delivery
2. Article Number (Transfer from service label) 7022 1670 0002 1189 6622	□ Insured Mail □ Insured Mail Restricted Delivery (over \$500)
PS Form 3811, July 2020 PSN 7530-02-000-9053	Domestic Return Receipt





23985-86 Permian - Michelada

Service Type tinkie Shanor LLP
 Adult Signature Restricted Delivery
 Certified Mail®
 Certified Mail® Restricted Delivery
 Certified Mail® Restricted Delivery

Certified Mail Restricted Delivery
 Collect on Delivery
 Collect on Delivery
 Collect on Delivery Restricted Delivery

Insured Mall
 Insured Mall Restricted Delivery (over \$500)

Registered Mail Restricted Delivery
 Signature ConfirmationTM

Signature Confirmation Restricted Delivery

Domestic Return Receipt

Midland, TX 79701

9590 9402 7635 2122 6460 40

7022 1670 0002 1189 4079


PS Form 3811, July 2020 PSN 7530-02-000-9053

2. Article Number (Transfer from service Jabel)

Received by OCD: 1/3/2024 2:50:28 PM	U.S. Postal Service [™] CERTIFIED MAIL [®] RECEIPT Domestic Mail Only
TH 68TT 2000 029T 2202	For delivery information, visit our website at www.usps.com*. O F I C I A L U S E Certified Mail Fee \$ Certified Mail Fee \$ Baturn Recelpt (hardcopy) \$ \$ Baturn Recelpt (hardcopy) \$ \$ Baturn Recelpt (dectronic) \$ \$ Certified Mail Restricted Delivery \$ \$ Adult Signature Required \$ \$ Adult Signature Restricted Delivery \$ \$ Total Postage and Fees \$ Sent To. \$ William L. Farrell 1501 Calling CIR 23985-86 Permian – Michelada
	PS Form 3800, April 2015 PSN 7530-02-000-9047 See Reverse for Instructions



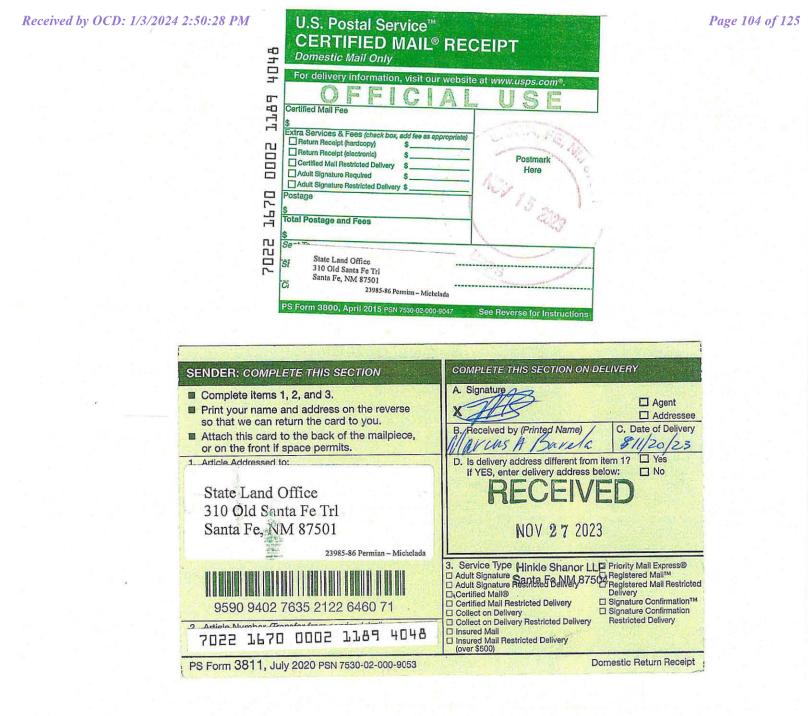
Received by OCD: 1/3/2024 2:50:28 PM 민리	U.S. Postal Service [™] CERTIFIED MAIL [®] RECEIPT Domestic Mail Only For delivery information, visit our website at www.usps.com [®]
Η 6811 2000	Certified Mail Fee S Extra Services & Fees (check box, add fee as appropriate) Return Receipt (indcopy) Certified Mail Restricted Delivery Certified Mail Restricted Delivery Adult Signature Required S
025 J670	Adult Signature Restricted Delivery \$ Postage Total Postage and Fees Sent To Parrothead Properties, LLC
С-	PO Box 429 Roswell, NM 88202 Ci 23985-86 Permian – Michelada PS Form 3800, April 2015 PSN 7590-02-000-9047 See Reverse for Instructions



Received by OCD: 1/3/2024 2:50:28 PM

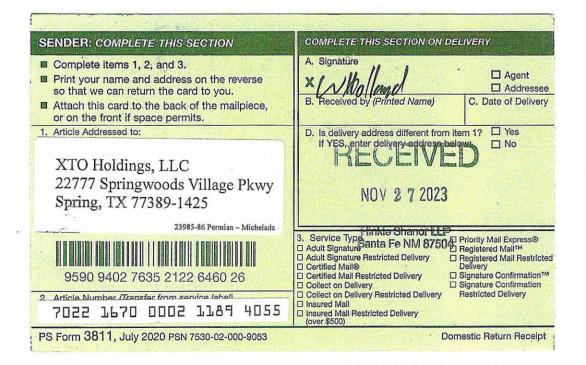
4024	CERTIFIED MAIL® REC		
	For delivery information, visit our website	at www.usps.com®.	
	AFFICIAL		
П		Call Made	
19	Certified Mail Fee		
LLBJ	\$ Extra Services & Fees (check box, add fee as appropriate)	and the second s	
	Return Receipt (hardcopy) \$	and the second second	
	Return Receipt (electronic) \$	Postmark Here	
2000	Certified Mail Restricted Delivery \$	FIBIO (
	Adult Signature Restricted Delivery \$	134	
Adult Signature Restricted Delivery \$ Postage \$ Total Postage and Fees			
L.I.	\$	1 3 m	
F	Total Postage and Fees	SQ2	
	\$		
Ē	Prospector, LLC		
7022	S PO Box 429	200	
1-	Roswell, NM 88202 23985-86 Permian – Michelada		
	C 25983-86 Perman - Michenia		
	PS Form 3800, April 2015 PSN 7530-02-000-9047	See Reverse for Instructions.	





Received by OCD: 1/3/2024 2:50:28 PM

4055	U.S. Postal Service [™] CERTIFIED MAIL [®] RECEIPT Domestic Mail Only
H	For delivery information, visit our website at www.usps.com [®] .
LLA9	Certified Mail Fee \$ Extra Services & Fees (check box, add fee as appropriate) Return Receipt (hardcopy) \$
3,670 0002	Return Receipt (electronic) Postmark Certified Mail Restricted Delivery Adult Signature Required Adult Signature Restricted Delivery \$ Postage \$
7022 1	Total Postage and Fees Ser XTO Holdings, LLC Si 22777 Springwoods Village Pkwy Spring, TX 77389-1425 C 23985-86 Permian – Michelada PS Form 3800, April 2015 PSN 7530-02-000-9047 See Reverse for instructions



Received	bv	OCD:	1/3/2024	2:50:28	PM-
neccorca	Uy.	UCD.	LIJIMUMT	M •00• M 0	A 17A

For delivery information, visit our website	at www.usps.com®.
OFFICIAL	USE
ertified Mail Fee	
xtra Services & Fees (check box, add fee as appropriate) Return Receipt (hardcopy) Return Receipt (electronic) Certified Mail Restricted Delivery Adult Signature Required Adult Signature Restricted Delivery S Tostage	Postmark Here
otal Postage and Fees	3
3r-*	
Xplor Resources, LLC	
	Return Receipt (hardcopy) \$

is all	·特别的主义。	
SENDER: COMPLETE THIS SECTION	COMPLETE THIS SECTION ON DELIVERY	
 Complete items 1, 2, and 3. Print your name and address on the reverse so that we can return the card to you. Attach this card to the back of the mailpiece, or on the front if space permits. 	A. Signature X. C. Date of Delivery B. Received by (Printed Name) C. Date of Delivery 1.18-2.3	
1. Article Addressed to: Xplor Resources, LLC 1104 North Shore Dr Carlsbad, NM 88220 23985-86 Permian - Michelada	D. Is delivery address different from item 1? Yes If YES, enter delivery address below: No RECEIVED NOV 2 7 2023	
9590 9402 7635 2122 6746 30 2. Article Number (Transfer from service label) 7022 1670 0002 1189 4062	3. Service Type Adult Signature Restricted Delivery Certified Mail Restricted Delivery Collect on Delivery Restricted Delivery Collect on Delivery Signature Confirmation Collect on Delivery Restricted Delivery Collect Stool	
PS Form 3811, July 2020 PSN 7530-02-000-9053	Domestic Return Receipt	



HINKLE SHANOR LLP

ATTORNEYS AT LAW P.O. BOX 2068 SANTA FE, NEW MEXICO 87504 505-982-4554 (FAX) 505-982-8623

December 8, 2023

WRITER: Dana S. Hardy, Partner dhardy@hinklelawfirm.com

<u>VIA CERTIFIED MAIL</u> <u>RETURN RECEIPT REQUESTED</u>

TO ALL PARTIES ENTITLED TO NOTICE

Re: Case Nos. 23985 & 23986 – Applications of Colgate Production, LLC for Compulsory Pooling and approval of Non-Standard Spacing Unit, Eddy County, New Mexico.

To whom it may concern:

This letter is to advise you that the enclosed applications were filed with the New Mexico Oil Conservation Division. The hearing will be conducted on **December 21, 2023**, beginning at 8:15 a.m. You are receiving this letter because you have been identified as having an interest in the tracts offsetting the proposed non-standard spacing units.

Hearings are currently conducted remotely. To participate in the electronic hearing, see the instructions posted on the OCD Hearings website: <u>https://www.emnrd.nm.gov/ocd/hearing-info/</u>. You are not required to attend this hearing, but as an owner of an interest that may be affected by this application, you may appear and present testimony. Failure to appear at that time and become a party of record will preclude you from challenging the matter at a later date.

Pursuant to Division Rule 19.15.4.13.B, a party who intends to present evidence at the hearing shall file a pre-hearing statement and serve copies on other parties, or the attorneys of parties who are represented by counsel, at least four business days in advance of a scheduled hearing, but in no event later than 5:00 p.m. Mountain Time, on the Thursday preceding the scheduled hearing date. The statement must be submitted through the OCD E-Permitting system (<u>https://wwwapps.emnrd.nm.gov/ocd/ocdpermitting/</u>) or via e-mail to <u>ocd.hearings@emnrd.nm.gov</u> and should include: the names of the parties and their attorneys, a concise statement of the case, the names of all witnesses the party will call to testify at the hearing, the approximate time the party will need to present its case, and identification of any procedural matters that are to be resolved prior to the hearing.

If you have any questions about this application, please contact Mason Maxwell, New Mexico Landman, Permian Resources – 432-400-0188, mason.maxwell@permianres.com.

Sincerely,	
/s/ Dana S. Hardy	
Dana S. Hardy	

Enclosure

Colgate Production, LLC Case No. 23985 Exhibit C-4

PO BOX 10 ROSWELL, NEW MEXICO 88202 (575) 622-6510 FAX (575) 623-9332 7601 JEFFERSON ST NE · SUITE 180 ALBUQUERQUE, NEW MEXICO 87109 505-858-8320 (FAX) 505-858-8321 PO BOX 2068 SANTA FE, NEW MEXICO 87504 (505) 982-4554 FAX (505) 982-8623

STATE OF NEW MEXICO DEPARTMENT OF ENERGY, MINERALS AND NATURAL RESOURCES OIL CONSERVATION DIVISION

APPLICATIONS OF COLGATE PRODUCTION, LLC FOR COMPULSORY POOLING AND APPROVAL OF NON-STANDARD SPACING UNIT, EDDY COUNTY, NEW MEXICO.

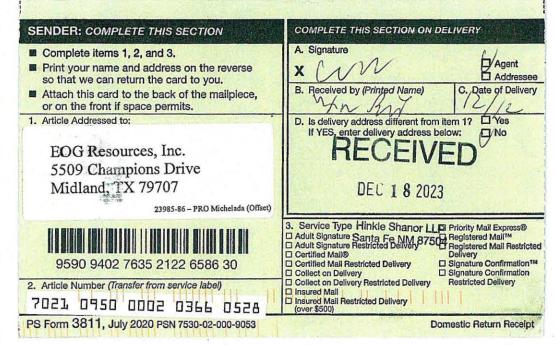
CASE NOS. 23985 & 23986

OFFSET INTERESTS NOTICE LETTER CHART

PARTY	NOTICE LETTER SENT	RETURN RECEIVED
EOG Resources, Inc.	12/08/23	12/18/23
5509 Champions Drive		
Midland, TX 79707		
Occidental Permian LP	12/08/23	Per USPS Tracking
5 Greenwood Plaza, Suite 110		(Last Checked 12/28/23):
Houston, TX 77046		
		12/22/23 – Item being
		returned to sender.

Colgate Production, LLC Case No. 23985 Exhibit C-5





Colgate Production, LLC Case No. 23985 Exhibit C-6



HINKLE SHANOR LLP ATTORNEYS AT LAW POST OFFICE BOX 2068 SANTA FE, NEW MEXICO 87504

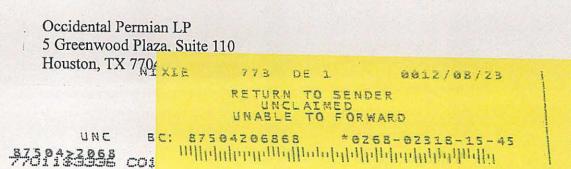




2	E	C	E	IV	E	D
- 23	Change of the local division of the local di	-	CLOCK OF			-

DEC 1 8 2023

Hinkle Shanor LLP Santa Fe NM 87504



Released to Imaging: 1/3/2024 3:54:51 PM



77	CERTIFIED MAIL [®] RECEIPT Domestic Mail Only
ז	For delivery information, visit our website at www.usps.com®.
1	OFFICIAL
	Certified Mall Fee
1	s (2° A)
]	Extra Services & Fees (check box, add fee as appropriate)
I	Certified Mail Fee S Extra Services & Fees (check box, add fee far ephrop/dele) Return Receipt (hardcopy) Return Receipt (electronic)
	Certified Mail Restricted Delivery \$
i	Adult Signature Required \$ 0.8 2023
	Postage
	s MI
	Total Postage and Fees
	s Ma Sige and reas
	Sent To
F 1 2	S Occidental Permian LP
	5 Greenwood Plaza, Suite 110

USPS Tracking[®]

Tracking Number:

Remove X

Feedback

70210950000203660535

Сору

Add to Informed Delivery (https://informeddelivery.usps.com/)

Latest Update

Your item was returned to the sender on December 22, 2023 at 3:41 pm in HOUSTON, TX 77011 because the addressee was not known at the delivery address noted on the package.

Get More Out of USPS Tracking:

USPS Tracking Plus[®]

Alert

Addressee Unknown

HOUSTON, TX 77011 December 22, 2023, 3:41 pm

No Access to Delivery Location HOUSTON, TX 77011

December 12, 2023, 1:30 pm

Arrived at USPS Regional Facility

NORTH HOUSTON TX DISTRIBUTION CENTER December 11, 2023, 11:29 am

In Transit to Next Facility December 10, 2023

Departed USPS Facility

ALBUQUERQUE, NM 87101 December 9, 2023, 9:08 am

Arrived at USPS Facility ALBUQUERQUE, NM 87101 December 8, 2023, 10:05 pm

Hide Tracking History

What Do USPS Tracking Statuses Mean? (https://faq.usps.com/s/article/Where-is-my-package)

Text & Email Updates	\checkmark
USPS Tracking Plus®	\checkmark
Product Information	\checkmark
See Less 🔨	
Track Another Package	
Enter tracking or barcode numbers	

Need More Help?

Contact USPS Tracking support for further assistance.

FAQs

.

From: Ellarie Sutton <<u>Ellarie Sutton@eogresources.com</u>>
Sent: Wednesday, December 13, 2023 8:14 AM
To: Katie McBryde <<u>Katie_McBryde@eogresources.com</u>>; Travis Macha
<<u>Travis.Macha@permianres.com</u>>
Cc: Mason Maxwell <<u>Mason.Maxwell@permianres.com</u>>; Brian Pond
<<u>Brian Pond@eogresources.com</u>>; Laci Stretcher@eogresources.com>
Subject: -EXTERNAL- RE: Notice Waiver Request

WARNING: The sender of this email could not be validated and may not match the person in the "From" field. Hi Travis,

Please let this email serve as a notice waiver from EOG for the below described Michelada Fed Com nonstandard units. Let us know if you need anything else on this.

Thanks,

Ellarie Sutton Landman EOG Resources, Inc. 5509 Champions Drive | Midland, TX 79706 (682) 600-4779



From: Katie McBryde <<u>Katie McBryde@eogresources.com</u>>
Sent: Friday, December 8, 2023 11:19 AM
To: Travis Macha <<u>Travis.Macha@permianres.com</u>>
Cc: Mason Maxwell <<u>Mason.Maxwell@permianres.com</u>>; Ellarie Sutton
<<u>Ellarie_Sutton@eogresources.com</u>>; Brian Pond <<u>Brian_Pond@eogresources.com</u>>
Subject: Re: Notice Waiver Request

Ellarie/Brian:

Please see Travis's email below. Thanks!

Katie McBryde Landman, Lead – Midland Division EOG Resources, Inc. Office: <u>432.848.9022</u> | Mobile: <u>432.230.1836</u>

From: Travis Macha <<u>Travis.Macha@permianres.com</u>> Sent: Friday, December 8, 2023 8:55:48 AM To: Katie McBryde <<u>Katie_McBryde@eogresources.com</u>>

> Colgate Production, LLC Case No. 23985 Exhibit C-7

Cc: Mason Maxwell <<u>Mason.Maxwell@permianres.com</u>> Subject: Notice Waiver Request

CAUTION: This email originated from outside of the organization. Do not click links or open attachments unless you recognize the sender and know the content is safe.

Hey Katie,

We had one of our units on the docket this Thursday (Michelada Fed Com, legal description below). In short, we are forming a could non-standard unit sizes to get rid of any commingling concerns since its Fed/Fee in different proportions.

That said, none of the wells encroach within 330' from a lease/section line boundary so no NSLs are in play. As apart of the non-standard unit sizing we noticed all offset owners that touch that unit but did <u>NOT</u> notice tracts catty-corner to Michelada so out of abundance of caution, the OCD continued our cases to 12/21.

Long story short, we are noticing off of county title and the BLM serial pages and EOG is listed on the serial registry for Section 11: NW/4, T20S-R30E, therefore yall are getting sent a notice via certified mailing.

<u>Request:</u> Obviously the continuance just give us a couple weeks and is not enough time for an actual notice in the eyes of the OCD, so to avoid a further continuance, if yall are good here wanted to ask if yall would grant a notice waiver? Confirmation of waiver can just be responding to this email, no letterhead necessary!

Michelada Non-Standard Unit Descriptions:

- N/2 Unit
 - T20S-R30E
 - Section 3: N/2
 - Section 4: N/2
 - Section 5: NE/4
- S/2 Unit
 - T20S-R30E
 - Section 3: S/2
 - Section 4: S/2
 - Section 5: SE/4

Thanks!



Travis Macha | NM Land Lead O 432.400.1037 | <u>travis.macha@permianres.com</u> 300 N. Marienfeld Street, Suite 1000 | Midland, TX 79701 <u>permianres.com</u>

CAUTION: This email originated from outside of the organization. If it appears to be internal, check directly with assumed source

From:	Travis Macha
То:	<u>Gonzales, Jonathan I</u>
Cc:	Mason Maxwell
Subject:	RE: -EXTERNAL- RE: Notice Waiver Request
Attachments:	image001.png image002.png

Sounds good, we will wait til tomorrow at 5pm to continue our hearing but in the meantime look forward to Oxy providing justification of why a waiver would not be granted

Thanks,



Travis Macha | NM Land Lead O 432.400.1037 | travis.macha@permianres.com 300 N. Marienfeld Street, Suite 1000 | Midland, TX 79701 permianres.com

From: Gonzales, Jonathan I < Jonathan_Gonzales@oxy.com>
Sent: Monday, December 18, 2023 8:47 AM
To: Travis Macha < Travis.Macha@permianres.com>
Cc: Mason Maxwell < Mason.Maxwell@permianres.com>
Subject: RE: -EXTERNAL- RE: Notice Waiver Request

WARNING: The sender of this email could not be validated and may not match the person in the "From" field.

Travis,

Appreciate the update here. My apologies, but I do not think that the team will grant the waiver by tomorrow. It's possible but unlikely.

Sorry we will likely not be able to get this turned round for you. However, I will let you know if/when this waiver is granted.

Regards,

Jonathan I. Gonzales, CPL

Land Negotiator OXY Oil & Gas Inc. 5 Greenway Plaza, Suite 110 P. O. Box 27570 Houston, Texas 77046-0521 E-Mail: Jonathan_Gonzales@oxy.com Office: (713) 366-5576 | Cell: (956) 566-0179

From: Travis Macha <<u>Travis.Macha@permianres.com</u>>

Sent: Monday, December 18, 2023 8:21 AM
To: Gonzales, Jonathan I <<u>Jonathan_Gonzales@oxy.com</u>>
Cc: Mason Maxwell <<u>Mason.Maxwell@permianres.com</u>>
Subject: [EXTERNAL] RE: -EXTERNAL- RE: Notice Waiver Request

WARNING - This message is from an EXTERNAL SENDER - be CAUTIOUS, particularly with links and attachments.

Hey Jonathan,

Not trying to rush a call from yall but just for a heads up, our attorneys requested that we have a waiver in place by tomorrow afternoon otherwise we will need to continue these cases to January

Thanks,



Travis Macha | NM Land Lead O 432.400.1037 | <u>travis.macha@permianres.com</u> 300 N. Marienfeld Street, Suite 1000 | Midland, TX 79701 <u>permianres.com</u>

From: Gonzales, Jonathan I <<u>Jonathan_Gonzales@oxy.com</u>>
Sent: Wednesday, December 13, 2023 9:02 AM
To: Travis Macha <<u>Travis.Macha@permianres.com</u>>
Cc: Mason Maxwell <<u>Mason.Maxwell@permianres.com</u>>
Subject: RE: -EXTERNAL- RE: Notice Waiver Request

WARNING: The sender of this email could not be validated and may not match the person in the "From" field.

Thanks, Travis.

Jonathan

From: Travis Macha <<u>Travis.Macha@permianres.com</u>>
Sent: Wednesday, December 13, 2023 8:33 AM
To: Gonzales, Jonathan | <<u>Jonathan_Gonzales@oxy.com</u>>
Cc: Mason Maxwell <<u>Mason.Maxwell@permianres.com</u>>
Subject: [EXTERNAL] RE: -EXTERNAL- RE: Notice Waiver Request

WARNING - This message is from an EXTERNAL SENDER - be CAUTIOUS, particularly with links and attachments.

Sounds good thanks Jonathan

If it helps for conversation, we had the same issue with EOG on the SE corner of the Michelada notice area and they have granted a waiver

Thanks,



Travis Macha | NM Land Lead O 432.400.1037 | <u>travis.macha@permianres.com</u> 300 N. Marienfeld Street, Suite 1000 | Midland, TX 79701 <u>permianres.com</u>

From: Gonzales, Jonathan I <<u>Jonathan_Gonzales@oxy.com</u>>
Sent: Wednesday, December 13, 2023 6:26 AM
To: Travis Macha <<u>Travis.Macha@permianres.com</u>>
Subject: RE: -EXTERNAL- RE: Notice Waiver Request

WARNING: The sender of this email could not be validated and may not match the person in the "From" field.

Thanks for the feedback here, Travis. I will get this routed to see if I can get the waiver.

Regards,

Jonathan I. Gonzales, CPL

Land Negotiator OXY Oil & Gas Inc. 5 Greenway Plaza, Suite 110 P. O. Box 27570 Houston, Texas 77046-0521 E-Mail: Jonathan_Gonzales@oxy.com Office: (713) 366-5576 | Cell: (956) 566-0179

From: Travis Macha <<u>Travis.Macha@permianres.com</u>>
Sent: Tuesday, December 12, 2023 3:27 PM
To: Gonzales, Jonathan I <<u>Jonathan_Gonzales@oxy.com</u>>
Subject: [EXTERNAL] RE: -EXTERNAL- RE: Notice Waiver Request

WARNING - This message is from an EXTERNAL SENDER - be CAUTIOUS, particularly with links and attachments.

Hey Jonathan,

Responses here:

- When does PR plan to spud these wells?
 - These are set to spud May 2024
- If you do not receive waiver from Oxy what time period is required for there to be actual notice in the eyes of the OCD? How longer will PR have to wait if Oxy does not grant a waiver? Does this affect PR's drilling plans in any way?
 - We'd have to continue these to January it will not harm our drill schedule but just keeps one more project unfinished that we hope to be able to put away for a bit

Thanks!



Travis Macha | NM Land Lead O 432.400.1037 | <u>travis.macha@permianres.com</u> 300 N. Marienfeld Street, Suite 1000 | Midland, TX 79701 <u>permianres.com</u>

From: Gonzales, Jonathan I <<u>Jonathan_Gonzales@oxy.com</u>>
Sent: Monday, December 11, 2023 9:52 AM
To: Travis Macha <<u>Travis.Macha@permianres.com</u>>
Subject: RE: -EXTERNAL- RE: Notice Waiver Request

WARNING: The sender of this email could not be validated and may not match the person in the "From" field.

Travis,

Good morning.

Just following up with this one, so I can get this routed to the team.

Thanks,

Jonathan I. Gonzales, CPL

Land Negotiator OXY Oil & Gas Inc. 5 Greenway Plaza, Suite 110 P. O. Box 27570 Houston, Texas 77046-0521 E-Mail: Jonathan_Gonzales@oxy.com Office: (713) 366-5576 | Cell: (956) 566-0179

From: Gonzales, Jonathan I
Sent: Friday, December 8, 2023 1:28 PM
To: 'Travis Macha' <<u>Travis.Macha@permianres.com</u>>
Subject: RE: -EXTERNAL- RE: Notice Waiver Request

Okay a few last questions to complete my summary to the technical team.

- When does PR plan to spud these wells?
- If you do not receive waiver from Oxy what time period is required for there to be actual notice in the eyes of the OCD? How longer will PR have to wait if Oxy does not grant a waiver? Does this affect PR's drilling plans in any way?

Just trying to spoon feed the technical team here, so I can try and get that waiver for you.

Thanks,

Jonathan I. Gonzales, CPL

Land Negotiator OXY Oil & Gas Inc. 5 Greenway Plaza, Suite 110 P. O. Box 27570 Houston, Texas 77046-0521 E-Mail: <u>Jonathan_Gonzales@oxy.com</u> Office: (713) 366-5576 | Cell: (956) 566-0179

From: Gonzales, Jonathan I <<u>Jonathan_Gonzales@oxy.com</u>
Sent: Friday, December 8, 2023 11:03 AM
To: Travis Macha <<u>Travis.Macha@permianres.com</u>
Subject: RE: -EXTERNAL- RE: Notice Waiver Request

Thanks, Travis.

From: Travis Macha <<u>Travis.Macha@permianres.com</u>>
Sent: Friday, December 8, 2023 10:56 AM
To: Gonzales, Jonathan | <<u>Jonathan_Gonzales@oxy.com</u>>
Subject: [EXTERNAL] RE: -EXTERNAL- RE: Notice Waiver Request

WARNING - This message is from an EXTERNAL SENDER - be CAUTIOUS, particularly with links and attachments.

For sure, 23985 and 23986:

https://ocdimage.emnrd.nm.gov/imaging/CaseFileView.aspx?CaseNo=23986

https://ocdimage.emnrd.nm.gov/imaging/CaseFileView.aspx?CaseNo=23985

Hearing are uncontested, this is yalls old crazy horse south stuff

Travis Macha | NM Land Lead O 432.400.1037 | <u>travis.macha@permianres.com</u> 300 N. Marienfeld Street, Suite 1000 | Midland, TX 79701 permianres.com

From: Gonzales, Jonathan I <<u>Jonathan_Gonzales@oxy.com</u>
Sent: Friday, December 8, 2023 10:38 AM
To: Travis Macha <<u>Travis.Macha@permianres.com</u>
Subject: RE: -EXTERNAL- RE: Notice Waiver Request

WARNING: The sender of this email could not be validated and may not match the person in the "From" field. Travis,

Sorry to bug you again. Can you please send the Case No.(s) for the case that was on the docket this past Thursday?

Thanks,

Jonathan I. Gonzales, CPL

Land Negotiator OXY Oil & Gas Inc. 5 Greenway Plaza, Suite 110 P. O. Box 27570 Houston, Texas 77046-0521 E-Mail: Jonathan_Gonzales@oxy.com Office: (713) 366-5576 | Cell: (956) 566-0179

From: Gonzales, Jonathan I
Sent: Friday, December 8, 2023 10:24 AM
To: Travis Macha <<u>Travis.Macha@permianres.com</u>>
Subject: FW: -EXTERNAL- RE: Notice Waiver Request

Travis,

Thanks for sending. I will route for evaluation to grant the waiver. I will let you know if there are any follow up questions.

Regards,

Jonathan I. Gonzales, CPL

Land Negotiator OXY Oil & Gas Inc. 5 Greenway Plaza, Suite 110 P. O. Box 27570 Houston, Texas 77046-0521 E-Mail: Jonathan_Gonzales@oxy.com Office: (713) 366-5576 | Cell: (956) 566-0179 From: Travis Macha <<u>Travis.Macha@permianres.com</u>>
Sent: Friday, December 8, 2023 10:07 AM
To: Gonzales, Jonathan I <<u>Jonathan_Gonzales@oxy.com</u>>
Subject: [EXTERNAL] RE: -EXTERNAL- RE: Notice Waiver Request

WARNING - This message is from an EXTERNAL SENDER - be CAUTIOUS, particularly with links and attachments.

For sure,

Here ya go



Travis Macha | NM Land Lead O 432.400.1037 | <u>travis.macha@permianres.com</u> 300 N. Marienfeld Street, Suite 1000 | Midland, TX 79701 <u>permianres.com</u>

From: Gonzales, Jonathan I <<u>Jonathan_Gonzales@oxy.com</u>>
Sent: Friday, December 8, 2023 9:29 AM
To: Travis Macha <<u>Travis.Macha@permianres.com</u>>
Subject: -EXTERNAL- RE: Notice Waiver Request

WARNING: The sender of this email could not be validated and may not match the person in the "From" field.

Travis,

Good morning.

I was forwarded the e-mail below by J.J and wanted to see if you had plats for the wells/spacing units that you can send?

Thanks,

Jonathan I. Gonzales, CPL

Land Negotiator OXY Oil & Gas Inc. 5 Greenway Plaza, Suite 110 P. O. Box 27570 Houston, Texas 77046-0521 E-Mail: Jonathan_Gonzales@oxy.com Office: (713) 366-5576 | Cell: (956) 566-0179 From: Laning, James B <<u>James_Laning@oxy.com</u>>
Sent: Friday, December 8, 2023 9:01 AM
To: Gonzales, Jonathan I <<u>Jonathan_Gonzales@oxy.com</u>>
Subject: FW: Notice Waiver Request

See below. Can you look into this.

From: Travis Macha <<u>Travis.Macha@permianres.com</u>>
Sent: Friday, December 8, 2023 8:58 AM
To: Laning, James B <<u>James_Laning@oxy.com</u>>
Cc: Mason Maxwell <<u>Mason.Maxwell@permianres.com</u>>
Subject: [EXTERNAL] Notice Waiver Request

WARNING - This message is from an EXTERNAL SENDER - be CAUTIOUS, particularly with links and attachments.

Hey JJ,

We had one of our units on the docket this Thursday (Michelada Fed Com, legal description below). In short, we are forming a could non-standard unit sizes to get rid of any commingling concerns since its Fed/Fee in different proportions.

That said, none of the wells encroach within 330' from a lease/section line boundary so no NSLs are in play. As a part of the non-standard unit sizing we noticed all offset owners that touch that unit but did <u>NOT</u> notice tracts catty-corner to Michelada so out of abundance of caution, the OCD continued our cases to 12/21.

Long story short, we are noticing off of county title and the BLM serial pages and EOG is listed on the serial registry for Section 35: SW/4, T19S-R30E, therefore yall are getting sent a notice via certified mailing.

<u>Request</u>: Obviously the continuance just give us a couple weeks and is not enough time for an actual notice in the eyes of the OCD, so to avoid a further continuance, if yall are good here wanted to ask if yall would grant a notice waiver? Confirmation of waiver can just be responding to this email, no letterhead necessary!

Michelada Non-Standard Unit Descriptions:

- N/2 Unit
 - o T20S-R30E
 - Section 3: N/2
 - Section 4: N/2
 - Section 5: NE/4

- S/2 Unit
 - o T20S-R30E
 - Section 3: S/2
 - Section 4: S/2
 - Section 5: SE/4

	?	

Thanks!



Travis Macha | NM Land Lead O 432.400.1037 | <u>travis.macha@permianres.com</u> 300 N. Marienfeld Street, Suite 1000 | Midland, TX 79701 <u>permianres.com</u>

CAUTION: This email originated from outside of the organization. If it appears to be internal, check directly with assumed source

Carlsbad Current Argus.

Affidavit of Publication Ad # 0005856720 This is not an invoice

HINKLE SHANOR, LLP POBOX 2068

SANTA FE, NM 87504

I, a legal clerk of the **Carlsbad Current Argus**, a newspaper published daily at the City of Carlsbad, in said county of Eddy, state of New Mexico and of general paid circulation in said county; that the same is a duly qualified newspaper under the laws of the State wherein legal notices and advertisements may be published; that the printed notice attached hereto was published in the regular and entire edition of said newspaper and not in supplement thereof in editions dated as follows:

11/14/2023

Legal Clerk

Subscribed and sworn before me this November 14,

2023

State of WI, County of Brown NOTARY PUBLIC

My commission expires

This is to notify all interested parties, including ConocoPhillips Company; COG Operating LLC; Concho Oil & Gas; Geronimo Holding Corporation; Julie Ann Hightower Barnett; Osprey Oil & Gas LLC; Prospector, LLC; Parrothead Properties, LLC; Big Three Energy Group, LLC; Ellipsis U.S. Onshore; Xplor Resources, LLC; William L. Farrell; Diane Farrell; Devon Energy Production Company; Occidental Permian LP; XTO Holdings, LLP; Pitch Energy Corp; Rojo LLC; Zimmerman M Trust; Devon Energy Co. LP; the Bureau of Land Management; the State Land Office; and their successors and assigns, that the New Mexico Oil Conservation Division will conduct a hearing on an application submitted by Permian Resources Operating, LLC (Case No. 23985). The hearing will be conducted remotely on December 7, 2023, beginning at 8:15 a.m. To participate in the electronic hearing, see the instructions posted on the OCD Hearings website for that date: https://www.emnrd.nm.gov/ocd/hearing-info/. Applicant applies for an order pooling all uncommitted interests in the Bone Spring formation underlying a 798.54-acre, more or less, non-standard horizontal spacing unit comprised of the N/2 of irregular Sections 3 and 4, and NE/4 of irregular Section 5, Township 20, Range 30 East, Eddy County, New Mexico ("Unit"). The Unit will be drilled from surface hole locations in Lot 3 (NE/4 NW/4 equivalent) of Section 3 to bottom hole locations in the NE/4 NE/4 (Unit A) of Section 3; and Michelada 5 Fed Com 122H and Michelada 5 Fed Com 132H, which will be drilled from surface hole locations in Lot 3 (NE/4 NW/4 equivalent) of Section 3. The completed interval of the Wells will be orthodox. Also to be considered will be the cost of drilling and completing the Wells and the allocation of the costs, the designation of Permian Resources Operating LLC as operator of the Wells, and a 200% charge for the risk involved in drilling and completing the Wells. Applicant also requests approval of a nonstandard spacing unit. The Wells are located appro

KATHLEEN ALLEN Notary Public State of Wisconsin

Ad # 0005856720 PO #: Colgate Production - NM OCD Case Nos. # of Affidavits1

This is not an invoice

Colgate Production, LLC Case No. 23985 Exhibit C-8