STATE OF NEW MEXICO DEPARTMENT OF ENERGY, MINERALS AND NATURAL RESOURCES OIL CONSERVATION DIVISION

APPLICATION OF COLGATE PRODUCTION, LLC FOR COMPULSORY POOLING AND APPROVAL OF NON-STANDARD SPACING UNIT, EDDY COUNTY, NEW MEXICO

CASE NO. 23986

SECOND NOTICE OF AMENDED EXHIBITS

Colgate Production, LLC is providing the attached amended exhibit packet, which includes additional notice information.

Respectfully submitted,

HINKLE SHANOR, LLP

/s/ Dana S. Hardy

Dana S. Hardy Jaclyn M. McLean

P.O. Box 2068

Santa Fe, NM 87504-2068

Phone: (505) 982-4554 Facsimile: (505) 982-8623 dhardy@hinklelawfirm.com jmclean@hinklelawfirm.com

Counsel for Colgate Production, LLC and Permian Resources

Operating, LLC

STATE OF NEW MEXICO DEPARTMENT OF ENERGY, MINERALS AND NATURAL RESOURCES OIL CONSERVATION DIVISION

APPLICATION OF COLGATE PRODUCTION, LLC FOR COMPULSORY POOLING AND APPROVAL OF NON-STANDARD SPACING UNIT, EDDY COUNTY, NEW MEXICO.

CASE NO. 23986

EXHIBIT INDEX

Compulsory Pooling Checklist

Exhibit A	Self-Affirmed Statement of Mason Maxwell
A-1	Application & Proposed Notice of Hearing
A-2	C-102s
A-3	Plat of Tracts, Tract Ownership, Applicable Lease Numbers, Unit Recapitulation, Pooled Parties
A-4	Offset Ownership Map
A-5	Sample Well Proposal Letters & AFEs
A-6	Chronology of Contact
Exhibit B	Self-Affirmed Statement of Christopher Cantin
B-1	Regional Locator Map
B-2	Cross-Section Location Map
B-3	Second Bone Spring Subsea Structure Map
B-4	Third Bone Spring Subsea Structure Map
B-5	Stratigraphic Cross-Section
B-6	Gun Barrel Diagram
Exhibit C	Self-Affirmed Statement of Dana S. Hardy
C-1	Notice Letter to Interested Parties
C-2	Chart of Notice to Interested Parties
C-3	Copies of Certified Mail Receipts and Returns

C-4	Notice Letters to Additional Parties Offsetting Non-Standard Spacing Unit
C-5	Chart of Notice to Additional Parties Offsetting Non-Standard Spacing Unit
C-6	Copies of Certified Mail Receipts and Returns
C-7	Communication with Additional Offset Interests
C-8	Affidavit of Publication for November 14, 2023

COMPULSORY POOLING APPLICATION CHECKLIST

ALL INFORMATION IN THE APPLICATION MUST BE SUPPORTED BY SIGNED AFFIDAVITS

Case: 23986	APPLICANT'S RESPONSE
Date	January 4, 2024
Applicant	Colgate Production, LLC
Designated Operator & OGRID (affiliation if applicable)	OGRID No. 372165 (Permian Resources Operating, LLC)
Applicant's Counsel:	Hinkle Shanor LLP
Case Title:	Application of Colgate Production, LLC for Compulsory Pooling and Approval of Non-Standard Spacing Unit, Eddy County, New Mexico.
Entries of Appearance/Intervenors:	None.
Well Family	Michelada
Formation/Pool	
Formation Name(s) or Vertical Extent:	Bone Spring Formation
Primary Product (Oil or Gas):	Oil
Pooling this vertical extent:	Bone Spring Formation
Pool Name and Pool Code:	Parkway; Bone Spring Pool (Code 49622)
Well Location Setback Rules:	Statewide
Spacing Unit	
Type (Horizontal/Vertical)	Horizontal
Size (Acres)	800 acres
Building Blocks:	quarter-quarter
Orientation:	East to West
Description: TRS/County	S/2 of irregular Sections 3 and 4, and SE/4 of irregular Section 5, Township 20 South, Range 30 East, Eddy County
Standard Horizontal Well Spacing Unit (Y/N), If No, describe and is approval of non-standard unit requested in this application?	No. Approval of a non-standard horizontal spacing unit is requested in this application.
Other Situations	
Depth Severance: Y/N. If yes, description	N/A
Proximity Tracts: If yes, description	N/A
Proximity Defining Well: if yes, description	N/A
Applicant's Ownership in Each Tract	Exhibit A-3
Well(s)	
Name & API (if assigned), surface and bottom hole location, footages, completion target, orientation, completion status (standard or non-standard)	Add wells as needed
Well #1	Michelada 5 Fed Com 123H (API #) 412' FNL & 1150' FWL (Unit D), Section 11, T20S, R30E 1980' FSL & 2560' FEL (Unit J), Section 5, T20S, R30E Completion Target: Bone Spring (Approx. 8,132' TVD)

Received by OCD: 1/3/2024 2:51:58 PM	Page 5 of 125
Well #2	Michelada 5 Fed Com 124H (API #) 402' FNL & 1122' FWL (Unit D), Section 11, T20S, R30E 660' FSL & 2560' FEL (Unit O), Section 5, T20S, R30E Completion Target: Bone Spring (Approx. 8,163' TVD)
Well #3	Michelada 5 Fed Com 133H (API #) 430' FNL & 1207' FWL (Unit D), Section 11, T20S, R30E 1650' FSL & 2560' FEL (Unit J), Section 5, T20S, R30E Completion Target: Bone Spring (Approx. 9,410' TVD)
Well #4	Michelada 5 Fed Com 134H (API #) 421' FNL & 1179' FWL (Unit D), Section 11, T20S, R30E 330' FSL & 2560' FEL (Unit O), Section 5, T20S, R30E Completion Target: Bone Spring (Approx. 9,541' TVD)
Horizontal Well First and Last Take Points	Exhibit A-2
Completion Target (Formation, TVD and MD)	Exhibit A-5
AFE Capex and Operating Costs	
Drilling Supervision/Month \$	\$10,000.00
Production Supervision/Month \$	\$1,000.00
Justification for Supervision Costs	Exhibit A
Requested Risk Charge	200%
Notice of Hearing	
Proposed Notice of Hearing	Exhibit A-1
Proof of Mailed Notice of Hearing (20 days before hearing)	Exhibit C-1 through C-6
Proof of Published Notice of Hearing (10 days before hearing)	Exhibit C-8
Ownership Determination	
Land Ownership Schematic of the Spacing Unit	Exhibit A-3
Tract List (including lease numbers and owners) If approval of Non-Standard Spacing Unit is requested, Tract List (including lease numbers and owners) of Tracts subject to notice requirements. Pooled Parties (including ownership type)	Exhibit A-3 Exhibit A-4 Exhibit A-3
Pooled Parties (including ownership type)	EXNIDIT A-3
Unlocatable Parties to be Pooled	N/A
Ownership Depth Severance (including percentage above & below)	N/A
Joinder	
Sample Copy of Proposal Letter	Exhibit A-5
List of Interest Owners (ie Exhibit A of JOA)	Exhibit A-3
Chronology of Contact with Non-Joined Working Interests	Exhibit A-6
Overhead Rates In Proposal Letter	Exhibit A-5
Cost Estimate to Drill and Complete	Exhibit A-5
Cost Estimate to Equip Well	Exhibit A-5
Cost Estimate for Production Facilities	Exhibit A-5
Geology	
Summary (including special considerations)	Exhibit B
Spleasing with the Spleasing of the 2024 3:55:35 PM	Exhibit B-1

Received by OCD: 1/3/2024 2:51:58 PM	Page 6 of 125
Gunbarrel/Lateral Trajectory Schematic	Exhibit B-6
Well Orientation (with rationale)	Exhibit B
Target Formation	Exhibit B
HSU Cross Section	Exhibit B-2
Depth Severance Discussion	N/A
Forms, Figures and Tables	
C-102	Exhibit A-2
Tracts	Exhibit A-3
Summary of Interests, Unit Recapitulation (Tracts)	Exhibit A-3
General Location Map (including basin)	Exhibit B-1
Well Bore Location Map	Exhibit B-2
Structure Contour Map - Subsea Depth	Exhibit B-3, B-4
Cross Section Location Map (including wells)	Exhibit B-2
Cross Section (including Landing Zone)	Exhibit B-5
Additional Information	
Special Provisions/Stipulations	N/A
CERTIFICATION: I hereby certify that the information provided	I in this checklist is complete and accurate.
Printed Name (Attorney or Party Representative):	Dana S. Hardy
Signed Name (Attorney or Party Representative):	/s/ Dana S. Hardy
Date:	1/2/2024

STATE OF NEW MEXICO DEPARTMENT OF ENERGY, MINERALS AND NATURAL RESOURCES OIL CONSERVATION DIVISION

APPLICATION OF COLGATE PRODUCTION, LLC FOR COMPULSORY POOLING AND APPROVAL OF NON-STANDARD SPACING UNIT, EDDY COUNTY, NEW MEXICO.

CASE NO. 23986

SELF-AFFIRMED STATEMENT OF MASON MAXWELL

- 1. I am a landman with Permian Resources Operating, LLC ("Permian Resources"). I am over 18 years of age, have personal knowledge of the matters addressed herein, and am competent to provide this Self-Affirmed Statement. I have previously testified before the New Mexico Oil Conservation Division ("Division") and my credentials as an expert in petroleum land matters were accepted and made a matter of record.
- 2. Copies of Colgate Production, LLC's ("Colgate") application and proposed hearing notice are attached as **Exhibit A-1**.
- 3. None of the parties proposed to be pooled in this case indicated opposition to this matter proceeding by affidavit; therefore I do not expect any opposition at hearing.
- 4. Colgate seeks an order pooling all uncommitted interests in the Bone Spring formation underlying a 800-acre, more or less, non-standard horizontal spacing unit comprised of the S/2 of irregular Sections 3 and 4, and the SE/4 of irregular Section 5, Township 20 South, Range 30 East, Eddy County, New Mexico ("Unit").
 - 5. The Unit will be dedicated to the following wells ("Wells"):
 - a. **Michelada 3 Fed Com 123H** and **Michelada 3 Fed Com 133H** wells, which will be drilled from surface hole locations in the NW/4 NW/4 (Unit D) of Section 11 to bottom hole locations in the NW/4 SE/4 (Unit J) of Section 5; and

- b. **Michelada 3 Fed Com 124H** and **Michelada 3 Fed Com 134H** wells, which will be drilled from surface hole locations in the NW/4 NW/4 (Unit D) of Section 11 to bottom hole locations in the SW/4 SE/4 (Unit O) of Section 5.
- 6. The Wells will be completed in the Parkway; Bone Spring Pool (Code 49622).
- 7. The completed intervals of the Wells will be orthodox.
- 8. **Exhibit A-2** contains the C-102s for the Wells.
- 9. **Exhibit A-3** contains a plat identifying ownership by tract in the Unit. This exhibit also includes any applicable lease numbers, a unit recapitulation, and the interests Colgate seeks to pool highlighted in yellow. All of the parties are locatable in that Colgate believes it located valid addresses for them.
- 10. Colgate seeks approval of a non-standard spacing unit to optimally locate its proposed wells and surface facilities. The proposed non-standard unit will allow Colgate to consolidate surface facilities and thereby reduce costs and environmental impacts. Colgate's comprehensive development plan best protects correlative rights and prevents the drilling of unnecessary wells. As a result, approval of a non-standard spacing unit is necessary to prevent waste and protect correlative rights.
- 11. **Exhibit A-4** is a map that depicts the non-standard spacing unit in relation to the outline of a standard spacing unit. The map also identifies the interest owners in the tracts surrounding the proposed Unit, who were provided notice of Colgate's application.
- 12. Approval of a non-standard spacing unit is able to optimally locate its wells and, as a result, to prevent waste and protect correlative rights.

- 13. Colgate has conducted a diligent search of all county public records, including phone directories and computer databases, as well as internet searches, to locate the interest owners it seeks to pool.
- 14. **Exhibit A-5** contains sample well proposal letters and AFEs sent to working interest owners for the Wells. The estimated costs reflected on the AFEs are fair and reasonable and comparable to the cost of other wells of similar depth and length drilled in the subject formation in the area.
- 15. In my opinion, Colgate made a good-faith effort to reach voluntary joinder of uncommitted interests in the Wells as indicated by the chronology of contact described in **Exhibit A-6**.
- 16. Colgate also requests that Permian Resources Operating, LLC ("Permian Resources") (OGRID No. 372165) be designated operator of the Wells and the Unit.
- 17. Permian Resources requests overhead and administrative rates of \$10,000 per month while the Wells are being drilled and \$1,000 per month while the Wells are producing. These rates are fair and are comparable to the rates charged by Permian and other operators in the vicinity.
- 18. The attached exhibits were either prepared by me or under my supervision or were compiled from company business records.
- 19. In my opinion, the granting of Colgate's application would serve the interests of conservation, the protection of correlative rights, and the prevention of waste.
- 20. I understand this Self-Affirmed Statement will be used as written testimony in this case. I affirm that my testimony above is true and correct and is made under penalty of perjury

Many Mounel

under the laws of the State of New Mexico. My testimony is made as of the date next to my electronic signature below.

12/1/2023

Mason Maxwell

Date

STATE OF NEW MEXICO DEPARTMENT OF ENERGY, MINERALS AND NATURAL RESOURCES OIL CONSERVATION DIVISION

APPLICATION OF COLGATE PRODUCTION, LLC FOR COMPULSORY POOLING AND APPROVAL OF NON-STANDARD SPACING UNIT, EDDY COUNTY, NEW MEXICO.

CASE NO. ______23986

APPLICATION

Pursuant to NMSA § 70-2-17, Colgate Production, LLC ("Applicant") applies for an order pooling all uncommitted interests in the Bone Spring formation underlying an 800-acre, more or less, non-standard horizontal spacing unit comprised of the S/2 of irregular Sections 3 and 4, and the SE/4 of irregular Section 5, Township 20, Range 30 East, Eddy County, New Mexico ("Unit"). In support of its application, Applicant states the following:

- 1. Applicant is a working interest owner in the Unit and has the right to drill wells thereon.
 - 2. The Unit will be dedicated to the following wells ("Wells"):
 - a. **Michelada 5 Fed Com 123H** and **Michelada 5 Fed Com 133H**, which will be drilled from surface hole locations in the NW/4 NW/4 (Unit D) of Section 11 to bottom hole locations in the NW/4 SE/4 (Unit J) of Section 5; and
 - b. **Michelada 5 Fed Com 124H** and **Michelada 5 Fed Com 134H**, which will be drilled from surface hole locations in the NW/4 NW/4 (Unit D) of Section 11 to bottom hole locations in the SW/4 SE/4 (Unit O) of Section 5.
 - 3. The completed interval of the Wells will be orthodox.

- 4. Applicant has undertaken diligent, good faith efforts to obtain voluntary agreements from all interest owners to participate in the drilling of the Wells but has been unable to obtain voluntary agreements from all interest owners.
- 5. The pooling of uncommitted interests will avoid the drilling of unnecessary wells, prevent waste, and protect correlative rights.
- 6. Approval of a non-standard horizontal spacing unit is necessary to prevent waste and protect correlative rights.
- 7. In order to allow Applicant to obtain its just and fair share of the oil and gas underlying the subject lands, all uncommitted interests in the Unit should be pooled and Permian Resources Operating, LLC (OGRID No. 372165) should be designated the operator of the Wells and the Unit.

WHEREFORE, Applicant requests that this application be set for hearing before an Examiner of the Oil Conservation Division on December 7, 2023, and, after notice and hearing as required by law, the Division enter an order:

- A. Pooling all uncommitted interests in the Unit;
- B. Approving the Wells in the Unit;
- C. Approving a non-standard horizontal spacing unit pursuant to 19.15.16.15(B)(5) NMAC;
- D. Designating Permian Resources Operating, LLC as the operator of the Unit and the
 Wells to be drilled thereon;
- E. Authorizing Permian Resources Operating, LLC to recover its costs of drilling, equipping, and completing the Wells;

- F. Approving the actual operating charges and costs of supervision while drilling and after completion, together with a provision adjusting the rates pursuant to the COPAS accounting procedures; and
- G. Imposing a 200% charge for the risk assumed by Permian Resources Operating, LLC in drilling and completing the Wells against any working interest owner who does not voluntarily participate in the drilling of the Wells.

Respectfully submitted,

HINKLE SHANOR LLP

/s/ Dana S. Hardy

Dana S. Hardy Jaclyn M. McLean

P.O. Box 2068

Santa Fe, NM 87504-2068

Phone: (505) 982-4554

dhardy@hinklelawfirm.com jmclean@hinklelawfirm.com

Counsel for Colgate Production, LLC and

Permian Resources Operating, LLC

Application of Colgate Production LLC for Compulsory Pooling and Approval of Non-Standard Spacing Unit, Eddy County, New Mexico. Applicant applies for an order pooling all uncommitted interests in the Bone Spring formation underlying an 800-acre, more or less, nonstandard horizontal spacing unit comprised of the S/2 of irregular Sections 3 and 4, and the SE/4 of irregular Section 5, Township 20, Range 30 East, Eddy County, New Mexico ("Unit"). The Unit will be dedicated to the following wells ("Wells"): Michelada 5 Fed Com 123H and Michelada 5 Fed Com 133H, which will be drilled from surface hole locations in the NW/4 NW/4 (Unit D) of Section 11 to bottom hole locations in the NW/4 SE/4 (Unit J) of Section 5; and Michelada 5 Fed Com 124H and Michelada 5 Fed Com 134H, which will be drilled from surface hole locations in the NW/4 NW/4 (Unit D) of Section 11 to bottom hole locations in the SW/4 SE/4 (Unit O) of Section 5. The completed interval of the Wells will be orthodox. Also to be considered will be the cost of drilling and completing the Wells and the allocation of the costs, the designation of Permian Resources Operating, LLC as operator of the Wells, and a 200% charge for the risk involved in drilling and completing the Wells. Applicant also requests approval of a non-standard spacing unit. The Wells are located approximately 21 miles northeast of Carlsbad, New Mexico.

Colgate Production, LLC Case No. 23986

Exhibit A-2

District I 1625 N. French Dr., Hobbs, NM 88240 Phone: (575) 393-6161 Fax: (575) 393-0720

District II 811 S. First St., Artesia, NM 88210 Phone: (575) 748-1283 Fax: (575) 748-9720 District III 1000 Rio Brazos Road, Aztec, NM 87410

Phone: (505) 334-6178 Fax: (505) 334-6170 1220 S. St. Francis Dr., Santa Fe, NM 87505 Phone: (505) 476-3460 Fax: (505) 476-3462

State of New Mexico Energy, Minerals & Natural Resources Department OIL CONSERVATION DIVISION 1220 South St. Francis Dr. Santa Fe, NM 87505

Form C-102 Revised August 1, 2011 Submit one copy to appropriate District Office

AMENDED REPORT


WELL LOCATION AND ACREAGE DEDICATION PLAT

1 API Number	2 Pool Code	3 Pool Name Parkway;Bone Spring		
	49622			
4 Property Code		1 0	Number 3H	
7 OGRID No. 371449		·	vation 4.35'	
	10 C 110	face Location		

10 Surface Location

	Surres Location								
UL or lot no.	Section	Township	Range	Lot Idn	Feet from the	North/South line	Feet from the	East/West line	County
D	11	20-S	30-E		412'	NORTH	1150'	WEST	EDDY
¹¹ Bottom Hole Location If Different From Surface									
UL or lot no.	Section	Township	Range	Lot Idn	Feet from the	North/South line	Feet from the	East/West line	County
J	5	20-S	30-E		1980'	SOUTH	2560'	EAST	EDDY
12 Dedicated Acres 13 Joint or Infill 14 Consolidation Code 15 Order No.									
	1								

No allowable will be assigned to this completion until all interests have been consolidated or a non-standard unit has been approved by the division.



District I

1625 N. French Dr., Hobbs, NM 88240 Phone: (575) 393-6161 Fax: (575) 393-0720 <u>District II</u>

811 S. First St., Artesia, NM 88210 Phone: (575) 748-1283 Fax: (575) 748-9720 <u>District III</u>

1000 Rio Brazos Road, Aztec, NM 87410 Phone: (505) 334-6178 Fax: (505) 334-6170 <u>District IV</u>

1220 S. St. Francis Dr., Santa Fe, NM 87505 Phone: (505) 476-3460 Fax: (505) 476-3462

State of New Mexico Energy, Minerals & Natural Resources Department OIL CONSERVATION DIVISION 1220 South St. Francis Dr. Santa Fe, NM 87505

Form C-102 Revised August 1, 2011 Submit one copy to appropriate District Office

☐ AMENDED REPORT

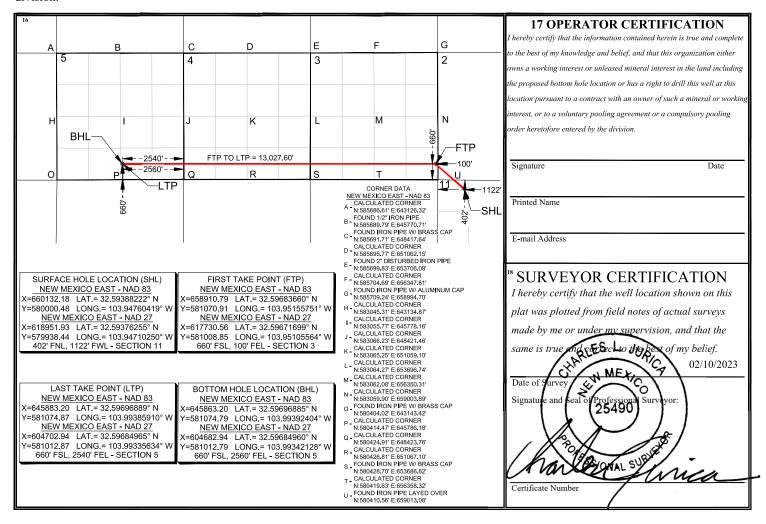
WELL LOCATION AND ACREAGE DEDICATION PLAT

1 API Number		2 Pool Code 49622 3 Pool Name Parkway;Bone Spring				
4 Property Code		5 Property Name MICHELADA 3 FED COM				
7 OGRID No. 371449		8 Operator Name PERMIAN RESOURCES OPERATING, LLC				

¹⁰ Surface Location

	Surface Electron								
UL or lot no.	Section	Township	Range	Lot Idn	Feet from the	North/South line	Feet from the	East/West line	County
D	11	20-S	30-E		402'	NORTH	1122'	WEST	EDDY
	¹¹ Bottom Hole Location If Different From Surface								
UL or lot no.	Section	Township	Range	Lot Idn	Feet from the	North/South line	Feet from the	East/West line	County
О	5	20-S	30-E		660'	SOUTH	2560'	EAST	EDDY
12 Dedicated Acre	12 Dedicated Acres 13 Joint or Infill 14 Consolidation Code 15 Order No.								
800									

No allowable will be assigned to this completion until all interests have been consolidated or a non-standard unit has been approved by the division.



District I

1625 N. French Dr., Hobbs, NM 88240 Phone: (575) 393-6161 Fax: (575) 393-0720 <u>District II</u>

811 S. First St., Artesia, NM 88210 Phone: (575) 748-1283 Fax: (575) 748-9720 <u>District IIII</u> 1000 Rio Brazos Road, Aztec, NM 87410

Phone: (505) 334-6178 Fax: (505) 334-6170 <u>District IV</u>
1220 S. St. Francis Dr., Santa Fe, NM 87505

Phone: (505) 476-3460 Fax: (505) 476-3462

State of New Mexico Energy, Minerals & Natural Resources Department OIL CONSERVATION DIVISION 1220 South St. Francis Dr. Santa Fe, NM 87505

Form C-102 Revised August 1, 2011 Submit one copy to appropriate District Office

☐ AMENDED REPORT


WELL LOCATION AND ACREAGE DEDICATION PLAT

1 API Number	2 Pool Code 49622			
4 Property Code	5 Pi Michel	6 Well Number 133H		
7 OGRID No. 371449	8 O PERMIAN RESOUR	9 Elevation 3225.37'		
•	10 C-2-40	face I continu		

¹⁰ Surface Location

	Surface Eccution								
UL or lot no.	Section	Township	Range	Lot Idn	Feet from the	North/South line	Feet from the	East/West line	County
D	11	20-S	30-E		430'	NORTH	1207'	WEST	EDDY
	¹¹ Bottom Hole Location If Different From Surface								
UL or lot no.	Section	Township	Range	Lot Idn	Feet from the	North/South line	Feet from the	East/West line	County
J	5	20-S	30-E		1650'	SOUTH	2560'	EAST	EDDY
12 Dedicated Acres 13 Joint or Infill 14 Consolidation Code 15 Order No.									
800									

No allowable will be assigned to this completion until all interests have been consolidated or a non-standard unit has been approved by the division.



District I

1625 N. French Dr., Hobbs, NM 88240 Phone: (575) 393-6161 Fax: (575) 393-0720 District II

811 S. First St., Artesia, NM 88210 Phone: (575) 748-1283 Fax: (575) 748-9720 <u>District IIII</u> 1000 Rio Brazos Road, Aztec, NM 87410

Phone: (505) 334-6178 Fax: (505) 334-6170 <u>District IV</u>
1220 S. St. Francis Dr., Santa Fe, NM 87505

1220 S. St. Francis Dr., Santa Fe, NM 87505 Phone: (505) 476-3460 Fax: (505) 476-3462

State of New Mexico Energy, Minerals & Natural Resources Department OIL CONSERVATION DIVISION 1220 South St. Francis Dr. Santa Fe, NM 87505

Form C-102 Revised August 1, 2011 Submit one copy to appropriate District Office

AMENDED REPORT

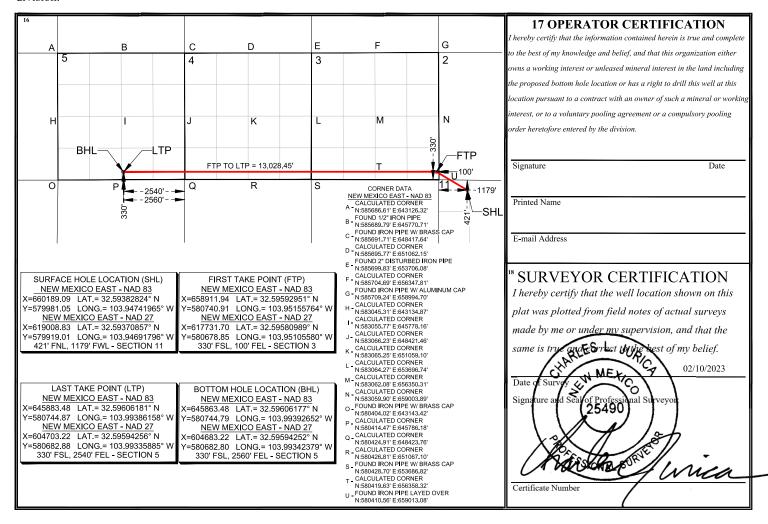
WELL LOCATION AND ACREAGE DEDICATION PLAT

1 API Number		2 Pool Code 3 Pool Name 49622 Parkway; Bone Spring					
4 Property Code		5 Property Name MICHELADA 3 FED COM					
7 OGRID No. 371449		8 Operator Name PERMIAN RESOURCES OPERATING, LLC					


¹⁰ Surface Location

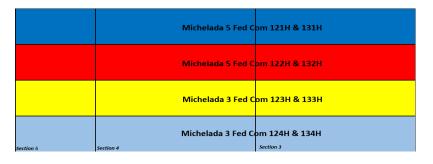
	Surface Edeation									
UL or lot no.	Section	Township	Range	Lot Idn	Feet from the	North/South line	Feet from the	East/West line	County	
D	11	20-S	30-E		421'	NORTH	1179'	WEST	EDDY	
	" Bottom Hole Location If Different From Surface									
UL or lot no.	Section	Township	Range	Lot Idn	Feet from the	North/South line	Feet from the	East/West line	County	
О	5	20-S	30-E		330'	SOUTH	2560'	EAST	EDDY	
12 Dedicated Acre	s 13 Joint o	r Infill 14	Consolidation	Code 15 O	rder No.					
800										

No allowable will be assigned to this completion until all interests have been consolidated or a non-standard unit has been approved by the division.



$\underline{Land\ Exhibit:\ Michelada\ 5\ Fed\ Com\ \#123H,\ \#124H,\ \#133H,\ \&\ \#134H}}$ S/2 of Sections 3, 4, & the SE/4 of Section 5, T20S-R3E, Eddy Co., NM





		D	ocuments S	ent	
Owner	Pooling?	Proposal	JOA	Com Agmt	Notes
Colgate Production, LLC	N/A	N/A	N/A	N/A	
ConocoPhillips Company	N	Υ	Υ	Υ	Executed All docs
COG Operating, LLC	N	Υ	Υ	Υ	Executed All docs
Concho Oil & Gas, LLC	N	Υ	Υ	Υ	Executed All docs
Geronimo Holding Coporation	N	Υ	Υ	Y	Executed All docs
Julia Ann Hightower Barnett	Υ	Υ	Υ	Y	
Osprey Oil & Gas, LLC	Υ	Υ	Υ	Y	
Prospector, LLC	Υ	Υ	Υ	Y	
Parrothead Properties, LLC	Υ	Υ	Υ	Υ	
Big Three Energy Group, LLC	Υ	Υ	Υ	Υ	

L	easehold Ownership				
Owner	Section 3: S/2				
Colgate Production, LLC	100.000000%				
L	easehold Ownership				
Owner	Section 4: SW/4 and the NW/4SE/4				
Colgate Production, LLC	100.00000%				
L	easehold Ownership				
Owner	Section 4: NE/4SE/4 and S/2SE/4				
Colgate Production, LLC	50.000000%				
ConocoPhillips Company	50.000000%				
	easehold Ownership				
Owner	Section 5: N/2SE/4 & SW/4SE/4				
COG Operating, LLC	71.250000%				
Concho Oil & Gas, LLC	3.750000%				
Geronimo Holding Coporation Julia Ann Hightower Barnett	12.000000%				
Osprey Oil & Gas, LLC	1.500000%				
	1.500000%				
Prospector, LLC	7.000000%				
Parrothead Properties, LLC	1.500000%				
Big Three Energy Group, LLC	1.500000%				
	easehold Ownership				
Owner COG Operating, LLC	Section 5: N/2SE/4 & SW/4SE/4				
	71.250000%				
Concho Oil & Gas, LLC	3.750000%				
Concho Oil & Gas, LLC Geronimo Holding Coporation	12.000000%				
Concho Oil & Gas, LLC Geronimo Holding Coporation Julia Ann Hightower Barnett	12.00000% 1.50000%				
Concho Oil & Gas, LLC Geronimo Holding Coporation Julia Ann Hightower Barnett Osprey Oil & Gas, LLC	12.00000% 1.50000% 1.50000%				
Concho Oil & Gas, LLC Geronimo Holding Coporation Julia Ann Hightower Barnett	12.00000% 1.50000%				

Unit Capitulation	
Owner	WI
Colgate Production, LLC	72.800000%
ConocoPhillips Company	7.500000%
COG Operating, LLC	14.250000%
Concho Oil & Gas, LLC	0.750000%
Geronimo Holding Coporation	2.400000%
Julia Ann Hightower Barnett	0.300000%
Osprey Oil & Gas, LLC	0.300000%
Prospector, LLC	1.400000%
Parrothead Properties, LLC	0.300000%
Big Three Energy Group, LLC	0.300000%
TOTAL	100.000000%

Notice Par Permian Reso COG Opera Concho Oi Section 32 SW/4:	ources (N/A) ating, LLC Oil & Gas	Notice Party(ies): Permian Resources (N/A) Section 32: SE/4	Section 33: S/2	Notice Party(ies): Permian Resources (N/A)		Section 34: S/2	Notice Party(ies): XTO Holdings LLC	Notice Party(ies): Occidental Permian LP Section 35 SW/4:
Notice Par COG Opera Concho Oi Parrot I Pitch En	ating, LLC vil & Gas Head			Michelada N	I/2 Unit			Notice Party(ies): COG Operating, LLC Concho Oil & Gas
Pricin En Prospecto Rojo, I M Zimmerm	or, LLC LLC man Trust	Section 5: E/2	Section 4	Michelada S		Section 3		Section 2 W/2:
3 ection 3 w/2.	Notice P	arty(ies): Energy	Section 4	Notice Party(ies): Permian Resources (N/A)		Section 3	Notice Party(ies): Permian Resources (N/A)	Notice Party(ies): EOG Resources, Inc.
Section 8 N/2:			Section 9 N/2:			Section 10 N/2:		Section 11 NW/4:

Section 4



300 N. MARIENFELD STREET, SUITE 1000 MIDLAND, TX 79701

OFFICE 432.695.4222 **FAX** 432.695.4063

August 24, 2023

Via Certified Mail

ConocoPhillips Company Attn: NM – OBO 600 W. Illinois Ave. Midland, TX 79701

RE: Well Proposals - Michelada 3 & 5 Fed Com

All of Sections 3, 4 & the E/2 of Section 5, T20S-R30E,

Eddy County, New Mexico

To Whom It May Concern:

Permian Resources Operating, LLC ("Permian"), as operator for Colgate Production, LLC, hereby proposes the drilling and completion of the following eight (8) wells, the Michelada 3 Federal Com and the Michelada 5 Federal Com wells at the following approximate locations within Township 20 South, Range 30 East, Eddy Co., NM:

1. Michelada 5 Fed Com 121H

SHL: 425' FNL & 1,607' FWL of Section 5 (or at a legal location within Lot 3, Unit C)

BHL: 660' FNL & 10' FEL of Section 3
FTP: 661' FNL & 2,450' FWL of Section 5

LTP: 660' FNL & 100' FEL of Section 3

TVD: Approximately 8,142' TMD: Approximately 20,927'

Proration Unit: N/2 of Sections 3 & 4 & NE/4 of Section 5, T20S-R30E

Targeted Interval: 2nd Bone Spring Total Cost: See attached AFE

2. Michelada 5 Fed Com 122H

SHL: 432' FNL & 1,636' FWL of Section 5 (or at a legal location within Lot 3, Unit C)

BHL: 1,980' FNL & 10' FEL of Section 3 FTP: 1,981' FNL & 2,450' FWL of Section 5 LTP: 1,980' FNL & 10' FEL of Section 3

TVD: Approximately 8,142' TMD: Approximately 20,927'

Proration Unit: N/2 of Sections 3 & 4 & NE/4 of Section 5, T20S-R30E

Targeted Interval: 2nd Bone Spring Total Cost: See attached AFE

3. Michelada 3 Fed Com 123H

SHL: 412' FNL & 1,150' FWL of Section 11 (or at a legal location within Unit D)

BHL: 1,980' FSL & 2,560' FEL of Section 5 FTP: 1,980' FSL & 100' FEL of Section 3 LTP: 1,980' FSL & 2,540' FEL of Section 5

TVD: Approximately 8,132' TMD: Approximately 20,917'

Proration Unit: S/2 of Sections 3 & 4 & SE/4 of Section 5, T20S-R30E

Targeted Interval: 2nd Bone Spring Total Cost: See attached AFE

4. Michelada 3 Fed Com 124H

SHL: 402' FNL & 1,122' FWL of Section 11 (or at a legal location within Unit D)

BHL: 660' FSL & 2,560' FEL of Section 5 FTP: 660' FSL & 100' FEL of Section 3 LTP: 660' FSL & 2,540' FEL of Section 5

TVD: Approximately 8,163' TMD: Approximately 20,948'

Proration Unit: S/2 of Sections 3 & 4 & SE/4 of Section 5, T20S-R30E

Targeted Interval: 2nd Bone Spring Total Cost: See attached AFE

5. Michelada 5 Fed Com 131H

SHL: 411' FNL & 1,549' FWL of Section 5 (or at a legal location within Lot 3, Unit C)

BHL: 990' FNL & 10' FEL of Section 3 FTP: 991' FNL & 2,450' FWL of Section 5 LTP: 990' FNL & 100' FEL of Section 3

TVD: Approximately 9,410' TMD: Approximately 22,195'

Proration Unit: N/2 of Sections 3 & 4 & NE/4 of Section 5, T20S-R30E

Targeted Interval: 3rd Bone Spring Total Cost: See attached AFE

6. Michelada 5 Fed Com 132H

SHL: 418' FNL & 1,578' FWL of Section 5 (or at a legal location within Lot 3, Unit C)

BHL: 2,310' FNL & 10' FEL of Section 3 FTP: 2,311' FNL & 2,450' FWL of Section 5 LTP: 2,310' FNL & 100' FEL of Section 3

TVD: Approximately 9,410' TMD: Approximately 22,195'

Proration Unit: N/2 of Sections 3 & 4 & NE/4 of Section 5, T20S-R30E

Targeted Interval: 3rd Bone Spring Total Cost: See attached AFE

7. Michelada 3 Fed Com 133H

SHL: 430' FNL & 1,207' FWL of Section 11 (or at a legal location within Unit D)

BHL: 1,650' FSL & 2,560' FEL of Section 5 FTP: 1,650' FSL & 100' FEL of Section 3 LTP: 1,650' FSL & 2,540' FEL of Section 5

TVD: Approximately 9,410' TMD: Approximately 22,195'

Proration Unit: S/2 of Sections 3 & 4 & SE/4 of Section 5, T20S-R30E

Targeted Interval: 3rd Bone Spring Total Cost: See attached AFE

8. Michelada 3 Fed Com 134H

SHL: 421' FNL & 1,179' FWL of Section 11 (or at a legal location within Unit D)

BHL: 330' FSL & 2,560' FEL of Section 5 FTP: 330' FSL & 100' FEL of Section 3 LTP: 330' FSL & 2,540' FEL of Section 5

TVD: Approximately 9,541' TMD: Approximately 22,326'

Proration Unit: S/2 of Sections 3 & 4 & SE/4 of Section 5, T20S-R30E

Targeted Interval: 3rd Bone Spring Total Cost: See attached AFE

The locations, TVDs, and targets are approximate and subject to change dependent on surface or subsurface issues encountered. Permian is proposing to drill these wells under the modified terms of the 1989 AAPL Operating Agreement and a form of said Operating Agreement is enclosed. The Operating Agreement has the following general provisions:

- 100%/300%/300% non-consent provisions
- \$10,000/\$1,000 drilling and producing rates
- Permian Resources Operating, LLC named as Operator

Please note that Permian will be applying for non-standard spacing units covering the full N/2 of and S/2 of Sections 3 and 4 and the NE/4 and SE/4 of Section 5 respectively for the purpose of consolidating facility locations, minimizing surface disturbance and preventing economic waste.

Please indicate your election to participate in the drilling and completion of the proposed wells on the enclosed ballot. Please sign and return one copy of this letter, signed copies of the proposed AFEs, a signed copy of the enclosed insurance declaration, and your geologic well requirements.

In the interest of time, should we not reach an agreement within thirty (30) days of the date of your receipt of this letter, Permian will apply to the New Mexico Oil Conservation Division for compulsory pooling of your interest into spacing units for the proposed wells. If you do not wish to participate, Permian would be interested in acquiring your interest in the subject lands which is subject to further mutually agreeable negotiation.

Please further note that it is the intention of Colgate Production, LLC to relinquish all interest in this unit unto its parent company, Permian Resources Operating, LLC in the near future.

Thank you for your time and consideration, if you have any questions at all, please don't hesitate to contact me at 432.400.1037 or by email at travis.macha@permianres.com

Respectfully,

Travis Macha Senior Landman

Enclosures

ELECTIONS ON PAGE TO FOLLOW.

Michelada Fed Com Elections:

Well Elections: (Please indicate your responses in the spaces below)							
Well(s)	Elect to Participate	Elect to <u>NOT</u> Participate					
Michelada 5 Fed Com 121H							
Michelada 5 Fed Com 122H							
Michelada 3 Fed Com 123H							
Michelada 3 Fed Com 124H							
Michelada 5 Fed Com 131H							
Michelada 5 Fed Com 132H							
Michelada 3 Fed Com 133H							
Michelada 3 Fed Com 134H							

Company Name (If Applicable):	
Ву:	
Printed Name:	
Date:	

Participate / Rejection Declaration

Please return this page to Permian Resources Operating, LLC ("Permian") by the date specified in the letter, signed indicating your election to either participate in or reject this insurance program. If you reject the insurance coverage arranged by Permian, then, to the extent that Permian has an obligation to secure any such insurance on your behalf under any applicable agreements or otherwise, Permian will be relieved of such obligation, and Permian will assume that you maintain appropriate levels of insurance and will provide a current Certificate of Insurance upon request. If you fail to make an election within 30 days from receipt of this notice, you will be deemed a participant in the program as detailed on the attached and billed for your percentage participation as such.

- □ I hereby elect to participate in the insurance coverage arranged by Permian Resources Operating, LLC and understand that I will be charged for such participation.
- □ I hereby elect to reject the insurance coverage arranged by Permian Resources Operating, LLC.

Company Name (If Applicable):	
Ву:	
Printed Name:	
Date:	



300 N. MARIENFELD STREET, SUITE 1000 MIDLAND, TX 79701

OFFICE 432.695.4222 **FAX** 432.695.4063

October 3, 2023

Via Certified Mail

ConocoPhillips Company Attn: NM – OBO 600 W. Illinois Ave. Midland, TX 79701

RE: Well Proposals - Michelada 3 & 5 Fed Com Correction

All of Sections 3, 4 & the E/2 of Section 5, T20S-R30E,

Eddy County, New Mexico

To Whom It May Concern:

Permian Resources Operating, LLC ("Permian"), as operator for Colgate Production, LLC, previously proposed the drilling and completion of the following four (4) wells in the Michelada Unit at the following approximate locations within Township 20 South, Range 30 East, Eddy Co., NM. The purpose of this letter is to give notice of a correction as it relates to the Total Vertical Depth & Total Measured Depth (TVD's & TMD's) on the below captioned wells:

1. Michelada 5 Fed Com 121H

SHL: 425' FNL & 1,607' FWL of Section 5 (or at a legal location within Lot 3, Unit C)

BHL: 660' FNL & 10' FEL of Section 3 FTP: 661' FNL & 2,450' FWL of Section 5 LTP: 660' FNL & 100' FEL of Section 3

TVD: Approximately 8,413' TMD: Approximately 21,198'

Proration Unit: N/2 of Sections 3 & 4 & NE/4 of Section 5, T20S-R30E

Targeted Interval: 2nd Bone Spring

Total Cost: See AFE in previous proposal packet

2. Michelada 5 Fed Com 122H

SHL: 432' FNL & 1,636' FWL of Section 5 (or at a legal location within Lot 3, Unit C)

BHL: 1,980' FNL & 10' FEL of Section 3 FTP: 1,981' FNL & 2,450' FWL of Section 5 LTP: 1,980' FNL & 10' FEL of Section 3

TVD: Approximately 8,413' TMD: Approximately 21,198'

Proration Unit: N/2 of Sections 3 & 4 & NE/4 of Section 5, T20S-R30E

Targeted Interval: 2nd Bone Spring

Total Cost: See AFE in previous proposal packet

3. Michelada 3 Fed Com 123H

SHL: 412' FNL & 1,150' FWL of Section 11 (or at a legal location within Unit D)

BHL: 1,980' FSL & 2,560' FEL of Section 5 FTP: 1,980' FSL & 100' FEL of Section 3 LTP: 1,980' FSL & 2,540' FEL of Section 5

TVD: Approximately 8,554' TMD: Approximately 21,339'

Proration Unit: S/2 of Sections 3 & 4 & SE/4 of Section 5, T20S-R30E

Targeted Interval: 2nd Bone Spring

Total Cost: See AFE in previous proposal packet

4. Michelada 3 Fed Com 124H

SHL: 402' FNL & 1,122' FWL of Section 11 (or at a legal location within Unit D)

BHL: 660' FSL & 2,560' FEL of Section 5 FTP: 660' FSL & 100' FEL of Section 3 LTP: 660' FSL & 2,540' FEL of Section 5

TVD: Approximately 8,554' TMD: Approximately 21,339'

Proration Unit: S/2 of Sections 3 & 4 & SE/4 of Section 5, T20S-R30E

Targeted Interval: 2nd Bone Spring

Total Cost: See AFE in previous proposal packet

WHEREAS, the TVD's and TMD's of the four captioned wells contained incorrect depths and is corrected herein above. Thank you for your time and consideration, if you have any questions at all, please don't hesitate to contact me at 432.400.1037 or by email at travis.macha@permianres.com

Respectfully,

Travis Macha Senior Landman



300 N. MARIENFELD STREET, SUITE 1000 MIDLAND, TX 79701

OFFICE 432.695.4222 **FAX** 432.695.4063

August 23, 2023

Via Certified Mail

Devon Energy Co. LP 333 W. Sheridan Avenue Oklahoma City, OK 73102

RE: Michelada Fed Com – Offset Well Notice – Non-Standard Unit

Sections 3 & 4, & the E/2 of Section 5, T20S-R30E, All Target Zones

Eddy County, New Mexico

To Whom It May Concern:

Permian Resources Operating, LLC, as operator for Colgate Production, LLC ("Permian"), has proposed the drilling and completion of the following eight (8) wells, the Michelada 3 & 5 Federal Com wells (the "Wells") at approximate locations within Township 20 South, Range 30 East, Eddy Co., NM.

The purpose of this letter is to notice you as an offset owner to the Wells that Permian plans on forming <u>a single non-standard unit</u> for the purpose of minimizing surface disturbance, preventing resource and economic waste, as well as the protection of correlative rights. Please be aware, all Wells are standard locations not within 330' from any exterior lease line, we are however noticing you in accordance with the rules and guidelines set forth by the New Mexico Oil Conservation Division.

Non Standard Unit Legal Descriptions:

North Unit:

Township 20 South, Range 30 East, Eddy Co., NM

Section 5: Lots 1, 2, S2NE Section 4: Lots 1-4, S2N2 Section 3: Lots 1-4, S2N2

South Unit:

Township 20 South, Range 30 East, Eddy Co., NM

Section 5: SE Section 4: S2 Section 3: S2

Wells:

1. Michelada 5 Fed Com 121H

SHL: 425' FNL & 1,607' FWL of Section 5 (or at a legal location of Lot 3)

BHL: 660' FNL & 10' FEL of Section 3 FTP: 661' FNL & 2,450' FWL of Section 5 LTP: 660' FNL & 100' FEL of Section 3

TVD: Approximately 8,142' TMD: Approximately 20,927'

Proration Unit: N2 of Sections 3 & 4, & NE/4 of Section 5, T20S-R30E

Targeted Interval: 2nd Bone Spring

Unit: North

2. Michelada 5 Fed Com 122H

SHL: 432' FNL & 1,636' FWL of Section 5 (or at a legal location of Lot 3)

BHL: 1,980' FNL & 10' FEL of Section 3 FTP: 1,981' FNL & 2,450' FWL of Section 5 LTP: 1,980' FNL & 10' FEL of Section 3

TVD: Approximately 8,142' TMD: Approximately 20,927'

Proration Unit: N2 of Sections 3 & 4, & NE/4 of Section 5, T20S-R30E

Targeted Interval: 2nd Bone Spring

Unit: North

3. Michelada 5 Fed Com 131H

SHL: 411' FNL & 1,549' FWL of Section 5 (or at a legal location of Lot 3)

BHL: 990' FNL & 10' FEL of Section 3 FTP: 991' FNL & 2,450' FWL of Section 5 LTP: 990' FNL & 100' FEL of Section 3

TVD: Approximately 9,410' TMD: Approximately 22,195'

Proration Unit: N/2 of Sections 3 & 4, & NE/4 of Section 5, T20S-R30E

Targeted Interval: 3rd Bone Spring

Unit: North

4. Michelada 3 Fed Com 132H

SHL: 418' FNL & 1,578' FWL of Section 5 (or at a legal location of Lot 3)

BHL: 2,310' FNL & 10' FEL of Section 3 FTP: 2,311' FNL & 2,450' FWL of Section 5 LTP: 2,310' FNL & 100' FEL of Section 3

TVD: Approximately 9,410' TMD: Approximately 22,195'

Proration Unit: N/2 of Sections 3 & 4, & NE/4 of Section 5, T20S-R30E

Targeted Interval: 3rd Bone Spring

Unit: North

5. Michelada 3 Fed Com 123H

SHL: 412' FNL & 1,150' FWL of Section 11 (or at a legal location of Unit D)

BHL: 1,980' FSL & 2,560' FEL of Section 5 FTP: 1,980' FSL & 100' FEL of Section 3 LTP: 1,980' FSL & 2,560' FEL of Section 5

TVD: Approximately 8,132' TMD: Approximately 20,917'

Proration Unit: S2 of Sections 3 & 4, & SE/4 of Section 5, T20S-R30E

Targeted Interval: 2nd Bone Spring

Unit: South

6. Michelada 3 Fed Com 124H

SHL: 402' FNL & 1,122' FWL of Section 11 (or at a legal location of Unit D)

BHL: 660' FSL & 2,560' FEL of Section 5 FTP: 660' FSL & 100' FEL of Section 3 LTP: 660' FSL & 2,540' FEL of Section 5

TVD: Approximately 8,163' TMD: Approximately 20,948'

Proration Unit: S2 of Sections 3 & 4, & SE/4 of Section 5, T20S-R30E

Targeted Interval: 2nd Bone Spring

Unit: South

7. Michelada 3 Fed Com 133H

SHL: 430' FNL & 1,207' FWL of Section 11 (or at a legal location of Unit D)

BHL: 1,650' FSL & 2,560' FEL of Section 5 FTP: 1,650' FSL & 100' FEL of Section 3 LTP: 1,650' FSL & 2,540' FEL of Section 5

TVD: Approximately 9,410' TMD: Approximately 22,195'

Proration Unit: S/2 of Sections 3 & 4, SE/4 of Section 5, T20S-R30E

Targeted Interval: 3rd Bone Spring

Unit: South

8. Michelada 3 Fed Com 134H

SHL: 421' FNL & 1,179' FWL of Section 11 (or at a legal location of Unit D)

BHL: 330' FSL & 2,560' FEL of Section 5 FTP: 330' FSL & 100' FEL of Section 3 LTP: 330' FSL & 2,540' FEL of Section 5

TVD: Approximately 9,541' TMD: Approximately 22,326'

Proration Unit: S/2 of Sections 3 & 4, & SE/4 of Section 5, T20S-R30E

Targeted Interval: 3rd Bone Spring

Unit: South

Permian will apply to the New Mexico Oil Conservation Division for compulsory pooling of the Wells as well as approval for the Non-Standard Unit sizing. Thank you for your time and consideration, if you have any questions or objections at all, please don't hesitate to contact me at 432.400.1037 or by email at travis.macha@permianres.com

Respectfully,

Travis Macha

NM Land Lead

300 N. Marienfeld St., Ste. 1000 Midland, TX 79701 Phone (432) 695-4222 • Fax (432) 695-4063

ESTIMATE OF COSTS AND AUTHORIZATION FOR EXPENDITURE

DATE:	7.31.2023			AFE NO.:	1
WELL NAME:	Michelada Federal Com 1	123H			arkway; Bone Spring
	Section 11, T20S-R30E	12/11			
LOCATION:				MD/TVD:	8,163' / 20,948'
COUNTY/STATE:	Eddy County, New Mexi-	co		LATERAL LENGTH:	15,000'
Permian WI:	2022			DRILLING DAYS:	19.6
GEOLOGIC TARGET:	SBSG			COMPLETION DAYS:	18.6
REMARKS:	Drill a horizontal SBSG w install cost	vell and complete with	144 stages. AFE includes	s drilling, completions, flo	wback and Initial AL
		DRILLING	COMPLETION	PRODUCTION	TOTAL
INTANGIBL		COSTS	COSTS	COSTS	COSTS
l Land / Legal / Regulatory		54,351		-	\$ 54,351
Location, Surveys & Dan	nages	265,083	16,625	-	281,708
Freight / Transportation Rental - Surface Equipme	ant .	43,826 114,402	40,284 198,221	20,000 95,000	104,110 407,624
Rental - Downhole Equip		189,026	55,031		244,057
Rental - Living Quarters		44,244	50,131	-	94,375
0 Directional Drilling, Su	rveys	395,255	-	-	395,255
l1 Drilling	•	693,647		-	693,647
2 Drill Bits		92,179	-	-	92,179
13 Fuel & Power	in .	173,853 223,875	667,183		841,036 223,875
4 Cementing & Float Equit 5 Completion Unit, Swab		-		15,000	15,000
6 Perforating, Wireline, S	•	 _	361,754	-	361,754
7 High Pressure Pump Tr		-	113,434	-	113,434
8 Completion Unit, Swab,		-	134,791	-	134,79
20 Mud Circulation Systen	n .	96,811	-	-	96,81
1 Mud Logging	•	16,130	-	-	16,130
2 Logging / Formation Eva	aluation	6,690	7,673	-	14,36
3 Mud & Chemicals		332,951	403,207	10,000	746,15
4 Water		39,990	608,810	250,000	898,80
25 Stimulation 26 Stimulation Flowback &	& Disn	-	749,053 111,899	150,000	749,05 261,89
28 Mud/Wastewater Disp	•	177,689	56,269	-	233,95
0 Rig Supervision / Engin		111,522	122,769	15,000	249,29
2 Drlg & Completion Ove		9,591	-	-	9,59
5 Labor	•	141,116	63,942	15,000	220,05
4 Proppant	•		1,155,029		1,155,02
5 Insurance		13,489	-	-	13,48
7 Contingency		-	22,472	-	22,47
9 Plugging & Abandonme		-	4.000.000	-	
	TOTAL INTANGIBLES >	3,235,720	4,938,578	570,000	8,744,29
		DRILLING	COMPLETION	PRODUCTION	TOTAL
TANGIBLE	COSTS	COSTS	COSTS	COSTS	COSTS
0 Surface Casing	\$	112,477	<u> </u>	<u> </u>	\$ 112,47
1 Intermediate Casing		316,801	-	-	316,80
2 Drilling Liner		-	-	-	-
53 Production Casing		632,196		-	632,19
4 Production Liner 5 Tubing				140,000	140,00
66 Wellhead		59,645		40,000	99,64
7 Packers, Liner Hangers		13,556		20,000	33,55
8 Tanks	•	-		-	
9 Production Vessels	•	-	-	-	-
70 Flow Lines	•	-	-	-	-
71 Rod string		-	-	-	-
2 Artificial Lift Equipmen	nt	-	-	90,000	90,00
73 Compressor		-			
74 Installation Costs 75 Surface Pumps					
6 Downhole Pumps					
7 Measurement & Meter I	Installation	 _		30,000	30,00
8 Gas Conditioning / Deh				-	
9 Interconnecting Facility	-		-	20,000	20,00
0 Gathering/Bulk Lines	•	-	-	-	-
1 Valves, Dumps, Control		-			
32 Tank / Facility Contains	nent	-	-	-	
3 Flare Stack		-	-	-	-
4 Electrical / Grounding	134				
5 Communications / SCA 6 Instrumentation / Safety		-	-		-
Junety	TOTAL TANGIBLES >	1,134,676	0	340,000	1,474,67
	TOTAL COSTS >	4,370,396	4,938,578	910,000	10,218,97
A DED BY Barrel on B		-,			
	esources Operating, LLC:				
Drilling Engine					
Completions Engine					
Production Engine	eer: DC				
ian Resources Operati	ng, LLC APPROVAL:				
Co-C	EO	Co-C	EO	VP - Opera	tions
	WH		JW		CRM
VP - Land & Le	gal	VP - Geoscien	ices		
	BG		SO		
N OPERATING PARTN					
Company Nar	me:		Working Interest (%):	Ta	x ID:
Signed	hv.	_	Date:		
Signed	-j.		<i>Date</i> :		
Ti	itle:		Approval:	Yes	No (mark one)
		_			<u> </u>

300 N. Marienfeld St., Ste. 1000 Midland, TX 79701 Phone (432) 695-4222 • Fax (432) 695-4063

ESTIMATE OF COSTS AND AUTHORIZATION FOR EXPENDITURE

DATE:	7.31.2023			AFE NO.:	1
WELL NAME:	Michelada Federal Com 1	124H			arkway; Bone Spring
	Section 11, T20S-R30E	14-T1 1			
LOCATION:				MD/TVD:	8,163' / 20,948'
COUNTY/STATE:	Eddy County, New Mexi-	co		LATERAL LENGTH:	15,000'
Permian WI:				DRILLING DAYS:	19.6
GEOLOGIC TARGET:	SBSG			COMPLETION DAYS:	18.6
REMARKS:	Drill a horizontal SBSG winstall cost	vell and complete with	1 44 stages. AFE includes	drilling, completions, flo	wback and Initial AL
	moun cost	DRILLING	COMPLETION	PRODUCTION	TOTAL
INTANGIBL	E COSTS	COSTS	COSTS	COSTS	COSTS
Land / Legal / Regulatory		54,351	-	-	\$ 54,351
Location, Surveys & Dan	nages	265,083	16,625	-	281,708
Freight / Transportation Rental - Surface Equipme	ant .	43,826 114,402	40,284 198,221	20,000 95,000	104,110 407,624
Rental - Downhole Equip		189,026	55,031	-	244,057
Rental - Living Quarters		44,244	50,131	-	94,375
0 Directional Drilling, Su	rveys	395,255	-	-	395,255
l1 Drilling	•	693,647	-	-	693,647
2 Drill Bits		92,179	-	-	92,179
13 Fuel & Power	in.	173,853 223,875	667,183		841,036 223,875
4 Cementing & Float Equit 5 Completion Unit, Swab		-		15,000	15,000
6 Perforating, Wireline, S	•	 _	361,754	-	361,754
7 High Pressure Pump Tr		-	113,434	-	113,434
8 Completion Unit, Swab,		-	134,791	-	134,79
0 Mud Circulation Systen	n .	96,811	-	-	96,81
1 Mud Logging		16,130	-	-	16,130
2 Logging / Formation Eva	aluation	6,690	7,673	-	14,36
3 Mud & Chemicals 4 Water		332,951 39,990	403,207 608 810	10,000 250,000	746,15
4 water 5 Stimulation		39,990	608,810 749,053	250,000	898,80 749,05
6 Stimulation 6 Stimulation Flowback &	& Disp	-	111,899	150,000	261,89
8 Mud/Wastewater Disp	•	177,689	56,269		233,95
0 Rig Supervision / Engin		111,522	122,769	15,000	249,29
2 Drlg & Completion Ove		9,591	-	-	9,59
5 Labor	•	141,116	63,942	15,000	220,05
4 Proppant		-	1,155,029	-	1,155,02
5 Insurance		13,489	-	-	13,48
7 Contingency	ant .	-	22,472		22,47
9 Plugging & Abandonme		2 225 720	4.020.570	- -	9.744.00
	TOTAL INTANGIBLES >	3,235,720	4,938,578	570,000	8,744,29
		DRILLING	COMPLETION	PRODUCTION	TOTAL
TANGIBLE	COSTS	COSTS	COSTS	COSTS	COSTS
0 Surface Casing	\$	112,477		-	\$ 112,47
1 Intermediate Casing		316,801	-	-	316,80
2 Drilling Liner		- 622 TO		-	632,19
53 Production Casing 54 Production Liner		632,196			032,19
5 Tubing				140,000	140,00
6 Wellhead		59,645		40,000	99,64
7 Packers, Liner Hangers	•	13,556		20,000	33,55
8 Tanks	•	-	-	-	-
9 Production Vessels	•	-	-	-	-
0 Flow Lines		-	-	-	
71 Rod string		-	-	-	-
'2 Artificial Lift Equipmen	nt .	-		90,000	90,00
73 Compressor 74 Installation Costs					
'5 Surface Pumps		-			
6 Downhole Pumps					
7 Measurement & Meter I	Installation			30,000	30,00
8 Gas Conditioning / Deh		-		-	
9 Interconnecting Facility	-	-	-	20,000	20,00
0 Gathering/Bulk Lines	· 	-	-	-	
1 Valves, Dumps, Control		-	-	-	-
2 Tank / Facility Contains	nent		-	-	-
3 Flare Stack					
4 Electrical / Grounding 5 Communications / SCA	DA	-	-	-	
6 Instrumentation / Safety					
, omety	TOTAL TANGIBLES >	1,134,676	0	340,000	1,474,67
	TOTAL COSTS >	4,370,396	4,938,578	910,000	10,218,97
PARED BY Permian Re	esources Operating, LLC:				
Drilling Engine	eer: PS				
Completions Engine	eer: ML				
Production Engine	eer: DC				
in Banana Omanti	IIC ADDDOVAL				
iian Resources Operati	ng, LLC APPROVAL:				
Co-C		Co-C		VP - Opera	
	WH		JW		CRM
VP - Land & Le		VP - Geoscien			
	BG		SO		
OPERATING PARTN	NER APPROVAL:				
Company Nar	me:		Working Interest (%):	Ta	x ID:
1 7					
Signed	by:		Date:		
Ti	itle:		Approval:	Yes	No (mark one)
		_			<u> </u>

300 N. Marienfeld St., Ste. 1000 Midland, TX 79701 Phone (432) 695-4222 • Fax (432) 695-4063

DATE:	3.31.2023 Michelada Federal Com 1	33H		AFE NO.:	1 rkway: Bone Sprin
WELL NAME:		33H			rkway; Bone Sprin
LOCATION:	Section 11, T20S-R30E			MD/TVD:	9,410' / 22,195'
COUNTY/STATE:	Lea County, New Mexico			LATERAL LENGTH:	15,000'
Permian WI:	TDOG			DRILLING DAYS:	19.6
GEOLOGIC TARGET:	TBSG Drill a horizontal TBSG w	ell and complete with 4	4 stages. AFE include	completion DAYS: s drilling, completions, flow	18.6 back and Initial A
REMARKS:	install cost				
INTANGIBL	F COSTS	DRILLING COSTS	COMPLETION COSTS	PRODUCTION COSTS	TOTAL COSTS
1 Land / Legal / Regulatory		57,069	-	-	\$ 57,00
2 Location, Surveys & Dan		278,338	17,456	-	295,7
4 Freight / Transportation		46,017	42,298	20,000	108,3
5 Rental - Surface Equipme		120,122	208,133	95,000	423,2
6 Rental - Downhole Equip 7 Rental - Living Quarters	pment _	198,477 46,457	57,783 52,637		256,2 99,0
7 Kentar - Elving Quarters 10 Directional Drilling, Su	TVAVS	415,018	- 52,637		415,0
11 Drilling	_	728,329	-		728,3
12 Drill Bits	_	96,788	-	-	96,7
13 Fuel & Power	_	182,546	700,542	-	883,0
14 Cementing & Float Equ	-	235,069	-	-	235,0
15 Completion Unit, Swab		-	379,842	15,000	15,0
16 Perforating, Wireline, S 17 High Pressure Pump Tr		 _	779,842		379,8 119,1
18 Completion Unit, Swab		 _	141,530		141,5
20 Mud Circulation Systen		101,651	-	-	101,6
21 Mud Logging	-	16,936	-	-	16,9
22 Logging / Formation Ev	aluation	7,024	8,057		15,0
23 Mud & Chemicals	-	349,599	423,367	10,000	782,9
24 Water	_	41,989	639,251	300,000	981,2
25 Stimulation	2 Dien	-	786,506	- 1EA (VA)	786,5
26 Stimulation Flowback & 28 Mud/Wastewater Disp	•	186,574	117,494 59,083	150,000	267,4 245,6
28 Mud/ wastewater Disp 30 Rig Supervision/ Engin		117,098	128,908	15,000	245,6
32 Drlg & Completion Ove		10,071	-	-	10,0
35 Labor	-	148,172	67,140	15,000	230,3
54 Proppant	_	-	1,212,780	-	1,212,7
95 Insurance	_	14,164	-	-	14,1
97 Contingency	_	-	23,595	-	23,5
99 Plugging & Abandonm	ent	-	-	-	-
	TOTAL INTANGIBLES >	3,397,506	5,185,507	620,000	9,203,0
TANCIBLE	COSTS	DRILLING COSTS	COMPLETION COSTS	PRODUCTION COSTS	TOTAL COSTS
TANGIBLE 60 Surface Casing	\$	118,101	-	-	\$ 118,1
61 Intermediate Casing	Ψ_	332,642			332,6
62 Drilling Liner	-	-			
63 Production Casing	-	663,806			663,8
64 Production Liner	-	-	-		
65 Tubing	_	-	-	140,000	140,0
66 Wellhead	_	62,628	-	40,000	102,6
67 Packers, Liner Hangers	_	14,234	-	20,000	34,2
68 Tanks	_	-	-	-	-
69 Production Vessels 70 Flow Lines	_				
70 Flow Lines 71 Rod string	_				
72 Artificial Lift Equipmer	nt -			90,000	90,0
73 Compressor	-	-		-	-
74 Installation Costs	-	-	-		
75 Surface Pumps	-	-	-	-	
76 Downhole Pumps	_	-	-	-	
77 Measurement & Meter I		-	-	30,000	30,0
78 Gas Conditioning / Deh				-	-
79 Interconnecting Facility 80 Gathering/Bulk Lines	- Tiping	<u>-</u>		20,000	20,0
81 Valves, Dumps, Control	llers -	<u> </u>			
82 Tank / Facility Containr		-		-	
83 Flare Stack	-				
84 Electrical / Grounding	-	-	-	-	-
85 Communications / SCA	_	<u> </u>			
86 Instrumentation / Safety	y -		-		
	TOTAL TANGIBLES >	1,191,410	0	340,000	1,531,4
	TOTAL COSTS >	4,588,916	5,185,507	960,000	10,734,4
EPARED BY Permian Re	esources Operating, LLC:				
Drilling Engine	eer: PS				
Completions Engine					
Production Engine					
nian Resources Operati					
Co-C		Co-CEC		VP - Operati	
****	WH		JW		CRM
VP - Land & Le	ggal BG	VP - Geoscience	SO		
N OPERATING PARTN					
Company Nar	me:	·	Working Interest (%):	Tax	ID:
Signed	by		Date:		
Signed			Date:		
Ti	itle:		Approval:	Yes	No (mark one
			rr · · ·		

300 N. Marienfeld St., Ste. 1000 Midland, TX 79701 Phone (432) 695-4222 • Fax (432) 695-4063

DATE:	3.31.2023			AFE NO.:	1
WELL NAME:	Michelada Federal Com 13	34H			kway; Bone Sprin
LOCATION:	Section 11, T20S-R30E				9,410' / 22,195'
COUNTY/STATE:	Lea County, New Mexico			LATERAL LENGTH:	15,000'
Permian WI:	-			DRILLING DAYS:	19.6
GEOLOGIC TARGET:	TBSG	11 1 1 11	44 4 AFE: 1 1	COMPLETION DAYS:	18.6
REMARKS:	Drill a horizontal TBSG we install cost	ell and complete with	14 stages. AFE includes	drilling, completions, flow	back and Initial A
		DRILLING	COMPLETION	PRODUCTION	TOTAL
INTANGIBL	E COSTS	COSTS	COSTS	COSTS	COSTS
1 Land / Legal / Regulatory		57,069	-	<u> </u>	\$ 57,00
2 Location, Surveys & Dan	nages	278,338 46,017	17,456 42,298	20.000	295,79
4 Freight / Transportation 5 Rental - Surface Equipme	ent _	120,122	208,133	20,000 95,000	108,33
6 Rental - Downhole Equip		198,477	57,783	-	256,20
7 Rental - Living Quarters	·	46,457	52,637	-	99,0
10 Directional Drilling, Su	rveys	415,018	-	-	415,0
11 Drilling	_	728,329	-	-	728,33
12 Drill Bits 13 Fuel & Power	-	96,788 182,546	700,542		96,78 883,08
14 Cementing & Float Equi	ip –	235,069	-	-	235,00
15 Completion Unit, Swab	-	-	-	15,000	15,00
16 Perforating, Wireline, S		-	379,842	-	379,84
17 High Pressure Pump Tr		-	119,106	-	119,10
18 Completion Unit, Swab,		-	141,530	-	141,53
20 Mud Circulation System	n _	101,651			101,65
21 Mud Logging 22 Logging / Formation Eva	aluation _	16,936 7,024	8,057	-	15,08
23 Mud & Chemicals	-	349,599	423,367	10,000	782,9
24 Water	_	41,989	639,251	300,000	981,24
25 Stimulation		-	786,506	-	786,5
26 Stimulation Flowback &	-	107 574	117,494	150,000	267,49
28 Mud/Wastewater Disposal Rig Supervision/Engin		186,574 117,098	59,083	75.700	245,65
32 Drlg & Completion Ove	_	117,098	128,908	15,000	261,00
35 Labor	_	148,172	67,140	15,000	230,3
54 Proppant	_	-	1,212,780	-	1,212,78
95 Insurance	_	14,164	-	-	14,16
97 Contingency		-	23,595	-	23,59
99 Plugging & Abandonme	_		-	-	
	TOTAL INTANGIBLES >	3,397,506	5,185,507	620,000	9,203,0
TANGIBLE	COSTS	DRILLING COSTS	COMPLETION COSTS	PRODUCTION COSTS	TOTAL COSTS
60 Surface Casing	\$	118,101	-	-	\$ 118,10
61 Intermediate Casing	· -	332,642			332,64
62 Drilling Liner	_	-	-	-	-
63 Production Casing		663,806	-	-	663,80
64 Production Liner	_	-	-	-	-
65 Tubing 66 Wellhead	_	62,628		40,000	140,00 102,62
67 Packers, Liner Hangers	-	14,234		20,000	34,23
68 Tanks	_	-	-	-	-
69 Production Vessels	_	-	-	-	-
70 Flow Lines		-	-	-	
71 Rod string	- <i>.</i>	-	-	-	-
72 Artificial Lift Equipmen 73 Compressor	·· _			90,000	90,00
74 Installation Costs	_			-	
75 Surface Pumps	-	-	-		
76 Downhole Pumps	_	-	-	-	-
77 Measurement & Meter I		-	-	30,000	30,00
78 Gas Conditioning / Deh	-	-	-	-	-
79 Interconnecting Facility 80 Gathering / Bulk Lines	- Iping	 _		20,000	20,00
81 Valves, Dumps, Control	llers _	-	-	-	
82 Tank / Facility Contains					
83 Flare Stack	-	-	-	-	-
84 Electrical / Grounding	-	-	-	-	
85 Communications / SCA		-	-		
86 Instrumentation / Safety		4 404 440	-	740.000	4 504
	TOTAL TANGIBLES >	1,191,410	0	340,000	1,531,4
	TOTAL COSTS >	4,588,916	5,185,507	960,000	10,734,4
EPARED BY Permian Re	esources Operating, LLC:				
Drilling Engine	eer: PS				
Completions Engine					
Production Engine	eer: DC				
ning Paramata On math	THE A PROMAIN				
nian Resources Operati	ng, LLC APPKOVAL:				
Co-C		Co-CE		VP - Operation	
**** * * * * * * * * * * * * * * * * *	WH	T	JW		CRM
VP - Land & Le	egal BG	VP - Geoscience	SO		
N OPERATING PARTN	NER APPROVAL:				
Company Nar			Working Interest (%):	Tax I	D:
1 ,					
Signed	by:		Date:		<u> </u>
T;	itle:		Approval:	Yes	No (mark one
11			ripprovai.	100	



Michelada N/2 & S/2 - Chronology of Communication

August 23, 2023 – Offset Notice sent to all parties outside Michelada Non-Standard Units

August 24, 2023 – Well proposals, JOAs, Com Agreements sent to all parties

August 28, 2023 – Sent lease offers to potential unleased interest in NENE of Section 3 (interest was leased by other party, leases not yet recorded)

August 28, 2023 – Correspondence with Prospector, Parrot Head, Featherstone

August 29, 2023 – Correspondence with ConocoPhillips

August 30, 2023 – Correspondence with Xplor Resources

September 12, 2023 – Correspondence with Geronimo (Purchase offer made)

October 18, 2023 – Correspondence with Xplor Resources

October 24, 2023 – Correspondence with Fortuna (purchased Geronimo interest)

November 6, 2023 – Correspondence with Ellipsis (purchased DENM interest)

STATE OF NEW MEXICO DEPARTMENT OF ENERGY, MINERALS AND NATURAL RESOURCES OIL CONSERVATION DIVISION

APPLICATION OF COLGATE PRODUCTION, LLC FOR COMPULSORY POOLING AND APPROVAL OF A NON-STANDARD SPACING UNIT, EDDY COUNTY, NEW MEXICO.

CASE NOS. 23985 & 23986

SELF-AFFIRMED STATEMENT OF CHRISTOPHER CANTIN

- 1. I am a geologist with Permian Resources Operating, LLC ("Permian Resources"). I am over 18 years of age, have personal knowledge of the matters addressed herein, and am competent to provide this Self-Affirmed Statement. I have previously testified before the New Mexico Oil Conservation Division ("Division") and my credentials as an expert in geology were accepted and made a matter of record.
 - 2. I am familiar with the geological matters that pertain to the above-referenced cases.
- 3. **Exhibit B-1** is a regional locator map that identifies the Michelada project area, in proximity to the Capitan Reef within the Delaware Basin, for the Bone Spring horizontal spacing units that are the subject of this application.
- 4. **Exhibit B-2** is a cross section location map for the proposed horizontal spacing units ("Units") within the Bone Spring formation. The approximate wellbore paths for the proposed **Michelada 5 Fed Com 121H**, **Michelada 5 Fed Com 131H**, **Michelada 5 Fed Com 122H**, **Michelada 5 Fed Com 132H**, **Michelada 5 Fed Com 133H**, **Michelada 5 Fed Com 134H** wells ("Wells") are represented by dashed lines. Existing producing wells in the targeted interval are represented by solid lines. This map identifies the cross-section running from A-A' with the cross-section wells name and a

black line in proximity to the proposed Wells. The pooling units area is defined by blue boxes and are labeled with their respective case numbers.

- 5. **Exhibit B-3** is a Subsea Structure map on the base of the Second Bone Spring formation in TVD subsea with a contour interval of 50 ft. The map identifies the approximate wellbore paths for the proposed Wells with a orange dashed line. It also identifies the location of the cross-section running from A-A' in proximity to the proposed Wells. The data points are indicated by red stars. The map demonstrates the formation is gently dipping to the east-southeast in this area. I do not observe any faulting, pinch-outs, or geologic impediments to developing the targeted intervals with horizontal wells.
- 6. **Exhibit B-4** is a Subsea Structure map on the Third Bone Spring formation in TVD subsea with a contour interval of 50 ft. The map identifies the approximate wellbore paths for the proposed Wells with a red dashed line. It also identifies the location of the cross-section running from A-A' in proximity to the proposed Wells. The data points are indicated by red stars. The map demonstrates the formation is gently dipping to the east-southeast in this area. I do not observe any faulting, pinch-outs, or geologic impediments to developing the targeted intervals with horizontal wells.
- 7. **Exhibit B-5** is a stratigraphic cross-section from A to A' using the representative wells identified on Exhibit B-4. It contains gamma ray, resistivity, and porosity logs. The cross section is oriented from west to east and is hung on the top of the Wolfcamp formation. The proposed landing zones for the Wells are labeled on the exhibit. The approximate well-paths for the proposed Wells are indicated by dashed lines with arrows indicating the drill direction across the unit. This cross-section demonstrates the target intervals are continuous across the Unit.

Released to Imaging: 1/3/2024 3:55:35 PM

8. **Exhibit B-6** is a gun barrel diagram that shows the proposed Wells in the Bone Spring formation.

9. In my opinion, a laydown orientation for the Wells is appropriate to properly develop the subject acreage because of consistent rock properties throughout the Unit and is the preferred fracture orientation in this portion of the trend.

10. Based on my geologic study of the area, the targeted interval underlying the Unit is suitable for development by horizontal wells and the tracts comprising the Unit will contribute more or less equally to the production of the Wells.

11. In my opinion, the granting of Colgate's application will serve the interests of conservation, the protection of correlative rights, and the prevention of waste.

12. The exhibits attached hereto were either prepared by me or under my supervision or were compiled from company business records.

13. I understand this Self-Affirmed Statement will be used as written testimony in this case. I affirm my testimony above is true and correct and is made under penalty of perjury under the laws of the State of New Mexico. My testimony is made as of the date identified next to my signature below.

Christopher Cantin

12/4/2023 Date

Colgate Production, LLC Case No. 23986 Exhibit B-1

Regional Locator Map Michelada 5 Fed Com



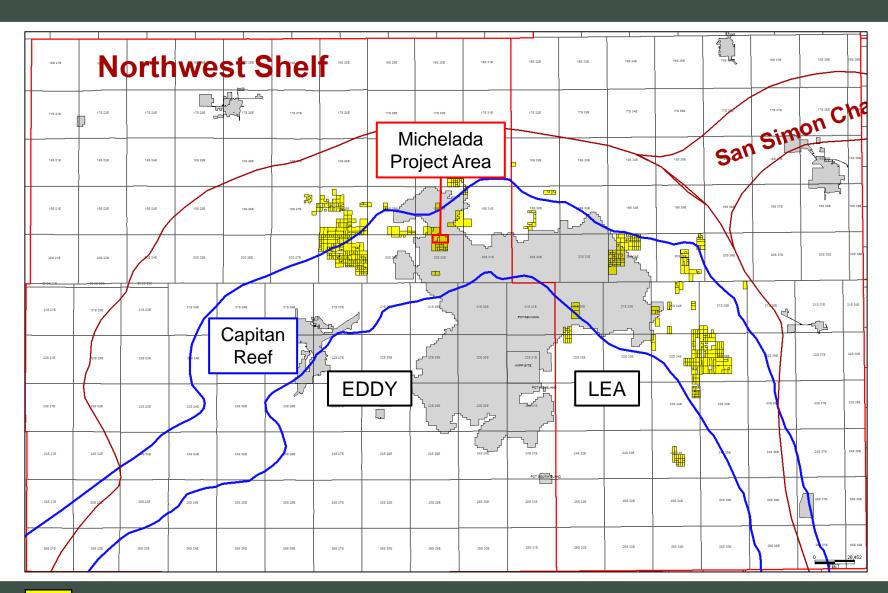
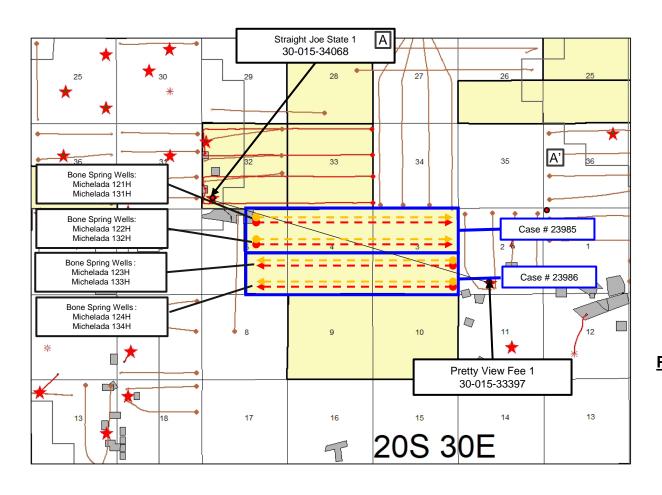


Exhibit B-2 R

Cross-Section Locator Map Michelada 5 Fed Com

Colgate Production, LLC Case No. 23986 Exhibit B-2



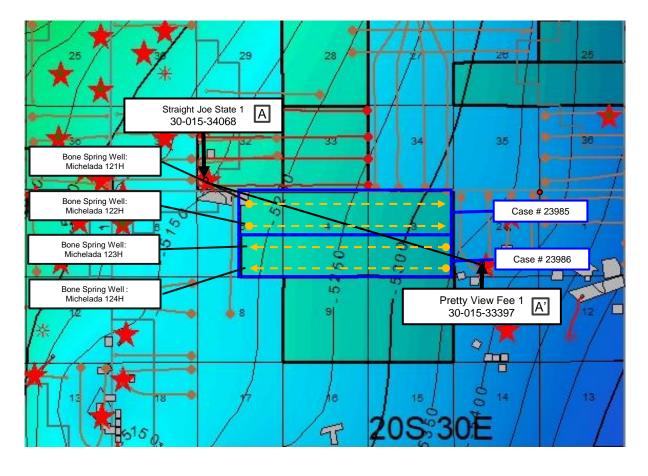
Approximate
Wellbore paths
SBSG
BHL
TBSG
BHL
SBSG
BHL
TBSG
BHL
Control Wells

Permian Resources





Base Second Bone Spring-Structure Map (50' CI) Michelada 5 Fed Com



Approximate Wellbore paths



Producing Wells





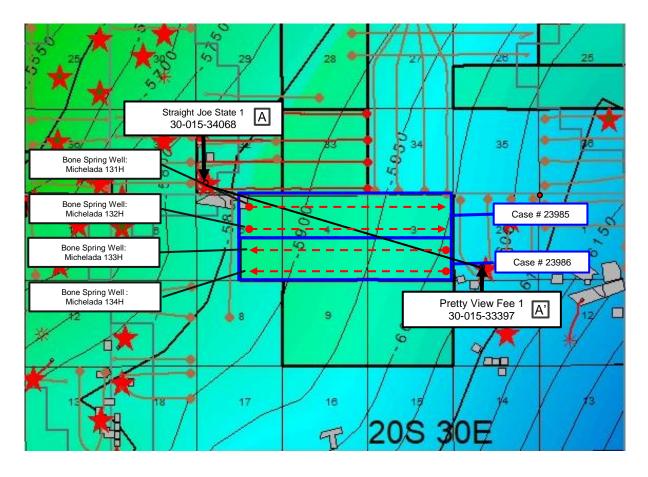


Permian Resources



Top Third Bone Spring— Structure Map Michelada 5 Fed Com






Approximate Wellbore paths



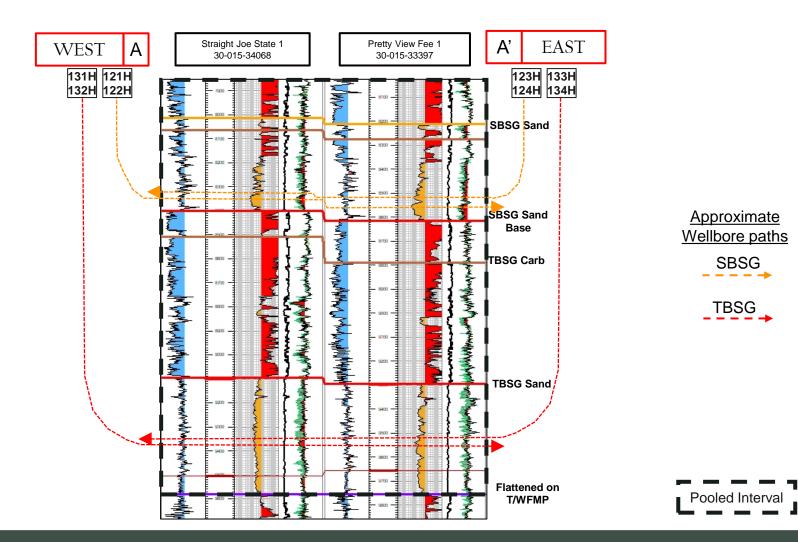
Producing Wells

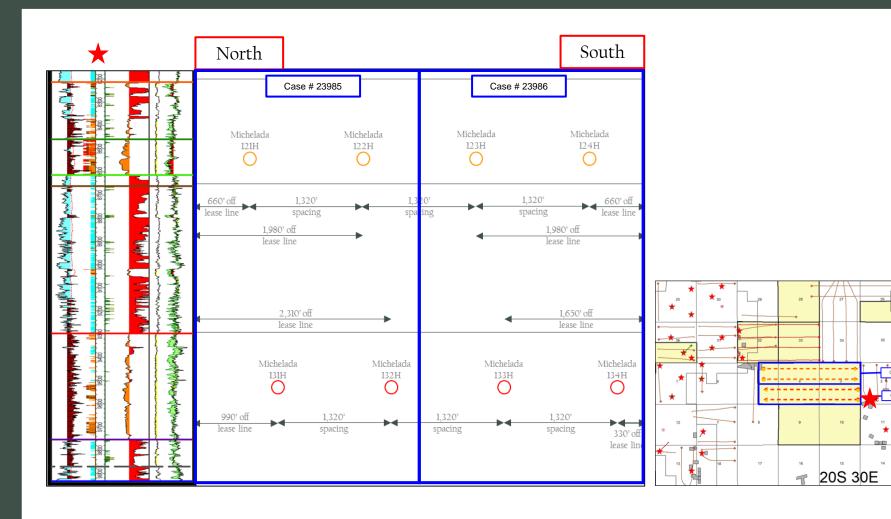




Permian Resources







STATE OF NEW MEXICO DEPARTMENT OF ENERGY, MINERALS AND NATURAL RESOURCES OIL CONSERVATION DIVISION

APPLICATION OF COLGATE PRODUCTION, LLC FOR COMPULSORY POOLING AND APPROVAL OF NON-STANDARD SPACING UNIT, EDDY COUNTY, NEW MEXICO.

CASE NO. 23986

SELF-AFFIRMED STATEMENT OF DANA S. HARDY

- I am attorney in fact and authorized representative of Colgate Production, LLC, the Applicant herein.
- 2. I am familiar with the Notice Letter attached as **Exhibit C-1** and caused the Notice Letter, along with the Application in this case, to be sent to the parties set out in the chart attached as **Exhibit C-2**.
- 3. Exhibit C-2 also provides the date each Notice Letter was sent and the date each return was received.
- 4. Copies of the certified mail green cards and white slips are attached as **Exhibit C- 3** as supporting documentation for proof of mailing and the information provided on Exhibit C-2.
- 5. I also caused the Notice Letter attached as **Exhibit C-4**, along with the Application in this case, to be sent to additional parties offsetting the non-standard spacing unit.
- 6. The chart attached as **Exhibit C-5** lists the additional parties who received the Notice Letter attached as Exhibit C-4.
- 7. Exhibit C-5 also provides the date each Notice Letter was sent and the date each return was received.
- 8. Copies of the certified mail green cards and white slips are attached as **Exhibit C-6** as supporting documentation for proof of mailing and the information provided on Exhibit C-5.
 - 9. Attached as **Exhibit C-7** are waivers of notice from the additional offset interests.

Colgate Production, LLC Case No. 23986 Exhibit C Received by OCD: 1/3/2024 2:51:58 PM

Page 46 of 125

10. On November 14, 2023, I caused a notice to be published to all interested parties in the Carlsbad Current Argus. An Affidavit of Publication from the Legal Clerk of the Carlsbad

Current Argus, along with a copy of the notice publication, is attached as **Exhibit C-8**.

11. I understand this Self-Affirmed Statement will be used as written testimony in the

subject cases. I affirm that my testimony above is true and correct and it made under penalty of

perjury under the laws of the State of New Mexico. My testimony is made as of the date

handwritten next to my signature below.

/s/ Dana S. Hardy

Dana S. Hardy

January 1, 2024

Date



HINKLE SHANOR LLP

ATTORNEYS AT LAW

P.O. BOX 2068

SANTA FE, NEW MEXICO 87504

505-982-4554 (FAX) 505-982-8623

WRITER: Dana S. Hardy, Partner dhardy@hinklelawfirm.com

November 15, 2023

VIA CERTIFIED MAIL RETURN RECEIPT REQUESTED

TO ALL PARTIES ENTITLED TO NOTICE

Case Nos. 23985 - 23986 - Applications of Colgate Production, LLC for Re: Compulsory Pooling and Approval of Non-Standard Spacing Unit, Eddy

County, New Mexico

To whom it may concern:

This letter is to advise you that the enclosed applications were filed with the New Mexico Oil Conservation Division. The hearing will be conducted on **December 7, 2023**, beginning at 8:15 a.m.

Hearings are currently conducted remotely. To participate in the electronic hearing, see the instructions posted on the OCD Hearings website: https://www.emnrd.nm.gov/ocd/hearing-info/. You are not required to attend this hearing, but as an owner of an interest that may be affected by this application, you may appear and present testimony. Failure to appear at that time and become a party of record will preclude you from challenging the matter at a later date.

Pursuant to Division Rule 19.15.4.13.B, a party who intends to present evidence at the hearing shall file a pre-hearing statement and serve copies on other parties, or the attorneys of parties who are represented by counsel, at least four business days in advance of a scheduled hearing, but in no event later than 5:00 p.m. Mountain Time, on the Thursday preceding the scheduled hearing The statement must be submitted the OCD E-Permitting through system (https://www.apps.emnrd.nm.gov/ocd/ocdpermitting/) or via ocd.hearings@emnrd.nm.gov and should include: the names of the parties and their attorneys, a concise statement of the case, the names of all witnesses the party will call to testify at the hearing, the approximate time the party will need to present its case, and identification of any procedural matters that are to be resolved prior to the hearing.

If you have any questions about this application, please contact Mason Maxwell, New Mexico Landman, Permian Resources – 432-400-0188, mason.maxwell@permianres.com.

Sincerely,

/s/ Dana S. Hardy

Dana S. Hardy

Colgate Production, LLC Case No. 23986 Exhibit C-1

Enclosure

PO BOX 10 ROSWELL NEW MEXICO 88202 (575) 622-6510 FAX (575) 623-9332

7601 JEFFERSON ST NE · SUITE 180 ALBUQUERQUE, NEW MEXICO 87109 505-858-8320 (FAX) 505-858-8321

PO BOX 2068 SANTA FE, NEW MEXICO 87504 (505) 982-4554 FAX (505) 982-8623

STATE OF NEW MEXICO DEPARTMENT OF ENERGY, MINERALS AND NATURAL RESOURCES OIL CONSERVATION DIVISION

APPLICATIONS OF COLGATE PRODUCTION, LLC FOR COMPULSORY POOLING AND APPROVAL OF NON-STANDARD SPACING UNIT, EDDY COUNTY, NEW MEXICO.

CASE NOS. 23985 & 23986

NOTICE LETTER CHART

PARTY	NOTICE LETTER SENT	RETURN RECEIVED
Julia Ann Hightower Barnett	11/15/23	Per USPS Tracking
2502 Auburn Pl		(Last Checked 12/28/23):
Midland, TX 79705		
		12/14/23 – Item being
		returned to sender.
Julia Ann Hightower Barnett	11/15/23	11/27/23
905 Pine Ct		
Midland, TX 79705		
Big Three Energy Group, LLC	11/15/23	11/27/23
PO Box 429		
Roswell, NM 88202		
Bureau of Land Management	11/15/23	11/20/23
301 Dinosaur Trl		
Santa Fe, NM 87508		
COG Operating LLC	11/15/23	11/27/23
Attn: NM - OBO		
600 W. Illinois Ave.		
Midland, TX 79701		
Concho Oil & Gas LLC	11/15/23	12/01/23
Attn: NM - OBO		
600 W. Illinois Ave.		
Midland, TX 79701		
ConocoPhillips Company	11/15/23	11/29/23
Attn: NM - OBO		
600 W. Illinois Ave.		
Midland, TX 79701		
Ellipsis U.S. Onshore	11/15/23	Per USPS Tracking
3500 Maple Avenue, Suite 1080		(Last Checked 12/28/23):
Dallas, Texas 75219		
		11/20/23 – Delivery
		attempted.
Diane Farrell	11/15/23	12/20/23
19 McLennan Oak		
San Antonio, TX 78240		Return to sender.

Colgate Production, LLC Case No. 23986 Exhibit C-2

STATE OF NEW MEXICO DEPARTMENT OF ENERGY, MINERALS AND NATURAL RESOURCES OIL CONSERVATION DIVISION

APPLICATIONS OF COLGATE PRODUCTION, LLC FOR COMPULSORY POOLING AND APPROVAL OF NON-STANDARD SPACING UNIT, EDDY COUNTY, NEW MEXICO.

CASE NOS. 23985 & 23986


NOTICE LETTER CHART

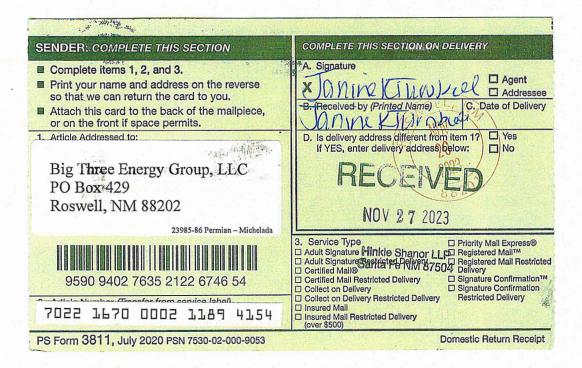
William L. Farrell 1501 Calling CIR	11/15/23	11/21/23
Rockwall, TX 75087		
Occidental Permian LP	11/15/23	12/18/23
5 Greenwood Plaza, Suite 110		
Houston, TX 77046		Return to sender.
Osprey Oil & Gas LLC	11/15/23	Per USPS Tracking
707 N. Carrizo St.		(Last Checked 12/28/23):
Midland, TX 79701		
		11/18/23 – Delivered to
		individual at the address.
Parrothead Properties, LLC	11/15/23	11/27/23
PO Box 429		
Roswell, NM 88202		
Pitch Energy Corp	11/15/23	12/04/23
PO Box 304		
Artesia, NM 88210-1963		Return to sender.
Prospector, LLC	11/15/23	11/27/23
PO Box 429		
Roswell, NM 88202		
Rojo LLC	11/15/23	12/11/23
PO Box 429		
Roswell, NM 88202		Return to sender.
State Land Office	11/15/23	11/27/23
310 Old Santa Fe Trl		
Santa Fe, NM 87501		1 1 1 2 2 2
XTO Holdings, LLC	11/15/23	11/27/23
22777 Springwoods Village Pkwy		
Spring, TX 77389-1425		
Xplor Resources, LLC	11/15/23	11/27/23
1104 North Shore Dr		
Carlsbad, NM 88220		
Zimmerman M Trust	11/15/23	12/04/23
15 E 15th St Ste 3300		
Tulsa, OK 74119-4001		Return to sender.

Received by OCD: 1/3/2024 2:51:58 PM

4747	For delivery information, visit our website at www.usps.com®.
	OFFICIAL USE
7	Certified Mail Fee
JEZU UUUE.	Extra Services & Fees (check box, add fee as appropriate) Return Receipt (hardcopy) Return Receipt (electronic) Certified Mail Restricted Delivery \$ Adult Signature Required Adult Signature Restricted Delivery \$ Postage \$ Total Postage and Fees
705	S S Julia Ann Hightower Barnett 905 Pine Ct Midland, TX 79705 Z 23985-86 Permian – Michelada

SENDER: COMPLETE THE ON	COMPLETE THIS SECTION ON DELIVERY
 Complete items 1, 2, and 3. Print your name and address on the reverse so that we can return the card to you. Attach this card to the back of the mailpiece, or on the front if space permits. Article Addressed to: Julia Ann Hightower Barnett 905 Pine Ct Midland, TX 79705 	A. Signature X. Agent Addressee B. Received by (Printed Name) C. Date of Delivery 11-2/-23 D. Is delivery address different from item 1? Yes If YES, enter delivery address below: NOV 27 2023
9590 9402 7635 2122 6746 92 2 Article Number (Transfer from service label) 7022 1670 0002 1389 4347 PS Form 3811, July 2020 PSN 7530-02-000-9053	3. Service Type Filinkle Shanor LLE Priority Mall Express® □ Adult Signature Santa Fe NM 875 [IZ] Registered Mail™ □ Adult Signature Restricted Delivery □ Certified Mall® □ Certified Mall® Estricted Delivery □ Collect on Delivery □ Signature Confirmation™ □ Collect on Delivery □ Signature Confirmation Restricted Delivery □ Insured Mail □ Insured Mail Restricted Delivery (over \$500) □ Domestic Return Receipt





8 0	CERTIFIED MAIL® RECEIPT Domestic Mail Only
<u> </u>	For delivery information, visit our website at www.usps.com®.
	OFFICIAL USE
1189	Certified Mail Fee
	Extra Services & Fees (check box, add fee as appropriate) Return Receipt (hardcopy) \$
000	□ Return Receipt (electronic) \$ Postmark □ Certified Mail Restricted Delivery \$ Here □ Adult Signature Required \$
	Adult Signature Restricted Delivery \$
1670	Postage \$
긤	Total Postage and Fees
7022	Sent.To Bureau of Land Management 301 Dinosaur Ttl
, r-	Santa Fe, NM 87508 C 23985-86 Permian – Michelada
	PS Form 3800, April 2015 PSN 7530-02-000-9047 See Reverse for Instructions

	NE CONTRACTOR CONTRACT
SENDER: COMPLETE THIS SECTION	COMPLETE THIS SECTION ON DELIVERY
Complete items 1, 2, and 3. Print your name and address on the reverse so that we can return the card to you. Attach this card to the back of the mailpiece, or on the front if space permits. Article Addressed to: Bureau of Land Management	A. Signature X. Shaw More Agent Addressee B. Received by (Printed Name) C. Date of Delivery D. Is delivery address different from item 1? Yes If YES, enter delivery address below: No
301 Dinosaur Trl Santa Fe, NM 87508 23985-86 Permian – Michelada	NOV 2 0 2023
9590 9402 7635 2122 6746 09	3. Service Type □ Adult Signature Hinkle Shanor LLD Registered Mail™ □ Adult Signature Pastricted Delivery □ Certified Mail® Santa Fe Will 8755 Delivery □ Certified Mail Restricted Delivery □ Collect on Delivery □ Signature Confirmation™ □ Signature Confirmation
2. Article Number (Transfer from service Jahel) 7022 1670 0002 1189 6608	☐ Collect on Delivery Restricted Delivery ☐ Insured Mail ☐ Insured Mail Restricted Delivery (over \$500)
PS Form 3811, July 2020 PSN 7530-02-000-9053	Domestic Return Receipt

낕	U.S. Postal Service To CERTIFIED MAIL® RECEIPT Domestic Mail Only
卫	For delivery information, visit our website at www.usps.com ^o . OFFICIAL USE Certified Mail Fee
0000 1189	\$ Extra Services & Fees (check box, add fee as appropriate) Return Receipt (inardcopy) \$ Return Receipt (electronic) \$ Certified Mail Restricted Delivery \$ Adult Signature Required \$ Adult Signature Restricted Delivery \$
1670	Postage \$ Total Postage and Fees \$
7022	Scot To COG Operating LLC S
	PS Form 3800, April 2015 PSN 7530-02-000-9047 See Reverse for Instructions



гū	CERTIFIED MAIL® RE(Domestic Mail Only	CEIPT
6615	For delivery information, visit our websit	e at www.usps.com®.
1189	Certified Mail Fee	- UJE
	Extra Services & Fees (check box, add fee as appropriate) Return Receipt (hardcopy)	Postmark
000	Adult Signature Required \$Adult Signature Restricted Delivery \$	Here
1670	Postage \$ Total Postage and Fees \$	The state of the s
7022	Sent To	
	PS Form 3800, April 2015 PSN 7530-02-000-9047	See Reverse for Instructions

SENDER: COMPLETE THIS SECTION	COMPLETE THIS SECTION ON DELIVERY	
 Complete items 1, 2, and 3. Print your name and address on the reverse so that we can return the card to you. Attach this card to the back of the mailpiece, or on the front if space permits. Article Addressed to: Concho Oil & Gas LLC Attn: NM - OBO 600 W. Illinois Ave. 	A. Signature X Agent Addressee B. Received by (Printed Name) D. Is delively address different from item 1? If YES, enter delivery address below: Agent Addressee Addressee B. Received by (Printed Name) C. Date of Delivery D. Is delively address below: The Agent Addressee Addressee	
Midland, TX 79701	DEC 01 2023	
9590 9402 7635 2122 6746 47	3. Service Type ☐ Adult Signature ☐ Adult Signature ☐ Adult Signature ☐ Adult Signature Reside of Delivery ☐ Certified Mail® ☐ Certified Mail Restricted Delivery ☐ Collect on Delivery ☐ Collect on Delivery Restricted Delivery ☐ Collect on Delivery Restricted Delivery ☐ Collect on Delivery Restricted Delivery	
2. Article Number (Transfer from service label) 7022 1670 0002 1189 6615	☐ Insured Mail Restricted Delivery (over \$500)	
PS Form 3811, July 2020 PSN 7530-02-000-9053	Domestic Return Receipt	

4079	CERTIFIED MAIL® RECEIPT Domestic Mail Only		
국	For delivery information, visit our website at www.usps.com®.		
1189	OFFICIAL USE Certified Mail Fee s		
7,670 0002	Extra Services & Fees (check box, add fee as appropriate) Return Receipt (hardcopy) \$ Postmark Return Receipt (electronic) \$ Postmark Adult Signature Required \$ Postage Adult Signature Restricted Delivery \$ Postage Total Postage and Fees		
7022	Sent To ConocoPhillips Company Attn: NM - OBO 600 W. Illinois Ave. Midland, TX 79701 23985-86 Permian - Michelada		
	PS Form 3800, April 2015 PSN 7530-02-000-9047 See Reverse for Instruction	ons	



4777	U.S. Postal Service™ CERTIFIED MAIL® RECEIPT Domestic Mail Only For delivery information, visit our website at www.usps.com®.
0002 1189	Certified Mail Fee \$ Extra Services & Fees (check box, add fee as appropriate) Return Receipt (hardcopy) Return Receipt (electronic) Certified Mail Restricted Delivery \$ Adult Signature Required \$ Adult Signature Restricted Delivery \$ Postage
1670	\$ Total Postage and Fees
7022	\$ Sent.To. William L. Farrell 1501 Calling CIR Rockwall, TX 75087 23985-86 Permian – Michelada
70.	1501 Calling CIR Rockwall, TX 75087

SENDER: COMPLETE THIS SECTION	COMPLETE THIS SECTION ON DELIVERY
Complete items 1, 2, and 3. Print your name and address on the reverse so that we can return the card to you. Attach this card to the back of the mailpiece, or on the front if space permits. Article Addressed to: William L. Farrell 1501 Calling CIR Rockwall, TX 75087	A. Signature X
9590 9402 7635 2122 6460 33 2 Article Number (Transfer from service labor) 7022 1670 0002 1189 4116	3. Service Type Hinkle Shanor LLP Priority Mall Express® Registered Mail™ Registered Mail™ Registered Mail® Registered Mail® Registered Mail® Restricted Delivery Signature Confirmation™ Signature Confirmation™ Signature Confirmation Restricted Delivery Insured Mail
PS Form 3811, July 2020 PSN 7530-02-000-9053	(over \$500) Domestic Return Receipt

E E	U.S. Postal Service™ CERTIFIED MAIL® RECEIPT Domestic Mail Only
1	For delivery information, visit our website at www.usps.com®.
1189	Certified Mail Fee
70	Extra Services & Fees (check box, add fee as appropriate) Return Receipt (inardcopy) \$ Return Receipt (electronic) \$ Certified Mall Restricted Delivery \$ Adult Signature Required \$ Adult Signature Restricted Delivery \$ Postage \$ Total Postage and Fees
702	Sept To Si Parrothead Properties, LLC PO Box 429 Roswell, NM 88202 23985-86 Permian – Michelada
	PS Form 3800, April 2015 PSN 7530-02-000-9047 See Reverse for Instructions



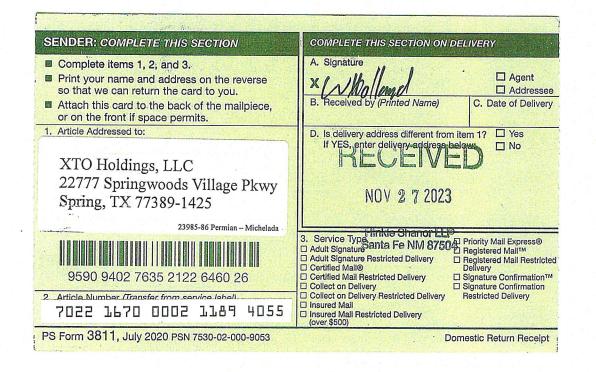




면	U.S. Postal Service [™] CERTIFIED MAIL [®] RECEIPT Domestic Mail Only
7	For delivery information, visit our website at www.usps.com®.
0002 1189	Certified Mall Fee \$ Extra Services & Fees (check box, add fee as appropriate) Return Receipt (hardcopy) Return Receipt (electronic) Certified Mall Petricus Pulisaria
1670 OC	Adult Signature Required \$ Here Adult Signature Restricted Delivery \$ Postage Total Postage and Fees
7022	Se Si State Land Office 310 Old Santa Fe Tri Santa Fe, NM 87501 Ci 23985-86 Permian – Michelada
	PS Form 3800, April 2015 PSN 7530-02-000-9047 See Reverse for Instructions



155	U.S. Postal Service [™] CERTIFIED MAIL [®] RECEIPT Domestic Mail Only
무	For delivery information, visit our website at www.usps.com®.
<u>-</u>	OFFICIAL USE
118	Certified Mall Fee
000	Extra Services & Fees (check box, add fee as appropriate) Return Receipt (hardcopy) \$ Return Receipt (electronic) \$ Certified Mall Restricted Delivery \$ Adult Signature Required \$
1670	Adult Signature Restricted Delivery \$ Postage \$
	Total Postage and Fees
7022	Se
	PS Form 3800, April 2015 PSN 7530-02-000-9047 See Reverse for Instructions



1062	U.S. Postal Service [™] CERTIFIED MAIL [®] RECEIPT Domestic Mail Only				
井	For delivery information, visit our website at www.usps.com®.				
п_	OFFICIAL USE				
1670 0002 1189	Certified Mall Fee \$ Extra Services & Fees (check box, add fee as appropriate) Return Recelpt (hardcopy) \$ Return Recelpt (electronic) \$ Certified Mall Restricted Delivery \$ Adult Signature Required \$ Adult Signature Restricted Delivery \$ Postage \$ \$ Total Postage and Fees				
7022	\$ Sr Xplor Resources, LLC \$ 1104 North Shore Dr Carlsbad, NM 88220 \$\tilde{C}\$ 23985-86 Permian – Michelada				
	PS Form 3800, April 2015 PSN 7530-02-000-9047 See Reverse for Instructions				



4	mestic Mail Only delivery information, visit our website	at www.usps.com®.
	OFFICIAL	USE
Certifie	ed Mail Fee	
LAUGE	Services & Fees (check box, add fee as appropriate) urn Receipt (hardcopy)	
	turn Receipt (electronic) \$	Postmark
Cer	rtified Mail Restricted Delivery \$	Here
Adu	uit Signature Required \$	- Y / A
	ult Signature Restricted Delivery \$	
Postag \$ Total I	ge .	
Total F	Postage and Fees	2 1
Sr-47	TA .	The state of the s
Š	Pitch Energy Corp	
-	PO Box 304 Artesia, NM 88210-1963	
tō	23985-86 Pennian – Michelada	

HINKLE SHANOR LLP
ATTORNEYS AT LAW
POST OFFICE BOX 2068
SANTA FE, NEW MEXICO 87504

RECEIVED

DEC 4 2023

Hinkle Shanor LLP Santa Fe NM 87504



	Domestic Mail Only				
٦	For delivery information, visit our website	at www.usps.com®.			
-	OFFICIAL	. USE			
	Certified Mail Fee				
1	\$				
- 11	Extra Services & Fees (check box, add fee as appropriate)	The second second			
1	Return Receipt (hardcopy) \$	D. Marie			
3	Certified Mall Restricted Delivery \$	Postmark Here			
	Adult Signature Required \$	Hele			
	Adult Signature Restricted Delivery \$	147 7 2 1 1 2			
	Postage	A M. Day			
. !	\$	100			
	Total Postage and Fees				
	\$	The state of the s			
	Sent To				
	Zimmerman M Trust				
	S Zimmerman M Trust 15 E 15th St Ste 3300				
- 1	Tulsa, OK 74119-4001				
- 1	23985-86 Permian - Michelada				

HINKLE SHANOR LLP
ATTORNEYS AT LAW
POST OFFICE BOX 2068
SANTA FE, NEW MEXICO 87504

RECEIVED

DEC 4 2023

Hinkle Shanor LLP Santa Fe NM 87504

_. 9325089946801201



][U.S. Postal Service [™] CERTIFIED MAIL [®] RECEIPT Domestic Mail Only
0002 1189 7506	For delivery information, visit our website at www.usps.com®. Certified Mail Fee \$ Extra Services & Fees (check box, add fee as appropriate) Return Receipt (nardcopy) \$ Return Receipt (electronic) \$ Certified Mail Restricted Delivery \$ Adult Signature Required \$ Adult Signature Restricted Delivery \$ Adult Signature Restricted Delivery \$
7022 1670	Postage \$ Total Postage and Fees \$ S Julia Ann Hightower Barnett 2502 Auburn Pl Midland, TX 79705 C 23985-86 Permian – Michelada

USPS Tracking®

FAQs >

Remove X

Tracking Number:

70221670000211897506

Copy Add to Informed Delivery (https://informeddelivery.usps.com/)

Latest Update

This is a reminder to arrange for redelivery of your item or your item will be returned to sender.

Get More Out of USPS Tracking:

USPS Tracking Plus®

Delivery Attempt

Reminder to Schedule Redelivery of your item

November 23, 2023

Notice Left (No Authorized Recipient Available)

MIDLAND, TX 79705 November 18, 2023, 2:38 pm

Arrived at USPS Regional Facility

MIDLAND TX DISTRIBUTION CENTER November 17, 2023, 5:06 pm

Departed USPS Facility

ALBUQUERQUE, NM 87101 November 16, 2023, 8:05 am

Arrived at USPS Facility

ALBUQUERQUE, NM 87101 November 15, 2023, 10:35 pm

Hide Tracking History

Feedback

What Do USPS Tracking Statuses Mean? (https://faq.usps.com/s/article/Where-is-my-package)

Text & Email Updates	~
USPS Tracking Plus®	~
Product Information	~
See Less ^	
Track Another Package	
Enter tracking or barcode numbers	

Need More Help?

Contact USPS Tracking support for further assistance.

FAQs



USPS Tracking[®]

FAQs >

Remove X

Tracking Number:

70221670000211894086

Copy Add to Informed Delivery (https://informeddelivery.usps.com/)

Latest Update

We were unable to deliver your package at 5:03 pm on November 20, 2023 in DALLAS, TX 75219 because the business was closed. We will redeliver on the next business day. No action needed.

Get More Out of USPS Tracking:

USPS Tracking Plus®

Delivery Attempt

Redelivery Scheduled for Next Business Day

DALLAS, TX 75219 November 20, 2023, 5:03 pm

Redelivery Scheduled for Next Business Day

DALLAS, TX 75219 November 20, 2023, 4:27 pm

In Transit to Next Facility

November 19, 2023

Departed USPS Regional Facility

DALLAS TX DISTRIBUTION CENTER November 18, 2023, 5:06 am

Arrived at USPS Regional Facility

DALLAS TX DISTRIBUTION CENTER November 17, 2023, 9:27 am

Departed USPS Facility

ALBUQUERQUE, NM 87101

November 16, 2023, 8:05 am

Arrived at USPS Facility

ALBUQUERQUE, NM 87101 November 15, 2023, 10:35 pm

Hide Tracking History

What Do USPS Tracking Statuses Mean? (https://faq.usps.com/s/article/Where-is-my-package)

Text & Email Updates	~
USPS Tracking Plus®	~
Product Information	~
See Less ^	
rack Another Package	
Enter tracking or barcode numbers	

Need More Help?

Contact USPS Tracking support for further assistance.

FAQs

193	U.S. Postal Service [™] CERTIFIED MAIL [®] RECEIPT Domestic Mail Only				
7	For delivery information, visit our website at www.usps.com®.				
0002 1189	Certified Mail Fee \$ Extra Services & Fees (check box, add fee as appropriate) Return Recelpt (hardcopy) Return Recelpt (electronic) Certified Mail Restricted Delivery Adult Signature Required Adult Signature Restricted Delivery Adult Signature Restricted Signature Restricted Signature Restricted Signature Restricted Signature Restricted S				
1670	Postage \$ Total Postage and Fees				
7022	Diane Farrell S 19 McLennan Oak San Antonio, TX 78240 C 23985-86 Pennian – Micbelada				

USPS Tracking®

FAQs >

Remove X

Tracking Number:

70221670000211894093

Copy Add to Informed Delivery (https://informeddelivery.usps.com/)

Latest Update

The customer has requested that the Postal Service redeliver this item on December 1, 2023 in SAN ANTONIO, TX 78240.

Get More Out of USPS Tracking:

USPS Tracking Plus®

Processing at Destination

Redelivery Scheduled

SAN ANTONIO, TX 78240 November 28, 2023

Reminder to Schedule Redelivery of your item

November 23, 2023

Notice Left (No Authorized Recipient Available)

SAN ANTONIO, TX 78240 November 18, 2023, 12:42 pm

Arrived at USPS Regional Facility

SAN ANTONIO TX DISTRIBUTION CENTER November 17, 2023, 10:44 am

Departed USPS Facility

ALBUQUERQUE, NM 87101 November 16, 2023, 8:05 am

Arrived at USPS Facility

ALBUQUERQUE, NM 87101 November 15, 2023, 10:35 pm

Hide Tracking History

What Do USPS	Tracking	Statuses Mean?	(https://faq.u	sps.com/s/article	e/Where-is-my-pa	ckage)
--------------	-----------------	-----------------------	----------------	-------------------	------------------	--------

Text & Email Updates	~
USPS Tracking Plus®	~
Product Information	~
See Less ^	
Track Another Package	
Enter tracking or barcode numbers	

Need More Help?

Contact USPS Tracking support for further assistance.

FAQs

4709	U.S. Postal Service [™] CERTIFIED MAIL® RECEIPT Domestic Mail Only
7	For delivery information, visit our website at www.usps.com®.
<u>_</u>	OFFICIAL USE
1189	Certified Mail Fee
2000	Extra Services & Fees (check box, add fee as appropriate) Return Receipt (hardcopy) \$ Return Receipt (electronic) \$ Certified Mail Restricted Delivery \$ Adult Signature Required \$ Adult Signature Restricted Delivery \$ Postage
1670	\$ Total Postage and Fees
7022 1	Si Occidental Permian LP Si Occidental Permian LP 5 Greenwood Plaza, Suite 110 Houston, TX 77046 23985-86 Permian – Michelada

FAQs >

Remove X

Tracking Number:

70221670000211894109

Copy Add to Informed Delivery (https://informeddelivery.usps.com/)

Latest Update

We could not access the delivery location to deliver your package at 4:24 pm on November 20, 2023 in HOUSTON, TX 77011. We will redeliver on the next delivery day. No action needed.

Get More Out of USPS Tracking:

USPS Tracking Plus®

Alert

No Access to Delivery Location

HOUSTON, TX 77011 November 20, 2023, 4:24 pm

Arrived at USPS Regional Facility

NORTH HOUSTON TX DISTRIBUTION CENTER November 18, 2023, 4:09 pm

In Transit to Next Facility

November 17, 2023

Departed USPS Facility

ALBUQUERQUE, NM 87101 November 16, 2023, 8:05 am

Arrived at USPS Facility

ALBUQUERQUE, NM 87101 November 15, 2023, 10:35 pm Feedback

Hide Tracking History

What Do USPS Tracking Statuses Mean? (https://faq.usps.com/s/article/Where-is-my-package)

Text & Email Updates	~
USPS Tracking Plus®	~
Product Information	~
See Less ^	
Track Another Package	
Enter tracking or barcode numbers	

Need More Help?

Contact USPS Tracking support for further assistance.

4130	U.S. Postal Service™ CERTIFIED MAIL® RECE Domestic Mail Only	EIPT
=	For delivery information, visit our website a	t www.usps.com®.
1189	Certified Mall Fee \$ Extra Services & Fees (check box, add fee as appropriate)	USE
000	Return Receipt (hardcopy) Return Receipt (electronic) Certified Mail Restricted Delivery Adult Signature Required Adult Signature Restricted Delivery \$	Postmark Here
1670	Postage \$	man of
	Total Postage and Fees \$ Sent.To	S. Commence of the Commence of
7022	S Osprey Oil & Gas LLC 707 N. Carrizo St. Midland, TX 79701 Z 23985-86 Pennian - Michelada	
	PS Form 3800, April 2015 PSN 7530-02-000-9047	See Reverse for Instructions

FAQs >

Remove X

Tracking Number:

70221670000211894130

Copy Add to Informed Delivery (https://informeddelivery.usps.com/)

Latest Update

Your item was delivered to an individual at the address at 9:07 am on November 18, 2023 in MIDLAND, TX 79701.

Get More Out of USPS Tracking:

USPS Tracking Plus®

Delivered

Delivered, Left with Individual

MIDLAND, TX 79701 November 18, 2023, 9:07 am

Arrived at USPS Regional Facility

MIDLAND TX DISTRIBUTION CENTER November 17, 2023, 5:05 pm

Departed USPS Facility

ALBUQUERQUE, NM 87101 November 16, 2023, 8:05 am

Arrived at USPS Facility

ALBUQUERQUE, NM 87101 November 15, 2023, 10:35 pm

Hide Tracking History

What Do USPS Tracking Statuses Mean? (https://faq.usps.com/s/article/Where-is-my-package)

Feedback

Text & Email Updates	~
USPS Tracking Plus®	~
Product Information	~
See Less ^	
Track Another Package	
Enter tracking or barcode numbers	

Need More Help?

Contact USPS Tracking support for further assistance.



FAQs >

Remove X

Tracking Number:

70221670000211894031

Copy Add to Informed Delivery (https://informeddelivery.usps.com/)

Latest Update

Your package is moving within the USPS network and is on track to be delivered to its final destination. It is currently in transit to the next facility.

Get More Out of USPS Tracking:

USPS Tracking Plus®

Moving Through Network

In Transit to Next Facility

December 1, 2023

Arrived at USPS Regional Facility

COPPELL TX DISTRIBUTION CENTER November 27, 2023, 5:33 pm

Addressee Unknown

ROSWELL, NM 88201 November 20, 2023, 11:23 am

Departed USPS Regional Facility

LUBBOCK TX DISTRIBUTION CENTER November 18, 2023, 5:50 am

Arrived at USPS Regional Facility

LUBBOCK TX DISTRIBUTION CENTER November 17, 2023, 7:55 am

Departed USPS Facility

ALBUQUERQUE, NM 87101 November 16, 2023, 8:05 am

Arrived at USPS Facility

ALBUQUERQUE, NM 87101 November 15, 2023, 10:35 pm

Hide Tracking History

What Do USPS Tracking Statuses Mean? (https://faq.usps.com/s/article/Where-is-my-package)

Text & Email Updates	~
USPS Tracking Plus®	~
Product Information	~
See Less ^	
Track Another Package	
Enter tracking or barcode numbers	

Need More Help?

Contact USPS Tracking support for further assistance.



HINKLE SHANOR LLP ATTORNEYS AT LAW POST OFFICE BOX 2068 SANTA FE, NEW MEXICO 87504

RECEIVED

DEC 2 0 2023

Hinkle Snarry Santa Fe NM 87504 Hinkle Shangf LLP





7022 1670 0002 1189 4093

US POSTAGE MIPITNEY BOWES ZIP 87501 02 7H

0006052409

Diane Farrell 19 McLennan Oak San Antonio, TX 78240

23985-86 Pt # 1 X I E

DE 1

0012/00/25

RETURN TO SENDER MALLAIMED UNABLE TO FORWARD

UNC

79240\$\$**20\$**>E685

BC: 87504206868 *0268-02316-19-49 հայնկընկնեցեւՈւյթիկեկիցինկնկնիցը, դիներհենը

For delivery information, visit our we	bsite at www.usps.com [®] .
OFFICIA	LUSE
Certified Mail Fee	red at the Land of the
xtra Services & Fees (check box, add fee as appropri	late)
Return Receipt (hardcopy) \$	
Return Receipt (electronic) \$	Postmark Here
Certified Mail Restricted Delivery \$	a de la companya della companya della companya de la companya della companya dell
Adult Signature Restricted Delivery \$	1 700
Postage	196
Total Postage and Fees	
	A HOUSE AND A SECOND AND A SECOND ASSESSMENT OF THE SECOND ASSESSMENT O
Sprid To	
Pitch Energy Corp PO Box 304	
Artesia, NM 88210-1963	

HINKLE SHANOR LLP
ATTORNEYS AT LAW
POST OFFICE BOX 2068
SANTA FE, NEW MEXICO 87504

RECEIVED

DEC 4 2023

Hinkle Shanor LLP Santa Fe NM 87504





HINKLE SHANOR LLP

ATTORNEYS AT LAW
POST OFFICE BOX 2068
SANTA FE, NEW MEXICO 87504



_C 1 1 2023

inkle Shanor LLP

_.9466922182331169

7022 1670 0002 1189 4031

FIRST-CLASS

US POSTAGE MAPITNEY BOWES

ULL 87501 \$ 008.770
02 7H
0006052409 NOV 15 2023

Rojo LLC PO Box 429 Roswell, NM 88202

NIXIE

750 FE 1

0011/27/23

RETURN TO SENDER ATTEMPTED - NOT KNOWN -UNASLE TO FORWARD

ANK EC: 27504206868

*6268-62323-13-45

<u> Սակրգորիոնիիկիկիրիդներինիկը։</u>

CERTIFIED MAIL® RECEIPT 3966 Domestic Mail Only For delivery information, visit our website at www.usps.com®. 1189 Certified Mail Fee Extra Services & Fees (check box, add fee as appropriate) Return Receipt (hardcopy) 밉 Return Receipt (electronic) Postmark ☐ Certified Mall Restricted Delivery Adult Signature Required Adult Signature Restricted Delivery \$ Postage -믯 Total Postage and Fees 디디 Sent To 70 Zimmerman M Trust 15 E 15th St Ste 3300 Tulsa, OK 74119-4001 23985-86 Permian - Michelada PS Form 3800, April 2015 PSN 7530-02-000-9047 See Reverse for Instructions

HINKLE SHANOR LLP
ATTORNEYS AT LAW
POST OFFICE BOX 2068
SANTA FE, NEW MEXICO 87504

RECEIVED

DEC 4 2023

Hinkle Shanor LLP Santa Fe NM 87504

_. 9326089946801201

746159455968



իսկայիկերիիսաիլիսհեկիկիրիսիկյալիկայիլենկեր

0	U.S. Postal Service™ CERTIFIED MAIL® REC Domestic Mall Only	EIPT
	For delivery information, visit our website OFFICAL Certified Mail Fee	at www.usps.com*.
חחחב איים	\$ Extra Services & Fees (check box, add fee as eppropriate) Return Receipt (hardcopy) \$ Return Receipt (electronic) \$ Certified Mail Restricted Delivery \$ Adult Signature Required \$	Postmark Here
	Adult Signature Restricted Delivery \$	
	Julia Ann Hightower Barnett 2502 Auburn Pl Midland, TX 79705 23985-86 Pennian – Michelada	

FAQs >

Remove X

Tracking Number:

70221670000211897506

Copy Add to Informed Delivery (https://informeddelivery.usps.com/)

Latest Update

Your item could not be delivered on December 14, 2023 at 1:56 pm in MIDLAND, TX 79705. It was held for the required number of days and is being returned to the sender.

Get More Out of USPS Tracking:

USPS Tracking Plus®

Alert

Unclaimed/Being Returned to Sender

MIDLAND, TX 79705 December 14, 2023, 1:56 pm

Reminder to Schedule Redelivery of your item

November 23, 2023

Notice Left (No Authorized Recipient Available)

MIDLAND, TX 79705 November 18, 2023, 2:38 pm

Arrived at USPS Regional Facility

MIDLAND TX DISTRIBUTION CENTER November 17, 2023, 5:06 pm

Departed USPS Facility

ALBUQUERQUE, NM 87101 November 16, 2023, 8:05 am

Arrived at USPS Facility

ALBUQUERQUE, NM 87101

November 15, 2023, 10:35 pm

Hide Tracking History

What Do USPS Tracking Statuses Mean? (https://faq.usps.com/s/article/Where-is-my-package)

Text & Email Updates	~
USPS Tracking Plus®	~
Product Information	~
See Less ^	
rack Another Package	
Enter tracking or barcode numbers	

Need More Help?

Contact USPS Tracking support for further assistance.



FAQs >

Remove X

Tracking Number:

70221670000211894086

Copy Add to Informed Delivery (https://informeddelivery.usps.com/)

Latest Update

We were unable to deliver your package at 5:03 pm on November 20, 2023 in DALLAS, TX 75219 because the business was closed. We will redeliver on the next business day. No action needed.

Get More Out of USPS Tracking:

USPS Tracking Plus®

Delivery Attempt

Redelivery Scheduled for Next Business Day

DALLAS, TX 75219 November 20, 2023, 5:03 pm

Redelivery Scheduled for Next Business Day

DALLAS, TX 75219 November 20, 2023, 4:27 pm

In Transit to Next Facility

November 19, 2023

Departed USPS Regional Facility

DALLAS TX DISTRIBUTION CENTER November 18, 2023, 5:06 am

Arrived at USPS Regional Facility

DALLAS TX DISTRIBUTION CENTER November 17, 2023, 9:27 am

Departed USPS Facility

ALBUQUERQUE, NM 87101

reedbac

November 16, 2023, 8:05 am

Arrived at USPS Facility

ALBUQUERQUE, NM 87101 November 15, 2023, 10:35 pm

Hide Tracking History

What Do USPS Tracking Statuses Mean? (https://faq.usps.com/s/article/Where-is-my-package)

Text & Email Updates	~
USPS Tracking Plus®	~
Product Information	~
See Less ^	
rack Another Package	
Enter tracking or barcode numbers	

Need More Help?

Contact USPS Tracking support for further assistance.

4730	U.S. Postal Service™ CERTIFIED MAIL® REC Domestic Mail Only	EIPT
갂	For delivery information, visit our website	at www.usps.com®.
779	Certified Mail Fee \$ Extra Services & Fees (check box, add fee as appropriate)	USE
2000	Return Receipt (hardcopy) Return Receipt (electronic) Certified Mail Restricted Delivery Adult Signature Required Adult Signature Restricted Delivery \$	Postmark Here
1670	Postage \$ Total Postage and Fees	
7022	\$ Sant. 75 S Osprey Oil & Gas LLC 707 N. Carrizo St. Midland, TX 79701 C 23985-86 Pennian – Michelada	
	PS Form 3800, April 2015 PSN 7530-02-000-9047	See Reverse for Instructions

FAQs >

Remove X

Tracking Number:

70221670000211894130

Copy Add to Informed Delivery (https://informeddelivery.usps.com/)

Latest Update

Your item was delivered to an individual at the address at 9:07 am on November 18, 2023 in MIDLAND, TX 79701.

Get More Out of USPS Tracking:

USPS Tracking Plus®

Delivered

Delivered, Left with Individual

MIDLAND, TX 79701 November 18, 2023, 9:07 am

Arrived at USPS Regional Facility

MIDLAND TX DISTRIBUTION CENTER November 17, 2023, 5:05 pm

Departed USPS Facility

ALBUQUERQUE, NM 87101 November 16, 2023, 8:05 am

Arrived at USPS Facility

ALBUQUERQUE, NM 87101 November 15, 2023, 10:35 pm

Hide Tracking History


What Do USPS Tracking Statuses Mean? (https://faq.usps.com/s/article/Where-is-my-package)

Feedback

Text & Email Updates	~
USPS Tracking Plus®	~
Product Information	~
See Less ^	
Track Another Package	
Enter tracking or barcode numbers	

Need More Help?

Contact USPS Tracking support for further assistance.





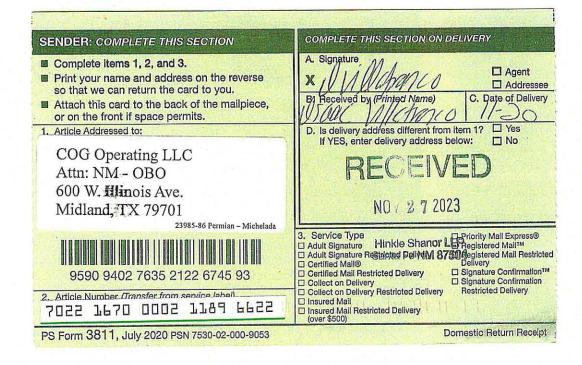
7	CERTIFIED MAIL® RECEIPT Domestic Mail Only
7	For delivery information, visit our website at www.usps.com®.
	OFFICIAL USE
7 7 7	Certified Mail Fee \$ Extra Services & Fees (check box, add fee as appropriate) Return Receipt (hardcopy)
	Return Receipt (electronic) \$ Postmark Certified Mall Restricted Delivery \$ Here Adult Signature Required \$
	Adult Signature Restricted Delivery \$
	\$ Sept.To
	Big Three Energy Group, LLC PO Box 429 Roswell, NM 88202 23985-86 Pennian – Michelada

SENDER: COMPLETE THIS SECTION	COMPLETE THIS SECTION ON DELIVERY
 Complete Items 1, 2, and 3. Print your name and address on the reverse so that we can return the card to you. Attach this card to the back of the mailpiece, or on the front if space permits. 	A. Signature A. Signature Agent Addressee
1. Article Addressed to: Big Three Energy Group, LLC	D. Is delivery address different from item 1? No
PO Box 429 Roswell, NM 88202	NOV 2 7 2023
23985-86 Permian – Michelada	
9590 9402 7635 2122 6746 54	3. Service Type □ Adult Signature Service Shanor LLC Registered Mail™ □ Adult Signature Service Shanor LLC Registered Mail™ □ Adult Signature Service Service Shanor LLC Registered Mail Restricted Certified Mail Restricted Delivery □ Certified Mail Restricted Delivery □ Signature Confirmation Signature Confirmation
7022 1670 0002 1189 4154	☐ Collect on Delivery Restricted Delivery ☐ Insured Mail ☐ Insured Mail Restricted Delivery (over S500) Restricted Delivery
PS Form 3811, July 2020 PSN 7530-02-000-9053	Domestic Return Receipt

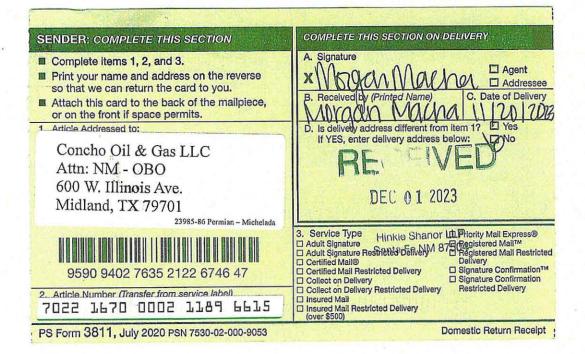
PM B	CERTIFIED MAIL® RECEIPT Domestic Mail Only			
199	For delivery information, visit our website at www.usps.com®.			
	OFFICIALUSE			
1189	Certified Mail Fee \$ Extra Services & Fees (check box, add fee as appropriate)			
	Extra Services & Fees (check box, add fee as appropriate) Return Receipt (hardcopy) \$ Return Receipt (electronic) \$ Postmark			
2000	Certified Mail Restricted Delivery \$ Here Adult Signature Required \$ Adult Signature Restricted Delivery \$			
1670	Postage \$ Total Postage and Fees \$			
7022	Sent.To			
	PS Form 3800, April 2015 PSN 7530-02-000-9047 See Reverse for Instructions			

SENDER: COMPLETE THIS SECTION	COMPLETE THIS SECTION ON DELIVERY	
 Complete items 1, 2, and 3. Print your name and address on the reverse so that we can return the card to you. Attach this card to the back of the mailpiece, or on the front if space permits. 	A. Signature X. Shown M. Robinton D. Agent D. Addressee B. Received by (Printed Name) C. Date of Delivery	
Article Addressed to:	D. Is delivery address different from item 1? Yes If YES, enter delivery address below: No	
Bureau of Land Management 301 Dinosaur Trl Santa Fe, NM 87508	RECEIVED NOV 2 0 2023	
23985-86 Permian – Michelada		
9590 9402 7635 2122 6746 09	3. Service Type Adult Signature Hinkle Shanor LLP Registered Mall™ Adult Signature Restricted Delivery Begistered Mall™ Certified Mall® Santa Fe NW 8750 Delivery Certified Mall Restricted Delivery Signature Confirmation™ Signature Confirmation Signature Confirmation Signature Confirmation	
2. Article Number (Transfer from service Jahel) 7022 1670 0002 1189 6608	Collect on Delivery Restricted Delivery Insured Mail Insured Mail Restricted Delivery (over \$500)	
PS Form 3811, July 2020 PSN 7530-02-000-9053	Domestic Return Receipt	

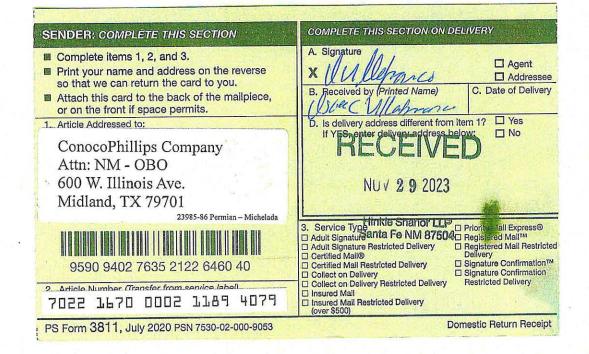
PP55	Domestic Mail Only			
卫	For delivery information, visit our website at www.usps.com®.			
П	OFFICIAL	HOE		
_		and the last		
1189	Certified Mail Fee	1 (0)		
크	\$	19		
	Extra Services & Fees (check box, add fee as appropriate) Return Receipt (hardcopy)	17mm		
ш	Return Receipt (electronic)	Postmark		
	Certified Mail Restricted Delivery \$	Here		
2000	Adult Signature Required \$	- Con 24		
_	Adult Signature Restricted Delivery \$			
1670	Postage			
~	\$	The same of the sa		
ᆜ	Total Postage and Fees	The state of the s		
	\$			
704	COG Operating LLC			
u	Attn: NM - OBO	· · · · · · · · · · · · · · · · · · ·		
て	600 W. Illinois Ave.			
Tools I	Midland, TX 79701 23985-86 Permian – Michelada			



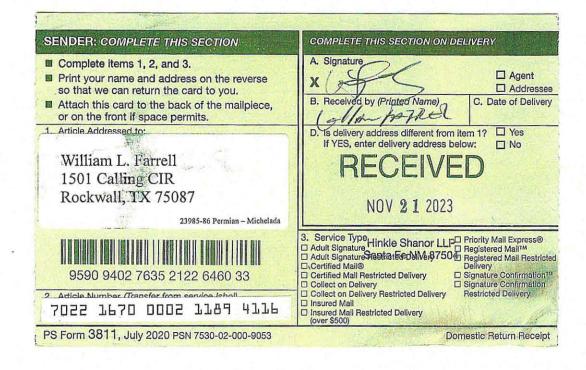
7	Domestic Mail Only For delivery information, visit our website at www.usps.com®.			
	O F F I	CI	AL	USE
3 S Extra	a Services & Fees (check box,	add fee as	appropriate)	
	Return Receipt (hardcopy) Return Receipt (electronic) Certified Mail Restricted Delivery Adult Signature Required Adult Signature Restricted Delivery	\$ \$ \$ y \$		Postmark Here
Post \$ Tota	age I Postage and Fees		<u> </u>	The same of the sa
Seni Seni	Concho Oil & Gas LLC Attn: NM - OBO 600 W. Illinois Ave. Midland, TX 79701 23985-86 Pc	mian – Miel		



4079	CERTIFIED MAIL® RECEIPT Domestic Mail Only
국	For delivery information, visit our website at www.usps.com®.
1189	Certified Mail Fee \$ Extra Services & Fees (check box, add fee as appropriate)
2000	Return Receipt (hardcopy) Return Receipt (electronic) Certified Mail Restricted Delivery Adult Signature Required Postmark Here
1670	Adult Signature Restricted Delivery \$ Postage \$ Total Postage and Fees
7022	\$ Sent To. ConcooPhillips Company Attn: NM - OBO 600 W. Illinois Ave. Midland, TX 79701 23985-86 Permian - Michelada
	PS Form 3800, April 2015 PSN 7530-02-000-9047 See Reverse for Instructions



4 <u>1</u> 116	U.S. Postal Service [™] CERTIFIED MAIL [®] RECEIPT Domestic Mail Only		
41	For delivery information, visit our website at www.usps.com®.		
1189	OFFICIAL USE		
17	\$		
000	Extra Services & Fees (check box, add fee as appropriate) Return Receipt (electronic) \$ Postmark Certiffed Mail Restricted Delivery \$ Here Adult Signature Required \$ Adult Signature Restricted Delivery \$		
1670	Postage \$		
Н	Total Postage and Fees		
7022	Sont To William L. Farrell 1501 Calling CIR Rockwall, TX 75087		
	23985-86 Permian – Michelada PS Form 3800, April 2015 PSN 7530-02-000-9047 See Reverse for Instructions		

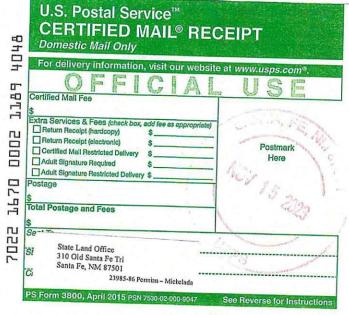






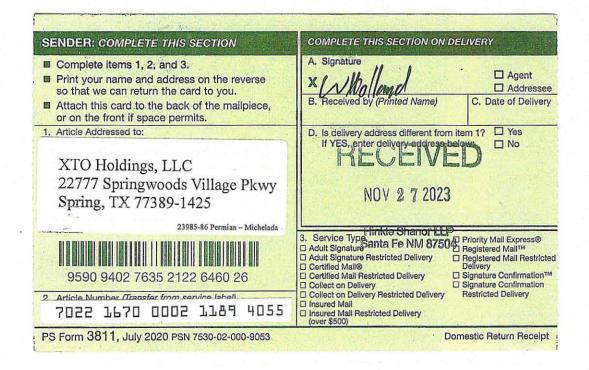




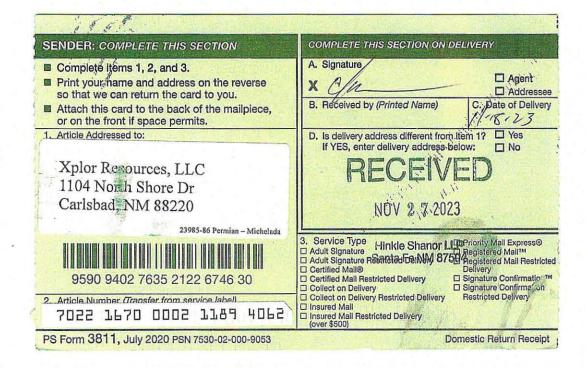








1062	U.S. Postal Service [™] CERTIFIED MAIL [®] RECEIPT Domestic Mail Only			
7	For delivery information, visit our website at www.usps.com®.			
779	OFFICIAL USE			
77	\$			
0005	Extra Services & Fees (check box, add fee as appropriate) Return Receipt (indicopy) \$ Postmark Certified Mail Restricted Delivery \$ Postmark Adult Signature Required Adult Signature Restricted Delivery \$			
7	Postage			
1670	Total Postage and Fees			
7022	S Xplor Resources, LLC			
7	S			
	PS Form 3800, April 2015 PSN 7530-02-000-9047 See Reverse for Instructions			





HINKLE SHANOR LLP

ATTORNEYS AT LAW
P.O. BOX 2068
SANTA FE, NEW MEXICO 87504

505-982-4554 (FAX) 505-982-8623

WRITER: Dana S. Hardy, Partner dhardy@hinklelawfirm.com

December 8, 2023

<u>VIA CERTIFIED MAIL</u> <u>RETURN RECEIPT REQUESTED</u>

TO ALL PARTIES ENTITLED TO NOTICE

Re: Case Nos. 23985 & 23986 – Applications of Colgate Production, LLC for Compulsory Pooling and approval of Non-Standard Spacing Unit, Eddy County, New Mexico.

To whom it may concern:

This letter is to advise you that the enclosed applications were filed with the New Mexico Oil Conservation Division. The hearing will be conducted on **December 21, 2023**, beginning at 8:15 a.m. You are receiving this letter because you have been identified as having an interest in the tracts offsetting the proposed non-standard spacing units.

Hearings are currently conducted remotely. To participate in the electronic hearing, see the instructions posted on the OCD Hearings website: https://www.emnrd.nm.gov/ocd/hearing-info/. You are not required to attend this hearing, but as an owner of an interest that may be affected by this application, you may appear and present testimony. Failure to appear at that time and become a party of record will preclude you from challenging the matter at a later date.

Pursuant to Division Rule 19.15.4.13.B, a party who intends to present evidence at the hearing shall file a pre-hearing statement and serve copies on other parties, or the attorneys of parties who are represented by counsel, at least four business days in advance of a scheduled hearing, but in no event later than 5:00 p.m. Mountain Time, on the Thursday preceding the scheduled hearing date. The statement must be submitted through the OCD E-Permitting system (https://www.apps.emnrd.nm.gov/ocd/ocdpermitting/) or via e-mail to ocd.hearings@emnrd.nm.gov and should include: the names of the parties and their attorneys, a concise statement of the case, the names of all witnesses the party will call to testify at the hearing, the approximate time the party will need to present its case, and identification of any procedural matters that are to be resolved prior to the hearing.

If you have any questions about this application, please contact Mason Maxwell, New Mexico Landman, Permian Resources – 432-400-0188, mason.maxwell@permianres.com.

Sincerely,
/s/ Dana S. Hardy
Dana S. Hardy

Enclosure

Colgate Production, LLC Case No. 23986 Exhibit C-4

PO BOX 10 ROSWELL, NEW MEXICO 88202 (575) 622-6510 FAX (575) 623-9332 7601 JEFFERSON ST NE · SUITE 180 ALBUQUERQUE, NEW MEXICO 87109 505-858-8320 (FAX) 505-858-8321 PO BOX 2068 SANTA FE, NEW MEXICO 87504 (505) 982-4554 FAX (505) 982-8623

STATE OF NEW MEXICO DEPARTMENT OF ENERGY, MINERALS AND NATURAL RESOURCES OIL CONSERVATION DIVISION

APPLICATIONS OF COLGATE PRODUCTION, LLC FOR COMPULSORY POOLING AND APPROVAL OF NON-STANDARD SPACING UNIT, EDDY COUNTY, NEW MEXICO.

CASE NOS. 23985 & 23986

OFFSET INTERESTS NOTICE LETTER CHART

PARTY	NOTICE LETTER SENT	RETURN RECEIVED
EOG Resources, Inc.	12/08/23	12/18/23
5509 Champions Drive		
Midland, TX 79707		
Occidental Permian LP	12/08/23	Per USPS Tracking
5 Greenwood Plaza, Suite 110		(Last Checked 12/28/23):
Houston, TX 77046		
		12/22/23 – Item being
		returned to sender.

Colgate Production, LLC Case No. 23986 Exhibit C-5





Colgate Production, LLC Case No. 23986 Exhibit C-6



HINKLE SHANOR LLP ATTORNEYS AT LAW

POST OFFICE BOX 2068 SANTA FE, NEW MEXICO 87504

CERTIFIED MAIL



7022 1670 0002 1189 4109

FIRST-CLASS

02 7H

RECEIVED

DEC 1 8 2023

Hinkle Shanor LLP Santa Fe NM 87504 Occidental Permian LP 5 Greenwood Plaza, Suite 110

Houston, TX 770 XIE

0012/08/23

0006052409

RETURN TO SENDER UNCLAIMED UNABLE TO FORWARD

UNC

BC: 87504206868

*6268-62318-15-45 ՈՒՈլոիրիայի ավիտեսիկի հիրիայական իրեկա



USPS Tracking®

FAQs >

Remove X

Tracking Number:

70210950000203660535

Copy Add to Informed Delivery (https://informeddelivery.usps.com/)

Latest Update

Your item was returned to the sender on December 22, 2023 at 3:41 pm in HOUSTON, TX 77011 because the addressee was not known at the delivery address noted on the package.

Get More Out of USPS Tracking:

USPS Tracking Plus®

Alert

Addressee Unknown

HOUSTON, TX 77011 December 22, 2023, 3:41 pm

No Access to Delivery Location

HOUSTON, TX 77011 December 12, 2023, 1:30 pm

Arrived at USPS Regional Facility

NORTH HOUSTON TX DISTRIBUTION CENTER December 11, 2023, 11:29 am

In Transit to Next Facility

December 10, 2023

Departed USPS Facility

ALBUQUERQUE, NM 87101 December 9, 2023, 9:08 am

Arrived at USPS Facility

ALBUQUERQUE, NM 87101

Feedbac

December 8, 2023, 10:05 pm

Hide Tracking History

What Do USPS Tracking Statuses Mean? (https://faq.usps.com/s/article/Where-is-my-package)

Text & Email Updates	~
USPS Tracking Plus®	~
Product Information	~
See Less ^	
Track Another Package	
Enter tracking or barcode numbers	

Need More Help?

Contact USPS Tracking support for further assistance.

FAQs

From: Ellarie Sutton < Ellarie Sutton@eogresources.com >

Sent: Wednesday, December 13, 2023 8:14 AM

To: Katie McBryde < Katie_McBryde@eogresources.com >; Travis Macha

<Travis.Macha@permianres.com>

Cc: Mason Maxwell < <u>Mason.Maxwell@permianres.com</u>>; Brian Pond

<Brian Pond@eogresources.com>; Laci Stretcher < Laci Stretcher@eogresources.com>

Subject: -EXTERNAL- RE: Notice Waiver Request

WARNING: The sender of this email could not be validated and may not match the person in the "From" field. Hi Travis,

Please let this email serve as a notice waiver from EOG for the below described Michelada Fed Com non-standard units. Let us know if you need anything else on this.

Thanks,

Ellarie Sutton

Landman EOG Resources, Inc. 5509 Champions Drive | Midland, TX 79706 (682) 600-4779



From: Katie McBryde < Katie McBryde@eogresources.com>

Sent: Friday, December 8, 2023 11:19 AM

To: Travis Macha < Travis. Macha@permianres.com >

Cc: Mason Maxwell < <u>Mason.Maxwell@permianres.com</u>>; Ellarie Sutton

<Ellarie Sutton@eogresources.com>; Brian Pond <Brian Pond@eogresources.com>

Subject: Re: Notice Waiver Request

Ellarie/Brian:

Please see Travis's email below.

Thanks!

Katie McBryde

Landman, Lead – Midland Division

EOG Resources, Inc.

Office: 432.848.9022 | Mobile: 432.230.1836

From: Travis Macha < Travis. Macha@permianres.com >

Sent: Friday, December 8, 2023 8:55:48 AM

To: Katie McBryde < Katie McBryde@eogresources.com>

Colgate Production, LLC Case No. 23986 Exhibit C-7 Cc: Mason Maxwell < Mason. Maxwell@permianres.com >

Subject: Notice Waiver Request

CAUTION: This email originated from outside of the organization. Do not click links or open attachments unless you recognize the sender and know the content is safe.

Hey Katie,

We had one of our units on the docket this Thursday (Michelada Fed Com, legal description below). In short, we are forming a could non-standard unit sizes to get rid of any commingling concerns since its Fed/Fee in different proportions.

That said, none of the wells encroach within 330' from a lease/section line boundary so no NSLs are in play. As apart of the non-standard unit sizing we noticed all offset owners that touch that unit but did NOT notice tracts catty-corner to Michelada so out of abundance of caution, the OCD continued our cases to 12/21.

Long story short, we are noticing off of county title and the BLM serial pages and EOG is listed on the serial registry for Section 11: NW/4, T20S-R30E, therefore yall are getting sent a notice via certified mailing.

Request: Obviously the continuance just give us a couple weeks and is not enough time for an actual notice in the eyes of the OCD, so to avoid a further continuance, if yall are good here wanted to ask if yall would grant a notice waiver? Confirmation of waiver can just be responding to this email, no letterhead necessary!

Michelada Non-Standard Unit Descriptions:

- N/2 Unit
 - o T20S-R30E
 - Section 3: N/2
 - Section 4: N/2
 - Section 5: NE/4
- S/2 Unit
 - T20S-R30E
 - Section 3: S/2
 - Section 4: S/2
 - Section 5: SE/4

Thanks!



Travis Macha | NM Land Lead
O 432.400.1037 | travis.macha@permianres.com
300 N. Marienfeld Street, Suite 1000 | Midland, TX 79701
permianres.com

CAUTION: This email originated from outside of the organization. If it appears to be internal, check directly with assumed source

 From:
 Travis Macha

 To:
 Gonzales, Jonathan I

 Cc:
 Mason Maxwell

Subject: RE: -EXTERNAL- RE: Notice Waiver Request

Attachments: image001.png image002.png

Sounds good, we will wait til tomorrow at 5pm to continue our hearing but in the meantime look forward to Oxy providing justification of why a waiver would not be granted

Thanks,



Travis Macha | NM Land Lead O 432.400.1037 | travis.macha@permianres.com 300 N. Marienfeld Street, Suite 1000 | Midland, TX 79701 permianres.com

From: Gonzales, Jonathan I < Jonathan_Gonzales@oxy.com>

Sent: Monday, December 18, 2023 8:47 AM

To: Travis Macha <Travis.Macha@permianres.com>
Cc: Mason Maxwell <Mason.Maxwell@permianres.com>
Subject: RE: -EXTERNAL- RE: Notice Waiver Request

WARNING: The sender of this email could not be validated and may not match the person in the "From" field.

Travis,

Appreciate the update here. My apologies, but I do not think that the team will grant the waiver by tomorrow. It's possible but unlikely.

Sorry we will likely not be able to get this turned round for you. However, I will let you know if/when this waiver is granted.

Regards,

Jonathan I. Gonzales, CPL

Land Negotiator OXY Oil & Gas Inc. 5 Greenway Plaza, Suite 110 P. O. Box 27570

Houston, Texas 77046-0521

E-Mail: Jonathan Gonzales@oxy.com

Office: (713) 366-5576 | Cell: (956) 566-0179

From: Travis Macha < <u>Travis.Macha@permianres.com</u>>

Sent: Monday, December 18, 2023 8:21 AM

To: Gonzales, Jonathan I < <u>Jonathan_Gonzales@oxy.com</u>> **Cc:** Mason Maxwell < <u>Mason.Maxwell@permianres.com</u>>

Subject: [EXTERNAL] RE: -EXTERNAL- RE: Notice Waiver Request

WARNING - This message is from an EXTERNAL SENDER - be CAUTIOUS, particularly with links and attachments.

Hey Jonathan,

Not trying to rush a call from yall but just for a heads up, our attorneys requested that we have a waiver in place by tomorrow afternoon otherwise we will need to continue these cases to January

Thanks,



Travis Macha | NM Land Lead O 432.400.1037 | travis.macha@permianres.com 300 N. Marienfeld Street, Suite 1000 | Midland, TX 79701 permianres.com

From: Gonzales, Jonathan I < <u>Jonathan Gonzales@oxy.com</u>>

Sent: Wednesday, December 13, 2023 9:02 AM
 To: Travis Macha < Travis. Macha@permianres.com
 Cc: Mason Maxwell < Mason. Maxwell@permianres.com
 Subject: RE: -EXTERNAL- RE: Notice Waiver Request

WARNING: The sender of this email could not be validated and may not match the person in the "From" field.

Thanks, Travis.

Jonathan

From: Travis Macha < <u>Travis.Macha@permianres.com</u>>

Sent: Wednesday, December 13, 2023 8:33 AM

To: Gonzales, Jonathan I < <u>Jonathan_Gonzales@oxy.com</u>> **Cc:** Mason Maxwell < <u>Mason.Maxwell@permianres.com</u>>

Subject: [EXTERNAL] RE: -EXTERNAL- RE: Notice Waiver Request

WARNING - This message is from an EXTERNAL SENDER - be CAUTIOUS, particularly with links and attachments.

Sounds good thanks Jonathan

If it helps for conversation, we had the same issue with EOG on the SE corner of the Michelada notice area and they have granted a waiver

Thanks,



Travis Macha | NM Land Lead
O 432.400.1037 | travis.macha@permianres.com
300 N. Marienfeld Street, Suite 1000 | Midland, TX 79701
permianres.com

From: Gonzales, Jonathan I < <u>Jonathan_Gonzales@oxy.com</u>>

Sent: Wednesday, December 13, 2023 6:26 AM **To:** Travis Macha < <u>Travis.Macha@permianres.com</u>> **Subject:** RE: -EXTERNAL- RE: Notice Waiver Request

WARNING: The sender of this email could not be validated and may not match the person in the "From" field.

Thanks for the feedback here, Travis. I will get this routed to see if I can get the waiver.

Regards,

Jonathan I. Gonzales, CPL

Land Negotiator OXY Oil & Gas Inc. 5 Greenway Plaza, Suite 110 P. O. Box 27570

Houston, Texas 77046-0521

E-Mail: <u>Jonathan_Gonzales@oxy.com</u>

Office: (713) 366-5576 | Cell: (956) 566-0179

From: Travis Macha < <u>Travis.Macha@permianres.com</u>>

Sent: Tuesday, December 12, 2023 3:27 PM

To: Gonzales, Jonathan I < <u>Jonathan_Gonzales@oxy.com</u>>

Subject: [EXTERNAL] RE: -EXTERNAL- RE: Notice Waiver Request

WARNING - This message is from an EXTERNAL SENDER - be CAUTIOUS, particularly with links and attachments.

Hey Jonathan,

Responses here:

- When does PR plan to spud these wells?
 - These are set to spud May 2024
- If you do not receive waiver from Oxy what time period is required for there to be actual notice in the eyes of the OCD? How longer will PR have to wait if Oxy does not grant a waiver? Does this affect PR's drilling plans in any way?
 - We'd have to continue these to January it will not harm our drill schedule but just keeps one more project unfinished that we hope to be able to put away for a bit

Thanks!



Travis Macha | NM Land Lead
O 432.400.1037 | travis.macha@permianres.com
300 N. Marienfeld Street, Suite 1000 | Midland, TX 79701
permianres.com

From: Gonzales, Jonathan I < <u>Jonathan Gonzales@oxy.com</u>>

Sent: Monday, December 11, 2023 9:52 AM

To: Travis Macha < <u>Travis.Macha@permianres.com</u>> **Subject:** RE: -EXTERNAL- RE: Notice Waiver Request

WARNING: The sender of this email could not be validated and may not match the person in the "From" field.

Travis,

Good morning.

Just following up with this one, so I can get this routed to the team.

Thanks,

Jonathan I. Gonzales, CPL

Land Negotiator OXY Oil & Gas Inc. 5 Greenway Plaza, Suite 110 P. O. Box 27570

Houston, Texas 77046-0521

E-Mail: Jonathan_Gonzales@oxy.com

Office: (713) 366-5576 | Cell: (956) 566-0179

From: Gonzales, Jonathan I

Sent: Friday, December 8, 2023 1:28 PM

To: 'Travis Macha' < <u>Travis.Macha@permianres.com</u>> **Subject:** RE: -EXTERNAL- RE: Notice Waiver Request

Okay a few last questions to complete my summary to the technical team.

- When does PR plan to spud these wells?
- If you do not receive waiver from Oxy what time period is required for there to be actual notice in the eyes of the OCD? How longer will PR have to wait if Oxy does not grant a waiver? Does this affect PR's drilling plans in any way?

Just trying to spoon feed the technical team here, so I can try and get that waiver for you.

Thanks,

Jonathan I. Gonzales, CPL

Land Negotiator OXY Oil & Gas Inc. 5 Greenway Plaza, Suite 110 P. O. Box 27570

Houston, Texas 77046-0521

E-Mail: Jonathan_Gonzales@oxy.com

Office: (713) 366-5576 | Cell: (956) 566-0179

From: Gonzales, Jonathan I < <u>Jonathan Gonzales@oxy.com</u>>

Sent: Friday, December 8, 2023 11:03 AM

To: Travis Macha < Travis Macha@permianres.com Subject: RE: -EXTERNAL- RE: Notice Waiver Request

Thanks, Travis.

From: Travis Macha < Travis. Macha@permianres.com >

Sent: Friday, December 8, 2023 10:56 AM

To: Gonzales, Jonathan I < <u>Jonathan_Gonzales@oxy.com</u>>

Subject: [EXTERNAL] RE: -EXTERNAL- RE: Notice Waiver Request

WARNING - This message is from an EXTERNAL SENDER - be CAUTIOUS, particularly with links and attachments.

For sure, 23985 and 23986:

https://ocdimage.emnrd.nm.gov/imaging/CaseFileView.aspx?CaseNo=23986

https://ocdimage.emnrd.nm.gov/imaging/CaseFileView.aspx?CaseNo=23985

Hearing are uncontested, this is yalls old crazy horse south stuff

Travis Macha | NM Land Lead O 432.400.1037 | <u>travis.macha@permianres.com</u>

300 N. Marienfeld Street, Suite 1000 | Midland, TX 79701 permianres.com

From: Gonzales, Jonathan I < <u>Jonathan Gonzales@oxy.com</u>>

Sent: Friday, December 8, 2023 10:38 AM

To: Travis Macha < <u>Travis.Macha@permianres.com</u>> **Subject:** RE: -EXTERNAL- RE: Notice Waiver Request

WARNING: The sender of this email could not be validated and may not match the person in the "From" field.

Travis,

Sorry to bug you again. Can you please send the Case No.(s) for the case that was on the docket this past Thursday?

Thanks,

Jonathan I. Gonzales, CPL

Land Negotiator OXY Oil & Gas Inc. 5 Greenway Plaza, Suite 110 P. O. Box 27570

Houston, Texas 77046-0521

E-Mail: <u>Jonathan_Gonzales@oxy.com</u>

Office: (713) 366-5576 | Cell: (956) 566-0179

From: Gonzales, Jonathan I

Sent: Friday, December 8, 2023 10:24 AM

To: Travis Macha < <u>Travis.Macha@permianres.com</u>> **Subject:** FW: -EXTERNAL- RE: Notice Waiver Request

Travis,

Thanks for sending. I will route for evaluation to grant the waiver. I will let you know if there are any follow up questions.

Regards,

Jonathan I. Gonzales, CPL

Land Negotiator OXY Oil & Gas Inc. 5 Greenway Plaza, Suite 110 P. O. Box 27570

Houston, Texas 77046-0521

E-Mail: Jonathan_Gonzales@oxy.com

Office: (713) 366-5576 | Cell: (956) 566-0179

From: Travis Macha < Travis.Macha@permianres.com >

Sent: Friday, December 8, 2023 10:07 AM

To: Gonzales, Jonathan I < <u>Jonathan_Gonzales@oxy.com</u>>

Subject: [EXTERNAL] RE: -EXTERNAL- RE: Notice Waiver Request

WARNING - This message is from an EXTERNAL SENDER - be CAUTIOUS, particularly with links and attachments.

For sure,

Here ya go



Travis Macha | NM Land Lead
O 432.400.1037 | travis.macha@permianres.com
300 N. Marienfeld Street, Suite 1000 | Midland, TX 79701

From: Gonzales, Jonathan I < <u>Jonathan Gonzales@oxy.com</u>>

Sent: Friday, December 8, 2023 9:29 AM

To: Travis Macha < Travis Macha@permianres.com Subject: -EXTERNAL-RE: Notice Waiver Request

WARNING: The sender of this email could not be validated and may not match the person in the "From" field.

Travis,

Good morning.

I was forwarded the e-mail below by J.J and wanted to see if you had plats for the wells/spacing units that you can send?

Thanks,

Jonathan I. Gonzales, CPL

Land Negotiator OXY Oil & Gas Inc. 5 Greenway Plaza, Suite 110 P. O. Box 27570

Houston, Texas 77046-0521

E-Mail: Jonathan_Gonzales@oxy.com

Office: (713) 366-5576 | Cell: (956) 566-0179

From: Laning, James B < <u>James Laning@oxy.com</u>>

Sent: Friday, December 8, 2023 9:01 AM

To: Gonzales, Jonathan I < <u>Jonathan Gonzales@oxy.com</u>>

Subject: FW: Notice Waiver Request

See below. Can you look into this.

From: Travis Macha < Travis.Macha@permianres.com >

Sent: Friday, December 8, 2023 8:58 AM **To:** Laning, James B < <u>James Laning@oxv.com</u>>

Cc: Mason Maxwell < <u>Mason.Maxwell@permianres.com</u>>

Subject: [EXTERNAL] Notice Waiver Request

WARNING - This message is from an EXTERNAL SENDER - be CAUTIOUS, particularly with links and attachments.

Hey JJ,

We had one of our units on the docket this Thursday (Michelada Fed Com, legal description below). In short, we are forming a could non-standard unit sizes to get rid of any commingling concerns since its Fed/Fee in different proportions.

That said, none of the wells encroach within 330' from a lease/section line boundary so no NSLs are in play. As a part of the non-standard unit sizing we noticed all offset owners that touch that unit but did <u>NOT</u> notice tracts catty-corner to Michelada so out of abundance of caution, the OCD continued our cases to 12/21.

Long story short, we are noticing off of county title and the BLM serial pages and EOG is listed on the serial registry for Section 35: SW/4, T19S-R30E, therefore yall are getting sent a notice via certified mailing.

Request: Obviously the continuance just give us a couple weeks and is not enough time for an actual notice in the eyes of the OCD, so to avoid a further continuance, if yall are good here wanted to ask if yall would grant a notice waiver? Confirmation of waiver can just be responding to this email, no letterhead necessary!

Michelada Non-Standard Unit Descriptions:


• N/2 Unit

o T20S-R30E

Section 3: N/2Section 4: N/2Section 5: NE/4

- S/2 Unit
 - o T20S-R30E

Section 3: S/2Section 4: S/2Section 5: SE/4



Thanks!



Travis Macha | NM Land Lead O 432.400.1037 | travis.macha@permianres.com 300 N. Marienfeld Street, Suite 1000 | Midland, TX 79701 permianres.com

CAUTION: This email originated from outside of the organization. If it appears to be internal, check directly with assumed source

Carlsbad Current Argus.

This is to notify all interested parties, including ConocoPhillips Company; COG Operating LLC; Concho Oil & Gas; Geronimo Holding Corporation; Julie Ann Hightower Barnett; Osprey Oil & Gas LLC; Prospector, LLC; Parrothead Properties, LLC; Big Three Energy Group, LLC; Ellipsis U.S. Onshore; Xplor Resources, LLC; William L. Farrell; Diane Farrell; Devon Energy Production Company; Occidental Permian LP; XTO Holdings, LLP; Pitch Energy Corp; Rojo LLC; Zimmerman M Trust; Devon Energy Co. LP; the Bureau of Land Management; the State Land Office; and their successors and assigns, that the New Mexico Oil Conservation Division will conduct a hearing on an application submitted by Permian Resources Operating, LLC (Case No. 23986). The hearing will be conducted remotely on December 7, 2023, beginning at 8:15 a.m. To participate in the electronic hearing, see the instructions posted on the OCD Hearings website for that

structions posted on the OCD Hearings website for that date: https://www.emnrd.nm.gov/ocd/hearing-info/. Applicant applies for an order pooling all uncommitted interests

cant applies for an order pooling all uncommitted interests in the Bone Spring formation underlying an 800-acre, more or less, non-standard horizontal spacing unit comprised of the S/2 of irregular Sections 3 and 4, and the SE/4 of irregular Section 5, Township 20, Range 30 East, Eddy County, New Mexico ("Unit"). The Unit will be dedicated to the following wells ("Wells"): Michelada 5 Fed Com 123H and Michelada 5 Fed Com 133H, which will be drilled from surface hole locations in the NW/4 NW/4 (Unit D) of Section 11 to bottom hole locations in the NW/4 SE/4 (Unit J) of Section 5; and Michelada 5 Fed Com 124H and Michelada 5 Fed Com

to bottom hole locations in the NW/4 SE/4 (Unit J) of Section 5; and Michelada 5 Fed Com 124H and Michelada 5 Fed Com 134H, which will be drilled from surface hole locations in the NW/4 NW/4 (Unit D) of Section 11 to bottom hole locations in the SW/4 SE/4 (Unit O) of Section 5. The completed interval of the Wells will be orthodox. Also to be considered will be the cost of drilling and completing the Wells and the allocation of the costs, the designation of Permian Resources Operating, LLC as operator of the Wells, and a 200% charge for the risk involved in drilling and completing the Wells. Applicant also requests approval of a non-standard spacing unit. The Wells are located approximately 21 miles

spacing unit. The Wells are located approximately 21 miles northeast of Carlsbad, New Mexico.

#5856728, Current Argus, November 14, 2023

Affidavit of Publication Ad # 0005856728 This is not an invoice

HINKLE SHANOR, LLP POBOX 2068

SANTA FE, NM 87504

I, a legal clerk of the Carlsbad Current Argus, a newspaper published daily at the City of Carlsbad, in said county of Eddy, state of New Mexico and of general paid circulation in said county; that the same is a duly qualified newspaper under the laws of the State wherein legal notices and advertisements may be published; that the printed notice attached hereto was published in the regular and entire edition of said newspaper and not in supplement thereof in editions dated as follows:

11/14/2023

Subscribed and sworn before me this November 14,

2023:

Legal Clerk

State of WI, County of Brown

NOTARY PUBLIC

My commission expires

KATHLEEN ALLEN Notary Public State of Wisconsin

Ad# 0005856728 PO#: Applications of Colgate Production - NM ក្រុកា ឡាង ឃុំស្វី.

> Colgate Production, LLC Case No. 23986 Exhibit C-8