STATE OF NEW MEXICO DEPARTMENT OF ENERGY, MINERALS AND NATURAL RESOURCES OIL CONSERVATION DIVISION

APPLICATION OF STEWARD ENERGY II, LLC FOR COMPULSORY POOLING AND APPROVAL OF OVERLAPPING SPACING UNIT, LEA COUNTY, NEW MEXICO

CASE NO. 24170

EXHIBIT INDEX

Compulsory Pooling Checklist

Exhibit A	Self-Affirmed Statement of Taylor Warren	
A-1	Application & Proposed Notice of Hearing	
A-2	C-102	
A-3	Plat of Tracts and Overlapping Spacing Unit, Tract Ownership, Applicable Lease Numbers, Unit Recapitulation, Pooled Parties	
A-4	Sample Well Proposal Letter & AFE	
A-5	Chronology of Contact	
Exhibit B	Self-Affirmed Statement of Shane Seals	
B-1	Location Map, Subsea Structure Map, Gunbarrel Diagram	
B-2	Stratigraphic Cross-Section	
Exhibit C	Self-Affirmed Statement of Dana S. Hardy	
C-1	Notice Letters to All Interested Parties	
C-2	Chart of Notice to All Interested Parties	
C-3	Copies of Certified Mail Receipts and Returns	
C-4	Affidavit of Publication for February 13, 2024	

COMPULSORY POOLING APPLICATION CHECKLIST

ALL INFORMATION IN THE APPLICATION MUST BE SUPPORTED BY SIGNED AFFIDAVITS

Case: 24170	APPLICANT'S RESPONSE	
Date	March 7, 2024	
Applicant	Steward Energy II, LLC	
Designated Operator & OGRID (affiliation if applicable)	OGRID # 371682	
Applicant's Counsel:	Hinkle Shanor LLP	
Case Title:	Application of Steward Energy II, LLC for Compulsory Pooling and Approval of Overlapping Spacing Unit, Lea County, New Mexico.	
Entries of Appearance/Intervenors:	None.	
Well Family	Broken Bar	
Formation/Pool		
Formation Name(s) or Vertical Extent:	San Andres	
Primary Product (Oil or Gas):	Oil	
Pooling this vertical extent:	San Andres	
Pool Name and Pool Code:	Bronco; San Andres South Pool (Code 7500)	
Well Location Setback Rules: Statewide		
Spacing Unit		
Type (Horizontal/Vertical)	Horizontal	
Size (Acres)	402.18-acre	
Building Blocks:	quarter-quarter	
Orientation:	North/South	
Description: TRS/County	W/2 W/2 of Sections 2 and 11, Township 14 South, Range 38 East, and the W/2 SW/4 of Section 35, Township 13 South, Range 38 East, Lea County	
Standard Horizontal Well Spacing Unit (Y/N), If No, describe and is approval of non-standard unit requested in this application?	Yes.	
Other Situations		
Depth Severance: Y/N. If yes, description	No.	
Proximity Tracts: If yes, description	No.	
Proximity Defining Well: if yes, description	N/A	
Applicant's Ownership in Each Tract	Exhibit A-3	
Well(s)		
Name & API (if assigned), surface and bottom hole location, footages, completion target, orientation, completion status (standard or non-standard)	Add wells as needed	
Well #1 Released to Imaging: 3/5/2024 4:47:25 PM	Broken Bar State 6H (API # pending) SHL: 685' FNL & 346' FWL (Unit D), Section 14, T14S-R38E BHL: 2545' FSL & 267' FWL (Unit L), Section 22, T13S-R38E Completion Target: San Andres (Approx. 5,357' TVD)	

Received by OCD: 3/5/2024 11:06:15 AM Horizontal Well First and Last Take Points	Exhibit A-2
Completion Target (Formation, TVD and MD)	Exhibit A-4
AFE Capex and Operating Costs	
Drilling Supervision/Month \$	\$7,000.00
Production Supervision/Month \$	\$700.00
Justification for Supervision Costs	Exhibit A
Requested Risk Charge	200%
Notice of Hearing	
Proposed Notice of Hearing	Exhibit A-1
Proof of Mailed Notice of Hearing (20 days before hearing)	Exhibit C-1, Exhibit C-2, Exhibit C-3
Proof of Published Notice of Hearing (10 days before hearing)	Exhibit C-4
Ownership Determination	
Land Ownership Schematic of the Spacing Unit	Exhibit A-3
Tract List (including lease numbers and owners)	Exhibit A-3
If approval of Non-Standard Spacing Unit is requested, Tract List (including lease numbers and owners) of Tracts subject to notice requirements.	N/A
Pooled Parties (including ownership type)	Exhibit A-3
Unlocatable Parties to be Pooled	Exhibit C-2
Ownership Depth Severance (including percentage above & below)	
below)	N/A
Joinder	
Sample Copy of Proposal Letter	Exhibit A-4
List of Interest Owners (ie Exhibit A of JOA)	Exhibit A-3
Chronology of Contact with Non-Joined Working Interests	Exhibit A-5
Overhead Rates In Proposal Letter	Exhibit A-4
Cost Estimate to Drill and Complete	Exhibit A-4
Cost Estimate to Equip Well	Exhibit A-4
Cost Estimate for Production Facilities	Exhibit A-4
Geology	
Summary (including special considerations)	Exhibit B
Spacing Unit Schematic	Exhibit B-1
Gunbarrel/Lateral Trajectory Schematic	Exhibit B-1
Well Orientation (with rationale)	Exhibit B
Target Formation	Exhibit B
HSU Cross Section	Exhibit B-1
1150 61033 3666011	

Received by OCD: 3/5/2024 11:06:15 AM	Page 4 of 144
C-102	Exhibit A-2
Tracts	Exhibit A-3
Summary of Interests, Unit Recapitulation (Tracts)	Exhibit A-3
General Location Map (including basin)	Exhibit B-1
Well Bore Location Map	Exhibit B-1
Structure Contour Map - Subsea Depth	Exhibit B-1
Cross Section Location Map (including wells)	Exhibit B-1
Cross Section (including Landing Zone)	Exhibit B-2
Additional Information	
Special Provisions/Stipulations	
CERTIFICATION: I hereby certify that the information provi	ded in this checklist is complete and accurate.
Printed Name (Attorney or Party Representative):	Dana S. Hardy
Signed Name (Attorney or Party Representative):	/s/ Dana S. Hardy
Date:	3/4/2024

STATE OF NEW MEXICO DEPARTMENT OF ENERGY, MINERALS AND NATURAL RESOURCES OIL CONSERVATION DIVISION

APPLICATION OF STEWARD ENERGY II, LLC FOR COMPULSORY POOLING AND APPROVAL OF OVERLAPPING SPACING UNIT, LEA COUNTY, NEW MEXICO

CASE NO. 24170

SELF-AFFIRMED STATEMENT OF TAYLOR WARREN

- 1. I am a Vice President of Land, Permian North with Steward Energy II, LLC ("Steward"). I am over the age of 18, have personal knowledge of the matters addressed herein, and am competent to provide this Self-Affirmed Statement, I have previously testified before the New Mexico Oil Conservation Division ("Division") and my credentials as an expert in petroleum land matters were accepted and made a matter of record.
- 2. I am familiar with the land matters involved in the above-referenced case. Copies of Steward's Application and proposed hearing notice are attached as **Exhibit A-1**.
- 3. None of the parties proposed to be pooled in this case indicated opposition to this matter proceeding by affidavit, therefore I do not expect any opposition at hearing.
- 4. Steward seeks an order pooling all uncommitted interests in Bronco; San Andres, South Pool (Code 7500) within the San Andres formation underlying a 402-acre, more or less, standard, overlapping horizontal spacing unit comprised of the W/2 W/2 of Sections 2 and 11, Township 14 South, Range 38 East, and the W/2 SW/4 of Section 35, Township 13 South, Range 38 East, Lea County, New Mexico ("Unit").
- 5. The Unit will be dedicated to the **Broken Bar State 6H** well ("Well"), which will be drilled from a surface hole location in the NW/4 NW/4 (Unit D) of Section 14, Township 14

Steward Energy II, LLC Case No. 24170 Exhibit A South, Range 38 East, to a bottom hole location in the NW/4 SW/4 (Unit L) of Section 35, Township 13 South, Range 38 East.

- 6. The completed interval of the Well will be orthodox.
- 7. The Unit will partially overlap with the spacing unit for the Broken Spoke State Com 5H well (API #30-025-45530), which is located in the W/2 of Section 2, Township 14 South, Range 38 East and the SW/4 of Section 35, Township 13 South, Range 38 East, Lea County, and produce from the Bronco; San Andres, South Pool (Code 7500).
- 8. The Unit will also partially overlap with the spacing unit for the Dog Bar 11 Fee 3H well (API #30-025-42622), which is located in the W/2 of Section 11, Township 14 South, Range 38 East, Lea County and produces from the Bronco; San Andres, South Pool (Code 7500).
 - 9. **Exhibit A-2** contains the C-102 for the Well.
- 10. **Exhibit A-3** contains a plat identifying ownership by tract in the Unit. This exhibit also includes any applicable lease numbers, a unit recapitulation, and the interests Steward seeks to pool highlighted in yellow. Exhibit A-3 also identifies the overlapping spacing units.
- 11. Steward located an address for each party it seeks to pool, but it is unclear whether each address is valid since some of the hearing notice letters were returned as undeliverable. As discussed below, Steward conducted extensive research to locate the parties it seeks to pool.
- 12. With respect to Steward's efforts to locate parties, Steward conducted a diligent search of all relevant county public records, phone directors and computer databases a landman in the normal course of business would search. Over the course of several years since leasing activity began, the lease broker, Shaw Interests, Inc., and our in-house Landman, Cooper Newlan, each conducted their own diligent searches, and worked in conjunction, to locate unlocatable parties.

Each used https://www.google.com/ to obtain as many details as possible prior to conducting searching on websites that included the following:

https://accurint.com/ (a Lexis-Nexis paid subscription search service)

https://www.ancestry.com/

https://www.familysearch.org/en/

https://www.findagrave.com/

https://www.legacy.com/

https://www.newspapers.com/

https://www.whitepages.com/

- 13. Steward sent correspondence and lease offers to confirmed and prospective addresses. Additionally, telephone calls were made in an attempt to reach the relatives/heirs.
- 14. **Exhibit A-4** contains a sample well proposal letter and AFE sent to working interest owners for the Well. The estimated costs reflected on the AFE are fair and reasonable and comparable to the cost of other wells of similar depth and length drilled in the subject formation in the area.
- 15. In my opinion, Steward made a good-faith effort to reach voluntary joinder of uncommitted interests in the Well as indicated by the chronology of contact described in **Exhibit** A-5.
- 16. Steward requests overhead and administrative rates of \$7,000.00 per month while the Well is being drilled and \$700.00 per month while the Well is producing. These rates are fair and are comparable to the rated charged by Steward and other operators in the vicinity.
- 17. The attached exhibits were either prepared by me or under my supervision or were compiled from company business records.

- 18. In my opinion, the granting of Steward's application would serve the interests of conservation, the protection of correlative rights, and the prevention of waste.
- 19. I understand this Self-Affirmed Statement will be used as written testimony in this case. I affirm that my testimony above is true and correct and is made under penalty of perjury under the laws of the State of New Mexico. My testimony is made as of the date handwritten next to my signature below.

al 6-21	02/16/2024
Taylor Warren	Date

APPLICATION OF STEWARD ENERGY II, LLC FOR COMPULSORY POOLING AND APPROVAL OF OVERLAPPING SPACING UNIT, LEA COUNTY, NEW MEXICO,

CASE NO. 24170

APPLICATION

In accordance with NMSA 1978, § 70-2-17 and NMAC 19.15.16.15(B)(5), Steward Energy II, LLC ("Steward" or "Applicant"), through its undersigned attorneys, files this application with the Oil Conservation Division ("Division") seeking an order: (1) establishing a 402-acre, more or less, standard, overlapping horizontal spacing unit comprised of the W/2 W/2 of Sections 2 and 11, Township 14 South, Range 38 East, and the W/2 SW/4 of Section 35, Township 13 South, Range 38 East, Lea County, New Mexico ("Unit"); and (2) pooling all uncommitted interests in the San Andres formation underlying the Unit. In support of this application, Steward states the following.

- 1. Applicant (OGRID No. 371682) is a working interest owner in the Unit and has the right to drill thereon.
- 2. Applicant seeks to dedicate the Unit to the **Broken Bar State 6H** well ("Well"), which will be drilled from a surface hole location in the NW/4 NW/4 (Unit D) of Section 14, Township 14 South, Range 38 East, to a bottom hole location in the NW/4 SW/4 (Unit L) of Section 35, Township 13 South, Range 38 East.
 - 3. The completed interval of the Well will be orthodox.
- 4. The Unit will partially overlap with the spacing unit for the Broken Spoke State Com 5H well (API #30-025-45530), which is located in the W/2 of Section 2, Township 14 South,

Steward Energy II, LLC Case No. 24170 Exhibit A-1 Range 38 East and the SW/4 of Section 35, Township 13 South, Range 38 East, Lea County and produces from the Bronco; San Andres, South Pool (Code 7500).

- 5. The Unit will also partially overlap with the spacing unit for the Dog Bar 11 Fee 3H well (API #30-025-42622), which is located in the W/2 of Section 11, Township 14 South, Range 38 East, Lea County and produces from the Bronco; San Andres, South Pool (Code 7500).
- 6. Applicant has sought and been unable to obtain voluntary agreement for the development of these lands from all of the interest owners in the Unit.
- 7. The pooling of interests will avoid the drilling of unnecessary wells, prevent waste, and protect correlative rights.
- 8. In order to permit Applicant to obtain its just and fair share of the oil and gas underlying the subject lands, all uncommitted interests in the Unit should be pooled and Applicant should be designated the operator of the proposed horizontal well and the Unit.

WHEREFORE, Applicant requests that this application be set for hearing before an Examiner of the Oil Conservation Division on March 7, 2024, and, after notice and hearing as required by law, the Division enter an order:

- A. Approving the proposed overlapping spacing unit;
- B. Pooling all uncommitted interests in the Unit;
- C. Approving the initial well in the Unit;
- D. Designating Applicant as the operator of the Unit and the horizontal well to be drilled thereon;
- E. Authorizing Applicant to recover its costs of drilling, equipping, and completing the well;

- F. Approving the actual operating charges and costs of supervision, together with a provision adjusting the rates pursuant to the COPAS accounting procedures; and
- G. Imposing a 200% charge for the risk assumed by Applicant in drilling and completing the well against any working interest owner who does not voluntarily participate in the drilling of the well.

Respectfully submitted,

HINKLE SHANOR LLP

/s/ Dana S. Hardy

Dana S. Hardy Jaclyn M. McLean P.O. Box 2068

Santa Fe, NM 87504-2068

Phone: (505) 982-4554 Facsimile: (505) 98208623 dhardy@hinklelawfirm.com jmclean@hinklelawfirm.com

Counsel for Steward Energy II, LLC

Application of Steward Energy II, LLC for Compulsory Pooling and Approval of Overlapping Spacing Unit, Lea County, New Mexico. Steward Energy II, LLC ("Applicant") seeks an order: (1) establishing a 402-acre, more or less, standard, overlapping horizontal spacing unit comprised of the W/2 W/2 of Sections 2 and 11, Township 14 South, Range 38 East, and the W/2 SW/4 of Section 35, Township 13 South, Range 38 East, Lea County, New Mexico ("Unit"); and (2) pooling all uncommitted interests in the San Andres formation underlying the Unit. Applicant seeks to dedicate the Unit to the Broken Bar State 6H well ("Well"), which will be drilled from a surface hole location in the NW/4 NW/4 (Unit D) of Section 14, Township 14 South, Range 38 East, to a bottom hole location in the NW/4 SW/4 (Unit L) of Section 35, Township 13 South, Range 38 East. The completed interval of the Well will be orthodox. The Unit will partially overlap with the spacing units for the Broken Spoke State Com 5H well (API #30-025-45530) and the Dog Bar 11 Fee 3H well (API #30-025-42622). Also to be considered will be the cost of drilling and completing the Well and the allocation of the costs, the designation of Applicant as operator of the Well, and a 200% charge for the risk involved in drilling and completing the Well. The Well is located approximately 17.1 miles southeast of Tatum, New Mexico.

1625 N. French Dr., Hobbs, NM 88240 Phone: (575) 393-6161 Fax: (575) 393-0720

811 S. First St., Artesia, NM 88210

1000 Rio Brazos Road, Aztec, NM 87410 Phone: (505) 334-6178 Fax: (505) 334-6170

Phone: (505) 476-3460 Fax: (505) 476-3462

District II

District III

District IV

EXHIBIT A-2

State of New Mexico Energy, Minerals & Natural Resources Department

OIL CONSERVATION DIVISION 1220 South St. Francis Dr. Santa Fe, NM 87505

Form C-102
Revised August 1, 2011
Submit one copy to appropriate
District Office

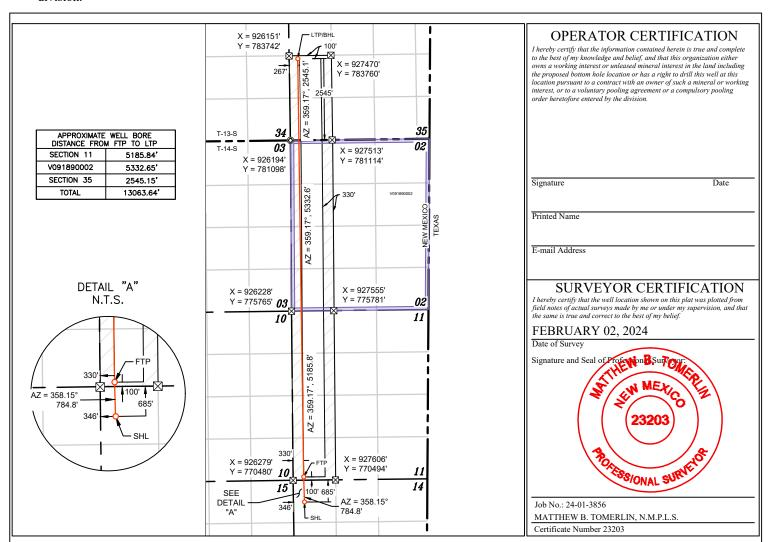
☐ AMENDED REPORT

WELL LOCATION AND ACREAGE DEDICATION PLAT

API Number	Pool Code	Pool Name	
	7500	Bronco; San Andres, South Pool	
Property Code			Well Number #6H
OGRID No. 371682	Operator Name Elevation STEWARD ENERGY II, LLC 3766'		
	Surface	Location	

Range 14 14 S 38 E 685 **NORTH** 346 WEST LEA D Bottom Hole Location If Different From Surface Range East/West line UL or lot no Township County 35 13 S 38 E SOUTH **WEST** 2545 267 LEA Joint or Infill Dedicated Acres Order No 402.18

No allowable will be assigned to this completion until all interests have been consolidated or a non-standard unit has been approved by the division.





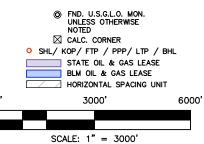
NAD 83 (FTP) 100' FSL & 330' FWL
LATITUDE = 33.111964°
LONGITUDE = -103.075096°
NAD 27 (FTP)
LATITUDE = 33.111857°
LONGITUDE = -103.074598°
STATE PLANE NAD 83 (N.M. EAST)
N: 770583.51' E: 926608.14'
STATE PLANE NAD 27 (N.M. EAST)
N: 770521.58' E: 885432.09'

NAD 83 (LTP/BHL) 2545' FSL & 267' FWL
LATITUDE = 33.147864°
LONGITUDE = -103.075200°
NAD 27 (LTP/BHL)
LATITUDE = 33.147757°
LONGITUDE = -103.074701°
STATE PLANE NAD 83 (N.M. EAST)
N: 783645.79' E: 926419.62'
STATE PLANE NAD 27 (N.M. EAST)
N: 783583.48' E: 885243.63'

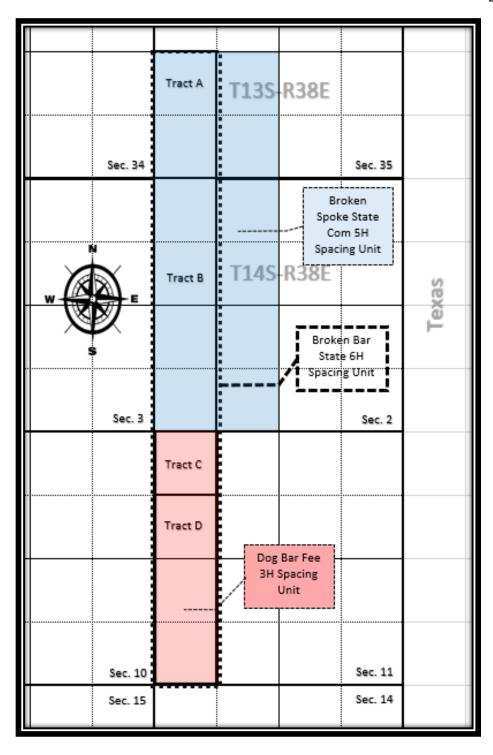
Steward Energy II, LLC Case No. 24170 Exhibit A-2

NOTES

- 1. ALL COORDINATES, BEARINGS, AND DISTANCES CONTAINED HEREIN ARE GRID, BASED UPON THE NEW MEXICO STATE PLANE COORDINATES SYSTEM, NORTH AMERICAN DATUM 83, NEW MEXICO EAST (3001), NAVD 88.
- 2. THIS DOCUMENT IS BASED UPON AN ON THE GROUND SURVEY PERFORMED DURING FEBRUARY, 2024. CERTIFICATION OF THIS DOCUMENT IS ONLY TO THE LOCATION OF THIS EASEMENT IN RELATION TO RECORDED MONUMENT OF DEEDS PROVIDED BY THE CLIENT.
- 3. ELEVATIONS MSL, DERIVED FROM G.N.S.S. OBSERVATION AND DERIVED FROM SAID ON-THE-GROUND SURVEY.



Broken Bar State 6H W/2SW/4 of Section 35, T13S-R38E, N.M.P.M W/2W/2 of Section 2, and the W/2W/2 of Section 11, T14S-R38E, N.M.P.M Lea Co., NM



Steward Energy II, LLC Case No. 24170 Exhibit A-3

<u>Tract A - (W/2SW/4 of Section 35, T13S-R38E, being 80.00 Acres)</u>

Steward Energy II, LLC

WI

98.808595%

<u>Tract B - (W/2W/2, also described as Lot 3, W/2S/2NW/4 and the W/2SW/4, of Section 2, T14S-R38E, being 162.18 Acres)</u>

Steward Energy II, LLC

WI 87.145375%

<u>Tract C - (W/2N/2NW/4, also described as the NW/4NW/4, of Section 11, T14S-R38E, being 40.00 Acres)</u>

Steward Energy II, LLC

WI

90.196078%

Tract D - (W/2SW/4 and SW/4NW/4 of Section 11, T14S-R38E, being 120.00 Acres)

Steward Energy II, LLC

WI

90.196078%

Tract A

(W/2SW/4 of Section 35, T13S-R38E, being 80.00 Acres)

Committed

<u>Owner</u>	<u>Type</u>	WI Ownership	<u>Status</u>
Steward Energy II, LLC	WI	98.808595%	Committed - JOA Executed
	Totals:	98.808595%	

Uncommitted

<u>Owner</u>	<u>Type</u>	WI Ownership	<u>Status</u>
Bailey, Rose Marie	ULMI	<mark>0.136719%</mark>	Uncommitted
Leta M. Loflin, d/b/a Loflin Oil Company	ULMI	0.781250%	<u>Uncommitted</u>
Popplewell, Mary E.	<mark>ULMI</mark>	<mark>0.091146%</mark>	Uncommitted
Randall, David E.	<mark>ULMI</mark>	<mark>0.091146%</mark>	Uncommitted
Randall, Patricia Ann	<mark>ULMI</mark>	<mark>0.091146%</mark>	Uncommitted
	Totals:	1.191407%	
	Grand Totals:	100.000000%	

Overriding Royalty Interest Owners

<u>Owner</u>	<u>Туре</u>
PetroVen Inc.	ORRI
William C. Bahlburg	ORRI

Tract B

(W/2W/2, also described as Lot 3, W/2S/2NW/4 and the W/2SW/4, of Section 2, T14S-R38E, being 162.18 Acres)

Committed

<u>Owner</u>	<u>Type</u>	WI Ownership	<u>Status</u>
Steward Energy II, LLC	WI	100.000000%	Committed - JOA Executed
	Totals:	100.000000%	

Overriding Royalty Interest Owners

<u>Owner</u>	<u>Type</u>
PetroVen Inc.	ORRI .
William C. Bahlburg	ORRI ORRI

Tract C

(W/2N/2NW/4, also described as the NW/4NW/4, of Section 11, T14S-R38E, being 40.00 Acres)

Committed

<u>Owner</u>	<u>Type</u>	WI Ownership	<u>Status</u>
Steward Energy II, LLC	WI	100.000000%	Committed - JOA Executed
	Totals:	100.000000%	

Overriding Royalty Interest Owners

<u>Owner</u>	<u>Type</u>	
PetroVen Inc.	<mark>ORRI</mark>	
William C. Bahlburg	<mark>ORRI</mark>	

Tract D

(W/2SW/4 and SW/4NW/4 of Section 11, T14S-R38E, being 120.00 Acres)

Committed

<u>Owner</u>	<u>Type</u>	WI Ownership	<u>Status</u>
Steward Energy II, LLC	WI	100.000000%	Committed - JOA Executed
	Totals:	100.000000%	

Recapitulation

Committed

<u>Owner</u>	<u>Type</u>	WI Ownership
Steward Energy II, LLC	WI	99.763011%
	Totals:	99.763011%

Uncommitted

<u>Owner</u>	<u>Type</u>	WI Ownership
PetroVen Inc.	ORRI	<mark>0.00000%</mark>
William C. Bahlburg	ORRI	<mark>0.00000%</mark>
Bailey, Rose Marie	<mark>ULMI</mark>	<mark>0.027196%</mark>
Leta M. Loflin, d/b/a Loflin Oil	<mark>ULMI</mark>	<mark>0.155403%</mark>
Company		
Popplewell, Mary E.	<mark>ULMI</mark>	<mark>0.018130%</mark>
Randall, David E.	<mark>ULMI</mark>	<mark>0.018130%</mark>
Randall, Patricia Ann	<mark>ULMI</mark>	<mark>0.018130%</mark>
	Totals:	0.236990%
	Grand Totals:	100.000000%



*****VIA CERTIFIED U.S.P.S. MAIL #7022 0410 0003 4658 6316******

January 3, 2024

Patricia Ann Randall 5109 Tree Top Lane Garland, TX 75044-5569

Re: Well Proposal

Broken Bar State 6H

W/2W/2 of Sections 2 and 11, T14S-R38E & W/2SW/4 of Section 35, T13S-R38E

Lea County, New Mexico

Dear Owner.

Steward Energy II, LLC ("Steward") hereby proposes to drill and complete the Broken Bar State **6H** as a horizontal well ("Well"), at the following locations, formation, and depth referenced below, which are subject to change based on final determination:

SHL: 334' FWL & 674' FNL of Sec. 14, T14S-R38E FTP: 334' FWL & 100' FSL of Sec. 11, T14S-R38E BHL: 334' FWL & 2,540' FSL of Section 35, T13S-R38E

Formation: San Andres

Total Vertical Depth and Measured Depth: ~ 5,357' / 18,907'

Steward proposes the formation of a Horizontal Spacing Unit ("HSU"), covering the W/2W/2 of Sections 2 and 11, T14S-R38E and the W/2SW/4 of Section 35, T13S-R38E, Lea County, New Mexico, containing 402.18 acres, more or less. Portions of these lands may be covered by an existing Joint Operating Agreements ("JOAs"), also covering the San Andres formation, and Steward hereby submits for your consideration, a new Joint Operating Agreement, dated December 1, 2023, being a modified AAPL Form 610 – 1989 Model Form Operating Agreement ("NJOA"), to govern proposals and operations within the HSU. The NJOA shall supersede any existing operations under any JOAs. The NJOA has the following general provisions:

Effective Date: December 1, 2023 Operator: Steward Energy II, LLC

Contract Area: 402.18 acres, more or less, being the W/2W/2 of Sections 2 and 11, T14S-

R38E & W/2SW/4 of Section 35, T13S-R38E, Lea County, New Mexico

Non-Consent Penalty: 300%

Overhead Rate: \$7,000 / \$700 (drilling / producing monthly)

Steward Energy II, LLC Case No. 24170 Exhibit A-4

Well Proposal Broken Bar State 6H January 3, 2024

<u>Enclosed are documents for your review and execution</u>. Please see detailed Authorization for Expenditure ("AFE"), reflecting estimated costs that will be incurred to drill, complete, and equip the Well associated with this proposal.

<u>If you intend to participate</u>, please execute in the appropriate box on the AFE, and return to the undersigned within 30 days of receipt of this proposal. The AFE represents an estimated cost and is subject to change once the Well is drilled/completed and actual costs are incurred. Parties electing to participate are responsible for their proportionate share of actual costs.

Should you elect to participate in the Well, your execution of the NJOA is required. Please execute in the appropriate line, notarize, and return to the undersigned within 30 days of receipt of this proposal.

Your interest can be found on the AFE and Exhibit A to the proposed NJOA. Please note that this interest is subject to change pending further title verification.

<u>Steward will submit an application for a Compulsory Pooling Order with the New Mexico Oil Conservation Division within 30 days of your receipt of this letter.</u> This will allow Steward to move forward with planning and drilling the Wells while allowing time to properly execute a NJOA amongst the parties.

Please note that Steward is open to discuss possible trades, assignments, etc. of your interest in the subject acreage. Should you be interested or have any questions, please feel free to contact me at the information listed below.

Failure to respond within 30 days shall be deemed an election NOT to participate.

Please send your election and all communication to:

Steward Energy II, LLC Land Department 2600 Dallas Parkway, Suite 400 Frisco, Texas 75034

For questions regarding this well proposal please contact the Land Department via email land@stewardenergy.net or call (214) 297-0500.

Respectfully,

Cooper Newlan Sr. Landman

Attachments



AUTHORIZATION FOR EXPENDITURE

Well Name: Broken Bar State 6H

Operator: Steward Energy II, LLC

 AFE Type:
 Development Drlg/Comp
 AFE Date: 1/3/2024

Well Type: Oil

Legal:

Section 11: W/2W/2, Section 2 W/2W/2 Township 13 South, Range 38 East & Section 35: SW/4,

Prop. Depth: 5361.00 TVD, 18880.00 MD County, State: Lea, NM

Field: Bronco; San Andres, South Prep. By: Tim Hilton

Surface Location: 334' FWL & 674' FNL of Sec. 14, T14S-R38E

Township 12 South, Range 38 East

Bottom Hole Location: 334' FWL & 2,540' FSL of Section 35, T13S-R38E

ccount #	Cost Breakdown	Drilling	Dry Hole	Completion Cost	Workover	Total
8200.100	Land, Surveying & Legal	\$8,000	\$8,000			\$8,000
8200.101	Abstract, Title & Permit	\$55,000	\$55,000			\$55,000
8200.102	ROW & Surface Damages	\$20,000	\$20,000			\$20,000
8200.103	Road, Pad Location & Pit Building	\$58,500	\$58,500			\$58,500
8200.104	Environ, Reg & Safety	\$4,000	\$4,000			\$4,000
8200.105	Well Insurance	\$6,200	\$6,200			\$6,200
8200.113	Contract Labor	\$12,850	\$12,850			\$12,850
8200.114	Consulting Services & Contract Supervision	\$105,500	\$105,500			\$105,500
8200.120	Vacuum & Pump Truck	\$8,500	\$8,500			\$8,500
8200.122	Material Transportation	\$18,400	\$18,400			\$18,400
8200.126	Fuel	\$105,600	\$105,600			\$105,600
8200.131	Chemical-Downhole Treating	\$10,160	\$10,160			\$10,160
8200.132	Mud & Additives	\$98,000	\$98,000			\$98,000
8200.140	Mob/Demob	\$90,000	\$90,000			\$90,000
8200.141	Mud Disposal/Pit Closure	\$210,000	\$210,000			\$210,000
8200.142	Trailer Rental, Camp & Catering	\$47,700	\$47,700			\$47,700
8200.144	Drilling Rig - Daywork or Footage	\$313,200	\$313,200			\$313,200
8200.149	Bits, Mills & Reamers	\$50,500	\$50,500			\$50,500
8200.151	Directional Services	\$178,200	\$178,200			\$178,200
8200.160	Casing Crews & Services	\$42,700	\$42,700			\$42,700
8200.161	Cementing Services	\$190,000	\$190,000			\$190,000
8200.169	Water Transfer	\$12,500				\$12,500
8200.170	Water Purchase	\$38,000	\$38,000			\$38,000
8200.175	Surface Equipment Rental & Services	\$205,800	\$205,800			\$205,800
8200.176	Downhole Equipment Rental & Services	\$60,000	\$60,000			\$60,000
8200.193	Downhole Inspection/Testing - Casing, Tubing & Rods	\$86,650	\$86,650			\$86,650
8200.301	Overhead	\$20,000	\$20,000			\$20,000
	IDC Total:	\$2,055,960	\$2,043,460			\$2,055,960
8250.200	Conductor/Drive Pipe	\$20,600	\$20,600			\$20,600
8250.201	Surface Casing	\$68,149	\$68,149			\$68,149
8250.203	Production Casing	\$714,400	\$714,400			\$714,400
8250.205	Wellhead Equipment, Flow Tee & Meter Run	\$20,880	\$20,880			\$20,880
8250.214	Other Downhole Equipment	\$545,854	\$545,854			\$545,854
	TDC Total:	\$1,369,883	\$1,369,883			\$1,369,883
	Development Drlg/Comp Total:	\$3,425,843	\$3,413,343			\$3,425,843
8300.110	Company Labor					\$78,000
8300.114	Consulting Services & Contract Supervision					\$68,000
8300.120	Vacuum & Pump Truck					\$54,000
8300.122	Material Transportation					\$36,000
8300.126	Fuel					\$15,500

8300.131		Drilling Dr	y Hole	Completion Cost	Workover	Total
	Chemicals - Downhole Treating	<u> </u>			<u> </u>	\$6,500
8300.133	Completion Fluid					\$90,000
8300.142	Trailer Rental, Camp & Catering					\$10,500
8300.143	Well Control - BOP, Isolation Assy					\$155,000
8300.146	Completion/Workover Rig					\$158,450
8300.148	Reverse Unit					\$70,000
8300.149	Bits, Mills & Reamers					\$8,500
8300.169	Water Transfer	\$146,000				\$146,000
8300.170	Water Purchase					\$400,250
8300.171	Stimulation - Frac, Acid, Gravel Pack					\$3,240,000
8300.175	Surface Equipment Rental & Services					\$128,000
8300.176	Downhole Equipment Rental & Services					\$152,000
	ICC Total:					\$4,816,700
8350.205	Wellhead Equipment, Flow Tee & Meter Run	\$20,000				\$20,000
8350.206	Tubing					\$38,000
8350.211	Electric Submersible Pumps					\$305,500
8350.221	Surface VSD, Transformer, POC & Associated Equipment					\$38,000
8350.224	Electrical Installation & Power Generation					\$55,000
8350.234	Surface Pump & LACT's					\$1,500
	TCC Total:					\$458,000
8600.100	Land, Surveying, & Legal	\$1,000				\$1,000
8600.102	ROW & Surface Damages	\$16,000				\$16,000
8600.111	Company Supervision	\$6,500				\$6,500
8600.120	Vaccum & Pump Truck	\$7,500				\$7,500
8600.122	Material Transportation	\$1,800				\$1,800
8600.175	Surface Equipment Rental & Services	\$1,500				\$1,500
	IFC Total:					\$34,300
8650.222	Instrumentation & Meters	\$11,000				\$11,000
8650.223	SCADA & Communications	\$5,000				\$5,000
8650.224	Electrical Installation & Power Generation	\$10,000				\$10,000
8650.229	Prod & SWD Facility Inst.	\$95,000				\$95,000
8650.231	Separator, Heater Treater, FWKO	\$79,000				\$79,000
8650.233	Flowline & Gathering Lines	\$14,500				\$14,500
8650.235	Miscellaneous Non-Controllable - Pipe, Valves & Fittings	\$75,000				\$75,000
	TFC Total:					\$289,500
	Development Drlg/Comp Total:					\$5,598,500
				Totals:		\$9,024,343
The u	undersign elects to □ / not to □ particip	pate in the Broker	n Bar Sta		r proportioinate working	\$9,024,34
wner Name:	Patricia Ann Randall	Working Inte	erest (%):	0.018130%	Amount(\$):	\$15,019
	Approved by:				Title:	

Communication Timeline

Chronology of contact with locatable uncommitted interest:

- August 1, 2016 Steward Energy II, LLC ("Steward") acquires title to forty-two (42) oil and gas leases, from Manzano, LLC et al, effective 8/1/2016, covering Tracts A through D. At the time of this acquisition, Tracts B, C, and D were fully leased and / or held by production from the Broken Spoke 2 State 1H (API 30-025-41004), Dog Bar Fee 1H (API 30-025-42873), Dog Bar Fee 2H (API 30-025-42121) and Dog Bar Fee 3H (API 30-025-42622). Up until present, Steward has maintained and extended the acquired leases located as necessary or perpetuated the leases from production in paying quantities.
- August 1, 2016 At the time of this acquisition, Tract A is originally composed of forty-eight (48) unique mineral owners, Tract B is composed of one (1) unique mineral owner, while Tracts C and D are each composed of twelve (12) unique mineral owners.
- January 1, 2017 Steward begins to acquire oil and gas leases from the remaining unleased mineral owners in Tract A.
- May 2, 2019 Steward spuds the Broken Spoke State Com 5H (API 30-025-45530) and completes said well on 5/15/2019. The Broken Spoke State Com 5H has continually produced since being completed.
- December 22, 2023 Steward Energy II, LLC sends the Broken Bar State 6H joint operating agreements and well proposals to all uncommitted owners via certified U.S. Mail.
- January 22, 2024 Steward Energy II, LLC has not yet received any executed well proposals, and/or joint
 operating agreements, from uncommitted owners who chose to participate in the drilling and completion
 of the Broken Bar State 6H.

Steward Energy II, LLC Case No. 24170 Exhibit A-5

STATE OF NEW MEXICO DEPARTMENT OF ENERGY, MINERALS AND NATURAL RESOURCES OIL CONSERVATION DIVISION

APPLICATION OF STEWARD ENERGY II, LLC FOR COMPULSORY POOLING AND APPROVAL OF OVERLAPPING SPACING UNIT, LEA COUNTY, NEW MEXICO

CASE NO. 24170

SELF-AFFIRMED STATEMENT OF SHANE SEALS

- 1. I am a geologist at Steward Energy II, LLC ("Steward") and am over 18 years of age. I have personal knowledge of the matters addressed herein and am competent to provide this Self-Affirmed Statement. I have previously testified before the New Mexico Oil Conservation Division ("Division"), and my credentials as an expert in petroleum geology matters were accepted and made a matter of record.
 - 2. I am familiar with the geological matters that pertain to the above-referenced case.
- 3. **Exhibit B-1** is a location map of the proposed horizontal spacing unit ("Unit") within the San Andres formation. The approximate wellbore path for the proposed **Broken Bar State 6H** well ("Well") is represented by a light green dashed line. Existing producing wells in the targeted interval are represented by thin, light blue solid lines.
- 4. **Exhibit B-1** also contains a subsea structure map for the top of the Pi Marker in the San Andres formation that is representative of the targeted interval within the formation. The data points are indicated by red circles. The approximate wellbore path for the Well is depicted by a light green dashed line. The map demonstrates the formation is gently dipping to the south in this area. I do not observe any faulting, pinch-outs, or geologic impediments to developing the targeted intervals with horizontal wells.

Steward Energy II, LLC Case No. 24170 Exhibit B

- 5. **Exhibit B-1** identified three wells penetrating the targeted interval I used to construct a stratigraphic cross-section from A to A'. I used these well logs because they penetrate the targeted interval, are of good quality, and are representative of the geology in the area.
- 6. **Exhibit B-2** is a stratigraphic cross-section using the representative wells identified on **Exhibit B-1**. It contains gamma ray, resistivity, and porosity logs. The proposed landing zone for the Well is labeled on the exhibit. This cross-section demonstrated the target interval is continuous across the Unit.
- 7. In my opinion, a standup orientation for the Well is appropriate to properly develop the subject acreage because of consistent rock properties throughout the Unit and slightly dominant stress regime that yields a preferred fracture orientation in this portion of the trend.
- 8. Based on my geologic study of the area, the targeted interval underlying the Unit is suitable for development by horizontal wells and the tracts comprising the Unit will contribute more of less equally to the production of the Well.
- 9. In my opinion, the granting of Steward's application will serve the interests of conservation, the protection of correlative rights, and the prevention of waste.
- 10. The exhibits attached hereto were either prepared by me or under my supervision or were compiled from company business records.
- 11. I understand this Self-Affirmed Statement will be used as written testimony in this case. I affirm my testimony above is true and correct and is made under penalty of perjury under the laws of the State of New Mexico. My testimony is made as of the date identified next to my signature below.

Shane Seals

3

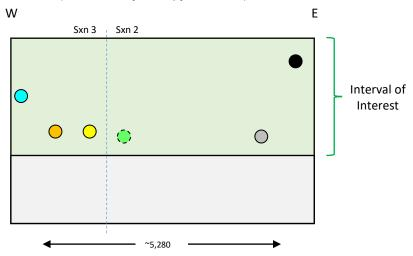
02/15/2024

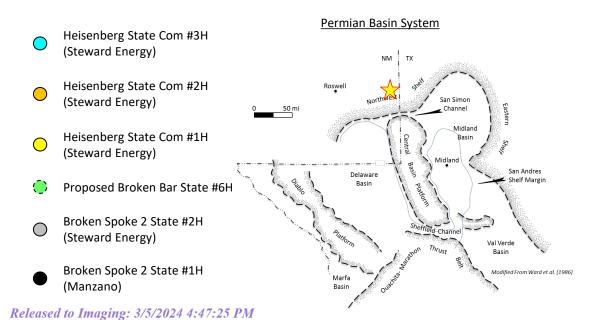
Date


Gun Barrel

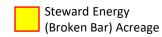
(Not to scale - Refer to map for orientation)

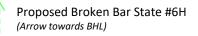
Steward Energy II, LLC Case No. 24170 Exhibit B-1











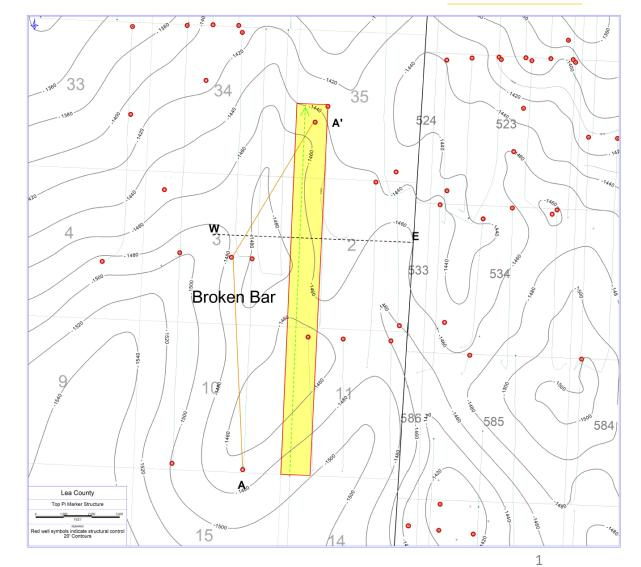
Producing Horizontal San
Andres Well
(Well Symbol at BHL)

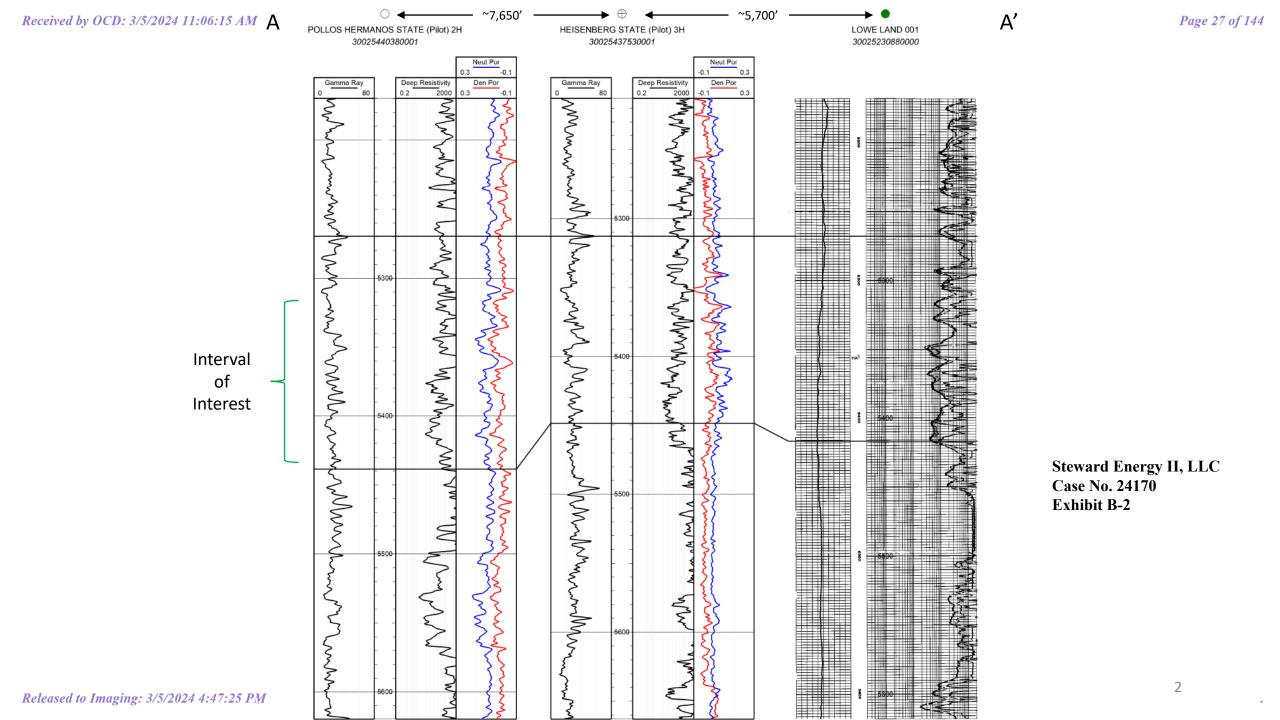


0 ft 2,000 ft

Gun Barrel

Cross Section





APPLICATION OF STEWARD ENERGY II, LLC FOR COMPULSORY POOLING AND APPROVAL OF OVERLAPPING SPACING UNIT, LEA COUNTY, NEW MEXICO,

CASE NO. 24170

SELF-AFFIRMED STATEMENT OF DANA S. HARDY

- I am attorney in fact and authorized representative of Steward Energy II, LLC, the Applicant herein.
- 2. I am familiar with the Notice Letters attached as **Exhibit C-1** and caused the Notice Letters, along with the Application in this case, to be sent to the parties set out in the chart attached as **Exhibit C-2**. This includes the interest owners in the overlapping spacing unit.
- 3. Exhibit C-2 also provides the date each Notice Letter was sent and the date each return was received.
- 4. Copies of the certified mail green cards and white slips are attached as **Exhibit C-3** as supporting documentation for proof of mailing and the information provided on Exhibit C-2.
- 5. On February 13, 2024, I caused a notice to be published to all interested parties in the Hobbs News-Sun. An Affidavit of Publication from the Legal Clerk of the Hobbs News-Sun, along with a copy of the notice publication, is attached as **Exhibit C-4**.
- 6. I understand this Self-Affirmed Statement will be used as written testimony in the subject cases. I affirm that my testimony above is true and correct and it made under penalty of perjury under the laws of the State of New Mexico. My testimony is made as of the date handwritten next to my signature below.

/s/ Dana S. Hardy
Dana S. Hardy

March 3, 2024 Date

> Steward Energy II, LLC Case No. 24170 Exhibit C



HINKLE SHANOR LLP

ATTORNEYS AT LAW
P.O. BOX 2068
SANTA FE, NEW MEXICO 87504

505-982-4554 (FAX) 505-982-8623

WRITER: Dana S. Hardy, Partner dhardy@hinklelawfirm.com

February 7, 2024

<u>VIA CERTIFIED MAIL</u> RETURN RECEIPT REQUESTED

TO ALL PARTIES ENTITLED TO NOTICE

Re: Case No. 24170 – Application of Steward Energy II, LLC for Compulsory Pooling and Approval of Overlapping Spacing Unit, Lea County, New Mexico.

To whom it may concern:

This letter is to advise you that the enclosed application was filed with the New Mexico Oil Conservation Division. The hearing will be conducted on **March 7, 2024,** beginning at 8:15 a.m.

The hearing will be conducted in a hybrid fashion, both in-person at the Energy, Minerals, Natural Resources Department, Wendell Chino Building, Pecos Hall, 1220 South St. Francis Drive, 1st Floor, Santa Fe, NM 87505 and via the WebEx virtual meeting platform. To participate virtually, see the instructions posted on the OCD Hearings website: https://www.emnrd.nm.gov/ocd/hearing-info/. You are not required to attend this hearing, but as an owner of an interest that may be affected by this application, you may appear and present testimony. Failure to appear at that time and become a party of record will preclude you from challenging the matter at a later date.

Pursuant to Division Rule 19.15.4.13.B, a party who intends to present evidence at the hearing shall file a pre-hearing statement and serve copies on other parties, or the attorneys of parties who are represented by counsel, at least four business days in advance of a scheduled hearing, but in no event later than 5:00 p.m. Mountain Time, on the Thursday preceding the scheduled hearing date. The statement must be submitted through the OCD E-Permitting system (https://www.apps.emnrd.nm.gov/ocd/ocdpermitting/) or via e-mail to ocd.hearings@emnrd.nm.gov and should include: the names of the parties and their attorneys, a concise statement of the case, the names of all witnesses the party will call to testify at the hearing, the approximate time the party will need to present its case, and identification of any procedural matters that are to be resolved prior to the hearing.

Please contact Cooper Newlan, Senior Landman at Steward Energy II, LLC, via email at cooper.newlan@stewardenergy.net if you have questions regarding these matters.

Sincerely,
/s/ Dana S. Hardy
Dana S. Hardy

Steward Energy II, LLC Case No. 24170 Exhibit C-1

Enclosure

PO BOX 10 ROSWELL, NEW MEXICO 88202 (575) 622-6510 FAX (575) 623-9332 7601 JEFFERSON ST NE · SUITE 180 ALBUQUERQUE, NEW MEXICO 87109 505-858-8320 (FAX) 505-858-8321 PO BOX 2068 SANTA FE, NEW MEXICO 87504 (505) 982-4554 FAX (505) 982-8623

APPLICATION OF STEWARD ENERGY II, LLC FOR COMPULSORY POOLING AND APPROVAL OF OVERLAPPING SPACING UNIT, LEA COUNTY, NEW MEXICO,

CASE NO. 24170

NOTICE LETTER CHART

PARTY	NOTICE LETTER SENT	RETURN RECEIVED
Anselmi, Vivian Lowe	02/07/24	02/12/24
4904 97th Street		
Lubbock, TX 79424-4804		
William C. Bahlburg	02/07/24	02/23/24
PO Box 560430		
The Colony, TX 75056-0430		
Bailey, Rose Marie	02/07/24	02/22/24
716 N. 5th St.		
Rogers, AR 72756		Return to sender.
Bowman, Shain	02/07/24	02/21/24
21581 Megan Drive		
Frenchtown, MT 59834-8704		
CTH Royalties, LLC	02/07/24	02/16/24
PO Box 1761		
Aledo, TX 76008-1761		
Christmann Mineral Company	02/07/24	02/14/24
7822 Orlando Avenue		
Lubbock, TX 79423		
Cockrell, Chaney Conine	02/07/24	02/15/24
PO Box 5321		
Granbury, TX 76049		
Collins Permian LP	02/07/24	02/16/24
3824 Cedar Springs Road #414		
Dallas, TX 75219		
Conine, Chad S.	02/07/24	02/15/24
310 N. 40th Street		
Waco, TX 76710		
Conine, Shana Lowe	02/07/24	02/22/24
PO Box 5883		
Granbury, TX 76049		
Davis, Ann E.	02/07/24	02/12/24
6216 Thicket Street, NW		
Albuquerque, NM 87120		

Steward Energy II, LLC Case No. 24170 Exhibit C-2

APPLICATION OF STEWARD ENERGY II, LLC FOR COMPULSORY POOLING AND APPROVAL OF OVERLAPPING SPACING UNIT, LEA COUNTY, NEW MEXICO,

CASE NO. 24170

Davis, Joel Glenn 2308 Vancouver Circle	02/07/24	Per USPS Tracking (Last Checked 03/02/24):
Columbia, MO 65203-8492		(Lust Checked 03/02/21).
0014111014, 1110 00200 0102		02/12/24 – Delivered to
		individual at the address.
Durant, Calley Conine	02/07/24	02/29/24
2419 Rock Church Highway		
Tolar, TX 76476		
Elk Range Royalties II, LP	02/07/24	Per USPS Tracking
2110 Farrington Street		(Last Checked 03/02/24):
Dallas, TX 75207		
		02/10/24 – Delivered to
	00/07/04	individual at the address.
Elk Range Royalties, LP	02/07/24	Per USPS Tracking
2110 Farrington Street		(Last Checked 03/02/24):
Dallas, TX 75207		02/10/24 – Delivered to
		individual at the address.
Erdlen, Haley Day Lowe	02/07/24	Per USPS Tracking
7 Meadowood Road	02/07/21	(Last Checked 03/02/24):
Bryn Mawr, PA 19010		(
		02/12/24 – Delivered to
		agent for final delivery.
Estate of Ouida Spears	02/07/24	02/26/24
PO Box 984		
Lovington, NM 88260		
Estate of Ronny Paul Lowe	02/07/24	02/20/24
PO Box 549		
Tombstone, AZ 85638		
F. Schuman - R. Kaye Company, LLP	02/07/24	Per USPS Tracking
c/o Marlene Adelman		(Last Checked 03/02/24):
3395 Mountain Breeze Way #325		00/40/04 = 11
Thousand Oaks, CA 91360		02/12/24 – Delivered to
E. 11M. 1 II.C	02/07/24	individual at the address.
Field Minerals, LLC	02/07/24	02/15/24
PO Box 1105		
Lovington, NM 88260		

APPLICATION OF STEWARD ENERGY II, LLC FOR COMPULSORY POOLING AND APPROVAL OF OVERLAPPING SPACING UNIT, LEA COUNTY, NEW MEXICO,

CASE NO. 24170

Fisher, Berry Alvin	02/07/24	02/20/24
2595 West Houghton Lake Road		
Lake City, MI 49651		
Fisher, Charles Kenneth	02/07/24	02/14/24
4524 CR 4119		
Campbell, TX 75422		
Frank T. Fleet, Inc.	02/07/24	02/20/24
PO Box 729		
Ada, OK 74821		
Daniel Fleet Freeman, Trustee of Trust	02/07/24	02/20/24
"A" created u/w/o Margaret Helen		
Kalmar, deceased		
PO Box 729		
Ada, OK 74821-0729		
Futch, Cecil Paul	02/07/24	02/15/24
3637 Fieldcrest Circle		
Garland, TX 75042		
J.M. Welborn Trust, dated 10/23/1992,	02/07/24	02/14/24
f/b/o Ernestine Welborn		
c/o Prosperity Bank, Trustee		
1401 Avenue Q		
Lubbock, TX 79401		
JWD Resources, LLC	02/07/24	02/14/24
PO Box 51908		
Midland, TX 79710		
Jackson, Kimberly M.	02/07/24	02/14/24
254 White Cedar Street		
Houston, TX 77015		
Jones II, Archer Lee	02/07/24	Per USPS Tracking
215 West Road		(Last Checked 03/02/24):
Portsmouth, VA 23707		02/21/24 D 1: 1
		02/21/24 – Delivered to
Jones, Ligon Loflin	02/07/24	individual at the address. 02/21/24
11000 East Quaker Road	02/07/24	U2/21/2 4
Disputanta, VA 23842		
Disputanta, VA 23042		

APPLICATION OF STEWARD ENERGY II, LLC FOR COMPULSORY POOLING AND APPROVAL OF OVERLAPPING SPACING UNIT, LEA COUNTY, NEW MEXICO,

CASE NO. 24170

Katy Pipeline & Production Corporation	02/07/24	02/16/24
104 Audubon Lane		
Lufkin, TX 75904		
Kay Lowe Atcheson Trust, dtd	02/07/24	02/15/24
12/11/2019		
PO Box 64595		
Lubbock, TX 79464-4595		
LDL Lowe Family Partnership, Ltd.	02/07/24	02/20/24
1200 Barton Creek Blvd, Apt 2.		
Austin, TX 78735		
Leta M. Loflin, d/b/a Loflin Oil Co.	02/07/24	02/20/24
PO Box 3315		
Lubbock, TX 79452	0.0 (0.0 (0.0 (0.0 (0.0 (0.0 (0.0 (0.0	0.2 (2.0 (2.1
Lowe Family, Ltd.	02/07/24	02/20/24
PO Box 5883		
Granbury, TX 76049	0.0 (0.7 (0.4	00/00/04
Lowe, Loretta D.	02/07/24	02/20/24
1200 Barton Creek Blvd, Apt. 2		
Austin, TX 78735	00/05/04	D. LIGDO T. 1
Lowe, Martin Dion	02/07/24	Per USPS Tracking
7801 Espanola Trail		(Last Checked 03/02/24):
Austin, TX 78737		02/12/24 – Delivery
		attempted.
Lowe Minerals and Land Family	02/07/24	02/14/24
Partnership, Ltd.		V=/1 // = /
2313 Broadway		
Lubbock, TX 79401		
Loretta D. Lowe Trust, dtd 11/1/1974	02/07/24	02/20/24
1200 Barton Creek Blvd, Apt. 2		
Austin, TX 78735		
Marshall & Winston, Inc.	02/07/24	02/16/24
PO Box 50880		
Midland, TX 79710-0880		

APPLICATION OF STEWARD ENERGY II, LLC FOR COMPULSORY POOLING AND APPROVAL OF OVERLAPPING SPACING UNIT, LEA COUNTY, NEW MEXICO,

CASE NO. 24170

Matthews, Lauren Lowe 3613 Hamilton Avenue	02/07/24	Per USPS Tracking (Last Checked 03/02/24):
Fort Worth, TX 76107		(Last Checked 03/02/24).
Toft worth, 12 70107		02/10/24 – Delivered to
		individual at the address.
Mekusukey Oil Company, LLC	02/07/24	02/15/24
PO Box 816		
Wewoka, OK 74884-0816		
NM Royalty, LLC	02/07/24	02/14/24
PO Box 51908		
Midland, TX 79710		
New Mexico State Land Office	02/07/24	02/15/24
310 Old Santa Fe Trail		
Santa Fe, NM 87504		
Newton, Kathryn Calloway	02/07/24	02/12/24
5004 Woodrow Road		
Lubbock, TX 79424-6609		
NuView IRA, f/b/o Rebecca W. Sutton	02/07/24	02/20/24
280 S. Ronald Reagan Blvd., Suite 200		
Longwood, FL 32750		
Onstead, Lewanda Jean Crumpton	02/07/24	03/01/24
9900 Northshore Blvd., #3106		
Coriscana, TX 75109		
Osborne Family Properties, Ltd.	02/07/24	02/15/24
PO Box 8206		
Wichita Falls, TX 76307		
P.A.W.N. Enterprises, Ltd.	02/07/24	02/20/24
PO Box 729		
Ada, OK 74821-0729		
Permian Development, LLC	02/07/24	02/15/24
PO Box 136879		
Fort Worth, TX 76136		
PetroVen Inc.	02/07/24	02/16/24
Quorum Place		
14901 Quorum Drive, Suite 850		
Dallas, TX 75254		

APPLICATION OF STEWARD ENERGY II, LLC FOR COMPULSORY POOLING AND APPROVAL OF OVERLAPPING SPACING UNIT, LEA COUNTY, NEW MEXICO,

CASE NO. 24170

Phillips, Kathryn M. 11445 Crossno Drive Cleveland, TX 77328	02/07/24	02/20/24
Pilcher, Susan Renee Spears PO Box 756 Eunice, NM 88231	02/07/24	02/15/24
Popplewell, Mary E. 161 Moose Road Calera, OK 74730	02/07/24	Per USPS Tracking (Last Checked 03/02/24): 03/01/24 – Item in transit to the destination.
Randall, David E. 13408 Northwest Court Haslet, TX 76052	02/07/24	Per USPS Tracking (Last Checked 03/02/24): 03/01/24 – Item in transit to the destination.
Randall, Patricia Ann 5109 Tree Top Lane Garland, TX 75044-5569	02/07/24	02/14/24
Read, Kelly Lowe 302 Country Club Lane Levelland, TX 79336	02/07/24	02/12/24
Robak, Theresa Marie 2056 Bancroft Lane Mt. Pleasant, SC 29466	02/07/24	Per USPS Tracking (Last Checked 03/02/24): 03/02/24 – Item in transit to the destination.
Robert Thomas Hartley, L.L.C. PO Box 1024 Clovis, NM 88102	02/07/24	02/15/24
Rock House Resources, LLC 316 Bailey Avenue, Suite 113 Fort Worth, TX 76107	02/07/24	02/15/24
Schuman, Charlotte 2300 Riverside Dr., Unit 9G Tulsa, OK 74114	02/07/24	02/13/24

APPLICATION OF STEWARD ENERGY II, LLC FOR COMPULSORY POOLING AND APPROVAL OF OVERLAPPING SPACING UNIT, LEA COUNTY, NEW MEXICO,

CASE NO. 24170

Shaw, Clarice Fay Futch	02/07/24	02/13/24
28600 Corby Drive		
Livingston, LA 70754		No signature.
Sorenson, David J.	02/07/24	02/15/24
PO Box 1453		
Roswell, NM 88202		
Spears, Jimmy Lester	02/07/24	02/20/24
PO Box 1017		
Carlsbad, NM 88220		
Spears, Priscilla	02/07/24	02/20/24
PO Box 829		
Corvallis, OR 97339		
Spears, Virginia C.	02/07/24	02/23/24
307 North 7th Street		
Lovington, NM 88260		
Suberg, Renae LaJean Futch	02/07/24	02/15/24
340 Friendlywood Drive		
Canyon Lake, TX 78133		
Sugarberry Minerals LP	02/07/24	02/20/24
5950 Cedar Springs Rd Ste 200		
Dallas, TX 75235		
Sutton, Rebecca W.	02/07/24	Per USPS Tracking
100 Spieth Ct.		(Last Checked 03/02/24):
Granbury, TX 76048		
		02/14/24 – Item in transit
	00/07/04	to the next facility.
Teddy Lowe Hartley, L.L.C.	02/07/24	02/14/24
863 Lamont Lane		
Houston, TX 77018		
Thompson, Joseph Scott	02/07/24	Per USPS Tracking
3309 West Lamar Street, Unit B		(Last Checked 03/02/24):
Houston, TX 77019		02/10/24 – Delivered to
		individual at the address.
		murvidual at the address.

STATE OF NEW MEXICO ENERGY, MINERALS AND NATURAL RESOURCES DEPARTMENT OIL CONSERVATION DIVISION

APPLICATION OF STEWARD ENERGY II, LLC FOR COMPULSORY POOLING AND APPROVAL OF OVERLAPPING SPACING UNIT, LEA COUNTY, NEW MEXICO,

CASE NO. 24170

NOTICE LETTER CHART

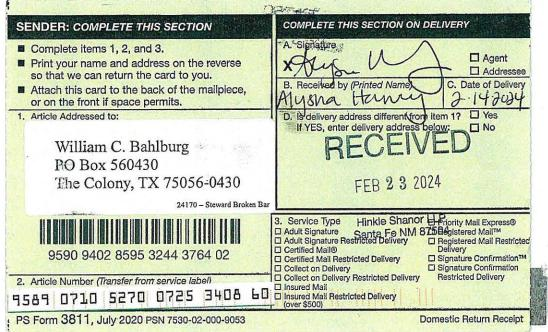
Thompson, Timothy Reed	02/07/24	Per USPS Tracking
25500 Westheimer Pkwy #6105		(Last Checked 03/02/24):
Katy, TX 77494		
		02/13/24 – Item in transit
		to the next facility.
Triune, LLC	02/07/24	02/14/24
2313 Broadway		
Lubbock, TX 79401		
Vesowate, Debra Lowe	02/07/24	02/14/24
3823 84th Street		
Lubbock, TX 79423		
Vora Lowe Hartley Mineral Trust	02/07/24	02/15/24
c/o Robert T. Hartley, Trustee		
PO Box 1024		
Clovis, NM 88102		
WBA Resources, Ltd.	02/07/24	02/14/24
PO Box 50468		
Midland, TX 79710-0468		
Walker, Charles David	02/07/24	02/22/24
PO Box 372		
Granbury, TX 75078		Return to sender.
Wallace Family Partnership, LP	02/07/24	02/14/24
508 West Wall Street, Suite 1200		
Midland, TX 79701		

	U.S. Postal Service [™] CERTIFIED MAIL® RECEIPT Domestic Mail Only
i	For delivery information, visit our website at www.usps.com®.
	OFFICIAL USE
	Certified Mail Fee
	Extra Services & Pees (check box, addited as appropriate)
	Return Receipt (hardcopy) \$ Postmark
	Certified Mail Restricted Delivery \$ Here
	Adult Signature Required \$
	Postage \$ Total Postage and Fees
	Total Postage and Fees
	\$ Sent To
1	Anselmi Vivien I owe
	Street and Apt. No., or PO Box No. 4904 97th Street
. 1	City, State, ZIP+45 Lubbock, TX 79424-4804 24170 - Steward Broken Br

the second secon	CROMONELLANDON
SENDER: COMPLETE THIS SECTION	COMPLETE THIS SECTION ON DELIVERY
 Complete items 1, 2, and 3. Print your name and address on the reverse so that we can return the card to you. Attach this card to the back of the mailpiece, or on the front if space permits. 	A. Signature X Agent Addressee B. Received by (Printed Name) C. Date of Delivery
1. Article Addressed to:	D. Is delivery address different from item 1? Yes If YES, enter delivery address below: No
Anselmi, Vivian Lowe 490497th Street Lubbock, TX 79424-4804	RECEIVED FEB 1 2 2024
9590 9402 8595 3244 3763 96	3. Service Type □ Adult Signature Hinkle Shanor LLP □ Registered Mail™ □ Adult Signature Restricted Reflection Priority Mall Express® □ Certified Mail® □ Certified Mail Restricted Delivery □ Collect on Delivery □ Signature Confirmation™ □ Signature Confirmation
2. Article Number (Transfer from service label)	☐ Collect on Delivery Restricted Delivery ☐ Insured Mail
9589 0710 5270 0725 3408 77	Insured Mail Restricted Delivery (over \$500)
PS Form 3811, July 2020 PSN 7530-02-000-9053	Domestic Return Receipt

Steward Energy II, LLC Case No. 24170 Exhibit C-3

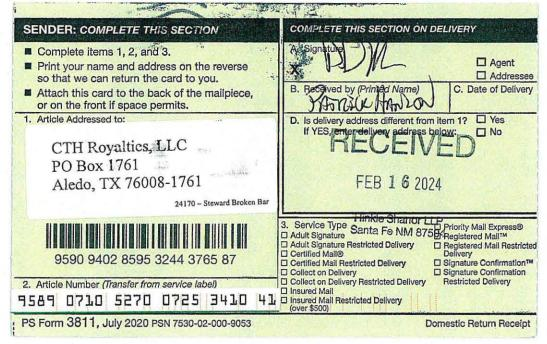




i	Domestic Mail Only	
	For delivery information, visit our v	vebsite at www.usps.com®.
		AL USE
1	Certified Mail Fee	
	\$	A STATE OF THE PARTY OF THE PAR
	Extra Services & Fees (check box, add fee as appr Return Receipt (hardcopy) \$	opriate)
	Return Receipt (electronic)	Postmark
1	Certified Mail Restricted Delivery \$	Here
	Adult Signature Required \$	
	Adult Signature Restricted Delivery \$	
١	Postage	创 图 /
	\$	My Seil
	Total Postage and Fees	SANTA
	\$ Sent To	
1		
Ì		Bowman, Shain
ł		21581 Megan Drive Frenchtown, MT 59834-8704



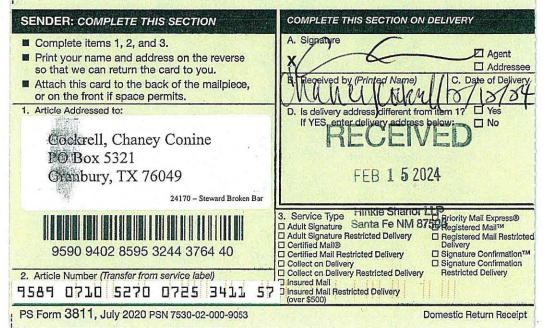




















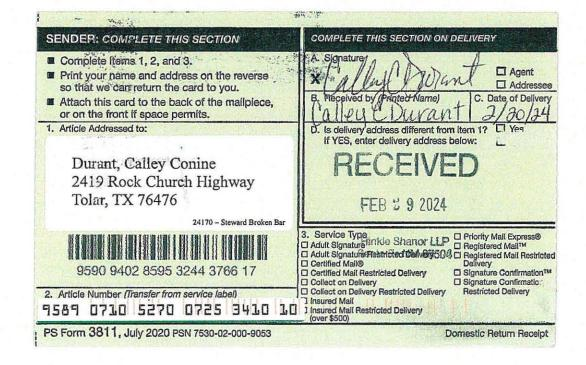





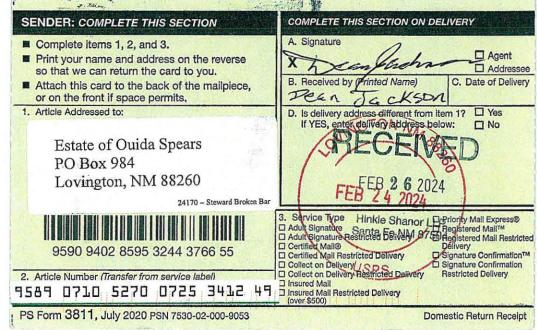




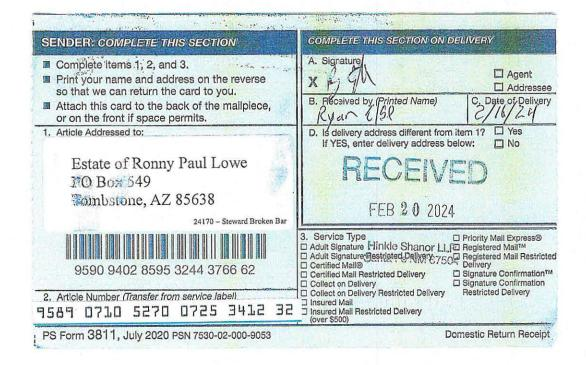








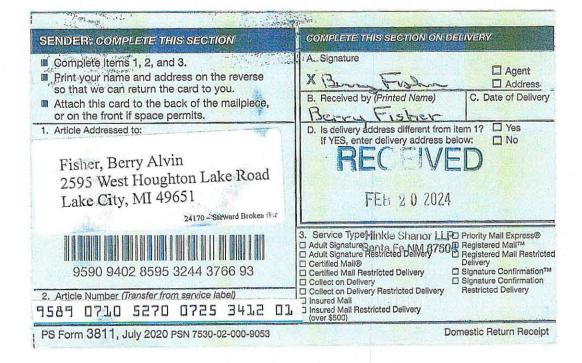




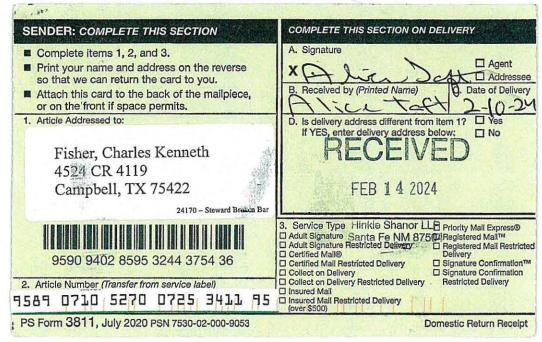













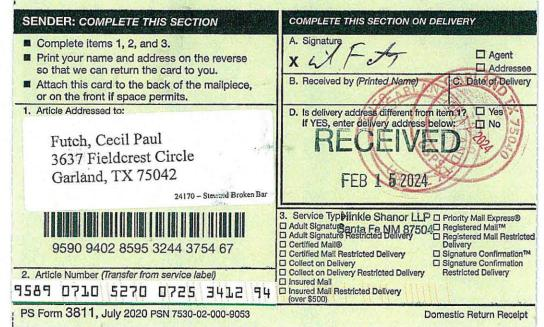













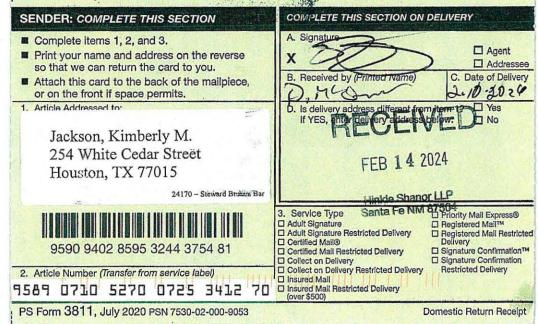




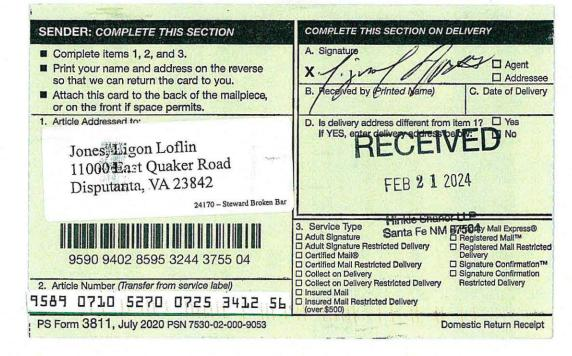




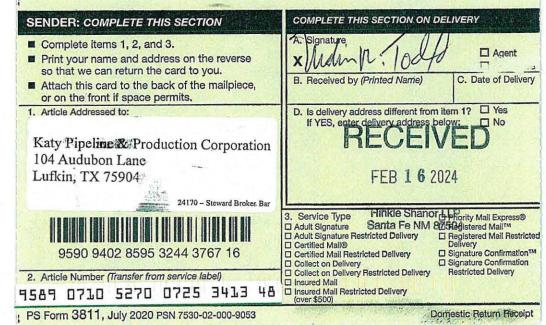




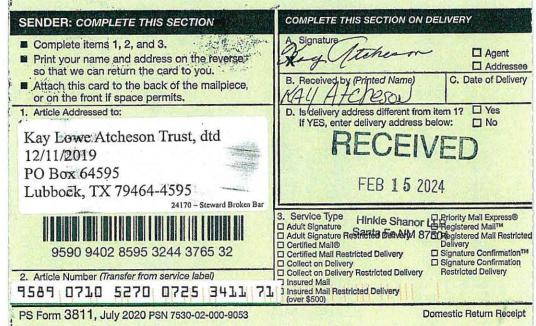
1	Domestic Mail Only	granden viljate by a
	For delivery information, visit or	ur website at www.usps.com®.
	() W C	AL USE
	Certified Mail Fee	
I	\$	
,	Extra Services & Fees (check box, add fee as	eppropriate)
	Return Receipt (hardcopy) \$	NOTES -
ı	Return Receipt (electronic) \$	Postmark Postmark
	Certified Mail Restricted Delivery \$ Adult Signature Required \$	Here
1	Adult Signature Restricted Delivery \$	~ 1
,	Postage	1
i	Costage	1 89
i	Total Postage and Fees	1000 181
1	Total Postage and Pees	The state of the s
ı	\$	SANT
	Sent To	
1	State and Ant Marris Do Don No.	Jones, Ligon Loflin
	Street and Apt. No., or PO Box No.	11000 East Quaker Road
	City, State, ZIP+4 [®]	Disputanta, VA 23842 24170 - Steward Broken Bar







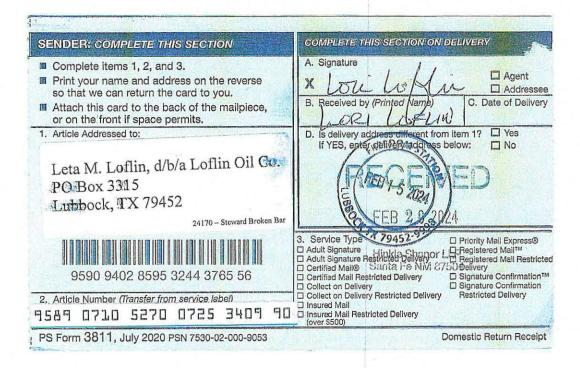




	CERTIFIED MAIL® REC	EIPT
3470	For delivery information, visit our website	at www.usps.com®.
725	Certified Mali Fee \$ Extra Services & Fees (check box, add fee as appropriate)	1722
5270 07	Return Receipt (hardcopy) Return Receipt (electronic) Return Receipt (electronic) Cortified Mall Restricted Delivery Adult Signature Restricted Delivery Adult Signature Restricted Delivery Adult Signature Restricted Delivery Return Receipt (electronic) Restricted Delivery Return Receipt Retur	Postmant Henry
0770	Postage \$ Total Postage and Fees \$	E SANTA ES
Sent To Sent To Sent To Sent To LDL Lowe Family		Family Partnership, Ltd. n Creek Blvd, Apt 2. 78735
	PS Form 3800, January 2023 PSN 7530-02-000-9047	See Reverse for Instructions








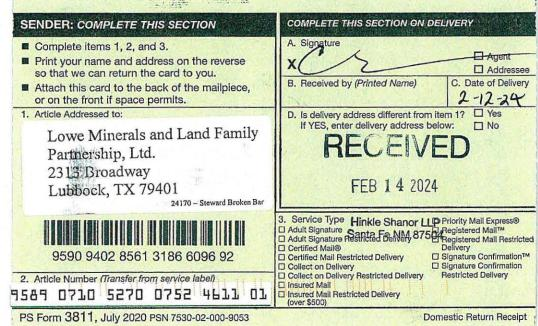




Domestic Mail Only	
For delivery information, visit our	website at www.usps.com®.
OFFICI	AL USE
Certified Mall Fee	
S	
Extra Services & Fees (check box, add fee as app	propriate)
Return Receipt (hardcopy) \$	ANTION S
Return Receipt (electronic) \$	Postmark Here
Adult Signature Required \$	Teres 12
Adult Signature Restricted Delivery \$	
Postage	12-1
6	图 烟 /
Total Postage and Fees	- Carl
	SANTARE
Sent To	SANT
out to	I I
Street and Apt. No., or PO Box No.	Lowe, Loretta D. 1200 Barton Creek Blvd, Apt. 2
All the same of th	Austin, TX 78735
City, State, ZIP+46	24170 - Steward Broken Ba

SENDER: COMPLETE THIS SECTION	COMPLETE THIS SECTION ON DELIVERY
 Complete items 1, 2, and 3. Print your name and address on the reverse so that we can return the card to you. Attach this card to the back of the mailpiece, or on the front if space permits. 	A. Signature Agent Addressee B. Received by (Printed Name) C. Date of Delivery
1. Article Addressed to: Lowe, Loretta D. 1200 Barton Creek Blvd, Apt. 2 Austin, TX 78735	D. Is delivery address different from item 1? Ses If YES, enter delivery address below: No RECEIVED FEB 2 0 2024
9590 9402 8595 3244 3765 63 2. Article Number (Transfer from service label) 1589 0710 5270 0725 3409 83	3. Service Type Hinkle Shanor Priority Mail Express® Adult Signature Residued Delivery Registered Mail™ Registered Mail Restricted Delivery Pelivery Signature Confirmation™ Signature Confirmation™ Signature Confirmation™ Signature Confirmation™ Restricted Delivery Insured Mail Restricted Delivery Restri





11	Domestic Mail Only		
머	For delivery information, visit our website at www.usps.com®.		
m	OFFICIAL USE		
וח	Certified Mail Fee		
2	\$		
072	Extra Services & Fees (check box, add fee as appropriate) Return Receipt (hardcopy) S		
	Return Receipt (electronic) \$ Postmark		
	Certifled Mail Restricted Delivery \$		
5270	Adult Signature Required \$		
L	Adult Signature Restricted Delivery \$		
	Postage		
0770	s		
~	Total Postage and Fees		
	\$ SANTA		
[]"	Sent To		
=0	Street and Apt. No., or PO Box No. 1200 Barton Creek Blyd. Apr. 2		
Ŋ	Street and Apt. No., or PO Box No. 1200 Barton Creek Blvd, Apt. 2 Austin, TX 78735		
U	City, State, ZIP+46 24170 - Steward Broken Bar		





SENDER: COMPLETE THIS SECTION	COMPLETE THIS SECTION ON DELIVERY
 Complete items 1, 2, and 3. Print your name and address on the reverse so that we can return the card to you. Attach this card to the back of the mailpiece, or on the front if space permits. 	A Signature Agent Addressee B. Received by (Frinted Name) C. Date of Delivery
1. Article Addressed to: Marshall & Winston, Inc. PO Box 50880 Midland, TX 79710-0880 24170 - Steward Broken Bar	D. Is delivery address different from item 1?
9590 9402 8561 3186 6097 08 2. Article Number (Transfer from service label) 9589 0710 5270 0752 4610 95	3. Service Type Hinkle Snanor LLP □ Adult Signature Santa Fe NM 875 □ Adult Signature Restricted Delivery □ Certified Mail® □ Collect on Delivery □ Insured Mail □ Insured Mail Restricted Delivery
PS Form 3811, July 2020 PSN 7530-02-000-9053	Domestic Return Receipt

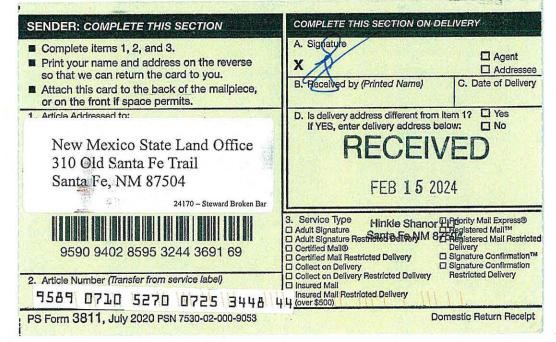




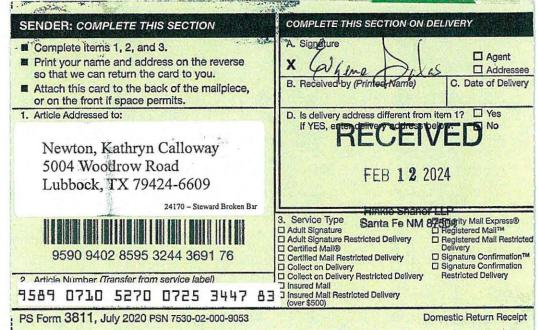













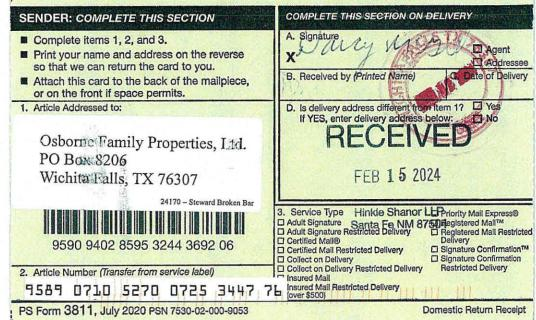




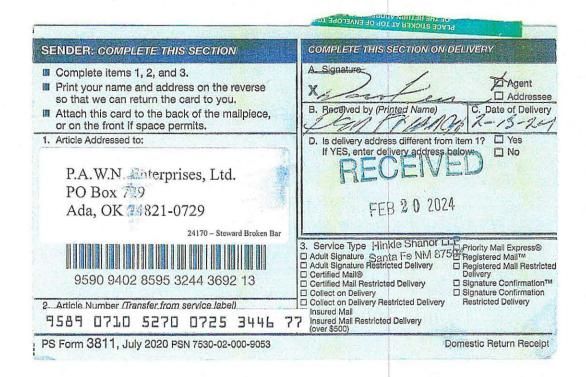









_	Domestic Mail Only	
i i	For delivery information, visit	our website at www.usps.com®.
	OFFIC	IAL USE
רעטח	Certified Mail Fee \$ Extra Services & Fees (check box, add fee	
	Return Receipt (hardcopy) \$ Return Receipt (electronic) \$	Postmark
n C	Certified Mail Restricted Delivery \$ Adult Signature Required \$ Adult Signature Restricted Delivery \$	Nere Nere
ח	Postage \$	田川田
コマノロ	Total Postage and Fees \$	The state of the s
_1	Sent To	The second secon
000	Street and Apt. No., or PO	A.W.N. Enterprises, Ltd
T T	City, State, ZIP+4®	24170 - Steward Broken Bai












	**CEHTIFIED MAIL® REC Domestic Mail Only	EIPT
2hhE	For delivery information, visit our website	at www.usps.com ^e .
5270 0725	Certified Mall Fee \$ Extra Services & Fees (check box, add fee as appropriate) Return Receipt (inardcopy) Return Receipt (electronic) Certified Mall Restricted Delivery Adult Signature Required Adult Signature Restricted Delivery \$	Postmark Here
OZZO	Postage \$ Total Postage and Fees \$ Sent To	
9589	Street and Apt. No., Phillips, Kathryn M. 11445 Crossno Drive City, State, 2/P+4* Cleveland, TX 77328	sward Broken Bai
	PS Form 3800, January 2023 PSN 7530-02-000-9047	See Reverse for Instructions




	U.S. Postal Servi CERTIFIED MA Domestic Mail Only	
-	For delivery information, v	isit our website at www.usps.com ^o .
7	OFFIC	CIAL USE
3	Certified Mail Fee \$	
!	Extra Services & Fees (check box, add	d fee as appropriate)
	Return Receipt (electronic) \$	Postmark
1	Certified Mail Restricted Delivery \$	Here
	Adult Signature Required \$	Tiele I
ı	Adult Signature Restricted Delivery \$	140 140
•	Postage	15/
	\$	8
	Total Postage and Fees	120 000 / 50
	\$	1 (N / S / S)
U	Sent To	A Committee of the comm
	4	Pilcher, Susan Rence Spears
	Street and Apt. No., or PO E	PO Box 756
		Eunice, NM 88231
	City, State, ZIP+4®	24170 - Steward Broken Bar



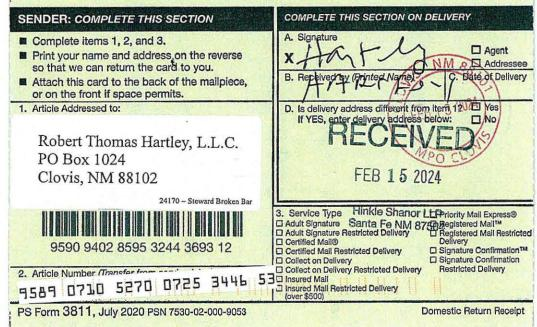
NAME OF TAXABLE PARTY.	CERTIFIED M Domestic Mail Only			
1	For delivery information,	visit our	website a	at www.usps.com®.
	OFFI	CI	AL	USE
C	Certified Mail Fee			
\$				of a describing a finished
E	xtra Services & Fees (check box, a	dd fee as ap	propriate)	100 PM
1	Return Receipt (hardcopy)	\$	7 3	Postmark
1	Return Receipt (electronic) Certified Mail Restricted Delivery	\$	3 5	Here
	Adult Signature Required	e	V 111	There
	Adult Signature Restricted Delivery	è	14	7 120
1	Postage	-	100	(50) (a)
ľ	Ostage		171	
140	- I Part		-	P. Carlo
ľ	Total Postage and Fees		10	Sauth
4				The state of the s
5	Sent To			4
L	SELECTIVE AND		idall, Patricia 19 Tree Top L	
15	Street and Apt. No., or PO Bo.		land, TX 750	
1	City, State, ZIP+48	Can	171 /50	24170 - Steward Broken Bar
P	Sity, State, ZIF+4			







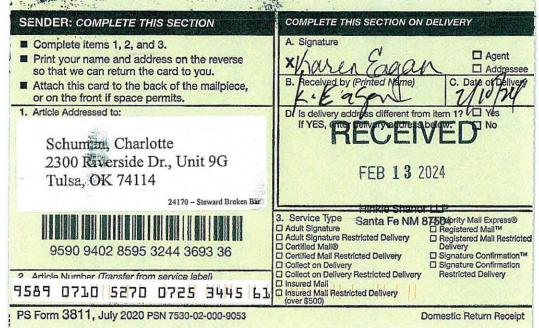




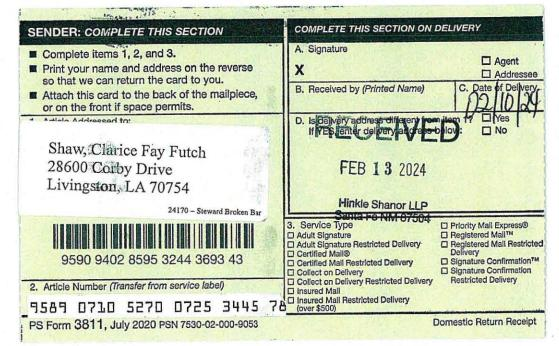








Domestic Mail Only	
	visit our website at www.usps.com®.
OFF	CIAL USE
Certified Mail Fee	
\$	and the state of t
Extra Services & Fees (check box, ad	d fee as appropriate)
Return Receipt (hardcopy)	1830
☐ Return Receipt (electronic)	Postmark Postmark
Adult Signature Required	Here \
Adult Signature Restricted Delivery	B
Postage	2 10 /8/
\$	
Total Postage and Fees	
6	2.0 (17)
Sent To	
	Shaw, Clarice Fay Futch
Street and Apt. No., or PO Box No.	28600 Corby Drive
L	Livingston, LA 70754
City, State, ZIP+4®	24170 - Steward Broken Ba







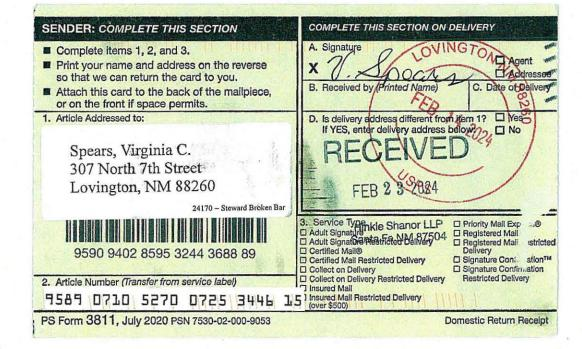
ALI II'	Domestic Mail Only	CEIPT
3445	For delivery information, visit our website	e at www.usps.com°.
5270 0725	Certified Mail Fee \$ Extra Services & Fees (check box, add fee as appropriate) Return Receipt (hardcopy) Return Receipt (electronic) Certified Mail Restricted Delivery Adult Signature Required Jadult Signature Restricted Delivery Postage	Postmark Here
07.70	\$ Total Postage and Fees \$ Sent To	(A)
9589	Street and Apt. No., or PO Box No. PO B	s, Jimmy Lester ox 1017 bad, NM 88220 24170 - Steward Broken Ba
	PS Form 3800, January 2023 PSN 7590-02-000-9047	See Reverse for Instructions

SENDER: COMPLETE THIS SECTION	COMPLETE THIS SECTION ON DELIVERY
 Complete items 1, 2, and 3. Print your name and address on the reverse so that we can return the card to you. Attach this card to the back of the mailpiece, or on the front if space permits. 	A. Signature Agent Addressee B. Received by (Printed Name) C. Date of Delivery
Article Addressed to:	D. Is delivery address different from item 1? If YES, enter delivery address below: No
Spears, Jimmy Lester PO Box 1017 Carlsbad, NM 88220	RECEIVED FERS 2 0 2024
24170 - Steward Broken Bar	
9590 9402 8595 3244 3693 67	3. Service Type Hinkle Shanor L ☐ Priority Mail Express® Adult Signature Festivated Delivery Adult Signature Restricted Delivery ☐ Certified Mail Restricted Delivery ☐ Signature Confirmation™ ☐ Signature Confirmation™ ☐ Signature Confirmation ☐ ☐ Signature Confirmation ☐ Signature ☐ Signature ☐ Signature Confirmation ☐ Signature ☐
Article Number (Transfer from service label)	☐ Collect on Delivery Restricted Delivery Restricted Delivery
9589 0710 5270 0725 3445 9	
PS Form 3811, July 2020 PSN 7530-02-000-9053	Domestic Return Receipt


u .	Domestic Mail Only		
	For delivery information,	visit our website	at www.usps.com®.
7	OFFI	CIAL	USE
,	Certified Mail Fee S		
	Extra Services & Fees (check box,	add fee as appropriate)	arminika juli
	Return Receipt (electronic)	\$	Postmark
1	Certified Mail Restricted Delivery	\$	Here
	Adult Signature Required Adult Signature Restricted Delivery	\$	15.
3	Postage	2 10 11	7 217/4
	e	1 1	55
	Total Postage and Fees	74V	
	Ś		497
	Sent To		SERAP.
	Street and Apt. No., or	Spears, Priscilla PO Box 829	
	City, State, ZIP+4®	Corvallis, OR 97339	- Steward Broken Bar

SENDER: COMPLETE THIS SECTION	COMPLETE THIS SECTION ON DEL	LIVERY
 Complete items 1, 2, and 3. Print your name and address on the reverse so that we can return the card to you. Attach this card to the back of the mailpiece, or on the front if space permits. 	A. Signature B. Received by (Printed Name) D. Bean	Agent Addressee C. Date of Delivery 2/14/2024
1. Article Addressed to: Spears, Priscilla PO Box 329 Corvallis, OR 97339	D. Is delivery address different from ite If YES, enter delivery address belong the RECEIV	ED No
9590 9402 8595 3244 3688 72 2. Article Number (<i>Transfer from service label</i>)	□ Adult Signature Restricted Delivery □ Certified Mail® □ Certified Mail Restricted Delivery □ □ □ Collect on Belivery □ □ □ Collect on Belivery □ □ □ □ □ □ □ □ □ □ □ □ □ □ □ □ □ □ □	Rdority Mail Express® Registered Mail™ Registered Mail Restricted Delivery Signature Confirmation™ Signature Confirmation Restricted Delivery
9589 0710 5270 0725 3446 0	B Insured Math Restricted Delivery Od	
PS Form 3811, July 2020 PSN 7530-02-000-9053	Dom	nestic Return Receipt

7	CERTIFIED N Domestic Mail Only	IAIL® REC	EIPT
	For delivery information,	visit our website	at www.usps.com®.
1	OFFI	CIAL	USE
	Certified Mail Fee		
	Extra Services & Fees (check box,	edd fee as appropriate)	MAINING
	Return Receipt (electronic)	\$	Postmark
	Certifled Mail Restricted Delivery	\$	Here
	Adult Signature Required Adult Signature Restricted Delivery	\$	ero - 7 0004
- 11	Postage	<u> </u>	FEB - / 2024
1 9	\$		18/
100	Total Postage and Fees		13 - 101
4	3		75, HM \$1.50
3	Sent To		
100	Street and Apt. No., or I	Spears, Virginia C. 307 North 7th Street	**********
	METALLITANATES	Lovington, NM 88260	
(City, State, ZIP+4®	24170	- Steward Broken Bay







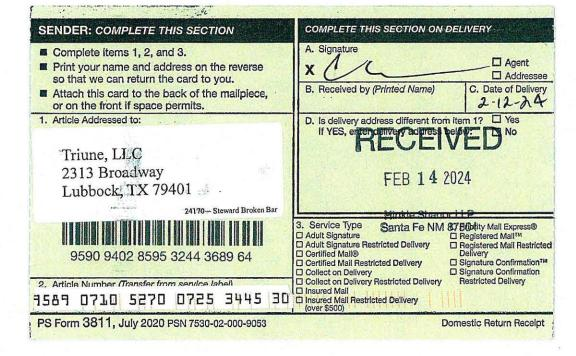
111	Domestic Mail Only	
바바	For delivery information, vis	sit our website at www.usps.com%.
34	OFFIC	MAL USE
L7 C	Certified Mail Fee \$	
P-	Extra Services & Fees (check box, add	fee as appropriate)
	Return Receipt (hardcopy) \$ _ Return Receipt (electronic) \$ _	Postmark
	Certified Mali Restricted Delivery \$	Here
5270	Adult Signature Required \$	
LTI	Adult Signature Restricted Delivery \$	
ш,	Postage	10 (25%) 15
	s	
0770	Total Postage and Fees	
L-	\$	30-
-	Sent To	21 21 21 21
II .	WITH THE WITH THE THE PROPERTY OF THE PROPERTY	Sugarberry Minerals LP
	Street and Apt. No., or PO	5950 Cedar Springs Rd Ste 200
75	City, State, ZIP+4®	Dallas, TX 75235
	0.01	24170 - Steward Broken Ba



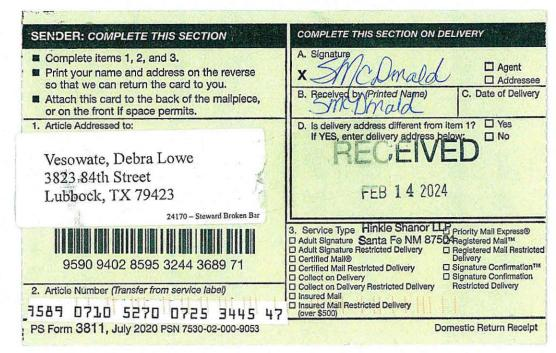




J	Domestic Mail Only		
+	For delivery information,	visit our website	e at www.usps.com®.
'n	OFFI	CIAL	USE
7	Certified Mail Fee		MAIN STATE
l	\$		120
3	Extra Services & Fees (check box, a	add fee as appropriate)	18/
3	Return Receipt (hardcopy) Return Receipt (electronic)	6	FEBostman 024 g
3	Certified Mail Restricted Delivery	S	FEB ostmankuz 1
	Adult Signature Required	\$	15/
]	Adult Signature Restricted Delivery	\$	13/
,	Postage		GE NIM 813
3	\$		T- 1010
1	Total Postage and Fees		2 10
	\$		
3	Sent To		le santa le
•		Triune, LLC	
3	Street and Apt. No., or PO I	2313 Broadway	120
;	City, State, ZIP+4®	Lubbock, TX 79	401 24170 – Steward Broken Ba:




-	U.S. Postal Serv CERTIFIED IN Domestic Mail Only	IAIL® RECEIPT
ק	For delivery information	visit our website at www.usps.com®.
חדדח	OFF!	CIAL USE
ני	Certified Mail Fee \$	
,	Extra Services & Fees (check box, a Return Receipt (hardcopy)	add fee as appropriate)
	Return Receipt (electronic)	\$Postmark
	Certified Mail Restricted Delivery	\$Here
-	Adult Signature Required	\$
	Adult Signature Restricted Delivery	FEB - 7 2024 2
	Postage	LED G
4	S Total Postage and Fees	19/
-	lotal Postage and Fees	167
	\$	19 En 1912
	Sent To	5, 190
	Street and Apt. No., or	Vesowate, Debra Lowe 3823 84th Street
	City, State, ZIP+46	Lubbock, TX 79423 24170 - Steward Broken Bar



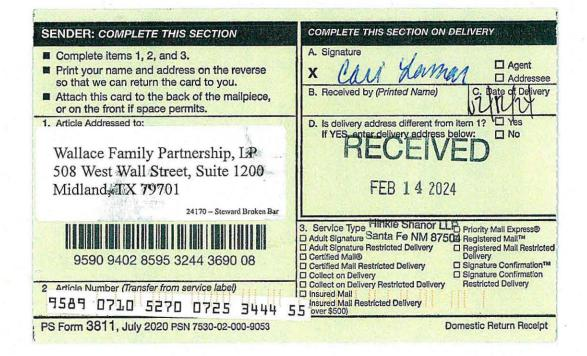




60	U.S. Postal Service™ CERTIFIED MAIL® RECEIPT Domestic Mail Only			
445	For delivery information, visit our website at www.usps.com®.			
H H	OFFICIAL USE			
725	Certified Mail Fee \$ Extra Services & Fees (check box, a	dd fee as appropriate)		
12	Return Receipt (hardcopy) Return Receipt (electronic)	\$ Postmark		
5270	Certified Mail Restricted Delivery Adult Signature Required Adult Signature Restricted Delivery	S Here Had Say		
	Postage			
0770	Total Postage and Fees	TO LIVES HIVE		
8-9	Sent To Street and Apt. No., or PO Box 1	WBA Resources, Ltd. PO Box 50468		
75	City, State, ZIP+4®	Midland, TX 79710-0468 24170 - Steward Broken Ba		
	PS Form 3800, January 2023	SN 7530-02-000-9047 See Reverse for Instructions		



4 55	U.S. Postal Service™ CERTIFIED MAIL® RECEIPT Domestic Mail Only		
-	For delivery information, visit our website at www.usps.com®.		
7 + 7	OFFICIAL USE		
ח	Certified Mail Fee		
ם	Extra Services & Fees (check box, add fee as appropriate) Return Receipt (hardcopy) \$		
_	Return Receipt (electronic) \$ Postmark 2024 or FEB Here		
שב שב	☐ Adult Signature Required \$		
ח			
0	Postage \$		
7	Total Postage and Fees		
	\$ Sent To		
-	Street and Apt. No., or Wallace Family Partnership, LP 508 West Wall Street, Suite 1200		
95	City, State, ZIP+45 Midland, TX 79701		





ALERT: SEVERE WEATHER CONDITIONS ACROSS THE U.S. MAY DELAY FINAL DELIVERY OF Y...

USPS Tracking®

FAQs >

Tracking Number:

Remove X

9589071052700725341027

Copy Add to Informed Delivery (https://informeddelivery.usps.com/)

Latest Update

Your item was delivered to an individual at the address at 2:45 pm on February 12, 2024 in COLUMBIA, MO 65203.

Get More Out of USPS Tracking:

USPS Tracking Plus®

Delivered

Delivered, Left with Individual

COLUMBIA, MO 65203 February 12, 2024, 2:45 pm

Arrived at USPS Regional Facility

COLUMBIA MO DISTRIBUTION CENTER February 10, 2024, 11:02 am

In Transit to Next Facility

February 9, 2024

Departed USPS Facility

ALBUQUERQUE, NM 87101 February 8, 2024, 7:57 am

Arrived at USPS Facility

ALBUQUERQUE, NM 87101 February 7, 2024, 9:52 pm Hide Tracking History

What Do USPS Tracking Statuses Mean? (https://faq.usps.com/s/article/Where-is-my-package)

Text & Email Updates	~
USPS Tracking Plus®	~
Product Information	~
See Less ^	
Track Another Package	
Enter tracking or barcode numbers	

Need More Help?

Contact USPS Tracking support for further assistance.

FAQs



ALERT: SEVERE WEATHER CONDITIONS ACROSS THE U.S. MAY DELAY FINAL DELIVERY OF Y...

USPS Tracking®

FAQs >

Tracking Number:

Remove X

9589071052700725341065

Copy Add to Informed Delivery (https://informeddelivery.usps.com/)

Latest Update

Your item was delivered to an individual at the address at 12:01 pm on February 10, 2024 in DALLAS, TX 75207.

Get More Out of USPS Tracking:

USPS Tracking Plus®

Delivered

Delivered, Left with Individual

DALLAS, TX 75207 February 10, 2024, 12:01 pm

Departed USPS Regional Facility

DALLAS TX DISTRIBUTION CENTER February 10, 2024, 4:56 am

Arrived at USPS Regional Facility

DALLAS TX DISTRIBUTION CENTER February 9, 2024, 10:11 am

Departed USPS Facility

ALBUQUERQUE, NM 87101 February 8, 2024, 7:57 am

Arrived at USPS Facility

ALBUQUERQUE, NM 87101

February 7, 2024, 9:52 pm

Hide Tracking History

What Do USPS Tracking Statuses Mean? (https://faq.usps.com/s/article/Where-is-my-package)

Text & Email Updates	~
USPS Tracking Plus®	~
Product Information	~
See Less ^	
Frack Another Package Enter tracking or barcode numbers	

Need More Help?

Contact USPS Tracking support for further assistance.

FAQs



ALERT: SEVERE WEATHER CONDITIONS ACROSS THE U.S. MAY DELAY FINAL DELIVERY OF Y...

USPS Tracking®

FAQs >

Tracking Number:

Remove X

9589071052700725341072

Copy Add to Informed Delivery (https://informeddelivery.usps.com/)

Latest Update

Your item was delivered to an individual at the address at 12:01 pm on February 10, 2024 in DALLAS, TX 75207.

Get More Out of USPS Tracking:

USPS Tracking Plus®

Delivered

Delivered, Left with Individual

DALLAS, TX 75207 February 10, 2024, 12:01 pm

Departed USPS Regional Facility

DALLAS TX DISTRIBUTION CENTER February 10, 2024, 4:56 am

Arrived at USPS Regional Facility

DALLAS TX DISTRIBUTION CENTER February 9, 2024, 10:11 am

Departed USPS Facility

ALBUQUERQUE, NM 87101 February 8, 2024, 7:57 am

Arrived at USPS Facility

ALBUQUERQUE, NM 87101

February 7, 2024, 9:52 pm

Hide Tracking History

What Do USPS Tracking Statuses Mean? (https://faq.usps.com/s/article/Where-is-my-package)

Text & Email Updates	~
USPS Tracking Plus®	~
Product Information	~
See Less ^	
ack Another Package	

Need More Help?

Contact USPS Tracking support for further assistance.

FAQs



USPS Tracking®

FAQs >

Tracking Number:

Remove X

9589071052700725341058

Copy Add to Informed Delivery (https://informeddelivery.usps.com/)

Latest Update

Your item has been delivered to an agent for final delivery in BRYN MAWR, PA 19010 on February 12, 2024 at 11:56 am.

Get More Out of USPS Tracking:

USPS Tracking Plus®

Delivered to Agent

Delivered to Agent for Final Delivery

BRYN MAWR, PA 19010 February 12, 2024, 11:56 am

Arrived at USPS Regional Facility

PHILADELPHIA PA DISTRIBUTION CENTER February 11, 2024, 10:34 am

In Transit to Next Facility

February 10, 2024

Departed USPS Facility

ALBUQUERQUE, NM 87101 February 8, 2024, 7:57 am

Arrived at USPS Facility

ALBUQUERQUE, NM 87101 February 7, 2024, 9:52 pm Hide Tracking History

What Do USPS Tracking Statuses Mean? (https://faq.usps.com/s/article/Where-is-my-package)

Text & Email Updates	~
USPS Tracking Plus®	~
Product Information	~
See Less ^	
rack Another Package	
Enter tracking or barcode numbers	

Need More Help?

Contact USPS Tracking support for further assistance.



USPS Tracking®

FAQs >

Tracking Number:

Remove X

9589071052700725341225

Copy Add to Informed Delivery (https://informeddelivery.usps.com/)

Latest Update

Your item was delivered to an individual at the address at 1:48 pm on February 12, 2024 in THOUSAND OAKS, CA 91360.

Get More Out of USPS Tracking:

USPS Tracking Plus®

3

Delivered

Delivered, Left with Individual

THOUSAND OAKS, CA 91360 February 12, 2024, 1:48 pm

Arrived at USPS Regional Facility

SANTA CLARITA CA DISTRIBUTION CENTER February 10, 2024, 11:47 pm

In Transit to Next Facility

February 10, 2024

Departed USPS Facility

ALBUQUERQUE, NM 87101 February 8, 2024, 7:57 am

Arrived at USPS Facility

ALBUQUERQUE, NM 87101 February 7, 2024, 9:52 pm

R อุปอาราย เมื่อ เมื่อ

Hide Tracking History

What Do USPS Tracking Statuses Mean? (https://faq.usps.com/s/article/Where-is-my-package)

Text & Email Updates	~
USPS Tracking Plus®	~
Product Information	~
See Less ^	
rack Another Package	
Enter tracking or barcode numbers	

Need More Help?

Contact USPS Tracking support for further assistance.



USPS Tracking®

FAQs >

Tracking Number: Remove X

9589071052700725341263

Copy Add to Informed Delivery (https://informeddelivery.usps.com/)

Latest Update

Your item was delivered to an individual at the address at 11:22 am on February 21, 2024 in PORTSMOUTH, VA 23707.

Get More Out of USPS Tracking:

USPS Tracking Plus®

Delivered

Delivered, Left with Individual

PORTSMOUTH, VA 23707 February 21, 2024, 11:22 am

Arrived at USPS Regional Facility

NORFOLK VA DISTRIBUTION CENTER February 20, 2024, 9:29 am

In Transit to Next Facility

February 17, 2024

Departed USPS Facility

ALBUQUERQUE, NM 87101 February 8, 2024, 7:57 am

Arrived at USPS Facility

ALBUQUERQUE, NM 87101 February 7, 2024, 9:52 pm Feedbac

Hide Tracking History

What Do USPS Tracking Statuses Mean?	https://faq.usps.com/s/article/Where-is-my-package
--------------------------------------	--

Text & Email Updates	~
USPS Tracking Plus®	~
Product Information	~
See Less ^	
Track Another Package	
Enter tracking or barcode numbers	

Need More Help?

Contact USPS Tracking support for further assistance.



USPS Tracking®

FAQs >

Tracking Number:

Remove X

9589071052700752461781

Copy Add to Informed Delivery (https://informeddelivery.usps.com/)

Latest Update

We attempted to deliver your item at 4:14 pm on February 12, 2024 in AUSTIN, TX 78737 and a notice was left because an authorized recipient was not available.

Get More Out of USPS Tracking:

USPS Tracking Plus®

Delivery Attempt

Notice Left (No Authorized Recipient Available)

AUSTIN, TX 78737 February 12, 2024, 4:14 pm

In Transit to Next Facility

February 11, 2024

Departed USPS Regional Facility

AUSTIN TX DISTRIBUTION CENTER February 10, 2024, 8:21 am

Arrived at USPS Regional Facility

AUSTIN TX DISTRIBUTION CENTER February 10, 2024, 2:37 am

Departed USPS Facility

ALBUQUERQUE, NM 87101 February 8, 2024, 7:57 am Arrived at USPS Facility ALBUQUERQUE, NM 87101 February 7, 2024, 9:52 pm

Hide Tracking History

What Do USPS Tra	cking Statuses Mea	n? (https://faq.usps.com	/s/article/Where-is-my-package)
------------------	--------------------	--------------------------	---------------------------------

~
~
~

Need More Help?

Contact USPS Tracking support for further assistance.



USPS Tracking®

FAQs >

Tracking Number:

9589071052700725344813

Copy Add to Informed Delivery (https://informeddelivery.usps.com/)

Latest Update

Your item was delivered to an individual at the address at 1:15 pm on February 10, 2024 in FORT WORTH, TX 76107.

Get More Out of USPS Tracking:

USPS Tracking Plus®

Delivered

Delivered, Left with Individual

FORT WORTH, TX 76107 February 10, 2024, 1:15 pm

Departed USPS Regional Facility

FORT WORTH TX DISTRIBUTION CENTER February 9, 2024, 10:57 pm

Arrived at USPS Regional Facility

FORT WORTH TX DISTRIBUTION CENTER February 9, 2024, 6:53 am

Departed USPS Facility

ALBUQUERQUE, NM 87101 February 8, 2024, 7:57 am

Arrived at USPS Facility

ALBUQUERQUE, NM 87101

Feedbac

February 7, 2024, 9:52 pm

Hide Tracking History

What Do USPS Tracking Statuses Mean? (https://faq.usps.com/s/article/Where-is-my-package)

Text & Email Updates	~
USPS Tracking Plus®	~
Product Information	~
See Less ^	
ack Another Package	

Need More Help?

Contact USPS Tracking support for further assistance.



USPS Tracking[®]

FAQs >

Tracking Number:

Remove X

9589071052700725344721

Copy Add to Informed Delivery (https://informeddelivery.usps.com/)

Latest Update

Your item arrived at our USPS facility in ALBUQUERQUE, NM 87101 on March 1, 2024 at 11:06 am. The item is currently in transit to the destination.

Get More Out of USPS Tracking:

USPS Tracking Plus®

Moving Through Network

Arrived at USPS Facility

ALBUQUERQUE, NM 87101 March 1, 2024, 11:06 am

In Transit to Next Facility

February 29, 2024

Arrived at USPS Regional Facility

OKLAHOMA CITY OK DISTRIBUTION CENTER February 28, 2024, 8:02 am

Unclaimed/Being Returned to Sender

CALERA, OK 74730 February 26, 2024, 8:49 am

Notice Left (No Authorized Recipient Available)

CALERA, OK 74730 February 10, 2024, 10:54 am

Departed USPS Regional Facility TULSA OK DISTRIBUTION CENTER February 9, 2024, 8:28 pm

Arrived at USPS Regional Facility TULSA OK DISTRIBUTION CENTER February 9, 2024, 1:17 pm

Departed USPS Facility

ALBUQUERQUE, NM 87101 February 8, 2024, 7:57 am

Arrived at USPS Facility

ALBUQUERQUE, NM 87101 February 7, 2024, 9:52 pm


Hide Tracking History

What Do USPS Tracking Statuses Mean? (https://faq.usps.com/s/article/Where-is-my-package)

Text & Email Updates	~
USPS Tracking Plus®	~
Product Information	~
See Less 🔨	
Track Another Package	
Enter tracking or barcode numbers	

Need More Help?

Contact USPS Tracking support for further assistance.



USPS Tracking®

FAQs >

Tracking Number:

Remove X

9589071052700725344738

Copy Add to Informed Delivery (https://informeddelivery.usps.com/)

Latest Update

Your item arrived at our USPS facility in COPPELL TX DISTRIBUTION CENTER on March 1, 2024 at 10:23 am. The item is currently in transit to the destination.

Get More Out of USPS Tracking:

USPS Tracking Plus®

Moving Through Network

Arrived at USPS Regional Facility

COPPELL TX DISTRIBUTION CENTER March 1, 2024, 10:23 am

Unclaimed/Being Returned to Sender

HASLET, TX 76052 February 26, 2024, 11:51 am

Available for Pickup

HASLET 1097 SCHOOLHOUSE RD HASLET TX 76052-9998 M-F 0730-1630; SAT 0900-1100 February 12, 2024, 11:14 am

Notice Left (No Authorized Recipient Available)

HASLET, TX 76052 February 10, 2024, 2:22 pm

Out for Delivery

HASLET, TX 76052 February 10, 2024, 8:03 am

Arrived at Post Office

HASLET, TX 76052 February 10, 2024, 7:52 am

Departed USPS Regional Facility

FORT WORTH TX DISTRIBUTION CENTER February 9, 2024, 10:57 pm

Arrived at USPS Regional Facility

FORT WORTH TX DISTRIBUTION CENTER February 9, 2024, 6:53 am

Departed USPS Facility

ALBUQUERQUE, NM 87101 February 8, 2024, 7:57 am

Arrived at USPS Facility

ALBUQUERQUE, NM 87101 February 7, 2024, 9:52 pm

Hide Tracking History

What Do USPS Tracking Statuses Mean? (https://faq.usps.com/s/article/Where-is-my-package)

~
~
~

See Less ^

Track Another Package

Enter tracking or barcode numbers

94.	U.S. Postal Service CERTIFIED MAI Domestic Mail Only	
944E	For delivery information, visit	our website at www.usps.com®.
34	OFFIC	IAL USE
52	Certified Mail Fee	
072	Extra Services & Fees (check box, add fee	as appropriate)
	Return Receipt (electronic) \$	Postmark
0	Certified Mail Restricted Delivery \$	Here
5270	Adult Signature Required \$ Adult Signature Restricted Delivery \$	181
5	Postage	191
	\$	
0770	Total Postage and Fees	
0	\$ Sent To	
9589	Street and Apt. No., or PO Box	Robak, Theresa Marie 2056 Bancroft Lane
75	City, State, ZIP+46	Mt. Pleasant, SC 29466 24170 - Steward Broken Bai
	PS Form 3800, January 2023 PSN75	See Reverse for Instructions

USPS Tracking®

FAQs >

Tracking Number:

Remove X

9589071052700725344646

Copy Add to Informed Delivery (https://informeddelivery.usps.com/)

Latest Update

Your item arrived at our USPS facility in CHARLESTON SC PROCESSING CENTER on March 2, 2024 at 2:09 am. The item is currently in transit to the destination.

Get More Out of USPS Tracking:

USPS Tracking Plus®

Moving Through Network

Arrived at USPS Regional Facility

CHARLESTON SC PROCESSING CENTER March 2, 2024, 2:09 am

In Transit to Next Facility

March 1, 2024

Arrived at USPS Regional Facility

GREENVILLE SC DISTRIBUTION CENTER February 29, 2024, 8:05 am

Redelivery Scheduled

MOUNT PLEASANT, SC 29466 February 13, 2024

Notice Left (No Authorized Recipient Available)

MOUNT PLEASANT, SC 29466 February 12, 2024, 2:36 pm

Arrived at USPS Regional Facility

CHARLESTON SC PROCESSING CENTER February 10, 2024, 10:47 am

Departed USPS Facility

ALBUQUERQUE, NM 87101 February 8, 2024, 7:57 am

Arrived at USPS Facility

ALBUQUERQUE, NM 87101 February 7, 2024, 9:52 pm

Hide Tracking History

What Do USPS Tracking Statuses Mean? (https://faq.usps.com/s/article/Where-is-my-package)

Text & Email Updates	~
USPS Tracking Plus®	~
Product Information	~
See Less 🔨	
Track Another Package	
Enter tracking or barcode numbers	

Need More Help?

Contact USPS Tracking support for further assistance.



USPS Tracking®

FAQs >

Tracking Number:

Remove X

9589071052700725344486

Copy Add to Informed Delivery (https://informeddelivery.usps.com/)

Latest Update

Your package is moving within the USPS network and is on track to be delivered to its final destination. It is currently in transit to the next facility.

Get More Out of USPS Tracking:

USPS Tracking Plus®

Delivered

Out for Delivery

Preparing for Delivery

Moving Through Network

In Transit to Next Facility

February 14, 2024

Departed USPS Regional Facility

FORT WORTH TX DISTRIBUTION CENTER February 9, 2024, 10:57 pm

Arrived at USPS Regional Facility

FORT WORTH TX DISTRIBUTION CENTER February 9, 2024, 6:53 am

Departed USPS Facility

ALBUQUERQUE, NM 87101

February 8, 2024, 7:57 am

Arrived at USPS Facility

Arrived at USPS Facility ALBUQUERQUE, NM 87101 February 7, 2024, 9:52 pm

Hide Tracking History

What Do USPS Tracking Statuses Mean? (https://faq.usps.com/s/article/Where-is-my-package)

Text & Email Updates	~
USPS Tracking Plus®	~
Product Information	~
See Less ^	
rack Another Package	

Need More Help?

Contact USPS Tracking support for further assistance.



USPS Tracking®

FAQs >

Tracking Number:

Remove X

9589071052700725344516

Copy Add to Informed Delivery (https://informeddelivery.usps.com/)

Latest Update

Your item was delivered to an individual at the address at 12:07 pm on February 10, 2024 in HOUSTON, TX 77019.

Get More Out of USPS Tracking:

USPS Tracking Plus®

Delivered

Delivered, Left with Individual

HOUSTON, TX 77019 February 10, 2024, 12:07 pm

Arrived at USPS Regional Facility

NORTH HOUSTON TX DISTRIBUTION CENTER February 9, 2024, 10:45 am

Departed USPS Facility

ALBUQUERQUE, NM 87101 February 8, 2024, 7:57 am

Arrived at USPS Facility

ALBUQUERQUE, NM 87101 February 7, 2024, 9:52 pm

Hide Tracking History

What Do USPS Tracking Statuses Mean? (https://faq.usps.com/s/article/Where-is-my-package)

Text & Email Updates	~
USPS Tracking Plus®	~
Product Information	~
See Less ^	
Track Another Package	
Enter tracking or barcode numbers	

Need More Help?

Contact USPS Tracking support for further assistance.



USPS Tracking®

FAQs >

Tracking Number:

Remove X

9589071052700725344523

Copy Add to Informed Delivery (https://informeddelivery.usps.com/)

Latest Update

Your package is moving within the USPS network and is on track to be delivered to its final destination. It is currently in transit to the next facility.

Get More Out of USPS Tracking:

USPS Tracking Plus®

Delivered

Out for Delivery

Preparing for Delivery

Moving Through Network

In Transit to Next Facility

February 13, 2024

Arrived at USPS Regional Facility

NORTH HOUSTON TX DISTRIBUTION CENTER February 9, 2024, 10:45 am

Departed USPS Facility

ALBUQUERQUE, NM 87101 February 8, 2024, 7:57 am

Arrived at USPS Facility

ALBUQUERQUE, NM 87101

February 7, 2024, 9:52 pm


Hide Tracking History

What Do USPS Tracking Statuses Mean? (https://faq.usps.com/s/article/Where-is-my-package)

~
~
~

Need More Help?

Contact USPS Tracking support for further assistance.



HINKLE SHANOR LLP ATTORNEYS AT LAW POST OFFICE BOX 2068 SANTA FE, NEW MEXICO 87504



FEB 2 2 2024

Hinkle Shanor LLP Santa Fe NM 87504



ZIP 87501 02 7H 0006052409

Bailey, Rose Marie 716 N. 5th St. Rogers, AR 72756

NIXIE

0002/17/24

RETURN TO SENDER NOT DELIVERABLE AS ADDRESSED

7275ESGER 87504>2068 5C: 87594296868

*2301-01595-12-29



CERTIFIED MAIL®

HINKLE SHANOR LLP
ATTORNEYS AT LAW
POST OFFICE BOX 2068

SANTA FE, NEW MEXICO 87504



9589 0710 5270 0725 3444 48

ZIP 87501 \$ 008.690

RECEIVED

FEB 2 2 2024

Hinkle Shanor LLP Santa Fe NM 87504 Walker, Charles David PO Box 372 Granbury, TX 75078

24170 - Steward Broken Bar

No.

NIXIE

750 DE 1

6002/18/24

RETURN TO SENDER VACANT UNABLE TO FORWARD

750468037¥A500:

BC: 87504206868

*2182-03979-18-03

Affidavit of Publication

STATE OF NEW MEXICO COUNTY OF LEA

I, Daniel Russell, Publisher of the Hobbs News-Sun, a newspaper published at Hobbs, New Mexico, solemnly swear that the clipping attached hereto was published in the regular and entire issue of said newspaper, and not a supplement thereof for a period of 1 issue(s).

> Beginning with the issue dated February 13, 2024 and ending with the issue dated February 13, 2024.

Publisher

Sworn and subscribed to before me this 13th day of February 2024.

RuthBlack

Business Manager

My commission expires

January 29, 2027

(Seal) STATE OF NEW MEXICO NOTARY PUBLIC GUSSIE RUTH BLACK **COMMISSION # 1087526** COMMISSION EXPIRES 01/29/2027

This newspaper is duly qualified to publish legal notices or advertisements within the meaning of Section 3, Chapter 167, Laws of 1937 and payment of fees for said publication has been made.

LEGAL NOTICE February 13, 2024

LEGAL NOTICE February 13, 2024

This is to notify all interested parties, including Anselmi, Vivian Lowe; William C. Bahlburg; Bailey, Rose Marie; Bowman, Shain; Christmann Mineral Company; Cookrell, Chaney Conine; Collins Permian LP; Conine, Chad S.; Conine, Shana Lowe; CTH Royatlies, LLC; Daniel Fleete Freeman, Trustee of Trust "A" created u/w/o Margaret Helen Kalmar, deceased; Davis, Ann E.; Davis, Joe Glenn; Durant, Calley Conine; Elk Range Royalties II, LP; Elk Range Royalties, LP; Erdeln, Haley Day Lowe; Estate of Oulda Spears; Estate of Ronny Paul Lowe; F. Schuman - R. Kaye Company, LLP; Field Minerals, LLC; Fisher, Berry Alvin; Fisher, Charles Kenneth; Frank T. Fleet, Inc.; Futch, Ceoll Paul; J. M. Welborn Trüst, dated 10/23/1992, f/b/o Ernestine Welborn; Jackson, Kimberly M.; Jones II; Archer Lee; Jones, Ligon Loflin; JWD Resources, LLC; Katy Pipeline & Production Corporation; Kay Lowe Atcheson Trust, dated 21/1/2019; LDL Lowe Farily, Ltd.; Lowe Minerals and Land Family Partnership, Ltd.; Lowe, Loretta D.; Lowe, Martin Dion; Marshall & Winston, Inc.; Matthews, Lauren Lowe; Mekusukey Oli Company, LLC; New Mexico State Land Office; Newton, Kathryn Calloway; NM Royalty, LLC; NuView IRA, f/b/o Rebecca Wi Sutton; Onstead, Lewanda Jean Crumpton; Osborne Family Properties, Ltd.; Permian Development, LLC; PetroVen Inc.; Phillips, Kathryn M.; Pilcher, Susan Renee Spears; Popplewell, Mary E.; Randall, David E.; Handall, Patrica Ann; Read, Kelly Lowe; Robak, Theresa Marie; Robert Thomas Hartley, L.L.C.; Rock House Resources, LLC; Schuman, Charlotte Shaw, Clarice Fay Futch; Sorenson, David J.; Spears, Jimmy Lester; Spears, Piscilla; Spears, Virginia C.; Suberg, Renae LaJean Futch; Sugarberry Minerals LP; Sutton, Rebecca W.; Teddy Lowe Hartley, L.L.C.; Thompson, Joseph Scott Thompson, Timothy Reed; Triune, LLC; Vesowate, Debra Lowe; Vora Lowe Hartley Mineral Trust; Walker, Charles David; Wallace Family Partnership, LP; WBA Resources, Ltd.; and their successors and assigns, that the New Mexico Oil Conservation Divis

02107475

00287300

GILBERT HINKLE, SHANOR LLP PO BOX 2068 SANTA FE, NM 87504

Steward Energy II, LLC Case No. 24170 Exhibit C-4