STATE OF NEW MEXICO ENERGY, MINERALS AND NATURAL RESOURCES DEPARTMENT OIL CONSERVATION DIVISION

APPLICATION OF DEVON ENERGY PRODUCTION COMPANY, L.P., FOR COMPULSORY POOLING, EDDY COUNTY, NEW MEXICO

Case No. 24283

NOTICE OF FILING: AMENDED HEARING PACKET

Devon Energy Production Company, L.P. ("Devon"), through its undersigned attorneys, hereby submits for filing the following Amended Hearing Packet for the above-referenced case, attached hereto as Exhibit 1. Devon has amended the Hearing Packet to include a revised Compulsory Pooling Checklist that more thoroughly describes, and provides added context for, the formation and vertical extent to be pooled.

Respectfully submitted,

ABADIE & SCHILL, PC

/s/ Darin C. Savage

Darin C. Savage

Andrew D. Schill William E. Zimsky 214 McKenzie Street Santa Fe, New Mexico 87501 Telephone: 970.385.4401 Facsimile: 970.385.4901

darin@abadieschill.com andrew@abadieschill.com bill@abadieschill.com

Attorneys for Devon Energy Production Company, L.P.

BEFORE THE OIL CONSERVATION DIVISION EXAMINER HEARING APRIL 4, 2024

APPLICATION OF DEVON ENERGY PRODUCTION COMPANY, L.P., FOR COMPULSORY POOLING, EDDY COUNTY, NEW MEXICO

Amended Hearing Packet

Case No. 24283:

Burton Flat 3-1 Fed State Com 623H Well Burton Flat 3-1 Fed State Com 624H Well Burton Flat 3-1 Fed State Com 626H Well Burton Flat 3-1 Fed State Com 826H Well

DEVON ENERGY PRODUCTION COMPANY, L.P.

EXHIBIT 1

TABLE OF CONTENTS

TAB 1 Reference for Case No. 24283

Application Case No. 24283: Burton Flat 3-1 Fed State Com 623H Well

Burton Flat 3-1 Fed State Com 624H Well Burton Flat 3-1 Fed State Com 626H Well Burton Flat 3-1 Fed State Com 826H Well

Amended NMOCD Checklist Case No. 24283

TAB 2 Exhibit A: Self-Affirmed Statement of Andy Bennett, Landman

Exhibit A-1: C-102 Forms

Exhibit A-2: Ownership and Sectional Map Exhibit A-3: Well Proposal Letters and AFEs

Exhibit A-4: Chronology of Contacts with Uncommitted Owners

TAB 3 Exhibit B: Self-Affirmed Statement of Joe Dixon, Geologist

Exhibit B-1: Structure Map Exhibit B-2: Gross Isochore

Exhibit B-3: Stratigraphic Cross Section

Exhibit B-4: Gun Barrel View

Exhibit B-5: Structural Cross-Section

TAB 4 Exhibit C: Self-Affirmed Statement of Notice, Darin C. Savage

Exhibit C-1: Notice Letters Exhibit C-2: Mailing List

Exhibit C-3: Affidavits of Publication

TAB 1

Reference for Case No. 24283 Application Case No. 24283:

Burton Flat 3-1 Fed State Com 623H Well Burton Flat 3-1 Fed State Com 624H Well Burton Flat 3-1 Fed State Com 626H Well Burton Flat 3-1 Fed State Com 826H Well

Amended NMOCD Checklist Case No. 24283

STATE OF NEW MEXICO ENERGY, MINERALS AND NATURAL RESOURCES DEPARTMENT OIL CONSERVATION DIVISION

APPLICATION OF DEVON ENERGY PRODUCTION COMPANY, L.P., FOR COMPULSORY POOLING, EDDY COUNTY, NEW MEXICO

Case No. ____24283

APPLICATION

Devon Energy Production Company, L.P., ("Devon"), OGRID No. 6137, through its undersigned attorneys, hereby files this Application with the Oil Conservation Division ("Division") pursuant to the provisions of NMSA 1978, Section 70-2-17, seeking an order pooling all uncommitted mineral interests in the Wolfcamp formation, designated as an oil pool, underlying a non-standard 1,920-acre, more or less, spacing and proration unit comprised of Lots 9 through 16 and the S/2 (aka Units I through P) of Sections 1, 2 and 3, Township 21 South, Range 27 East, NMPM, Eddy County, New Mexico. Sections 1, 2, and 3 are irregular sections containing correction lots.

In support of its Application, Devon states the following:

- 1. Devon is a working interest owner in the proposed horizontal spacing unit ("HSU") and has a right to drill a well thereon.
- 2. Devon had previously pooled and orders were issued for two units which together cover the same 1,920-acre area as the HSU proposed herein. Those two units consist of (1) Lots 9 through 16 of Sections 1, 2 and 3, containing the Burton Flat 3-1 Fed State Com 623H Well (as established in Case No. 23911, Order No. R-23022); and (2) the S/2 of Sections 1, 2 and 3, containing the Burton Flat 3-1 Fed State Com 624H, 626H, and 826H Wells (as established in

Released to Imaging: 2/27/2024 8:19:34 AM Released to Imaging: 4/12/2024 2:16:51 PM Received by OCD: 4/12/2024 1:58:51 PM Received by OCD: 2/26/2024 4:10:17 PM Page 6 of 109 Page 2 of 5

Case No. 23910, Order No. R-23021). In this Application, the non-standard HSU is proposed as

part of a process to reconfigure the two existing units into the larger non-standard unit, a process

which will also involve Devon seeking approval of the non-standard HSU by administrative

application.

3. Devon proposes and dedicates to the HSU the Burton Flat 3-1 Fed State Com

623H Well, the Burton Flat 3-1 Fed State Com 624H Well, the Burton Flat 3-1 Fed State Com

626H Well, and the Burton Flat 3-1 Fed State Com 826H Well, as the initial wells, to be drilled

to a sufficient depth to test the Wolfcamp formation.

4. Devon proposes the **Burton Flat 3-1 Fed State Com 623H Well,** an oil well, to be

horizontally drilled from a surface location in Lot 13 of Section 3 to a bottom hole location in Lot

9 of Section 1.

5. Devon proposes the **Burton Flat 3-1 Fed State Com 624H Well,** an oil well, to be

horizontally drilled from a surface location in the NW/4 SW/4 (Unit L) of Section 3 to a bottom

hole location in NE/4 SE/4 (Unit I) of Section 1.

6. Devon proposes the **Burton Flat 3-1 Fed State Com 626H Well,** an oil well, to be

horizontally drilled from a surface location in the SW/4 SW/4 (Unit M) of Section 3 to a bottom

hole location in the SE/4 SE/4 (Unit P) of Section 1.

7. Devon proposes the **Burton Flat 3-1 Fed State Com 826H Well**, an oil well, to be

horizontally drilled from a surface location in the SW/4 SW/4 (Unit M) of Section 3 to a bottom

hole location in the SE/4 SE/4 (Unit P) of Section 1

8. The proposed wells are orthodox in their location, and the take points and

completed intervals comply with setback requirements under statewide rules.

2

- 9. Devon will seek administrative approval of the proposed non-standard spacing (NSP) unit.
- 10. Devon has sought in good faith, but has been unable to obtain, voluntary agreement from all interest owners to participate in the drilling of the wells or in the commitment of their interests to the wells for their development within the proposed HSU.
- 11. The pooling of all interests in the Wolfcamp formation within the proposed HSU, and the establishment of the non-standard spacing unit, will avoid the drilling of unnecessary wells, prevent waste, and protect correlative rights.
- 12. In order to provide for its just and fair share of the oil and gas underlying the subject lands, Devon requests that all uncommitted interests in this HSU be pooled and that Devon be designated the operator of the proposed horizontal wells and HSU.

WHEREFORE, Devon requests that this Application be set for hearing on April 4, 2024, before an Examiner of the Oil Conservation Division, and after notice and hearing as required by law, the Division enter an order:

- A. Pooling all uncommitted mineral interests in the Wolfcamp formation, designated as an oil pool, underlying a non-standard 1,920-acre, more or less, spacing and proration unit comprised of Lots 9 through 16 and the S/2 (aka Units I through P) of Sections 1, 2 and 3, Township 21 South, Range 27 East, NMPM, Eddy County, New Mexico.
- B. Approving the Burton Flat 3-1 Fed State Com 623H Well, the Burton Flat 3-1 Fed State Com 624H Well, Burton Flat 3-1 Fed State Com 626H Well, and the Burton Flat 3-1 Fed State Com 826H Well, as the wells for the HSU.
- C. Designating Devon as operator of this HSU and the horizontal wells to be drilled thereon;

- D. Authorizing Devon to recover its costs of drilling, equipping, and completing the wells;
- E. Approving actual operating charges and costs of supervision, to the maximum extent allowable, while drilling and after completion, together with a provision adjusting the rates pursuant to the COPAS accounting procedures; and
- F. Setting a 200% charge for the risk assumed by Devon in drilling and completing the wells in the event a working interest owner elects not to participate in the wells.

Respectfully submitted,

ABADIE & SCHILL, PC

/s/ Darin Savage

Darin C. Savage

Andrew D. Schill
William E. Zimsky
214 McKenzie Street
Santa Fe, New Mexico 87501
Telephone: 970.385.4401
Facsimile: 970.385.4901
darin@abadieschill.com
andrew@abadieschill.com
bill@abadieschill.com

Attorneys for Devon Energy Production Company, L.P.

Application of Devon Energy Production Company, L.P., for Compulsory Pooling, Eddy County, New Mexico. Applicant in the above-styled cause seeks an order from the Division pooling all uncommitted mineral interests in the Wolfcamp formation, designated as an oil pool, underlying a non-standard 1,920-acre, more or less, spacing and proration unit comprised of Lots 9 through 16 and the S/2 (aka Units I through P) of Sections 1, 2 and 3, Township 21 South, Range 27 East, NMPM, Eddy County, New Mexico. Sections 1, 2, and 3 are irregular sections containing correction lots. The proposed wells to be dedicated to the horizontal spacing unit are the **Burton** Flat 3-1 Fed State Com 623H Well, an oil well, to be horizontally drilled from a surface location in Lot 13 of Section 3 to a bottom hole location in Lot 9 of Section 1; the Burton Flat 3-1 Fed State Com 624H Well, an oil well, to be horizontally drilled from a surface location in the NW/4 SW/4 (Unit L) of Section 3 to a bottom hole location in NE/4 SE/4 (Unit I) of Section 1; Burton Flat 3-1 Fed State Com 626H Well, an oil well, to be horizontally drilled from a surface location in the SW/4 SW/4 (Unit M) of Section 3 to a bottom hole location in the SE/4 SE/4 (Unit P) of Section 1; and the Burton Flat 3-1 Fed State Com 826H Well, an oil well, to be horizontally drilled from a surface location in the SW/4 SW/4 (Unit M) of Section 3 to a bottom hole location in the SE/4 SE/4 (Unit P) of Section 1. The wells will be orthodox in location, and the take points and completed interval will comply with the setback requirements under the statewide Rules. Applicant will apply for administrative approval of the non-standard spacing unit. Also to be considered will be approval for the cost of drilling and completing the wells and the allocation of the costs thereof; actual operating costs and charges for supervision; the designation of the Applicant as Operator of the wells and unit; and a 200% charge for the risk involved in drilling and completing the wells. The wells and lands are located approximately 7 miles northeast of Carlsbad, New Mexico.

ALL INFORMATION IN THE APPLICATION MUST BE SUPI	PORTED BY SIGNED AFFIDAVITS
Case: 24283	APPLICANT'S RESPONSE
Date: April 4, 2024 (Scheduled hearing)	
Applicant	Devon Energy Production Company, L.P.
Designated Operator & OGRID (affiliation if applicable)	6137
Applicant's Counsel:	Darin C. Savage, Abadie & Schill, P.C.
Case Title:	APPLICATION OF DEVON ENERGY PRODUCTION COMPANY, L.P., FOR COMPULSORY POOLING, EDDY COUNTY, NEW MEXICO
Entries of Appearance/Intervenors:	
Well Family	Burton Flat 3-1 Fed State Com
Formation/Pool	
Formation Name(s) or Vertical Extent:	The vertical extent of the Wolfcamp Formation designated as the WC Upper Wolfcamp Pool (Pool Code 98315)
Primary Product (Oil or Gas):	Oil
Pooling this vertical extent:	The vertical extent of the Wolfcamp Formation designated as the WC Upper Wolfcamp Pool (Pool Code 98315)
Pool Name and Pool Code:	WC Upper Wolfcamp East; Pool Code: 98315
Well Location Setback Rules:	Statewide Rules
Spacing Unit	
Type (Horizontal/Vertical)	Horizontal
Size (Acres)	1,920-acre, more or less
Building Blocks:	Quarter-Quarter Sections (40 Acre Blocks)
Orientation:	West to East
Description: TRS/County	Lots 9-16 and the S/2 (aka Units I through P) of Sections 1, 2, and 3, all in Township 21 South, Range 27 East, NMPM, Eddy County, New Mexico
Standard Horizontal Well Spacing Unit (Y/N), If No, describe <u>and is approval of non-standard unit requested in this application?</u>	No; non-standard unit covering Lots 9-16 and the S/2 (aka Units I through P) of Sections 1, 2, and 3, all in Township 21 South, Range 27 East, NMPM, Eddy County New Mexico; Devon has filed a separate application for administrative approval of the proposed non-standard spacing unit.
Other Situations	
Depth Severance: Y/N. If yes, description	No, N/A
Proximity Tracts: If yes, description	No
Proximity Defining Well: if yes, description	No
Applicant's Ownership in Each Tract	See Exhibit A-2, breakdown of ownership

(standard or non-standard)

footages, completion target, orientation, completion status

Page 11 of 109

Received by OCD: 4/12/2024 1:58:51 PM	
Proposed Notice of Hearing	Exhibit C, C-1
Proof of Mailed Notice of Hearing (20 days before hearing)	Exhibit C-2
Proof of Published Notice of Hearing (10 days before hearing)	Exhibit C-3
Ownership Determination	
Land Ownership Schematic of the Spacing Unit	Exhibit A-2
Tract List (including lease numbers and owners)	Exhibit A-2
If approval of Non-Standard Spacing Unit is requested, Tract List	
(including lease numbers and owners) of Tracts subject to notice requirements.	N/A; Applicant applied separately for administrative approval of NSP
requirements.	
Pooled Parties (including ownership type)	All uncommitted WI owners; ORRI owners; and Record Title owners; including as shown on Exhibit A-2
Unlocatable Parties to be Pooled	Exhibit A, Para. 15
Ownership Depth Severance (including percentage above & below)	N/A
Joinder	
Sample Copy of Proposal Letter	Exhibit A-3
List of Interest Owners (ie Exhibit A of JOA)	Exhibit A-2
Chronology of Contact with Non-Joined Working Interests	Exhibit A-4
Overhead Rates In Proposal Letter	Exhibit A-3
Cost Estimate to Drill and Complete	Exhibit A-3
Cost Estimate to Equip Well	Exhibit A-3
Cost Estimate for Production Facilities	Exhibit A-3
Geology	
Summary (including special considerations)	Exhibit B
Spacing Unit Schematic	Exhibit B-1, B-2
Gunbarrel/Lateral Trajectory Schematic	Exhibit B-4, B-5
Well Orientation (with rationale)	Exhibit B, B-1, B-2
Target Formation	Exhibit B-3, B-4, B-5
HSU Cross Section	Exhibit B-3, B-4, B-5
Depth Severance Discussion	N/A
Forms, Figures and Tables	
C-102	Exhibit A-1
Tracts	Exhibit A-2
Summary of Interests, Unit Recapitulation (Tracts)	Exhibit A-2
General Location Map (including basin)	Exhibit A-2
Well Bore Location Map	Exhibit A-1, B-1, B-2, B-4
Structure Contour Map - Subsea Depth	Exhibit B-1
Cross Section Location Map (including wells)	Exhibit B-3, B-4, B-5
Cross Section (including Landing Zone)	Exhibit B-3, B-4, B-5
Additional Information	
Special Provisions/Stipulations	
CERTIFICATION: I hereby certify that the information provided in the	is checklist is complete and accurate.
Printed Name (Attorney or Party Representative):	Darin C. Savage
Signed Name (Attorney or Party Representative):	/s/ Darín Savage
Date:	Date: April 1, 2024

TAB 2

Exhibit A: Self-Affirmed Statement of Andy Bennett, Landman

Exhibit A-1: C-102 Forms

Exhibit A-2: Ownership and Sectional Map Exhibit A-3: Well Proposal Letters and AFEs

Exhibit A-4: Chronology of Contacts with Uncommitted Owners

STATE OF NEW MEXICO DEPARTMENT OF ENERGY, MINERALS AND NATURAL RESOURCES OIL CONSERVATION DIVISION

APPLICATION OF DEVON ENERGY PRODUCTION COMPANY, L.P. FOR COMPULSORY POOLING, EDDY COUNTY, NEW MEXICO

Case No. 24283

SELF-AFFIRMED STATEMENT OF ANDY BENNETT

I, Andy Bennett, state and affirm the following:

- 1. I am over the age of eighteen years and have the capacity to execute this Statement, which is based on my personal knowledge.
- 2. I graduated from the University of Oklahoma with a Bachelor's degree in Business (Energy Management) in 2008. I have worked at Devon for approximately 15 years, and I have been working in New Mexico for 6 years. My credentials as a petroleum landman have been accepted by the New Mexico Oil Conservation Division ("Division") and made a matter of record.
- 3. This Statement is submitted in connection with the filing by Devon of the above-referenced compulsory pooling applications pursuant to 19.15.4.12.A(1).
- 4. Devon seeks an order pooling all uncommitted mineral interests in the Wolfcamp formation (WC Burton Flat Upper Wolfcamp East Pool (Pool Code: 98315)), designated as an oil pool, underlying a non-standard 1,920-acre, more or less, spacing and proration unit comprised of Lots 9 through 16 and the S/2 (aka Units I through P) of Sections 1, 2 and 3, Township 21 South, Range 27 East, NMPM, Eddy County, New Mexico. Sections 1, 2, and 3 are irregular sections containing correction lots.



- 5. Devon had previously pooled and orders were issued for two units which together cover the same 1,920-acre area as the spacing unit proposed herein. Those two units consist of (1) Lots 9 through 16 of Sections 1, 2 and 3, containing the Burton Flat 3-1 Fed State Com 623H Well (as established in Case No. 23911, Order No. R-23022); and (2) the S/2 of Sections 1, 2 and 3, containing the Burton Flat 3-1 Fed State Com 624H, 626H, and 826H Wells (as established in Case No. 23910, Order No. R-23021). In this Application, the non-standard unit is proposed as part of a process to reconfigure the two existing units into the larger non-standard unit, a process which has also included Devon seeking approval by filing an administrative application for approval of the non-standard spacing unit, which was filed concurrently with the pooling application.
- 6. Under <u>Case No. 24283</u>, Devon seeks to dedicate to the spacing unit the **Burton** Flat 3-1 Fed State Com 623H Well, the Burton Flat 3-1 Fed State Com 624H Well, the Burton Flat 3-1 Fed State Com 626H Well, and the Burton Flat 3-1 Fed State Com 826H Well, as the initial wells, to be drilled to a sufficient depth to test the Wolfcamp formation.
- 7. The **Burton Flat 3-1 Fed State Com 623H Well** (API 30-015-54699) an oil well, to be horizontally drilled from a surface location in Lot 13 of Section 3 to a bottom hole location in Lot 9 of Section 1; approximate TVD of 9,115'; approximate TMD of 24,395'; FTP in Lot 12 of Section 3: 3,400' FNL, 100' FWL; LTP in Lot 9 of Section 1: 3,400' FNL, 100' FEL.
- 8. The **Burton Flat 3-1 Fed State Com 624H Well** (API 30-015-54862) an oil well, to be horizontally drilled from a surface location in the NW/4 SW/4 (Unit L) of Section 3 to a bottom hole location in the NE/4 SE/4 (Unit I) of Section 1; approximate TVD of 9,131'; approximate TMD of 24,395'; FTP in Unit L of Section 3: 2,596' FSL, 100' FWL; LTP in Unit I of Section 1: 2,596' FSL, 100' FEL.

- 9. The **Burton Flat 3-1 Fed State Com 626H Well** (API 30-015-54846) an oil well, to be horizontally drilled from a surface location in the SW/4 SW/4 (Unit M) of Section 3 to a bottom hole location in the SE/4 SE/4 (Unit P) of Section 1; approximate TVD of 9,179'; approximate TMD of 24,338'; FTP in Unit M of Section 3: 1,096' FSL, 100' FWL; LTP in Unit P of Section 1: 1,096' FSL, 100' FEL.
- 10. The **Burton Flat 3-1 Fed State Com 826H Well** (API 30-015-54826) an oil well, to be horizontally drilled from a surface location in the SW/4 SW/4 (Unit M) of Section 3 to a bottom hole location in the SE/4 SE/4 (Unit P) of Section 1; approximate TVD of 9,572'; approximate TMD of 24,760'; FTP in Unit M of Section 3: 721' FSL, 100' FWL; LTP in Unit P of Section 1: 721' FSL, 100' FEL
 - 11. The proposed C-102 for each well is attached as **Exhibit A-1**.
- 12. A general location plat and a plat outlining the unit being pooled is attached hereto as **Exhibit A-2**, which show the location of the proposed well within the unit. The proposed wells are orthodox in location, and their completed intervals and take points comply with setback requirements under statewide rules.
- 13. The parties being pooled, the nature of their interests, and their last known addresses are listed on **Exhibit A-2** attached hereto. **Exhibit A-2** includes information regarding the working interest owners, the overriding royalty interest owners, and the record title owners to be pooled.
 - 14. There are no depth severances in the Wolfcamp formation in this acreage.
 - 15. Our review of the subject lands did not show any overlapping units.
- 16. I provided the law firm of Abadie & Schill P.C. a list of names and addresses for the uncommitted interest owners shown on **Exhibit A-2**. In compiling these addresses, I

conducted a diligent search of the public records in Lea County, New Mexico, where the well is located, and of phone directories and did computer searches to locate the contact information for parties entitled to notification. Notice to one working interest owner, Magnum Hunter Production, Inc., is reported as To Be Returned. However, Devon used the same address for Magnum Hunter as it had used in recent poolings in which the notice letter was delivered, and after notice had been mailed in this case, Magnum Hunter informed me that they were aware of the hearing, voluntarily committed their interest to this unit, and has been removed from the list of parties to be pooled. Notice letters to three overriding royalty owners were reported as To Be Returned. Notice letters to six overriding royalty owners are reported as In Transit, as shown in Exhibit C-2. Devon published notice in the Carlsbad Current-Argus, a newspaper of general circulation in Eddy County, New Mexico, to account for any unlocatable parties and cover any contingencies regarding notice.

- 17. Devon has made a good faith effort to negotiate with the interest owners, but has been unable to obtain, voluntary agreement from all interest owners to participate in the drilling of the wells or in the commitment of their interests to the well for their development within the proposed horizontal spacing unit. **Exhibit A-4** provides a chronology and history of contacts with the owners.
- 18. The interest owners being pooled have been contacted regarding the proposed well but have failed or refused to voluntarily commit their interest in the well. However, Devon has been in ongoing discussions with some of the interest owners to voluntarily enter into a Joint Operating Agreement. If a mutually agreeable Joint Operating Agreement is reached between Devon and another interest owner or owners, Devon requests that the voluntary agreement become operative and supersede the Division's order for said parties, except to the extent the Division

deems it necessary to maintain spacing criteria for the purpose of conservation, the prevention of waste, and protection of correlative rights.

- 19. **Exhibit A-3** is a sample proposal letter and the AFEs for the proposed well. The estimated cost of the well set forth in the AFEs is fair, reasonable, and comparable to the costs of other wells of similar depths and lengths drilled in this area of New Mexico.
- 20. Devon requests overhead and administrative rates of \$8,000/month for drilling each well and \$800/month for producing each well. These rates are fair and comparable to the rates charged by other operators for wells of this type in this area of southeastern New Mexico. Devon requests that these rates be adjusted periodically as provided in the COPAS Accounting Procedure.
- 21. Devon requests the maximum cost, plus 200% risk charge be assessed against nonconsenting working interest owners to the extent needed.
 - 22. Devon requests that it be the designated operator of the unit and wells.
- 23. The Exhibits to this Statement were prepared by me or compiled from Devon's company business records under my direct supervision.
- 24. The granting of this Application is in the best interests of conservation, the prevention of waste, and the protection of correlative rights, and will avoid the drilling of unnecessary wells.
 - 25. The foregoing is correct and complete to the best of my knowledge and belief.

[Signature page follows]

Signature page of Self-Affirmed Statement of Andy Bennett:

I understand that this Self-Affirmed Statement will be used as written testimony before the Division in Case No. 24283 and affirm that my testimony herein is true and correct, to the best of my knowledge and belief and made under penalty of perjury under the laws of the State of New Mexico.

Andy Bennett

Date Signed

DISTRICT I 1625 N. FRENCH DR., HOBBS, NM 88240 Phone: (575) 393-6161 Fax: (575) 393-0720

State of New Mexico Energy, Minerals & Natural Resources Department OIL CONSERVATION DIVISION

1220 SOUTH ST. FRANCIS DR. Santa Fe, New Mexico 87505

Form C-102 Revised August 1, 2011 Submit one copy to appropriate District Office

□ AMENDED REPORT

DISTRICT II 811 S. FIRST ST., ARTESIA, NM 88210 Phone: (575) 748-1283 Fax: (575) 748-9720 DISTRICT III 1000 RIO BRAZOS RD., AZTEC, NM 87410 Phone: (505) 334-6178 Fax: (505) 334-6170

DISTRICT IV 1220 S. ST. FRANCIS DR., SANTA FE, NM 87505 Phone: (505) 476-3460 Fax: (505) 476-3462

	WELL LOCATION AND	ACREAGE DEDICATION PLAT	
API Number	Pool Code	Pool Name	
30-015-54699	98315	WC BURTON FLAT UPPER WC	
Property Code	Prop	erty Name	Well Number
	BURTON FLAT 3	623H	
OGRID No.	Oper	ator Name	Elevation
61.37	DEVON ENERGY PRO	DUCTION COMPANY, L.P.	3195 9'

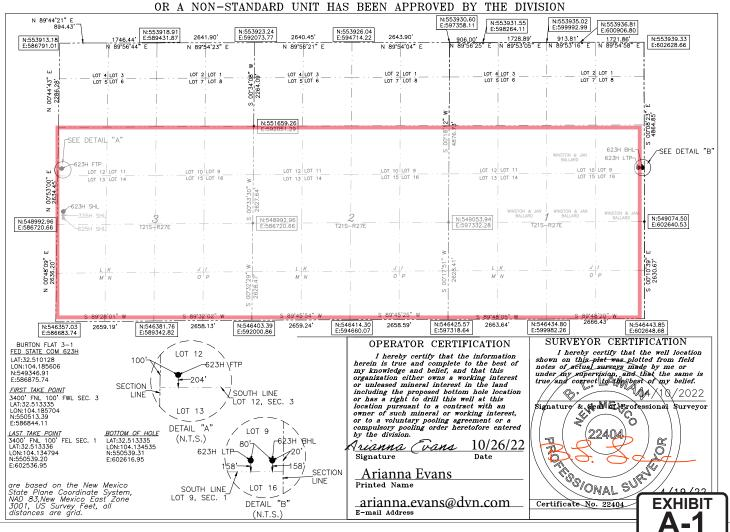
Surface Location

UL or lot No.	Section	Township	Range	Lot Idn	Feet from the	North/South line	Feet from the	East/West line	County
LOT 13	3	21-S	27-E		2988	SOUTH	150	WEST	EDDY

Bottom Hole Location If Different From Surface

UL or lot No.	Section	Township	Rar	nge	Lot Idn	Feet from the	North/South line	Feet from the	East/West line	County
LOT 9	1	21-5	5 27	7-E		3400	NORTH	20	EAST	EDDY
Dedicated Acres Joint or Infill Consolidation Code			ode Ore	ler No.			•			
1920										

NO ALLOWABLE WILL BE ASSIGNED TO THIS COMPLETION UNTIL ALL INTERESTS HAVE BEEN CONSOLIDATED



API # 30-015-54699 Operator Name: DEVON ENERGY PRODUCTION COMPANY, LP. Kick Off Point (KOP) UL Section Township Range Lot Feet Section Township Range 27E 13 3401 NORTH 52 WEST EDDY
Operator Name: DEVON ENERGY PRODUCTION COMPANY, LP. Property Name: BURTON FLAT 3-1 FED STATE COM 623H Kick Off Point (KOP) UL Section Township Range Lot Feet From N/S Feet From E/W County 31S 23TF L3
DEVON ENERGY PRODUCTION COMPANY, LP. BURTON FLAT 3-1 FED STATE COM 623H Kick Off Point (KOP) UL Section Township Range Lot Feet From N/S Feet From E/W County 31S 27F 13
COMPANY, LP. Kick Off Point (KOP) UL Section Township Range Lot Feet From N/S Feet From E/W County
Kick Off Point (KOP) UL Section Township Range Lot Feet From N/S Feet From E/W County
UL Section Township Range Lot Feet From N/S Feet From E/W County
UL Section Township Range Lot Feet From N/S Feet From E/W County
UL Section Township Range Lot Feet From N/S Feet From E/W County
215 275 42
215 275 42
3
Latitude Longitude NAD
32.51323631 104.18594676 83
First Take Point (FTP)
UL Section Township Range Lot Feet From N/S Feet From E/W County
3 21-S 27-E 12 3400 NORTH 100 WEST EDDY
Latitude
02.310003
Last Take Point (LTP)
UL Section Township Range Lot Feet From N/S Feet From E/W County 1 21-S 27-E 9 3400 NORT 100 EAST EDDY
Latitude Longitude NAD
32.513336 104.134794 83
Is this well the defining well for the Horizontal Spacing Unit? YES
Is this well an infill well? NO
If infill is yes please provide API if available, Operator Name and well number for Defining well for Horizontal Spacing Unit.
API#
Operator Name: Property Name: Well Number
KZ 06/29/20

DISTRICT I 1625 N. FRENCH DR., HOBBS, NM 88240 Phone: (575) 393-6161 Fax: (575) 393-0720

State of New Mexico Energy, Minerals & Natural Resources Department OIL CONSERVATION DIVISION

1220 SOUTH ST. FRANCIS DR. Santa Fe, New Mexico 87505

Form C-102 Revised August 1, 2011 Submit one copy to appropriate District Office

□ AMENDED REPORT

DISTRICT II 811 S. FIRST ST., ARTESIA, NM 88210 Phone: (575) 748-1283 Fax: (575) 748-9720 DISTRICT III 1000 RIO BRAZOS RD., AZTEC, NM 87410 Phone: (505) 334-6178 Fax: (505) 334-6170

DISTRICT IV 1220 S. ST. FRANCIS DR., SANTA FE, NM 87505 Phone: (505) 476-3460 Fax: (505) 476-3462

	WELL LOCATION AND	ACREAGE DEDICATION PLAT					
API Number	Pool Code	Pool Name					
30-015-54862	98315	WC BURTON FLAT UPPER WC					
Property Code	Prop	erty Name	Well Number				
	BURTON FLAT 3	BURTON FLAT 3-1 FED STATE COM					
OGRID No.	0per	ator Name	Elevation				
6137	DEVON ENERGY PRO	DUCTION COMPANY, L.P.	3195.3'				


Surface Location

UL or lot No.	Section	Township	Range	Lot Idn	Feet from the	North/South line	Feet from the	East/West line	County
L	3	21-S	27-E		2126	SOUTH	150	WEST	EDDY

Bottom Hole Location If Different From Surface

	UL or lot No.	Section	Townshi	ip	Range	Lot Idn	Feet from the	North/South line	Feet from the	East/West line	County
	1	1	21-	S	27-E		2596	SOUTH	20	EAST	EDDY
Ī	Dedicated Acres	Dedicated Acres Joint or Infill Consolidation Code		Code Or	der No.						
	1920										

NO ALLOWABLE WILL BE ASSIGNED TO THIS COMPLETION UNTIL ALL INTERESTS HAVE BEEN CONSOLIDATED OR A NON-STANDARD UNIT HAS BEEN APPROVED BY THE DIVISION



Intent X As Drilled	
API#	
Operator Name: DEVON ENERGY PRODUCTION COMPANY, LP. Property Name: BURTON FLAT 3-1 FED STATE CO	OM 624H
Kick Off Point (KOP)	
2595	unty EDDY
Latitude Longitude NAI	D
32.50895250 -104.18605439	83
First Take Point (FTP)	
	unty DDY
Latitude Longitude 32.509049 104.185789 83	
Last Take Point (LTP)	
$ \begin{array}{ c c c c c c c c c c c c c c c c c c c$	
Latitude 32.509213 Longitude 104.134791 83	
Is this well the defining well for the Horizontal Spacing Unit? no	
Is this well an infill well? yes	
If infill is yes please provide API if available, Operator Name and well number for Defining w Spacing Unit.	vell for Horizontal
API#	
Operator Name: Property Name:	Well Number
DEVON ENERGY PRODUCTION.,LP BURTON FLAT 3-1 FED STATE COM	626H

KZ 06/29/2018

DISTRICT I 1625 N. FRENCH DR., HOBBS, NM 88240 Phone: (575) 393-6161 Fax: (575) 393-0720

State of New Mexico Energy, Minerals & Natural Resources Department OIL CONSERVATION DIVISION

1220 SOUTH ST. FRANCIS DR. Santa Fe, New Mexico 87505

Form C-102 Revised August 1, 2011 Submit one copy to appropriate District Office

□ AMENDED REPORT

DISTRICT II 811 S. FIRST ST., ARTESIA, NM 88210 Phone: (575) 748-1283 Fax: (575) 748-9720 DISTRICT III 1000 RIO BRAZOS RD., AZTEC, NM 87410 Phone: (505) 334-6178 Fax: (505) 334-6170

DISTRICT IV 1220 S. ST. FRANCIS DR., SANTA FE, NM 87505 Phone: (505) 476-3460 Fax: (505) 476-3462

WELL LOCATION AND ACREAGE DEDICATION PLAT

		TOTAL DEDICTION I BIT			
API Number	Pool Code	Pool Name			
30-015-54846	98315	98315 WC BURTON FLAT UPPER WOI			
Property Code	Prop	erty Name	Well Number		
	BURTON FLAT 3-	-1 FED STATE COM	626H		
OGRID No.	Oper	ator Name	Elevation		
6137	DEVON ENERGY PRO	DUCTION COMPANY, L.P.	3206.9'		


Surface Location

UL or lot No.	Section	Township	Range	Lot Idn	Feet from the	North/South line	Feet from the	East/West line	County
M	3	21-S	27-E		235	SOUTH	205	WEST	EDDY

Bottom Hole Location If Different From Surface

	UL or lot No.	Section	Township	Range	Lot Idn	Feet from the	North/South line	Feet from the	East/West line	County
	Р	1	21-S	27-E		1096	SOUTH	20	EAST	EDDY
Dedicated Acres Joint or Infill Consolidation Code		Code Or	der No.							
	1920									

NO ALLOWABLE WILL BE ASSIGNED TO THIS COMPLETION UNTIL ALL INTERESTS HAVE BEEN CONSOLIDATED OR A NON-STANDARD UNIT HAS BEEN APPROVED BY THE DIVISION



Intent	: x	As Dril	led											
API#														
DEV	rator Nar 'ON EN IPANY	IERGY F	PRODUC	CTION	I		perty Name RTON FL		-1 FE	D S	TATE	COM	Well Number 626H	
Kick C	off Point	(KOP)												
UL	Section	Township	Range	Lot	Feet		From N/S	Feet			n E/W	County		
Latitu	de	21S	27E	13	10 Longitu		SOUTH	57	·	W	EST	NAD ED	DDY	
200.00		50483007				.1860	8485						83	
First T	ake Poin	t (FTP)	Range	Lot	Feet		From N/S	Feet		Eron	n E/W	County		
M	3	21-S	27-E		1096		SOUTH				ST	EDDY	•	
32.	^{de} 5049	26			Longitu 104	tude 4.185864 83								
Last T	ake Poin	t (LTP)												
P UL	Section 1	Township 21-S	Range 27-E	Lot	Feet 1096	SC	om N/S Fee DUTH 10		From		Count			
Latitu	^{de} 5050	89			Longitu 104		4785				NAD 83			
		defining v	vell for th	e Horiz			r	yes						
Is this	well an i	infill well?		no]									
	l is yes pl ng Unit.	lease prov	ide API if a	availab	le, Opeı	ator	Name and	well r	ıumbeı	r for I	Definir	ng well fo	r Horizontal	
API#														
Operator Name:						Property Name:						Well Number		
		-	-									-	KZ 06/29/2018	

DISTRICT I 1625 N. FRENCH DR., HOBBS, NM 86240 Phone: (575) 393-6161 Fax: (575) 393-0720

DISTRICT II 811 S. FIRST ST., ARTESIA, NM 88210 Phone: (575) 748-1283 Fax: (575) 748-9720

DISTRICT III 1000 RIO BRAZOS RD., AZTEC, NM 87410 Phone: (505) 334-6178 Fax: (505) 334-6170 DISTRICT IV 1220 S. ST. FRANCIS DR., SANTA FE, NM 87505 Phone: (505) 476-3460 Fax: (505) 476-3462

State of New Mexico
Energy, Minerals & Natural Resources Department
OIL CONSERVATION DIVISION

1220 SOUTH ST. FRANCIS DR. Santa Fe, New Mexico 87505

Form C-102 Revised August 1, 2011 Submit one copy to appropriate District Office

□ AMENDED REPORT

WELL LOCATION AND ACREAGE DEDICATION PLAT

	WELL BOCATION AND	ACREAGE DEDICATION I DAT					
API Number	Pool Code	Pool Name					
30-015-54826	98315	WC BURTON FLAT UPPER WC					
Property Code	Prop	erty Name	Well Number				
	BURTON FLAT 3-	-1 FED STATE COM	826H				
OGRID No.	Opera	ator Name	Elevation				
6137	DEVON ENERGY PROI	DUCTION COMPANY, L.P.	3206.2'				

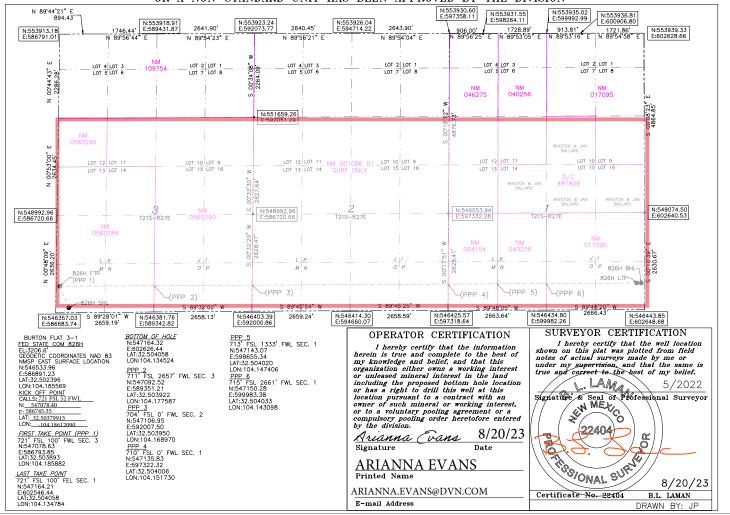
Surface Location

UL or lot No.	Section	Township	Range	Lot Idn	Feet from the	North/South line	Feet from the	East/West line	County
M	3	21-S	27-E		175	SOUTH	205	WEST	EDDY

Bottom Hole Location If Different From Surface

UL or lot No.	Section	Township	Range	Lot Idn	Feet from the	North/South line	Feet from the	East/West line	County
P	1	21-S	27-E		721	SOUTH	20	EAST	EDDY
Dedicated Acres Joint or Infill Consolidation Code				Code Or	der No.				
1920									

NO ALLOWABLE WILL BE ASSIGNED TO THIS COMPLETION UNTIL ALL INTERESTS HAVE BEEN CONSOLIDATED OR A NON-STANDARD UNIT HAS BEEN APPROVED BY THE DIVISION



Inten	t x	As Dril	led											
API#														
DΕ\	rator Nai /ON EN MPANY	I		perty Na			-1 FE	D S	TATE	COM	Well Number 826H			
Kick (Off Point	(KOP)												
UL	Section	Township	Range	Lot	Feet		From N/S	5	Feet		Fron	ı E/W	County	
M	3	215	27E		721		SOUT	Ή	52			WEST	EDDY	
Latitu					Longitu								NAD	
	32.50379	915				-104	.18612090							83
First 7	Гаке Poir	nt (FTP)												
UL M	Section 3	Township 21-S	Range 27-E	Lot	Feet 721		From N/S		Feet			ST	County EDDY	,
Latitu		2.0	<i>L</i>	<u> </u>	Longitu	ıde			100		~ ~ _		NAD	
	5038	93				1.185882						83		
UL P Latitu	Section 1	t (LTP) Township 21-S	Range 27-E	Lot	Feet 721 Longitu	SC	m N/S DUTH	Feet		From		Count EDI NAD		
	5040	58					4784	ı				83		
		defining v	vell for th	e Horiz	contal Sp	oacinį	g Unit?		YES					
			ide API if	L NO availab	J le, Opei	rator	Name ar	nd v	vell n	umbei	r for I	Definir	ng well fo	r Horizontal
Spaci	ng Unit.													
API#														
Ope	rator Nai	me:				Prop	perty Na	me:						Well Number
														K7 06/29/2018

KZ 06/29/2018

Exhibit "A-2"

Lots 9-16 and the S/2 of Sections 1, 2, and 3 of T21S-R27E, Eddy County, New Mexico, Wolfcamp Formation, Permian Basin

L4	L3	L2	L1	L4	L3	L2	L1	L4	L3	L2	L1		
L5	L6	L7	L8	L5	L6	L7	L8	L5	L6	L7	L8		
	Section	on 3			Section 2		Section 2		Section 2		Secti	on 1	
L12	L11	L10	L9	L12	L11	L10	L9	L12	L11	L10	L9		
											\rightarrow		
Ļ13 •	L14	L15	L16	L13	L14	L15	L16	L13	L14	L15	L16		
											—		
•													

Tract 1: Tract 2: Tract 3: USA NMNM-0560290 ST of NM L0-2766 USA NMNM-17095 (Lots 9, 10, 11, 15, 16 (Lots 9, 13, 14) (Lot 9 and SE4) and SE4) USA NMNM-0560295 ST of NM L0-6523 Roy Renfroe et al (Fee Lease) (Lots 10, 14, 15, 16) (Lot 12) (Lots 10, 11, 12, 15, 16) USA NMNM-0560289 ST of NM L0-3568 USA NMNM-40256 (Lots 13, 14, and SW4) (N2S2; SWSW; S2SE4) (Lot 11 and E2SW4) ST of NM V0-6283 **USA NMNM-46275** (SESW) (Lots 12 & 13) **USA NMNM-94154** (W2SW4) (640 acres) (640 acres) (640 acres)

A-2

Burton Flat 3-1 Fed State Com 623H

SHL: Sec. 3-21S-27E; 2,988' FSL & 150' FWL BHL: Sec. 1-21S-27E; 3,400' FNL & 20' FEL

Burton Flat 3-1 Fed State Com 626H

SHL: Sec. 3-21S-27E; 235' FSL & 205' FWL BHL: Sec. 1-21S-27E; 1,096' FSL & 20' FEL

Burton Flat 3-1 Fed State Com 624H

SHL: Sec. 3-21S-27E; 2,126' FSL & 150' FWL BHL: Sec. 1-21S-27E; 2,596' FSL & 20' FEL

Burton Flat 3-1 Fed State Com 826H

SHL: Sec. 3-21S-27E; 175' FSL & 205' FWL BHL: Sec. 1-21S-27E; 721' FSL & 20' FEL

Exhibit "A-2" OWNERSHIP BREAKDOWN – Wolfcamp formation Lots 9-16 and the S/2 of Sections 1, 2, and 3 of Township 21 South, Range 27 East of Eddy County, NM

Burton Flat 3-1 Fed State Com 623H, 624H, 626H, and 826H

TRACT 1 OWNERSHIP (Lots 9-16 and the S/2 of Section 3-T21S-R27E, being 640 acres)

Owner	Net Acres	Unit WI	Status
Devon Energy Production Company, L.P. 333 W. Sheridan Avenue Oklahoma City, OK 73102	583.87342	30.410074%	Committed
Claremont Corporation PO Box 3326 Tulsa, OK 74101	0.240096	0.012505%	Uncommitted
Davoil Inc. PO Box 122269 Fort Worth, TX 76121	1.705824	0.088845%	Committed
GW Holdings Inc. (dba Great Western Drilling Ltd.) PO Box 1659 Midland, TX 79702	3.0960768	0.161254%	Uncommitted
Javelina Partners 616 Texas Street Fort Worth, TX 76102	6.40253376	0.3334653%	Committed
Redfern Enterprises Inc. PO Box 2127 Midland, TX 79702	2.2471808	0.1170407%	Uncommitted
Sabinal Energy, LLC 1780 Hughes Landing Blvd., Suite 1200 The Woodlands, TX 77380	34.8750144	1.816407%	Committed
Sieb Resources PO Box 1107 Richmond, TX 77046	1.157312	0.0602767%	Uncommitted
Zorro Partners, Ltd. 616 Texas Street Fort Worth, TX 76102	6.4025408	0.3334657%	Committed
TRACT 1 TOTAL	640	33.333333%	

TRACT 2 OWNERSHIP (Lots 9-16 and the S/2 of Section 2-T21S-R27E, being 640 acres)

Owner	Net Acres	Unit WI	Status
Devon Energy Production Company, L.P. 333 W. Sheridan Avenue Oklahoma City, OK 73102	583.87342	30.410074%	Committed
Claremont Corporation PO Box 3326 Tulsa, OK 74101	0.240096	0.012505%	Uncommitted
Davoil Inc. PO Box 122269 Fort Worth, TX 76121	1.705824	0.088845%	Committed
GW Holdings Inc. (dba Great Western Drilling Ltd.) PO Box 1659 Midland, TX 79702	3.0960768	0.161254%	Uncommitted
Javelina Partners 616 Texas Street Fort Worth, TX 76102	6.40253376	0.3334653%	Committed
Redfern Enterprises Inc. PO Box 2127 Midland, TX 79702	2.2471808	0.1170407%	Uncommitted
Sabinal Energy, LLC 1780 Hughes Landing Blvd., Suite 1200 The Woodlands, TX 77380	34.8750144	1.816407%	Committed
Sieb Resources PO Box 1107 Richmond, TX 77046	1.157312	0.0602767%	Uncommitted
Zorro Partners, Ltd. 616 Texas Street Fort Worth, TX 76102	6.4025408	0.3334657%	Committed
TRACT 2 TOTAL	640	33.333333%	

TRACT 3 OWNERSHIP (Lots 9-16 and the S/2 of Section 1-T21S-R27E, being 640 acres)

Owner	Net Acres	Unit WI	Status
Devon Energy Production Company, L.P. 333 W. Sheridan Avenue Oklahoma City, OK 73102	480	25.00%	Committed
Magnum Hunter Production, Inc. 600 Marienfeld St., Suite 600 Midland, TX	160	8.33333%	Committed
TRACT 3 TOTAL	640	33.333333%	

UNIT RECAPITULATION:

Lots 9-16 and the S2 of Sections 1, 2, and 3 of T21S-R27E; being 1,920 acres

Devon Energy Production Company, L.P.	85.820148%	WI
Magnum Hunter Production, Inc.	8.333333%	WI
Claremont Corporation	0.02501%	WI
Davoil Inc.	0.17769%	WI
GW Holdings Inc. (dba Great Western Drilling Ltd.)	0.322508%	WI
Javelina Partners	0.6669307%	WI
Redfern Enterprises Inc.	0.2340813%	WI
Sabinal Energy, LLC	3.632814%	WI
Sieb Resources	0.1205533%	WI
Zorro Partners, Ltd.	0.6669313%	WI

UNIT TOTAL: 100% WI

Overriding Royalty Owners

Record Title Owners (Lessees of Record)

Magnum Hunter Production, Inc. XTO Holdings, LLC Devon Energy Production Company, LP Sabinal Energy Operating, LLC Roy Renfroe et. al. Aspen Energy Partners, Ltd.

Pooling List Recapitulation: Full List of Parties/Persons to be Pooled:

Claremont Corporation GW Holdings Inc. (dba Great Western Drilling Ltd.) Redfern Enterprises Inc.	WI WI WI
Sieb Resources	WI
XTO Holdings, Inc.	RT
Roy Renfroe et. al.	RT
Aspen Energy Partners, Ltd.	RT
ANN T TOLLEFSON REV LVG TRUST DTD JUNE 7 2006,	ORRI
ANN TOLLEFSON TRUSTEE JOHN W GATES LLC	ORRI
BRITT TROWBRIDGE	ORRI
PENASCO PETROLEUM LLC	ORRI
TYLER TROWBRIDGE	ORRI
TOMAHAWK I, LLC	ORRI
PATRICIA BOYLE YOUNG	ORRI
NORBERT M MCCAW	ORRI
BETH TROWBRIDGE CRAIG	ORRI
HUDSON NEW MEXICO MIN TRUST	ORRI
ARD OIL LTD	ORRI
ROBERTA MCCAW	ORRI
TER-MACK LP	ORRI
GENE EDWARD TROWBRIDGE III AKA TREY TROWBRIDGE	ORRI
ROLLA R HINKLE III	ORRI
SUDIE MARIE ADAMS	ORRI
WILLIAM EDWARD STEINMANN JR & PATRICIA ANNE STEINMANN,	ORRI
JOINT TENANTS	
ESTATE OF GWENDOLYN P RUTLEDGE ALEXIS A SCOTT PERSONAL REP	ORRI
COLGATE ROYALTIES LP	ORRI
RONALD L MARCUM & SYLVIA G MARCUM	ORRI
CRM 2018 LP	ORRI
WINNIE HELEN HAYES	ORRI
ESTATE OF HAZEL W. BROOKS KIRKPATRICK	ORRI
CHESAPEAKE EXPLORATION, LLC	ORRI
JANET LEWIS	ORRI

ESTATE OF DEAN W. ROWELL	ORRI
SILVERADO OIL & GAS, LLP	ORRI
STARRETT ROYALTY, LLC	ORRI
TAYBECS ROYALTIES, LLC	ORRI
PEGASUS RESOURCES, LLC	ORRI
MASON OAKS ENERGY HOLDINGS, LLC	ORRI
KANE RESOURCES, LLC	ORRI
SMP SIDECAR TITAN MINERAL HOLDINGS, LP	ORRI
MSH FAMILY REAL ESTATE PARTNERSHIP II, LLC	ORRI
SMP TITAN FLEX, LP	ORRI
ANN STOTT, WIFE OF HARRY W. STOTT	ORRI
ST. LUKE LUTHERAN CHURCH	ORRI
AMERIPERMIAN HOLDINGS, LLC	ORRI
PENNY MARIE PIEKARSKI	ORRI
C. EUGENE CORRIHER	ORRI
LIBERTY OIL AND GAS CORPORATION	ORRI



Devon Energy Production Company LP 333 West Sheridan Avenue Oklahoma City, OK 73102 405 552 8002 Phone www.devonenergy.com

August 17, 2023

Sabinal Energy Operating 1780 Hughes Landing Blvd, Suite 1200 The Woodlands, TX 77380

RE: Well Proposals and AFE's
Burton Flat 3-1 Fed State Com 335H, 337H, 339H, 623H, 624H, 626H, 824H, 826H, and 827H
Located in Portions of Sections 1, 2, & 3, All in T21S-R27E
Eddy County, New Mexico

To whom it may concern:

Devon Energy Production Company, L.P. ("Devon"), as Operator, proposes to drill and complete the following nine (9) wells:

- Burton Flat 3-1 Fed State Com 335H as a horizontal well to an approximate landing TVD of 8,647', bottom hole TVD' of 8,852', and approximate TMD of 24,127' into the Bone Spring formation at an approximate SHL of 2,958' FSL and 150' FWL of Section 3-T21S-R27E and an approximate BHL of 3,346' FSL and 20' FEL of Section 1-T21S-R27E, Eddy County, New Mexico (collectively the "Wells"). Enclosed for your review is Devon's AFE.
- Burton Flat 3-1 Fed State Com 337H as a horizontal well to an approximate landing TVD of 8,722', bottom hole TVD' of 8,985', and approximate TMD of 24,202' into the Bone Spring formation at an approximate SHL of 2,156' FSL and 150' FWL of Section 3-T21S-R27E and an approximate BHL of 1,846' FSL and 20' FEL of Section 1-T21S-R27E, Eddy County, New Mexico (collectively the "Wells"). Enclosed for your review is Devon's AFE.
- Burton Flat 3-1 Fed State Com 339H as a horizontal well to an approximate landing TVD of 8,587', bottom hole TVD' of 8,907', and approximate TMD of 24,067' into the Bone Spring formation at an approximate SHL of 205' FSL and 205' FWL of Section 3-T21S-R27E and an approximate BHL of 346' FSL and 20' FEL of Section 1-T21S-R27E, Eddy County, New Mexico (collectively the "Wells"). Enclosed for your review is Devon's AFE.
- Burton Flat 3-1 Fed State Com 623H as a horizontal well to an approximate landing TVD of 8,915', bottom hole TVD' of 9,115', and approximate TMD of 24,395' into the Wolfcamp formation at an approximate SHL of 2,988' FSL and 150' FWL of Section 3-T21S-R27E and an approximate BHL of 3,400' FNL and 20' FEL of Section 1-T21S-R27E, Eddy County, New Mexico (collectively the "Wells"). Enclosed for your review is Devon's AFE.
- Burton Flat 3-1 Fed State Com 624H as a horizontal well to an approximate landing TVD of 8,915', bottom hole TVD' of 9,131', and approximate TMD of 24,395' into the Wolfcamp formation at an approximate SHL of 2,126' FSL and 150' FWL of Section 3-T21S-R27E and an approximate BHL of 2,596' FSL and 20' FEL of Section 1-T21S-R27E, Eddy County, New Mexico (collectively the "Wells"). Enclosed for your review is Devon's AFE.



- Burton Flat 3-1 Fed State Com 626H as a horizontal well to an approximate landing TVD of 8,858', bottom hole TVD' of 9,179', and approximate TMD of 24,338' into the Wolfcamp formation at an approximate SHL of 235' FSL and 205' FWL of Section 3-T21S-R27E and an approximate BHL of 1,096' FSL and 20' FEL of Section 1-T21S-R27E, Eddy County, New Mexico (collectively the "Wells"). Enclosed for your review is Devon's AFE.
- Burton Flat 3-1 Fed State Com 824H as a horizontal well to an approximate landing TVD of 9,244', bottom hole TVD' of 9,508', and approximate TMD of 24,724' into the Wolfcamp formation at an approximate SHL of 2,186' FSL and 150' FWL of Section 3-T21S-R27E and an approximate BHL of 2,221' FSL and 20' FEL of Section 1-T21S-R27E, Eddy County, New Mexico (collectively the "Wells"). Enclosed for your review is Devon's AFE.
- Burton Flat 3-1 Fed State Com 826H as a horizontal well to an approximate landing TVD of 9,280', bottom hole TVD' of 9,572', and approximate TMD of 24,760' into the Wolfcamp formation at an approximate SHL of 175' FSL and 205' FWL of Section 3-T21S-R27E and an approximate BHL of 721' FSL and 20' FEL of Section 1-T21S-R27E, Eddy County, New Mexico (collectively the "Wells"). Enclosed for your review is Devon's AFE.
- Burton Flat 3-1 Fed State Com 827H as a horizontal well to an approximate landing TVD of 9,260', bottom hole TVD' of 9,550', and approximate TMD of 24,740' into the Wolfcamp formation at an approximate SHL of 2,928' FSL and 150' FWL of Section 3-T21S-R27E and an approximate BHL of 3,711' FSL and 20' FEL of Section 1-T21S-R27E, Eddy County, New Mexico (collectively the "Wells"). Enclosed for your review is Devon's AFE.

Devon reserves the right to modify the locations, drilling plans, and total number of wells drilled as described above in order to address surface and subsurface concerns. Devon will advise of any such modifications.

Devon is proposing to drill the Wells under the terms of the modified 2015 AAPL form of Operating Agreement ("JOA"). The JOA(s) will be supplied to those parties interested in participating, upon request.

The JOA will have the following general provisions:

- Devon Energy Production Company, L.P. named as Operator
- 100/300% Non-Consenting Penalty
- Overhead rates of \$8,000 DWR/\$800 PWR
- Contract Areas to match up with NMOCD approved Pooling/Spacing units within portions of Sections 1, 2, and 3 of 21S-27E, Eddy County, NM
- Bone Spring and Wolfcamp formations

Please indicate your election to participate in the drilling and completion of the Wells in the spaces provided below, within 30 days of receipt, by signing and returning one (1) copy of this letter and AFE, along with your well data requirements sheet. A Communization Agreement for said Wells will be supplied for your review and execution at a later date.

Page 3

If an agreement cannot be reached within 30 days of receipt of this letter by all parties, Devon will apply to the New Mexico Oil Conversation Division for compulsory pooling of your interest into a spacing unit for the Wells, if uncommitted at such time.

Please do not hesitate to contact me at (405) 552-8002 or via email at Andy.Bennett@dvn.com if you have any questions concerning this proposal.

Very truly yours,

Devon Energy Production Company, L.P.

Andy Bennett, CPL Senior Staff Landman Page 4

Sabin	al Energy Operating:
	To Participate in the proposal of the Burton Flat 3-1 Fed State Com 335H
	Not To Participate in the proposal of the Burton Flat 3-1 Fed State Com 335H
	To Participate in the proposal of the Burton Flat 3-1 Fed State Com 337H
	Not To Participate in the proposal of the Burton Flat 3-1 Fed State Com 337H
	To Participate in the proposal of the Burton Flat 3-1 Fed State Com 339H
	Not To Participate in the proposal of the Burton Flat 3-1 Fed State Com 339H
	To Participate in the proposal of the Burton Flat 3-1 Fed State Com 623H
	Not To Participate in the proposal of the Burton Flat 3-1 Fed State Com 623H
	To Participate in the proposal of the Burton Flat 3-1 Fed State Com 624H
	Not To Participate in the proposal of the Burton Flat 3-1 Fed State Com 624H
	To Participate in the proposal of the Burton Flat 3-1 Fed State Com 626H
	Not To Participate in the proposal of the Burton Flat 3-1 Fed State Com 626H
	To Participate in the proposal of the Burton Flat 3-1 Fed State Com 824H
	Not To Participate in the proposal of the Burton Flat 3-1 Fed State Com 824H
	To Participate in the proposal of the Burton Flat 3-1 Fed State Com 826H
	Not To Participate in the proposal of the Burton Flat 3-1 Fed State Com 826H
	To Participate in the proposal of the Burton Flat 3-1 Fed State Com 827H
	Not To Participate in the proposal of the Burton Flat 3-1 Fed State Com 827H

Page 5		
Agreed to and Accepted this	day of	, 2023.
Sabinal Energy Operating:		
Signature:		_
Name:		_
T;+10.		



AFE # XX-139999.01

Well Name: BURTON FLAT 3-1 FED STATE COM 623H

Cost Center Number: 1094557901 Legal Description: SEC 3-21S-27E

Revision:

AFE Date: State: County/Parish:

8/15/2023 NM

EDDY

Explanation and Justification:

AFE TO DRILL & COMPLETE THE BURTON FLAT 3-1 FED STATE COM 623H

Code	Intangible Description	Drilling Costs	Completion Costs	Dry Hole Costs	Total Costs
6010130	COMPANY LABOR-ADJ	7,666.03	0.00	0.00	7,666.03
6040110	CHEMICALS - OTHER	0.00	211,542.00	0.00	211,542.00
6060100	DYED LIQUID FUELS	267,459.25	444,499.00	0.00	711,958.25
6060130	GASEOUS FUELS	0.00	138,647.00	0.00	138,647.00
6080100	DISPOSAL - SOLIDS	187,391.83	5,354.00	0.00	192,745.83
6080110	DISP-SALTWATER & OTH	0.00	13,650.00	0.00	13,650.00
6080115	DISP VIA PIPELINE SW	0.00	130,380.00	0.00	130,380.00
6090100	FLUIDS - WATER	39,465.85	603,404.00	0.00	642,869.85
	PERMIT SURVEY&TITLE	10,000.00	0.00	0.00	10,000.00
6100110	RIGHT OF WAY	4,500.00	0.00	0.00	4,500.00
6110120	ROAD&SITE PREP M&S	31,166.67	0.00	0.00	31,166.67
6110130	ROAD&SITE PREP SVC	62,333.33	60,181.00	0.00	122,514.33
6120100	& C SERVICES	0.00	124,162.75	0.00	124,162.75
	COMM SVCS - WAN	5,678.54	0.00	0.00	5,678.54
	RTOC - ENGINEERING	0.00	5,569.00	0.00	5,569.00
	RTOC - GEOSTEERING	15,615.99	0.00	0.00	15,615.99
	ENV-SERVICES	1,000.00	0.00	0.00	1,000.00
	CH LOG PERFRTG&WL SV	0.00	359,318.00	0.00	359,318.00
	MATERIALS & SUPPLIES	13,912.42	0.00	0.00	13,912.42
6170100	PULLING&SWABBING SVC	0.00	2,250.00	0.00	2,250.00
6170110	SNUBBG&COIL TUBG SVC	0.00	212,023.00	0.00	212,023.00
6190100	TRCKG&HL-SOLID&FLUID	141,111.73	0.00	0.00	141,111.73
6190110	TRUCKING&HAUL OF EQP	68,994.26	58,343.00	0.00	127,337.26
6200130	CONSLT & PROJECT SVC	186,823.97	107,732.00	0.00	294,555.97
6230120	SAFETY SERVICES	58,488.96	3,894.00	0.00	62,382.96
6300270	SOLIDS CONTROL SRVCS	109,595.83	0.00	0.00	109,595.83
6310120	STIMULATION SERVICES	0.00	1,595,093.00	0.00	1,595,093.00
6310190	PROPPANT PURCHASE	0.00	1,293,914.00	0.00	1,293,914.00
6310200	CASING & TUBULAR SVC	167,233.01	0.00	0.00	167,233.01
6310250	CEMENTING SERVICES	165,000.00	0.00	0.00	165,000.00
6310280	DAYWORK COSTS	1,007,787.88	0.00	0.00	1,007,787.88
6310300	DIRECTIONAL SERVICES	452,579.66	0.00	0.00	452,579.66
6310310	DRILL BITS	161,554.47	0.00	0.00	161,554.47
6310330	DRILL&COMP FLUID&SVC	415,101.29	44,546.00	0.00	459,647.29
6310370	MOB & DEMOBILIZATION	45,000.00	0.00	0.00	45,000.00
6310380	OPEN HOLE EVALUATION	36,910.51	0.00	0.00	36,910.51
6310480	TSTNG-WELL, PL & OTH	0.00	147,516.00	0.00	147,516.00
6310600	MISC PUMPING SERVICE	0.00	67,175.00	0.00	67,175.00
6320100	EQPMNT SVC-SRF RNTL	239,918.33	246,752.00	0.00	486,670.33
6320110	EQUIP SVC - DOWNHOLE	134,581.40	46,460.00	0.00	181,041.40
6320160	WELDING SERVICES	3,974.98	0.00	0.00	3,974.98
6320190	WATER TRANSFER	0.00	168,461.00	0.00	168,461.00
6350100	CONSTRUCTION SVC	0.00	294,817.71	0.00	294,817.71
6520100	LEGAL FEES	1,000.00	0.00	0.00	1,000.00



AFE # XX-139999.01

Well Name: BURTON FLAT 3-1 FED STATE COM 623H

Cost Center Number: 1094557901 Legal Description: SEC 3-21S-27E

TOTAL ESTIMATED COST

Revision:

AFE Date: State: 8/15/2023 NM

State: NM County/Parish: EDDY

Code	Intangible Description	Drilling Costs	Completion Costs	Dry Hole Costs	Total Costs
6550100	MISCS COSTS & SERVS	0.00	9,515.00	0.00	9,515.00
6550110	MISCELLANEOUS SVC	59,340.75	0.00	0.00	59,340.75
6550120	OTHER ROUSTABOUT SER	0.00	5,000.00	0.00	5,000.00
6630110	CAPITAL OVERHEAD	15,899.91	54,018.46	0.00	69,918.37
6740340	TAXES OTHER	0.00	33,052.92	0.00	33,052.92
	Total Intangibles	4,117,086.85	6,487,269.84	0.00	10,604,356.69

Code	Tangible Description	Drilling Costs	Completion Costs	Dry Hole Costs	Total Costs
6120110	I&C EQUIPMENT	0.00	135,891.34	0.00	135,891.34
6120120	MEASUREMENT EQUIP	0.00	41,815.54	0.00	41,815.54
6150110	LOG PERFORATG&WL EQP	0.00	11,250.00	0.00	11,250.00
6300150	SEPARATOR EQUIPMENT	0.00	391,228.06	0.00	391,228.06
6300220	STORAGE VESSEL&TANKS	0.00	96,915.00	0.00	96,915.00
6300230	PUMPS - SURFACE	0.00	24,711.63	0.00	24,711.63
6310130	ARTIFICIAL LIFT EQP	0.00	30,000.00	0.00	30,000.00
6310150	CASG-COND&DRIVE PIPE	25,000.00	0.00	0.00	25,000.00
6310420	TUBING & COMPONENTS	0.00	212,517.00	0.00	212,517.00
6310460	WELLHEAD EQUIPMENT	50,000.00	169,589.00	0.00	219,589.00
6310530	SURFACE CASING	19,215.00	0.00	0.00	19,215.00
6310540	INTERMEDIATE CASING	260,289.00	0.00	0.00	260,289.00
6310560	PROD LINERS&TIEBACKS	828,610.00	0.00	0.00	828,610.00
6310580	CASING COMPONENTS	49,403.30	0.00	0.00	49,403.30
6330100	PIPE,FIT,FLANG,CPLNG	0.00	489,818.75	0.00	489,818.75
	Total Tangibles	1,232,517.30	1,603,736.32	0.00	2,836,253.62

WORKING INTEREST OWNER APPR	OVAL	
Company Name:		
Signature:	Print Name:	
Title:		
Date:		
Email:		

5,349,604.15

8,091,006.16

0.00

13,440,610.31

Note: Please include/attach well requirement data with ballot.



AFE # XX-140002.01

Well Name: BURTON FLAT 3-1 FED STATE COM 624H

Cost Center Number: 1094558001 Legal Description: SEC 3-21S-27E

Revision:

AFE Date: State: 8/15/2023 NM

County/Parish: EDDY

Explanation and Justification:

AFE TO DRILL & COMPLETE THE BURTON FLAT 3-1 FED STATE COM 624H

Code	Intangible Description	Drilling Costs	Completion Costs	Dry Hole Costs	Total Costs
6010130	COMPANY LABOR-ADJ	7,357.75	0.00	0.00	7,357.75
6040110	CHEMICALS - OTHER	0.00	211,542.00	0.00	211,542.00
6060100	DYED LIQUID FUELS	256,703.82	444,499.00	0.00	701,202.82
6060130	GASEOUS FUELS	0.00	138,647.00	0.00	138,647.00
6080100	DISPOSAL - SOLIDS	179,856.18	5,354.00	0.00	185,210.18
	DISP-SALTWATER & OTH	0.00	13,650.00	0.00	13,650.00
6080115	DISP VIA PIPELINE SW	0.00	130,380.00	0.00	130,380.00
6090100	FLUIDS - WATER	37,878.80	603,404.00	0.00	641,282.80
6100100	PERMIT SURVEY&TITLE	10,000.00	0.00	0.00	10,000.00
6100110	RIGHT OF WAY	4,500.00	0.00	0.00	4,500.00
6110120	ROAD&SITE PREP M&S	31,166.67	0.00	0.00	31,166.67
6110130	ROAD&SITE PREP SVC	62,333.33	60,181.00	0.00	122,514.33
6120100	I & C SERVICES	0.00	124,162.75	0.00	124,162.7
6130170	COMM SVCS - WAN	5,450.19	0.00	0.00	5,450.19
6130360	RTOC - ENGINEERING	0.00	5,569.00	0.00	5,569.00
6130370	RTOC - GEOSTEERING	14,988.01	0.00	0.00	14,988.01
6140160	ENV-SERVICES	1,000.00	0.00	0.00	1,000.00
6150100	CH LOG PERFRTG&WL SV	0.00	359,318.00	0.00	359,318.0
6160100	MATERIALS & SUPPLIES	13,352.96	0.00	0.00	13,352.96
6170100	PULLING&SWABBING SVC	0.00	2,250.00	0.00	2,250.00
6170110	SNUBBG&COIL TUBG SVC	0.00	212,023.00	0.00	212,023.0
6190100	TRCKG&HL-SOLID&FLUID	135,437.15	0.00	0.00	135,437.1
6190110	TRUCKING&HAUL OF EQP	66,219.77	58,343.00	0.00	124,562.7
6200130	CONSLT & PROJECT SVC	179,311.16	107,732.00	0.00	287,043.1
6230120	SAFETY SERVICES	56,136.93	3,894.00	0.00	60,030.93
6300270	SOLIDS CONTROL SRVCS	105,188.61	0.00	0.00	105,188.6
6310120	STIMULATION SERVICES	0.00	1,595,093.00	0.00	1,595,093.0
6310190	PROPPANT PURCHASE	0.00	1,293,914.00	0.00	1,293,914.0
6310200	CASING & TUBULAR SVC	160,508.01	0.00	0.00	160,508.0
6310250	CEMENTING SERVICES	150,000.00	0.00	0.00	150,000.0
6310280	DAYWORK COSTS	1,094,169.70	0.00	0.00	1,094,169.7
6310300	DIRECTIONAL SERVICES	434,379.92	0.00	0.00	434,379.9
6310310	DRILL BITS	155,057.83	0.00	0.00	155,057.8
6310330	DRILL&COMP FLUID&SVC	398,408.69	44,546.00	0.00	442,954.6
6310370	MOB & DEMOBILIZATION	45,000.00	0.00	0.00	45,000.00
6310380	OPEN HOLE EVALUATION	35,426.22	0.00	0.00	35,426.22
6310480	TSTNG-WELL, PL & OTH	0.00	147,516.00	0.00	147,516.0
6310600	MISC PUMPING SERVICE	0.00	67,175.00	0.00	67,175.00
6320100	EQPMNT SVC-SRF RNTL	230,270.41	246,752.00	0.00	477,022.4
6320110	EQUIP SVC - DOWNHOLE	129,169.44	46,460.00	0.00	175,629.4
6320160	WELDING SERVICES	3,815.13	0.00	0.00	3,815.13
6320190	WATER TRANSFER	0.00	168,461.00	0.00	168,461.0
	CONSTRUCTION SVC	0.00	294,817.71	0.00	294,817.7
	LEGAL FEES	1,000.00	0.00	0.00	1,000.00



AFE # XX-140002.01

Well Name: BURTON FLAT 3-1 FED STATE COM 624H

Cost Center Number: 1094558001 Legal Description: SEC 3-21S-27E

TOTAL ESTIMATED COST

Revision:

AFE Date: State: 8/15/2023 NM

State: NM County/Parish: EDDY

Code	Intangible Description	Drilling Costs	Completion Costs	Dry Hole Costs	Total Costs
6550100	MISCS COSTS & SERVS	0.00	9,515.00	0.00	9,515.00
6550110	MISCELLANEOUS SVC	56,954.46	0.00	0.00	56,954.46
6550120	OTHER ROUSTABOUT SER	0.00	5,000.00	0.00	5,000.00
6630110	CAPITAL OVERHEAD	15,260.52	54,018.46	0.00	69,278.98
6740340	TAXES OTHER	0.00	33,052.92	0.00	33,052.92
	Total Intangibles	4,076,301.66	6,487,269.84	0.00	10,563,571.50

Code	Tangible Description	Drilling Costs	Completion Costs	Dry Hole Costs	Total Costs
6120110	I&C EQUIPMENT	0.00	135,891.34	0.00	135,891.34
6120120	MEASUREMENT EQUIP	0.00	41,815.54	0.00	41,815.54
6150110	LOG PERFORATG&WL EQP	0.00	11,250.00	0.00	11,250.00
6300150	SEPARATOR EQUIPMENT	0.00	391,228.06	0.00	391,228.06
6300220	STORAGE VESSEL&TANKS	0.00	96,915.00	0.00	96,915.00
6300230	PUMPS - SURFACE	0.00	24,711.63	0.00	24,711.63
6310130	ARTIFICIAL LIFT EQP	0.00	30,000.00	0.00	30,000.00
6310150	CASG-COND&DRIVE PIPE	25,000.00	0.00	0.00	25,000.00
6310420	TUBING & COMPONENTS	0.00	212,517.00	0.00	212,517.00
6310460	WELLHEAD EQUIPMENT	43,000.00	169,589.00	0.00	212,589.00
6310530	SURFACE CASING	79,310.00	0.00	0.00	79,310.00
6310540	INTERMEDIATE CASING	164,052.00	0.00	0.00	164,052.00
6310560	PROD LINERS&TIEBACKS	914,546.70	0.00	0.00	914,546.70
6310580	CASING COMPONENTS	47,416.63	0.00	0.00	47,416.63
6330100	PIPE,FIT,FLANG,CPLNG	0.00	489,818.75	0.00	489,818.75
	Total Tangibles	1,273,325.33	1,603,736.32	0.00	2,877,061.65

WORKING INTEREST OWNER AP	ORKING INTEREST OWNER APPROVAL						
Company Name:							
Signature:	Print Name:						
Title:							
Date:							
Email:							

5,349,626.99

8,091,006.16

0.00

13,440,633.15

Note: Please include/attach well requirement data with ballot.



AFE # XX-150471.01

Well Name: BURTON FLAT 3-1 FED STATE COM 626H

Cost Center Number: 1094691201 Legal Description: SEC 3-21S-27E

Revision:

AFE Date: State: County/Parish:

8/15/2023 NM

EDDY

Explanation and Justification:

AFE TO DRILL & COMPLETE THE BURTON FLAT 3-1 FED STATE COM 626H

Code	Intangible Description	Drilling Costs	Completion Costs	Dry Hole Costs	Total Costs
6010130	COMPANY LABOR-ADJ	7,666.03	0.00	0.00	7,666.03
6040110	CHEMICALS - OTHER	0.00	211,542.00	0.00	211,542.00
6060100	DYED LIQUID FUELS	267,459.25	444,499.00	0.00	711,958.25
6060130	GASEOUS FUELS	0.00	138,647.00	0.00	138,647.00
6080100	DISPOSAL - SOLIDS	187,391.83	5,354.00	0.00	192,745.83
6080110	DISP-SALTWATER & OTH	0.00	13,650.00	0.00	13,650.00
6080115	DISP VIA PIPELINE SW	0.00	130,380.00	0.00	130,380.00
6090100	FLUIDS - WATER	39,465.85	603,404.00	0.00	642,869.85
	PERMIT SURVEY&TITLE	10,000.00	0.00	0.00	10,000.00
6100110	RIGHT OF WAY	4,500.00	0.00	0.00	4,500.00
6110120	ROAD&SITE PREP M&S	31,166.67	0.00	0.00	31,166.67
6110130	ROAD&SITE PREP SVC	62,333.33	60,181.00	0.00	122,514.33
6120100	& C SERVICES	0.00	124,162.75	0.00	124,162.75
	COMM SVCS - WAN	5,678.54	0.00	0.00	5,678.54
	RTOC - ENGINEERING	0.00	5,569.00	0.00	5,569.00
	RTOC - GEOSTEERING	15,615.99	0.00	0.00	15,615.99
	ENV-SERVICES	1,000.00	0.00	0.00	1,000.00
	CH LOG PERFRTG&WL SV	0.00	359,318.00	0.00	359,318.00
	MATERIALS & SUPPLIES	13,912.42	0.00	0.00	13,912.42
6170100	PULLING&SWABBING SVC	0.00	2,250.00	0.00	2,250.00
6170110	SNUBBG&COIL TUBG SVC	0.00	212,023.00	0.00	212,023.00
6190100	TRCKG&HL-SOLID&FLUID	141,111.73	0.00	0.00	141,111.73
6190110	TRUCKING&HAUL OF EQP	68,994.26	58,343.00	0.00	127,337.26
6200130	CONSLT & PROJECT SVC	186,823.97	107,732.00	0.00	294,555.97
6230120	SAFETY SERVICES	58,488.96	3,894.00	0.00	62,382.96
6300270	SOLIDS CONTROL SRVCS	109,595.83	0.00	0.00	109,595.83
6310120	STIMULATION SERVICES	0.00	1,595,093.00	0.00	1,595,093.00
6310190	PROPPANT PURCHASE	0.00	1,293,914.00	0.00	1,293,914.00
6310200	CASING & TUBULAR SVC	167,233.01	0.00	0.00	167,233.01
6310250	CEMENTING SERVICES	165,000.00	0.00	0.00	165,000.00
6310280	DAYWORK COSTS	1,007,787.88	0.00	0.00	1,007,787.88
6310300	DIRECTIONAL SERVICES	452,579.66	0.00	0.00	452,579.66
6310310	DRILL BITS	161,554.47	0.00	0.00	161,554.47
6310330	DRILL&COMP FLUID&SVC	415,101.29	44,546.00	0.00	459,647.29
6310370	MOB & DEMOBILIZATION	45,000.00	0.00	0.00	45,000.00
6310380	OPEN HOLE EVALUATION	36,910.51	0.00	0.00	36,910.51
6310480	TSTNG-WELL, PL & OTH	0.00	147,516.00	0.00	147,516.00
6310600	MISC PUMPING SERVICE	0.00	67,175.00	0.00	67,175.00
6320100	EQPMNT SVC-SRF RNTL	239,918.33	246,752.00	0.00	486,670.33
6320110	EQUIP SVC - DOWNHOLE	134,581.40	46,460.00	0.00	181,041.40
6320160	WELDING SERVICES	3,974.98	0.00	0.00	3,974.98
6320190	WATER TRANSFER	0.00	168,461.00	0.00	168,461.00
6350100	CONSTRUCTION SVC	0.00	294,817.71	0.00	294,817.71
6520100	LEGAL FEES	1,000.00	0.00	0.00	1,000.00



AFE # XX-150471.01

Well Name: BURTON FLAT 3-1 FED STATE COM 626H

Cost Center Number: 1094691201 Legal Description: SEC 3-21S-27E

TOTAL ESTIMATED COST

Note: Please include/attach well requirement data with ballot.

Revision:

AFE Date: State:

8/152023 NM

County/Parish:

EDDY

Code	Intangible Description	Drilling Costs	Completion Costs	Dry Hole Costs	Total Costs
6550100	MISCS COSTS & SERVS	0.00	9,515.00	0.00	9,515.00
6550110	MISCELLANEOUS SVC	59,340.75	0.00	0.00	59,340.75
6550120	OTHER ROUSTABOUT SER	0.00	5,000.00	0.00	5,000.00
6630110	CAPITAL OVERHEAD	15,899.91	54,018.46	0.00	69,918.37
6740340	TAXES OTHER	0.00	33,052.92	0.00	33,052.92
	Total Intangibles	4,117,086.85	6,487,269.84	0.00	10,604,356.69

Code	Tangible Description	Drilling Costs	Completion Costs	Dry Hole Costs	Total Costs
	I&C EQUIPMENT	0.00	135,891.34	0.00	135,891.34
	MEASUREMENT EQUIP	0.00	41,815.54	0.00	41,815.54
6150110	LOG PERFORATG&WL EQP	0.00	11,250.00	0.00	11,250.00
6300150	SEPARATOR EQUIPMENT	0.00	391,228.06	0.00	391,228.06
6300220	STORAGE VESSEL&TANKS	0.00	96,915.00	0.00	96,915.00
6300230	PUMPS - SURFACE	0.00	24,711.63	0.00	24,711.63
6310130	ARTIFICIAL LIFT EQP	0.00	30,000.00	0.00	30,000.00
6310150	CASG-COND&DRIVE PIPE	25,000.00	0.00	0.00	25,000.00
6310420	TUBING & COMPONENTS	0.00	212,517.00	0.00	212,517.00
6310460	WELLHEAD EQUIPMENT	50,000.00	169,589.00	0.00	219,589.00
6310530	SURFACE CASING	19,215.00	0.00	0.00	19,215.00
6310540	INTERMEDIATE CASING	260,289.00	0.00	0.00	260,289.00
6310560	PROD LINERS&TIEBACKS	828,610.00	0.00	0.00	828,610.00
6310580	CASING COMPONENTS	49,403.30	0.00	0.00	49,403.30
6330100	PIPE,FIT,FLANG,CPLNG	0.00	489,818.75	0.00	489,818.75
	Total Tangibles	1,232,517.30	1,603,736.32	0.00	2,836,253.62

WORKING INTEREST OWNER AP	PROVAL	
Company Name:		
Signature:	Print Name:	
Title:		
Date:		
Email:		

5,349,604.15

8,091,006.16

0.00

13,440,610.31

Costs on this form are estimates only. Working Interest Owners should not consider these estimates as establishing any limit on the monies which will be required to perform the proposed operation.



AFE # XX-150473.01

Well Name: BURTON FLAT 3-1 FED STATE COM 826H

Cost Center Number: 1094691401 Legal Description: SEC 3-21S-27E

Revision:

AFE Date: 8/15/2023

State: NM

County/Parish: EDDY

Explanation and Justification:

AFE TO DRILL & COMPLETE THE BURTON FLAT 3-1 FED STATE COM 826H

Code	Intangible Description	Drilling Costs	Completion Costs	Dry Hole Costs	Total Costs
6010130	COMPANY LABOR-ADJ	7,614.00	0.00	0.00	7,614.00
6040110	CHEMICALS - OTHER	0.00	264,428.00	0.00	264,428.00
6060100	DYED LIQUID FUELS	265,644.01	551,483.00	0.00	817,127.01
6060130	GASEOUS FUELS	0.00	172,697.00	0.00	172,697.00
6080100	DISPOSAL - SOLIDS	186,120.01	5,354.00	0.00	191,474.01
6080110	DISP-SALTWATER & OTH	0.00	13,650.00	0.00	13,650.00
6080115	DISP VIA PIPELINE SW	0.00	93,480.00	0.00	93,480.00
6090100	FLUIDS - WATER	39,198.00	746,689.00	0.00	785,887.00
6100100	PERMIT SURVEY&TITLE	10,000.00	0.00	0.00	10,000.00
6100110	RIGHT OF WAY	4,500.00	0.00	0.00	4,500.00
6110120	ROAD&SITE PREP M&S	26,166.67	0.00	0.00	26,166.67
6110130	ROAD&SITE PREP SVC	52,333.00	48,466.00	0.00	100,799.00
6120100	I & C SERVICES	0.00	99,330.20	0.00	99,330.20
6130170	COMM SVCS - WAN	5,640.00	0.00	0.00	5,640.00
6130360	RTOC - ENGINEERING	0.00	6,961.00	0.00	6,961.00
6130370	RTOC - GEOSTEERING	15,510.00	0.00	0.00	15,510.00
6140160	ENV-SERVICES	1,000.00	0.00	0.00	1,000.00
6150100	CH LOG PERFRTG&WL SV	0.00	372,333.00	0.00	372,333.00
6160100	MATERIALS & SUPPLIES	13,818.00	0.00	0.00	13,818.00
6170100	PULLING&SWABBING SVC	0.00	2,250.00	0.00	2,250.00
6170110	SNUBBG&COIL TUBG SVC	0.00	212,023.00	0.00	212,023.00
6190100	TRCKG&HL-SOLID&FLUID	140,154.01	0.00	0.00	140,154.01
6190110	TRUCKING&HAUL OF EQP	68,526.00	50,686.80	0.00	119,212.80
6200130	CONSLT & PROJECT SVC	185,556.01	123,254.00	0.00	308,810.01
6230120	SAFETY SERVICES	58,092.00	4,734.00	0.00	62,826.00
6300270	SOLIDS CONTROL SRVCS	108,852.00	0.00	0.00	108,852.00
6310120	STIMULATION SERVICES	0.00	1,967,089.00	0.00	1,967,089.00
6310190	PROPPANT PURCHASE	0.00	1,613,861.00	0.00	1,613,861.00
6310200	CASING & TUBULAR SVC	166,098.01	0.00	0.00	166,098.01
6310250	CEMENTING SERVICES	165,000.00	0.00	0.00	165,000.00
6310280	DAYWORK COSTS	1,007,787.88	0.00	0.00	1,007,787.88
6310300	DIRECTIONAL SERVICES	449,508.02	0.00	0.00	449,508.02
6310310	DRILL BITS	160,458.01	0.00	0.00	160,458.01
6310330	DRILL&COMP FLUID&SVC	412,284.02	44,546.00	0.00	456,830.02
6310370	MOB & DEMOBILIZATION	608,000.00	0.00	0.00	608,000.00
6310380	OPEN HOLE EVALUATION	36,660.00	0.00	0.00	36,660.00
6310480	TSTNG-WELL, PL & OTH	0.00	147,516.00	0.00	147,516.00
6310600	MISC PUMPING SERVICE	0.00	83,969.00	0.00	83,969.00
6320100	EQPMNT SVC-SRF RNTL	238,290.01	265,662.00	0.00	503,952.01
6320110	EQUIP SVC - DOWNHOLE	133,668.01	46,460.00	0.00	180,128.01
6320160	WELDING SERVICES	3,948.00	0.00	0.00	3,948.00
6320190	WATER TRANSFER	0.00	206,079.00	0.00	206,079.00
6350100	CONSTRUCTION SVC	0.00	235,854.17	0.00	235,854.17
6520100	LEGAL FEES	1,000.00	0.00	0.00	1,000.00



AFE # XX-150473.01

Well Name: BURTON FLAT 3-1 FED STATE COM 826H

Cost Center Number: 1094691401 Legal Description: SEC 3-21S-27E

TOTAL ESTIMATED COST

Revision:

AFE Date: 8/15/2023

State: NM

County/Parish: EDDY

Code	Intangible Description	Drilling Costs	Completion Costs	Dry Hole Costs	Total Costs
6550100	MISCS COSTS & SERVS	0.00	9,813.00	0.00	9,813.00
6550110	MISCELLANEOUS SVC	58,938.00	0.00	0.00	58,938.00
6550120	OTHER ROUSTABOUT SER	0.00	5,000.00	0.00	5,000.00
6630110	CAPITAL OVERHEAD	15,792.00	47,612.97	0.00	63,404.97
6740340	TAXES OTHER	0.00	31,196.52	0.00	31,196.52
	Total Intangibles	4,646,155.67	7,472,477.66	0.00	12,118,633.33

Code	Tangible Description	Drilling Costs	Completion Costs	Dry Hole Costs	Total Costs
6120110	I&C EQUIPMENT	0.00	108,713.07	0.00	108,713.07
6120120	MEASUREMENT EQUIP	0.00	33,452.43	0.00	33,452.43
6150110	LOG PERFORATG&WL EQP	0.00	11,250.00	0.00	11,250.00
6300150	SEPARATOR EQUIPMENT	0.00	312,982.45	0.00	312,982.45
6300220	STORAGE VESSEL&TANKS	0.00	77,532.00	0.00	77,532.00
6300230	PUMPS - SURFACE	0.00	19,769.30	0.00	19,769.30
6310130	ARTIFICIAL LIFT EQP	0.00	30,000.00	0.00	30,000.00
6310150	CASG-COND&DRIVE PIPE	25,000.00	0.00	0.00	25,000.00
6310420	TUBING & COMPONENTS	0.00	218,477.00	0.00	218,477.00
6310460	WELLHEAD EQUIPMENT	50,000.00	169,589.00	0.00	219,589.00
6310530	SURFACE CASING	19,215.00	0.00	0.00	19,215.00
6310540	INTERMEDIATE CASING	260,289.00	0.00	0.00	260,289.00
6310550	PRODUCTION CASING	847,880.00	0.00	0.00	847,880.00
6310580	CASING COMPONENTS	49,068.00	0.00	0.00	49,068.00
6330100	PIPE,FIT,FLANG,CPLNG	0.00	395,455.00	0.00	395,455.00
	Total Tangibles	1,251,452.00	1,377,220.25	0.00	2,628,672.25

WORKING INTEREST OWNER A	NPPROVAL	
Company Name:		
Signature:	Print Name:	
Title:		
Date:		
Email:		

5,897,607.67

8,849,697.91

0.00

14,747,305.58

Note: Please include/attach well requirement data with ballot.

Exhibit A-4: Chronology of Contacts

Owner	Timeline of Contacts/Discussion
Javelina Partners	Devon and Javelina are committed to a JOA form that has written approval from both parties
Zorro Partners, LTD	Devon and Zorro are committed to a JOA form that has written approval from both parties
Sabinal Energy Operating, LLC	Devon and Sabinal are committed to a JOA form that has written approval from both parties
	Discussed Well Proposals and JOA with Magnum Hunter starting in mid-August all the way up through mid-
Magnum Hunter Production,	September, and a JOA was provided to them upon request. Magnum Hunter is aware of the new, non-standard
Inc.	spacing unit size and development plans for Devon, and has committed to signing a JOA.
GW Holdings, Inc. (Great	
Western Drilling Ltd)	Provided copy of JOA. GW indicated they would sign, but waiting on returned copy
Davoil Inc.	Provided copy of JOA. Davoil indicated they would sign, but waiting on returned copy
Claremont Corporation	Provided copy of JOA. Claremont indicated they would sign, but waiting on returned copy
	*The other owners in these Cases have been largely non-responsive, likely due to the very small nature of their
*Additional Owners	ownership.



TAB 3

Exhibit B: Self-Affirmed Statement of Joe Dixon, Geologist

Exhibit B-1: Structure Map Exhibit B-2: Gross Isochore

Exhibit B-3: Stratigraphic Cross Section

Exhibit B-4: Gun Barrel View

Exhibit B-5: Structural Cross-Section

STATE OF NEW MEXICO ENERGY, MINERALS AND NATURAL RESOURCES DEPARTMENT OIL CONSERVATION DIVISION

APPLICATIONS OF DEVON ENERGY PRODUCTION COMPANY, L.P. FOR COMPULSORY POOLING, EDDY COUNTY, NEW MEXICO

Case No. 24283

SELF-AFFIRMED STATEMENT OF JOSEPH DIXON

- I, Joseph Dixon, being duly sworn on oath, state the following:
- 1. I am over the age of 18, and I have personal knowledge of the matters stated herein.
- 2. I am employed as a petroleum geologist for Devon Energy Production Company, L.P. ("Devon"), and I am familiar with the subject application and the geology involved.
- 3. I have testified previously by affidavit before the Oil Conservation Division ("Division") as an expert petroleum geologist; my credentials have been made a matter of record, and I have been qualified as an expert by the Division.
 - a. I have a Bachelor of Science Degree in Geology from Purdue University and a Master of Science Degree in Geology from Oklahoma State University.
 - b. I have worked on New Mexico Oil and Gas matters since November 2020.
- 4. This affidavit is submitted in connection with the filing by Devon of the above-referenced compulsory pooling application pursuant to 19.15.4.12.A(1) NMAC.
- 5. **Exhibit B-1** is structure map at the top of the Wolfcamp Formation, with subsea depths marked by contour intervals every 50 feet. I have outlined the proposed spacing unit and identified the orientation of the initial Wolfcamp wellbores. This exhibit shows that the top of the Wolfcamp formation is gently dipping to the east in this area. I do not observe any faulting, pinch



outs, or other geologic impediments to developing the targeted Bone Spring or Wolfcamp intervals with horizontal wells.

- 6. **Exhibit B-2** is a gross isochore thickness map for the Wolfcamp XY, A & B members of the Wolfcamp Formation with 20' contour interval. This exhibit shows that the reservoir interval targeted by Devon's development plan is of consistent thickness across the proposed unit.
- 7. **Exhibit B-3** is a cross section for the Bone Spring and Wolfcamp formations using the representative wells depicted on Exhibit B-2. Each well log contains gamma ray, resistivity, and porosity logs. The target interval for the initial Wolfcamp wells are depicted on the exhibit. The cross-section demonstrates that the targeted interval is continuous across the proposed spacing units.
- 8. **Exhibit B-4** is a gun barrel representation of the unit, and **Exhibit B-5** is a generalized structural cross section built along the wellbore trajectory.
 - 9. I conclude from the attached exhibits that:
 - a. The horizontal spacing and proration unit is justified from a geologic standpoint.
 - b. There are no structural impediments or faulting that will interfere with horizontal development.
 - c. Production will be uniform across the non-standard unit as each quarter-quarter section will contribute more or less equally to production.
- 10. The preferred well orientation in this area is West-East so that the wells run subperpendicular to the inferred orientation of the maximum horizontal stress.
- 11. The Exhibits to this statement were prepared by me or compiled from Devon's company business records under my direct supervision.

- 12. The granting of this Application is in the interests of conservation, the prevention of waste and the drilling of unnecessary wells, and the protection of correlative rights.
 - 13. The foregoing is correct and complete to the best of my knowledge and belief.

[Signature page follows]

Signature page of the Self-Affirmed Statement of Joe Dixon:

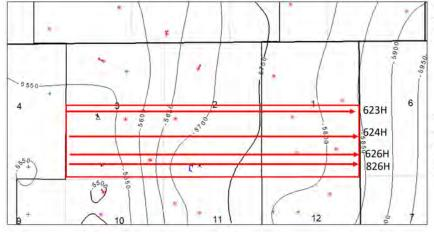
I understand that this Self-Affirmed Statement will be used as written testimony before the Division in Case No. 24283 and affirm that my testimony herein is true and correct, to the best of my knowledge and belief and made under penalty of perjury under the laws of the State of New Mexico.

Joseph Dixon

3/26/2024

Date Signed

Exhibit B-1



Top of Wolfcamp Formation Structure Map

Contour Interval = 50'

North

Exhibit B-1 is a structure map showing the depth (subsea) to the top of the Wolfcamp formation, a marker that defines the top of the target interval for the proposed well.

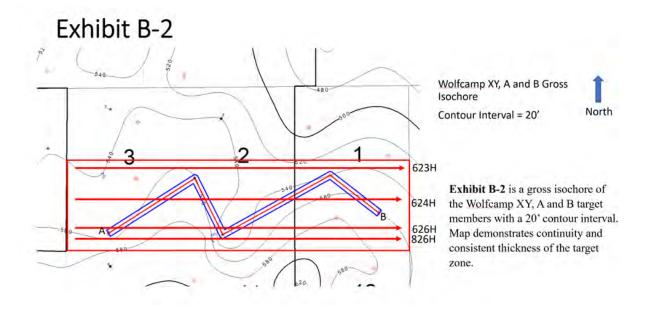


Exhibit B-3

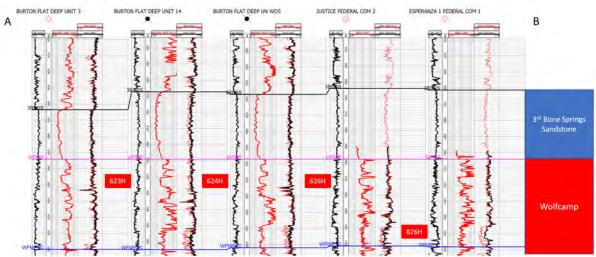
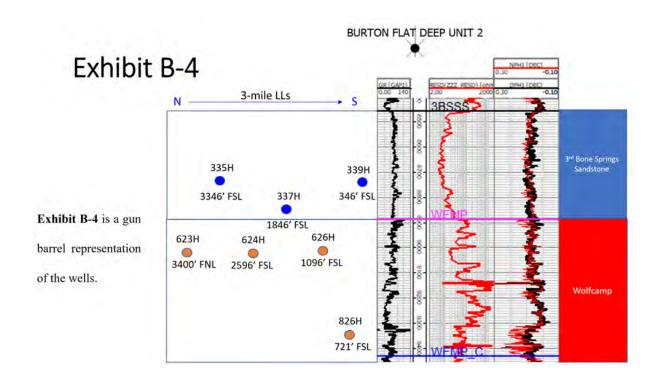


Exhibit B-3 Cross-section A to B. Stratigraphic cross-section hung on top of Wolfcamp. Target interval indicated by well number.



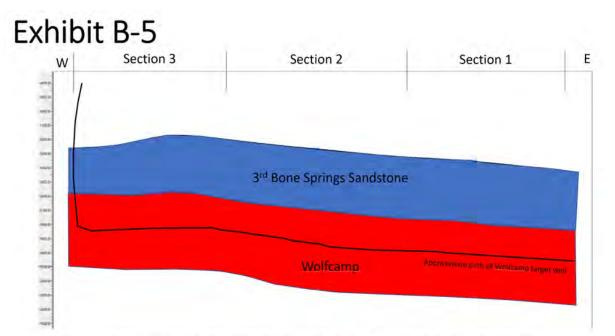


Exhibit B-6 is a generalized cross section with approximate well trajectory.

TAB 4

Exhibit C: Self-Affirmed Statement of Notice, Darin C. Savage

Exhibit C-1: Notice Letter Exhibit C-2: Mailing List

Exhibit C-3: Affidavits of Publication

STATE OF NEW MEXICO ENERGY, MINERALS AND NATURAL RESOURCES DEPARTMENT OIL CONSERVATION DIVISION

APPLICATION OF DEVON ENERGY PRODUCTION COMPANY, L.P., FOR COMPULSORY POOLING, EDDY COUNTY, NEW MEXICO

Case No. 24283

SELF-AFFIRMED STATEMENT OF NOTICE

- I, Darin C. Savage, attorney and authorized representative of Devon Energy Production Company, L.P. ("Devon"), the Applicant herein, states and affirms the following:
- 1. Notice of the applications and hearing in the above-reference cases was timely sent by certified mail, return receipt requested, through the United States Postal Service on March 14, 2024, to all uncommitted interest owners sought to be pooled in this proceeding. *See* Exhibit C-2, attached hereto. Copies of notice letters and evidence of mailing to parties are attached hereto as Exhibits C-1 and C-2.
- Notice was sent to the Carlsbad Current Argus, a newspaper of general circulation in Eddy County, New Mexico, and timely published in said newspaper on March 17, 2024. See Exhibit C-3.



Signature page of Self-Affirmed Statement of Darin C. Savage:

I understand that this Self-Affirmed Statement will be used as written testimony before the Division in Case No. 24283 and affirm that my testimony herein is true and correct, to the best of my knowledge and belief and made under penalty of perjury under the laws of the State of New Mexico.

Darin Savage

Date Signed



ABADIE I SCHILL PC

Colorado New Mexico
Louisiana Texas
Nebraska Kansas
Montana Wyoming
Oklahoma California
North Dakota

March 14, 2024

VIA CERTIFIED MAIL RETURN RECEIPT REQUESTED

TO: ALL INTEREST OWNERS SUBJECT TO POOLING PROCEEDINGS

Re: Application of Devon Energy Production Company, L.P.,

for Compulsory Pooling, Eddy County, New Mexico

Burton Flat 3-1 Fed State Com 623H Well (Case No. 24283)

Burton Flat 3-1 Fed State Com 624H Well (Case No. 24283)

Burton Flat 3-1 Fed State Com 626H Well (Case No. 24283)

Burton Flat 3-1 Fed State Com 826H Well (Case No. 24283)

Case No. 24283:

Dear Interest Owners:

This letter is to advise you that Devon Energy Production Company, L.P. ("Devon"), has filed the enclosed application, Case No. 24283, with the New Mexico Oil Conservation Division ("Division") for the compulsory pooling of a non-standard horizontal spacing unit in the Wolfcamp formation.

In Case No. 24283, Devon seeks to pool the Wolfcamp formation, designated as an oil pool, underlying a non-standard 1,920-acre, more or less, spacing and proration unit comprised of Lots 9 through 16 and the S/2 (aka Units I through P) of Sections 1, 2 and 3, Township 21 South, Range 27 East, NMPM, Eddy County, New Mexico. The proposed wells to be dedicated to the horizontal spacing unit are the above-referenced 623H, 624H, 626H, and 826H Wells.

A hearing has been requested before the Division Examiner on April 4, 2024. The status of the hearing can be monitored through the Division's website. Division hearings will commence at 8:15 a.m., in Pecos Hall at the Wendall Chino Building, 1st Floor, 1220

abadieschill.com

214 McKenzie Street, Santa Fe, New Mexico, 87501

O: 970.385.4401 • F: 970.385.4901



South St. Francis Drive, Santa Fe, New Mexico 87505. If so desired, you can attend the hearing in person, or you can attend virtually through remote online access. For information about attending by remote access and reviewing the status of the case, you can visit the Division's website at: https://www.emnrd.nm.gov/ocd/hearing-info/ or call (505) 476-3441.

You are being notified as an interest owner (subject to title examination) and are not required to attend this hearing, but as an owner of an interest that may be affected by this application, you may appear and present testimony. Failure to appear at that time and become a party of record will preclude you from challenging the matter at a later date.

Parties appearing in cases are required by Division Rule 19.15.4.13.B NMAC to file a Prehearing Statement at least four business days in advance of a scheduled hearing, but in no event later than 5 p.m. mountain time on the Thursday preceding the scheduled hearing date. This statement must be filed at the Division's Santa Fe office at the above specified address and should include: The names of the parties and their attorneys; a concise statement of the case; the names of all witnesses the party will call to testify at the hearing; the approximate time the party will need to present its case; and identification of any procedural matters that are to be resolved prior to the hearing.

If you have any questions about this matter, please contact Andy Bennett at (405) 552-8002 or at Andy.Bennett@dvn.com.

Sincerely,

Darin C. Savage

Attorney for Devon Energy Production Company, L.P.

9314869904300118593290 ORRI 03/14/2024 ESTATE OF HAZEL W. BROOKS KIRKPATRICK 2131 Pacific Ave Apt 6	9314869904300118593283 ORRI 03/14/2024 WINNIEHELENHAYES 107 JADE CIRCLE	ORRI 03/14/2024 ARD OIL LTD	ORKI O3/14/2024 PA INCLA BOTLE TOUNG	ODDI OJETICAL ICHIGIAWA I, EKO	ORRI 03/14/2024 Tomahawki I IC	WI 03/14/2024 CLAREMONT CORPORATION	9314869904300118593511 ORRI 03/14/2024 Bureau of Land Management 620 E. Greene Street	9314869904300118593504 ORRI 03/14/2024 GAP EXPLORATION, LTD. C/O COUNTS, RICHARD A 1004 COLLIER CENTER WAY	ORKI 03/14/2024 LIBERTY OIL AND GAS CORPORATION	One on A A TOTAL CONTINUES OF THE CONTIN	ORRI 03/14/2024 C. FUGENE CORRIHER	9314869904300118593474 ORRI 03/14/2024 PENNYMARIEPIEKARSKI 723 SADDLEWOOD CIRCLE	9314869904300118593467 ORKI 03/14/2024 AMERIPERMIAN HOLDINGS, LLC 1/33 WOODSTEAD COURT	Opport On Manager Control of the Con	ORRI 03/14/2024 ST. LIUKE LUTHERAN CHURCH	9314869904300118593443 ORRI 03/14/2024 ANN STOTT, WIFEOF HARRY W. STOTT 309 BRIDGEBORO ROAD	9314869904300118593436 ORRI 03/14/2024 XTOHOLDINGS 810 HOUSTON STREET	9314869904300118593429 ORKI 03/14/2024 SMF III AN FLEX, LF	CONT. CONTACTOR PROGRESS OF THE PROGRESS OF TH	OBBI 03/14/2024 NASH EARNII VERANE VERTINE CHIEF III II C	ORRI 03/14/2024 SMP SIDEORTITAN MINERAL HOLDINGS LD	ORRI 03/14/2024 KANERESOLIRCES LLC	ORRI 03/14/2024	9314869904300118593375 ORRI 03/14/2024 PEGASUS RESOURCES, LLC POBOX 123610	9314869904300118593368 ORRI 03/14/2024 TAYBECSROYALTIES, LLC	9314869904300118593351 ORRI 03/14/2024 STARRETT ROYALTY, LLC	ORKI 03/14/2024 SILVERADOOIL & GAS, LLF	ODDI ODIA PODA CILIERA ADOLI O DACI LE	OBDI OJA A 70.00 ESTATE OF DEAN W. DOWELL	ORRI 03/14/2024 JANET LEWIS	ORRI 03/14/2024 CHESAPEAKE EXPLORATION, LLC	03/14/2024 CRM 2018 LP	9314869904300118593269 ORRI 03/14/2024 RONALD L MARCUM & SYLVIA G MARCUM 7390 Sidewinder Bend	9314869904300118593252 ORRI 03/14/2024 COLGATEROVALTIES LP 300 N MARIENFIELD STE 1000	9314869904300118593245 ORRI 03/14/2024 ESTATE OF GWENDOLYN P RUTLEDGE ALEXIS A SCOTT PERSONAL REP 28 SCOTT PL	ORRI 03/14/2024 WILLIAM EDWARD STEINMANN JR & PATRICIA ANNE STEINMANN	ORRI 03/14/2024 SUDIE MARIE ADAMS	ORRI 03/14/2024 ROLLAR HINKLEIII	ORRI 03/14/2024 GENEEDWARD TROWBRIDGE III AKA TREY TROW BRIDGE	ORRI 03/14/2024 TER-MACK LP	ORRI 03/14/2024 ROBERTA MCCAW	ORI 03/14/024 HOUSON NEW MEXICO MIN I RUSI	ONI US/14/2024 DEIT INCOMPRIDE COMING	ODE 03/44/2024 WORDER INVINCEMENT	ORKI 03/14/2024 ITLER INCW BRIDGE	ONI 03/14/2024 FEINACUO FEINOLEUWILLU	ODDI 03/14/2024 BRILLING RIMALIO	ODRI 03/14/2024 JUTIN W GALISHIC	ORNI OJ/14/2024 ANNI I OLEETSOUNEV EVO INOSI DI DI DIVILA 2000 ANNI IDELETSON INOSI E	OBBI 03/4/2024 ANN TOTAL RECONDED TO TOWN FOR ANN TOTAL RECONDED TO THE TOTAL PROPERTY OF THE TOTAL PROPERTY O	BI 03/14/2024 SINIECU IEW MINNESCHORT DE DE DE NAME DE L'OLIVE L'ANNO LE COMMINISCI DE L'OLIVE L'ANNO	RI 03/14/2024 WASHINDIN INTERFECTION OF DIBITIO I AND COLORS INTERFECTION OF DIBITIO I AND COLORS INTERFECTION.	WI 03/14/2024 MAGNIMH HINTER BRODING OF ON TIMAREY ENERGY O	WI 03/14/2024 BEDEENIENTERBRISKSING	WI 03/14/2024 JAVELINA PARTINERS	WI 03/14/2024 SABINAL ENERGY LLC DBA SABINAL ENERGY OPERATING LLC	WI 03/14/2024 SIEB RESOURCES	WI 03/14/2024 DAVOIL INC	WI 03/14/2024 ZORRO PARTNERS LTD	55 WI 03/14/2024 GW HOLDINGS INC GREATWESTERN DRILLING LTD DBA GREAT WEST	USPS Article Number Ownership Type Date Mailed Name 1 Name 2	
	KNIGHTDALE	FORT WORTH	SOUANA BEACH		33301 FF PARKWAY SHITE 210	TULSA	Carlsbad	WAY SUITE 200 NAPLES			5	RCLE SHENANDOAH				D MOORESTOWN	FORT	Dallas						FORT W.C	Jenks	Tulsa						MIDLAND	ElPaso	TE1000 MIDLAND	SANTA FE	Alto	MULBERRY	ROSWELL	PLAINVIEW	ALTO	ARTESIA	FORI WORLH	CHEIENNE	ARIESIA			ROSWEI -			CTORY	ספועה פייי		600 MARIENEE D STREET SHITE 600 MIDIAND	MIDIAN		1780 HUGES LANDING BLVD STE 1200 THE WO	RICHMOND	FORT WORTH	FT WORTH	MIDL	Address 1 Address 2 C	
ach CA	DALE NO		BEACH		7 :		MN	7	5		Ι	DOAH TX	THE WOODLANDS TX		NGBORO NJ		WORTH TX	×	! :	7 ;			Ţ.	WORTH TX	Q.	Q	2					D TX	χŢ		m N	MN	RY		EW MN		2	IX IX	- W	ñ			NIN NIN				6		7 7			ANDS	ND TX	XT HTRC	코	D TX	City s	
90806	27545	76185					A 88220	34110			36561	77381	//380	7700	08046	08057	76102	/5219	110	75210	75219	76147		76121	74037	74152						79710	79911	79701	A 87507-4396			-			A 88210	/6102-4612			•	-										77380	77406	76121-2269	76102-4612	79702-1659	tate Zip	
Mailed - In Transit	Mailed - In Transit	Delivered					Delivered	Forwarded	Undelivered - In Transit	Undelined in Transit	Undelivered - To Be Returned	Delivered	Delivered	Delining of the second	Delivered	To be Returned	Undelivered - To Be Returned	Delivered	College	Delivered	Delivered	Delivered	Delivered	Delivered	Delivered	Delivered	Delivered	Delivered	Delivered	Undelivered - In Transit	Delivered	Delivered	Delivered	Delivered	16 Delivered	Delivered	Delivered		Delivered	Delivered	Delivered			Delivered in Transit				Delivered	Delivered				IIndelivered - To Be Returned		-	Delivered				Deliver	Mailing Status	
Return Receipt - Electronic, Certified Mail	Return Receipt - Electronic, Certified Mail	Return Receipt - Electronic, Certified Mail	Return Receipt - Electronic, Certified Iviali	Return Receipt - December Control Control	Return Receint - Flectronic Certified Mail	Return Receipt - Electronic, Certified Mail	Return Receipt - Electronic, Certified Mail	Return Receipt - Electronic, Certified Mail	Return Receipt - Electronic, Certified Mail			Return Receipt - Electronic, Certified Mail	Return Receipt - Electronic, Certified Mail	Potential Property Control Control Property	Return Receipt - Electronic, Certified Mail	Return Receipt - Electronic, Certified Mail	d Return Receipt - Electronic, Certified Mail	Return Receipt - Electronic, Certified Mail	Participation of Control of Contr	Return Receipt - Flectronic Certified Mail	Return Receint - Flectronic Certified Mail	Return Receipt - Flectronic, Certified Mail	Return Receipt - Electronic, Certified Mail	Return Receipt - Electronic, Certified Mail	Return Receipt - Electronic, Certified Mail	Return Receipt - Electronic, Certified Mail	Return Receipt - Electronic, Certified Mail	Potters Propriet Electronic Costifical Mail	Petting Peccint - Electronic Cortified Mail	Return Receipt - Electronic, Certified Mail	Return Receipt - Electronic, Certified Mail	Return Receipt - Electronic, Certified Mail	Return Receipt - Electronic, Certified Mail	Return Receipt - Electronic, Certified Mail	Return Receipt - Electronic, Certified Mail	Return Receipt - Electronic, Certified Mail	Return Receipt - Electronic, Certified Mail	Return Receipt - Electronic, Certified Mail	Return Receipt - Electronic, Certified Mail	neturn net april et	Return Receipt Electronic, Certified Mail	Return Receipt Floationic, Certifical Mail	Return Receipt Floring, Certified Main	Return Receipt Electronic Certified Mail	Return Receipt Electronic, Certified Mail	Retail Receipt Floationic, Certified Mail	Pottura Receipt - Electronic, Certified Mail	Return Receipt - Electronic, Certified Mail			Return Receipt - Flectronic Certified Mail	Return Receipt - Electronic, Certified Mail	Return Receipt - Electronic, Certified Mail	Return Receipt - Electronic, Certified Mail	Return Receipt - Electronic, Certified Mail	Return Receipt - Electronic, Certified Mail	Return Receipt - Electronic, Certified Mail	Service Options				





March 19, 2024

Dear Covius Document Services:

The following is in response to your request for proof of delivery on your item with the tracking number: 9314 8699 0430 0118 5935 11.

Item Details

Status: Delivered, Front Desk/Reception/Mail Room

Status Date / Time: March 18, 2024, 01:24 p.m. Location: CARLSBAD, NM 88220

Postal Product: First-Class Mail®
Extra Services: Certified Mail™

Return Receipt Electronic

Recipient Name: Bureau of Land Management

Shipment Details

Weight: 2.0oz

Destination Delivery Address

Street Address: 620 E GREENE ST

City, State ZIP Code: CARLSBAD, NM 88220-6292

Recipient Signature

Signature of Recipient:

Address of Recipient:

Note: Scanned image may reflect a different destination address due to Intended Recipient's delivery instructions on file.

Thank you for selecting the United States Postal Service® for your mailing needs. If you require additional assistance, please contact your local Post Office™ or a Postal representative at 1-800-222-1811.

Sincerely, United States Postal Service® 475 L'Enfant Plaza SW Washington, D.C. 20260-0004

Information in this section provided by Covius Document Services, LLC.



March 19, 2024

Dear Covius Document Services:

The following is in response to your request for proof of delivery on your item with the tracking number: 9314 8699 0430 0118 5934 74.

Item Details

Status: Delivered, Left with Individual Status Date / Time: March 18, 2024, 12:28 p.m.

Location:SPRING, TX 77381Postal Product:First-Class Mail®Extra Services:Certified Mail™

Return Receipt Electronic

Recipient Name: PENNY MARIE PIEKARSKI

Shipment Details

Weight: 2.0oz

Destination Delivery Address

Street Address: 723 SADDLEWOOD CIR **City, State ZIP Code:** SPRING, TX 77381-1057

Recipient Signature

Signature of Recipient:

PIEKARSIL PIEKCARSII

Address of Recipient:

163 5100/EnlV

Note: Scanned image may reflect a different destination address due to Intended Recipient's delivery instructions on file.

Thank you for selecting the United States Postal Service® for your mailing needs. If you require additional assistance, please contact your local Post Office™ or a Postal representative at 1-800-222-1811.

Sincerely, United States Postal Service® 475 L'Enfant Plaza SW Washington, D.C. 20260-0004

Information in this section provided by Covius Document Services, LLC.



Dear Covius Document Services:

The following is in response to your request for proof of delivery on your item with the tracking number: 9314 8699 0430 0118 5934 67.

Item Details

Status: Delivered, Left with Individual

Status Date / Time: March 18, 2024, 12:07 p.m. **Location:** SPRING, TX 77380

Postal Product: First-Class Mail®
Extra Services: Certified Mail™

Return Receipt Electronic

Recipient Name: AMERIPERMIAN HOLDINGS LLC

Shipment Details

Weight: 2.0oz

Destination Delivery Address

Street Address: 1733 WOODSTEAD CT
City, State ZIP Code: SPRING, TX 77380-3401

Recipient Signature

Signature of Recipient:

Address of Recipient:

Note: Scanned image may reflect a different destination address due to Intended Recipient's delivery instructions on file.

Thank you for selecting the United States Postal Service® for your mailing needs. If you require additional assistance, please contact your local Post Office™ or a Postal representative at 1-800-222-1811.

Sincerely, United States Postal Service® 475 L'Enfant Plaza SW Washington, D.C. 20260-0004

Information in this section provided by Covius Document Services, LLC.



March 25, 2024

Dear Covius Document Services:

The following is in response to your request for proof of delivery on your item with the tracking number: 9314 8699 0430 0118 5934 50.

Item Details

Status: Delivered, Individual Picked Up at Post Office

Status Date / Time: March 22, 2024, 10:09 a.m.
Location: WILLINGBORO, NJ 08046

Postal Product: First-Class Mail®
Extra Services: Certified Mail™

Return Receipt Electronic

Recipient Name: ST LUKE LUTHERAN CHURCH

Shipment Details

Weight: 2.0oz

Destination Delivery Address

Street Address: 2 REV DR MARTIN LUTHER KING JR DR STE A

City, State ZIP Code: WILLINGBORO, NJ 08046-2850

Recipient Signature

Signature of Recipient:

FRANCES BRYLIN

WILLINGBORO, NJ 08045-2850

Address of Recipient:

Note: Scanned image may reflect a different destination address due to Intended Recipient's delivery instructions on file.

Thank you for selecting the United States Postal Service® for your mailing needs. If you require additional assistance, please contact your local Post Office™ or a Postal representative at 1-800-222-1811.

Sincerely, United States Postal Service® 475 L'Enfant Plaza SW Washington, D.C. 20260-0004

Information in this section provided by Covius Document Services, LLC.



Dear Covius Document Services:

The following is in response to your request for proof of delivery on your item with the tracking number: 9314 8699 0430 0118 5934 29.

Item Details

Status: Delivered, Left with Individual Status Date / Time: March 18, 2024, 11:25 a.m.

Location:DALLAS, TX 75219Postal Product:First-Class Mail®Extra Services:Certified Mail™

Return Receipt Electronic

Recipient Name: SMP TITAN FLEX LP

Shipment Details

Weight: 2.0oz

Destination Delivery Address

Street Address: 4143 MAPLE AVE STE 500 City, State ZIP Code: DALLAS, TX 75219-3294

Recipient Signature

Signature of Recipient:

Address of Recipient:

Note: Scanned image may reflect a different destination address due to Intended Recipient's delivery instructions on file.

Thank you for selecting the United States Postal Service® for your mailing needs. If you require additional assistance, please contact your local Post Office™ or a Postal representative at 1-800-222-1811.

Sincerely, United States Postal Service® 475 L'Enfant Plaza SW Washington, D.C. 20260-0004

Information in this section provided by Covius Document Services, LLC.



Dear Covius Document Services:

The following is in response to your request for proof of delivery on your item with the tracking number: 9314 8699 0430 0118 5934 12.

Item Details

Status: Delivered, Left with Individual Status Date / Time: March 18, 2024, 11:25 a.m.

Location:DALLAS, TX 75219Postal Product:First-Class Mail®Extra Services:Certified Mail™

Return Receipt Electronic

Recipient Name: MSH FAMILY REAL ESTATE PARTNERSHIP II LLC

Shipment Details

Weight: 2.0oz

Destination Delivery Address

Street Address: 4143 MAPLE AVE STE 500 City, State ZIP Code: DALLAS, TX 75219-3294

Recipient Signature

Signature of Recipient:

Address of Recipient:

Note: Scanned image may reflect a different destination address due to Intended Recipient's delivery instructions on file.

Thank you for selecting the United States Postal Service® for your mailing needs. If you require additional assistance, please contact your local Post Office™ or a Postal representative at 1-800-222-1811.

Sincerely, United States Postal Service® 475 L'Enfant Plaza SW Washington, D.C. 20260-0004

Information in this section provided by Covius Document Services, LLC.



Dear Covius Document Services:

The following is in response to your request for proof of delivery on your item with the tracking number: 9314 8699 0430 0118 5934 05.

Item Details

Status: Delivered, Left with Individual Status Date / Time: March 18, 2024, 11:25 a.m.

Location:DALLAS, TX 75219Postal Product:First-Class Mail®Extra Services:Certified Mail™

Return Receipt Electronic

Recipient Name: SMP SIDECAR TITAN MINERAL HOLDINGS LP

Shipment Details

Weight: 2.0oz

Destination Delivery Address

Street Address: 4143 MAPLE AVE STE 500 City, State ZIP Code: DALLAS, TX 75219-3294

Recipient Signature

Signature of Recipient:

Address of Recipient:

Note: Scanned image may reflect a different destination address due to Intended Recipient's delivery instructions on file.

Thank you for selecting the United States Postal Service® for your mailing needs. If you require additional assistance, please contact your local Post Office™ or a Postal representative at 1-800-222-1811.

Sincerely, United States Postal Service® 475 L'Enfant Plaza SW Washington, D.C. 20260-0004

Information in this section provided by Covius Document Services, LLC.



Dear Covius Document Services:

The following is in response to your request for proof of delivery on your item with the tracking number: 9314 8699 0430 0118 5933 99.

Item Details

Status: Delivered, PO Box

Status Date / Time: March 18, 2024, 08:58 a.m. **Location:** FORT WORTH, TX 76147

Postal Product: First-Class Mail®
Extra Services: Certified Mail™

Return Receipt Electronic

Recipient Name: KANE RESOURCES LLC

Shipment Details

Weight: 2.0oz

Destination Delivery Address

Street Address: PO BOX 471096

City, State ZIP Code: FORT WORTH, TX 76147-1096

Recipient Signature

Signature of Recipient:

Address of Recipient:

No. of the second secon

Note: Scanned image may reflect a different destination address due to Intended Recipient's delivery instructions on file.

Thank you for selecting the United States Postal Service® for your mailing needs. If you require additional assistance, please contact your local Post Office™ or a Postal representative at 1-800-222-1811.

Sincerely, United States Postal Service® 475 L'Enfant Plaza SW Washington, D.C. 20260-0004

Information in this section provided by Covius Document Services, LLC.



March 19, 2024

Dear Covius Document Services:

The following is in response to your request for proof of delivery on your item with the tracking number: 9314 8699 0430 0118 5933 82.

Item Details

Status: Delivered, Left with Individual Status Date / Time: March 18, 2024, 01:45 p.m.

Location:DALLAS, TX 75225Postal Product:First-Class Mail®Extra Services:Certified Mail™

Return Receipt Electronic

Recipient Name: MASON OAKS ENERGY HOLDINGS LLC

Shipment Details

Weight: 2.0oz

Destination Delivery Address

Street Address: 6125 LUTHER LN

City, State ZIP Code: DALLAS, TX 75225-6202

Recipient Signature

Signature of Recipient:

Address of Recipient:

Note: Scanned image may reflect a different destination address due to Intended Recipient's delivery instructions on file.

Thank you for selecting the United States Postal Service® for your mailing needs. If you require additional assistance, please contact your local Post Office™ or a Postal representative at 1-800-222-1811.

MGMM1)

Sincerely, United States Postal Service® 475 L'Enfant Plaza SW Washington, D.C. 20260-0004

Information in this section provided by Covius Document Services, LLC.



Dear Covius Document Services:

The following is in response to your request for proof of delivery on your item with the tracking number: 9314 8699 0430 0118 5933 75.

Item Details

Status: Delivered, PO Box

Status Date / Time:March 18, 2024, 09:43 a.m.Location:FORT WORTH, TX 76121

Postal Product: First-Class Mail®
Extra Services: Certified Mail™

Return Receipt Electronic

Recipient Name: PEGASUS RESOURCES LLC

Shipment Details

Weight: 2.0oz

Destination Delivery Address

Street Address: PO BOX 123610

City, State ZIP Code: FORT WORTH, TX 76121-3610

Recipient Signature

Signature of Recipient:

Princi Control Diving Control Control

Address of Recipient:

Note: Scanned image may reflect a different destination address due to Intended Recipient's delivery instructions on file.

Thank you for selecting the United States Postal Service® for your mailing needs. If you require additional assistance, please contact your local Post Office™ or a Postal representative at 1-800-222-1811.

Sincerely, United States Postal Service® 475 L'Enfant Plaza SW Washington, D.C. 20260-0004

Information in this section provided by Covius Document Services, LLC.



Dear Covius Document Services:

The following is in response to your request for proof of delivery on your item with the tracking number: 9314 8699 0430 0118 5933 68.

Item Details

Status: Delivered, PO Box

Status Date / Time: March 18, 2024, 08:54 a.m.

Location:JENKS, OK 74037Postal Product:First-Class Mail®Extra Services:Certified Mail™

Return Receipt Electronic

Recipient Name: TAYBECS ROYALTIES LLC

Shipment Details

Weight: 2.0oz

Destination Delivery Address

Street Address: PO BOX 220

City, State ZIP Code: JENKS, OK 74037-0220

Recipient Signature

Signature of Recipient:

Address of Recipient:



Note: Scanned image may reflect a different destination address due to Intended Recipient's delivery instructions on file.

Thank you for selecting the United States Postal Service® for your mailing needs. If you require additional assistance, please contact your local Post Office™ or a Postal representative at 1-800-222-1811.

Sincerely, United States Postal Service® 475 L'Enfant Plaza SW Washington, D.C. 20260-0004

Information in this section provided by Covius Document Services, LLC.



Dear Covius Document Services:

The following is in response to your request for proof of delivery on your item with the tracking number: 9314 8699 0430 0118 5933 51.

Item Details

Status: Delivered, PO Box

Status Date / Time: March 18, 2024, 08:08 a.m.

Location:TULSA, OK 74152Postal Product:First-Class Mail®Extra Services:Certified Mail™

Return Receipt Electronic

Recipient Name: STARRETT ROYALTY LLC

Shipment Details

Weight: 2.0oz

Destination Delivery Address

Street Address: PO BOX 52308

City, State ZIP Code: TULSA, OK 74152-0308

Recipient Signature

Signature of Recipient:

Address of Recipient:



Note: Scanned image may reflect a different destination address due to Intended Recipient's delivery instructions on file.

Thank you for selecting the United States Postal Service® for your mailing needs. If you require additional assistance, please contact your local Post Office™ or a Postal representative at 1-800-222-1811.

Sincerely, United States Postal Service® 475 L'Enfant Plaza SW Washington, D.C. 20260-0004

Information in this section provided by Covius Document Services, LLC.



Dear Covius Document Services:

The following is in response to your request for proof of delivery on your item with the tracking number: 9314 8699 0430 0118 5933 37.

Item Details

Status: Delivered, Front Desk/Reception/Mail Room

Status Date / Time: March 18, 2024, 11:11 a.m.

Location:TULSA, OK 74103Postal Product:First-Class Mail®Extra Services:Certified Mail™

Return Receipt Electronic

Recipient Name: SILVERADO OIL GAS LLP

Shipment Details

Weight: 2.0oz

Destination Delivery Address

Street Address: 320 S BOSTON AVE STE 1504

City, State ZIP Code: TULSA, OK 74103-4704

Recipient Signature

Signature of Recipient:

m. molen

Address of Recipient:

320 S. BOSHO 1024

Note: Scanned image may reflect a different destination address due to Intended Recipient's delivery instructions on file.

Thank you for selecting the United States Postal Service® for your mailing needs. If you require additional assistance, please contact your local Post Office™ or a Postal representative at 1-800-222-1811.

Sincerely, United States Postal Service® 475 L'Enfant Plaza SW Washington, D.C. 20260-0004

Information in this section provided by Covius Document Services, LLC.



Dear Covius Document Services:

The following is in response to your request for proof of delivery on your item with the tracking number: 9314 8699 0430 0118 5933 20.

Item Details

Status: Delivered, Individual Picked Up at Post Office

Status Date / Time: March 21, 2024, 08:58 a.m.

Location: SALT LAKE CITY, UT 84199

Postal Product: First-Class Mail®
Extra Services: Certified Mail™

Return Receipt Electronic

Recipient Name: ESTATE OF DEAN W ROWELL

Shipment Details

Weight: 2.0oz

Recipient Signature

Signature of Recipient:

Kryste Muson PO BOX 27156

Address of Recipient:

Note: Scanned image may reflect a different destination address due to Intended Recipient's delivery instructions on file.

Thank you for selecting the United States Postal Service® for your mailing needs. If you require additional assistance, please contact your local Post Office™ or a Postal representative at 1-800-222-1811.

Sincerely, United States Postal Service® 475 L'Enfant Plaza SW Washington, D.C. 20260-0004

Information in this section provided by Covius Document Services, LLC.



Dear Covius Document Services:

The following is in response to your request for proof of delivery on your item with the tracking number: **9314 8699 0430 0118 5933 06**.

Item Details

Status: Delivered, Individual Picked Up at Postal Facility

Status Date / Time: March 18, 2024, 07:42 a.m.

Location: OKLAHOMA CITY, OK 73118

Postal Product: First-Class Mail®
Extra Services: Certified Mail™

Return Receipt Electronic

Recipient Name: CHESAPEAKE EXPLORATION LLC

Shipment Details

Weight: 2.0oz

Destination Delivery Address

Street Address: 6100 N WESTERN AVE

City, State ZIP Code: OKLAHOMA CITY, OK 73118-1044

Recipient Signature

Signature of Recipient:

Address of Recipient:

Note: Scanned image may reflect a different destination address due to Intended Recipient's delivery instructions on file.

Thank you for selecting the United States Postal Service® for your mailing needs. If you require additional assistance, please contact your local Post Office™ or a Postal representative at 1-800-222-1811.

Sincerely, United States Postal Service® 475 L'Enfant Plaza SW Washington, D.C. 20260-0004

Information in this section provided by Covius Document Services, LLC.



Dear Covius Document Services:

The following is in response to your request for proof of delivery on your item with the tracking number: 9314 8699 0430 0118 5932 76.

Item Details

Status: Delivered, Individual Picked Up at Postal Facility

Status Date / Time: March 18, 2024, 12:17 p.m.

Location:MIDLAND, TX 79705Postal Product:First-Class Mail®Extra Services:Certified Mail™

Return Receipt Electronic

Recipient Name: CRM 2018 LP


Shipment Details

Weight: 2.0oz

Recipient Signature

Signature of Recipient:

Address of Recipient:



Note: Scanned image may reflect a different destination address due to Intended Recipient's delivery instructions on file.

Thank you for selecting the United States Postal Service® for your mailing needs. If you require additional assistance, please contact your local Post Office™ or a Postal representative at 1-800-222-1811.

Sincerely, United States Postal Service® 475 L'Enfant Plaza SW Washington, D.C. 20260-0004

Information in this section provided by Covius Document Services, LLC.



Dear Covius Document Services:

The following is in response to your request for proof of delivery on your item with the tracking number: 9314 8699 0430 0118 5932 69.

Item Details

Status: Delivered, Individual Picked Up at Post Office

Status Date / Time: March 21, 2024, 02:36 p.m.

Location:EL PASO, TX 79912Postal Product:First-Class Mail®Extra Services:Certified Mail™

Return Receipt Electronic

Recipient Name: RONALD L MARCUM SYLVIA G MARCUM

Shipment Details

Weight: 2.0oz

Recipient Signature

Signature of Recipient:

S NA Mancon

Address of Recipient:

Note: Scanned image may reflect a different destination address due to Intended Recipient's delivery instructions on file.

Thank you for selecting the United States Postal Service® for your mailing needs. If you require additional assistance, please contact your local Post Office™ or a Postal representative at 1-800-222-1811.

Sincerely, United States Postal Service® 475 L'Enfant Plaza SW Washington, D.C. 20260-0004

Information in this section provided by Covius Document Services, LLC.



March 19, 2024

Dear Covius Document Services:

The following is in response to your request for proof of delivery on your item with the tracking number: 9314 8699 0430 0118 5932 52.

Item Details

Status:Delivered, Left with IndividualStatus Date / Time:March 18, 2024, 01:39 p.m.Location:MIDLAND, TX 79701

Location:MIDLAND, TX 79Postal Product:First-Class Mail®Extra Services:Certified Mail™

Return Receipt Electronic

Recipient Name: COLGATE ROYALTIES LP

Shipment Details

Weight: 2.0oz

Destination Delivery Address

Street Address: 300 N MARIENFELD ST STE 1000

City, State ZIP Code: MIDLAND, TX 79701-4688

Recipient Signature

Signature of Recipient:

Address of Recipient:

Note: Scanned image may reflect a different destination address due to Intended Recipient's delivery instructions on file.

Thank you for selecting the United States Postal Service® for your mailing needs. If you require additional assistance, please contact your local Post Office™ or a Postal representative at 1-800-222-1811.

Sincerely, United States Postal Service® 475 L'Enfant Plaza SW Washington, D.C. 20260-0004

Information in this section provided by Covius Document Services, LLC.



Dear Covius Document Services:

The following is in response to your request for proof of delivery on your item with the tracking number: 9314 8699 0430 0118 5932 38.

Item Details

Status: Delivered, Left with Individual Status Date / Time: March 18, 2024, 09:45 a.m.

Location:ALTO, NM 88312Postal Product:First-Class Mail®Extra Services:Certified Mail™

Return Receipt Electronic

Recipient Name: WILLIAM EDWARD STEINMANN JR PATRICIA ANNE

STEI

Shipment Details

Weight: 2.0oz

Destination Delivery Address

Street Address: 146 FLUTE PLAYER WAY
City, State ZIP Code: ALTO, NM 88312-8015

Recipient Signature

Signature of Recipient:

Address of Recipient:

Steinmann Alton My Flyte Player 1981

Note: Scanned image may reflect a different destination address due to Intended Recipient's delivery instructions on file.

Thank you for selecting the United States Postal Service® for your mailing needs. If you require additional assistance, please contact your local Post Office™ or a Postal representative at 1-800-222-1811.

Sincerely, United States Postal Service® 475 L'Enfant Plaza SW Washington, D.C. 20260-0004

Information in this section provided by Covius Document Services, LLC.



March 20, 2024

Dear Covius Document Services:

The following is in response to your request for proof of delivery on your item with the tracking number: 9314 8699 0430 0118 5932 21.

Item Details

Status:Delivered, Left with IndividualStatus Date / Time:March 19, 2024, 01:38 p.m.Location:MULBERRY, TN 37359

Postal Product: First-Class Mail®
Extra Services: Certified Mail™

Return Receipt Electronic

Recipient Name: SUDIE MARIE ADAMS

Shipment Details

Weight: 2.0oz

Destination Delivery Address

Street Address: 2351 WET PRONG RD

City, State ZIP Code: MULBERRY, TN 37359-5850

Recipient Signature

Signature of Recipient:

SUME /Shows/

Sudje Adang

2351 WET PRONG RD,

Address of Recipient:

Note: Scanned image may reflect a different destination address due to Intended Recipient's delivery instructions on file.

Thank you for selecting the United States Postal Service® for your mailing needs. If you require additional assistance, please contact your local Post Office™ or a Postal representative at 1-800-222-1811.

Sincerely, United States Postal Service® 475 L'Enfant Plaza SW Washington, D.C. 20260-0004

Information in this section provided by Covius Document Services, LLC.



Dear Covius Document Services:

The following is in response to your request for proof of delivery on your item with the tracking number: 9314 8699 0430 0118 5932 14.

Item Details

Status: Delivered, Individual Picked Up at Post Office

Status Date / Time: March 21, 2024, 10:28 a.m. Location: ROSWELL, NM 88201

Postal Product: First-Class Mail®
Extra Services: Certified Mail™

Return Receipt Electronic

Recipient Name: ROLLA R HINKLE III

Shipment Details

Weight: 2.0oz

Recipient Signature

Signature of Recipient:

Address of Recipient:

Note: Scanned image may reflect a different destination address due to Intended Recipient's delivery instructions on file.

Thank you for selecting the United States Postal Service® for your mailing needs. If you require additional assistance, please contact your local Post Office™ or a Postal representative at 1-800-222-1811.

Sincerely, United States Postal Service® 475 L'Enfant Plaza SW Washington, D.C. 20260-0004

Information in this section provided by Covius Document Services, LLC.



March 25, 2024

Dear Covius Document Services:

The following is in response to your request for proof of delivery on your item with the tracking number: 9314 8699 0430 0118 5932 07.

Item Details

Status: Delivered, Individual Picked Up at Post Office

Status Date / Time: March 23, 2024, 09:35 a.m. Location: PLAINVIEW, MN 55964

Postal Product: First-Class Mail®
Extra Services: Certified Mail™

Return Receipt Electronic

Recipient Name: GENE EDWARD TROWBRIDGE III AKA TREY

TROWBRIDGE

Shipment Details

Weight: 2.0oz

Destination Delivery Address

Street Address: 50000 215TH AVE

City, State ZIP Code: PLAINVIEW, MN 55964-1902

Recipient Signature

Signature of Recipient:

Karyr Baron

50000 215TH AVE

Address of Recipient:

Note: Scanned image may reflect a different destination address due to Intended Recipient's delivery instructions on file.

Thank you for selecting the United States Postal Service® for your mailing needs. If you require additional assistance, please contact your local Post Office™ or a Postal representative at 1-800-222-1811.

Sincerely, United States Postal Service® 475 L'Enfant Plaza SW Washington, D.C. 20260-0004

Information in this section provided by Covius Document Services, LLC.



Dear Covius Document Services:

The following is in response to your request for proof of delivery on your item with the tracking number: 9314 8699 0430 0118 5931 91.

Item Details

Status: Delivered, Individual Picked Up at Postal Facility

Status Date / Time: March 18, 2024, 08:40 a.m.

Location:ALTO, NM 88312Postal Product:First-Class Mail®Extra Services:Certified Mail™

Return Receipt Electronic

Recipient Name: TER MACK LP

Shipment Details

Weight: 2.0oz

Destination Delivery Address

Street Address: 124 LARKSPUR LOOP
City, State ZIP Code: ALTO, NM 88312-8019

Recipient Signature

Signature of Recipient:

Address of Recipient:



Note: Scanned image may reflect a different destination address due to Intended Recipient's delivery instructions on file.

Thank you for selecting the United States Postal Service® for your mailing needs. If you require additional assistance, please contact your local Post Office™ or a Postal representative at 1-800-222-1811.

Sincerely, United States Postal Service® 475 L'Enfant Plaza SW Washington, D.C. 20260-0004

Information in this section provided by Covius Document Services, LLC.



Dear Covius Document Services:

The following is in response to your request for proof of delivery on your item with the tracking number: 9314 8699 0430 0118 5931 84.

Item Details

Status:Delivered, Left with IndividualStatus Date / Time:March 21, 2024, 01:28 p.m.Location:ARTESIA, NM 88210

Postal Product: First-Class Mail®
Extra Services: Certified Mail™

Return Receipt Electronic

Recipient Name: ROBERTA MCCAW

Shipment Details

Weight: 2.0oz

Destination Delivery Address

Street Address: CROSSBOW RD

City, State ZIP Code: ARTESIA, NM 88210-9506

Recipient Signature

Signature of Recipient:

Address of Recipient:

Note: Scanned image may reflect a different destination address due to Intended Recipient's delivery instructions on file.

Thank you for selecting the United States Postal Service® for your mailing needs. If you require additional assistance, please contact your local Post Office™ or a Postal representative at 1-800-222-1811.

Sincerely, United States Postal Service® 475 L'Enfant Plaza SW Washington, D.C. 20260-0004

Information in this section provided by Covius Document Services, LLC.



Dear Covius Document Services:

The following is in response to your request for proof of delivery on your item with the tracking number: 9314 8699 0430 0118 5931 77.

Item Details

Status: Delivered, PO Box

Status Date / Time: March 18, 2024, 10:00 a.m. **Location:** FORT WORTH, TX 76185

Postal Product: First-Class Mail®
Extra Services: Certified Mail™

Return Receipt Electronic

Recipient Name: ARD OIL LTD

Shipment Details

Weight: 2.0oz

Destination Delivery Address

Street Address: PO BOX 101027

City, State ZIP Code: FORT WORTH, TX 76185-1027

Recipient Signature

Signature of Recipient:

Address of Recipient:



Note: Scanned image may reflect a different destination address due to Intended Recipient's delivery instructions on file.

Thank you for selecting the United States Postal Service® for your mailing needs. If you require additional assistance, please contact your local Post Office™ or a Postal representative at 1-800-222-1811.

Sincerely, United States Postal Service® 475 L'Enfant Plaza SW Washington, D.C. 20260-0004

Information in this section provided by Covius Document Services, LLC.



March 19, 2024

Dear Covius Document Services:

The following is in response to your request for proof of delivery on your item with the tracking number: 9314 8699 0430 0118 5931 60.

Item Details

Status:Delivered, Left with IndividualStatus Date / Time:March 18, 2024, 02:13 p.m.Location:FORT WORTH, TX 76102

Postal Product: First-Class Mail®
Extra Services: Certified Mail™

Return Receipt Electronic

Recipient Name: HUDSON NEW MEXICO MIN TRUST

Shipment Details

Weight: 2.0oz

Destination Delivery Address

Street Address: 616 TEXAS ST

City, State ZIP Code: FORT WORTH, TX 76102-4612

Recipient Signature

Signature of Recipient:

Address of Recipient:

Note: Scanned image may reflect a different destination address due to Intended Recipient's delivery instructions on file.

Thank you for selecting the United States Postal Service® for your mailing needs. If you require additional assistance, please contact your local Post Office™ or a Postal representative at 1-800-222-1811.

Sincerely, United States Postal Service® 475 L'Enfant Plaza SW Washington, D.C. 20260-0004

Information in this section provided by Covius Document Services, LLC.



Dear Covius Document Services:

The following is in response to your request for proof of delivery on your item with the tracking number: 9314 8699 0430 0118 5931 46.

Item Details

Status: Delivered, Left with Individual Status Date / Time: March 21, 2024, 01:28 p.m. Location: ARTESIA, NM 88210

Postal Product: First-Class Mail® Extra Services: Certified Mail™

Return Receipt Electronic

Recipient Name: NORBERT M MCCAW

Shipment Details

Weight: 2.0oz

Destination Delivery Address

Street Address: CROSSBOW RD

City, State ZIP Code: ARTESIA, NM 88210-9506

Recipient Signature

Signature of Recipient:

Address of Recipient:

Note: Scanned image may reflect a different destination address due to Intended Recipient's delivery instructions on file.

Thank you for selecting the United States Postal Service® for your mailing needs. If you require additional assistance, please contact your local Post Office™ or a Postal representative at 1-800-222-1811.

Sincerely, United States Postal Service® 475 L'Enfant Plaza SW Washington, D.C. 20260-0004

Information in this section provided by Covius Document Services, LLC.



March 20, 2024

Dear Covius Document Services:

The following is in response to your request for proof of delivery on your item with the tracking number: 9314 8699 0430 0118 5931 39.

Item Details

Status: Delivered, PO Box

Status Date / Time: March 19, 2024, 08:46 a.m. **Location:** SOLANA BEACH, CA 92075

Postal Product: First-Class Mail®
Extra Services: Certified Mail™

Return Receipt Electronic

Recipient Name: PATRICIA BOYLE YOUNG

Shipment Details

Weight: 2.0oz

Destination Delivery Address

Street Address: PO BOX 1639

City, State ZIP Code: SOLANA BEACH, CA 92075-7639

Recipient Signature

Signature of Recipient:

Address of Recipient:



Note: Scanned image may reflect a different destination address due to Intended Recipient's delivery instructions on file.

Thank you for selecting the United States Postal Service® for your mailing needs. If you require additional assistance, please contact your local Post Office™ or a Postal representative at 1-800-222-1811.

Sincerely, United States Postal Service® 475 L'Enfant Plaza SW Washington, D.C. 20260-0004

Information in this section provided by Covius Document Services, LLC.



Dear Covius Document Services:

The following is in response to your request for proof of delivery on your item with the tracking number: 9314 8699 0430 0118 5931 15.

Item Details

Status: Delivered

Status Date / Time: March 21, 2024, 09:56 a.m.

Location:DALLAS, TX 75219Postal Product:First-Class Mail®Extra Services:Certified Mail™

Return Receipt Electronic

Recipient Name: Tomahawk I LLC

Shipment Details

Weight: 2.0oz

Destination Delivery Address

City, State ZIP Code: DALLAS, TX 75219-9999

Recipient Signature

Signature of Recipient:

Maillow 33(13 he hK

PH 1535

Address of Recipient:

210 mB6x

Note: Scanned image may reflect a different destination address due to Intended Recipient's delivery instructions on file.

Thank you for selecting the United States Postal Service® for your mailing needs. If you require additional assistance, please contact your local Post Office™ or a Postal representative at 1-800-222-1811.

Sincerely, United States Postal Service® 475 L'Enfant Plaza SW Washington, D.C. 20260-0004

Information in this section provided by Covius Document Services, LLC.



Dear Covius Document Services:

The following is in response to your request for proof of delivery on your item with the tracking number: 9314 8699 0430 0118 5930 92.

Item Details

Status: Delivered, Individual Picked Up at Post Office

Status Date / Time: March 21, 2024, 10:28 a.m. Location: ROSWELL, NM 88201

Postal Product: First-Class Mail[®]
Extra Services: Certified Mail[™]

Return Receipt Electronic

Recipient Name: PENASCO PETROLEUM LLC

Shipment Details

Weight: 2.0oz

Recipient Signature

Signature of Recipient:

Address of Recipient:

Note: Scanned image may reflect a different destination address due to Intended Recipient's delivery instructions on file.

Thank you for selecting the United States Postal Service® for your mailing needs. If you require additional assistance, please contact your local Post Office™ or a Postal representative at 1-800-222-1811.

Sincerely, United States Postal Service® 475 L'Enfant Plaza SW Washington, D.C. 20260-0004

Information in this section provided by Covius Document Services, LLC.



March 19, 2024

Dear Covius Document Services:

The following is in response to your request for proof of delivery on your item with the tracking number: 9314 8699 0430 0118 5930 85.

Item Details

Status: Delivered to Agent for Final Delivery

Status Date / Time: March 18, 2024, 11:53 a.m.
Location: ROCHESTER, MN 55904

Postal Product: First-Class Mail®
Extra Services: Certified Mail™

Return Receipt Electronic

Recipient Name: BRITT TROWBRIDGE

Shipment Details

Weight: 2.0oz

Recipient Signature

Signature of Recipient: (Authorized Agent)

Address of Recipient:

923

Note: Scanned image may reflect a different destination address due to Intended Recipient's delivery instructions on file.

Thank you for selecting the United States Postal Service® for your mailing needs. If you require additional assistance, please contact your local Post Office™ or a Postal representative at 1-800-222-1811.

Sincerely, United States Postal Service® 475 L'Enfant Plaza SW Washington, D.C. 20260-0004

Information in this section provided by Covius Document Services, LLC.



Dear Covius Document Services:

The following is in response to your request for proof of delivery on your item with the tracking number: 9314 8699 0430 0118 5930 78.

Item Details

Status: Delivered

Status Date / Time:March 21, 2024, 11:20 a.m.Location:ARTESIA, NM 88210Postal Product:First-Class Mail®Extra Services:Certified Mail™

Return Receipt Electronic

Recipient Name: JOHN W GATES LLC

Shipment Details

Weight: 2.0oz

Destination Delivery Address

Street Address: 706 W GRAND AVE

City, State ZIP Code: ARTESIA, NM 88210-1935

Recipient Signature

Signature of Recipient:

MARGARET J. GLORES

Address of Recipient:

MADIANET T CLEES

Note: Scanned image may reflect a different destination address due to Intended Recipient's delivery instructions on file.

Thank you for selecting the United States Postal Service® for your mailing needs. If you require additional assistance, please contact your local Post Office™ or a Postal representative at 1-800-222-1811.

Sincerely, United States Postal Service® 475 L'Enfant Plaza SW Washington, D.C. 20260-0004

Information in this section provided by Covius Document Services, LLC.



March 20, 2024

Dear Covius Document Services:

The following is in response to your request for proof of delivery on your item with the tracking number: 9314 8699 0430 0118 5930 61.

Item Details

Status: Delivered, Individual Picked Up at Post Office

Status Date / Time: March 19, 2024, 02:32 p.m.

Location:STORY, WY 82842Postal Product:First-Class Mail®Extra Services:Certified Mail™

Return Receipt Electronic

Recipient Name: ANN T TOLLEFSON REV LVG TRUST DTD JUNE 7 2006

ΑN

Shipment Details

Weight: 2.0oz

Destination Delivery Address

Street Address: PO BOX 639

City, State ZIP Code: STORY, WY 82842-0639

Recipient Signature

Signature of Recipient:

PO BOX 639

Address of Recipient:

STORY, WY 82842-0639

Note: Scanned image may reflect a different destination address due to Intended Recipient's delivery instructions on file.

Thank you for selecting the United States Postal Service® for your mailing needs. If you require additional assistance, please contact your local Post Office™ or a Postal representative at 1-800-222-1811.

Sincerely, United States Postal Service® 475 L'Enfant Plaza SW Washington, D.C. 20260-0004

Information in this section provided by Covius Document Services, LLC.



Dear Covius Document Services:

The following is in response to your request for proof of delivery on your item with the tracking number: 9314 8699 0430 0118 5930 54.

Item Details

Status: Delivered, Individual Picked Up at Postal Facility

Status Date / Time: March 18, 2024, 08:47 a.m.

Location:DENVER, CO 80225Postal Product:First-Class Mail®Extra Services:Certified Mail™

Return Receipt Electronic

Recipient Name: ONRR ROYALTY MANAGEMENT PROGRAM

Shipment Details

Weight: 2.0oz

Destination Delivery Address


Street Address: PO BOX 25627

City, State ZIP Code: DENVER, CO 80225-0627

Recipient Signature

Signature of Recipient:

Address of Recipient:



Note: Scanned image may reflect a different destination address due to Intended Recipient's delivery instructions on file.

Thank you for selecting the United States Postal Service® for your mailing needs. If you require additional assistance, please contact your local Post Office™ or a Postal representative at 1-800-222-1811.

Sincerely, United States Postal Service® 475 L'Enfant Plaza SW Washington, D.C. 20260-0004

Information in this section provided by Covius Document Services, LLC.



March 19, 2024

Dear Covius Document Services:

The following is in response to your request for proof of delivery on your item with the tracking number: 9314 8699 0430 0118 5930 47.

Item Details

Status: Delivered, Individual Picked Up at Postal Facility

Status Date / Time: March 18, 2024, 12:03 p.m.
Location: SANTA FE, NM 87501

Postal Product: First-Class Mail®
Extra Services: Certified Mail™

Return Receipt Electronic

Recipient Name: STATE OF NEW MEXICO COMMISSION OF PUBLIC

LANDS

Shipment Details

Weight: 2.0oz

Recipient Signature

Signature of Recipient:

Address of Recipient:

Note: Scanned image may reflect a different destination address due to Intended Recipient's delivery instructions on file.

Thank you for selecting the United States Postal Service® for your mailing needs. If you require additional assistance, please contact your local Post Office™ or a Postal representative at 1-800-222-1811.

Sincerely, United States Postal Service® 475 L'Enfant Plaza SW Washington, D.C. 20260-0004

Information in this section provided by Covius Document Services, LLC.



March 20, 2024

Dear Covius Document Services:

The following is in response to your request for proof of delivery on your item with the tracking number: 9314 8699 0430 0118 5930 23.

Item Details

Status: Delivered, Individual Picked Up at Postal Facility

Status Date / Time: March 19, 2024, 12:27 p.m.

Location: MIDLAND, TX 79702 **Postal Product:** First-Class Mail®

Extra Services: Certified MailTM

Return Receipt Electronic

Recipient Name: REDFERN ENTERPRISES INC

Shipment Details

Weight: 2.0oz

Destination Delivery Address

Street Address: PO BOX 2127

City, State ZIP Code: MIDLAND, TX 79702-2127

Recipient Signature

Signature of Recipient:

Address of Recipient:

Maria Para Maria Para

Note: Scanned image may reflect a different destination address due to Intended Recipient's delivery instructions on file.

Thank you for selecting the United States Postal Service® for your mailing needs. If you require additional assistance, please contact your local Post Office™ or a Postal representative at 1-800-222-1811.

Sincerely, United States Postal Service® 475 L'Enfant Plaza SW Washington, D.C. 20260-0004

Information in this section provided by Covius Document Services, LLC.



March 19, 2024

Dear Covius Document Services:

The following is in response to your request for proof of delivery on your item with the tracking number: 9314 8699 0430 0118 5930 16.

Item Details

Status:Delivered, Left with IndividualStatus Date / Time:March 18, 2024, 02:12 p.m.Location:FORT WORTH, TX 76102

Postal Product: First-Class Mail®
Extra Services: Certified Mail™

Return Receipt Electronic

Recipient Name: JAVELINA PARTNERS

Shipment Details

Weight: 2.0oz

Destination Delivery Address

Street Address: 616 TEXAS ST

City, State ZIP Code: FORT WORTH, TX 76102-4612

Recipient Signature

Signature of Recipient:

Address of Recipient:

Note: Scanned image may reflect a different destination address due to Intended Recipient's delivery instructions on file.

Thank you for selecting the United States Postal Service® for your mailing needs. If you require additional assistance, please contact your local Post Office™ or a Postal representative at 1-800-222-1811.

Sincerely, United States Postal Service® 475 L'Enfant Plaza SW Washington, D.C. 20260-0004

Information in this section provided by Covius Document Services, LLC.



March 20, 2024

Dear Covius Document Services:

The following is in response to your request for proof of delivery on your item with the tracking number: 9314 8699 0430 0118 5929 96.

Item Details

Status: Delivered, Individual Picked Up at Postal Facility

Status Date / Time: March 19, 2024, 09:16 a.m. Location: RICHMOND, TX 77469

Postal Product: First-Class Mail®
Extra Services: Certified Mail™

Return Receipt Electronic

Recipient Name: SIEB RESOURCES


Shipment Details

Weight: 2.0oz

Recipient Signature

Signature of Recipient:

Address of Recipient:



Note: Scanned image may reflect a different destination address due to Intended Recipient's delivery instructions on file.

Thank you for selecting the United States Postal Service® for your mailing needs. If you require additional assistance, please contact your local Post Office™ or a Postal representative at 1-800-222-1811.

Sincerely, United States Postal Service® 475 L'Enfant Plaza SW Washington, D.C. 20260-0004

Information in this section provided by Covius Document Services, LLC.



Dear Covius Document Services:

The following is in response to your request for proof of delivery on your item with the tracking number: 9314 8699 0430 0118 5929 89.

Item Details

Status: Delivered, PO Box

Status Date / Time: March 18, 2024, 09:16 a.m. **Location:** FORT WORTH, TX 76121

Postal Product: First-Class Mail®
Extra Services: Certified Mail™

Return Receipt Electronic

Recipient Name: DAVOIL INC

Shipment Details

Weight: 2.0oz

Destination Delivery Address


Street Address: PO BOX 122269

City, State ZIP Code: FORT WORTH, TX 76121-2269

Recipient Signature

Signature of Recipient:

Address of Recipient:



Note: Scanned image may reflect a different destination address due to Intended Recipient's delivery instructions on file.

Thank you for selecting the United States Postal Service® for your mailing needs. If you require additional assistance, please contact your local Post Office™ or a Postal representative at 1-800-222-1811.

Sincerely, United States Postal Service® 475 L'Enfant Plaza SW Washington, D.C. 20260-0004

Information in this section provided by Covius Document Services, LLC.



March 19, 2024

Dear Covius Document Services:

The following is in response to your request for proof of delivery on your item with the tracking number: 9314 8699 0430 0118 5929 72.

Item Details

Status:Delivered, Left with IndividualStatus Date / Time:March 18, 2024, 02:12 p.m.Location:FORT WORTH, TX 76102

Postal Product: First-Class Mail®
Extra Services: Certified Mail™

Return Receipt Electronic

Recipient Name: ZORRO PARTNERS LTD

Shipment Details

Weight: 2.0oz

Destination Delivery Address

Street Address: 616 TEXAS ST

City, State ZIP Code: FORT WORTH, TX 76102-4612

Recipient Signature

Signature of Recipient:

Address of Recipient:

Note: Scanned image may reflect a different destination address due to Intended Recipient's delivery instructions on file.

Thank you for selecting the United States Postal Service® for your mailing needs. If you require additional assistance, please contact your local Post Office™ or a Postal representative at 1-800-222-1811.

Sincerely, United States Postal Service® 475 L'Enfant Plaza SW Washington, D.C. 20260-0004

Information in this section provided by Covius Document Services, LLC.



March 20, 2024

Dear Covius Document Services:

The following is in response to your request for proof of delivery on your item with the tracking number: **9314 8699 0430 0118 5929 65**.

Item Details

Status: Delivered, Individual Picked Up at Postal Facility

Status Date / Time: March 19, 2024, 11:16 a.m.

Location:MIDLAND, TX 79702Postal Product:First-Class Mail®Extra Services:Certified Mail™

Return Receipt Electronic

Recipient Name: GW HOLDINGS INC GREAT WESTERN DRILLING LTD

DBA G

Shipment Details

Weight: 2.0oz

Destination Delivery Address

Street Address: PO BOX 1659

City, State ZIP Code: MIDLAND, TX 79702-1659

Recipient Signature

Signature of Recipient:

Address of Recipient:



Note: Scanned image may reflect a different destination address due to Intended Recipient's delivery instructions on file.

Thank you for selecting the United States Postal Service® for your mailing needs. If you require additional assistance, please contact your local Post Office™ or a Postal representative at 1-800-222-1811.

Sincerely, United States Postal Service® 475 L'Enfant Plaza SW Washington, D.C. 20260-0004

Information in this section provided by Covius Document Services, LLC.



March 21, 2024

Dear Covius Document Services:

The following is in response to your request for proof of delivery on your item with the tracking number: 9314 8699 0430 0118 5929 58.

Item Details

Status: Delivered, Individual Picked Up at Post Office

Status Date / Time: March 20, 2024, 10:45 a.m.

Location:TULSA, OK 74103Postal Product:First-Class Mail®Extra Services:Certified Mail™

Return Receipt Electronic

Recipient Name: CLAREMONT CORPORATION

Shipment Details

Weight: 2.0oz

Recipient Signature

Signature of Recipient:

PO BOX 3226

W. Mills

Address of Recipient:

TULSA, OK 74101-3226

Note: Scanned image may reflect a different destination address due to Intended Recipient's delivery instructions on file.

Thank you for selecting the United States Postal Service® for your mailing needs. If you require additional assistance, please contact your local Post Office™ or a Postal representative at 1-800-222-1811.

Sincerely, United States Postal Service® 475 L'Enfant Plaza SW Washington, D.C. 20260-0004

Information in this section provided by Covius Document Services, LLC.



PO Box 631667 Cincinnati, OH 45263-1667

PROOF OF PUBLICATION

Lesley Forrest Abadie Schill P.C. 555 Rivergate # B 4-180 Durango CO 81301-7485

STATE OF WISCONSIN, COUNTY OF BROWN

The Carlsbad Current Argus, a newspaper published in the city of Carlsbad, Eddy County, State of New Mexico, and personal knowledge of the facts herein state and that the notice hereto annexed was Published in said newspapers in the issue:

03/17/2024

and that the fees charged are legal. Sworn to and subscribed before on 03/17/2024

Legal Clerk

Notary, State of WI, County of Brown

My commission expires

Publication Cost:

\$157.32

Order No:

9961977

of Copies:

Customer No:

1360500

0

PO #:

CASE No. 24283

THIS IS NOT AN INVOICE!

Please do not use this form for payment remittance.

KATHLEEN ALLEN Notary Public State of Wisconsin

C-3

Page 1 of 2

CASE No. 24283: Notice -to all parties and persons having any right, title, interest or claim in this case, including owners of working interest, overriding royalty interest, and record title, among others, whether such parties or persons are listed herein or not, as well as notice to all known and and unknown heirs, devisees, assigns and successors of such affected parties and persons, which based on reasonable diligence include CLARE-MONT CORPORATION; GW HOLDINGS INC; GREAT WESTERN DRILLING LTD DBA GREAT WESTERN DRILLING LTD DBA GREAT WESTERN DRILLING COMPANY; ZORRO PARTNERS, LTD; DAVOIL, INC.; SIEB RESOURCES, SABINAL ENERGY, LLC; DBA SABINAL ENERGY, LLC; DBA SABINAL ENERGY OPERATING, LLC; JAVELINA PARTNERS; INC.; ANN T TOLLEFSON REV LVG TRUST DTD JUNE 7 2006 ANN TOLLEFSON TRUSTEE; JOHN W. GATES LLC; BRITT TROWBRIDGE; TOMAHAWK I, LLC; PATRICIA BOYLE YOUNG; NORBERT M. MCCAW; BETH TROWBRIDGE; TOMAHAWK I, LLC; PATRICIA BOYLE YOUNG; NORBERT M. MCCAW; BETH TROWBRIDGE; ROLLAR MANNESTEINMANN JOINT TENANTS; ESTATE OF GWENDOLYN NE STATE OF HAZEL W. STATE ETT OF GWENDOLTION, LNC., C/OCIMAREX ENERGY CO.; ESTATE OF HAZEL W. STATE OF HAZEL W. S

tion Division, hereby gives notice that the Division Examiner will conduct a public hearing at 8:15 a.m. on April 4, 2024, in Pecos Hall at the Wendall Chino Building, 1st Floor, 1220 South St. Francis Drive, Santa Fe, New Mexico 87505. You can attend the hearing in person, or you can attend virtually through remote online access. For information about attending by remote access attending by remote access and reviewing the status of the case, you can visit the Division's website at: https://www.emrd.nm.gov/ocd/hearing-info/ or call (505)
476-3441. Devon Energy Production Company, L.P., at 333 W. Sheridan Ave, Oklahoma City, OK 73102, seeks an order from the Division pooling all uncommitted mineral interests in the Wolfcampformation, designated as an oil pool, underlying a non-standard 1,920-acre, more or less, spacing and proration unit comprised of Lots 9 through 16 and the \$/2 (aka Units I through P) of Sections 1, 2 and 3, Township 21 South, Range 27 East, NMPM, Eddy County, New Mexico, Sections 1, 2, and 3 are irregular sections containing correction lots. The proposed wells to be dedicated to the horizontal spacing unit are the Burton Flat 3-1 Fed State Com 623H Well, an oil well, to be horizontally drilled from a surface location in Lot 13 of Section 3 to a bottom hole location in the NW/4 SW/4 (Unit L) of Section 3 to a bottom hole location in the NW/4 SW/4 (Unit L) of Section 3 to a bottom hole location in the NW/4 SW/4 (Unit L) of Section 3 to a bottom hole location in the SW/4 SW/4 (Unit M) of Section 1; the Burton Flat 3-1 Fed State Com 626H Well, an oil well, to be horizontally drilled from a surface location in the NW/4 SW/4 (Unit M) of Section 1; the Burton Flat 3-1 Fed State Com 626H Well, an oil well, to be horizontally drilled from a surface location in the SW/4 SW/4 (Unit M) of Section 1; the Burton Flat 3-1 Fed State Com 626H Well, an oil well, to be horizontally drilled from a surface location in the SW/4 SW/4 (Unit M) of Section 1; the Burton Flat 3-1 Fed State Com 826H Well, an oil well, to be horizontally drilled from a surface location in the SW/4 SW/4 (Unit M) of Section 1; the Burton Flat 3-1 Fed State Com 826H Well, an oil well, to be horizontally drilled from a surface location in the SW/4 SW/4 (Unit M) of Section 1; the Burton Flat 3-1 Fed State Com 826H Well, an oil well, to be horizontally drilled from a surface location in the SW/4 SW/4 (Unit M) of Secti