

Before the Oil Conservation Division Examiner Hearing August 8th, 2024

**Compulsory Pooling** 

Case No. 24661: Foxtail State Com 701H

**Foxtail State Com 801H** 

#### STATE OF NEW MEXICO ENERGY, MINERALS AND NATURAL RESOURCES DEPARTMENT OIL CONSERVATION DIVISION

APPLICATION OF FRANKLIN MOUNTAIN ENERGY 3, LLC FOR COMPULSORY POOLING, LEA COUNTY, NEW MEXICO.

**CASE NO. 24661** 

#### **TABLE OF CONTENTS**

Exhibit A: Compulsory Pooling Checklist

Exhibit A-1: Application

Exhibit A-2: Self-Affirmed Statement of Don Johnson, Land Professional

- Exhibit A-3: C-102s
- Exhibit A-4: Lease Tract Map
- Exhibit A-5: Unit recapitulation/Parties to be Pooled
- Exhibit A-6: Sample Well Proposal/AFEs
- Exhibit A-7: Summary of Contacts

Exhibit B: Self-Affirmed Statement of Ben Metz, Geologist

- Exhibit B-1: Locator Map
- Exhibit B-2: Wellbore Schematic
- Exhibit B-3: Wolfcamp A Structure Map
- Exhibit B-4: Wolfcamp A Cross-Section Reference Map
- Exhibit B-5: Wolfcamp A Stratigraphic Cross-Section
- Exhibit B-6: Wolfcamp A Isopach Map
- Exhibit B-7: Wolfcamp B Structure Map
- Exhibit B-8: Wolfcamp B Cross-Section Reference Map
- Exhibit B-9: Wolfcamp B Stratigraphic Cross-Section
- Exhibit B-10: Wolfcamp B Isopach Map

Exhibit C: Self-Affirmed Statement of Deana M. Bennett

- Exhibit C-1: Sample Notice Letter
- Exhibit C-2: Mailing List of Interested Parties
- Exhibit C-3: Certified Mailing Tracking List
- Exhibit C-4: Affidavit of Publication

#### COMPULSORY POOLING APPLICATION CHECKLIST

#### ALL INFORMATION IN THE APPLICATION MUST BE SUPPORTED BY SIGNED AFFIDAVITS

Case: 24661	APPLICANT'S RESPONSE
Date	August 8, 2024
Applicant	Franklin Mountain Energy 3, LLC
Designated Operator & OGRID (affiliation if applicable)	Franklin Mountain Energy 3, LLC OGRID No. 331595
Applicant's Counsel:	Modrall, Sperling, Roehl, Harris, & Sisk, P.A.
Case Title:	Application of Franklin Mountain Energy 3, LLC for Compulsory Pooling, Lea County, New Mexico.
Entries of Appearance/Intervenors:	None.
Well Family	Foxtail State Com
Formation/Pool	
Formation Name(s) or Vertical Extent:	Wolfcamp
Primary Product (Oil or Gas):	Oil
Pooling this vertical extent:	Wolfcamp
Pool Name and Pool Code (Only if NSP is requested):	N/A
Well Location Setback Rules (Only if NSP is Requested):	N/A
Spacing Unit	
Type (Horizontal/Vertical)	Horizonal
Size (Acres)	319.61-acres
Building Blocks:	40-acres
Orientation:	North/South
Description: TRS/County	W/2 W/2 of Section 32, Township 18 South, Range 35 East, and Lot 4, SW/4 NW/4, and the W/2 SW/4 of irregular Section 5 (W/2 W/2 equivalent), Township 19 South, Range 35 East, N.M.P.M., Lea County, New Mexico
Standard Horizontal Well Spacing Unit (Y/N), If No, describe and is approval of non-standard unit requested in this application?	Yes.
Other Situations	
Depth Severance: Y/N. If yes, description	N/A
Proximity Tracts: If yes, description	N/A
Proximity Defining Well: if yes, description	N/A
Applicant's Ownership in Each Tract	Exhibit A-4
Well(s)  Name & API (if assigned), surface and bottom hole location, footages, completion target, orientation, completion status (standard or non-standard)	Add wells as needed

Franklin Mountain Energy 3, LLC Case No. 24661 Exhibit A

Geology Released to Imaging: 8/2/2024 3:21:26 PM

Received by OCD. 8/1/2024 3.0/.3/ FM	ruge 3 of
Summary (including special considerations)	Exhibit B
Spacing Unit Schematic	Exhibit B-1
Gunbarrel/Lateral Trajectory Schematic	Exhibit B-2
Well Orientation (with rationale)	Exhibit B-2
Target Formation	Tab B
HSU Cross Section	Exhibits B-5; B-9
Depth Severance Discussion	N/A
Forms, Figures and Tables	
C-102	Exhibit A-3
Tracts	Exhibit A-4
Summary of Interests, Unit Recapitulation (Tracts)	Exhibit A-5
General Location Map (including basin)	Exhibit B-1
Well Bore Location Map	Exhibit B-2
Structure Contour Map - Subsea Depth	Exhibits B-3; B-7
Cross Section Location Map (including wells)	Exhibits B-4; B-8
Cross Section (including Landing Zone)	Exhibits B-5; B-9
Additional Information	
Special Provisions/Stipulations	
CERTIFICATION: I hereby certify that the information pro	vided in this checklist is complete and accurate.
Printed Name (Attorney or Party Representative):	Deana M. Bennett
Signed Name (Attorney or Party Representative):	/s/ Deana M. Bennett
Date:	8/1/2024

### STATE OF NEW MEXICO ENERGY, MINERALS AND NATURAL RESOURCES DEPARTMENT OIL CONSERVATION DIVISION

APPLICATION OF FRANKLIN MOUNTAIN ENERGY 3, LLC FOR COMPULSORY POOLING, LEA COUNTY, NEW MEXICO.

	CASE N	IO.
--	--------	-----

#### **APPLICATION**

Franklin Mountain Energy 3, LLC ("Franklin"), OGRID Number 331595, through its undersigned attorneys, hereby files this application with the Oil Conservation Division ("Division") pursuant to the provisions of NMSA 1978, § 70-2-17, for an order pooling all uncommitted mineral interests within a 319.61-acre, more or less, Wolfcamp horizontal spacing unit comprised of the W/2 W/2 of Section 32, Township 18 South, Range 35 East, and Lot 4, SW/4 NW/4, and the W/2 SW/4 of irregular Section 5 (W/2 W/2 equivalent), Township 19 South, Range 35 East, N.M.P.M., Lea County, New Mexico. In support of this application, Franklin states as follows:

- 1. Franklin has an interest in the subject lands and has a right to drill and operate a well thereon.
- 2. Franklin seeks to dedicate the spacing unit to the **Foxtail State Com 701H** and **Foxtail State Com 801H** wells to be horizontally drilled with a proposed first take point in the SW/4 SW/4 (Unit M) of Section 5 and a proposed last take point in the NW/4 NW/4 (Unit D) of Section 32.
  - 3. The producing area for the wells is expected to be orthodox.
- 4. Franklin sought, but has been unable to obtain, a voluntary agreement from all interest owners in the Wolfcamp formation underlying the proposed spacing unit to participate in the drilling of the wells or to otherwise commit their interests to the wells.

Franklin Mountain Energy 3, LLC Case No. 24661 Exhibit A-1 5. The pooling of all interests in the Wolfcamp formation underlying the proposed

unit will prevent the drilling of unnecessary wells, prevent waste and protect correlative rights.

WHEREFORE, Franklin requests this application be set for hearing before an Examiner of

the Oil Conservation Division on July 11, 2024 and after notice and hearing as required by law,

the Division enter its order:

A. Pooling all uncommitted interests in the Wolfcamp formation underlying a

horizontal spacing unit within the W/2 W/2 of Section 32, Township 18 South, Range 35 East, and

Lot 4, SW/4 NW/4, and the W/2 SW/4 of irregular Section 5 (W/2 W/2 equivalent), Township 19

South, Range 35 East, N.M.P.M., Lea County, New Mexico;

B. Designating Franklin as operator of this unit and the wells to be drilled thereon;

C. Authorizing Franklin to recover its costs of drilling, equipping and completing the

wells;

D. Approving actual operating charges and costs charged for supervision, together

with a provision adjusting the rates pursuant to the COPAS accounting procedure; and

E. Setting a 200% charge for the risk involved in drilling and completing the wells in

the event a working interest owner elects not to participate in the wells.

Respectfully submitted,

MODRALL, SPERLING, ROEHL, HARRIS

& SISK, P.A.

By:/s/ Deana M. Bennett

Earl E. DeBrine, Jr.

Deana M. Bennett

Yarithza Peña

Post Office Box 2168

500 Fourth Street NW, Suite 1000

Albuquerque, New Mexico 87103-2168

Telephone: 505.848.1800

edebrine@modrall.com deana.bennett@modrall.com yarithza.pena@modrall.com Attorneys for Franklin Mountain Energy 3, LLC CASE NO. \_\_\_\_\_\_: Application of Franklin Mountain Energy 3, LLC for compulsory pooling, Lea County, New Mexico. Applicant seeks an order from the Division pooling all uncommitted mineral interests within a 319.61-acre, more or less, Wolfcamp horizontal spacing unit comprised of the W/2 W/2 of Section 32, Township 18 South, Range 35 East, and Lot 4, SW/4 NW/4, and the W/2 SW/4 of irregular Section 5 (W/2 W/2 equivalent), Township 19 South, Range 35 East, N.M.P.M., Lea County, New Mexico. This spacing unit will be dedicated to the Foxtail State Com 701H and Foxtail State Com 801H wells to be horizontally drilled with a proposed first take point in the SW/4 SW/4 (Unit M) of Section 5 and a proposed last take point in the NW/4 NW/4 (Unit D) of Section 32. The producing area for the wells is expected to be orthodox. Also to be considered will be the cost of drilling and completing said wells, the allocation of these costs as well as the actual operating costs and charges for supervision, designation of Franklin Mountain Energy 3, LLC as operator of the wells, and a 200% charge for risk involved in drilling said wells. Said area is located approximately 17 miles west of Hobbs, New Mexico.

#### STATE OF NEW MEXICO ENERGY, MINERALS AND NATURAL RESOURCES DEPARTMENT OIL CONSERVATION DIVISION

APPLICATION OF FRANKLIN MOUNTAIN ENERGY 3, LLC FOR COMPULSORY POOLING, LEA COUNTY, NEW MEXICO.

**CASE NO. 24661** 

#### SELF-AFFIRMED STATEMENT OF DON JOHNSON

Don Johnson hereby states and declares as follows:

- 1. I am over the age of 18, I am a landman for Franklin Mountain Energy 3, LLC ("Franklin"), and I have personal knowledge of the matters stated herein. I have previously testified before the Oil Conservation Division ("Division") and my credentials as an expert petroleum landman were accepted by the Division as a matter of record.
- 2. My area of responsibility at Franklin includes the area of Lea County in New Mexico.
- 3. I am familiar with the application filed by Franklin in this case, which is attached as **Exhibit A-1**.
  - 4. I am familiar with the status of the lands that are subject to the application.
- 5. I submit the following information pursuant to NMAC 19.15.4.12.A(1) in support of the above referenced compulsory pooling application.
- 6. The purpose of the application is to force pool all uncommitted interests into the horizontal spacing unit described below, and in the wells to be drilled in the unit.
- 7. In this case, Franklin seeks an order from the Division pooling all uncommitted mineral interests within a 319.61-acre, more or less, Wolfcamp horizontal spacing unit comprised of the W/2 W/2 of Section 32, Township 18 South, Range 35 East, and Lot 4, SW/4 NW/4, and

Franklin Mountain Energy 3, LLC Case No. 24661 Exhibit A-2 the W/2 SW/4 of irregular Section 5 (W/2 W/2 equivalent), Township 19 South, Range 35 East, N.M.P.M., Lea County, New Mexico.

- 8. This spacing unit will be dedicated to the **Foxtail State Com 701H** and **Foxtail State Com 801H** wells to be horizontally drilled with a proposed first take point in the SW/4 SW/4 (Unit M) of Section 5 and a proposed last take point in the NW/4 NW/4 (Unit D) of Section 32.
  - 9. The producing areas for the wells are expected to be orthodox.
  - 10. Attached as **Exhibit A-3** are the proposed C-102s for the wells.
- 11. The C-102s identify the proposed surface hole locations and bottom hole locations, and the first take points. The C-102s also identify the pool and pool code.
  - 12. The wells will develop the Scharb; Wolfcamp Pool, (Code 55640).
  - 13. The Scharb; Wolfcamp Pool is an oil pool with 40-acre building blocks.
  - 14. The pools are governed by the state-wide horizontal well rules.
  - 15. There are no depth severances within the proposed spacing unit.
- 16. **Exhibit A-4** includes a lease tract map outlining the unit being pooled. Exhibit A-4 also includes the parties being pooled, the nature, and the percent of their interests.
- 17. **Exhibit A-5** is a unit recapitulation with a list of the parties to be pooled highlighted in yellow.
- 18. **Exhibit A-6** contains a sample well proposal letter and Authorizations for Expenditure ("AFEs") sent to all working interest owners. The estimated cost of the wells set forth in the AFEs are fair and reasonable and comparable to the costs of other wells of similar depths and length drilled in this area of New Mexico.
- 19. Franklin requests overhead and administrative rates of \$9,000.00/month for drilling a well and \$900.00/month for a producing well. These rates are fair, and comparable to the rates

charged by other operators for wells of this type in this area of Southeastern, New Mexico. Franklin requests that these rates be adjusted periodically as provided in the COPAS Accounting Procedure.

- 20. Franklin requests the maximum cost plus 200% risk charge be assessed against nonconsenting working interest owners.
- 21. I have conducted a diligent search of the public records in the county where the wells are located, and conducted phone directory and computer searches to locate contact information for parties entitled to notification, and mailed the working interest owners well proposals, including an Authorization for Expenditure.
- 22. In my opinion, Franklin has made a good faith effort to obtain voluntary joinder of the working interest owners in the proposed wells as demonstrated by the chronology of contact in **Exhibit A-7**.
  - 23. Franklin requests that it be designated operator of the wells.
  - 24. The parties Franklin is seeking to pool were notified of this hearing.
- 25. Franklin seeks to pool overriding royalty interest owners, and they were also provided notice of this hearing.
- 26. No opposition is expected because the interest owners being pooled have been contacted regarding the proposed wells, but have failed or refused to voluntarily commit their interests in the wells.
- 27. In my opinion, the granting of this application is in the interests of conservation and the prevention of waste.
- 28. The exhibits to my self-affirmed statement were prepared by me, or compiled from company business records, or were prepared at my direction or supervision.

29. I attest under penalty of perjury the laws of the State of New Mexico that the information provided herein is correct and complete to the best of my knowledge and belief and I will adopt this testimony at the hearing in this matter.

[Signature Page Follows]

Received by OCD: 8/1/2024 5:07:57 PM

8-1-2024

Date

Don Johnson

# Received by OCD: 8/1/2024 5:07:57 PM

<u>District I</u> 1625 N. French Dr., Hobbs, NM 88240 Phone: (575) 393-6161 Fax: (575) 393-0720

<u>District II</u> 811 S. First St., Artesia, NM 88210 Phone: (575) 748-1283 Fax: (575) 748-9720 District III 1000 Rio Brazos Road, Aztec, NM 87410 Phone: (505) 334-6178 Fax: (505) 334-6170

District IV 1220 S. St. Francis Dr., Santa Fe, NM 87505 Phone: (505) 476-3460 Fax: (505) 476-3462

State of New Mexico

Energy, Minerals & Natural Resources Department OIL CONSERVATION DIVISION 1220 South St. Francis Dr.

Santa Fe, NM 87505

Form C-102 Revised August 1, 2011 Submit one copy to appropriate District Office

Franklin Mountain Energy 3, LLC

Case No. 24661 Exhibit A-3

■ AMENDED REPORT

#### WELL LOCATION AND ACREAGE DEDICATION PLAT


<sup>1</sup> API Number		<sup>2</sup> Pool Code <sup>3</sup> Pool Name 55640 SCHARB; WOLFCAMI		2
<sup>4</sup> Property Code		<sup>5</sup> Pr FOXTA	<sup>6</sup> Well Number 701H	
<sup>7</sup> OGRID No. 331595		<sup>8</sup> 0 <sub>I</sub> Franklin mou	<sup>9</sup> Elevation 3862.3'	

#### 10 Surface Location

١	UL or lot no.	Section	Township	Range	Lot Idn	Feet from the	North/South line	Feet from the	East/West line	County
	N	5	19S	35E		71	SOUTH	1814	WEST	LEA


#### <sup>11</sup> Bottom Hole Location If Different From Surface

UL or lot no. D	Section 32	Township 18S	Range 35E	Lot Idn	Feet from the 100	North/South line NORTH	Feet from the 360	East/West line WEST	County LEA
12 Dedicated Acre 319.61	12 Dedicated Acres 13 Joint or Infill 319.61		14 Conso	olidation Code	<sup>15</sup> Order No.				



- = SURFACE HOLE LOCATION
- = BOTTOM HOLE LOCATION
- = SECTION CORNER LOCATED
- RE-ESTABLISHED. (Not Set on Ground.)
  - DRILLING SPACING UNIT





Certificate Number:

Released to Imaging: 8/2/2024 3:21:26 PM

Received by OCD: 8/1/2024 5:07:57 PM

District I 1625 N. French Dr., Hobbs, NM 88240 Phone: (575) 393-6161 Fax: (575) 393-0720 District II 811 S. First St., Artesia, NM 88210 Phone: (575) 748-1283 Fax: (575) 748-9720

District III 1000 Rio Brazos Road, Aztec, NM 87410 Phone: (505) 334-6178 Fax: (505) 334-6170

District IV 1220 S. St. Francis Dr., Santa Fe, NM 87505 Phone: (505) 476-3460 Fax: (505) 476-3462

#### State of New Mexico Energy, Minerals & Natural Resources Department OIL CONSERVATION DIVISION 1220 South St. Francis Dr. Santa Fe, NM 87505

Form C-102 Revised August 1, 2011 Submit one copy to appropriate District Office

AMENDED REPORT

#### WELL LOCATION AND ACREAGE DEDICATION PLAT


<sup>1</sup> API Number		<sup>2</sup> Pool Code <sup>3</sup> Pool Name 55640 SCHARB; WOLFCAMI		P
<sup>4</sup> Property Code		<sup>5</sup> Pr FOXTA	<sup>6</sup> Well Number 801H	
<sup>7</sup> OGRID No. 331595		<sup>8</sup> 0 <sub>F</sub> Franklin mou	<sup>9</sup> Elevation 3861.7'	

#### 10 Surface Location

UL or lot no.	Section	Township	Range	Lot Idn	Feet from the	North/South line	Feet from the	East/West line	County
N	5	19S	35E		71	SOUTH	1904	WEST	LEA

#### "Bottom Hole Location If Different From Surface

UL or lot no. D	Section 32	Township 18S	Range 35E	Lot Idn	Feet from the 100	North/South line NORTH	Feet from the 800	East/West line WEST	County LEA
12 Dedicated Acre 319.61	12 Dedicated Acres 319.61		14 Conso	lidation Code	15 Orde	r No.			



- = SURFACE HOLE LOCATION
- = BOTTOM HOLE LOCATION
- = SECTION CORNER LOCATED
- $\triangle$  = SECTION CORNER RE-ESTABLISHED. (Not Set on Ground.)
  - DRILLING SPACING UNIT



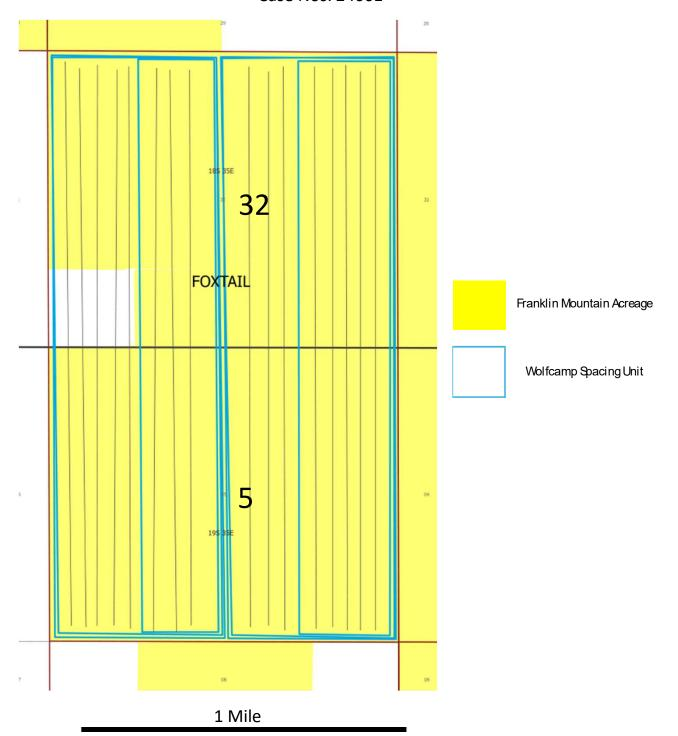


Certificate Number:

Released to Imaging: 8/2/2024 3:21:26 PM

#### **Development Overview**

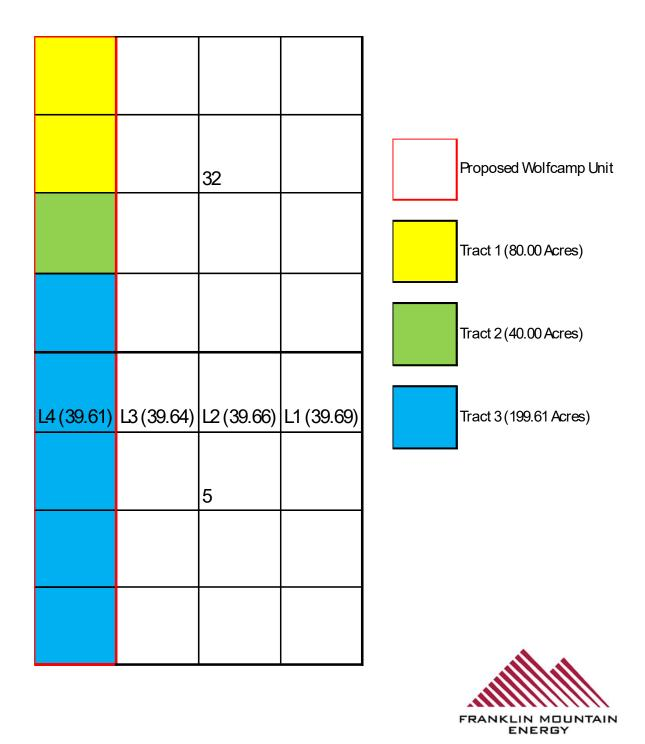
Case Nos. 24661



Franklin Mountain Energy 3, LLC Case No. 24661 Exhibit A-4



# Lease Tract Map Case No. 24661 W/2W/2 of Sections 32-T18S-35E & Section 5-T19S-R35E 319.61 Acres Foxtail State Com 701H Foxtail State Com 801H



# Summary of Interests Case No. 24661 W/2W/2 of Sections 32-T18S-35E & Section 5-T19S-R35E 319.61 Acres Foxtail State Com 701H Foxtail State Com 801H

Commited Working Inter	est
Franklin Mountain Energy 3, LLC	86.0998%
VPD, New Mexico, LLC	1.3849%
Uncommited Working Inte	rest
Oxy	12.5153%
Total:	100.00000%



# Unit Recapitulation Case No. 24661 W/2W/2 of Sections 32-T18S-35E & Section 5-T19S-R35E 319.61 Acres Foxtail State Com 701H Foxtail State Com 801H

		32	
L4 (39.61)	L3 (39.64)	L2 (39.66)	L1 (39.69)
		5	

Commited Working Intere	st
Franklin Mountain Energy 3, LLC	86.0998%
VPD, New Mexico, LLC	1.3849%
Uncommited Working Inter	est
Oxy	12.5153%
Total:	100.00000%

Tract	Lease	%
1	VB-1389	25.0305%
2	VB-1326	12.5153%
3	Ħ	62.4542%

Franklin Mountain Energy 3, LLC Case No. 24661 Exhibit A-5



Name	Interest Type
Occidental Permian Limited Partnership	MI/WI
T.H. McElvain Oil & Gas LLLP	WI
Thomaston, LLC	ORRI
Wing Resources VII, LLC	ORRI
Marathon Oil Permian, LLC	ORRI
Charles A. Stoddard	ORRI
SLVL, Ltd.	NPRI
	NPRI



Sent via USPS:9405536105536602368733

March 18, 2024

OXY USA Inc. 5 Greenway Plaza, Ste 110 Houston, TX 77046 Attn: Land Dept, Permian Basin

**RE:** Well Proposals

Township 18 South, Range 35 East

Section 32: W2W2

Township 19 South, Range 35 East Section 5: Lot 4(39.61), SWNW, W2SW

Lea County, New Mexico 319.61 acres, more or less

Dear Working Interest Owner:

Franklin Mountain Energy 3, LLC ("FME3"), as Operator, hereby proposes the drilling and completion of the following wells:

Well Name	Target Formation	Total Vertical Depth	Measured Depth	SHL	BHL	Total AFE	Order
Foxtail State Com 301H	1BS	9,437'	19,437'	Sec 08- T19S- R35E 50 FNL 1590 FWL	Sec 32- T18S- R35E 100 FNL 800 FWL	\$11,355,549.08	N/A
Foxtail State Com 501H	2BS	10,044'	20,044'	Sec 8- T19S- R35E 50 FNL 1530 FWL	Sec 32- T18S- R35E 100 FNL 360 FWL	\$11,355,549.08	N/A
Foxtail State Com 701H	WCA	10,793	20,793'	Sec 8- T19S- R35E 50 FNL 1560 FWL	Sec 32- T18S- R35E 100 FNL 360 FWL	\$11,650,592.43	N/A
Foxtail State Com 801H	WCB	11,392'	21,392'	Sec 8- T19S- R35E 50 FNL 1650 FWL	Sec 32- T18S- R35E 100 FNL 800 FWL	\$11,783,083.07	N/A

Franklin Mountain Energy 3, LLC Case No. 24661 Exhibit A-6



FME3 reserves the right to modify the locations and drilling plans described above in order to comply with any requirements from a governing regulatory agency or to address any topography, environmental and/or cultural concerns.

FME3 is proposing to drill and complete the aforementioned wells under the terms of a modified, wellbore specific 1989 AAPL form Operating Agreement with the following general provisions:

- 100/300% Non-Consenting Penalty
- \$9,000/\$900 Drilling and Producing Rate
- Franklin Mountain Energy 3, LLC designated as Operator

Should you be interested in participating under an Operating Agreement, with your working interest, FME3 will send you our proposed form.

Please indicate your election in the space provided on the following page, sign and return this letter, along with a signed copy of the enclosed AFE. If you do not wish to participate, FME3 proposes a term assignment or lease at the following terms:

The foregoing offer is non-binding in nature until a definitive agreement and/or conveyance documents are negotiated and agreed to by each party. FME3 is under no obligation to negotiate, lease or purchase your interest.

Please return your signed documents to Jon Rutledge at <u>jrutledge@fmellc.com</u> or to the address provided below at your earliest convenience.

FME3 looks forward to working with you or your company on this proposed development and encourages you to call with any questions pertaining to these plans. However, please be advised that, in the near term, FME3 will file an application for compulsory pooling to pool any uncommitted owners.

Should you have any questions, please do not hesitate to contact the undersigned at (303) 709-7007.

Respectfully,

Franklin Mountain Energy 3, LLC

Jon Rutledge Landman

44 Cook Street | Suite 1000 | Denver, CO 80206



Foxtall State Com 301H:
I/We hereby elect to participate in the <b>Foxtail State Com 301H</b> well.  I/We hereby elect <b>NOT</b> to participate in the <b>Foxtail State Com 301H</b> well.
Foxtail State Com 501H:
I/We hereby elect to participate in the <b>Foxtail State Com 501H</b> well.  I/We hereby elect <b>NOT</b> to participate in the <b>Foxtail State Com 501H</b> well.
Foxtail State Com 701H:
I/We hereby elect to participate in the <b>Foxtail State Com 701H</b> well.  I/We hereby elect <b>NOT</b> to participate in the <b>Foxtail State Com 701H</b> well.
Foxtail State Com 801H:
I/We hereby elect to participate in the Foxtail State Com 801H well.  I/We hereby elect NOT to participate in the Foxtail State Com 801H well.
Owner: OXY USA Inc.
By:
Printed Name:
Title:
Date:



Franklin Mountain Energy 3, LLC

44 Cook Street, Suite 1000 Denver, CO 80206 Phone: 720-414-7868 franklinmountainenergy.com

AUTHORITY FOR EXPENDITURE

Well Name: Foxtail State Com 701H

Location: Foxtail State Com 701H

SHL: Sec 8-T19S-R35E 50 FNL 1560 FWL

BHL: Sec 32-T18S-R35E 100 FNL 360 FWL

Operator: Franklin Mountain Energy 3, LLC

Drill and complete a 10,000' WCA well.

TVD 10,793', MD 20,793'.

 Well #:
 701H

 County/State:
 Lea Co., NM

 Date Prepared:
 12/13/2023

AFE #:

DCE231222

 Major
 Minor
 Description

 240
 5
 ADMINISTRATIVE OVERHEAD

Intangible Drilling Costs 
 Major
 Minor
 Description

 225
 5
 ADMINISTRATIVE OVERHEAD

 225
 10
 CASING CREW & EQPT

 225
 15
 CEMENTING INTERMEDIATE CASING

 225
 16
 CEMENTING PRODUCTION CASING
 unt \$4,500 \$50,000 \$40,000 \$80,000 225 CEMENTING SUFACE CASING \$36,000 COMMUNICATIONS
COMPLETION FLUIDS
CONSTRUCTION/LOCATION & ROAD
CONTRACT LABOR 225 225 225 225 225 225 \$21,000 \$6,000 \$45,000 \$55,000 \$15,000 30 34 40 45 DAMAGES DAYWORK CONTRACT \$585,000 DAYWORK CONTRACT
DRILLING - DIRECTIONAL
DRILLING - FOOTAGE
DRILLING BITS
ELECTRICAL POWER\GENERATION
ENGINEERING \$220,000 \$90,000 \$100,000 \$0 \$21,000 ENGINEERING
ENVIRONMENTAL SERVICES
EQUIPMENT RENTAL DOWNHOLE
EQUIPMENT RENTAL
FISHING TOOLS/SERVICES
HEALTH & SAFETY \$210,000 \$50,000 \$50,000 \$0,000 \$0,000 \$9,000 225 225 225 225 225 HOUSING AND SUPPORT SERVICES 100 \$19,000 INSURANCE \$1,900 INSPECTIONS LEGAL, TITLE SERVICES MATERIALS & SUPPLIES \$17,000 \$6,000 \$5,000 \$5,000 225 115 MISCELLANEOUS
MOUSE/RATHOLE/CONDUCT PIPE
MUD & CHEMICALS
OPENHOLE LOGGING
CASED HOLE LOGGING 225 225 225 225 225 125 \$31,000 130 140 141 \$190,000 \$0 \$20,000 CASED HOLE LOGGING
PERMITS, LICENSES, ETC
POWER FUEL & WATER HAULING
RIG MOVE & RACKING COSTS
RIG UP TEAR OUT & STANDBY
SITE RESTORATION
STAKING & SURVEYING
SUBJECTION 225 145 225 225 225 225 225 \$170,000 \$130,000 \$10,000 \$6,000 \$75,600 \$41,400 225 225 170 175 SUPERVISION SUPERVISION - GEOLOGICAL TRANSPORTATION/TRUCKING TAXES CONTINGENCY COSTS 5% Total Intangible Drilling Costs: \$22,000 \$134,057 \$121,870 2,693,327

240	10	CASED HOLE LOGS & SURVEYS	\$6,635
240	15	CASING CREW & EQPT	
240	20	COILED TUBING/SNUBBING UNIT	\$194,313
240	25	COMMUNICATIONS	\$1,896
240	30	COMPANY DIRECT LABOR	\$0
240	35	COMPLETION/WORKOVER RIG	\$75,000
240	45	CONTRACT LABOR/ROUSTABOUTS	\$23,697
240	50	DAMAGES/RECLAMATION	\$1,896
240	55	DISPOSAL SOLIDS	\$2,844
240	60	ELECTRICAL POWER\GENERATION	\$0
240	62	ENGINEERING	\$5,687
240	65	ENVIRONMENTAL/CLEANUP	\$0
240	70	FISHING TOOLS / SERVICES	\$0
240	71	FLUIDS/HAULING/DISPOSAL	\$180,000
240	72	FRAC WATER/COMPLETION FLUID	\$470,000
240	75	FUEL, POWER/DIESEL	\$550,000
240	80	HEALTH & SAFETY	\$4,700
240	85	HOUSING AND SUPPORT SERVICES	\$14,000
240	90	MATERIALS & SUPPLIES	\$0
240	95	MISCELLANEOUS	\$0
240	100	MUD & CHEMICALS	\$10,000
240	110	P&A/TA COSTS	\$0
240	115	PERFORATING/WIRELINE SERVICE	\$265,403
240	120	PIPE INSPECTION	\$0
240	125	ROAD, LOCATIONS REPAIRS	\$2,000
240	130	STIMULATION	\$2,616,000
240	135	SUBSURFACE EQUIPMENTAL RENTAL	\$37,915
240	140	SUPERVISION	\$90,047
240	145	SURFACE EQUIP RENTAL	\$189,573
240	150	TRANSPORTATION/TRUCKING	\$2,844
240	155	WATER TRANSFER	\$56,872
240	160	WELDING SERVICES	\$0
240	165	WELL TESTING/FLOWBACK	\$165,000
240	148	TAXES	\$273,599
240	40	CONTINGENCY COSTS 5%	\$248,726
		Total Intangible Completion Costs:	\$5,496,846

Intangible Completion Costs

	Tangible Drilling Costs				
Majo	r Minor	Description	Amount		
230	10	INTERMEDIATE CASING & ATTACHMENTS	\$173,758		
230	20	PACKERS/SLEEVES/PLUGS	\$66,000		
230	25	PRODUCTION CASING & ATTACHMENTS	\$1,144,050		
230	35	SURFACE CASING & ATTACHMENTS	\$169,740		
230	45	WELLHEAD EQUIPMENT/CASING BOWL	\$70,000		
230	40	TAXES	\$89,295		
1		Total Tangible Drilling Costs:	\$1,712,843		

Major	Minor	Description	Amount
245	5	ARTIFICIAL LIFT	\$175,000
245	15	FLOWLINES	\$20,000
245	25	FRAC STRING	\$0
245	40	PACKERS/SLEEVES/PLUGS/GL MANDRELS	\$0
245	45	PRODUCTION LINER	\$0
245	50	PRODUCTION PROCESSING FACILITY	\$0
245	55	PRODUCTION TUBING	\$150,000
245	60	RODS/PUMPS	\$0
245	65	SUBSURFACE EQUIPMENT	\$50,000
245	75	WELLHEAD EQUIPMENT	\$125,000
245	70	TAXES	\$28,600
		Total Tangible Completion Costs:	\$548,600

Tangible Facility Costs					
Major	Minor	Description	Amount		
270	10	FACILITY PIPE/VALVES/FITTINGS	\$180,000		
270	15	CONTAINMENT	\$0		
270	25	DEHYDRATION	\$0		
270	30	PRIMARY POWER MATERIALS	\$56,000		
270	50	FLOWLINES / PIPELINE / HOOKUP	\$47,000		
270	60	H2S TREATING EQUIPMENT	\$0		
270	65	SEPARATION EQUIPMENT	\$125,000		
270	66	ROAD/LOCATION/FENCING/REPAIRS	\$0		
270	75	PRE-FABRICATED SKIDS	\$0		
270	86	FACILITY SURFACE EQUIPMENT	\$137,000		
270	90	H2S SAFETY SYSTEM	\$4,000		
270	100	CONTROL / INSTRUMENT / METERS / SCADA	\$86,000		
270	110	TANKS & WALKWAYS	\$90,000		
270	130	MECHANICAL BATTERY BUILD	\$154,000		
270	132	EI&C BATTERY BUILD	\$45,000		
270	134	CONTROLS AND SCADA BATTERY BUILD	\$5,000		
270	136	PRIMARY POWER BUILD	\$56,000		
270	138	FLOWLINE INSTALLATION	\$27,000		
270	140	SIGNAGE	\$250		
270	125	TAXES	\$55,674		
Total Tangible Facility Costs: \$1,067,924					

Intangible Facility Costs					
Major	Minor	Description	Amount		
265	5	CONSULTING	\$18,100		
265	12	COMPANY DIRECT LABOR	\$0		
265	20	DAMAGES/ROW/PERMITS, ETC	\$24,000		
265	22	PAD/ROAD CONSTRUCTION	\$50,000		
265	25	ENGINEERING / SCIENCE	\$22,000		
265	40	HEALTH/SAFETY/ENVIRONMENTAL	\$0		
265	45	CONTRACT LABOR & SERVICES	\$0		
265	60	OVERHEAD	\$3,000		
265	80	SURVEY / PLATS / STAKINGS	\$1,500		
265	85	TRANSPORTATION / TRUCKING	\$0		
265	83	TAXES	\$6,523		
265	10	CONTINGENCY COSTS 5%	\$5,930		
		Total Intangible Facility Costs:	\$131,053		

Office Use Only:

Total Drill:	\$4,406,170.14
Total Completion:	\$6,045,445.54
Total Facility:	\$1,198,976.75
Total DC Intangible:	\$8,190,172.54
Total DC Tangible:	\$2,261,443.14

250 674 924		
0.14 5.54 5.75 2.54 3.14		
2.43		

THIS AUTHORITY FOR EXPENDITURE IS BASED ON COST ESTIMATES. BILLING WILL REFLECT YOUR PROPORTINATE SHARE OF THE ACTUAL INVOICE COSTS.

Operator: Franklin Mountain Energy S.L.C

Approved By: Craig Walters
Chief Executive Officer

Date: 12/13/2023

ALL PARTICIPANTS MUST CARRY THEIR OWN CONTROL OF WELL INSURANCE AND ATTACH A CERTIFICATE OF INSURANCE TO THIS ELECTION OR INSURE WITH FME



Franklin Mountain Energy 3, LLC 44 Cook Street, Suite 1000 Denver, CO 80206 Phone: 720-414-7868 franklinmountainenergy.com

Well #:

801H

DCE231224

**Date Prepared:** 12/13/2023

Intangible Drilling Costs					
Major		Description	Amount		
225	5	ADMINISTRATIVE OVERHEAD	\$5,200		
225	10	CASING CREW & EQPT	\$55,000		
225	15	CEMENTING INTERMEDIATE CASING	\$40,000		
225	16	CEMENTING PRODUCTION CASING	\$85,000		
225	20	CEMENTING SUFACE CASING	\$36,000		
225	25	COMMUNICATIONS	\$22,000		
225	30	COMPLETION FLUIDS	\$6,000		
225	34	CONSTRUCTION/LOCATION & ROAD	\$45,000		
225	40	CONTRACT LABOR	\$60,000		
225	45	DAMAGES	\$15,000		
225	50	DAYWORK CONTRACT	\$650,000		
225	55	DRILLING - DIRECTIONAL	\$230,000 \$90,000		
225	60	DRILLING - FOOTAGE	\$90,000 \$110,000		
225	65 70	DRILLING BITS ELECTRICAL POWER\GENERATION	\$110,000		
225 225	75	ENGINEERING	\$25,200		
225	80	ENVIRONMENTAL SERVICES	\$23,200		
225	84	EQUIPMENT RENTAL DOWNHOLE	\$60,000		
225	85	EQUIPMENT RENTAL DOWNHOLE  EQUIPMENT RENTAL	\$60,000		
225	90	FISHING TOOLS/SERVICES	\$0		
225	95	HEALTH & SAFETY	\$11,000		
225	100	HOUSING AND SUPPORT SERVICES	\$21,000		
225	105	INSURANCE	\$2,200		
225	106	NSPECTIONS \$20,			
225	110	EGAL, TITLE SERVICES \$6,0			
225	115	MATERIALS & SUPPLIES \$5.			
225	120	MISCELLANEOUS	\$5,000		
225	125	MOUSE/RATHOLE/CONDUCT PIPE	\$31,000		
225	130	MUD & CHEMICALS	\$200,000		
225	140	OPENHOLE LOGGING	\$0		
225	141	CASED HOLE LOGGING	\$0		
225	145	PERMITS, LICENSES, ETC	\$20,000		
225	150	POWER FUEL & WATER HAULING	\$180,000		
225	155	RIG MOVE & RACKING COSTS	\$130,000		
225	160	RIG UP TEAR OUT & STANDBY	\$0		
225	163	SITE RESTORATION	\$0		
225	165	STAKING & SURVEYING	\$6,000		
225	170	SUPERVISION	\$88,200		
225	175	SUPERVISION - GEOLOGICAL	\$48,300		
225	180	TRANSPORTATION/TRUCKING	\$25,000		
225	178	TAXES	\$143,721		
225	35	CONTINGENCY COSTS 5%	\$130,655		
	1	Total Intangible Drilling Costs:	\$2,887,476		

Tangible	Drilling	Costs

Major	Minor	Description	Amount
230	10	INTERMEDIATE CASING & ATTACHMENTS	\$173,548
230	20	PACKERS/SLEEVES/PLUGS	\$66,000
230	25	PRODUCTION CASING & ATTACHMENTS	\$1,165,590
230	35	SURFACE CASING & ATTACHMENTS	\$173,758
230	45	WELLHEAD EQUIPMENT/CASING BOWL	\$70,000
230	40	TAXES	\$90,689
		Total Tangible Drilling Costs:	\$1,739,585

Tangible Facility Costs

Major	Minor	Description	Amount
270	10	FACILITY PIPE/VALVES/FITTINGS	\$180,000
270	15	CONTAINMENT	\$0
270	25	DEHYDRATION	\$0
270	30	PRIMARY POWER MATERIALS	\$56,000
270	50	FLOWLINES / PIPELINE / HOOKUP	\$47,000
270	60	H2S TREATING EQUIPMENT	\$0
270	65	SEPARATION EQUIPMENT	\$125,000
270	66	ROAD/LOCATION/FENCING/REPAIRS	\$0
270	75	PRE-FABRICATED SKIDS	\$0
270	86	FACILITY SURFACE EQUIPMENT	\$137,000
270	90	H2S SAFETY SYSTEM	\$4,000
270	100	CONTROL / INSTRUMENT / METERS / SCADA	\$86,000
270	110	TANKS & WALKWAYS	\$90,000
270	130	MECHANICAL BATTERY BUILD	\$154,000
270	132	EI&C BATTERY BUILD	\$45,000
270	134	CONTROLS AND SCADA BATTERY BUILD	\$5,000
270	136	PRIMARY POWER BUILD	\$56,000
270	138	FLOWLINE INSTALLATION	\$27,000
270	140	SIGNAGE	\$250
270	125	TAXES	\$55,674
		Total Tangible Facility Costs:	\$1,067,924

\$4,627,060,78
\$5,957,045.54
\$1,198,976.75
\$8,295,921.04
\$2,288,185.28
֡

Total AFE: \$11,783,083.07

Major	Minor	Description	Amount
240	5	ADMINISTRATIVE OVERHEAD	\$8,200
240	10	CASED HOLE LOGS & SURVEYS	\$6,635
240	15	CASING CREW & EQPT	\$0
240	20	COILED TUBING/SNUBBING UNIT	\$194,313
240	25	COMMUNICATIONS	\$1,896
240	30	COMPANY DIRECT LABOR	\$0
240	35	COMPLETION/WORKOVER RIG	\$75,000
240	45	CONTRACT LABOR/ROUSTABOUTS	\$23,697
240	50	DAMAGES/RECLAMATION	\$1,896
240	55	DISPOSAL SOLIDS	\$2,844
240	60	ELECTRICAL POWER\GENERATION	\$0
240	62	ENGINEERING	\$5,687
240	65	ENVIRONMENTAL/CLEANUP	\$0
240	70	FISHING TOOLS / SERVICES	\$0
240	71	FLUIDS/HAULING/DISPOSAL	\$180,000
240	72	FRAC WATER/COMPLETION FLUID	\$470,000
240	75	FUEL, POWER/DIESEL	\$550,000
240	80	HEALTH & SAFETY	\$4,700
240	85	HOUSING AND SUPPORT SERVICES	\$14,000
240	90	MATERIALS & SUPPLIES	\$0
240	95	MISCELLANEOUS	
240	100	MUD & CHEMICALS	\$10,000
240	110	P&A/TA COSTS	\$0
240	115	PERFORATING/WIRELINE SERVICE	\$265,403
240	120	PIPE INSPECTION	\$0
240	125	ROAD, LOCATIONS REPAIRS	\$2,000
240	130	STIMULATION	\$2,616,000
240	135	SUBSURFACE EQUIPMENTAL RENTAL	\$37,915
240	140	SUPERVISION	\$90,047
240	145	SURFACE EQUIP RENTAL	\$189,573
240	150	TRANSPORTATION/TRUCKING	\$2,844
240	155	WATER TRANSFER	\$56,872
240	160	WELDING SERVICES	\$0
240	165	WELL TESTING/FLOWBACK	\$165,000
240	148	TAXES	\$269,199
240	40	CONTINGENCY COSTS 5%	\$244,726
		Total Intangible Completion Costs:	\$5,408,446

**Tangible Completion Costs** 

Major	Minor	Description	Amount
245	5	ARTIFICIAL LIFT	\$175,000
245	15	FLOWLINES	\$20,000
245	25	FRAC STRING	\$0
245	40	PACKERS/SLEEVES/PLUGS/GL MANDRELS	\$0
245	45	PRODUCTION LINER	\$0
245	50	PRODUCTION PROCESSING FACILITY	\$0
245	55	PRODUCTION TUBING	\$150,000
245	60	RODS/PUMPS	\$0
245	65	SUBSURFACE EQUIPMENT	\$50,000
245	75	WELLHEAD EQUIPMENT	\$125,000
245	70	TAXES	\$28,600
-		Total Tangible Completion Costs:	\$548,600

Intangible Facility Costs

Minor	Description	Amount
5	CONSULTING	\$18,100
12	COMPANY DIRECT LABOR	\$0
20	DAMAGES/ROW/PERMITS, ETC	\$24,000
22	PAD/ROAD CONSTRUCTION	\$50,000
25	ENGINEERING / SCIENCE	\$22,000
40	HEALTH/SAFETY/ENVIRONMENTAL	\$0
45	CONTRACT LABOR & SERVICES	\$0
60	OVERHEAD	\$3,000
80	SURVEY / PLATS / STAKINGS	\$1,500
85	TRANSPORTATION / TRUCKING	\$0
83	TAXES	\$6,523
10	CONTINGENCY COSTS 5%	\$5,930
	Total Intangible Facility Costs:	\$131,053
	5 12 20 22 25 40 45 60 80 85 83	12 COMPANY DIRECT LABOR 20 DAMAGES/ROW/PERMITS, ETC 22 PAD/ROAD CONSTRUCTION 25 ENGINEERING / SCIENCE 40 HEALTH/SAFETY/ENVIRONMENTAL 45 CONTRACT LABOR & SERVICES 60 OVERHEAD 80 SURVEY / PLATS / STAKINGS 85 TRANSPORTATION / TRUCKING 83 TAXES 10 CONTINGENCY COSTS 5%

12/13/2023

CLILC	ALITHODITY FOR EXPENDITION IO D	LOED ON COOR FORD (LEED	DILL DIO HILL	DEEL FOR HOLD	DD OD OD TRUITE GIVED	C OF MILE LOW	THE DIVIOLOGIC CO.	amo
THIS	AUTHORITY FOR EXPENDITURE IS B.	ASED ON COST ESTIMATES	. BILLING WILL	REFLECT YOUR	PROPORTINATE SHARI	E OF THE ACTU	JAL INVOICE COS	118

Operator: Approved By:	Franklin Montrain Epergy 3, LLC Craig Walters Chief Executive Officer	Date:	

 $ALL\ PARTICIPANTS\ MUST\ CARRY\ THEIR\ OWN\ CONTROL\ OF\ WELL\ INSURANCE\ AND\ ATTACH\ A\ CERTIFICATE\ OF\ INSURANCE\ TO\ THIS\ ELECTION\ OR\ INSURE\ WITH\ FME$ 

#### **Summary of Contacts**

- Franklin retained a broker who conducted extensive title work to determine the working interest owners and other interest owners.
- Franklin searched public records, phone directory, and various different types of internet searches.
- Franklin sent well proposal letters to the working interest owners on or around March 18, 2024.
- Franklin proposed general terms of a Joint Operating Agreements (JOA) within the well proposal letters sent to working interest owners.
- Franklin had multiple communications with the uncommitted working interest owners, which I have outlined in the chart below.
- Franklin filed the application to force pool working interest owners who had not entered into an agreement.
- Franklin's counsel sent notices of the force pooling applications to the addresses of record for the uncommitted interest owners and also for overriding royalty interest owners.
- Franklin also published notice in a newspaper of general circulation in the county where the wells will be located.

Summary of Contacts with Working Interest Owners to Be Pooled						
Name	Date Proposal Letter Sent	Proposal Letter Received	Follow Up			
Occidental Permian Limited Partnership	March 18, 2024	March 26, 2024	Negotiating JOA			
VPD New Mexico, LLC	March 18, 2024	March 22, 2024	Elected to participate, executed JOA			

Franklin Mountain Energy 3, LLC Case No. 24661 Exhibit A-7

### STATE OF NEW MEXICO ENERGY, MINERALS AND NATURAL RESOURCES DEPARTMENT OIL CONSERVATION DIVISION

APPLICATION OF FRANKLIN MOUNTAIN ENERGY 3, LLC FOR COMPULSORY POOLING, LEA COUNTY, NEW MEXICO.

**CASE NO. 24661** 

#### SELF-AFFIRMED STATEMENT OF BEN METZ

Ben Metz hereby states and declares as follows:

- 1. I am over the age of 18, I am a geologist for Franklin Mountain Energy 3, LLC ("Franklin"), and have personal knowledge of the matters stated herein. I have previously testified before the Oil Conservation Division ("Division") and my credentials as an expert petroleum geologist were accepted by the Division as a matter of record.
- 2. My area of responsibility at Franklin includes the area of Lea County in New Mexico.
  - 3. I am familiar with the application filed by Franklin in this case.
- 4. **Exhibit B-1** is a locator map showing the approximate location of the proposed unit in relation to the Capitan Reef.
  - 5. **Exhibit B-2** is a wellbore schematic showing Franklin's development plan.
- 6. **Exhibit B-3** through **Exhibit B-6** are the geology study I prepared for the Foxtail State Com 701H well, which will target the Wolfcamp A formation.
- 7. **Exhibit B-3** is a structure map of the Wolfcamp A formation. The proposed spacing unit is identified by a green box. The Foxtail State Com 701H well proposed in this case is identified by the black-dashed line. The contour interval used in this exhibit is 25 feet. This exhibit shows that the structure dips gently to the southwest.

Franklin Mountain Energy 3, LLC Case No. 24661 Exhibit B

- 8. **Exhibit B-4** is a cross-section reference map that identifies five wells in the vicinity of the proposed Foxtail State Com 701H well, shown by a line of cross-section running from B to B'.
- 9. **Exhibit B-5** is a stratigraphic cross-section, and the well logs shown on the cross-section give a representative sample of the Wolfcamp A formation in the area. The target zone is identified by a bracket and the words "Producing Interval." I have also identified where the proposed well falls within the wells I used for the cross-section.
- 10. **Exhibit B-6** an Isopach map of the Wolfcamp A formation. The gross interval thickness increases slightly to the north.
- 11. **Exhibit B-7** through **Exhibit B-10** are the geology study I prepared for the Foxtail State Com 801H well, which will target the Wolfcamp B formation.
- 12. **Exhibit B-7** is a structure map of the Wolfcamp B formation. The proposed spacing unit is identified by a green box. The Foxtail State Com 801H well proposed in this case is identified by the black-dashed line. The contour interval used in this exhibit is 25 feet. This exhibit shows that the structure dips gently to the southwest.
- 13. **Exhibit B-8** is a cross-section reference map that identifies five wells in the vicinity of the proposed Foxtail State Com 801H well, shown by a line of cross-section running from B to B'.
- 14. **Exhibit B-9** is a stratigraphic cross-section, and the well logs shown on the cross-section give a representative sample of the Wolfcamp B formation in the area. The target zone is identified by a bracket and the words "Producing Interval." I have also identified where the proposed well falls within the wells I used for the cross-section.

- 15. **Exhibit B-10** an Isopach map of the Wolfcamp B formation. The gross interval thickness increases slightly to the west.
  - 16. I conclude from the geology studies referenced above that:
    - a. The horizontal spacing unit is justified from a geologic standpoint.
    - b. There are no structural impediments or faulting that will interfere with horizontal development.
    - c. Each quarter-quarter section in the proposed unit will contribute more or less equally to production.
- 17. The preferred well orientation in this area is either north/south or south/north, nearly orthogonal to  $S_{Hmax}$ , optimal for inducted fracture propagation. This is because the  $S_{Hmax}$  is at approximately 255 degrees ENE in this area of Lea County.
- 18. In my opinion, the granting of Franklin's application is in the interests of conservation and the prevention of waste.
- 19. The exhibits to my self-affirmed statement were prepared by me, or compiled from company business records, or were prepared at my direction or supervision.
- 20. I attest under penalty of perjury the laws of the State of New Mexico that the information provided herein is correct and complete to the best of my knowledge and belief and I will adopt this testimony at the hearing in this matter.

[Signature Page Follows]

Page 31 of 62

Received by OCD: 8/1/2024 5:07:57 PM

8-1-2024

Date

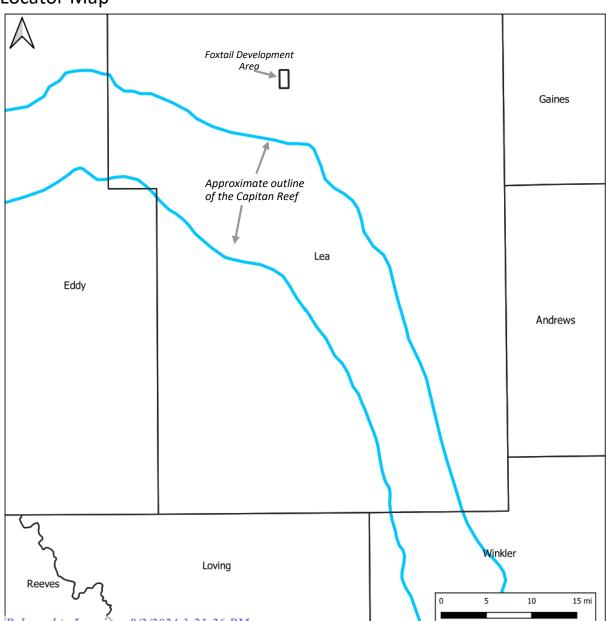
Ben Metz

Released to Imaging: 8/2/2024 3:21:26 PM

#### Foxtail Development

## Page 2 of 62 FRANKLIN MOUNTAIN ENERGY

#### Locator Map



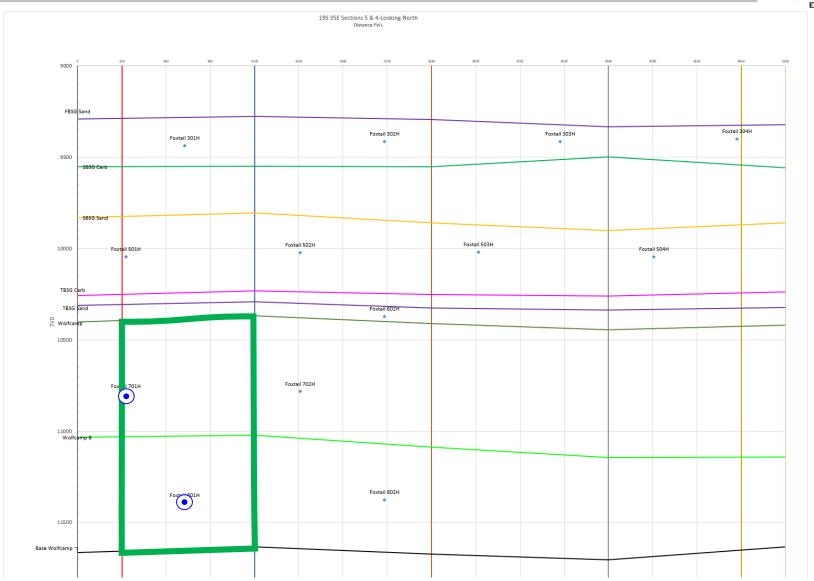
- Black box shows the location of the Foxtail development area
- Planned wells are located outside the known boundary of the Capitan Reef

Franklin Mountain Energy 3, LLC Case No. 24661 Exhibit B-1

Refs/Moderations/reports/contracted\_reports/doc/0804830794CapitanReef/Final%20Revised%20 Capitan%20PDF%20w Seals.pdf

### Received by OCD: 8/1/2024 5:07:57 PM Wellbore Schematic

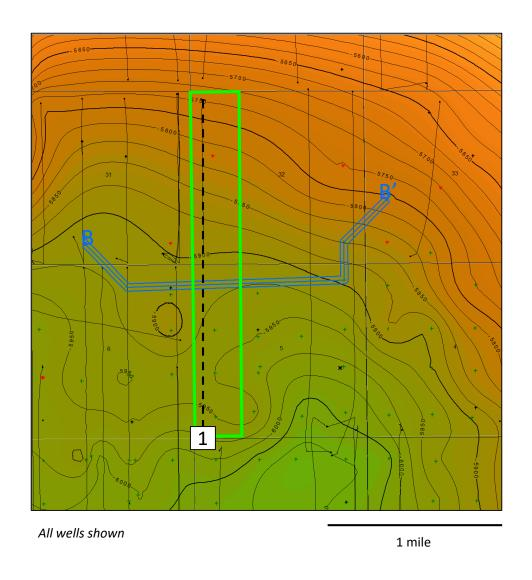





Franklin Mountain Energy 3, LLC Case No. 24661

**Exhibit/B-2**maging: 8/2/2024 3:21:26 PM Proposed Lateral







Franklin Mountain Energy 3, LLC Case No. 24661 Exhibit B-3








Proposed Horizontal Location

- 1 Foxtail State Com 701H
- 2 Foxtail State Com 801H

Franklin Mountain Energy 3, LLC Case No. 24661 Exhibit B-4

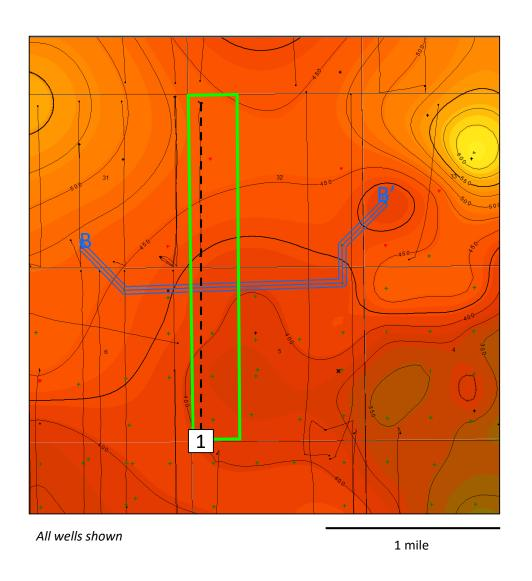
#### Wolfoamp/Aceross Section

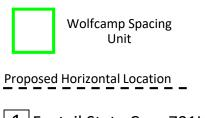




Franklin Mountain Energy 3, LLC Case No. 24661 Exhibit B-5

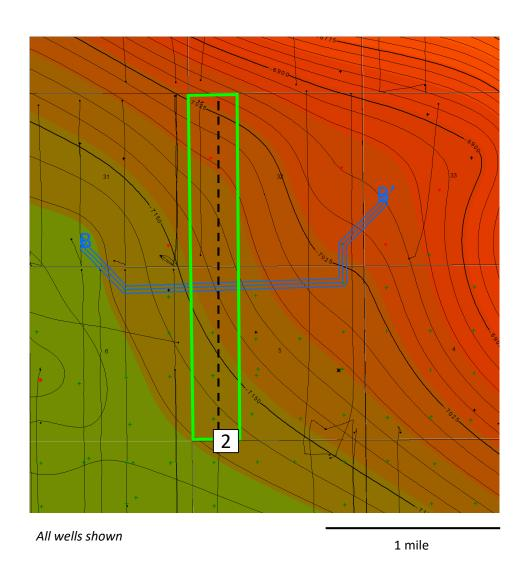


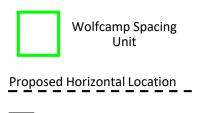




1 Foxtail State Com 701H

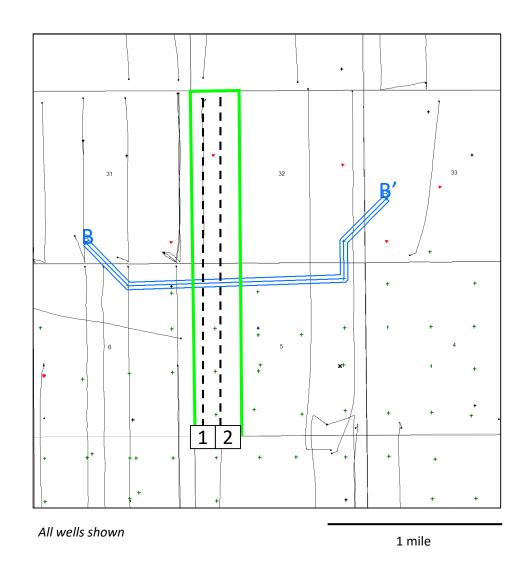






2 Foxtail State Com 801H





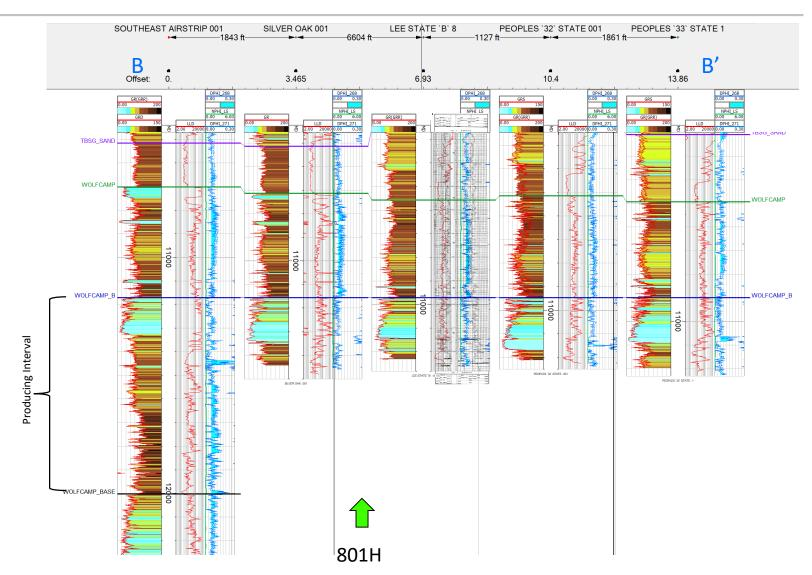


Proposed Horizontal Location

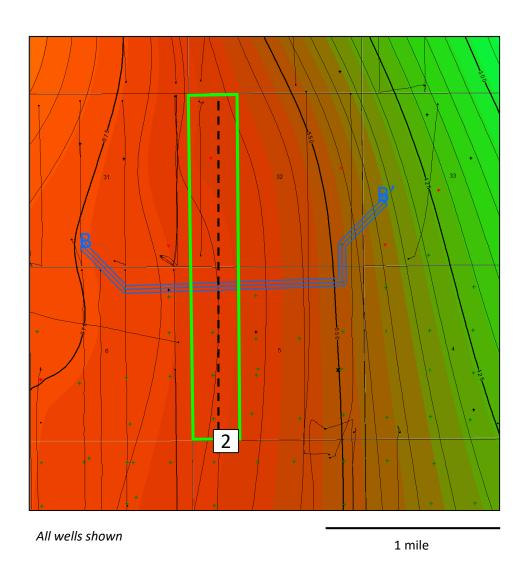
- 1 Foxtail State Com 701H
- 2 Foxtail State Com 801H

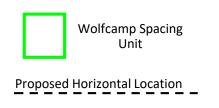
### Wolfoamp Bouross Section











2 Foxtail State Com 801H

### STATE OF NEW MEXICO ENERGY, MINERALS AND NATURAL RESOURCES DEPARTMENT OIL CONSERVATION DIVISION

APPLICATION OF FRANKLIN MOUNTAIN ENERGY 3, LLC FOR COMPULSORY POOLING, LEA COUNTY, NEW MEXICO

**CASE NO. 24661** 

APPLICATION OF FRANKLIN MOUNTAIN ENERGY 3, LLC FOR COMPULSORY POOLING, AND, TO THE EXTENT NECESSARY, APPROVAL OF AN OVERLAPPING SPACING UNIT, LEA COUNTY, NEW MEXICO

**CASE NO. 24662** 

### SELF-AFFIRMED DECLARATION OF DEANA M. BENNETT

Deana M. Bennett, attorney in fact and authorized representative of Franklin Mountain Energy 3, LLC, the Applicant herein, declares as follows:

- 1) The above-referenced Applications were provided under notice letter, dated July 2, 2024, and attached hereto, as Exhibit C.1. An additional letter dated July 16, 2024 was sent to notify continuance of hearing date to August 8, 2024.
- 2) Exhibit C.2 is the mailing list, which show the notice letters were delivered to the USPS for mailing on July 2, 2024, and mailing list showing additional letter was mailed July 16, 2024.
- 3) Exhibit C.3 is the certified mailing tracking information, which is automatically compiled by CertifiedPro, the software Modrall uses to track the mailings. This shows the names and addresses of the parties to whom notice was sent and proof of delivery.
- 4) Exhibit C.4 is the Affidavit of Publication from the Hobbs News-Sun, confirming that notice of the July 25, 2024 hearing was published on July 7, 2024.
- 5) I attest under penalty of perjury under the laws of the State of New Mexico that the information provided herein is correct and complete to the best of my knowledge and belief.

Dated: August 1, 2024

William 4 3 most

Deana M. Bennett



July 2, 2024

## VIA CERTIFIED MAIL RETURN RECEIPT REQUESTED

Deana M. Bennett 505.848.1834 dmb@modrall.com

Re: APPLICATION OF FRANKLIN MOUNTAIN ENERGY 3, LLC FOR COMPULSORY POOLING, LEA COUNTY, NEW MEXICO

**CASE NO. 24661** 

APPLICATION OF FRANKLIN MOUNTAIN ENERGY 3, LLC FOR COMPULSORY POOLING, AND, TO THE EXTENT NECESSARY, APPROVAL OF AN OVERLAPPING SPACING UNIT, LEA COUNTY, NEW MEXICO

**CASE NO. 24662** 

TO: AFFECTED PARTIES

This letter is to advise you that Franklin Mountain Energy 3, LLC ("Franklin Mountain Energy 3") has filed the enclosed applications.

In Case No. 24661, Franklin Mountain Energy 3 seeks an order from the Division pooling all uncommitted mineral interests within a 319.61-acre, more or less, Wolfcamp horizontal spacing unit comprised of the W/2 W/2 of Section 32, Township 18 South, Range 35 East, and Lot 4, SW/4 NW/4, and the W/2 SW/4 of irregular Section 5 (W/2 W/2 equivalent), Township 19 South, Range 35 East, N.M.P.M., Lea County, New Mexico. This spacing unit will be dedicated to the Foxtail State Com 701H and Foxtail State Com 801H wells to be horizontally drilled with a proposed first take point in the SW/4 SW/4 (Unit M) of Section 5 and a proposed last take point in the NW/4 NW/4 (Unit D) of Section 32. The producing area for the wells is expected to be orthodox. Also to be considered will be the cost of drilling and completing said wells, the allocation of these costs as well as the actual operating costs and charges for supervision, designation of Franklin Mountain Energy 3, LLC as operator of the wells, and a 200% charge for risk involved in drilling said wells. Said area is located approximately 17 miles west of Hobbs, New Mexico.

In Case No. 24662, Franklin Mountain Energy 3 seeks an order from the Division pooling all uncommitted mineral interests within a 319.61-acre, more or less, Bone Spring horizontal spacing unit comprised of the W/2 W/2 of Section 32, Township 18 South, Range 35 East, and Lot 4, SW/4 NW/4, and

Modrall Sperling Roehl Harris & Sisk P.A.

500 Fourth Street NW Suite 1000 Albuquerque, New Mexico 87102

PO Box 2168 Albuquerque, New Mexico 87103-2168

Tel: 505.848.1800 www.modrall.com

Page 2

the W/2 SW/4 of irregular Section 5 (W/2 W/2 equivalent), Township 19 South, Range 35 East, N.M.P.M., Lea County, New Mexico. Franklin also seeks, to the extent necessary, approval of an overlapping spacing unit. This spacing unit will be dedicated to the Foxtail State Com 301H and Foxtail State Com 501H wells to be horizontally drilled with a proposed first take point in the SW/4 SW/4 (Unit M) of Section 5 and a proposed last take point in the NW/4 NW/4 (Unit D) of Section 32. The producing area for the wells is expected to be orthodox. The proposed horizontal spacing unit will partially overlap with a 160-acre Bone Spring horizontal spacing unit comprised of the W/2 W/2 of Section 32, Township 18 South, Range 35 East, dedicated to Franklin Mountain Energy 3, LLC's Merit 32 DM State Com #001H well (API 30-025-40836). Also to be considered will be the cost of drilling and completing said wells, the allocation of these costs as well as the actual operating costs and charges for supervision, designation of Franklin Mountain Energy 3, LLC as operator of the wells, and a 200% charge for risk involved in drilling said wells. Said area is located approximately 17 miles west of Hobbs, New Mexico.

The hearing is set for July 27, 2024 beginning at 8:30 a.m. The hearing will be conducted in a hybrid fashion, both in-person at the Energy, Minerals, Natural Resources Department, Wendell Chino Building, Pecos Hall, 1220 South St. Francis Drive, 1st Floor, Santa Fe, NM 87505 and via a virtual meeting platform. To participate in the electronic hearing, see the instructions posted on the docket for the hearing date: https://www.emnrd.nm.gov/ocd/hearing-info/.

As a party who may be affected by these applications, we are notifying you of your right to appear at the hearing and participate in these cases, including the right to present evidence either in support of or in opposition to the applications. Failure to appear at the hearing may preclude you from any involvement in these cases at a later date.

You are further notified that if you desire to appear in these cases, then you are requested to file a Pre-Hearing Statement with the Division at least four business days in advance of a scheduled hearing before the Division or the Commission, but in no event later than 5:00 p.m. mountain time, on the Thursday preceding the scheduled hearing date, with a copy delivered to the undersigned.

Sincerely, Debra M. Bennett

Deana M. Bennett

Attorney for Applicant

# STATE OF NEW MEXICO ENERGY, MINERALS AND NATURAL RESOURCES DEPARTMENT OIL CONSERVATION DIVISION

APPLICATION OF FRANKLIN MOUNTAIN ENERGY 3, LLC FOR COMPULSORY POOLING, LEA COUNTY, NEW MEXICO.

CASE NO. 24661

### **APPLICATION**

Franklin Mountain Energy 3, LLC ("Franklin"), OGRID Number 331595, through its undersigned attorneys, hereby files this application with the Oil Conservation Division ("Division") pursuant to the provisions of NMSA 1978, § 70-2-17, for an order pooling all uncommitted mineral interests within a 319.61-acre, more or less, Wolfcamp horizontal spacing unit comprised of the W/2 W/2 of Section 32, Township 18 South, Range 35 East, and Lot 4, SW/4 NW/4, and the W/2 SW/4 of irregular Section 5 (W/2 W/2 equivalent), Township 19 South, Range 35 East, N.M.P.M., Lea County, New Mexico. In support of this application, Franklin states as follows:

- 1. Franklin has an interest in the subject lands and has a right to drill and operate a well thereon.
- 2. Franklin seeks to dedicate the spacing unit to the **Foxtail State Com 701H** and **Foxtail State Com 801H** wells to be horizontally drilled with a proposed first take point in the SW/4 SW/4 (Unit M) of Section 5 and a proposed last take point in the NW/4 NW/4 (Unit D) of Section 32.
  - 3. The producing area for the wells is expected to be orthodox.
- 4. Franklin sought, but has been unable to obtain, a voluntary agreement from all interest owners in the Wolfcamp formation underlying the proposed spacing unit to participate in the drilling of the wells or to otherwise commit their interests to the wells.

5. The pooling of all interests in the Wolfcamp formation underlying the proposed unit will prevent the drilling of unnecessary wells, prevent waste and protect correlative rights.

WHEREFORE, Franklin requests this application be set for hearing before an Examiner of the Oil Conservation Division on July 11, 2024 and after notice and hearing as required by law, the Division enter its order:

- A. Pooling all uncommitted interests in the Wolfcamp formation underlying a horizontal spacing unit within the W/2 W/2 of Section 32, Township 18 South, Range 35 East, and Lot 4, SW/4 NW/4, and the W/2 SW/4 of irregular Section 5 (W/2 W/2 equivalent), Township 19 South, Range 35 East, N.M.P.M., Lea County, New Mexico;
  - B. Designating Franklin as operator of this unit and the wells to be drilled thereon;
- C. Authorizing Franklin to recover its costs of drilling, equipping and completing the wells:
- D. Approving actual operating charges and costs charged for supervision, together with a provision adjusting the rates pursuant to the COPAS accounting procedure; and
- E. Setting a 200% charge for the risk involved in drilling and completing the wells in the event a working interest owner elects not to participate in the wells.

Respectfully submitted,

MODRALL, SPERLING, ROEHL, HARRIS & SISK, P.A.

By:/s/ Deana M. Bennett

Earl E. DeBrine, Jr.
Deana M. Bennett
Yarithza Peña
Post Office Box 2168
500 Fourth Street NW, Suite 1000
Albuquerque, New Mexico 87103-2168
Telephone: 505.848.1800

Received by OCD: 6/11/2024 1:46:41 PM

Page 3 of 4

edebrine@modrall.com deana.bennett@modrall.com yarithza.pena@modrall.com Attorneys for Franklin Mountain Energy 3, LLC Received by OCD: 6/11/2024 1:46:41 PM

CASE NO. 24661: Application of Franklin Mountain Energy 3, LLC for compulsory pooling, Lea County, New Mexico. Applicant seeks an order from the Division pooling all uncommitted mineral interests within a 319.61-acre, more or less, Wolfcamp horizontal spacing unit comprised of the W/2 W/2 of Section 32, Township 18 South, Range 35 East, and Lot 4, SW/4 NW/4, and the W/2 SW/4 of irregular Section 5 (W/2 W/2 equivalent), Township 19 South, Range 35 East, N.M.P.M., Lea County, New Mexico. This spacing unit will be dedicated to the Foxtail State Com 701H and Foxtail State Com 801H wells to be horizontally drilled with a proposed first take point in the SW/4 SW/4 (Unit M) of Section 5 and a proposed last take point in the NW/4 NW/4 (Unit D) of Section 32. The producing area for the wells is expected to be orthodox. Also to be considered will be the cost of drilling and completing said wells, the allocation of these costs as well as the actual operating costs and charges for supervision, designation of Franklin Mountain Energy 3, LLC as operator of the wells, and a 200% charge for risk involved in drilling said wells. Said area is located approximately 17 miles west of Hobbs, New Mexico.

Received by OCD: 6/11/2024 1:53:07 PM

### STATE OF NEW MEXICO ENERGY, MINERALS AND NATURAL RESOURCES DEPARTMENT OIL CONSERVATION DIVISION

APPLICATION OF FRANKLIN MOUNTAIN ENERGY 3, LLC FOR COMPULSORY POOLING, AND, TO THE EXTENT NECESSARY, APPROVAL OF AN OVERLAPPING SPACING UNIT, LEA COUNTY, NEW MEXICO.

**CASE NO. 24662** 

### **APPLICATION**

Franklin Mountain Energy 3, LLC ("Franklin"), OGRID Number 331595, through its undersigned attorneys, hereby files this application with the Oil Conservation Division ("Division") pursuant to the provisions of NMSA 1978, § 70-2-17, for an order pooling all uncommitted mineral interests within a 319.61-acre, more or less, Bone Spring horizontal spacing unit comprised of the W/2 W/2 of Section 32, Township 18 South, Range 35 East, and Lot 4, SW/4 NW/4, and the W/2 SW/4 of irregular Section 5 (W/2 W/2 equivalent), Township 19 South, Range 35 East, N.M.P.M., Lea County, New Mexico. Franklin also seeks, to the extent necessary, approval of an overlapping spacing unit. In support of this application, Franklin states as follows:

- 1. Franklin has an interest in the subject lands and has a right to drill and operate a well thereon.
- 2. Franklin seeks to dedicate the spacing unit to the **Foxtail State Com 301H** and **Foxtail State Com 501H** wells to be horizontally drilled with a proposed first take point in the SW/4 SW/4 (Unit M) of Section 5 and a proposed last take point in the NW/4 NW/4 (Unit D) of Section 32.
  - 3. The producing area for the wells is expected to be orthodox.
- 4. This proposed horizontal spacing unit will partially overlap with a 160-acre Bone Spring horizontal spacing unit comprised of the W/2 W/2 of Section 32, Township 18 South,

Range 35 East, dedicated to Franklin Mountain Energy 3, LLC's Merit 32 DM State Com #001H well (API 30-025-40836).

- 5. Franklin sought, but has been unable to obtain, a voluntary agreement from all interest owners in the Bone Spring formation underlying the proposed spacing unit to participate in the drilling of the wells or to otherwise commit their interests to the wells.
- 6. The pooling of all interests in the Bone Spring formation underlying the proposed unit and approving, to the extent necessary, the overlapping spacing unit will prevent the drilling of unnecessary wells, prevent waste and protect correlative rights.

WHEREFORE, Franklin requests this application be set for hearing before an Examiner of the Oil Conservation Division on July 11, 2024 and after notice and hearing as required by law, the Division enter its order:

- A. Pooling all uncommitted interests in the Bone Spring formation underlying a horizontal spacing unit within the W/2 W/2 of Section 32, Township 18 South, Range 35 East, and Lot 4, SW/4 NW/4, and the W/2 SW/4 of irregular Section 5 (W/2 W/2 equivalent), Township 19 South, Range 35 East, N.M.P.M., Lea County, New Mexico;
  - B. Approving, to the extent necessary, the proposed overlapping spacing unit;
  - C. Designating Franklin as operator of this unit and the wells to be drilled thereon;
- D. Authorizing Franklin to recover its costs of drilling, equipping and completing the wells;
- E. Approving actual operating charges and costs charged for supervision, together with a provision adjusting the rates pursuant to the COPAS accounting procedure; and
- F. Setting a 200% charge for the risk involved in drilling and completing the wells in the event a working interest owner elects not to participate in the wells.

### Respectfully submitted,

MODRALL, SPERLING, ROEHL, HARRIS & SISK, P.A.

By:/s/ Deana M. Bennett

Earl E. DeBrine, Jr.
Deana M. Bennett
Yarithza Peña
Post Office Box 2168
500 Fourth Street NW, Suite 1000
Albuquerque, New Mexico 87103-2168
Telephone: 505.848.1800
edebrine@modrall.com
deana.bennett@modrall.com
yarithza.pena@modrall.com

Attorneys for Franklin Mountain Energy 3, LLC

Received by OCD: 6/11/2024 1:53:07 PM

CASE NO. 24662 : Application of Franklin Mountain Energy 3, LLC for compulsory pooling and, to the extent necessary, approval of an overlapping spacing unit, Lea County, New Mexico. Applicant seeks an order from the Division pooling all uncommitted mineral interests within a 319.61-acre, more or less, Bone Spring horizontal spacing unit comprised of the W/2 W/2 of Section 32, Township 18 South, Range 35 East, and Lot 4, SW/4 NW/4, and the W/2 SW/4 of irregular Section 5 (W/2 W/2 equivalent), Township 19 South, Range 35 East, N.M.P.M., Lea County, New Mexico. Franklin also seeks, to the extent necessary, approval of an overlapping spacing unit. This spacing unit will be dedicated to the Foxtail State Com 301H and Foxtail State Com 501H wells to be horizontally drilled with a proposed first take point in the SW/4 SW/4 (Unit M) of Section 5 and a proposed last take point in the NW/4 NW/4 (Unit D) of Section 32. The producing area for the wells is expected to be orthodox. The proposed horizontal spacing unit will partially overlap with a 160-acre Bone Spring horizontal spacing unit comprised of the W/2 W/2 of Section 32, Township 18 South, Range 35 East, dedicated to Franklin Mountain Energy 3, LLC's Merit 32 DM State Com #001H well (API 30-025-40836). Also to be considered will be the cost of drilling and completing said wells, the allocation of these costs as well as the actual operating costs and charges for supervision, designation of Franklin Mountain Energy 3, LLC as operator of the wells, and a 200% charge for risk involved in drilling said wells. Said area is located approximately 17 miles west of Hobbs, New Mexico.



July 16, 2024

Deana M. Bennett 505.848.1834 dmb@modrall.com

## VIA CERTIFIED MAIL RETURN RECEIPT REQUESTED

Re: APPLICATION OF FRANKLIN MOUNTAIN ENERGY 3, LLC FOR COMPULSORY POOLING, LEA COUNTY, NEW MEXICO

**CASE NO. 24661** 

APPLICATION OF FRANKLIN MOUNTAIN ENERGY 3, LLC FOR COMPULSORY POOLING, AND, TO THE EXTENT NECESSARY, APPROVAL OF AN OVERLAPPING SPACING UNIT, LEA COUNTY, NEW MEXICO

**CASE NO. 24662** 

APPLICATION OF FRANKLIN MOUNTAIN ENERGY 3, LLC FOR COMPULSORY POOLING, LEA COUNTY, NEW MEXICO

**CASE NO. 24663** 

APPLICATION OF FRANKLIN MOUNTAIN ENERGY 3, LLC FOR COMPULSORY POOLING, LEA COUNTY, NEW MEXICO

**CASE NO. 24664** 

APPLICATION OF FRANKLIN MOUNTAIN ENERGY 3, LLC FOR COMPULSORY POOLING, LEA COUNTY, NEW MEXICO

**CASE NO. 24665** 

APPLICATION OF FRANKLIN MOUNTAIN ENERGY 3, LLC FOR COMPULSORY POOLING, LEA COUNTY, NEW MEXICO

**CASE NO. 24666** 

Modrall Sperling Roehl Harris & Sisk P.A.

500 Fourth Street NW Suite 1000 Albuquerque, New Mexico 87102

PO Box 2168 Albuquerque, New Mexico 87103-2168

Tel: 505.848.1800 www.modrall.com Page 2

#### TO: AFFECTED PARTIES

This letter is to advise you that the hearing for Franklin Mountain Energy 3, LLC ("Franklin Mountain Energy 3") applications listed above, which you were previously sent notice letters for, has been reset.

The hearing is now set for August 8, 2024 beginning at 8:30 a.m. The hearing will be conducted in a hybrid fashion, both in-person at the Energy, Minerals, Natural Resources Department, Wendell Chino Building, Pecos Hall, 1220 South St. Francis Drive, 1st Floor, Santa Fe, NM 87505 and via a virtual meeting platform. To participate in the electronic hearing, see the instructions posted on the docket for the hearing date: <a href="https://www.emnrd.nm.gov/oed/hearing-info/">https://www.emnrd.nm.gov/oed/hearing-info/</a>.

As a party who may be affected by these applications, we are notifying you of your right to appear at the hearing and participate in these cases, including the right to present evidence either in support of or in opposition to the applications. Failure to appear at the hearing may preclude you from any involvement in these cases at a later date.

You are further notified that if you desire to appear in these cases, then you are requested to file a Pre-Hearing Statement with the Division at least four business days in advance of a scheduled hearing before the Division or the Commission, but in no event later than 5:00 p.m. mountain time, on the Thursday preceding the scheduled hearing date, with a copy delivered to the undersigned.

Sincerely, 1164- H Bennett

Deana M. Bennett

Attorney for Applicant

#### **PS Form 3877**

### Type of Mailing: CERTIFIED MAIL 07/02/2024

lene Schi	iman		PS Form 38'	77				
odrall Sperling Roehl Harris & Sisk P.A. 10 Fourth Street, Suite 1000 lbuquerque NM 87102		Type of Ma	Firm Mailing Book ID: 268533					
Line	USPS Article Number	Name, Street, City, State, Zip		Postage	Service Fee	RR Fee	Rest.Del.Fee	Reference Contents
1	9314 8699 0430 0123 0789 97	Occidental Permian Limited Partnership 5 Greenway Plaza, Ste 110 Houston TX 77046		\$1.63	\$4.40	\$2.32	\$0.00	10154.0011.24661,62 Notice
2	9314 8699 0430 0123 0790 00	VPD New Mexico, LLC C/O Titanium Exploration Partners LLC 101 Summit Ave, Suite 400 Fort Worth TX 76102		\$1.63	\$4.40	\$2.32	\$0.00	10154.0011.24661,62 Notice
3	9314 8699 0430 0123 0790 17	T.H. McElvain Oil & Gas LLLP 1819 West Dr., Ste 260 Lakewood CO 80401	MAIN	OFFICE	\$4.40	\$2.32	\$0.00	10154.0011.24661,62 Notice
4	9314 8699 0430 0123 0790 24	Thomaston, LLC 1819 West Dr., Ste 260 Lakewood CO 80401	( ) 3	\$1.63	\$4.40	\$2.32	\$0.00	10154.0011.24661,62 Notice
5	9314 8699 0430 0123 0790 31	Wing Resources VII, LLC 2100 McKinney Ave Dallas TX 75201	JUL &	0 \$1.2024	\$4.40 <b>5</b>	\$2.32	\$0.00	10154.0011.24661,62 Notice
6	9314 8699 0430 0123 0790 48	Marathon Oil Permian, LLC 990 Town and Country Blvd Houston TX 77024	OF ALBU	\$1.63 UEROVE, IM	\$4.40	\$2.32	\$0.00	10154.0011.24661,62 Notice
7	9314 8699 0430 0123 0790 55			\$1.63	\$4.40	\$2.32	\$0.00	10154.0011.24661,62 Notice
8	9314 8699 0430 0123 0790 62			\$1.63	\$4.40	\$2.32	\$0.00	10154.0011.24661,62 Notice
9	9314 8699 0430 0123 0790 79			\$1.63	\$4.40	\$2.32	\$0.00	10154.0011.24661,62 Notice
10	9314 8699 0430 0123 0790 86			\$1.63	\$4.40	\$2.32	\$0.00	10154.0011.24661,62 Notice
11	9314 8699 0430 0123 0790 93	Occidental Permian Limited Partnership 5 Greenway Plaza, Ste 110 Houston TX 77046		\$1.63	\$4.40	\$2.32	\$0.00	10154.0011.24661,62 Notice
12	9314 8699 0430 0123 0791 09			\$1.63	\$4.40	\$2.32	\$0.00	10154.0011.24661,62 Notice
13	9314 8699 0430 0123 0791 16			\$1.63	\$4.40	\$2.32	\$0.00	10154.0011.24661,62 Notice
		Ministerika Mit 555 is	Totals:	\$21.19	\$57.20	\$30.16	\$0.00	
					Grand	Total:	\$108.55	

**List Number of Pieces** Listed by Sender

**Total Number of Pieces** Received at Post Office

Postmaster: Name of receiving employee Dated:

Karlene Schuman Modrall Sperling Roehl Harris & Sisk P.A. 500 Fourth Street, Suite 1000 Albuquerque NM 87102

#### PS Form 3877

### Type of Mailing: CERTIFIED MAIL 07/16/2024

Firm Mailing Book ID: 269145

Line	USPS Article Number	Name, Street, City, State, Zip	Postage	Service Fee	RR Fee	Rest.Del.Fee	Reference Contents
1	9314 8699 0430 0123 5820 50	Occidental Permian Limited Partnership 5 Greenway Plaza, Ste 110 Houston TX 77046	\$1.77	\$4.85	\$2.62	\$0.00	10154.0011foxtail Notice
2	9314 8699 0430 0123 5820 67	BMD Exploration, LLC 33 Yale Street Williston Park NY 11596	\$1.77	\$4.85	\$2.62	\$0.00	10154.0011foxtail Notice
3	9314 8699 0430 0123 5820 74	Charles A. Stoddard 2320 Rock Ridge Court Allen TX 75002	\$1.77	\$4.85	\$2.62	\$0.00	10154.0011foxtail Notice
4	9314 8699 0430 0123 5820 81	Charles A. Stoddard 7911 Chevy Chase Drive Houston TX 77063	\$1.77	\$4.85	\$2.62	\$0.00	10154.0011foxtail Notice
5	9314 8699 0430 0123 5820 98	Coert Holdings 1, LLC 60 Arch Street Greenwich CT 06830	\$1.77	\$4.85	\$2.62	\$0.00	10154.0011foxtail Notice
6	9314 8699 0430 0123 5821 04	Colgate Energy Management, LLC 300 N. Marienfeld Street, Ste 1000 Midland TX 79701	\$1.77	\$4.85	\$2.62	\$0.00	10154.0011foxtail Notice
7	9314 8699 0430 0123 5821 11	Drew R. Scott Family Minerals, LLC P.O. Box 9143 Midland TX 79708	\$1.77	\$4.85	\$2.62	\$0.00	10154.0011foxtail Notice
8	9314 8699 0430 0123 5821 28	Great Western Drilling LTD P.O. Box 1659 Midland TX 79702	\$1.77	\$4.85	\$2.62	\$0.00	10154.0011 foxtail Notice
9	9314 8699 0430 0123 5821 35	J&G Enterprise Ltd., Co 703 East Main Artesia NM 88210	\$1.77	\$4.85	\$2.62	\$0.00	10154.0011foxtail Notice
10	9314 8699 0430 0123 5821 42	J&L Exploration LLC P.O. Box 51067 Midland TX 79710	\$1.77	\$4.85	\$2.62	\$0.00	10154.0011foxtail Notice
11	9314 8699 0430 0123 5821 59	J. T. Jackson and Associates 2302 Sierra Vista Road Artesia NM 88210	\$1.77	\$4.85	\$2.62	\$0.00	10154.0011foxtail Notice
12	9314 8699 0430 0123 5821 66	James Adelson & Family 2015 Trusts 15 East 5th Street, Suite 3300 Tulsa OK 74103	\$1.77	\$4.85	\$2.62	\$0.00	10154.0011foxtail Notice
13	9314 8699 0430 0123 5821 73	Jean Ann Pepper Johnson 401 North Broad Street Galesburg IL 61401	\$1.77	\$4.85	\$2.62	\$0.00	10154.0011foxtail Notice
14	9314 8699 0430 0123 5821 80	Marathon Oil Permian, LLC 990 Town and Country Blvd Houston TX 77024	\$1.77	\$4.85	\$2.62	\$0.00	10154.0011foxtail Notice
15	9314 8699 0430 0123 5821 97	Marshall & Winston Inc. P.O. Box 50880 Midland TX 79710	\$1.77	\$4.85	\$2.62	\$0.00	10154.0011foxtail Notice

Karlene Schuman Modrall Sperling Roehl Harris & Sisk P.A. 500 Fourth Street, Suite 1000 Albuquerque NM 87102

#### **PS Form 3877**

### Type of Mailing: CERTIFIED MAIL 07/16/2024

Firm Mailing Book ID: 269145

Line	USPS Article Number	Name, Street, City, State, Zip	Postage	Service Fee	RR Fee	Rest.Del.Fee	Reference Contents
16	9314 8699 0430 0123 5822 03	Mary Louise Galbreath, as her separate property 3416 San Joaquin Plaza Newport Beach CA 92660	\$1.77	\$4.85	\$2.62	\$0.00	10154.0011 foxtail Notice
17	9314 8699 0430 0123 5822 10	McCombs Energy, Ltd. 755 East Mulberry Ave, Ste 600 San Antonio TX 78212	\$1.77	\$4.85	\$2.62	\$0.00	10154.0011 foxtail Notice
18	9314 8699 0430 0123 5822 27	Mewbourne and Daughters, LTD P.O. Box 7698 Tyler TX 75701	\$1.77	\$4.85	\$2.62	\$0.00	10154.0011 foxtail Notice
19	9314 8699 0430 0123 5822 34	Northern Oil and Gas Inc. 4350 Baker Road, Ste 400 Minnetonka MN 55343	\$1.77	\$4.85	\$2.62	\$0.00	10154.0011 foxtail Notice
20	9314 8699 0430 0123 5822 41	Occidental Permian Limited Partnership 5 Greenway Plaza, Ste 110 Houston TX 77046	\$1.77	\$4.85	\$2.62	\$0.00	10154.0011 foxtail Notice
21	9314 8699 0430 0123 5822 58	Pegasus Resources II, LLC P.O. Box 470698 Fort Worth TX 76147	\$1.77	\$4.85	\$2.62	\$0.00	10154.0011 foxtail Notice
22	9314 8699 0430 0123 5822 65	PRP Delaware Basin, LLC 2021 McKinney Ave., Suite 1250 Dallas TX 75201	\$1.77	\$4.85	\$2.62	\$0.00	10154.0011foxtail Notice
23	9314 8699 0430 0123 5822 72	SLVL, Ltd. 2320 Rock Ridge Court Allen TX 75002	\$1.77	\$4.85	\$2.62	\$0.00	10154.0011foxtail Notice
24	9314 8699 0430 0123 5822 89	SLVL, Ltd. 7911 Chevy Chase Drive Houston TX 77063	\$1.77	\$4.85	\$2.62	\$0.00	10154.0011foxtail Notice
25	9314 8699 0430 0123 5822 96	T.H. McElvain Oil & Gas LLLP 1819 West Dr., Ste 260 Lakewood CO 80401	\$1.77	\$4.85	\$2.62	\$0.00	10154.0011foxtail Notice
26	9314 8699 0430 0123 5823 02	The Brady Family Trust, U/D June 1, 1994 P.O. Box 8695 Springdale AR 72766	\$1.77	\$4.85	\$2.62	\$0.00	10154.0011 foxtail Notice
27	9314 8699 0430 0123 5823 19	Thomaston, LLC 1819 West Dr., Ste 260 Lakewood CO 80401	\$1.77	\$4.85	\$2.62	\$0.00	10154.0011foxtail Notice
28	9314 8699 0430 0123 5823 26	Tres Primo Partners, LLC P.O. Box 1938 Roswell NM 88202	\$1.77	\$4.85	\$2.62	\$0.00	10154.0011foxtail Notice
29	9314 8699 0430 0123 5823 33	VPD New Mexico, LLC c/o Titanium Exploration Partners 101 Summit Ave, Suite 400 Fort Worth TX 76102	\$1.77	\$4.85	\$2.62	\$0.00	10154.0011foxtail Notice
30	9314 8699 0430 0123 5823 40	Wing Resources VII, LLC 2100 McKinney Ave Dallas TX 75201	\$1.77	\$4.85	\$2.62	\$0.00	10154.0011foxtail Notice

Received at Post Office

#### **PS Form 3877**

### Type of Mailing: CERTIFIED MAIL 07/16/2024

Firm Mailing Book ID: 269145

Line	USPS Article Number	Name, Street, City, State, Zip		Postage	Service Fee	RR Fee	Rest.Del.Fee	Reference Contents
31	9314 8699 0430 0123 5823 57	Zunis Energy, LLC 15 East 5th Street, Suite 3300 Tulsa OK 74103		\$1.77	\$4.85	\$2.62	\$0.00	10154.0011foxtail Notice
			Totals:	\$54.87	\$150.35	\$81.22	\$0.00	
					Grand	Total:	\$286.44	
List Number o	of Pieces Total Number of Pi	eces Postmaster:	Dated:					

Name of receiving employee

Listed by Sender

Received by OCD: 8/1/2024 5:07:57 PM

9314869904300123079048 2024-07-02 9:36 AM 10154.0011.24661,62. Marathon Oil Permian, LLC

9314869904300123079017 2024-07-02 9:36 AM 10154.0011.24661,62. T.H. McElvain Oil & Gas LLLP

9314869904300123078997 2024-07-02 9:36 AM 10154.0011.24661,62. Occidental Permian Limited Partnership

9314869904300123079031 2024-07-02 9:36 AM 10154.0011.24661,62. Wing Resources VII, LLC 9314869904300123079024 2024-07-02 9:36 AM 10154.0011.24661,62. Thomaston, LLC

9314869904300123079000 2024-07-02 9:36 AM 10154.0011.24661,62. VPD New Mexico, LLC

Received by OCD: 8/1/2024 5:07:57 PM

2024-07-10 1:43 PM

2024-07-10 10:55 AM

2024-07-08 2:10 PM

			Fi	n Report Details - CertifiedPro.net rm Mail Book ID= 268533 erated: 8/1/2024 8:37:49 AM						
USPS Article Number	Date Created	Reference Number	Name 1	Name 2	City	State	Zip	Mailing Status	Service Options	Mail Delivery Date
9314869904300123079116	2024-07-02 9:36 AM	10154.0011.24661,62.	Northern Oil and Gas Inc.	N	vinnetonka .	MN	55343	Delivered	Return Receipt - Electronic, Certified Mail	
9314869904300123079109	2024-07-02 9:36 AM	10154.0011.24661,62.	J&L Exploration LLC	N	Midland	TX	79710	Delivered	Return Receipt - Electronic, Certified Mail	2024-07-10 3:57 PM
9314869904300123079093	2024-07-02 9:36 AM	10154.0011.24661,62.	Occidental Permian Limited Partnership	H. Carlotte and Ca	louston	TX	77046	Delivered	Return Receipt - Electronic, Certified Mail	
9314869904300123079086	2024-07-02 9:36 AM	10154.0011.24661,62.	State of New Mexico	S	anta Fe	NM	87501	Delivered	Return Receipt - Electronic, Certified Mail	2024-07-08 7:15 AM
9314869904300123079079	2024-07-02 9:36 AM	10154.0011.24661,62.	T.H. McElvain Oil & Gas LLLP	L	akewood	CO	80401	Undelivered	Return Receipt - Electronic, Certified Mail	
9314869904300123079062	2024-07-02 9:36 AM	10154.0011.24661,62.	SLVL, Ltd.	A	Allen	TX	75002	Delivered	Return Receipt - Electronic, Certified Mail	2024-07-06 12:26 PM
9314869904300123079055	2024-07-02 9:36 AM	10154.0011.24661,62.	Charles A. Stoddard	H	Houston	TX	77063	Undelivered	Return Receipt - Electronic, Certified Mail	

77024

75201

80401

80401

76102

77046

Houston Dallas

Lakewood

Lakewood

Fort Worth

Houston

C/O Titanium Exploration Partners LLC

CO

TX

Delivered

Delivered

Undelivered

Undelivered

Delivered

Delivered

Return Receipt - Electronic, Certified Mail

Received by OCD: 8/1/2024 5:07:57 PM

#### Transaction Report Details - CertifiedPro.net Firm Mail Book ID= 269145 Generated: 8/1/2024 8:40:11 AM

				Generated: 6) 1) 2024 0.40.11 AM	SPACE AND A CHARLES OF A PLANTAGE OF A PARTY.					N. M. CANNAGA DA PARA
USPS Article Number	Date Created	Reference Number	Name 1	Name 2	City	State	Zip	Mailing Status	Service Options	Mail Delivery Date
9314869904300123582357	2024-07-16 2:14 PM	10154.0011foxtail	Zunis Energy, LLC		Tulsa	OK	74103	Delivered	Return Receipt - Electronic, Certified Mail	2024-07-23 12:03 PM
9314869904300123582340	2024-07-16 2:14 PM	10154.0011foxtail	Wing Resources VII, LLC		Dallas	TX	75201	Delivered	Return Receipt - Electronic, Certified Mail	2024-07-24 10:36 AM
9314869904300123582333	2024-07-16 2:14 PM	10154.0011foxtail	VPD New Mexico, LLC	c/o Titanium Exploration Partners	Fort Worth	TX	76102	Delivered	Return Receipt - Electronic, Certified Mail	2024-07-22 1:01 PN
9314869904300123582326	2024-07-16 2:14 PM	10154.0011foxtail	Tres Primo Partners, LLC		Roswell	NM	88202	Delivered	Return Receipt - Electronic, Certified Mail	2024-07-22 10:40 AN
9314869904300123582319	2024-07-16 2:14 PM	10154.0011foxtail	Thomaston, LLC		Lakewood	CO	80401	To be Returned	Return Receipt - Electronic, Certified Mail	
9314869904300123582302	2024-07-16 2:14 PM	10154.0011foxtail	The Brady Family Trust, U/D June 1, 1994		Springdale	AR	72766	Undelivered	Return Receipt - Electronic, Certified Mail	
9314869904300123582296	2024-07-16 2:14 PM	10154.0011foxtail	T.H. McElvain Oil & Gas LLLP		Lakewood	CO	80401	Undelivered	Return Receipt - Electronic, Certified Mail	
9314869904300123582289	2024-07-16 2:14 PM	10154.0011foxtail	SLVL, Ltd.		Houston	TX	77063	Delivered	Return Receipt - Electronic, Certified Mail	2024-07-24 4:05 Pf
9314869904300123582272	2024-07-16 2:14 PM	10154.0011foxtail	SLVL, Ltd.		Allen	TX	75002	Undelivered	Return Receipt - Electronic, Certified Mail	
9314869904300123582265	2024-07-16 2:14 PM	10154.0011foxtail	PRP Delaware Basin, LLC		Dallas	TX	75201	Delivered	Return Receipt - Electronic, Certified Mail	2024-07-24 11:34 Af
9314869904300123582258	2024-07-16 2:14 PM	10154.0011foxtail	Pegasus Resources II, LLC		Fort Worth	TX	76147	Delivered	Return Receipt - Electronic, Certified Mail	2024-07-22 8:24 Aft
9314869904300123582241	2024-07-16 2:14 PM	10154.0011foxtail	Occidental Permian Limited Partnership		Houston	TX	77046	Delivered	Return Receipt - Electronic, Certified Mail	
314869904300123582234	2024-07-16 2:14 PM	10154.0011foxtail	Northern Oil and Gas Inc.		Minnetonka	MN	55343	Delivered	Return Receipt - Electronic, Certified Mail	
314869904300123582227	2024-07-16 2:14 PM	10154.0011foxtail	Mewbourne and Daughters, LTD		Tyler	TX	75701	Delivered	Return Receipt - Electronic, Certified Mail	2024-07-22 12:15 P
314869904300123582210	2024-07-16 2:14 PM	10154.0011foxtail	McCombs Energy, Ltd.		San Antonio	TX	78212	Delivered	Return Receipt - Electronic, Certified Mail	2024-07-19 9:43 A
314869904300123582203	2024-07-16 2:14 PM	10154.0011foxtail	Mary Louise Galbreath, as her separate property		Newport Beach	CA	92660	Undelivered	Return Receipt - Electronic, Certified Mail	
314869904300123582197	2024-07-16 2:14 PM	10154.0011foxtail	Marshall & Winston Inc.		Midland	TX	79710	Delivered	Return Receipt - Electronic, Certified Mail	2024-07-19 11:04 A
9314869904300123582180	2024-07-16 2:14 PM	10154.0011foxtail	Marathon Oil Permian, LLC		Houston	TX	77024	Delivered	Return Receipt - Electronic, Certified Mail	2024-07-24 12:58 PI
314869904300123582173	2024-07-16 2:14 PM	10154.0011foxtail	Jean Ann Pepper Johnson		Galesburg	IL	61401	Undelivered - To Be Returned	Return Receipt - Electronic, Certified Mail	
9314869904300123582166	2024-07-16 2:14 PM	10154.0011foxtail	James Adelson & Family 2015 Trusts		Tulsa	OK	74103	Delivered	Return Receipt - Electronic, Certified Mail	2024-07-22 12:46 PM
314869904300123582159	2024-07-16 2:14 PM	10154.0011foxtail	J. T. Jackson and Associates		Artesia	NM	88210	Delivered	Return Receipt - Electronic, Certified Mail	2024-07-19 5:00 PM
9314869904300123582142	2024-07-16 2:14 PM	10154.0011foxtail	J&L Exploration LLC		Midland	TX	79710	Delivered	Return Receipt - Electronic, Certified Mail	2024-07-26 4:59 PM
9314869904300123582135	2024-07-16 2:14 PM	10154.0011foxtail	J&G Enterprise Ltd., Co		Artesia	NM	88210	Undelivered - To Be Returned	Return Receipt - Electronic, Certified Mail	
9314869904300123582128	2024-07-16 2:14 PM	10154.0011foxtail	Great Western Drilling LTD		Midland	TX	79702	Delivered	Return Receipt - Electronic, Certified Mail	2024-07-24 11:11 AF
314869904300123582111	2024-07-16 2:14 PM	10154.0011foxtail	Drew R. Scott Family Minerals, LLC		Midland	TX	79708	Delivered	Return Receipt - Electronic, Certified Mail	2024-07-20 8:38 A
314869904300123582104	2024-07-16 2:14 PM	10154.0011foxtail	Colgate Energy Management, LLC		Midland	TX	79701	Delivered	Return Receipt - Electronic, Certified Mail	2024-07-19 12:06 PI
314869904300123582098	2024-07-16 2:14 PM	10154.0011foxtail	Coert Holdings 1, LLC		Greenwich	CT	06830	Delivered	Return Receipt - Electronic, Certified Mail	
9314869904300123582081	2024-07-16 2:14 PM	10154.0011foxtail	Charles A. Stoddard		Houston	TX	77063	Delivered	Return Receipt - Electronic, Certified Mail	2024-07-24 4:05 PM
314869904300123582074	2024-07-16 2:14 PM	10154.0011foxtail	Charles A. Stoddard		Allen	TX	75002	Undelivered	Return Receipt - Electronic, Certified Mail	
9314869904300123582067	2024-07-16 2:14 PM	10154.0011foxtail	BMD Exploration, LLC		Williston Park	NY	11596	Undelivered	Return Receipt - Electronic, Certified Mail	
9314869904300123582050	2024-07-16 2:14 PM	10154.0011foxtail	Occidental Permian Limited Partnership		Houston	TX	77046	Delivered	Return Receipt - Electronic, Certified Mail	

### LEGAL NOTICE July 7, 2024

Sworn and subscribed to before me this 7th day of July 2024.

ussieRuthRas

leussell

My commission expires

Affidavit of Publication

CASE NO. 24661: Notice to all affected parties, as well as helrs and devisees of: Cockletiatal Permisan Limited Partnership; VPD New Mexico, LLC of Titanium Exploration Partners, LLC; T.H. McErvain Oil & Gas LLLP; Thomaston, LLC; Wing Resources VII, LLC; Marathon Oil Permian, LLC; Chartes A. Stoddard; St.Ul., Ltd.; Jul. Exploration LLC; Wing Resources VII, LLC; Marathon Oil Permian, LLC; Chartes A. Stoddard; St.Ul., Ltd.; Jul. Exploration LLC; Wing Resources VII, LLC; Marathon Oil Permian, LLC; Chartes A. Stoddard; St.Ul., Ltd.; Jul. Exploration LLC; Wing Resources VII, LLC; Marathon Oil Permian, LLC; Chartes A. Stoddard; St.Ul., Ltd.; Jul. Exploration LLC; Wing Resources VII, LLC; Marathon Oil Permian, LLC; Chartes A. Stoddard; St.Ul., Ltd.; Jul. Exploration LLC; Wing Resources VII, LLC; Marathon Oil Permian, LLC; Chartes A. Stoddard; St.Ul., Ltd.; Jul. Exploration LLC; Wing Resources VII, LLC; Marathon Oil Permian, LLC; Chartes A. Stoddard; St.Ul., Ltd.; Jul. Exploration LLC; Wing Resources VII, LLC; Marathon Oil Permian, LLC; Chartes A. Stoddard; St.Ul., Ltd.; Jul. Exploration LLC; Wing Resources VII, LLC; Marathon Oil Permian, LLC; Chartes A. Stoddard; St.Ul., Ltd.; Jul. Exploration LLC; Wing Resources VII, LLC; Marathon Oil Permian, LLC; Chartes A. Stoddard; St.Ul., Ltd.; Jul. Exploration Llcc; Wing Resources VII, LLC; Marathon Oil Permian, LLC; Chartes A. State of New Mexico.

STATE OF NEW MEXICO
COUNTY OF LEA

I. Daniel Russell, Publisher of the Hobbs
News-Sun, a newspaper published at Hobbs, New Mexico, solemnly swear that the clipping attached hereto was publisher of the Will Will All State Comm 80 HI wells to be horizonated with the dedicated to the Foxtall State Com 70 HI and the clipping attached hereto was publisher designation of Franklin Mountain Energy 3, LLC as operator of the wells, and a 200% charge for risk involved in the regular and entire issue of said wells, the allocation of these costs as well as the actual operating costs and charges of the State Common the S

the eighing attached hereto was published segment in the regular and entire issue of said newspaper, and not a supplement thereof for a period of 1 issue(s).

CASE NO. 24662: Notice to all affected parties, as well as heirs and devisees of: Occidental Permian Interest of the period of 1 issue(s).

CASE NO. 24662: Notice to all affected parties, as well as heirs and devisees of: Occidental Permian Interest permi

approxinately. 17 miles west of Hobbs, New Mexico.

CASE NO..24663: Notice to all affected parties, as well as heirs and devisees of: VPD New Mexico, LC cfo Titanium: Exployation Partners, LLC; T.H. McElvain Oil & Gas LLLP; Thomaston, LLC; Wing Resources VII, LLC; Marathon Oil Permian, LLC; Charles A. Stoddard; SLVL, Ld.; and State of New Mexico of the Application of Franklin Mountain Energy 3, LLC for computatory pooling, Lea County, New Mexico. The State of New Mexico through its Oil Conservation Division hereby gives notice that the Division will conduct a public hearing at 8:30 a.m. on July 25, 2024 to consider this application. The hearing will be conducted in a hybrid fashlon, both in-person at the Energy, Minerals, Naturia Resources Department, Wendell Chine Bullding, Pecos Hall, 1220 South St. Francis Drive, 1st Floor, Sarria Fe/NM 8756 and via a virtual meeting platform: To participate in the electronic hearing, see the instructions posted on the dockst ne hearing date: <a href="https://docs.public.nlm.ni.n

My commission expires
January 29, 2027

(Seal) STATE OF NEW MEXICO
NOTARY PUBLIC
GUSSIE RUTH BLACK
COMMISSION # 1087528
COMMISSION EXPIRES 01/29/2027

This newspaper is duly qualified to publicegal notices or advertisements within to meaning of Section 3. Chapter 167. Law, 1937 and payment of fees for said public has been made.

Hobbs, New, Mexico.

CASE.NO. 24665: Notice to all affected parties, as well as heirs and devisees of: VPD New Mexico, LC; Wing Mexico.

CASE.NO. 24664: Notice to all affected parties, as well as heirs and devisees of: VPD New Mexico, LC; Wing Mexico, The State of New Mexico through the control of the Commission of the EZ Wing equivalent). Township 18 South, Range 35 East, n.M.P.M., Lea whell is expected to be ornibodox. Also to be considered will be the cost of drilling and completing said wells. Said area is located approximately 17 miles well of parties of the special guilt to the Foxtal State Commission designation of Franklin Mountain Energy 3, LLC as operator of the wells and early and completing said wells. Said area is located approximately 17 miles wells, and a 200% charge for risk involved in drilling said wells. Said area is located approximately 17 miles wells, and a 200% charge for risk involved in drilling said wells. Said area is located approximately 17 miles wells, and a 200% charge for risk involved in drilling said wells. Said area is located approximately 17 miles wells, and a 200% charge for risk involved in drilling said wells. Said area is located approximately 17 miles wells, and a 200% charge for risk involved in drilling said wells. Said area is located approximately 17 miles wells, and a 200% charge for risk involved in drilling said wells. Said area is located approximately 17 miles wells, and a 200% charge for risk involved in drilling said wells. Said area is located approximately 17 miles wells, and a 200% charge for risk involved in drilling said wells. Said area is

wells. Said area is located approximately 17 miles west of Hobbs, New Mexico.

CASE NO. 24665: Notice to all affected parties, as well as helrs and devigees of: Northern Oil and Gas, Inc.; Great Western Drilling LTD; Mary Louise Galbreath, as her separate property; Coert Holdings 1, LLC; Jean Ann Pepper Johnson: The Brady Family Truat. UP June 1, 1124; Curtis W. Mewbourne, Trustee; Thomaston, LLC; Wing Resources VII, LLC; Wartstein Oil Bermian LLC; Colgate Energy Management, LLC; McCombs Energy, Ltd.; PRP Delawers Bealer, LLC; Marshall & Winston hits; BMD Exploration, LLC; Drew R. Scott Family Milmerals, LLC; SLVL, Ladd. A Stoddard; and State of New Mexico. Of the Application of Franklin Mountain Energy 3, Loc compulsory pooling, Les County, New Mexico. The State of New Mexico though its Qif Conservation Division hereby gives notice that the Division will conduct a public heering at 8:30 a.m. on July 25, 2024 to consider this application. The hearing will be conducted in a hybrid fashion, both in-person at the Energy, Minerals, Natural Resources Department, Wendell Chino Building, Pecos Hall, 1220 South St. Francis Drive, 15 Floor, Sarat Fe, NM 87505 and via a virtual meeting platform. To participate in the electronic hearing, see the instructions posterior of the hearing date. https://www.emmcd.nm.gov/locd/hearing-indenses else an order from the Division pooling all uncommitted infeiral interests within a 1319.69-acre. more pc less, Bone Spring horizontal spacing unit comprised of the W/2 E/2 of Section 3/2. Township 18 South, Range 35 East, and Loc/2 SWW NE/A, and the W/2 E/2 of Section 5 (W/2 E/2 of Section 3/2. Township 18 South, Range 35 East, SAN M.P.M., Lea County, New Mexico. Franklin seakes to addicate with a proposed first take point in the SWW SE/4 (Unit O) of Section 6 and a groposed last take point in the SWW SE/4 (Unit O) of Section 6 and a groposed last take point in the SWW Se/4 (Unit O) of Section 6 and a groposed last take point in the SWW Se/4 (Unit O) of Section 6 and a groposed last take po

approximately 17 miles west of Hobbs, New Mexico.

CASE NO. 2456s. Notice to all affected parties, as well as heirs and devisees of: Northern Oil and Gas, Inc.; Great Western Drilling LTD; Mary Louise Galbmath, as her separate property; Coert Holdings 1, LLC; Jean Ann Pepper Johnson; The Brady Family Trust, UD days 1, 1994, Mewhours and Daughters, LTD; Thomaston, LLC; Wing Resources Will, LLC; Marshall & Winston, Inc.; BMD Exploration, LLC; Orew R. Scott Family Minerals, LLC; Zung Energy, LLC; Jarshall & Winston, Inc.; BMD Exploration, LLC; Drew R. Scott Family Minerals, LLC; Zung Energy, LLC; Jarshall & Winston, Inc.; BMD Exploration, LLC; Drew R. Scott Family Minerals, LLC; Zung Energy, LLC; Jarshall & Winston, Inc.; BMD Exploration, LLC; Drew R. Scott Family Minerals, LLC; Zung Energy, LLC; Jarshall & Winston, Inc.; BMD Exploration Drever Primo Partners, LLC; Pagesus Research; LTC; Jarshall & Winston, Inc.; BMD Exploration Drever Primo Partners, LLC; Dressus Research; Jarshall & Winston, Inc.; BMD Exploration Drever Primo Partners, LLC; Dressus Research; Jarshall & Winston, Inc.; BMD Exploration Drever Primo Partners, LLC; Dressus Research; Jarshall & Winston, Inc.; BMD Exploration Drever Primo Partners, LLC; Dressus Research; Jarshall & Winston, Inc.; BMD Exploration Drever Primo Partners, LLC; Dressus Research; Jarshall & Winston, Inc.; BMD Exploration Drever Mexico of the Application of the