APPLICATION OF PERMIAN RESOURCES OPERATING, LLC TO EXTEND TIME TO COMMENCE DRILLING OPERATIONS, EDDY COUNTY, NEW MEXICO.

CASE NO. 24825 ORDER NO. R-23000

HEARING EXHIBITS

Exhibit A	A Self-Affirmed Statement of Ryan Curry	
A-1	Application & Proposed Notice	
A-2	Order No. R-23000	
Exhibit B	Self-Affirmed Statement of Dana S. Hardy	
B-1	Sample Notice Letter to All Interested Parties	
B-2	Notice Letter Chart	
B-3	Copies of Certified Mail Receipts and Returns	
B-4	Affidavit of Publication for September 17, 2024	

APPLICATION OF PERMIAN RESOURCES OPERATING, LLC TO EXTEND TIME TO COMMENCE DRILLING OPERATIONS, EDDY COUNTY, NEW MEXICO.

CASE NO. 24825 ORDER NO. R-23000

SELF-AFFIRMED STATEMENT OF RYAN CURRY

1. I am a Senior Landman with Permian Resources Operating, LLC ("Permian Resources" or "Applicant"). I am over 18 years of age, have personal knowledge of the matters addressed herein, and am competent to provide this Self-Affirmed Statement. I have previously testified before the New Mexico Oil Conservation Division ("Division") and my qualifications as an expert in petroleum land matters were accepted and made a matter of record.

2. I am familiar with the land matters involved in the above-reference case. Copies of Permian Resources' application and proposed hearing notice are attached as **Exhibit A-1**.

3. The Division issued Order No. R-23000 in Case No. 23925 on January 10, 2024, approving a 640-acre, more or less, standard horizontal spacing unit comprised of the S/2 of Sections 35 and 36, Township 19 South, Range 29 East, Eddy County, New Mexico ("Unit"), and designating Applicant as operator of the Unit. A copy of the Order is attached as **Exhibit A-2**.

4. The Order further pooled all uncommitted interests within the Wolfcamp formation, underlying the Unit and dedicated the Unit to the Silver Bar 35-36 Fed State Com 202H well ("Well").

Permian Resources Operating, LLC Case No. 24825 Exhibit A The Order requires Permian Resources to commence drilling the Well within one
 (1) year of the date of the Order unless Permian Resources obtains a time extension from the
 Division Director for good cause shown.

6. Permian Resources' ability to commence drilling the Well has been impacted by changes in its development plan and the need to co-develop this unit with offset acreage to prevent waste. Co-development reduces the risk of parent-child effects and also reduces drilling and completion costs by avoiding the need to dispatch multiple teams at different times.

7. Permian Resources plans to codevelop the acreage included in Case Nos. 24823, 24824, 24825, 24821, 24822, 24819 and 24818, which are currently pending before the Division and involve units located in Sections 35 and 36, Township 19 South, Range 29 East. Case Nos. 24818 and 24819 involve new pooling applications, while the remainder of the cases involve extension requests. Permian Resources' ability to co-develop the acreage depends on the issuance of pooling orders in Case Nos. 24818 and 24819. Therefore, good cause exists for an extension of the deadline to commence drilling.

8. Permian Resources requests that the Division extend the deadline to commence drilling the Well to January 10, 2026.

9. Permian Resources further requests the other provisions of the Order remain in force and effect.

10. Permian Resources is in good standing under the statewide rules and regulations.

11. In my opinion, the granting of Permian Resources' application would best serve the interests of conservation, the protection of correlative rights, and the prevention of waste.

12. I understand this Self-Affirmed Statement will be used as written testimony in this

2

case. I affirm that my testimony above is true and correct and is made under penalty of perjury under the laws of the State of New Mexico. My testimony is made as of the date handwritten next to my signature below.

<u>93</u> Cenz Ryan Curry

9/18/24 Date

APPLICATION OF PERMIAN RESOURCES OPERATING, LLC TO EXTEND TIME TO COMMENCE DRILLING OPERATIONS, EDDY COUNTY, NEW MEXICO.

Case No. 24825 Order No. R-23000

APPLICATION

Permian Resources Operating, LLC (OGRID No. 372165) ("Permian Resources" or "Applicant") files this application with the Oil Conservation Division ("Division") requesting a one-year extension of time to commence drilling the well authorized by Order No. R-23000. In support of its application, Applicant states the following.

1. The Division issued Order No. R-23000 in Case No. 23925 on January 10, 2024, approving a 640-acre, more or less, standard horizontal spacing unit comprised of the S/2 of Sections 35 and 36, Township 19 South, Range 29 East, Eddy County, New Mexico ("Unit"), and designating Applicant as operator of the Unit.

2. The Order further pooled all uncommitted interests within the Wolfcamp formation, underlying the Unit and dedicated the Unit to the Silver Bar 35-36 Fed State Com 202H well ("Well").

The Order requires Permian Resources to commence drilling the Well within one
 (1) year of the date of the Order unless Permian Resources obtains a time extension from the Division Director for good cause shown.

4. Applicant's ability to commence drilling the Well has been impacted by changes in its development plan and the need to co-develop this unit with offset acreage.

5. Good cause exists for the requested extension.

Permian Resources Operating, LLC Case No. 24825 Exhibit A-1 6. Accordingly, Applicant requests that the Division extend the deadline to commence drilling the Well to January 10, 2026.

WHEREFORE, Permian Resources requests that this application be set for hearing on October 3, 2024, and after notice and hearing, the Division extend the deadline for Permian Resources to commence drilling the Well until January 10, 2026.

Respectfully submitted,

HINKLE SHANOR LLP

/s/ Dana S. Hardy Dana S. Hardy Jaclyn M. McLean Dylan M. Villescas P.O. Box 2068 Santa Fe, NM 87504-2068 Phone: (505) 982-4554 Facsimile: (505) 982-8623 dhardy@hinklelawfirm.com jmclean@hinklelawfirm.com dvillescas@hinklelawfirm.com Counsel Permian Resources Operating, LLC Application of Permian Resources Operating, LLC to Extend Time to Commence Drilling Operations, Eddy County, New Mexico. The Division issued Order No. R-23000 ("Order") in Case No. 23925. The Order: approved a 640-acre, more or less, standard horizontal spacing unit comprised of the S/2 of Sections 35 and 36, Township 19 South, Range 29 East, Eddy County, New Mexico ("Unit"); pooled uncommitted interests within the Wolfcamp formation; dedicated the Unit to the Silver Bar 35-36 Fed State Com 202H well ("Well"); and designated Applicant as the operator of the Unit and the Well. The Order requires Applicant to commence drilling the Well within one year of the date of the Order. Applicant requests that the Division extend the deadline to commence drilling the Well until January 10, 2026. The Well is located approximately 13 miles northeast of Carlsbad, New Mexico.

STATE OF NEW MEXICO ENERGY, MINERALS AND NATURAL RESOURCES DEPARTMENT OIL CONSERVATION DIVISION

IN THE MATTER OF APPLICATION FOR COMPULSORY POOLING SUBMITTED BY PERMIAN RESOURCES OPERATING, LLC

CASE NO. 23925 ORDER NO. R-23000

ORDER

The Director of the New Mexico Oil Conservation Division ("OCD"), having heard this matter through a Hearing Examiner on November 2, 2023, and after considering the testimony, evidence, and recommendation of the Hearing Examiner, issues the following Order.

FINDINGS OF FACT

- 1. Permian Resources Operating, LLC ("Operator") submitted an application ("Application") to compulsory pool the uncommitted oil and gas interests within the spacing unit ("Unit") described in Exhibit A. Operator seeks to be designated the operator of the Unit.
- 2. Operator will dedicate the well(s) described in Exhibit A ("Well(s)") to the Unit.
- 3. Operator proposes the supervision and risk charges for the Well(s) described in Exhibit A.
- 4. Operator identified the owners of uncommitted interests in oil and gas minerals in the Unit and provided evidence that notice was given.
- 5. The Application was heard by the Hearing Examiner on the date specified above, during which Operator presented evidence through affidavits in support of the Application. No other party presented evidence at the hearing.

CONCLUSIONS OF LAW

- 6. OCD has jurisdiction to issue this Order pursuant to NMSA 1978, Section 70-2-17.
- 7. Operator is the owner of an oil and gas working interest within the Unit.
- 8. Operator satisfied the notice requirements for the Application and the hearing as required by 19.15.4.12 NMAC.
- 9. OCD satisfied the notice requirements for the hearing as required by 19.15.4.9 NMAC.
- 10. Operator has the right to drill the Well(s) to a common source of supply at the depth(s) and location(s) in the Unit described in Exhibit A.

Permian Resources Operating, LLC Case No. 24825 Exhibit A-2

- 11. The Unit contains separately owned uncommitted interests in oil and gas minerals.
- 12. Some of the owners of the uncommitted interests have not agreed to commit their interests to the Unit.
- 13. The pooling of uncommitted interests in the Unit will prevent waste and protect correlative rights, including the drilling of unnecessary wells.
- 14. This Order affords to the owner of an uncommitted interest the opportunity to produce his just and equitable share of the oil or gas in the pool.

ORDER

- 15. The uncommitted interests in the Unit are pooled as set forth in Exhibit A.
- 16. The Unit shall be dedicated to the Well(s) set forth in Exhibit A.
- 17. Operator is designated as operator of the Unit and the Well(s).
- 18. If the location of a well will be unorthodox under the spacing rules in effect at the time of completion, Operator shall obtain the OCD's approval for a non-standard location in accordance with 19.15.16.15(C) NMAC.
- 19. If the Unit is a non-standard horizontal spacing unit which has not been approved under this Order, Operator shall obtain the OCD's approval for a non-standard horizontal spacing unit in accordance with 19.15.16.15(B)(5) NMAC.
- 20. The Operator shall commence drilling the Well(s) within one year after the date of this Order, and complete each Well no later than one (1) year after the commencement of drilling the Well.
- 21. This Order shall terminate automatically if Operator fails to comply with Paragraph 20 unless Operator obtains an extension by amending this Order for good cause shown.
- 22. The infill well requirements in 19.15.13.9 NMAC through 19.15.13.12 NMAC shall be applicable.
- 23. Operator shall submit each owner of an uncommitted working interest in the pool ("Pooled Working Interest") an itemized schedule of estimated costs to drill, complete, and equip the well ("Estimated Well Costs").
- 24. No later than thirty (30) days after Operator submits the Estimated Well Costs, the owner of a Pooled Working Interest shall elect whether to pay its share of the Estimated Well Costs or its share of the actual costs to drill, complete and equip the well ("Actual Well Costs") out of production from the well. An owner of a Pooled Working Interest who elects to pay its share of the Estimated Well Costs shall

CASE NO. 23925 ORDER NO. R-23000 render payment to Operator no later than thirty (30) days after the expiration of the election period, and shall be liable for operating costs, but not risk charges, for the well. An owner of a Pooled Working Interest who fails to pay its share of the Estimated Well Costs or who elects to pay its share of the Actual Well Costs out of production from the well shall be considered to be a "Non-Consenting Pooled Working Interest."

- 25. No later than one hundred eighty (180) days after Operator submits a Form C-105 for a well, Operator shall submit to each owner of a Pooled Working Interest an itemized schedule of the Actual Well Costs. The Actual Well Costs shall be considered to be the Reasonable Well Costs unless an owner of a Pooled Working Interest files a written objection no later than forty-five (45) days after receipt of the schedule. If an owner of a Pooled Working Interest files a timely written objection, OCD shall determine the Reasonable Well Costs after public notice and hearing.
- 26. No later than sixty (60) days after the expiration of the period to file a written objection to the Actual Well Costs or OCD's order determining the Reasonable Well Costs, whichever is later, each owner of a Pooled Working Interest who paid its share of the Estimated Well Costs shall pay to Operator its share of the Reasonable Well Costs that exceed the Estimated Well Costs, or Operator shall pay to each owner of a Pooled Working Interest who paid its share of the Estimated Well Costs that exceed the Estimated Well Costs its share of the Estimated Well Costs that exceed the Reasonable Well Costs its share of the Estimated Well Costs that exceed the Reasonable Well Costs.
- 27. The reasonable charges for supervision to drill and produce a well ("Supervision Charges") shall not exceed the rates specified in Exhibit A, provided however that the rates shall be adjusted annually pursuant to the COPAS form entitled "Accounting Procedure-Joint Operations."
- 28. No later than within ninety (90) days after Operator submits a Form C-105 for a well, Operator shall submit to each owner of a Pooled Working Interest an itemized schedule of the reasonable charges for operating and maintaining the well ("Operating Charges"), provided however that Operating Charges shall not include the Reasonable Well Costs or Supervision Charges. The Operating Charges shall be considered final unless an owner of a Pooled Working Interest files a written objection no later than forty-five (45) days after receipt of the schedule. If an owner of a Pooled Working Interest files a timely written objection, OCD shall determine the Operating Charges after public notice and hearing.
- 29. Operator may withhold the following costs and charges from the share of production due to each owner of a Pooled Working Interest who paid its share of the Estimated Well Costs: (a) the proportionate share of the Supervision Charges; and (b) the proportionate share of the Operating Charges.
- 30. Operator may withhold the following costs and charges from the share of production due to each owner of a Non-Consenting Pooled Working Interest: (a)

CASE NO. 23925 ORDER NO. R-23000

Page 3 of 7

the proportionate share of the Reasonable Well Costs; (b) the proportionate share of the Supervision and Operating Charges; and (c) the percentage of the Reasonable Well Costs specified as the charge for risk described in Exhibit A.

- 31. Operator shall distribute a proportionate share of the costs and charges withheld pursuant to paragraph 30 to each Pooled Working Interest that paid its share of the Estimated Well Costs.
- 32. Each year on the anniversary of this Order, and no later than ninety (90) days after each payout, Operator shall provide to each owner of a Non-Consenting Pooled Working Interest a schedule of the revenue attributable to a well and the Supervision and Operating Costs charged against that revenue.
- 33. Any cost or charge that is paid out of production shall be withheld only from the share due to an owner of a Pooled Working Interest. No cost or charge shall be withheld from the share due to an owner of a royalty interests. For the purpose of this Order, an unleased mineral interest shall consist of a seven-eighths (7/8) working interest and a one-eighth (1/8) royalty interest.
- 34. Except as provided above, Operator shall hold the revenue attributable to a well that is not disbursed for any reason for the account of the person(s) entitled to the revenue as provided in the Oil and Gas Proceeds Payment Act, NMSA 1978, Sections 70-10-1 *et seq.*, and relinquish such revenue as provided in the Uniform Unclaimed Property Act, NMSA 1978, Sections 7-8A-1 *et seq.*
- 35. The Unit shall terminate if (a) the owners of all Pooled Working Interests reach a voluntary agreement; or (b) the well(s) drilled on the Unit are plugged and abandoned in accordance with the applicable rules. Operator shall inform OCD no later than thirty (30) days after such occurrence.
- 36. OCD retains jurisdiction of this matter for the entry of such orders as may be deemed necessary.

STATE OF NEW MEXICO OIL CONSERVATION DIVISION

Date: <u>1/10/2024</u>

DYLAN M-FUGE DIRECTOR (ACTING) DMF/hat

Exhibit A

COMPULSORY POOLING APPLICATION CHECKLIST ALL INFORMATION IN THE APPLICATION MUST BE SUPPORTED BY SIGNED AFFIDAVITS			
Hearing Date	October 5, 2023		
Applicant	Permian Resources Operating, LLC		
Designated Operator & OGRID (affiliation if applicable)	OGRID No. 372165		
Applicant's Counsel:	Hinkle Shanor LLP		
Case Title:	Application of Permian Resources Operating, LLC for Compulsory Pooling, Eddy County, New Mexico.		
Entries of Appearance/Intervenors:	Northern Oil and Gas, Inc.		
Well Family	Silver Bar		
Formation/Pool			
Formation Name(s) or Vertical Extent:	Wolfcamp		
Primary Product (Oil or Gas):	Oil		
Pooling this vertical extent:	Wolfcamp		
Pool Name and Pool Code:	Parkway; Wolfcamp pool (Code 49637)		
Well Location Setback Rules:	Statewide		
Spacing Unit			
Type (Horizontal/Vertical)	Horizontal		
Size (Acres)	640-acres		
Building Blocks:	Quarter-quarter		
Orientation:	West to East		
Description: TRS/County	S/2 of Sections 35 and 36, Township 19 South, Range 29 East, Eddy County, New Mexico.		
Standard Horizontal Well Spacing Unit (Y/N), If No, describe <u>and is</u> approval of non-standard unit requested in this application?	Yes		
Other Situations			
Depth Severance: Y/N. If yes, description	N/A		
Proximity Tracts: If yes, description Proximity Defining Well: if yes, description	Yes, the completed interval of the Silver Bar 35-36 Fed State Com 202H well will be located within 330' of the quarter-quarter section line separating the N/2 S/2 and S/2 S/2 of Sections 35 and 36 to allow for the creation of a standard 640-acre horizontal spacing unit. Silver Bar 35-36 Fed State 202H		
Applicant's Ownership in Each Tract	Exhibit A-3		
Well(s) Name & API (if assigned), surface and bottom hole location, footages, completion target, orientation, completion status (standard or non-standard)	Add wells as needed		
Well #1 Released to Imaging: 11/6/2023 2:54:34 PM	Silver Bar 35-36 Fed State Com 202H (API #) SHL: 909' FSL & 358' FEL (Unit P), Section 34, T19S, R29E BHL: 1,647' FSL & 100' FEL (Unit I), Section 36, T19S, R29E Completion Target: Wolfcamp (9,430' TVD)		

CASE NO. 23925 ORDER NO. R-23000

•

<i>eccived by OCD: 11/6/2023 2:49:21 PM</i> Well #2	Page 5 of 12 Silver Bar 35-36 Fed State Com 203H (API #) SHL: 969' FSL & 358' FEL (Unit P), Section 34, T19S, R29E BHL: 330' FSL & 100' FEL (Unit P), Section 36, T19S, R29E Completion Target: Wolfcamp (9,935' TVD)
Horizontal Well First and Last Take Points	Exhibit A-2
Completion Target (Formation, TVD and MD)	Exhibit A-4
AFE Capex and Operating Costs	
Drilling Supervision/Month \$	\$10,000.00
Production Supervision/Month \$	\$1,000.00
lustification for Supervision Costs	Exhibit A
Requested Risk Charge	200%
Notice of Hearing	
Proposed Notice of Hearing	Exhibit A-1
Proof of Mailed Notice of Hearing (20 days before hearing)	Exhibit C-1, Exhibit C-2, Exhibit C-3
Proof of Published Notice of Hearing (10 days before hearing)	Exhibit C-4
Ownership Determination	
Land Ownership Schematic of the Spacing Unit	Exhibit A-3
Tract List (including lease numbers and owners)	Exhibit A-3
f approval of Non-Standard Spacing Unit is requested, Tract List (including lease numbers and owners) of Tracts subject to notice requirements.	N/A
Pooled Parties (including ownership type)	Exhibit A-3
Unlocatable Parties to be Pooled	N/A
Ownership Depth Severance (including percentage above & below)	Exhibit A-3
loinder	
Sample Copy of Proposal Letter	Exhibit A-4
List of Interest Owners (ie Exhibit A of JOA)	Exhibit A-3
Chronology of Contact with Non-Joined Working Interests	Exhibit A-5
Overhead Rates In Proposal Letter	Exhibit A-4
Cost Estimate to Drill and Complete	Exhibit A-4
Cost Estimate to Equip Well	Exhibit A-4
Cost Estimate for Production Facilities	Exhibit A-4
Geology	
Summary (including special considerations)	Exhibit B
Spacing Unit Schematic	Exhibit B-1
Gunbarrel/Lateral Trajectory Schematic	Exhibit B-5
Well Orientation (with rationale)	Exhibit B
Farget Formation	Exhibit B
HSU Cross Section	Exhibit B-2

CASE NO. 23925 ORDER NO. R-23000

.

Received by OCD: 11/6/2023 2:49:21 PM	Page 6 of 128
C-102	Exhibit A-2
Tracts	Exhibit A-3
Summary of Interests, Unit Recapitulation (Tracts)	Exhibit A-3
General Location Map (including basin)	Exhibit B-1
Well Bore Location Map	Exhibit B-2
Structure Contour Map - Subsea Depth	Exhibit B-3
Cross Section Location Map (including wells)	Exhibit B-2
Cross Section (including Landing Zone)	Exhibit B-4
Additional Information	
Special Provisions/Stipulations	N/A
CERTIFICATION: I hereby certify that the information provide	d in this checklist is complete and accurate.
Printed Name (Attorney or Party Representative):	Dana S. Hardy
Signed Name (Attorney or Party Representative):	/s/ Dana S. Hardy
Date:	11/6/2023

Released to Imaging: 11/6/2023 2:54:34 PM

CASE NO. 23925 ORDER NO. R-23000

.

-

APPLICATION OF PERMIAN RESOURCES OPERATING, LLC TO EXTEND TIME TO COMMENCE DRILLING OPERATIONS, EDDY COUNTY, NEW MEXICO.

CASE NO. 24825 ORDER NO. R-23000

SELF-AFFIRMED STATEMENT OF DANA S. HARDY

 I am attorney in fact and authorized representative of Permian Resources Operating, LLC, the Applicant herein.

2. I am familiar with the Notice Letter attached as **Exhibit B-1** and caused the Notice Letter, along with the Application in this case, to be sent to the parties set out in the chart attached as **Exhibit B-2**.

3. Exhibit B-2 also provides the date each Notice Letter was sent and the date each return was received.

4. Copies of the certified mail green cards and white slips are attached as Exhibit B-3 as supporting documentation for proof of mailing and the information provided on Exhibit B-2.

5. On September 17, 2024, I caused a notice to be published to all interested parties in the Carlsbad Current-Argus. An Affidavit of Publication from the Legal Clerk of the Carlsbad Current-Argus along with a copy of the notice publication, is attached as **Exhibit B-4**.

6. I understand this Self-Affirmed Statement will be used as written testimony in the subject cases. I affirm that my testimony above is true and correct and is made under penalty of perjury under the laws of the State of New Mexico. My testimony is made as of the date handwritten next to my signature below.

<u>/s/ Dana S. Hardy</u> Dana S. Hardy September 25, 2024 Date

> Permian Resources Operating, LLC Case No. 24825 Exhibit B



HINKLE SHANOR LLP

ATTORNEYS AT LAW P.O. BOX 2068 SANTA FE, NEW MEXICO 87504 505-982-4554 (FAX) 505-982-8623

September 11, 2024

WRITER: Dana S. Hardy, Partner dhardy@hinklelawfirm.com

<u>VIA CERTIFIED MAIL</u> <u>RETURN RECEIPT REQUESTED</u>

TO ALL PARTIES ENTITLED TO NOTICE

Re: Case No. 24825 – Application of Permian Resources Operating, LLC to Extend Time to Commence Drilling Operations, Eddy County, New Mexico.

To whom it may concern:

This letter is to advise you that the enclosed application was filed with the New Mexico Oil Conservation Division. The hearing will be conducted on **October 3, 2024**, beginning at 8:15 a.m.

The hearing will be conducted in a hybrid fashion, both virtually and in-person at the Energy, Minerals, Natural Resources Department, Wendell Chino Building, Pecos Hall, 1220 South St. Francis Drive, 1st Floor, Santa Fe, NM 87505. To participate virtually, see the instructions posted on the OCD Hearings website: <u>https://www.emnrd.nm.gov/ocd/hearing-info/</u>. You are not required to attend this hearing, but as an owner of an interest that may be affected by this application, you may appear and present testimony. Failure to appear at that time and become a party of record will preclude you from challenging the matter at a later date.

Pursuant to Division Rule 19.15.4.13.B, a party who intends to present evidence at the hearing shall file a pre-hearing statement and serve copies on other parties, or the attorneys of parties who are represented by counsel, at least four business days in advance of a scheduled hearing, but in no event later than 5:00 p.m. Mountain Time, on the Thursday preceding the scheduled hearing date. The statement must be submitted through the OCD E-Permitting system (https://wwwapps.emnrd.nm.gov/ocd/ocdpermitting/) or via e-mail to ocd.hearing@emnrd.nm.gov and should include: the names of the parties and their attorneys, a concise statement of the case, the names of all witnesses the party will call to testify at the hearing, the approximate time the party will need to present its case, and identification of any procedural matters that are to be resolved prior to the hearing.

If you have any questions about this application, please contact Ryan Curry, Senior Landman at Permian Resources Operating, LLC, via e-mail at.ryan.curry@permianres.com if you have any questions regarding this matter.

Sincerely,

/s/ Dana S. Hardy Dana S. Hardy

Permian Resources Operating, LLC Case No. 24825 Exhibit B-1

Enclosure

PO BOX 10 ROSWELL, NEW MEXICO 88202 (575) 622-6510 FAX (575) 623-9332 7601 JEFFERSON ST NE · SUITE 180 ALBUQUERQUE, NEW MEXICO 87109 505-858-8320 (FAX) 505-858-8321 PO BOX 2068 SANTA FE, NEW MEXICO 87504 (505) 982-4554 FAX (505) 982-8623

APPLICATION OF PERMIAN RESOURCES OPERATING, LLC TO EXTEND TIME TO COMMENCE DRILLING OPERATIONS, EDDY COUNTY, NEW MEXICO.

CASE NO. 24825 ORDER NO. R-23000

NOTICE LETTER CHART

PARTY	NOTICE LETTER SENT	RETURN RECEIVED
3SD Holdings, LLC	09/12/24	USPS Tracking
221 Doran Road	9589 0710 5270 1152 5455 83	09/25/2024: Item
Lovington, NM 88260		delivered 09/23/2024
Alpha Energy Partners, LLC	09/12/24	09/23/2024
PO Box 10701	9589 0710 5270 0752 4585 90	0,7,20,2021
Midland, TX 79702		
Ashley Dean Crow	09/12/24	09/25/2024
PO Box 97	9589 0710 5270 0751 2497 24	
Quanah, TX 79252		
Borica Oil, Inc.	09/12/24	09/18/2024
PO Drawer H	9589 0710 5270 0752 4585 83	
Ft. Sumner, NM 88119		
Byron Bachschmid	09/12/24	09/18/2024
1800 Hereford Blvd.	9589 0710 5270 0752 4585 76	
Midland, TX 79705		
Centennial LLC	09/12/24	09/19/2024
PO Box 1873	9589 0710 5270 1152 5481 19	
Roswell, NM 88202		
Charles J. Kinsolving	09/12/24	09/18/2024
HC 65 Box 209	9589 0710 5270 1152 5486 21	
Crossroads, NM 88114		
Chisos, Ltd.	09/12/24	09/23/2024
3355 W. Alabama	9589 0710 5270 0752 4585 52	
Ste 1200-B		
Houston, TX 77098		
DeVargas Street, LLC	09/12/24	09/18/2024
4613 Los Poblanos Cir NW	9589 0710 5270 0751 2497 00	
Albuquerque, NM 87107		
Devon Energy CO LP	09/12/24	09/23/2024
333 W. Sheridan Avenue	9589 0710 5270 0751 2494 10	
Oklahoma City, OK 73102		
Drusilla C. Cieszinski, Trustee of the	09/12/24	09/19/2024
Cieszinski Trust UA dated May 15, 2007	9589 0710 5270 0752 4586 06	
2737 81 st Street		
Lubbock, TX 79423		
Foundation Energy Fund V-B Holding, LLC	09/12/24	09/23/2024
5057 Keller Springs Road	9589 0710 5270 0751 2494 03	
Suite 650		
Addison, TX 75001		

Permian Resources Operating, LLC Case No. 24825 Exhibit B-2

APPLICATION OF PERMIAN RESOURCES OPERATING, LLC TO EXTEND TIME TO COMMENCE DRILLING OPERATIONS, EDDY COUNTY, NEW MEXICO.

CASE NO. 24825 ORDER NO. R-23000

NOTICE LETTER CHART

Francis G. Tracey, III	09/12/24	09/19/2024
PO Box 868	9589 0710 5270 1152 5486 38	07/17/2024
Carlsbad, NM 88221-0868	7587 0710 5270 1152 5480 58	
Fredda C. Blair personal representative of the	09/12/24	USPS Tracking
Estate of L. Neil Burcham	9589 0710 5270 07 51 2493 97	09/25/2024:Item delivered
6765 Brahman Rd.	5565 6716 5276 67 51 2155 57	09/14/2024
Las Cruces, NM 88012		07/11/2021
Hanson Operating Company, Inc.	09/12/24	09/19/2024
PO Box 1515	9589 0710 5270 0751 2493 8 0	07/17/2024
Roswell, NM 88202-1515	<i>5567 0710 5270 0751 2455 8 0</i>	
Jonathan M. Cieszinski	09/12/24	09/19/2024
$2737 81^{\text{st}}$ Street	9589 0710 5270 0751 2497 31	09/19/2024
	<i>5367 0710 5270 0751 2477 51</i>	
Lubbock, TX 79423	09/12/24	LICDS Treating
Jose E. Rodriguez PO Box 691284		USPS Tracking 09/25/2024: Returned to
	9589 0710 5270 1152 5486 76	
Houston, TX 77269-1284	09/12/24	Sender 09/14/2024
Marilyn Burcham 665 La Melodia Dr.	9589 0710 5270 0752 4585 69	USPS Tracking 09/25/2024: Item returned
	9389 0/10 32/0 0/32 4383 69	
Las Cruces, NM 88011-7097	00/10/24	to Sender 09/14/2024
Northern Oil and Gas, Inc.	09/12/24	USPS Tracking
4350 Baker Rd.	9589 0710 5270 1152 5486 52	09/25/2024: Item
Suite 400		delivered 09/17/2024
Minnetonka, MN 55343	00/10/24	
Patrick J. Morello and Alice M. Morello,	09/12/24	USPS Tracking
Trustees of the Patrick J. Morello and Alice M.	9589 0710 5270 1152 5486 45	09/25/2024: Item
Morello Trust		delivered 09/16/2024
3534 Gettysburg Place		
Jefferson City, MO 65109	00/10/24	00/10/2024
Penroc Oil Corporation	09/12/24	09/19/2024
PO Box 2769	9589 0710 5270 1152 5486 83	
Hobbs, NM 88241	00/10/24	00/20/2024
Robert Levers Dale and Patricia Joan Dale, Co-	09/12/24	09/20/2024
Trustees of the Robert Levers Dale and Patricia	9589 0710 52700751 2497 17	
Joan Dale Trust		
15419 Peach Hill Rd.		
Saratoga, CA 95070	00/12/24	00/24/2024
Rockport Oil and Gas, LLC	09/12/24	09/24/2024
800 Berring Dr.	9589 0710 5270 1152 5486 69	Returned to
Suite 305		Sender09/19/20243
Houston, TX 77057		

APPLICATION OF PERMIAN RESOURCES OPERATING, LLC TO EXTEND TIME TO COMMENCE DRILLING OPERATIONS, EDDY COUNTY, NEW MEXICO.

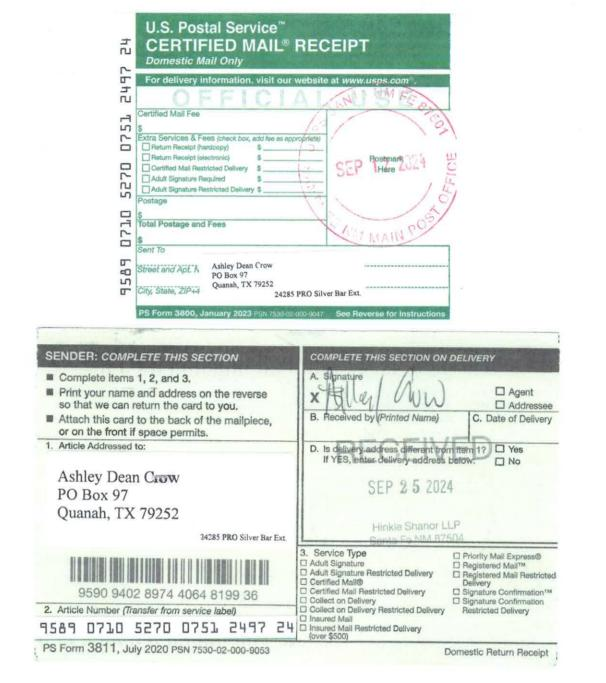
CASE NO. 24825 ORDER NO. R-23000

NOTICE LETTER CHART

T.Z. Jennings 3968 Cottonwood Ln. Roswell, NM 88203	09/12/24 9589 0710 5270 1152 5486 14	09/19/2024
Tilden Capital Operating II, LP 3100 W 7 th St Ste 240 Fort Worth, TX 76107	09/12/24 9589 0710 5270 1152 5486 07	09/19/2024

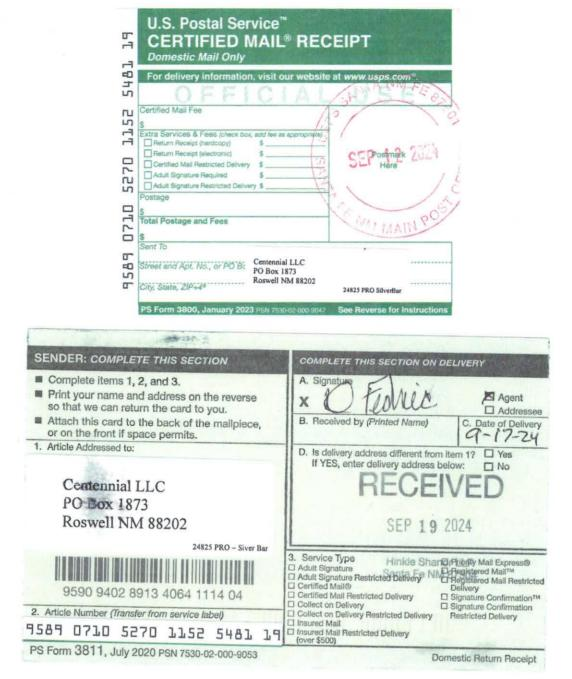


Permian Resources Operating, LLC Case No. 24825 Exhibit B-3



Received by OCD: 9/26/2024 8:23:12 AM	U.S. Postal Service [™] CERTIFIED MAIL	DECEIDT	Pa	ige 22 of 51
	Domestic Mail Only	RECEIPT		
	For delivery information, visit ou	website at www.usps.com		
	Certified Mail Fee	32		
	Extra Services & Fees (check box, add fee as Return Receipt (hardcopy) \$	appropriate)	h.	
	Return Receipt (electronic) \$ Certified Mail Restricted Delivery \$	SPostmark Luc Here	3	
	Adult Signature Required \$		1	
	Postage		4	
	Total Postage and Fees	MAIN P	07	
	С <u>\$</u>	MAIN		
	Sent To Borica Oil, Inc.			
	Street a PO Drawer H Ft. Sumner, NM 88119	p. p.		
	City, St. 24285 PRO Sil	ver Bar Ext.		
	PS Form 3800, January 2023 PSN 7530	02-000-9047 See Reverse for Instructio	ns	
	17			
SENDER: COM	PLETE THIS SECTION	COMPLETE THIS SECTION ON	DELACEDY	
	and the second	A. Signature	DELIVERY	
Complete item	e and address on the reverse	D. D. Mark	Agent	
so that we can	return the card to you.	× sul wer	Addressee	
Attach this can or on the front	d to the back of the mailpiece, If space permits,	B. Received by (Printed Name)	C. Date of Delivery	
1. Article Addressed		D. Is delivery address different fro	mitem 1? Yes	
	RECE	If YES, enter delivery address	below: INO	
Borice Gil,	Inc.	V has had		
PO Drawer	H SEP 18	2024		
Ft. Sumner				
5	24285 PRO Silver Barest	ortip		
T II WARMEN THE T	Santa Fe N	3.3 Service Type	Priority Mail Express®	
		Adult Signature Restricted Delivery Certified Mail®	 Registered Mail[™] Registered Mail Restricted Delivery 	
9590 940	02 8974 4064 8198 68	Certified Mail Restricted Delivery Collect on Delivery	□ Signature Confirmation™	
	Transfer from service label)	Collect on Delivery Restricted Delivery	Signature Confirmation Restricted Delivery	
0710	5270 0752 4585 83	 Insured Mail Restricted Delivery (over \$500) 		
3811, J	uly 2020 PSN 7530-02-000-9053		Innestic Return 1 nt	
3011,3	uly 2020 PON 1530-02-000-9053	-	Iomestic Return) nt	





eceived by OCD: 9/26/2024 8:23:12 AM	U.S. Postal Service [™] CERTIFIED MAIL [®] RECEIPT	
	Domestic Mail Only	n -
	5 OFFICIALS	eres a
	SEP lostmark Gentified Mail Restricted Delivery S	12M
	Adult Signature Required \$	2053
	Sent To Charles J. Kinsolving, as separate property HC 65 Box 209 Crossroads, NM 88114 City, State, 24285 PRO Silver Bar Ext.	
		and Handle and the
SENDER: COMP	PS Form 3800, January 2023 PSN 7/330-02-000-9947 See Reverse for in PLETE THIS SECTION COMPLETE THIS SECTION O	
 Complete items Print your name 	PLETE THIS SECTION s 1, 2, and 3. e and address on the reverse COMPLETE THIS SECTION O A. Signature X. Allerke, Allerke	N DELIVERY
 Complete items Print your name so that we can Attach this card 	PLETE THIS SECTION COMPLETE THIS SECTION O s 1, 2, and 3. A. Signature	N DELIVERY
 Complete items Print your name so that we can Attach this card or on the front Article Addressed Charles J. J. 	PLETE THIS SECTION COMPLETE THIS SECTION OF s 1, 2, and 3. A. Signature e and address on the reverse return the card to you. A. Signature d to the back of the mailpiece, if space permits. B. Received by (Printed Name) d to: D. Is delivery address different fn if YES, enter delivery address	N DELIVERY
 Complete items Print your name so that we can Attach this care or on the front Article Addressed Charles J. I as separate HC 65 Box 	PLETE THIS SECTION COMPLETE THIS SECTION OF s 1, 2, and 3. A. Signature e and address on the reverse return the card to you. A. Signature d to the back of the mailpiece, if space permits. B. Received by (Printed Name) h to: D. Is delivery address different fill YES, anter delivery address different fill YES, anter delivery address Kinsolving, property D. Is delivery address	N DELIVERY
 Complete items Print your name so that we can Attach this care or on the front Article Addressed Charles J. I as separate HC 65 Box 	PLETE THIS SECTION s 1, 2, and 3. e and address on the reverse return the card to you. d to the back of the mailpiece, if space permits. f to: Kinsolving, property a 209 b, NM 88114 24285 PRO Silver Bar Ext. 3. Service Type	N DELIVERY
 Complete items Print your name so that we can Attach this care or on the front Article Addressed Charles J. J as separate HC 65 Box Crossroads 9590 940 	PLETE THIS SECTION s 1, 2, and 3. e and address on the reverse return the card to you. d to the back of the mailpiece, if space permits. f to: Kinsolving, property property 209 y, NM 88114 24285 PRO Silver Bar Ext. COMPLETE THIS SECTION OF A. Signature X. Clouds Stature X. Signature X. Clouds Stature B. Received by (Printed Name) D. Is delivery address different find YES, anter delivery address SEP 1 8 20	N DELIVERY Addressee C. Date of Delivery com item 1? Yes below: No 24 C. Date of Delivery No 24 C. Date of Delivery C. Date of

Page 25 of 51

•



Received by OCD: 9/26/2024 8:23:12	U.S. Postal Service CERTIFIED MAIL Domestic Mail Only		Page 27 of 5
	For delivery information, visit of Certified Mail Fee S Certified Mail Fee S Certified Mail Fee S Certified Mail Fee S Certified Mail Restricted Delivery S Certified Mail Restricted Delivery S	A LAN INCOMPECTO	
1			
SENDE	R: COMPLETE THIS SECTION	COMPLETE THIS SECTION ON D	ELIVERY
Print so the	olete items 1, 2, and 3. your name and address on the reverse at we can return the card to you.	A. Signature X Carrel Fallinges	Agent
Attac or on	h this card to the back of the mailpiece, the front if space permits.	B. Received by (Printed Name)	C. Date of Delivery
4613	argas Street, LLC B Los Poblanos Cir NW Iquerque, NM 87107	SEP 1 8 2024	tem 1? ☐ Yes Igw: ☐ No
	24285 PRO Silver Bar Ex	Hinkle Shanor LLP	
2. Article	590 9402 8974 4064 8199 50 Number (Transfer from service label)	3. Service ByBeta FE NM 87504 Adult Signature Adult Signature Restricted Delivery Certified Mail Restricted Delivery Collect on Delivery Collect on Delivery Restricted Delivery Insured Mail	Priority Mail Express® Registered Mail™ Registered Mail Restricted Delivery Signature Confirmation Restricted Delivery
9589	0710 5270 0751 2497 00	Insured Mail Restricted Delivery (over \$500)	



Insured Mall

9589 0710 5270 0751 2494 10 Dissued Mail Restricted Delivery (over \$500) PS Form 3811, July 2020 PSN 7530-02-000-9053

Domestic Return Receipt

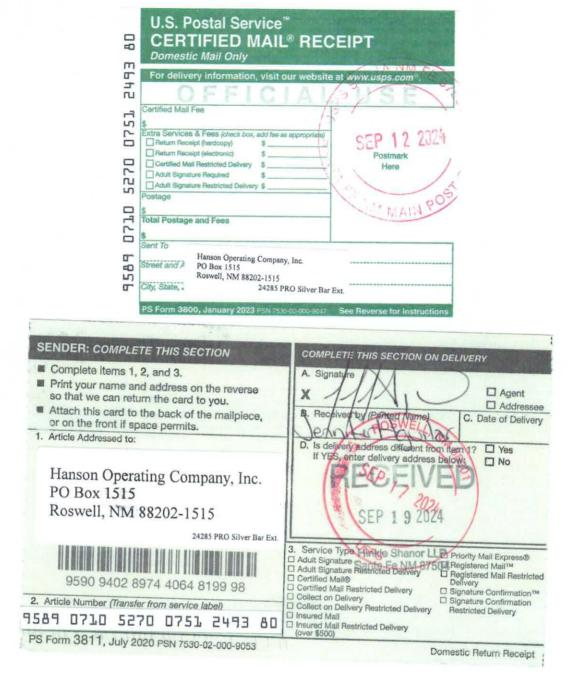






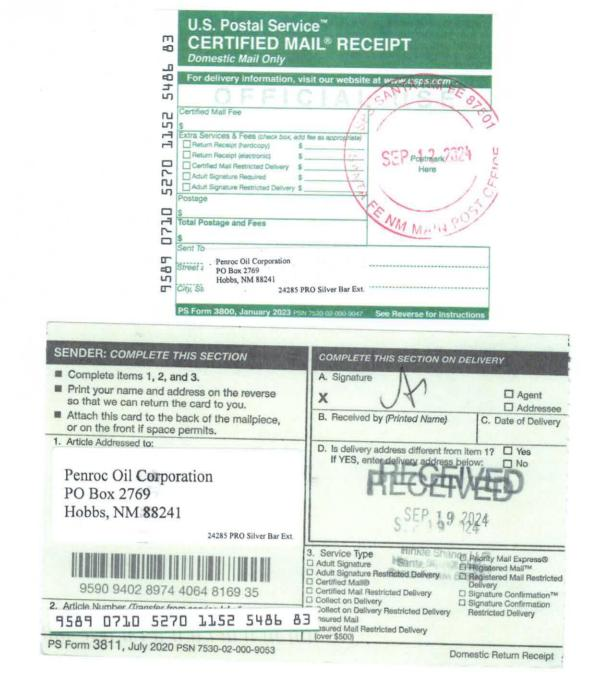






TE .	U.S. Postal Service [™] CERTIFIED MAIL [®] RECEIPT Domestic Mail Only
2497	For delivery information, visit our website at www.usps.com .
5270 0751	Certified Mail Fee S Extra Services & Fees (check box, add fee as approximate) Return Receipt (hardcopy) Return Receipt (electronic) Certified Mail Retricted Delivery Certified Mail Restricted Delivery Certified Mail Restrifed
0770	\$ Total Postage and Fees \$ Sent To
9509	Street and Apt. Jonathan M. Cieszinski 2737 81 ^a Street City, State, ZIP4 Lubbock, TX 79423 24285 PRO Silver Bar Ext.
	PS Form 3800 January 2023 PSN 7530 Avenue bisz

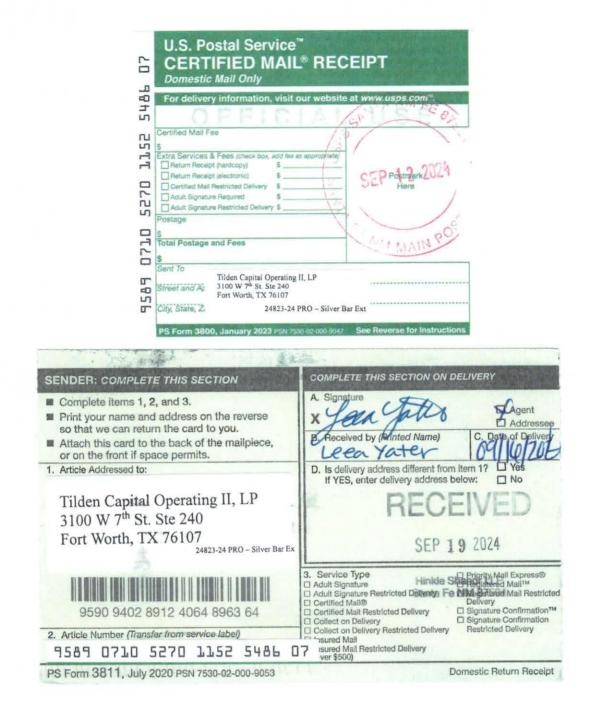




Received by OCD: 9/26/2024 8:23:12 .	U.S. Postal Service [™] CERTIFIED MAIL [®] Domestic Mail Only	RECEIPT	Page 35 of
	For delivery information, visit ou	r website at www.usps.com	
	Certified Mail Fee	a Joan Dale, Co-Trustees	
	Saratoga, CA 95070	5 PRO Silver Bar Ext.	-
	PS Form 3800, January 2023 PBN 7630	02-000-9047 See Røverse for Instructions	
SENDER:	COMPLETE THIS SECTION	COMPLETE THIS SECTION ON	DELIVERY
E Print you	e items 1, 2, and 3. Ir name and address on the reverse ve can return the card to you.	A. Signature X Dale MD	Agenit Addressee
Attach ti or on the	nis card to the back of the mailpiece, a front if space permits.	B. Received by (Printed Name)	C. Date of Delivery
Co-Tra Patricia 15419 I	dressed to: Levers Dale and Patricia Joan Dale, the Robert Levers Dale and Joan Dale Trust Peach Hill Rd. a, CA 95070 24285 PRO Silver Bar Ext.	D. Is delivery address different from If YES, enter delivery address b SEP 2 0 20	
	0 9402 8974 4064 8199 43 mber (Transfer from service label)	Certified Mail® Certified Mail® Certified Mail®	Priority Mail Express® Priority Mail Express® Registered Mail™ Registered Mail Restricted Delivery Signature Confirmation™ Signature Confirmation Restricted Delivery

•







For delivery information, vis	it our website al	www.usps.com".
rtified Mail Fee	IA 6	C PLANCE LES
ertified Mail Fee	19	
tra Services & Fees (check box, add fe Return Receipt (hardcopy) \$ _		1000
Return Receipt (electronic) \$	SANTA	SEPPostmark 2021 Here
prago	X	AVIT MAIN POS
tal Postage and Fees		MAINPO
SD Holdings, LL 221 Doran Road		Gar Ext.
	Peturn Receipt (electronic) \$	Return Receipt (electronic) \$ Cartified Mail Restricted Delivery \$ Jaduit Signature Restricted Delivery \$ Jaduit Signature Restricted Delivery \$ Jaduit Signature Restricted Delivery \$ Induit Signature Restricted Delivery \$ Stage \$ Int To 3SD Holdings, LLC Ceef and Apt. N 221 Doran Road Lovington, NM 88260 \$

USPS Tracking[®]

FAQs >

Page 40 of 51

Remove X

Tracking Number: 9589071052701152545583

Copy Add to Informed Delivery (https://informeddelivery.usps.com/)

Latest Update

Your item was picked up at the post office at 8:02 am on September 23, 2024 in LOVINGTON, NM 88260.

Get More Out of USPS Tracking:

USPS Tracking Plus[®]

Delivered Delivered, Individual Picked Up at Post Office LOVINGTON, NM 88260 September 23, 2024, 8:02 am

Reminder to Schedule Redelivery of your item September 22, 2024

Notice Left (No Authorized Recipient Available)

LOVINGTON, NM 88260 September 17, 2024, 3:52 pm

In Transit to Next Facility September 16, 2024

Held at Post Office, At Customer Request LOVINGTON, NM 88260 September 16, 2024, 5:37 pm

Departed USPS Regional Facility

LUBBOCK TX DISTRIBUTION CENTER

Feedback

	S. Postal Service [™] ERTIFIED MAIL [®] RECEIPT mestic Mail Only
E 5	r delivery information, visit our website at www.usps.com .
	Red Mail Fee 3 Services & Fees (check box, add fee as appropriate) leturn Receipt (hardcopy) 5 Journa Receipt (dectronic) 5 Services & Fees (check box, add fee as appropriate) leturn Receipt (dectronic) 5 Journa Receipt (dectronic) 5 Journa Receipt (dectronic) 5 Journa Required 5 Journa Required 5 Journa Required 5 Journa Restricted Delivery \$ 7 Jage MALW P05
	il Postage and Fees
	t To Fredda C. Blair personal representative of the Estate of L. Neil Burcham 6765 Brahman Rd Las Cruces, NM 88012 24285 PRO Silver Bar Ext.
PS	Form 3800, January 2023 PSN 7830-02-000-9047 See Reverse for Instructions

USPS Tracking[®]

Tracking Number: 9589071052700751249397

Copy Add to Informed Delivery (https://informeddelivery.usps.com/)

Latest Update

Your item was delivered to an individual at the address at 1:03 pm on September 14, 2024 in LAS CRUCES, NM 88012.

Get More Out of USPS Tracking:

USPS Tracking Plus[®]

Delivered Delivered, Left with Individual

LAS CRUCES, NM 88012 September 14, 2024, 1:03 pm

Arrived at USPS Regional Facility

EL PASO TX DISTRIBUTION CENTER September 13, 2024, 11:58 am

Departed USPS Facility

ALBUQUERQUE, NM 87101 September 13, 2024, 8:10 am

Arrived at USPS Facility

ALBUQUERQUE, NM 87101 September 12, 2024, 10:10 pm

Hide Tracking History

What Do USPS Tracking Statuses Mean? (https://faq.usps.com/s/article/Where-is-my-package)

Remove X

FAQs >

Feedback

- 7b	U.S. Postal Service [™] CERTIFIED MAIL [®] RECEIPT Domestic Mail Only
5486	For delivery information, visit our website at www.usps.com ² .
5270 JJ52	Certified Mail Fee S Extra Service's & Fees (check box, add lee as appropriate) Return Receipt (blectronic) Return Receipt (blectronic) Certified Mail Restricted Delivery Adult Signature Recuired Adult Signature Rectricted Delivery S Adult Signature Restricted Delivery S Certified
9589 0710	S Total Postage and Fees S Sent To Street and A PO Box 691284 Houston, TX 77269-1284 City, State, 2 24285 PRO Silver Bar Ext.
u	PS Form 3800, January 2023 PSN 7539-02 000-9047 See Reverse for Instructions

ALERT: TROPICAL CYCLONE HELENE, FLOODING, AND SEVERE WEATHER THE SOUTHE ...

USPS Tracking[®]

Remove X

Feedback

FAQs >

Tracking Number: 9589071052701152548676

Copy Add to Informed Delivery (https://informeddelivery.usps.com/)

Latest Update

This is a reminder to pick up your item before September 30, 2024 or your item will be returned on October 1, 2024. Please pick up the item at the HOUSTON, TX 77269 Post Office.

Get More Out of USPS Tracking:

USPS Tracking Plus[®]

Delivery Attempt Reminder to pick up your item before September 30, 2024 HOUSTON, TX 77269 September 21, 2024

Available for Pickup

WILLOW PLACE 12955 WILLOW PLACE DR W HOUSTON TX 77070-9998 M-F 0730-1700; SAT 0730-1200 September 16, 2024, 1:08 pm

See All Tracking History

What Do USPS Tracking Statuses Mean? (https://faq.usps.com/s/article/Where-is-my-package)

Text & Email Updates

 \checkmark

.

5 69	U.S. Postal Service [™] CERTIFIED MAIL [®] RECEIPT Domestic Mail Only
58	For delivery information, visit our website at www.usps.com®.
3	OFFICIANS
гц S	Certified Mail Fee
20	Extra Services & Fees (check box, add fee as appropriate)
	Return Receipt (electronic) Certified Mail Restricted Delivery Here
5270	Adult Signature Required \$
	Postage
0770	Postage \$ Total Postage and Fees e
0.5	\$ Sent To
er E	Street and / Marilyn Burcham 665 La Melodia Dr.
9589	City, State, 24285 PRO Silver Bar Ext.
	PS Form 3800, January 2023 PSN 7530-02-000-9047 See Reverse for Instructions

ALERT: TROPICAL CYCLONE HELENE, FLOODING, AND SEVERE WEATHER THE SOUTHE ...

USPS Tracking[®]

Remove X

Feedback

FAQs >

Tracking Number: 9589071052700752458569

Copy Add to Informed Delivery (https://informeddelivery.usps.com/)

Latest Update

Your item was returned to the sender on September 14, 2024 at 12:30 pm in LAS CRUCES, NM 88011 because the addressee was not known at the delivery address noted on the package.

Get More Out of USPS Tracking:

USPS Tracking Plus[®]

Alert Addressee Unknown

LAS CRUCES, NM 88011 September 14, 2024, 12:30 pm

Notice Left (No Authorized Recipient Available)

LAS CRUCES, NM 88011 September 14, 2024, 12:29 pm

Arrived at USPS Regional Facility

EL PASO TX DISTRIBUTION CENTER September 13, 2024, 11:58 am

Departed USPS Facility

ALBUQUERQUE, NM 87101 September 13, 2024, 8:10 am

Arrived at USPS Facility

ALBUQUERQUE, NM 87101

	ic Mail Only		1111	-
For deliv	ery information, visit ou	website at	www.usps.co	am".
0	FFICI	D/SST	205	03
Certified Mal	Fee	135 1		1
s		15		
Extra Service	es & Fees (check box, add fee as a ceipt (hardcopy) \$	opropria(0)	-0121	1324
		17 3	Postma	rk
		the second se		
	ceipt (electronic) S Aail Restricted Delivery S	13	Here	1
Certified M	Aail Restricted Delivery \$ ature Required \$	The l	Here	1
Certified M	Aali Restricted Delivery \$	ting 1	Here	
Certified M	Aail Restricted Delivery \$ ature Required \$	1 tot		
Certified A Adult Sign Adult Sign Postage	Aail Restricted Delivery \$ ature Required \$ sture Restricted Delivery \$	1 tot		100
Certified A Adult Sign Adult Sign Postage	Aail Restricted Delivery \$ ature Required \$	1 tot	Here NM MAI	110
Certified A Adult Sign Adult Sign Postage \$ Total Posta	Aail Restricted Delivery \$ ature Required \$ sture Restricted Delivery \$	1 tot		110
Certified N Adult Sign Adult Sign Postage	Aali Restricted Delivery \$	1 tot		100
Certified M Adult Sign Adult Sign Postage \$ Total Posta \$ Sent To	Aall Restricted Delivery \$	1 tot		100
Certified A Adult Sign Adult Sign Postage \$ Total Posta \$	Aali Restricted Delivery \$	1 tot		159

USPS Tracking[®]

FAQs >

Page 48 of 51

Remove X

Feedback

Tracking Number: 9589071052701152548652

Copy Add to Informed Delivery (https://informeddelivery.usps.com/)

Latest Update

Your item has been delivered to an agent at the front desk, reception, or mail room at 10:24 am on September 17, 2024 in HOPKINS, MN 55343.

Get More Out of USPS Tracking:

USPS Tracking Plus[®]

Delivered to Agent

Delivered to Agent, Front Desk/Reception/Mail Room HOPKINS, MN 55343 September 17, 2024, 10:24 am

Arrived at USPS Regional Facility

MINNEAPOLIS MN DISTRIBUTION CENTER September 16, 2024, 12:24 pm

In Transit to Next Facility September 15, 2024

Departed USPS Facility ALBUQUERQUE, NM 87101 September 13, 2024, 8:10 am

Arrived at USPS Facility

ALBUQUERQUE, NM 87101

6 45	U.S. Postal Service [™] CERTIFIED MAIL [®] RECEIPT Domestic Mail Only
5486	For delivery information, visit our website at www.usps.com [®] .
0710 5270 1152	Certified Mail Fee S Extra Services & Fees (check box, add fee as appropriate) Return Receipt (hardcopy) Return Receipt (electronic) Certified Mail Restricted Delivery Adult Signature Restricted Delivery Postage S Total Postage and Fees S
9589	Sent To Patrick J. Morello and Alice M. Morello, Trustees of the Patrick J. Morello and Alice M. Morello, Trustees of the 3534 Gettysburg Place Jefferson City, MO 65109 24285 PRO Silver Bar Ext. PS Form 3800, January 2023 PSN 7530 02:000-9047 See Reverse for Instructions

ALERT: TROPICAL CYCLONE HELENE, FLOODING, AND SEVERE WEATHER THE SOUTHE ...

USPS Tracking[®]

Remove X

Feedback

FAQs >

Tracking Number: 9589071052701152548645

Copy Add to Informed Delivery (https://informeddelivery.usps.com/)

Latest Update

Your item was delivered to an individual at the address at 2:35 pm on September 16, 2024 in JEFFERSON CITY, MO 65109.

Get More Out of USPS Tracking:

USPS Tracking Plus[®]

Delivered Delivered, Left with Individual

JEFFERSON CITY, MO 65109 September 16, 2024, 2:35 pm

Arrived at USPS Regional Facility

COLUMBIA MO DISTRIBUTION CENTER September 15, 2024, 12:58 pm

In Transit to Next Facility

September 14, 2024

Departed USPS Facility

ALBUQUERQUE, NM 87101 September 12, 2024, 9:24 pm

Arrived at USPS Facility

ALBUQUERQUE, NM 87101 September 12, 2024, 9:09 pm

AFFIDAVIT OF PUBLICATION

CARLSBAD CURRENT-ARGUS PO BOX 507 HUTCHINSON, KS 67504-0507

STATE OF NEW MEXICO SS COUNTY OF EDDY

Account Number: 94

Ad Number:	14210
Description:	Case #24825
Ad Cost:	\$106.75

Nicole Bitton, being first duly sworn, says:

That she is the Agent of the the Carlsbad Current-Argus, a Weekly newspaper of general circulation, printed and published in Carlsbad, Eddy County, New Mexico; that the publication, a copy of which is attached hereto, was published in said newspaper on the following dates:

September 17, 2024

That said newspaper was regularly issued and circulated on those dates. SIGNED:

Agent

Subscribed to and sworn to me this 17th day of September 2024 Notary Public My commission expires: LATISHA ROMINE Notary Public, State of New Mexico Commission No. 1076333 My Commission Expires 05-12-2027 CARA DOUGLAS HINKLE SHANOR, LLP PO BOX 2068 Santa Fe, NM 87504

LEGAL NOTICE

LEGAL NOTICE located approximately 13 miles northeast of Carlsbad, New Mexico.

14210-Published in the Carlsbad Current-Argus on Sep 17, 2024.

Permian Resources Operating, LLC Case No. 24825 **Exhibit B-4**