NM1 - <u>35</u>

Facility Inspection and Vadose Zone Monitoring Report

March 2024

From:	claykilmer@gmail.com
То:	Jones, Brad, EMNRD
Cc:	lealand.sgrantham; "Keith Gordon"; Joe Ontiveros; "Geronimo Ontiveros"
Subject:	[EXTERNAL] Lea Land LLC March 2024 Facility Inspection and Monitoring Reports
Date:	Monday, April 1, 2024 12:19:56 PM
Attachments:	Transmit Lea Land LLC. MAR 2024 VZ-FCA REPORT.pdf

CAUTION: This email originated outside of our organization. Exercise caution prior to clicking on links or opening attachments.

Hello Mr. Jones:

Attached is a file with transmittal and reports for March 2024 facility inspection and monitoring at the Lea Land LLC surface waste management facility. Please let me know if you have any questions or comments, or if you need further action from us on this.

Thanks, **Clay Kilmer**



Clay Kilmer, LLC Environmental Geoscience Water Resources 3312 June St. NE Albuquerque, NM 87111 (505) 235-4482





Clay Kilmer, LLC Environmental Geoscience Water Resources

March 29, 2024

Electronic Delivery

Mr. Brad Jones Environmental Permitting Group New Mexico Oil Conservation Division (OCD) Environmental Bureau 1220 South St. Francis Drive Santa Fe, NM, 87505

RE: Lea Land LLC, Surface Waste Management Facility OCD Permit No. NM1-35 Transmittal of March 2024 Facility Inspection Report and March 2024 Vadose Zone Monitoring Report

Dear Mr. Jones:

Transmitted herein are copies of the Vadose Zone monitoring report and Facility Inspection Report for monitoring and inspection events conducted at the Lea Land LLC Surface Waste Management Facility in Lea County, New Mexico on March 29, 2024.

No free liquid, methane, hydrogen sulfide, or carbon monoxide were detected in any of the monitoring wells during the vadose zone monitoring event. No issues were identified relative to inspection parameters for the landfill, leachate and stormwater controls at the surface waste management facility.

Thanks very much for your effort to review this document. Please contact me with your questions and comments.

Sincerely,

Clay Kilmer Sr. Hydrogeologist

- Attachment:Lea Land LLC March 29, 2024 Facility Inspection ReportLea Land LLC March 29, 2024 Vadose Zone Monitoring Report
 - cc: Stephanie Grantham, President, Lea Land, LLC. Joe Ontiveros, Site Manager, Lea Land LLC I Keith Gordon, P.E., IKG, LLC

Clay Kilmer LLC 3312 June Street, Northeast Albuquerque, NM 87111 (505) 235-4482 claykilmer@gmail.com


Lea Land LLC **Surface Waste Management Facility** OCD Permit No. NM1-35

Inspection	Fønn	~ 1
Date: 3.27-24 Print Name	TERMIN	NU ANTINOROS
Others: Signature:		
	1 19 1	ΛΛ
Inspection will be in accordance with N		nal conditions.
ltem	<u> </u>	Action Required
Entrance Sign	Satisfactory	
Berms and outside pond levees		
Tank Labels		
Sumps	V	
Pond levels three-foot free board		
Free oil on Pits-Ponds	NA	
Pit and Pond condition	NIA	
Pit and Pond marker numbers	NIA	
Treatment Plant inspection	NA	
Solid waste disposal area inspection		
Blowing trash		
Fences and Gates		
Leak detection sumps - Landfill - Liquid present?		(Monthly analysis required if yes)
Leak detection sumps - Evaporation Ponds - Liquid present?	NIA	(Monthly analysis required if yes)
Leak detection sumps - Jet Out Pit - Liquid present?	N JA	(Monthly analysis required if yes)
Leak detection sumps - Stab. & Solid Liquid present?	NA	(Monthly analysis required if yes)
Landfill Leachate Sump		
Vadose Zone Monitoring		
Pond Sludge Depth		
*Comments & Repairs:		

H_2S

READINGS ARE TO BE TAKEN 4 FT DOWNWIND FROM EVAPORATION PONDS

Evaporation Pond (readings in ppm):



*In the event that a reading of 10 ppm is registered at the Facility, IMPLEMENT THE CONTINGENCY PLAN! Personnel will evacuate the area and operator will monitor H_2S levels downwind of the Pond.

If H₂S levels reach 20 ppm, the Facility will be closed and notification will be given to the following:

Lea Land Office New Mexico State Police Eddy County Sheriff Lea County Sheriff

575-887-4048 575-392-5580 575-887-1888 575-397-3611

NMOCD Hobbs	575-393-6161
NMOCD Santa Fe	505-476-3440

05-476-3440

Receipt & Approval


Name: _____

Date:

WV ZI:80:01 +Z0Z/Z/+ :39:394 10:08:15 VW

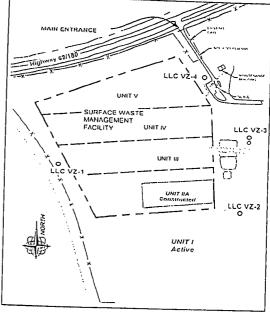
Vadose Zone Well Monitoring Log

Lea Land LLC Surface Waste Management Facility Lea County, New Mexico



Gins Alact MAX 3.27.24

Gas Detection Equipment Monitoring Equipment Used: Date and Time Last Calibrated:



Vadose Zone Well Designation	Date	Time	Screen Interval Depth Below Top Casing (feet)	CH₄ Concentration (% LEL)	H₂S (ppm)	O ₂ (%)	CO (%)
LLC VZ-1	3-29.24	8:31	27.75 - 37.75	0	~		
LLC VZ-2	3.29.24	8:49	68.38 - 78.38	0		20.9	0
LLC VZ-3	3.27.24	9:20	50.57 - 60.57	0	_0	20.7	0
LLC VZ-4	3.29.24	9:37		0	0	20.9	0
mental dala	201-01	7.07	40.58 - 50.58	0	0	20.9	0
							·· <u>···</u> ······
		·					

Vadose Zone Well Fluid Measurements						
Vadose Zone Weli Designation	Date	Time	Well Diameter (inch)	Total Well Depth Below Top of Casing (feet)	Fluid Level Below Top of Casing (ft)	Comments
LLC VZ-1	3:27.24	8:31	2	37.75		
LLC VZ-2	3.27.24	8.49	2	78.38		
LLC VZ-3	3.29.24	7:20	2	60.57		
LLC VZ-4	3.29.24	9:39	2	50.58		
				└────────────────────────────────────	·····	
·						
		·				
	**************************************		<u>ل. </u>			

District I 1625 N. French Dr., Hobbs, NM 88240 Phone:(575) 393-6161 Fax:(575) 393-0720 District II

811 S. First St., Artesia, NM 88210 Phone:(575) 748-1283 Fax:(575) 748-9720

District III

1000 Rio Brazos Rd., Aztec, NM 87410 Phone:(505) 334-6178 Fax:(505) 334-6170

District IV 1220 S. St Francis Dr., Santa Fe, NM 87505 Phone: (505) 476-3470 Fax: (505) 476-3462

State of New Mexico Energy, Minerals and Natural Resources **Oil Conservation Division** 1220 S. St Francis Dr. Santa Fe, NM 87505

CONDITIONS

Page 6 of 6

Action 328832

CONDITIONS

Operator:	OGRID:
LEA LAND, LLC	195376
1300 W Main St	Action Number:
Oklahoma City, OK 73106	328832
	Action Type:
	[C-137] Non-Fee SWMF Submittal (SWMF NON-FEE SUBMITTAL)

CONDITIONS

Created	Condition	Condition
Ву		Date
bjones	None	4/2/2024