District I
1625 N. French Dr., Hobbs, NM 88240
District II
811 S. First St., Artesia, NM 88210
District III
1000 Rio Brazos Road, Aztec, NM 87410
District IV
1220 S. St. Francis Dr., Santa Fe, NM 87505

State of New Mexico Energy Minerals and Natural Resources Department

Oil Conservation Division 1220 South St. Francis Dr. Santa Fe, NM 87505 Form C-141 Revised August 24, 2018 Submit to appropriate OCD District office

Incident ID	nAPP2110529316
District RP	
Facility ID	
Application ID	

# **Release Notification**

#### **Responsible Party**

					1				
Responsible Party: Cimarex Energy Co.					OGRID: 215099				
Contact Name: Laci Luig				Contact Telephone: (432) 571-7800					
Contact email: lluig@cimarex.com			Incident #	(assigned by OCD) nA	PP2110529316				
Contact mail Midland, TX		600 N Marienfel	d Street, Ste. 600	)					
			Locatio	n of R	delease S	ource			
Latitude 32.2	5301				Longitude	-103.61342_			
Latitude 32.2	.5501		(NAD 83 in 6	decimal de	grees to 5 deci	mal places)			
Site Name: T	res Equis St	ate			Site Type:	Battery			
Date Release	Discovered	: 4/14/2021			API# (if ap	plicable)			
Unit Letter	Section	Township	Range		Cou	nty			
С	6	24S	33E	Lea					
Surface Owne		Federal T	Nature ar	nd Vo	lume of	Release	imes provided below)		
Crude Oi	1	Volume Releas			•	Volume Recovere			
Produced	Water	Volume Releas	ed (bbls)			Volume Recovered (bbls)			
		Is the concentrate produced water	ation of dissolved >10,000 mg/l?	l chlorid	e in the	☐ Yes ☐ No			
Condensa	ite	Volume Releas	ed (bbls)			Volume Recovered (bbls)			
☐ Natural Gas Volume Released (Mcf)					Volume Recovered (Mcf)				
Other (describe) Volume/Weight Released (provide units)				)	Volume/Weight F	Recovered (provide units)			
overlooked a	arrived on lond	ocation and found ked open. A total	of 150 barrels oi	l was rel	eased onto l	ined containment. A	em was off, a ball valve was A vacuum truck was called out and otification will be scheduled.		

Page 2 of 18

Incident ID	nAPP2110529316
District RP	
Facility ID	
Application ID	

Was this a major release as defined by 19.15.29.7(A) NMAC?	If YES, for what reason(s) does the respond amount of release is greater than 2	ponsible party consider this a major release? 25 barrels.
⊠ Yes □ No		
If VFS was immediate no	otice given to the OCD? By whom? To	whom? When and by what means (phone, email, etc)?
By: Laci Luig	once given to the OCD: By whom: To	whom: when and by what means (phone, eman, etc):
	na Eads, Robert Hamlet, Jim Griswold, S	LO
By: Email		
	Initial 1	Response
The responsible p	party must undertake the following actions immedic	ately unless they could create a safety hazard that would result in injury
The source of the rele	ease has been stopped.	
∑ The impacted area ha	is been secured to protect human health as	nd the environment.
Released materials ha	ave been contained via the use of berms o	r dikes, absorbent pads, or other containment devices.
	ecoverable materials have been removed	and managed appropriately.
If all the actions described	d above have <u>not</u> been undertaken, explai	n why:
has begun, please attach	a narrative of actions to date. If remedia	e remediation immediately after discovery of a release. If remediation al efforts have been successfully completed or if the release occurred please attach all information needed for closure evaluation.
regulations all operators are public health or the environr failed to adequately investig	required to report and/or file certain release n ment. The acceptance of a C-141 report by the ate and remediate contamination that pose a tl	ne best of my knowledge and understand that pursuant to OCD rules and otifications and perform corrective actions for releases which may endanger to OCD does not relieve the operator of liability should their operations have meat to groundwater, surface water, human health or the environment. In of responsibility for compliance with any other federal, state, or local laws
Printed Name: Laci Luig_		Title: ESH Specialist
Signature: a c	· dô	Date: 4/15/2021
email: lluig@cimarex.cor	n	Telephone: (432) 208-3035
OCD Only		
Received by: Ramona	a Marcus	Date:

	Page 3 of	18
Incident ID	nAPP2110529316	
District RP		
Facility ID		
Application ID		

## **Site Assessment/Characterization**

This information must be provided to the appropriate district office no later than 90 days after the release discovery date.

What is the shallowest depth to groundwater beneath the area affected by the release?	_400_(ft bgs)		
Did this release impact groundwater or surface water?	☐ Yes ⊠ No		
Are the lateral extents of the release within 300 feet of a continuously flowing watercourse or any other significant watercourse?	☐ Yes ⊠ No		
Are the lateral extents of the release within 200 feet of any lakebed, sinkhole, or playa lake (measured from the ordinary high-water mark)?	☐ Yes ⊠ No		
Are the lateral extents of the release within 300 feet of an occupied permanent residence, school, hospital, institution, or church?	☐ Yes ⊠ No		
Are the lateral extents of the release within 500 horizontal feet of a spring or a private domestic fresh water well used by less than five households for domestic or stock watering purposes?	☐ Yes ⊠ No		
Are the lateral extents of the release within 1000 feet of any other fresh water well or spring?	☐ Yes ⊠ No		
Are the lateral extents of the release within incorporated municipal boundaries or within a defined municipal fresh water well field?	☐ Yes ⊠ No		
Are the lateral extents of the release within 300 feet of a wetland?	☐ Yes ⊠ No		
Are the lateral extents of the release overlying a subsurface mine?	☐ Yes ⊠ No		
Are the lateral extents of the release overlying an unstable area such as karst geology?			
Are the lateral extents of the release within a 100-year floodplain?			
Did the release impact areas <b>not</b> on an exploration, development, production, or storage site?	☐ Yes ⊠ No		
Attach a comprehensive report (electronic submittals in .pdf format are preferred) demonstrating the lateral and ver contamination associated with the release have been determined. Refer to 19.15.29.11 NMAC for specifics.	tical extents of soil		
Characterization Report Checklist: Each of the following items must be included in the report.			
Scaled site map showing impacted area, surface features, subsurface features, delineation points, and monitoring well Field data  Data table of soil contaminant concentration data  Depth to water determination  Determination of water sources and significant watercourses within ½-mile of the lateral extents of the release  Boring or excavation logs  Photographs including date and GIS information  Topographic/Aerial maps  Laboratory data including chain of custody	ls.		

If the site characterization report does not include completed efforts at remediation of the release, the report must include a proposed remediation plan. That plan must include the estimated volume of material to be remediated, the proposed remediation technique, proposed sampling plan and methods, anticipated timelines for beginning and completing the remediation. The closure criteria for a release are contained in Table 1 of 19.15.29.12 NMAC, however, use of the table is modified by site- and release-specific parameters.

Received by OCD: 7/6/2021 2:30:55 PM Form C-141 State of New Mexico Page 4 Oil Conservation Division

	Page 4 of 18
Incident ID	nAPP2110529316
District RP	
Facility ID	
Application ID	

I hereby certify that the information given above is true and complete to the best of my knowledge and understand that pursuant to OCD rules and regulations all operators are required to report and/or file certain release notifications and perform corrective actions for releases which may endanger public health or the environment. The acceptance of a C-141 report by the OCD does not relieve the operator of liability should their operations have failed to adequately investigate and remediate contamination that pose a threat to groundwater, surface water, human health or the environment. In addition, OCD acceptance of a C-141 report does not relieve the operator of responsibility for compliance with any other federal, state, or local laws and/or regulations.					
Printed Name: Laci Luig	Title: ESH Specialist				
Signature: \( \alpha \cdot \)	Date: 7/6/2021				
email: lluig@cimarex.com Telephone: (432) 208-3035					
OCD Only					
Received by: Ramona Marcus	Date: <u>7/7/2021</u>				

Page 5 of 18

Incident ID	nAPP2110529316
District RP	
Facility ID	
Application ID	

# Closure

The responsible party must attach information demonstrating they have complied with all applicable closure requirements and any conditions or directives of the OCD. This demonstration should be in the form of a comprehensive report (electronic submittals in .pdf format are preferred) including a scaled site map, sampling diagrams, relevant field notes, photographs of any excavation prior to backfilling, laboratory data including chain of custody documents of final sampling, and a narrative of the remedial activities. Refer to 19.15.29.12 NMAC.

Closure Report Attachment Checklist: Each of the following	items must be included in the closure report.					
☐ A scaled site and sampling diagram as described in 19.15.29.11 NMAC						
Photographs of the remediated site prior to backfill or photos of the liner integrity if applicable (Note: appropriate OCD District office must be notified 2 days prior to liner inspection)						
☐ Laboratory analyses of final sampling (Note: appropriate ODC District office must be notified 2 days prior to final sampling)						
☐ Description of remediation activities						
and regulations all operators are required to report and/or file certa may endanger public health or the environment. The acceptance of should their operations have failed to adequately investigate and re human health or the environment. In addition, OCD acceptance of	ations. The responsible party acknowledges they must substantially onditions that existed prior to the release or their final land use in					
Printed Name: Laci Luig	Title: ESH Specialist					
Signature:	Date: 7/6/2021					
email: lluig@cimarex.com	Telephone: (432) 208-3035					
OCD Only						
Received by:Ramona Marcus	Date:7/7/2021					
remediate contamination that poses a threat to groundwater, surface party of compliance with any other federal, state, or local laws and	of liability should their operations have failed to adequately investigate and water, human health, or the environment nor does not relieve the responsible for regulations.					
Closure Approved by:	Date: 07/21/2021					
Printed Name: Chad Hensley	Title: Environmental Specialist Advanced					

#### NAPP2110529316

From: <u>Laci Luig</u>

To: EMNRD OCD District1 Spills; Cristina Eads, EMNRD; Mike Bratcher, EMNRD; Robert Hamlet, EMNRD; Ryan Mann

Cc: Gloria Garza; Christian Carnott

Subject: Liner Inspection - Tres Equis State Battery

Date: Monday, June 28, 2021 9:55:58 AM

Attachments: <u>image001.png</u>

A liner inspection at the Tres Equis State 2H-6H Battery has been scheduled for Thursday, July 1<sup>st</sup> at 9:30 am (MST)

Incident ID: nAPP2110529316 Coordinates: 32.25301, -103.61342

Thank you,

Laci Luig (432) 208-3035

From: Laci Luig < lluig@cimarex.com>
Sent: Thursday, April 15, 2021 8:35 AM

**To:** EMNRD OCD District1 Spills <emnrd-ocd-district1spills@state.nm.us>; Cristina Eads, EMNRD <cristina.eads@state.nm.us>; Mike Bratcher, EMNRD <mike.bratcher@state.nm.us>; Robert Hamlet, EMNRD <robert.hamlet@state.nm.us>; Ryan Mann <rmann@slo.state.nm.us>

Cc: Gloria Garza <ggarza@cimarex.com>

**Subject:** Cimarex Reportable Spill - Tres Equis State Battery

All,

We had a reportable spill at the Tres Equis State 2H-6H Battery. The cause of the spill was human error. The Pumper arrived on location and found a leak at the circulation pump. The pumps air bleed system was off, a ball valve was overlooked and left cracked open. A total of 150 barrels oil was released onto lined containment. A vacuum truck was called out and recovered all fluids and put back into the oil tank. The tank will be washed and a liner inspection notification will be scheduled.




A Notice of Release report will be submitted online.

#### Laci Luig ESH Specialist

#### \*\*\*\*\*\* LIQUID SPILLS - VOLUME CALCULATIONS \*\*\*\*\*\*


Locat	tion of spill:	Tres Equis Sta	ate 2H-6H	_	Date of Spill:	4/14	4/2021			
	If the	e leak/spill is ass	ociated with pro	duction e	equipment, i.e wellhead, s	tuffing box,	_			
	flor	wline, tank battery	, production vess	el, transfe	r pump, or storage tank place	e an "X" here:				
				Inpu	t Data:					
If spill volum	nee from measure	ment i e meterin	a tank volumes 4	ate are kno	own enter the volumes here:	OIL: 0.0000 B	ВI	WATER: 0.0000 BBI		
·			•		alculations" is optional. T		-			
	Total Area Cal		tior the following	g Alea C	alculations is optional. The					
	Total Area Cal	Culations				Standing L	iquiu	Calculations		
Total Surface Area	width	length	wet soil depth	oil (%)	Standing Liquid Area	width		length	liquid dept	
Rectangle Area #1	0 ft X	0 ft X	0.00 in	0%	Rectangle Area #1	50 ft			X 0.75 ii	
Rectangle Area #2	0 ft X 0 ft X	0 ft X 0 ft X	0.00 in 0.00 in	0% 0%	Rectangle Area #2 Rectangle Area #3	53 ft 0 ft			X 0.75 ii X 0.00 ii	
Rectangle Area #3 Rectangle Area #4	0 ft X	0 ft X	0.00 in	0%	Rectangle Area #4	0 ft	X		X 0.00 ii	
Rectangle Area #5	0 ft X	0 ft X	0.00 in	0%	Rectangle Area #5	0 ft			X 0.00 ii	
Rectangle Area #6	0 ft X	0 ft X	0.00 in	0%	Rectangle Area #6	0 ft	X		X 0.00 ii	
Rectangle Area #7	0 ft X	0 ft X	0.00 in	0%	Rectangle Area #7	0 ft			X 0.00 ii	
Rectangle Area #8	0 ft X	0 ft X	0.00 in	0%	Rectangle Area #8	0 ft		0 ft	X 0.00 ii	
		ERROR - Stan		•	nan Total Area, Review Data	a Input				
			Productio	on Data N	OT Required					
Average Daily Production:	Oil	Water								
	0 BBL	0 BBL								
Did leak occur before the sepa	arator?:	YES N/A	A (place an "X")							
·			,							
A					Dt	- F Lieuda				
Amount of Free Liquid	0 BBL	oka	ay		Percentage of Oil i		0%	(percentage)		
Recovered:						Recovered:				
Liquid holding factor *:	0.16 gal per	gal <u>Use the f</u>	following when the spil	Il wets the gr	ains of the soil.	Use the following w	hen the I	iquid completely fills	the pore space of the	soil:
-		* sand =	.08 gallon liquid per g	gallon volume	e of soil.	Occures when the s	pill soak	ed soil is contained l	by barriers, natural (or	not).
		* gravelly	(caliche) loam = .14	gallon liquid	per gallon volume of soil.	* gravelly (caliche) l	oam = .2	5 gallon liquid per ga	allon volume of soil.	
		* sandy o	clay loam soil = .14 ga	llon liquid pe	r gallon volume of soil.	* sandy loam = .5 g	allon liqu	id per gallon volume	of soil.	
		* clay loa	m = .16 gallon liquid p	oer gallon vo	lume of soil.					
Saturated Soil Volun	ne Calculations:				Free Liquid Vo	olume Calculati	ons:			
		<u>H2O</u>	<u>OIL</u>					<u>H2O</u>	<u>OIL</u>	
Total Solid/Liquid Volume:	sq. ft.	cu. ft.	cu.	ft.	Total Free Liquid Volume:	13,366 sc	q. ft.	.000 cu.	ft. 835.375 c	u. ft.
Estimated Volumes S	Spilled .				Estimated Production	Volumes Lost	:			
		<u>H2O</u>	<u>OIL</u>					<u>H2O</u>	<u>OIL</u>	
	id in Soil:	0.0 BBL	0.0 BBL		Estimated Produ	ıction Spilled:		0.000000 BBL	0.000000 E	BBL
Fre	ee Liquid:	<u>0.0</u> BBL	<u>148.8</u> BBL			_				
	Totals:	0.000 BBL	148.776 BBL	-	Estimated Surface Surface Area:	<u>e Damage</u> 13,366 sc	. #			
Total Liquid Sp	oill Liquid:	0.000 BBL	148.776 BBL		Surface Area:	.3068 ac	-			
·	•						•			
Recovered Volum	<u>ies</u>				Estimated Weights,	and Volumes				
Estimated oil recovered:	0.0 BBL	check -	- okay		Saturated Soil =	lb	s	cu.fl	t. c	u.yds.
Estimated water recovered:	0.0 BBL	check -			Total Liquid =	149 BI		6,248.61 gallo		,







NAPP2110529316















NAPP2110529316





















NAPP2110529316








NAPP2110529316








NAPP2110529316







NAPP2110529316



District I
1625 N. French Dr., Hobbs, NM 88240
Phone: (575) 393-6161 Fax: (575) 393-0720

District II 811 S. First St., Artesia, NM 88210 Phone: (575) 748-1283 Fax: (575) 748-9720

District III 1000 Rio Brazos Rd., Aztec, NM 87410 Phone:(505) 334-6178 Fax:(505) 334-6170

1220 S. St Francis Dr., Santa Fe, NM 87505 Phone:(505) 476-3470 Fax:(505) 476-3462

**State of New Mexico Energy, Minerals and Natural Resources Oil Conservation Division** 1220 S. St Francis Dr. **Santa Fe, NM 87505** 

CONDITIONS

Action 35050

#### **CONDITIONS**

Operator:	OGRID:
CIMAREX ENERGY CO.	215099
600 N. Marienfeld Street	Action Number:
Midland, TX 79701	35050
	Action Type:
	[C-141] Release Corrective Action (C-141)

#### CONDITIONS

Created By	Condition	Condition Date
chensley	None	7/21/2021