Form C-141

Page 6

Oil (

tate of New Mexico	1 ugo				
	Incident ID	nAPP2111740970			
Conservation Division	District RP				
	Facility ID				

Application ID

Closure

The responsible party must attach information demonstrating they have complied with all applicable closure requirements and any conditions or directives of the OCD. This demonstration should be in the form of a comprehensive report (electronic submittals in .pdf format are preferred) including a scaled site map, sampling diagrams, relevant field notes, photographs of any excavation prior to backfilling, laboratory data including chain of custody documents of final sampling, and a narrative of the remedial activities. Refer to 19.15.29.12 NMAC.

Closure Report Attachment Checklist: Each of the following	g items must be included in the closure report.				
A scaled site and sampling diagram as described in 19.15.29.11 NMAC					
Photographs of the remediated site prior to backfill or phot must be notified 2 days prior to liner inspection)	tos of the liner integrity if applicable (Note: appropriate OCD District office				
☐ Laboratory analyses of final sampling (Note: appropriate O	DC District office must be notified 2 days prior to final sampling)				
□ Description of remediation activities					
and regulations all operators are required to report and/or file cert may endanger public health or the environment. The acceptance should their operations have failed to adequately investigate and a human health or the environment. In addition, OCD acceptance compliance with any other federal, state, or local laws and/or regurestore, reclaim, and re-vegetate the impacted surface area to the accordance with 19.15.29.13 NMAC including notification to the Printed Name: Robert Dunaway	Title: Senior Environmental Engineer				
Signature: R. Www.	Date: 07/23/2021 07 114 21				
email: <u>rhdunaway@eprod.com</u>	Telephone: <u>575-628-6802</u>				
OCD Only					
Received by: Chad Hensley	Date: 08/19/2021				
Closure approval by the OCD does not relieve the responsible part remediate contamination that poses a threat to groundwater, surface party of compliance with any other federal, state, or local laws and	y of liability should their operations have failed to adequately investigate and e water, human health, or the environment nor does not relieve the responsible d/or regulations.				
Closure Approved by:	Date:08/19/2021				
Printed Name: Chad Hensley	Title: Environmental Specialist Advanced				



June 22, 2021

#5E29921-BG3

NMOCD District 2 811 S. First St. Artesia, New Mexico 88210

SUBJECT: Remediation Closure Report for the Poker Lake Line Releases (NAPP2107728692, NAPP2109535682, NAPP2111739546, NAPP2111740970), Eddy County, New Mexico

1.0 Executive Summary

On behalf of Enterprise Field Services LLC (Enterprise), Souder, Miller & Associates (SMA) has prepared this Remediation Closure Report that describes the remediation of four (4) releases of natural gas and liquids related to oil and gas production activities at the Poker Lake pipeline. The pipeline is in Unit O, Section 19, Township 24S, Range 30E, Eddy County, New Mexico, on Federal land. Figure 1 illustrates the vicinity and site location on an USGS 7.5 minute quadrangle map.

This report demonstrates that the site has been remediated to meet the standards of Table I of 19.15.29.12 NMAC. In addition to meeting the Closure Criteria, the top four (4) feet of impacted areas meet the reclamation requirement of 19.15.29.13(D)(1). The information provided in this report is intended to fulfill final NMOCD closure requirements.

SMA recommends no further actions and requests that the releases listed in Table 1 associated with the Poker Lake Pipeline be closed.

Table 1 summarizes release information and Closure Criteria.

	Table 1: Release Information and Closure Criteria						
Name	Poker Lake Pipeline	Company	Enterprise Field Services				
API Number	N/A	Location	32.196196 -103.916792 32.196494 -103.916670				
Tracking Number	NAPP2107728692, NAPP2109	535682, NAPP21	11739546, NAPP2111740970				
Estimated Date of Release	NAPP2107728692-March 4, 2021 NAPP2109535682-March 23, 2021 NAPP2111739546-April 12, 2021 NAPP2111740970-April 14, 2021	Date Reported to NMOCD	NAPP2107728692- Marth 18, 2021 NAPP2109535682- April 5, 2021 NAPP2111739546- April 27, 2021 NAPP2111740970- April 27, 2021				
Land Owner	Federal	Reported To	NMOCD District II				
Source of Release	Pinholes in pipeline						
Released Volume	NAPP2107728692-10 gallons pipeline liquid/ 270.9 Mcf NAPP2109535682-0.5 bbls pipeline liquid/ 243 Mcf NAPP2111739546-0.5 bbls pipeline liquid/ 278 Mcf NAPP2111740970-0.5 bbls pipeline liquid/ 278 Mcf	Released Material	NAPP2107728692-10 gallons pipeline liquid/ 270.9 Mcf NAPP2109535682-0.5 bbls pipeline liquid/ 243 Mcf NAPP2111739546-0.5 bbls pipeline liquid/ 278 Mcf NAPP2111740970-0.5 bbls pipeline liquid/ 278 Mcf				
Recovered Volume	NAPP2107728692- 0 NAPP2109535682- 0 NAPP2111739546- 0	Net Release	NAPP2107728692-10 gallons pipeline liquid/ 270.9 Mcf				

Page 2 of 5

	NAPP2111740970- 0	NAPP2109535682-0.5 bbls pipeline liquid/ 243 Mcf NAPP2111739546-0.5 bbls pipeline liquid/ 278 Mcf NAPP2111740970-0.5 bbls pipeline liquid/ 278 Mcf			
NMOCD Closure Criteria	>100 feet to groundwater				
SMA Response Dates	April 9, 2021, April 30, 2021, May 7, 2021				

2.0 Background

Between March 4, 2021 and April 14, 2021, four (4) release were discovered on the Poker Lake pipeline. The cause of the pinholes in the pipeline has yet to be determined. Initial response activities were conducted by Enterprise, and included source elimination and site security, containment, and site stabilization activities. Figure 1 illustrates the vicinity and pipeline location; Figure 2 illustrates the release location. The C-141 forms are included in Appendix A.

3.0 Site Information and Closure Criteria

The Poker Lake pipeline is located approximately 9 miles southeast of Malaga, New Mexico on Federal (BLM) land at an elevation of approximately 3,179 feet above mean sea level (amsl).

Depth to Groundwater

Based upon water well data (Appendix B), depth to groundwater in the area is estimated to be 222 feet below grade surface (bgs).

Wellhead Protection Area

There are two (2) known water sources within ½-mile of the location, according to the New Mexico Office of the State Engineer (NMOSE) online water well database and USGS National Water Information System (Appendix B).

Distance to Nearest Significant Watercourse

The nearest significant watercourse is Pecos River, located approximately three (3) miles to the southwest.

Table 2 demonstrates the Closure Criteria applicable to this location. Figure 2 illustrates the site with 200 and 300-foot radii to indicate that it does not lie within a sensitive area as described in 19.15.29.12.C(4) NMAC.

Based on the information presented herein, the applicable NMOCD Closure Criteria for this site is for a groundwater depth of greater than 100 feet bgs in addition to the requirements of reclamation for the upper four feet of impacted soil.

4.0 Release Characterization and Remediation Activities

On April 9, 2021, SMA personnel performed site delineation activities at the Poker Lake pipeline for incidents NAPP2107728692 and NAPP2109535682. SMA collected soil samples around the release site and throughout the visibly stained area. The areas of visual impact was located entirely within the Enterprise right-of-way (ROW).

Soil samples were field-screened for chloride using an electrical conductivity (EC) meter and for hydrocarbon impacts using a calibrated MiniRAE 3000 photoionization detector (PID) equipped with a 10.6 eV lamp.

Page 3 of 5

A total of eight (8) sample locations were investigated using heavy equipment to depths up to fifteen (15) feet bgs. A total of twelve (12) samples were collected for laboratory analysis for total chloride using EPA Method 300.0; benzene, toluene, ethylbenzene and total xylenes (BTEX) using EPA Method 8021B; and motor, diesel and gasoline range organics (MRO, DRO, and GRO) by EPA Method 8015D. Sample locations are shown on Figure 3A.

As summarized in Table 3A, results indicated that samples S2 and SW2 exceeded NMOCD Closure Criteria and required further excavation.

Subsequent releases (NAPP2111739546, NAPP2111740970) occurred on April 12 and April 14, 2021 on the Poker Lake pipeline.

On April 30, 2021 and May 7, 2021 SMA returned to the site to guide excavation activities by collecting soil samples for field screening. Two separate, but closely located excavations occurred to address the four releases. Samples were screened for chloride using an electrical conductivity (EC) meter and/or for hydrocarbon impacts using a calibrated MiniRAE 3000 photoionization detector (PID) equipped with a 10.6 eV lamp. The walls and base were excavated until field screening results indicated that the NMOCD Closure Criteria would be met.

Excavation dimensions and closure sample locations are depicted in Figure 3B.

Confirmation samples were comprised of five-point composites of the base (CS1-CS5) and walls (CSW1-CSW8).

A total of seventeen (17) samples were collected for laboratory analysis for total chloride using EPA Method 300.0; benzene, toluene, ethylbenzene and total xylenes (BTEX) using EPA Method 8021B; and motor, diesel and gasoline range organics (MRO, DRO, and GRO) by EPA Method 8015D. Laboratory samples were collected in accordance with the sampling protocol included in Appendix C. Samples were placed into laboratory supplied glassware, labeled, and maintained on ice until delivery to Hall Environmental Analysis Laboratory in Albuquerque, New Mexico.

Conformation laboratory results are summarized in Table 3B. Laboratory reports are included in Appendix D.

5.0 Site Recommendations

As demonstrated in Table 3, all closure samples meet the Closure Criteria. The site has been remediated to meet the standards of Table I of 19.15.29.12 NMAC. In addition to meeting the Closure Criteria, the top four (4) feet of impacted areas meet the reclamation requirement of 19.15.29.13(D)(1).

Contaminated soils were removed and replaced with clean backfill material to return the surface to previous contours. The contaminated soil was transported and disposed of at Lea Land LLC, Hobbs, New Mexico, an NMOCD-permitted disposal facility.

SMA recommends no further action and requests closure of Incident Numbers NAPP2107728692, NAPP2109535682, NAPP2111739546, NAPP2111740970.

6.0 Scope and Limitations

The scope of our services included: assessment sampling; verifying release stabilization; regulatory liaison; remediation; and preparing this report. All work has been performed in accordance with generally accepted professional environmental consulting practices for oil and gas releases in the Permian Basin in New Mexico.

Page 4 of 5

If there are any questions regarding this report, please contact either Ashley Maxwell at 505-320-8975 or Shawna Chubbuck at 505-325-7535.

Submitted by:

SOUDER, MILLER & ASSOCIATES

Reviewed by:

Ashley Maxwell Project Scientist Shawna Chubbuck Senior Scientist

REFERENCES:

New Mexico Office of the State Engineer (NMOSE) online water well database https://gis.ose.state.nm.us/gisapps/ose_pod_locations/; accessed 4/8/2021 USGS National Water Information System: Web Interface https://nwis.waterdata.usgs.gov/nwis/gwlevels?; accessed on April 8, 2021.

ATTACHMENTS:

Figures:

Figure 1: Vicinity and Well Head Protection Map

Figure 2: Surface Water Radius Map

Page 5 of 5

Figure 3: Site and Sample Location Map

Tables:

Table 2: NMOCD Closure Criteria Justification

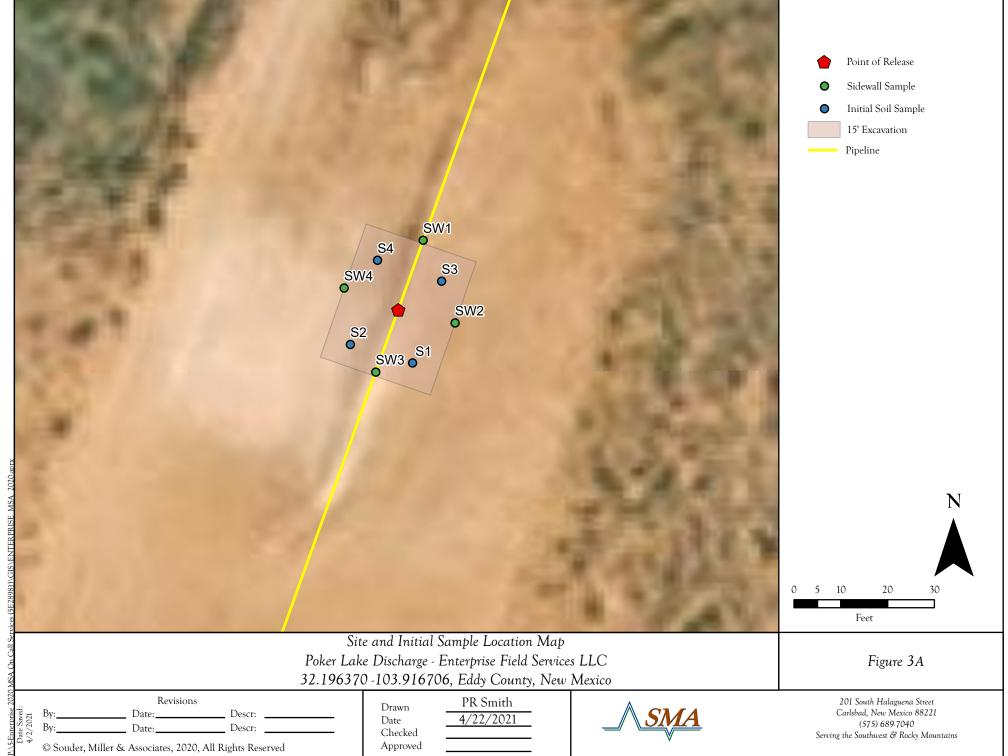
Table 3: Summary of Sample Results

Appendices:

Appendix A: Form C141

Appendix B: NMOSE Wells Report Appendix C: Field Notes and Photo Log Appendix D: Laboratory Analytical Reports

FIGURES



Approved

© Souder, Miller & Associates, 2020, All Rights Reserved

TABLES

Site Information (19.15.29.11.A(2, 3, and 4) NMAC	Source/Notes	
Depth to Groundwater (feet bgs)	>25 years	New Mexico Office of the State Engineer
Hortizontal Distance From All Water Sources Within 1/2 Mile (ft)	2,283	United States Geological Survey Topo Map
Hortizontal Distance to Nearest Significant Watercourse (ft)	15,840	Unnamed Draw

Closure Criteria (19.15.29.12.B(4) and Table 1 NMAC)						
	Closure Criteria (units in mg/kg)					
Depth to Groundwater	Chloride *numerical limit or background, whichever is greater	ТРН	GRO + DRO	ВТЕХ	Benzene	
< 50' BGS	Х	600	100		50	10
51' to 100'		10000	2500	1000	50	10
>100'		20000	2500	1000	50	10
Surface Water		if yes	s, then			
<300' from continuously flowing watercourse or other significant watercourse? <200' from lakebed, sinkhole or playa lake? Water Well or Water Source	No No					
<500 feet from spring or a private, domestic fresh water well used by less than 5 households for domestic or stock watering purposes? <1000' from fresh water well or spring?	No No					
Human and Other Areas		600	100		50	10
<300' from an occupied permanent residence, school, hospital, institution or church? within incorporated municipal boundaries or within a defined municipal fresh water well field? <100' from wetland? within area overlying a subsurface mine	No No No					
within an unstable area? within a 100-year floodplain?	No No					



Table 3A: Initial Sample Results

		Depth of	Action	Metho	od 8021B		Metho	d 8015D		Method 300.0
Sample ID	Sample Date	Sample (feet bgs)	Taken	ВТЕХ	Benzene	GRO	DRO	MRO	Total TPH	CI-
				mg/Kg	mg/Kg	mg/Kg	mg/Kg	mg/Kg	mg/Kg	mg/Kg
NM	OCD Reclamat	ion Requirement	(0-4 ft)	50	10				100	600
	NMOCD Closure Criteria (>4 ft)			50	10	10	000		2500	20,000
S1	4/9/2021	15'	In-situ	<1.08	<0.12	<24	65	73	138	<60
S2	4/9/2021	15'	Excavate	56.9	<0.12	1,600	1,300	870	3,770	<60
S3	4/9/2021	15'	In-situ	<0.220	<0.024	<4.9	<10	<50	<64.9	<60
S4	4/9/2021	15'	In-situ	<0.216	<0.024	<4.8	<10	<50	<64.8	<61
SW1	4/9/2021	0-4'	In-situ	<0.211	<0.023	<4.7	31	47	78	<60
3001	4/9/2021	4-15'	In-situ	<0.216	<0.024	<4.8	<9.5	<47	<61.3	<60
SW2	4/9/2021	0-4'	Excavate	0.764	<0.024	8.7	29	76	113.7	<60
3002	4/9/2021	4-15'	In-situ	<0.210	<0.023	<4.7	19	<49	19	<60
SW3	4/9/2021	0-4'	In-situ	<0.225	<0.025	<5.0	<9.9	<49	<63.9	<60
34/3	4/9/2021	4-15'	In-situ	<0.219	<0.024	<4.9	<9.9	<49	<63.8	<60
SW4	4/9/2021	0-4'	In-situ	<0.208	<0.023	<4.6	<10	<50	<64.6	<60
3474	4/9/2021	4-15'	In-situ	<0.221	<0.025	<4.9	<9.4	<47	<61.3	<60

"--" = Not Analyzed

BG: Background sample



Enterprise Field Services, LLC Poker Lake Discharge

Table 3B: Confirmation Sample Results

Sample	ple Sample Depth of Action		Metho	Method 8021B		Method 8015D				
ID	Date	Sample (feet bgs)	Taken	ВТЕХ	Benzene	GRO	DRO	MRO	Total TPH	CI-
				mg/Kg	mg/Kg	mg/Kg	mg/Kg	mg/Kg	mg/Kg	mg/Kg
NMOCD	Reclamation	Requireme	nt (0-4 ft)	50	10				100	600
NN	10CD Closur	e Criteria (>	4 ft)	50	10	10	00		2500	20,000
CS1	4/30/2021	15	In-Situ	<0.225	<0.025	<5.0	17	<48	17	<60
CS2	5/7/2021	16.5	In-Situ	<0.224	<0.025	<5.0	<9.9	<50	<64.9	<61
CS3	4/30/2021	15	In-Situ	<0.225	<0.025	<5.0	25	<49	25	<60
CS4	4/30/2021	16.5	In-Situ	<0.225	<0.025	<5.0	<9.8	<49	<63.8	<59
CS5	4/30/2021	3	In-Situ	<0.225	<0.025	<5.0	<9.7	<49	<63.7	<61
CSW1	4/30/2021	0-4	In-Situ	<0.225	<0.025	<5.0	14	<49	14	<60
CSWI	4/30/2021	4-15	In-Situ	<0.225	<0.025	<5.0	<9.2	<46	<60.2	<60
CSW2	4/30/2021	4-15	In-Situ	<0.225	<0.025	<5.0	<9.7	<48	<62.7	<60
CSVVZ	5/7/2021	0-4	In-Situ	<0.225	<0.025	<5.0	31	<47	31	<60
CSW3	4/30/2021	0-4	In-Situ	<0.225	<0.025	<5.0	<9.2	<46	<60.2	<60
CSVVS	4/30/2021	4-15	In-Situ	<0.225	<0.025	<5	<9.8	<49	<63.8	<61
CSW4	4/30/2021	0-4	In-Situ	<0.225	<0.025	<5.0	<9.1	<46	<60.1	<61
C3VV4	4/30/2021	4-16.5	In-Situ	<0.225	<0.025	<5.0	63	1,500	1,563	1,700
CSW5	4/30/2021	0-3	In-Situ	<0.225	<0.025	<5.0	<9.8	<49	<63.8	<60
CSW6	4/30/2021	0-3	In-Situ	<0.225	<0.025	<5.0	<9.6	<48	<62.6	<59
CSW7	4/30/2021	0-3	In-Situ	<0.225	<0.025	<5.0	<8.8	<44	<57.8	<60
CSW8	4/30/2021	0-3	In-Situ	<0.225	<0.025	<5.0	<9.5	<47	<61.5	<59



APPENDIX A FORM C141

District I
1625 N. French Dr., Hobbs, NM 88240
District II
811 S. First St., Artesia, NM 88210
District III
1000 Rio Brazos Road, Aztec, NM 87410
District IV
1220 S. St. Francis Dr., Santa Fe, NM 87505

State of New Mexico Energy Minerals and Natural Resources Department

Oil Conservation Division 1220 South St. Francis Dr. Santa Fe, NM 87505 Form C-141 Revised August 24, 2018 Submit to appropriate OCD District office

Incident ID	NAPP2107728692
District RP	
Facility ID	
Application ID	

Release Notification

Responsible Party

Responsible	Party	Enterprise Field Services LLC		OGRID	241	602	
Contact Nam	ne	Maria Lerma		Contact To	elephone 432	-686-5404	
Contact ema	ntact email mmlerma@eprod.com			Incident #	Incident # (assigned by OCD)		
Contact mail	ing address	PO Box 4324, H	ouston, TX 7721	0			
			Location	of Release S	ource		
Latitude 32	2.196196		(NAD 83 in dec	Longitude _cimal degrees to 5 decimal	-103.916792 mal places)	2	
Site Name	Poker I	ake Discharge Lin	e	Site Type	Gatherin	ig Pipeline	
Date Release	Discovered	March 4, 2021		API# (if app	olicable)		
TT '. T	l a .:	T. 1:	D.			7	
Unit Letter	Section	Township	Range		punty		
О	19	24S	30E	Edo	Eddy		
Surface Owner: ☐ State ☐ Federal ☐ Tribal ☐ Private (Name: BLM) Nature and Volume of Release							
	Motorio	l(s) Pologod (Sologt al	I that apply and attach	coloulations or specific	justification for the	vyolumos provided helevy)	
Crude Oi		Volume Release		calculations of specific	volume Recovered (bbls)		
Produced	Water	Volume Release	d (bbls)		Volume Recovered (bbls)		
		Is the concentrat	ion of dissolved c >10,000 mg/l?	hloride in the	ne Yes No		
Condensa	ite	Volume Release	d (bbls) 10 gallor	ns pipeline liquids	Volume Reco	overed (bbls) -0-	
■ Natural Gas				Volume Recovered (Mcf) - 0			
Other (de	scribe)	Volume/Weight	Released (provide	e units)	Volume/Weig	ght Recovered (provide units)	
Cause of Rel	ease						
Found a leak on 12" pipeline, cause is to be determined.							

Page 2

Oil Conservation Division

	i uge 10 oj
Incident ID	NAPP2107728692
District RP	
Facility ID	
Application ID	

	T -	
Was this a major release as defined by 19.15.29.7(A) NMAC?	If YES, for what reason(s) does the response	onsible party consider this a major release?
☐ Yes ⊠ No		
If YES, was immediate no	otice given to the OCD? By whom? To w	hom? When and by what means (phone, email, etc)?
	Initial R	esponse
The responsible p	party must undertake the following actions immediate	ly unless they could create a safety hazard that would result in injury
☐ The source of the rele	ase has been stopped.	
The impacted area has	s been secured to protect human health and	the environment.
Released materials ha	ve been contained via the use of berms or	dikes, absorbent pads, or other containment devices.
All free liquids and re	coverable materials have been removed an	d managed appropriately.
If all the actions described	l above have <u>not</u> been undertaken, explain	why:
has begun, please attach a	narrative of actions to date. If remedial	emediation immediately after discovery of a release. If remediation efforts have been successfully completed or if the release occurred blease attach all information needed for closure evaluation.
regulations all operators are r public health or the environm failed to adequately investiga	required to report and/or file certain release not nent. The acceptance of a C-141 report by the Cate and remediate contamination that pose a three	best of my knowledge and understand that pursuant to OCD rules and fications and perform corrective actions for releases which may endanger OCD does not relieve the operator of liability should their operations have eat to groundwater, surface water, human health or the environment. In responsibility for compliance with any other federal, state, or local laws
Printed Name: <u>Maria M</u>	. Lerma	Title: Senior Field Environmental Scientist
Signature: Maria	m Leina	Date: 3/18/2021
email: <u>mmlerma@eproc</u>	1.com	Telephone: <u>432-686-5404</u>
OCD Only		
Received by: Ramona	Marcus	Date: 4/13/2021

District I
1625 N. French Dr., Hobbs, NM 88240
District II
811 S. First St., Artesia, NM 88210
District III
1000 Rio Brazos Road, Aztec, NM 87410
District IV
1220 S. St. Francis Dr., Santa Fe, NM 87505

32.196494

Poker Lake Discharge Line

Latitude

Site Name

State of New Mexico Energy Minerals and Natural Resources Department

Oil Conservation Division 1220 South St. Francis Dr. Santa Fe, NM 87505 Form C-141
Revised August 24, 2018
Submit to appropriate OCD District office

Incident ID	NAPP2109535682
District RP	
Facility ID	
Application ID	

Release Notification

Responsible Party

Responsible Party	Enterprise Field Services LLC	OGRID	241602
Contact Name	Robert Dunaway	Contact Telephone	575-628-6802
Contact email	rhdunaway@eprod.com	Incident # (assigned by	OCD) nAPP2109535682
Contact mailing address	PO Box 4324, Houston, TX 77210		

Location of Release Source

(NAD 83 in decimal degrees to 5 decimal places)

Longitude

Site Type

-103.916670

Gathering Pipeline

Date Release Discovered March 23, 2021				API# (i	(if applicable)
Unit Letter	Section	Township	Range Coun		County
0	19	24S	30E	I	Eddy
Surface Owner	Surface Owner: State Federal Tribal Private (Name: BLM)				
			Nature and	l Volume o	of Release
	Material	(s) Released (Select all	that apply and attach	calculations or spe	ecific justification for the volumes provided below)
Crude Oil		Volume Release		•	Volume Recovered (bbls)
Produced	Water	Volume Released	d (bbls)		Volume Recovered (bbls)
		Is the concentration of dissolved chloride in the produced water > 10,000 mg/1?			☐ Yes ☐ No
⊠ Condensa	te	Volume Released (bbls) 0.5 pipeline liquids			Volume Recovered (bbls) -0-
Natural G	Gas Volume Released (Mcf) 243				Volume Recovered (Mcf) - 0
Other (des	describe) Volume/Weight Released (provide units)			units)	Volume/Weight Recovered (provide units)
Cause of Release					
Found a leak on 12" pipeline, cause is to be determined.					

Received by OCD: 7/16/2021/6:49:22 AM State of New Mexico
Page 2 Oil Conservation Division

	Page 20 lof 92
Incident ID	NAPP2109535682
District RP	
Facility ID	
Application ID	

Was this a major release as defined by	If YES, for what reason(s) does the response	onsible party consider this a major release?			
19.15.29.7(A) NMAC?					
☐ Yes ⊠ No					
If YES, was immediate no	otice given to the OCD? By whom? To w	hom? When and by what means (phone, email, etc)?			
	T '' 1D				
	Initial R	esponse			
The responsible p	party must undertake the following actions immediate	ly unless they could create a safety hazard that would result in injury			
The source of the rele	ease has been stopped.				
	is been secured to protect human health and	I the environment.			
Released materials ha	we been contained via the use of berms or	dikes, absorbent pads, or other containment devices.			
All free liquids and re	ecoverable materials have been removed ar	nd managed appropriately.			
If all the actions described	d above have <u>not</u> been undertaken, explain	why:			
has begun, please attach a	Per 19.15.29.8 B. (4) NMAC the responsible party may commence remediation immediately after discovery of a release. If remediation has begun, please attach a narrative of actions to date. If remedial efforts have been successfully completed or if the release occurred within a lined containment area (see 19.15.29.11(A)(5)(a) NMAC), please attach all information needed for closure evaluation.				
		best of my knowledge and understand that pursuant to OCD rules and ifications and perform corrective actions for releases which may endanger			
public health or the environn	ment. The acceptance of a C-141 report by the	OCD does not relieve the operator of liability should their operations have			
addition, OCD acceptance of		eat to groundwater, surface water, human health or the environment. In fresponsibility for compliance with any other federal, state, or local laws			
and/or regulations.					
Printed Name: Robert	Printed Name: Robert Dunaway Title: Senior Environmental Engineer				
Signature: H. A.	Signature: H. Many Date: 4/5/21				
email: rhdunaway@epro	od.com	Telephone: 515-628-6802			
OCD Only					
Received by: Ramons	a Marcus	Date: 4/27/2021			

District I
1625 N. French Dr., Hobbs, NM 88240
District II
811 S. First St., Artesia, NM 88210
District III
1000 Rio Brazos Road, Aztec, NM 87410
District IV
1220 S. St. Francis Dr., Santa Fe, NM 87505

Responsible Party

State of New Mexico Energy Minerals and Natural Resources Department

Oil Conservation Division 1220 South St. Francis Dr. Santa Fe, NM 87505 Form C-141 Revised August 24, 2018 Submit to appropriate OCD District office

Incident ID	NAPP2111739546
District RP	
Facility ID	
Application ID	

Release Notification

Responsible Party

Enterprise Field Services LLC

OGRID

241602

Contact Nan	ne	Robert Dunaway		Contact To	Contact Telephone 575-628-6802		
Contact ema	il	rhdunaway@ep	Incident #	Incident # (assigned by OCD) nAPP2111739546			
Contact mail	ing address	PO Box 4324, I	Houston, TX 77210				
Latitude 32	2.196494			Frelease So Longitude Longitude of the state of the sta	-103.91667	70	
Site Name	Poker L	ake Discharge Lir	ne e	Site Type	Gatheri	ng Pipeline	
Date Release	Discovered	April 12, 2021		API# (if app	olicable)		
Unit Letter	Section 19	Township 24S	Range 30E	Coun			
Surface Owner: State Federal Tribal Private (Name: BLM Nature and Volume of Release Material(s) Released (Select all that apply and attach calculations or specific justification for the volumes provided below)					e volumes provided below)		
Crude Oil		Volume Release	d (bbls)		Volume Reco	overed (bbls)	
Produced	Water	Volume Release	d (bbls)		Volume Recovered (bbls)		
		Is the concentrat	oride in the	☐ Yes ☐ No			
□ Condensar	te	Volume Release	eliquids	Volume Recovered (bbls) -0-			
Natural G	Gas Volume Released (Mcf) 278				Volume Recovered (Mcf) - 0		
Other (describe) Volume/Weight Released (provide units)			nits)	Volume/Weig	ght Recovered (provide units)		
	Cause of Release Found a leak on 12" pipeline, cause is to be determined.						

Page 2

State of New Mexico
Oil Conservation Division

Incident ID	NAPP2111739546
District RP	
Facility ID	
Application ID	

Was this a major release as defined by 19.15.29.7(A) NMAC? ☐ Yes ☑ No	If YES, for what reason(s) does the respondent	onsible party consider this a major release?			
If YES, was immediate no	otice given to the OCD? By whom? To w	thom? When and by what means (phone, email, etc)?			
The responsible p	Initial R	esponse			
☐ The source of the rele					
☐ The impacted area has	s been secured to protect human health and	the environment.			
Released materials have	ve been contained via the use of berms or	dikes, absorbent pads, or other containment devices.			
All free liquids and re	coverable materials have been removed ar	nd managed appropriately.			
Dec 10 15 20 9 D (4) NIM	AC the recovery this weath many common and	and disting immediately often discovery of a valence. If now disting			
has begun, please attach a	narrative of actions to date. If remedial	remediation immediately after discovery of a release. If remediation efforts have been successfully completed or if the release occurred blease attach all information needed for closure evaluation.			
regulations all operators are republic health or the environm failed to adequately investigated	equired to report and/or file certain release not ent. The acceptance of a C-141 report by the 0 te and remediate contamination that pose a thro	best of my knowledge and understand that pursuant to OCD rules and fications and perform corrective actions for releases which may endanger OCD does not relieve the operator of liability should their operations have eat to groundwater, surface water, human health or the environment. In responsibility for compliance with any other federal, state, or local laws			
Printed Name: Robert D	rinted Name: Robert Dunaway Title: Senior Environmental Engineer				
Signature:		Date: 4/27/2			
email: rhdunaway@eprod	Leom	Telephone: <u>575-628-6802</u>			
OCD Only					
Received by: Ramon	a Marcus	Date: 5/10/2021			

District I
1625 N. French Dr., Hobbs, NM 88240
District II
811 S. First St., Artesia, NM 88210
District III
1000 Rio Brazos Road, Aztec, NM 87410
District IV
1220 S. St. Francis Dr., Santa Fe, NM 87505

State of New Mexico Energy Minerals and Natural Resources Department

Oil Conservation Division 1220 South St. Francis Dr. Santa Fe, NM 87505 Form C-141 Revised August 24, 2018 Submit to appropriate OCD District office

Incident ID	NAPP2111740970
District RP	
Facility ID	
Application ID	

Release Notification

Responsible Party

Responsible	Party	Enterprise Field Services LLC		OGRID	24	1602	
Contact Nam	ne	Robert Dunaway			Contact Telephone 575-628-6802		
Contact emai	il	rhdunaway@ep	rod.com	Incident #	(assigned by OCL	nAPP2111740970	
Contact mail	ing address	PO Box 4324, F	Iouston, TX 77210				
			Location of	Release S	ource		
Latitude 32	2.196494				-103.91667	70	
			(NAD 83 in decimal	degrees to 5 decim	nal places)		
Site Name	Poker I	ake Discharge Lir	ne	Site Type	Gatheri	ng Pipeline	
Date Release Discovered April 14, 2021			API# (if app	API# (if applicable)			
Unit Letter	Section	Township Range Cour		Cour	nty		
0	19	24S 30E Ede			y		
Surface Owner: State Federal Tribal Private (Name: BLM)		
			Nature and V	olume of I	Release		
			that apply and attach calcu	lations or specific			
Crude Oil		Volume Release	d (bbls)		Volume Reco	overed (bbls)	
Produced	Water	Volume Released (bbls)			Volume Reco	overed (bbls)	
		Is the concentration of dissolved chloride in the produced water >10,000 mg/l?			Yes N	No	
	te	Volume Released (bbls) 0.5 pipeline liquids			Volume Reco	overed (bbls) -0-	
Natural G	as	Volume Released	d (Mcf) 278		Volume Reco	overed (Mcf) - 0	
Other (des	scribe)	v) Volume/Weight Released (provide units)			Volume/Wei	ght Recovered (provide units)	

Found a leak on 12" pipeline, cause is to be determined.

Cause of Release

Page 2

State of New Mexico Oil Conservation Division

Incident ID	NAPP2111740970
District RP	
Facility ID	
Application ID	

Was this a major release as defined by 19.15.29.7(A) NMAC?	If YES, for what reason(s) does the resp	onsible party consider this a major release?
☐ Yes ☒ No		
If YES, was immediate no	otice given to the OCD? By whom? To v	whom? When and by what means (phone, email, etc)?
	Initial F	Response
The responsible p	party must undertake the following actions immediat	ely unless they could create a safety hazard that would result in injury
☐ The source of the rele	ase has been stopped.	
☐ The impacted area has	s been secured to protect human health an	d the environment.
Released materials have	ve been contained via the use of berms or	dikes, absorbent pads, or other containment devices.
All free liquids and re	coverable materials have been removed as	nd managed appropriately.
If all the actions described	above have <u>not</u> been undertaken, explain	why:
D . 10 16 20 0 D (4) >D (31	in the second se
has begun, please attach a	narrative of actions to date. If remedial	remediation immediately after discovery of a release. If remediation efforts have been successfully completed or if the release occurred please attach all information needed for closure evaluation.
regulations all operators are republic health or the environm failed to adequately investigated	equired to report and/or file certain release not ent. The acceptance of a C-141 report by the te and remediate contamination that pose a thr	best of my knowledge and understand that pursuant to OCD rules and ifications and perform corrective actions for releases which may endanger OCD does not relieve the operator of liability should their operations have eat to groundwater, surface water, human health or the environment. In responsibility for compliance with any other federal, state, or local laws
Printed Name: Robert	unaway	Title: Senior Environmental Engineer
Signature:	Muy	Date: 4/27/21
email: <u>rhdunaway@eproc</u>	1.com	Telephone: <u>575-628-6802</u>
OCD Only Ramona	a Marcus	
	a matons	5/10/2021
Received by:		Date:

APPENDIX B WATER WELL DATA



New Mexico Office of the State Engineer Water Column/Average Depth to Water

(A CLW##### in the POD suffix indicates the POD has been replaced & no longer serves a water right file.) (R=POD has been replaced, O=orphaned,

C=the file is closed)

(quarters are 1=NW 2=NE 3=SW 4=SE)

(quarters are smallest to largest) (NAD83 UTM in meters)

(In feet)

POD Sub-Depth Depth Water **POD Number** Code basin County 64 16 4 Sec Tws Rng **Distance Well Water Column** 602130 3563412 696 130 150 C 02109 **CUB** 1 2 4 19 24S 30E -20

Average Depth to Water: 150 feet

Minimum Depth: 150 feet

Maximum Depth: 150 feet

Record Count: 1

UTMNAD83 Radius Search (in meters):

Easting (X): 602106.88 Northing (Y): 3562716.52 Radius: 1608



USGS Home Contact USGS Search USGS

National Water Information System: Web Interface

USGS Water Resources

Data Category:		Geographic Area:		
Groundwater	~	United States	~	GO

Click to hideNews Bulletins

- Explore the **NEW** <u>USGS National Water Dashboard</u> to access real-time data from over 13,500 stations nationwide.
- Full News 🔊

Groundwater levels for the Nation

* IMPORTANT: Next Generation Station Page

Search Results -- 1 sites found

Agency code = usgs site_no list =

• 321205103544701

Minimum number of levels = 1

Save file of selected sites to local disk for future upload

USGS 321205103544701 24S.30E.19.42113

Eddy County, New Mexico

Table of data Tab-separated data Graph of data

Latitude 32°12'05", Longitude 103°54'47" NAD27

Land-surface elevation 3,188 feet above NAVD88

The depth of the well is 452 feet below land surface.

This well is completed in the Pecos River Basin alluvial aquifer (N100PCSRVR) national aquifer.

This well is completed in the Rustler Formation (312RSLR) local aquifer.

Output formats

Reselect period										
Date	Time	? Water-level date- time accuracy	? Parameter code	Water level, feet below land surface	Water level, feet above specific vertical datum	Referenced vertical datum	? Status	? Method of measurement	? Measuring agency	? Source measu
1958-10-24	1	D	62610		2958.66	NGVD29	1	Z		
1958-10-24	1	D	62611		2960.30	NAVD88	1	Z		
1958-10-24	1	D	72019	227.70			1	Z		
1959-03-19)	D	62610		2958.61	NGVD29	1	Z		
1959-03-19)	D	62611		2960.25	NAVD88	1	Z		
1959-03-19)	D	72019	227.75			1	Z		
1975-12-10)	D	62610		2954.58	NGVD29	1	Z		
1975-12-10)	D	62611		2956.22	NAVD88	1	Z		
1975-12-10)	D	72019	231.78			1	Z		
1976-01-16	5	D	62610		2949.10	NGVD29	1	Z		
1976-01-16	5	D	62611		2950.74	NAVD88	1	Z		
1976-01-16	5	D	72019	237.26			1	Z		
1976-12-01	L	D	62610		2955.63	NGVD29	1	Z		
1976-12-01	L	D	62611		2957.27	NAVD88	1	Z		
1976-12-01	L	D	72019	230.73			1	Z		

2955.74

2957.38

NGVD29

NAVD88

1

1

Ζ

Z

D

D

62610

62611

1977-01-14

1977-01-14

Date	Time	? Water- level date- time accuracy	? Parameter code	Water level, feet below land surface	Water level, feet above specific vertical datum	Referenced vertical datum	? Status	? Method of measurement	? Measuring agency	? Source measu
1977-01-14		D	72019	230.62			1	Z		
1983-02-01		D	62610		2950.43	NGVD29	1	Z		
1983-02-01		D	62611		2952.07	NAVD88	1	Z		
1983-02-01		D	72019	235.93			1	Z		
1987-10-15		D	62610		2953.06	NGVD29	1	S		
1987-10-15		D	62611		2954.70	NAVD88	1	S		
1987-10-15		D	72019	233.30			1	S		
1998-01-27		D	62610		2955.34	NGVD29	1	S		
1998-01-27		D	62611		2956.98	NAVD88	1	S		
1998-01-27		D	72019	231.02			1	S		

Exp	lanation

Section	Code	Description
Water-level date-time accuracy	D	Date is accurate to the Day
Parameter code	62610	Groundwater level above NGVD 1929, feet
Parameter code	62611	Groundwater level above NAVD 1988, feet
Parameter code	72019	Depth to water level, feet below land surface
Referenced vertical datum	NAVD88	North American Vertical Datum of 1988
Referenced vertical datum	NGVD29	National Geodetic Vertical Datum of 1929
Status	1	Static
Method of measurement	S	Steel-tape measurement.
Method of measurement	Z	Other.
Measuring agency		Not determined
Source of measurement		Not determined
Water-level approval status	А	Approved for publication Processing and review completed.

Questions about sites/data?
Feedback on this web site
Automated retrievals
Help
Data Tips
Explanation of terms
Subscribe for system changes
News

Accessibility FOIA Privacy Policies and Notices

<u>U.S. Department of the Interior</u> | <u>U.S. Geological Survey</u> **Title: Groundwater for USA: Water Levels**

URL: https://nwis.waterdata.usgs.gov/nwis/gwlevels?

Page Contact Information: <u>USGS Water Data Support Team</u>

Page Last Modified: 2021-04-08 13:22:06 EDT

0.4 0.37 nadww01

USA.gov

APPENDIX C FIELD NOTES & PHOTO LOG

Poller Leice -April 9, 2021 Tartiel Semples SI-SY and SWI-SM were collected at one of initial reliese Por Poker Ceke. Semples 5/2 54 Collected at 15' bgs. Com Sietenall head + wo Semples collected, one of 4-151 and another at 0-4' bgs.
Weter well within 1/2 mile hes depth to granes water -1- Sul a wider closur criteria

Sul 53 For lower portion of exc for lower portion of execution Semples here Seboutteed to
Hell Lebs in ABQ, NM. Swz @ 0-4' was extended another 5/7/21 Z' to the east. New Confirmation Sample collected at this location Cleared Rich - Schening for chlorious and TPH. The bestion of Sorphe SZ wes extended about to 16.5' bgs. Field-Screening indicated that ex this depth, 52 was clear or high Chlorides and TPH.

Rete in the Rain

















APPENDIX D LABORATORY ANALYTICAL REPORTS



Hall Environmental Analysis Laboratory 4901 Hawkins NE Albuquerque, NM 87109 TEL: 505-345-3975 FAX: 505-345-4107 Website: clients.hallenvironmental.com

April 21, 2021

Ashley Maxwell Souder, Miller & Associates 201 S Halagueno Carlsbad, NM 88221 TEL: (575) 689-8801

FAX

RE: Poker Lake OrderNo.: 2104602

Dear Ashley Maxwell:

Hall Environmental Analysis Laboratory received 12 sample(s) on 4/14/2021 for the analyses presented in the following report.

These were analyzed according to EPA procedures or equivalent. To access our accredited tests please go to www.hallenvironmental.com or the state specific web sites. In order to properly interpret your results, it is imperative that you review this report in its entirety. See the sample checklist and/or the Chain of Custody for information regarding the sample receipt temperature and preservation. Data qualifiers or a narrative will be provided if the sample analysis or analytical quality control parameters require a flag. When necessary, data qualifiers are provided on both the sample analysis report and the QC summary report, both sections should be reviewed. All samples are reported, as received, unless otherwise indicated. Lab measurement of analytes considered field parameters that require analysis within 15 minutes of sampling such as pH and residual chlorine are qualified as being analyzed outside of the recommended holding time.

Please don't hesitate to contact HEAL for any additional information or clarifications.

ADHS Cert #AZ0682 -- NMED-DWB Cert #NM9425 -- NMED-Micro Cert #NM0901

Sincerely,

Andy Freeman

Laboratory Manager

andyl

4901 Hawkins NE

Albuquerque, NM 87109

Lab Order **2104602**Date Reported: **4/21/2021**

Hall Environmental Analysis Laboratory, Inc.

CLIENT: Souder, Miller & Associates Client Sample ID: S1

 Project:
 Poker Lake
 Collection Date: 4/9/2021 11:00:00 AM

 Lab ID:
 2104602-001
 Matrix: SOIL
 Received Date: 4/14/2021 7:32:00 AM

Analyses	Result	RL	Qual	Units	DF	Date Analyzed	Batch
EPA METHOD 300.0: ANIONS						Analyst	: VP
Chloride	ND	60		mg/Kg	20	4/17/2021 3:05:40 PM	59463
EPA METHOD 8015M/D: DIESEL RANGE OR	GANICS					Analyst	: mb
Diesel Range Organics (DRO)	65	9.0		mg/Kg	1	4/16/2021 2:49:00 PM	59419
Motor Oil Range Organics (MRO)	73	45		mg/Kg	1	4/16/2021 2:49:00 PM	59419
Surr: DNOP	58.7	70-130	S	%Rec	1	4/16/2021 2:49:00 PM	59419
EPA METHOD 8015D: GASOLINE RANGE						Analyst	: NSB
Gasoline Range Organics (GRO)	ND	24	D	mg/Kg	5	4/16/2021 2:17:23 PM	59408
Surr: BFB	102	70-130	D	%Rec	5	4/16/2021 2:17:23 PM	59408
EPA METHOD 8021B: VOLATILES						Analyst	: NSB
Benzene	ND	0.12	D	mg/Kg	5	4/16/2021 2:17:23 PM	59408
Toluene	ND	0.24	D	mg/Kg	5	4/16/2021 2:17:23 PM	59408
Ethylbenzene	ND	0.24	D	mg/Kg	5	4/16/2021 2:17:23 PM	59408
Xylenes, Total	ND	0.48	D	mg/Kg	5	4/16/2021 2:17:23 PM	59408
Surr: 4-Bromofluorobenzene	94.8	70-130	D	%Rec	5	4/16/2021 2:17:23 PM	59408

Refer to the QC Summary report and sample login checklist for flagged QC data and preservation information.

Qualifiers:

- Value exceeds Maximum Contaminant Level.
- D Sample Diluted Due to Matrix
- H Holding times for preparation or analysis exceeded
- ND Not Detected at the Reporting Limit
- PQL Practical Quanitative Limit

- B Analyte detected in the associated Method Blank
- E Value above quantitation range
- J Analyte detected below quantitation limits
- P Sample pH Not In Range
- RL Reporting Limit

Page 1 of 19

Lab Order **2104602**Date Reported: **4/21/2021**

Hall Environmental Analysis Laboratory, Inc.

CLIENT: Souder, Miller & Associates Client Sample ID: S2

Project: Poker Lake
 Collection Date: 4/9/2021 11:05:00 AM

 Lab ID: 2104602-002
 Matrix: SOIL
 Received Date: 4/14/2021 7:32:00 AM

Analyses	Result	RL	Qual	Units	DF	Date Analyzed	Batch
EPA METHOD 300.0: ANIONS						Analyst	: VP
Chloride	ND	60		mg/Kg	20	4/17/2021 3:18:04 PM	59463
EPA METHOD 8015M/D: DIESEL RANGE ORG	SANICS					Analyst	: SB
Diesel Range Organics (DRO)	1300	98		mg/Kg	10	4/19/2021 2:18:48 PM	59431
Motor Oil Range Organics (MRO)	870	490		mg/Kg	10	4/19/2021 2:18:48 PM	59431
Surr: DNOP	0	70-130	S	%Rec	10	4/19/2021 2:18:48 PM	59431
EPA METHOD 8015D: GASOLINE RANGE						Analyst	CCM
Gasoline Range Organics (GRO)	1600	25		mg/Kg	5	4/16/2021 11:38:00 AM	59417
Surr: BFB	537	70-130	S	%Rec	5	4/16/2021 11:38:00 AM	59417
EPA METHOD 8021B: VOLATILES						Analyst	CCM
Benzene	ND	0.12		mg/Kg	5	4/16/2021 11:38:00 AM	59417
Toluene	7.3	0.25		mg/Kg	5	4/16/2021 11:38:00 AM	59417
Ethylbenzene	7.6	0.25		mg/Kg	5	4/16/2021 11:38:00 AM	59417
Xylenes, Total	42	0.49		mg/Kg	5	4/16/2021 11:38:00 AM	59417
Surr: 4-Bromofluorobenzene	161	70-130	S	%Rec	5	4/16/2021 11:38:00 AM	59417

Refer to the QC Summary report and sample login checklist for flagged QC data and preservation information.

Qualifiers:

- Value exceeds Maximum Contaminant Level.
- D Sample Diluted Due to Matrix
- H Holding times for preparation or analysis exceeded
- ND Not Detected at the Reporting Limit
- PQL Practical Quanitative Limit
- S % Recovery outside of range due to dilution or matrix

- B Analyte detected in the associated Method Blank
- E Value above quantitation range
- J Analyte detected below quantitation limits
- P Sample pH Not In Range
- RL Reporting Limit

Page 2 of 19

Lab Order **2104602**Date Reported: **4/21/2021**

Hall Environmental Analysis Laboratory, Inc.

CLIENT: Souder, Miller & Associates Client Sample ID: S3

 Project:
 Poker Lake
 Collection Date: 4/9/2021 11:10:00 AM

 Lab ID:
 2104602-003
 Matrix: SOIL
 Received Date: 4/14/2021 7:32:00 AM

Analyses	Result	RL	Qual Units	DF	Date Analyzed	Batch
EPA METHOD 300.0: ANIONS					Analyst	: VP
Chloride	ND	60	mg/Kg	20	4/17/2021 3:30:28 PM	59463
EPA METHOD 8015M/D: DIESEL RANGE ORG	ANICS				Analyst	: SB
Diesel Range Organics (DRO)	ND	10	mg/Kg	1	4/19/2021 1:53:22 PM	59431
Motor Oil Range Organics (MRO)	ND	50	mg/Kg	1	4/19/2021 1:53:22 PM	59431
Surr: DNOP	117	70-130	%Rec	1	4/19/2021 1:53:22 PM	59431
EPA METHOD 8015D: GASOLINE RANGE					Analyst	: CCM
Gasoline Range Organics (GRO)	ND	4.9	mg/Kg	1	4/16/2021 12:58:00 PM	59417
Surr: BFB	106	70-130	%Rec	1	4/16/2021 12:58:00 PM	59417
EPA METHOD 8021B: VOLATILES					Analyst	: CCM
Benzene	ND	0.024	mg/Kg	1	4/16/2021 12:58:00 PM	59417
Toluene	ND	0.049	mg/Kg	1	4/16/2021 12:58:00 PM	59417
Ethylbenzene	ND	0.049	mg/Kg	1	4/16/2021 12:58:00 PM	59417
Xylenes, Total	ND	0.098	mg/Kg	1	4/16/2021 12:58:00 PM	59417
Surr: 4-Bromofluorobenzene	87.2	70-130	%Rec	1	4/16/2021 12:58:00 PM	59417

Refer to the QC Summary report and sample login checklist for flagged QC data and preservation information.

Qualifiers:

- * Value exceeds Maximum Contaminant Level.
- D Sample Diluted Due to Matrix
- H Holding times for preparation or analysis exceeded
- ND Not Detected at the Reporting Limit
- PQL Practical Quanitative Limit

- B Analyte detected in the associated Method Blank
- E Value above quantitation range
- J Analyte detected below quantitation limits
- P Sample pH Not In Range
- RL Reporting Limit

Page 3 of 19

Lab Order **2104602**Date Reported: **4/21/2021**

Hall Environmental Analysis Laboratory, Inc.

CLIENT: Souder, Miller & Associates Client Sample ID: S4

 Project:
 Poker Lake
 Collection Date: 4/9/2021 11:15:00 AM

 Lab ID:
 2104602-004
 Matrix: SOIL
 Received Date: 4/14/2021 7:32:00 AM

Analyses	Result	RL	Qual Units	DF	Date Analyzed	Batch
EPA METHOD 300.0: ANIONS					Analyst	: VP
Chloride	ND	61	mg/Kg	20	4/17/2021 3:42:53 PM	59463
EPA METHOD 8015M/D: DIESEL RANGE ORG	ANICS				Analyst	: SB
Diesel Range Organics (DRO)	ND	10	mg/Kg	1	4/19/2021 2:05:55 PM	59431
Motor Oil Range Organics (MRO)	ND	50	mg/Kg	1	4/19/2021 2:05:55 PM	59431
Surr: DNOP	106	70-130	%Rec	1	4/19/2021 2:05:55 PM	59431
EPA METHOD 8015D: GASOLINE RANGE					Analyst	CCM
Gasoline Range Organics (GRO)	ND	4.8	mg/Kg	1	4/16/2021 1:57:00 PM	59417
Surr: BFB	94.8	70-130	%Rec	1	4/16/2021 1:57:00 PM	59417
EPA METHOD 8021B: VOLATILES					Analyst	: CCM
Benzene	ND	0.024	mg/Kg	1	4/16/2021 1:57:00 PM	59417
Toluene	ND	0.048	mg/Kg	1	4/16/2021 1:57:00 PM	59417
Ethylbenzene	ND	0.048	mg/Kg	1	4/16/2021 1:57:00 PM	59417
Xylenes, Total	ND	0.096	mg/Kg	1	4/16/2021 1:57:00 PM	59417
Surr: 4-Bromofluorobenzene	80.2	70-130	%Rec	1	4/16/2021 1:57:00 PM	59417

Refer to the QC Summary report and sample login checklist for flagged QC data and preservation information.

Qualifiers:

- * Value exceeds Maximum Contaminant Level.
- D Sample Diluted Due to Matrix
- H Holding times for preparation or analysis exceeded
- ND Not Detected at the Reporting Limit
- PQL Practical Quanitative Limit
- S % Recovery outside of range due to dilution or matrix

- B Analyte detected in the associated Method Blank
- E Value above quantitation range
- J Analyte detected below quantitation limits
- P Sample pH Not In Range
- RL Reporting Limit

Page 4 of 19

Date Reported: 4/21/2021

Hall Environmental Analysis Laboratory, Inc.

CLIENT: Souder, Miller & Associates Client Sample ID: SW1 0-4

 Project:
 Poker Lake
 Collection Date: 4/9/2021 11:20:00 AM

 Lab ID:
 2104602-005
 Matrix: SOIL
 Received Date: 4/14/2021 7:32:00 AM

Analyses	Result	RL	Qual Units	DF	Date Analyzed	Batch
EPA METHOD 300.0: ANIONS					Analyst	: VP
Chloride	ND	60	mg/Kg	20	4/17/2021 3:55:17 PM	59463
EPA METHOD 8015M/D: DIESEL RANGE ORG	ANICS				Analyst	: mb
Diesel Range Organics (DRO)	31	9.3	mg/Kg	1	4/17/2021 12:52:48 PM	59446
Motor Oil Range Organics (MRO)	47	46	mg/Kg	1	4/17/2021 12:52:48 PM	59446
Surr: DNOP	108	70-130	%Rec	1	4/17/2021 12:52:48 PM	59446
EPA METHOD 8015D: GASOLINE RANGE					Analyst	: CCM
Gasoline Range Organics (GRO)	ND	4.7	mg/Kg	1	4/16/2021 2:17:00 PM	59417
Surr: BFB	105	70-130	%Rec	1	4/16/2021 2:17:00 PM	59417
EPA METHOD 8021B: VOLATILES					Analyst	: CCM
Benzene	ND	0.023	mg/Kg	1	4/16/2021 2:17:00 PM	59417
Toluene	ND	0.047	mg/Kg	1	4/16/2021 2:17:00 PM	59417
Ethylbenzene	ND	0.047	mg/Kg	1	4/16/2021 2:17:00 PM	59417
Xylenes, Total	ND	0.094	mg/Kg	1	4/16/2021 2:17:00 PM	59417
Surr: 4-Bromofluorobenzene	83.4	70-130	%Rec	1	4/16/2021 2:17:00 PM	59417

Refer to the QC Summary report and sample login checklist for flagged QC data and preservation information.

Qualifiers:

- * Value exceeds Maximum Contaminant Level.
- D Sample Diluted Due to Matrix
- H Holding times for preparation or analysis exceeded
- ND Not Detected at the Reporting Limit
- PQL Practical Quanitative Limit

- B Analyte detected in the associated Method Blank
- E Value above quantitation range
- J Analyte detected below quantitation limits
- P Sample pH Not In Range
- RL Reporting Limit

Page 5 of 19

CLIENT: Souder, Miller & Associates

Analytical Report

Lab Order **2104602**Date Reported: **4/21/2021**

Hall Environmental Analysis Laboratory, Inc.

Client Sample ID: SW1 4-Base

 Project:
 Poker Lake
 Collection Date: 4/9/2021 11:25:00 AM

 Lab ID:
 2104602-006
 Matrix: SOIL
 Received Date: 4/14/2021 7:32:00 AM

Result **RL Oual Units DF** Date Analyzed **Batch** Analyses **EPA METHOD 300.0: ANIONS** Analyst: VP Chloride ND 60 mg/Kg 20 4/17/2021 4:32:31 PM 59463 **EPA METHOD 8015M/D: DIESEL RANGE ORGANICS** Analyst: **mb** Diesel Range Organics (DRO) ND 9.5 mg/Kg 4/17/2021 1:05:04 PM Motor Oil Range Organics (MRO) ND 47 mg/Kg 1 4/17/2021 1:05:04 PM 59446 Surr: DNOP 99.4 %Rec 4/17/2021 1:05:04 PM 70-130 59446 **EPA METHOD 8015D: GASOLINE RANGE** Analyst: CCM ND 4/16/2021 2:37:00 PM Gasoline Range Organics (GRO) 59417 4.8 mg/Kg Surr: BFB 95.2 70-130 %Rec 4/16/2021 2:37:00 PM 59417 **EPA METHOD 8021B: VOLATILES** Analyst: CCM ND 0.024 4/16/2021 2:37:00 PM 59417 Benzene mg/Kg Toluene ND 0.048 mg/Kg 4/16/2021 2:37:00 PM 59417 Ethylbenzene ND 0.048 mg/Kg 4/16/2021 2:37:00 PM 59417 Xylenes, Total ND 0.096 mg/Kg 4/16/2021 2:37:00 PM 59417 Surr: 4-Bromofluorobenzene 70-130 4/16/2021 2:37:00 PM 59417 83.6 %Rec

Refer to the QC Summary report and sample login checklist for flagged QC data and preservation information.

Qualifiers:

- Value exceeds Maximum Contaminant Level.
- D Sample Diluted Due to Matrix
- H Holding times for preparation or analysis exceeded
- ND Not Detected at the Reporting Limit
- PQL Practical Quanitative Limit
- S % Recovery outside of range due to dilution or matrix

- B Analyte detected in the associated Method Blank
- E Value above quantitation range
- J Analyte detected below quantitation limits
- P Sample pH Not In Range
- RL Reporting Limit

Page 6 of 19

Lab Order **2104602**Date Reported: **4/21/2021**

Hall Environmental Analysis Laboratory, Inc.

CLIENT: Souder, Miller & Associates Client Sample ID: SW2 0-4

Project: Poker Lake
 Collection Date: 4/9/2021 11:30:00 AM

 Lab ID: 2104602-007
 Matrix: SOIL
 Received Date: 4/14/2021 7:32:00 AM

Analyses	Result	RL	Qual	Units	DF	Date Analyzed	Batch
EPA METHOD 300.0: ANIONS						Analyst	: VP
Chloride	ND	60		mg/Kg	20	4/17/2021 4:44:56 PM	59463
EPA METHOD 8015M/D: DIESEL RANGE ORG	SANICS					Analyst	: mb
Diesel Range Organics (DRO)	29	9.6		mg/Kg	1	4/17/2021 1:17:22 PM	59446
Motor Oil Range Organics (MRO)	76	48		mg/Kg	1	4/17/2021 1:17:22 PM	59446
Surr: DNOP	99.2	70-130		%Rec	1	4/17/2021 1:17:22 PM	59446
EPA METHOD 8015D: GASOLINE RANGE						Analyst	: CCM
Gasoline Range Organics (GRO)	8.7	4.9		mg/Kg	1	4/16/2021 2:57:00 PM	59417
Surr: BFB	133	70-130	S	%Rec	1	4/16/2021 2:57:00 PM	59417
EPA METHOD 8021B: VOLATILES						Analyst	: CCM
Benzene	ND	0.024		mg/Kg	1	4/16/2021 2:57:00 PM	59417
Toluene	0.16	0.049		mg/Kg	1	4/16/2021 2:57:00 PM	59417
Ethylbenzene	0.084	0.049		mg/Kg	1	4/16/2021 2:57:00 PM	59417
Xylenes, Total	0.52	0.097		mg/Kg	1	4/16/2021 2:57:00 PM	59417
Surr: 4-Bromofluorobenzene	88.2	70-130		%Rec	1	4/16/2021 2:57:00 PM	59417

Refer to the QC Summary report and sample login checklist for flagged QC data and preservation information.

Qualifiers:

- Value exceeds Maximum Contaminant Level.
- D Sample Diluted Due to Matrix
- H Holding times for preparation or analysis exceeded
- ND Not Detected at the Reporting Limit
- PQL Practical Quanitative Limit

- B Analyte detected in the associated Method Blank
- E Value above quantitation range
- J Analyte detected below quantitation limits
- P Sample pH Not In Range
- RL Reporting Limit

Page 7 of 19

CLIENT: Souder, Miller & Associates

Analytical Report

Lab Order **2104602**Date Reported: **4/21/2021**

Hall Environmental Analysis Laboratory, Inc.

Client Sample ID: SW2 4-Base

 Project:
 Poker Lake
 Collection Date: 4/9/2021 11:35:00 AM

 Lab ID:
 2104602-008
 Matrix: SOIL
 Received Date: 4/14/2021 7:32:00 AM

Analyses	Result	RL	Qual Units	DF	Date Analyzed	Batch
EPA METHOD 300.0: ANIONS					Analyst	: VP
Chloride	ND	60	mg/Kg	20	4/17/2021 4:57:21 PM	59463
EPA METHOD 8015M/D: DIESEL RANGE ORG	ANICS				Analyst	:: mb
Diesel Range Organics (DRO)	19	9.7	mg/Kg	1	4/17/2021 1:29:39 PM	59446
Motor Oil Range Organics (MRO)	ND	49	mg/Kg	1	4/17/2021 1:29:39 PM	59446
Surr: DNOP	104	70-130	%Rec	1	4/17/2021 1:29:39 PM	59446
EPA METHOD 8015D: GASOLINE RANGE					Analyst	: CCM
Gasoline Range Organics (GRO)	ND	4.7	mg/Kg	1	4/16/2021 3:17:00 PM	59417
Surr: BFB	97.9	70-130	%Rec	1	4/16/2021 3:17:00 PM	59417
EPA METHOD 8021B: VOLATILES					Analyst	: CCM
Benzene	ND	0.023	mg/Kg	1	4/16/2021 3:17:00 PM	59417
Toluene	ND	0.047	mg/Kg	1	4/16/2021 3:17:00 PM	59417
Ethylbenzene	ND	0.047	mg/Kg	1	4/16/2021 3:17:00 PM	59417
Xylenes, Total	ND	0.093	mg/Kg	1	4/16/2021 3:17:00 PM	59417
Surr: 4-Bromofluorobenzene	84.6	70-130	%Rec	1	4/16/2021 3:17:00 PM	59417

Refer to the QC Summary report and sample login checklist for flagged QC data and preservation information.

Qualifiers:

- Value exceeds Maximum Contaminant Level.
- D Sample Diluted Due to Matrix
- H Holding times for preparation or analysis exceeded
- ND Not Detected at the Reporting Limit
- PQL Practical Quanitative Limit
- S % Recovery outside of range due to dilution or matrix

- B Analyte detected in the associated Method Blank
- E Value above quantitation range
- J Analyte detected below quantitation limits
- P Sample pH Not In Range
- RL Reporting Limit

Page 8 of 19

Date Reported: 4/21/2021

Hall Environmental Analysis Laboratory, Inc.

CLIENT: Souder, Miller & Associates Client Sample ID: SW3 0-4

Project: Poker Lake
 Collection Date: 4/9/2021 11:40:00 AM

 Lab ID: 2104602-009
 Matrix: SOIL
 Received Date: 4/14/2021 7:32:00 AM

Analyses	Result	RL	Qual Units	DF	Date Analyzed	Batch
EPA METHOD 300.0: ANIONS					Analyst	: VP
Chloride	ND	60	mg/Kg	20	4/17/2021 5:09:45 PM	59463
EPA METHOD 8015M/D: DIESEL RANGE ORG	ANICS				Analyst	: mb
Diesel Range Organics (DRO)	ND	9.9	mg/Kg	1	4/17/2021 1:41:58 PM	59446
Motor Oil Range Organics (MRO)	ND	49	mg/Kg	1	4/17/2021 1:41:58 PM	59446
Surr: DNOP	107	70-130	%Rec	1	4/17/2021 1:41:58 PM	59446
EPA METHOD 8015D: GASOLINE RANGE					Analyst	: CCM
Gasoline Range Organics (GRO)	ND	5.0	mg/Kg	1	4/16/2021 3:36:00 PM	59417
Surr: BFB	96.1	70-130	%Rec	1	4/16/2021 3:36:00 PM	59417
EPA METHOD 8021B: VOLATILES					Analyst	: CCM
Benzene	ND	0.025	mg/Kg	1	4/16/2021 3:36:00 PM	59417
Toluene	ND	0.050	mg/Kg	1	4/16/2021 3:36:00 PM	59417
Ethylbenzene	ND	0.050	mg/Kg	1	4/16/2021 3:36:00 PM	59417
Xylenes, Total	ND	0.10	mg/Kg	1	4/16/2021 3:36:00 PM	59417
Surr: 4-Bromofluorobenzene	80.5	70-130	%Rec	1	4/16/2021 3:36:00 PM	59417

Refer to the QC Summary report and sample login checklist for flagged QC data and preservation information.

Qualifiers:

- Value exceeds Maximum Contaminant Level.
- D Sample Diluted Due to Matrix
- H Holding times for preparation or analysis exceeded
- ND Not Detected at the Reporting Limit
- PQL Practical Quanitative Limit
- S % Recovery outside of range due to dilution or matrix

- B Analyte detected in the associated Method Blank
- E Value above quantitation range
- J Analyte detected below quantitation limits
- P Sample pH Not In Range
- RL Reporting Limit

Page 9 of 19

Project:

CLIENT: Souder, Miller & Associates

Poker Lake

Analytical Report

Lab Order **2104602**Date Reported: **4/21/2021**

Hall Environmental Analysis Laboratory, Inc.

Client Sample ID: SW3 4-Base

Collection Date: 4/9/2021 11:45:00 AM

Lab ID: 2104602-010 **Matrix:** SOIL **Received Date:** 4/14/2021 7:32:00 AM

Analyses	Result	RL	Qual Units	DF	Date Analyzed	Batch
EPA METHOD 300.0: ANIONS					Analyst	: VP
Chloride	ND	60	mg/Kg	20	4/17/2021 5:22:09 PM	59463
EPA METHOD 8015M/D: DIESEL RANGE ORG	ANICS				Analyst	:: mb
Diesel Range Organics (DRO)	ND	9.9	mg/Kg	1	4/17/2021 1:54:17 PM	59446
Motor Oil Range Organics (MRO)	ND	49	mg/Kg	1	4/17/2021 1:54:17 PM	59446
Surr: DNOP	105	70-130	%Rec	1	4/17/2021 1:54:17 PM	59446
EPA METHOD 8015D: GASOLINE RANGE					Analyst	: CCM
Gasoline Range Organics (GRO)	ND	4.9	mg/Kg	1	4/16/2021 3:56:00 PM	59417
Surr: BFB	96.2	70-130	%Rec	1	4/16/2021 3:56:00 PM	59417
EPA METHOD 8021B: VOLATILES					Analyst	: CCM
Benzene	ND	0.024	mg/Kg	1	4/16/2021 3:56:00 PM	59417
Toluene	ND	0.049	mg/Kg	1	4/16/2021 3:56:00 PM	59417
Ethylbenzene	ND	0.049	mg/Kg	1	4/16/2021 3:56:00 PM	59417
Xylenes, Total	ND	0.097	mg/Kg	1	4/16/2021 3:56:00 PM	59417
Surr: 4-Bromofluorobenzene	82.5	70-130	%Rec	1	4/16/2021 3:56:00 PM	59417

Refer to the QC Summary report and sample login checklist for flagged QC data and preservation information.

Qualifiers:

- * Value exceeds Maximum Contaminant Level.
- D Sample Diluted Due to Matrix
- H Holding times for preparation or analysis exceeded
- ND Not Detected at the Reporting Limit
- PQL Practical Quanitative Limit

- B Analyte detected in the associated Method Blank
- E Value above quantitation range
- J Analyte detected below quantitation limits
- P Sample pH Not In Range
- RL Reporting Limit

Page 10 of 19

CLIENT: Souder, Miller & Associates

Analytical Report

Lab Order **2104602**Date Reported: **4/21/2021**

Hall Environmental Analysis Laboratory, Inc.

Client Sample ID: SW4 0-4

 Project:
 Poker Lake
 Collection Date: 4/9/2021 11:50:00 AM

 Lab ID:
 2104602-011
 Matrix: SOIL
 Received Date: 4/14/2021 7:32:00 AM

Analyses	Result	RL (Qual Units	DF	Date Analyzed	Batch
EPA METHOD 300.0: ANIONS					Analyst	:: VP
Chloride	ND	60	mg/Kg	20	4/17/2021 5:34:33 PM	59463
EPA METHOD 8015M/D: DIESEL RANGE ORG	ANICS				Analyst	:: mb
Diesel Range Organics (DRO)	ND	10	mg/Kg	1	4/17/2021 2:06:37 PM	59446
Motor Oil Range Organics (MRO)	ND	50	mg/Kg	1	4/17/2021 2:06:37 PM	59446
Surr: DNOP	106	70-130	%Rec	1	4/17/2021 2:06:37 PM	59446
EPA METHOD 8015D: GASOLINE RANGE					Analyst	: CCM
Gasoline Range Organics (GRO)	ND	4.6	mg/Kg	1	4/16/2021 4:16:00 PM	59417
Surr: BFB	101	70-130	%Rec	1	4/16/2021 4:16:00 PM	59417
EPA METHOD 8021B: VOLATILES					Analyst	:: CCM
Benzene	ND	0.023	mg/Kg	1	4/16/2021 4:16:00 PM	59417
Toluene	ND	0.046	mg/Kg	1	4/16/2021 4:16:00 PM	59417
Ethylbenzene	ND	0.046	mg/Kg	1	4/16/2021 4:16:00 PM	59417
Xylenes, Total	ND	0.093	mg/Kg	1	4/16/2021 4:16:00 PM	59417
Surr: 4-Bromofluorobenzene	86.8	70-130	%Rec	1	4/16/2021 4:16:00 PM	59417

Refer to the QC Summary report and sample login checklist for flagged QC data and preservation information.

Qualifiers:

- Value exceeds Maximum Contaminant Level.
- D Sample Diluted Due to Matrix
- H Holding times for preparation or analysis exceeded
- ND Not Detected at the Reporting Limit
- PQL Practical Quanitative Limit
- S % Recovery outside of range due to dilution or matrix

- B Analyte detected in the associated Method Blank
- E Value above quantitation range
- J Analyte detected below quantitation limits
- P Sample pH Not In Range
- RL Reporting Limit

Page 11 of 19

Lab Order **2104602**Date Reported: **4/21/2021**

Hall Environmental Analysis Laboratory, Inc.

CLIENT: Souder, Miller & Associates Client Sample ID: SW4 4-Base

 Project:
 Poker Lake
 Collection Date: 4/9/2021 11:55:00 AM

 Lab ID:
 2104602-012
 Matrix: SOIL
 Received Date: 4/14/2021 7:32:00 AM

Analyses	Result	RL	Qual Units	DF	Date Analyzed	Batch
EPA METHOD 300.0: ANIONS					Analyst	: VP
Chloride	ND	60	mg/Kg	20	4/17/2021 5:46:57 PM	59463
EPA METHOD 8015M/D: DIESEL RANGE ORG	SANICS				Analyst	: mb
Diesel Range Organics (DRO)	ND	9.4	mg/Kg	1	4/17/2021 2:19:05 PM	59446
Motor Oil Range Organics (MRO)	ND	47	mg/Kg	1	4/17/2021 2:19:05 PM	59446
Surr: DNOP	101	70-130	%Rec	1	4/17/2021 2:19:05 PM	59446
EPA METHOD 8015D: GASOLINE RANGE					Analyst	: CCM
Gasoline Range Organics (GRO)	ND	4.9	mg/Kg	1	4/16/2021 5:36:00 PM	59417
Surr: BFB	95.4	70-130	%Rec	1	4/16/2021 5:36:00 PM	59417
EPA METHOD 8021B: VOLATILES					Analyst	: CCM
Benzene	ND	0.025	mg/Kg	1	4/16/2021 5:36:00 PM	59417
Toluene	ND	0.049	mg/Kg	1	4/16/2021 5:36:00 PM	59417
Ethylbenzene	ND	0.049	mg/Kg	1	4/16/2021 5:36:00 PM	59417
Xylenes, Total	ND	0.098	mg/Kg	1	4/16/2021 5:36:00 PM	59417
Surr: 4-Bromofluorobenzene	82.4	70-130	%Rec	1	4/16/2021 5:36:00 PM	59417

Refer to the QC Summary report and sample login checklist for flagged QC data and preservation information.

Qualifiers:

- Value exceeds Maximum Contaminant Level.
- D Sample Diluted Due to Matrix
- H Holding times for preparation or analysis exceeded
- ND Not Detected at the Reporting Limit
- PQL Practical Quanitative Limit

- B Analyte detected in the associated Method Blank
- E Value above quantitation range
- J Analyte detected below quantitation limits
- P Sample pH Not In Range
- RL Reporting Limit

Page 12 of 19

Hall Environmental Analysis Laboratory, Inc.

WO#: **2104602**

21-Apr-21

Client: Souder, Miller & Associates

Project: Poker Lake

Sample ID: MB-59463 SampType: MBLK TestCode: EPA Method 300.0: Anions

Client ID: PBS Batch ID: 59463 RunNo: 76755

Prep Date: 4/17/2021 Analysis Date: 4/17/2021 SeqNo: 2720021 Units: mg/Kg

Analyte Result PQL SPK value SPK Ref Val %REC LowLimit HighLimit %RPD RPDLimit Qual

Chloride ND 1.5

Sample ID: LCS-59463 SampType: LCS TestCode: EPA Method 300.0: Anions

Client ID: LCSS Batch ID: 59463 RunNo: 76755

Prep Date: 4/17/2021 Analysis Date: 4/17/2021 SeqNo: 2720022 Units: mg/Kg

Analyte Result PQL SPK value SPK Ref Val %REC LowLimit HighLimit %RPD RPDLimit Qual

Chloride 14 1.5 15.00 0 90.6 90 110

Qualifiers:

Value exceeds Maximum Contaminant Level.

D Sample Diluted Due to Matrix

H Holding times for preparation or analysis exceeded

ND Not Detected at the Reporting Limit

PQL Practical Quanitative Limit

S % Recovery outside of range due to dilution or matrix

B Analyte detected in the associated Method Blank

E Value above quantitation range

J Analyte detected below quantitation limits

P Sample pH Not In Range

RL Reporting Limit

Page 13 of 19

Hall Environmental Analysis Laboratory, Inc.

Analysis Date: 4/17/2021

WO#: **2104602 21-Apr-21**

Client: Souder, Miller & Associates

Project: Poker Lake

Sample ID: MB-59419	SampT	ype: ME	BLK	LK TestCode: EPA Method 8015M/D: Diesel Range Organics							
Client ID: PBS	Batch	ID: 59	419	F	lunNo: 7	6743					
Prep Date: 4/15/2021	Analysis D	ate: 4/	16/2021	S	SeqNo: 2	719680	Units: mg/k	ίg			
Analyte	Result	PQL	SPK value	SPK Ref Val	%REC	LowLimit	HighLimit	%RPD	RPDLimit	Qual	
Diesel Range Organics (DRO)	ND	10									
Motor Oil Range Organics (MRO)	ND	50									
Surr: DNOP	11		10.00		111	70	130				
Sample ID: LCS-59419	SampT	ype: LC	s	TestCode: EPA Method 8015M/D: Diesel Range Organics							
Client ID: LCSS	Batch	ID: 59	419	F	tunNo: 7	6743					
Prep Date: 4/15/2021	Analysis D	ate: 4/	16/2021	8	SeqNo: 2	719681	Units: mg/k	(g			
Analyte	Result	PQL	SPK value	SPK Ref Val	%REC	LowLimit	HighLimit	%RPD	RPDLimit	Qual	
Diesel Range Organics (DRO)	56	10	50.00	0	112	68.9	141				
Surr: DNOP	5.6		5.000		111	70	130				
Sample ID: MB-59446	SampT	уре: МЕ	BLK	Tes	tCode: El	PA Method	8015M/D: Di	esel Rang	e Organics		
Client ID: PBS	Batch	ID: 59	446	F	unNo: 7	6757					
Prep Date: 4/16/2021	Analysis D	ate: 4/	17/2021	S	SeqNo: 2	720105	Units: mg/k	(g			
Analyte	Result	PQL	SPK value	SPK Ref Val	%REC	LowLimit	HighLimit	%RPD	RPDLimit	Qual	
Diesel Range Organics (DRO)	ND	10									
Motor Oil Range Organics (MRO)	ND	50									
Surr: DNOP	11		10.00		105	70	130				
Sample ID: LCS-59446	SampT	ype: LC	s	Tes	tCode: El	PA Method	8015M/D: Di	esel Rang	e Organics		
Client ID: LCSS	Batch	ID: 59	446	RunNo: 76757							

Analyte	Result	PQL	SPK value	SPK Ref Val	%REC	LowLimit	HighLimit	%RPD	RPDLimit	Qual
Diesel Range Organics (DRO)	45	10	50.00	0	89.5	68.9	141			
Surr: DNOP	5.3		5.000		105	70	130			
Sample ID: 2104602-004AMS	AMS SampType: MS TestCode: EPA Method 8015M/D: Diesel Range Organics									
Client ID: S4	Batch	1D: 59	446	F	RunNo: 70	6757				

Prep Date: 4/16/2021	Analysis D	ate: 4/	17/2021	S	seqNo: 2	720109	Units: mg/K	g			
Analyte	Result	PQL	SPK value	SPK Ref Val	%REC	LowLimit	HighLimit	%RPD	RPDLimit	Qual	
Diesel Range Organics (DRO)	43	9.3	46.64	0	91.7	15	184				
Surr: DNOP	47		4 664		101	70	130				

Qualifiers:

- Value exceeds Maximum Contaminant Level.
- D Sample Diluted Due to Matrix

Prep Date: 4/16/2021

- H Holding times for preparation or analysis exceeded
- ND Not Detected at the Reporting Limit
- PQL Practical Quanitative Limit

B Analyte detected in the associated Method Blank

SeqNo: 2720107

Units: mg/Kg

- E Value above quantitation range
- J Analyte detected below quantitation limits
- P Sample pH Not In Range
- RL Reporting Limit

Page 14 of 19

Hall Environmental Analysis Laboratory, Inc.

2104602 21-Apr-21

WO#:

Client: Souder, Miller & Associates

Project: Poker Lake

Sample ID: 2104602-004AMS	D SampT	уре: М	SD	Tes	tCode: El	PA Method	8015M/D: Die	esel Range	e Organics	
Client ID: S4	Batch	n ID: 59 4	446	F	RunNo: 7	6757				
Prep Date: 4/16/2021	Analysis D	oate: 4/	17/2021	9	SeqNo: 2	720110	Units: mg/K	(g		
Analyte	Result	PQL	SPK value	SPK Ref Val	%REC	LowLimit	HighLimit	%RPD	RPDLimit	Qual
Diesel Range Organics (DRO)	45	9.6	48.08	0	94.0	15	184	5.49	23.9	
Surr: DNOP	5.5		4.808		114	70	130	0	0	
Sample ID: MB-59466	SampT	уре: МЕ	BLK	Tes	tCode: El	PA Method	8015M/D: Die	esel Range	e Organics	

-									_	-	
Client ID:	PBS	Batch II	D: 59	466	F	RunNo: 70	6768				
Prep Date:	4/17/2021	Analysis Dat	e: 4 /	/19/2021	9	SeqNo: 2	721645	Units: %Rec			
Analyte		Result	PQL	SPK value	SPK Ref Val	%REC	LowLimit	HighLimit	%RPD	RPDLimit	Qual
Surr: DNOP		9.8		10.00		97.7	70	130			

Sample ID: LCS-59466	SampType: LCS	Tes	tCode: EPA Method	8015M/D: Dies	sel Range	Organics	
Client ID: LCSS	Batch ID: 59466	F	RunNo: 76768				
Prep Date: 4/17/2021	Analysis Date: 4/19/2)21 S	SeqNo: 2721651	Units: %Rec			
Analyte	Result PQL SP	K value SPK Ref Val	%REC LowLimit	HighLimit	%RPD	RPDLimit	Qual
Surr: DNOP	4.4	5.000	87.9 70	130			

Sample ID: MB-59465	SampType: MBLK	Tes	TestCode: EPA Method 8015M/D: Diesel Range Organics							
Client ID: PBS	Batch ID: 59465	F	RunNo: 76768							
Prep Date: 4/17/2021	Analysis Date: 4/20/20	21 8	SeqNo: 2722493 Units: %Rec							
Analyte	Result PQL SPK	value SPK Ref Val	%REC LowLimit	HighLimit	%RPD	RPDLimit	Qual			
Surr: DNOP	9.1	10.00	91.1 70	130						

Sample ID: LCS-59465	SampType: LCS	TestCode: EPA Method	I 8015M/D: Diesel Range Organics	
Client ID: LCSS	Batch ID: 59465	RunNo: 76768		
Prep Date: 4/17/2021	Analysis Date: 4/20/2021	SeqNo: 2722494	Units: %Rec	
Analyte	Result PQL SPK value	SPK Ref Val %REC LowLimit	HighLimit %RPD RPDLimit	Qual
Surr: DNOP	4.3 5.000	86.4 70	130	

Qualifiers:

- Value exceeds Maximum Contaminant Level.
- D Sample Diluted Due to Matrix
- H Holding times for preparation or analysis exceeded
- ND Not Detected at the Reporting Limit
- PQL Practical Quanitative Limit
- S % Recovery outside of range due to dilution or matrix

- B Analyte detected in the associated Method Blank
- E Value above quantitation range
- J Analyte detected below quantitation limits
- P Sample pH Not In Range
- RL Reporting Limit

Page 15 of 19

Hall Environmental Analysis Laboratory, Inc.

WO#: 2104602

21-Apr-21

Client: Souder, Miller & Associates

Project: Poker Lake

Sample ID: mb-59408 SampType: MBLK TestCode: EPA Method 8015D: Gasoline Range

Client ID: PBS Batch ID: 59408 RunNo: 76718

Prep Date: 4/14/2021 Analysis Date: 4/15/2021 SeqNo: 2718245 Units: mq/Kq

SPK value SPK Ref Val %REC **RPDLimit** Analyte Result PQL LowLimit HighLimit %RPD Qual

Gasoline Range Organics (GRO) ND 5.0

Surr: BFB 1000 1000 104 70 130

Sample ID: Ics-59408 SampType: LCS TestCode: EPA Method 8015D: Gasoline Range

Client ID: LCSS Batch ID: 59408 RunNo: 76718

Prep Date: 4/14/2021 Analysis Date: 4/15/2021 SeqNo: 2718246 Units: mg/Kg

HighLimit Analyte Result PQL SPK value SPK Ref Val %REC LowLimit %RPD **RPDLimit** Qual Gasoline Range Organics (GRO) 24 5.0 25.00 O 96.6 78.6 131 Surr: BFB 1100 1000 112 70 130

Sample ID: Ics-59417 SampType: LCS TestCode: EPA Method 8015D: Gasoline Range

Client ID: LCSS Batch ID: 59417 RunNo: 76739

Prep Date: 4/14/2021 Analysis Date: 4/16/2021 SeqNo: 2719380 Units: mg/Kg

SPK value SPK Ref Val %REC %RPD **RPDLimit** Analyte Result PQL LowLimit HighLimit Qual Gasoline Range Organics (GRO) 25 5.0 25.00 0 100 78.6 131 Surr: BFB 1100 1000 112 70 130

Sample ID: mb-59417 SampType: MBLK TestCode: EPA Method 8015D: Gasoline Range Client ID: PBS Batch ID: 59417 RunNo: 76739

Prep Date: 4/14/2021 Analysis Date: 4/16/2021 SeqNo: 2719381 Units: mg/Kg

SPK value SPK Ref Val %REC %RPD **RPDLimit** Result PQL LowLimit HighLimit Qual Gasoline Range Organics (GRO) ND 5.0 130

Surr: BFB 950 1000 95.4 70

Sample ID: Ics-59436 SampType: LCS TestCode: EPA Method 8015D: Gasoline Range

Client ID: LCSS Batch ID: 59436 RunNo: 76739

Prep Date: 4/15/2021 Analysis Date: 4/16/2021 SeqNo: 2719941 Units: %Rec

Analyte Result SPK value SPK Ref Val %REC LowLimit HighLimit %RPD **RPDLimit** Qual

Surr: BFB 1100 1000 70 109 130

Sample ID: mb-59436 SampType: MBLK TestCode: EPA Method 8015D: Gasoline Range

Client ID: PBS Batch ID: 59436 RunNo: 76739

Prep Date: 4/15/2021 Analysis Date: 4/16/2021 SeqNo: 2719942 Units: %Rec

Analyte Result PQL SPK value SPK Ref Val %REC LowLimit HighLimit %RPD **RPDLimit** Qual

Surr: BFB 990 1000 99.3 70 130

Qualifiers:

Value exceeds Maximum Contaminant Level

D Sample Diluted Due to Matrix

Holding times for preparation or analysis exceeded

Not Detected at the Reporting Limit

PQL Practical Quanitative Limit

% Recovery outside of range due to dilution or matrix

Analyte detected in the associated Method Blank

Value above quantitation range

Analyte detected below quantitation limits

Sample pH Not In Range

RL Reporting Limit Page 16 of 19

Hall Environmental Analysis Laboratory, Inc.

WO#: **2104602**

21-Apr-21

Client: Souder, Miller & Associates

Project: Poker Lake

Sample ID: 2104602-002ams SampType: MS TestCode: EPA Method 8015D: Gasoline Range

Client ID: **S2** Batch ID: **59417** RunNo: **76739**

Prep Date: 4/14/2021 Analysis Date: 4/16/2021 SeqNo: 2719988 Units: mg/Kg

PQL SPK value SPK Ref Val %REC LowLimit HighLimit %RPD **RPDLimit** Qual Analyte Result 25 1558 S Gasoline Range Organics (GRO) 1500 123.0 -16.9 61.3 114 Surr: BFB 27000 4921 544 130 S

Sample ID: 2104602-002amsd SampType: MSD TestCode: EPA Method 8015D: Gasoline Range

Client ID: **\$2** Batch ID: **59417** RunNo: **76739**

Prep Date: 4/14/2021 Analysis Date: 4/16/2021 SeqNo: 2719989 Units: mg/Kg

Analyte Result PQL SPK value SPK Ref Val %REC LowLimit HighLimit %RPD **RPDLimit** Qual Gasoline Range Organics (GRO) 1500 24 122.3 1558 -41.9 61.3 114 2.00 20 S Surr: BFB 27000 4892 551 70 130 0 S 0

Qualifiers:

Value exceeds Maximum Contaminant Level

D Sample Diluted Due to Matrix

H Holding times for preparation or analysis exceeded

ND Not Detected at the Reporting Limit

PQL Practical Quanitative Limit

S % Recovery outside of range due to dilution or matrix

B Analyte detected in the associated Method Blank

E Value above quantitation range

J Analyte detected below quantitation limits

P Sample pH Not In Range

RL Reporting Limit

Page 17 of 19

Hall Environmental Analysis Laboratory, Inc.

WO#: **2104602**

21-Apr-21

Client: Souder, Miller & Associates

Project: Poker Lake

Sample ID: mb-59408 SampType: MBLK TestCode: EPA Method 8021B: Volatiles Client ID: PBS Batch ID: 59408 RunNo: 76718 Prep Date: 4/14/2021 Analysis Date: 4/15/2021 SeqNo: 2718297 Units: mq/Kq SPK value SPK Ref Val %REC %RPD **RPDLimit** Analyte Result PQL LowLimit HighLimit Qual Benzene ND 0.025

 Benzene
 ND
 0.025

 Toluene
 ND
 0.050

 Ethylbenzene
 ND
 0.050

 Xylenes, Total
 ND
 0.10

Surr: 4-Bromofluorobenzene 1.0 1.000 99.5 70 130

Sample ID: LCS-59408 SampType: LCS TestCode: EPA Method 8021B: Volatiles Client ID: LCSS Batch ID: 59408 RunNo: 76718 Analysis Date: 4/15/2021 SeqNo: 2718298 Prep Date: 4/14/2021 Units: mg/Kg PQL SPK value SPK Ref Val %REC LowLimit HighLimit %RPD **RPDLimit** Qual 1.000 0.91 0.025 n 91.1 80 120 Benzene Toluene 0.92 0.050 1.000 0 92.1 80 120 0 80 0.91 0.050 1.000 91.2 120 Ethylbenzene 0 91.1 Xylenes, Total 2.7 0.10 3.000 80 120 Surr: 4-Bromofluorobenzene 1.0 1.000 99.6 70 130

Sample ID: Ics-59417 SampType: LCS TestCode: EPA Method 8021B: Volatiles Client ID: LCSS Batch ID: 59417 RunNo: 76739 Prep Date: 4/14/2021 Analysis Date: 4/16/2021 SeqNo: 2719384 Units: mg/Kg Analyte Result PQL SPK value SPK Ref Val %REC LowLimit HighLimit %RPD **RPDLimit** Qual 0.025 86.3 80 0.86 1.000 120 Benzene O Toluene 0.86 0.050 1.000 0 85.8 80 120 0 87.3 80 120 Ethylbenzene 0.87 0.050 1.000 Xylenes, Total 2.6 0.10 3.000 0 86.0 80 120 Surr: 4-Bromofluorobenzene 0.83 1.000 83.5 70 130

TestCode: EPA Method 8021B: Volatiles Sample ID: mb-59417 SampType: MBLK Batch ID: 59417 Client ID: PBS RunNo: 76739 Prep Date: 4/14/2021 Analysis Date: 4/16/2021 SeqNo: 2719385 Units: mg/Kg SPK value SPK Ref Val %REC LowLimit **RPDLimit** Analyte Result PQL HighLimit %RPD Qual ND 0.025 Benzene Toluene ND 0.050 Ethylbenzene ND 0.050 Xylenes, Total ND 0.10 Surr: 4-Bromofluorobenzene 0.82 1.000 82.4 70 130

Qualifiers:

- * Value exceeds Maximum Contaminant Level
- D Sample Diluted Due to Matrix
- H Holding times for preparation or analysis exceeded
- ND Not Detected at the Reporting Limit
- PQL Practical Quanitative Limit
- S % Recovery outside of range due to dilution or matrix

- B Analyte detected in the associated Method Blank
- E Value above quantitation range
- J Analyte detected below quantitation limits
- P Sample pH Not In Range
- RL Reporting Limit

Page 18 of 19

Hall Environmental Analysis Laboratory, Inc.

WO#: **2104602 21-Apr-21**

Client: Souder, Miller & Associates

Project: Poker Lake

Sample ID: 2104602-003ams	SampT	SampType: MS TestCode: EPA Method 802						iles		
Client ID: \$3	Batch	1D: 59 4	1 17	F	tunNo: 70	6739				
Prep Date: 4/14/2021	Analysis D	ate: 4/	16/2021	SeqNo: 2719963 Units: mg/Kg						
Analyte	Result	PQL	SPK value	SPK Ref Val	%REC	LowLimit	HighLimit	%RPD	RPDLimit	Qual
Benzene	0.81	0.023	0.9328	0	87.1	76.3	120			
Toluene	0.82	0.047	0.9328	0	87.8	78.5	120			
Ethylbenzene	0.84	0.047	0.9328	0	89.6	78.1	124			
Xylenes, Total	2.5	0.093	2.799	0	88.2	79.3	125			
Surr: 4-Bromofluorobenzene	0.77		0.9328		82.7	70	130			

Sample ID: 2104602-003amsd	SampType: MSD TestCode: EPA Method 8021B: Volatiles									
Client ID: S3	Batch	1D: 59 4	117	F	RunNo: 70	6739				
Prep Date: 4/14/2021	Analysis D	ate: 4/	16/2021	S	SeqNo: 2	719964	Units: mg/K	g		
Analyte	Result	PQL	SPK value	SPK Ref Val	%REC	LowLimit	HighLimit	%RPD	RPDLimit	Qual
Benzene	0.85	0.025	0.9950	0	85.4	80	120	4.46	20	
Toluene	0.85	0.050	0.9950	0	85.9	80	120	4.23	20	
Ethylbenzene	0.87	0.050	0.9950	0	87.8	80	120	4.44	20	
Xylenes, Total	2.6	0.10	2.985	0	86.4	80	120	4.38	20	
Surr: 4-Bromofluorobenzene	0.80		0.9950		80.4	70	130	0	0	

Sample ID: Ics-59436	SampT	ype: LC	s	Tes	tCode: El	PA Method	8021B: Volat	iles		
Client ID: LCSS	Batch	ID: 59	436	F	RunNo: 7	6739				
Prep Date: 4/15/2021	Analysis D	ate: 4/	16/2021	SeqNo: 2719975 Units: %Rec						
Analyte	Result	PQL	SPK value	SPK Ref Val	%REC	LowLimit	HighLimit	%RPD	RPDLimit	Qual
Surr: 4-Bromofluorobenzene	0.87	<u> </u>	1.000		86.9	70	130		•	•

Sample ID: mb-59436	SampT	ype: M I	BLK	TestCode: EPA Method 8021B: Volatiles							
Client ID: PBS	Batch	n ID: 59	436	F	RunNo: 7	6739					
Prep Date: 4/15/2021	Analysis D	ate: 4	/16/2021	SeqNo: 2719976 Units: %Rec							
Analyte	Result	PQL	SPK value	SPK Ref Val	%REC	LowLimit	HighLimit	%RPD	RPDLimit	Qual	
Surr: 4-Bromofluorobenzene	0.86		1 000		86.2	70	130				

Qualifiers:

Value exceeds Maximum Contaminant Level.

D Sample Diluted Due to Matrix

H Holding times for preparation or analysis exceeded

ND Not Detected at the Reporting Limit

PQL Practical Quanitative Limit

S % Recovery outside of range due to dilution or matrix

B Analyte detected in the associated Method Blank

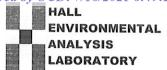
E Value above quantitation range

J Analyte detected below quantitation limits

P Sample pH Not In Range

RL Reporting Limit

Page 19 of 19



Hall Environmental Analysis Laboratory 4901 Hawkins NE Albuquerque, NM 87109

TEL: 505-345-3975 FAX: 505-345-4107 Website: clients.hallenvironmental.com

Sample Log-In Check List

Client Name: Souder, Miller & Associates	Work Order Nun	nber: 2104602		RcptNo	: 1
Received By: Juan Rojas	4/14/2021 7:32:00	АМ	Hearings		
Completed By: Cheyenne Cason	4/14/2021 8:07:54	AM			
Reviewed By: SPA 4 H 21					
Chain of Custody					
1. Is Chain of Custody complete?		Yes 🗸	No 🗌	Not Present	
2. How was the sample delivered?		Courier			
Log In					
3. Was an attempt made to cool the samples	?	Yes 🗸	No 🗌	NA \square	
4. Were all samples received at a temperatur	e of >0° C to 6.0°C	Yes 🗸	No 🗌	NA 🗆	
5. Sample(s) in proper container(s)?		Yes 🗸	No 🗌		
6. Sufficient sample volume for indicated test	(s)?	Yes 🗸	No 🗌		
7. Are samples (except VOA and ONG) prope	erly preserved?	Yes 🗸	No 🗌		
8. Was preservative added to bottles?		Yes	No 🗹	NA \square	
9. Received at least 1 vial with headspace <1	/4" for AQ VOA?	Yes	No 🗌	NA 🗹	
10. Were any sample containers received broken	en?	Yes	No 🗸	# of preserved	
11. Does paperwork match bottle labels?		v 🗖		bottles checked	4/14/21
(Note discrepancies on chain of custody)		Yes 🗸	No 📙	for pH: (<2 or	>12 unless noted)
12. Are matrices correctly identified on Chain of	f Custody?	Yes 🗸	No 🗌	Adjusted?	
13. Is it clear what analyses were requested?		Yes 🗸	No 🗌		
14. Were all holding times able to be met? (If no, notify customer for authorization.)		Yes 🗸	No 🗆	Checked by:	
Special Handling (if applicable)					
15. Was client notified of all discrepancies with	this order?	Yes	No 🗌	NA 🗸	
Person Notified:	Date	: [manuscripes and a second secon		
By Whom:	Via:	eMail F	Phone Fax	☐ In Person	
Regarding:					
Client Instructions: 16. Additional remarks:					
17. Cooler Information Cooler No Temp °C Condition 1 1 3.0 Good	Seal Intact Seal No	Seal Date	Signed By		

Received by OC	D: 7/1	6/2021	6:49:	22 AM																			Page	57 of	92
HALL ENVIRONMENTAL ANALYSIS LABORATORY	www.hallenvironmental.com 4901 Hawkins NE - Albuquerque, NM 87109	~ \ <u>\</u>			40 ₂ ,	or s 1 ,8	310 HO3 ()	8 M 8 M ,18 ,10A	EDB (M PAHs b RCRA i 8260 (/ 8270 (9 Total C		£ .										,	これをかかびと			This serves as notice of this possibility. Any sub-contracted data will be clearly notated on the analytical report.
	1901 F	Tel. 5((C	PCB's					08:H41 q 1808													rks:			ty. Any s
	,			S08) s'					VX3TB	_											7	Remarks:		4	possibili
nd Time: ard Kush S -のペイ	27 Lelec		anager:	es Marull	The second secon	☐ Yes ☐ No		Cooler Temp(including cF): 7.7+e.(1.3.0 (°C)	Preservative HEAL No.			003	h00	005	900	6007	800	600	010	011	210	Time	1/3/21 (230	A rounder 4/14 Pr 7:33	
Turn-Around Ti ☐ Standard Project Name:	\ \sqrt{\sqrt{0}}	Project #:	Project Manager:	AShey	Sampler:	On Ice:	# of Coolers:	ooler Te	Container Type and #	1 402	_				_	_	_		_		-	Received by	Réceived by	1	tracted to ot
Chain-of-Custody Record	Mailing Address:	Phone #:	-ax#:	QA/QC Package: ☐ Standard ☐ Level 4 (Full Validation)	on: Az Compliance	□ Other	ype)	<u> </u>	e Name	419 11:00 50.11 51	25 1 50:11 1	55 0:11	11:12 Sd	p-0 105 0:11	111:25 Sw1 4-bese	p-0 205 0e:11	11:35 Sw2 4-base	4-0 كلك (11)	11:45 Sw3 4- besc	pro pros 02:11	- Soul 4-62E	Time: Relinquished by:	Date: Time: Relinquisped by:	M	=



Hall Environmental Analysis Laboratory 4901 Hawkins NE Albuquerque, NM 87109 TEL: 505-345-3975 FAX: 505-345-4107 Website: clients.hallenvironmental.com

May 04, 2021

Ashley Maxwell Souder, Miller & Associates 201 S Halagueno Carlsbad, NM 88221 TEL: (575) 689-8801

FAX:

RE: Poker Lake OrderNo.: 2105001

Dear Ashley Maxwell:

Hall Environmental Analysis Laboratory received 15 sample(s) on 5/1/2021 for the analyses presented in the following report.

These were analyzed according to EPA procedures or equivalent. To access our accredited tests please go to www.hallenvironmental.com or the state specific web sites. In order to properly interpret your results, it is imperative that you review this report in its entirety. See the sample checklist and/or the Chain of Custody for information regarding the sample receipt temperature and preservation. Data qualifiers or a narrative will be provided if the sample analysis or analytical quality control parameters require a flag. When necessary, data qualifiers are provided on both the sample analysis report and the QC summary report, both sections should be reviewed. All samples are reported, as received, unless otherwise indicated. Lab measurement of analytes considered field parameters that require analysis within 15 minutes of sampling such as pH and residual chlorine are qualified as being analyzed outside of the recommended holding time.

Please don't hesitate to contact HEAL for any additional information or clarifications.

ADHS Cert #AZ0682 -- NMED-DWB Cert #NM9425 -- NMED-Micro Cert #NM0901

Sincerely,

Andy Freeman

Laboratory Manager

andy

4901 Hawkins NE

Albuquerque, NM 87109

Date Reported: 5/4/2021

Hall Environmental Analysis Laboratory, Inc.

CLIENT: Souder, Miller & Associates Client Sample ID: CS1

 Project:
 Poker Lake
 Collection Date: 4/30/2021 11:00:00 AM

 Lab ID:
 2105001-001
 Matrix: MEOH (SOIL)
 Received Date: 5/1/2021 9:20:00 AM

Analyses	Result	RL	Qual Units	DF	Date Analyzed	Batch
EPA METHOD 300.0: ANIONS					Analyst	: VP
Chloride	ND	60	mg/Kg	20	5/1/2021 12:09:30 PM	59753
EPA METHOD 8015M/D: DIESEL RANGE ORG	ANICS				Analyst	SB
Diesel Range Organics (DRO)	17	9.7	mg/Kg	1	5/1/2021 7:00:56 PM	59752
Motor Oil Range Organics (MRO)	ND	48	mg/Kg	1	5/1/2021 7:00:56 PM	59752
Surr: DNOP	98.0	70-130	%Rec	1	5/1/2021 7:00:56 PM	59752
EPA METHOD 8015D: GASOLINE RANGE					Analyst	NSB
Gasoline Range Organics (GRO)	ND	4.2	mg/Kg	1	5/3/2021 9:17:25 AM	G77102
Surr: BFB	93.3	70-130	%Rec	1	5/3/2021 9:17:25 AM	G77102
EPA METHOD 8021B: VOLATILES					Analyst	NSB
Benzene	ND	0.021	mg/Kg	1	5/3/2021 9:17:25 AM	B77102
Toluene	ND	0.042	mg/Kg	1	5/3/2021 9:17:25 AM	B77102
Ethylbenzene	ND	0.042	mg/Kg	1	5/3/2021 9:17:25 AM	B77102
Xylenes, Total	ND	0.085	mg/Kg	1	5/3/2021 9:17:25 AM	B77102
Surr: 4-Bromofluorobenzene	101	70-130	%Rec	1	5/3/2021 9:17:25 AM	B77102

Refer to the QC Summary report and sample login checklist for flagged QC data and preservation information.

Qualifiers:

- Value exceeds Maximum Contaminant Level.
- D Sample Diluted Due to Matrix
- H Holding times for preparation or analysis exceeded
- ND Not Detected at the Reporting Limit
- PQL Practical Quanitative Limit
- S % Recovery outside of range due to dilution or matrix

- B Analyte detected in the associated Method Blank
- E Value above quantitation range
- J Analyte detected below quantitation limits
- P Sample pH Not In Range
- RL Reporting Limit

Page 1 of 21

Lab Order **2105001**

Hall Environmental Analysis Laboratory, Inc. Date Reported: 5/4/2021

CLIENT: Souder, Miller & Associates Client Sample ID: CS3

 Project:
 Poker Lake
 Collection Date: 4/30/2021 11:05:00 AM

 Lab ID:
 2105001-002
 Matrix: MEOH (SOIL)
 Received Date: 5/1/2021 9:20:00 AM

Analyses	Result	RL	Qual Units	DF	Date Analyzed	Batch
EPA METHOD 300.0: ANIONS					Analyst	: VP
Chloride	ND	60	mg/Kg	20	5/1/2021 12:21:54 PM	59753
EPA METHOD 8015M/D: DIESEL RANGE ORGA	ANICS				Analyst	: SB
Diesel Range Organics (DRO)	25	9.8	mg/Kg	1	5/1/2021 7:30:30 PM	59752
Motor Oil Range Organics (MRO)	ND	49	mg/Kg	1	5/1/2021 7:30:30 PM	59752
Surr: DNOP	96.0	70-130	%Rec	1	5/1/2021 7:30:30 PM	59752
EPA METHOD 8015D: GASOLINE RANGE					Analyst	: NSB
Gasoline Range Organics (GRO)	ND	3.8	mg/Kg	1	5/3/2021 9:41:14 AM	G77102
Surr: BFB	92.3	70-130	%Rec	1	5/3/2021 9:41:14 AM	G77102
EPA METHOD 8021B: VOLATILES					Analyst	: NSB
Benzene	ND	0.019	mg/Kg	1	5/3/2021 9:41:14 AM	B77102
Toluene	ND	0.038	mg/Kg	1	5/3/2021 9:41:14 AM	B77102
Ethylbenzene	ND	0.038	mg/Kg	1	5/3/2021 9:41:14 AM	B77102
Xylenes, Total	ND	0.077	mg/Kg	1	5/3/2021 9:41:14 AM	B77102
Surr: 4-Bromofluorobenzene	100	70-130	%Rec	1	5/3/2021 9:41:14 AM	B77102

Refer to the QC Summary report and sample login checklist for flagged QC data and preservation information.

Qualifiers:

- Value exceeds Maximum Contaminant Level.
- D Sample Diluted Due to Matrix
- H Holding times for preparation or analysis exceeded
- ND Not Detected at the Reporting Limit
- PQL Practical Quanitative Limit

- B Analyte detected in the associated Method Blank
- E Value above quantitation range
- J Analyte detected below quantitation limits
- P Sample pH Not In Range
- RL Reporting Limit

Page 2 of 21

Lab Order **2105001**Date Reported: **5/4/2021**

Hall Environmental Analysis Laboratory, Inc.

CLIENT: Souder, Miller & Associates Client Sample ID: CS4

 Project:
 Poker Lake
 Collection Date: 4/30/2021 11:10:00 AM

 Lab ID:
 2105001-003
 Matrix: MEOH (SOIL)
 Received Date: 5/1/2021 9:20:00 AM

Analyses	Result	RL	Qual Units	DF	Date Analyzed	Batch
EPA METHOD 300.0: ANIONS					Analyst	: VP
Chloride	ND	59	mg/Kg	20	5/1/2021 12:34:18 PM	59753
EPA METHOD 8015M/D: DIESEL RANGE ORG	ANICS				Analyst	SB
Diesel Range Organics (DRO)	ND	9.8	mg/Kg	1	5/1/2021 7:40:21 PM	59752
Motor Oil Range Organics (MRO)	ND	49	mg/Kg	1	5/1/2021 7:40:21 PM	59752
Surr: DNOP	125	70-130	%Rec	1	5/1/2021 7:40:21 PM	59752
EPA METHOD 8015D: GASOLINE RANGE					Analyst	NSB
Gasoline Range Organics (GRO)	ND	4.2	mg/Kg	1	5/3/2021 10:05:02 AM	G77102
Surr: BFB	91.9	70-130	%Rec	1	5/3/2021 10:05:02 AM	G77102
EPA METHOD 8021B: VOLATILES					Analyst	NSB
Benzene	ND	0.021	mg/Kg	1	5/3/2021 10:05:02 AM	B77102
Toluene	ND	0.042	mg/Kg	1	5/3/2021 10:05:02 AM	B77102
Ethylbenzene	ND	0.042	mg/Kg	1	5/3/2021 10:05:02 AM	B77102
Xylenes, Total	ND	0.083	mg/Kg	1	5/3/2021 10:05:02 AM	B77102
Surr: 4-Bromofluorobenzene	101	70-130	%Rec	1	5/3/2021 10:05:02 AM	B77102

Refer to the QC Summary report and sample login checklist for flagged QC data and preservation information.

Qualifiers:

- Value exceeds Maximum Contaminant Level.
- D Sample Diluted Due to Matrix
- H Holding times for preparation or analysis exceeded
- ND Not Detected at the Reporting Limit
- PQL Practical Quanitative Limit

- B Analyte detected in the associated Method Blank
- E Value above quantitation range
- J Analyte detected below quantitation limits
- P Sample pH Not In Range
- RL Reporting Limit

Page 3 of 21

Lab Order **2105001**Date Reported: **5/4/2021**

Hall Environmental Analysis Laboratory, Inc.

CLIENT: Souder, Miller & Associates Client Sample ID: CS5

 Project:
 Poker Lake
 Collection Date: 4/30/2021 11:15:00 AM

 Lab ID:
 2105001-004
 Matrix: MEOH (SOIL)
 Received Date: 5/1/2021 9:20:00 AM

Analyses	Result	RL	Qual Units	DF	Date Analyzed	Batch
EPA METHOD 300.0: ANIONS					Analyst	: VP
Chloride	ND	61	mg/Kg	20	5/1/2021 12:46:42 PM	59753
EPA METHOD 8015M/D: DIESEL RANGE ORG	ANICS				Analyst	: SB
Diesel Range Organics (DRO)	ND	9.7	mg/Kg	1	5/1/2021 7:50:07 PM	59752
Motor Oil Range Organics (MRO)	ND	49	mg/Kg	1	5/1/2021 7:50:07 PM	59752
Surr: DNOP	99.0	70-130	%Rec	1	5/1/2021 7:50:07 PM	59752
EPA METHOD 8015D: GASOLINE RANGE					Analyst	: NSB
Gasoline Range Organics (GRO)	ND	2.9	mg/Kg	1	5/3/2021 10:28:46 AM	G77102
Surr: BFB	91.9	70-130	%Rec	1	5/3/2021 10:28:46 AM	G77102
EPA METHOD 8021B: VOLATILES					Analyst	: NSB
Benzene	ND	0.015	mg/Kg	1	5/3/2021 10:28:46 AM	B77102
Toluene	ND	0.029	mg/Kg	1	5/3/2021 10:28:46 AM	B77102
Ethylbenzene	ND	0.029	mg/Kg	1	5/3/2021 10:28:46 AM	B77102
Xylenes, Total	ND	0.059	mg/Kg	1	5/3/2021 10:28:46 AM	B77102
Surr: 4-Bromofluorobenzene	101	70-130	%Rec	1	5/3/2021 10:28:46 AM	B77102

Refer to the QC Summary report and sample login checklist for flagged QC data and preservation information.

Qualifiers:

- Value exceeds Maximum Contaminant Level.
- D Sample Diluted Due to Matrix
- H Holding times for preparation or analysis exceeded
- ND Not Detected at the Reporting Limit
- PQL Practical Quanitative Limit

- B Analyte detected in the associated Method Blank
- E Value above quantitation range
- J Analyte detected below quantitation limits
- P Sample pH Not In Range
- RL Reporting Limit

Page 4 of 21

Date Reported: 5/4/2021

Hall Environmental Analysis Laboratory, Inc.

CLIENT: Souder, Miller & Associates Client Sample ID: CSW1-0-4

 Project:
 Poker Lake
 Collection Date: 4/30/2021 11:20:00 AM

 Lab ID:
 2105001-005
 Matrix: MEOH (SOIL)
 Received Date: 5/1/2021 9:20:00 AM

Analyses	Result	RL	Qual Units	DF	Date Analyzed	Batch
EPA METHOD 300.0: ANIONS					Analyst	: VP
Chloride	ND	60	mg/Kg	20	5/1/2021 12:59:07 PM	59753
EPA METHOD 8015M/D: DIESEL RANGE ORG	ANICS				Analyst	: SB
Diesel Range Organics (DRO)	14	9.7	mg/Kg	1	5/1/2021 7:59:59 PM	59752
Motor Oil Range Organics (MRO)	ND	49	mg/Kg	1	5/1/2021 7:59:59 PM	59752
Surr: DNOP	97.2	70-130	%Rec	1	5/1/2021 7:59:59 PM	59752
EPA METHOD 8015D: GASOLINE RANGE					Analyst	: NSB
Gasoline Range Organics (GRO)	ND	3.3	mg/Kg	1	5/3/2021 10:52:29 AM	G77102
Surr: BFB	95.2	70-130	%Rec	1	5/3/2021 10:52:29 AM	G77102
EPA METHOD 8021B: VOLATILES					Analyst	: NSB
Benzene	ND	0.016	mg/Kg	1	5/3/2021 10:52:29 AM	B77102
Toluene	ND	0.033	mg/Kg	1	5/3/2021 10:52:29 AM	B77102
Ethylbenzene	ND	0.033	mg/Kg	1	5/3/2021 10:52:29 AM	B77102
Xylenes, Total	ND	0.066	mg/Kg	1	5/3/2021 10:52:29 AM	B77102
Surr: 4-Bromofluorobenzene	104	70-130	%Rec	1	5/3/2021 10:52:29 AM	B77102

Refer to the QC Summary report and sample login checklist for flagged QC data and preservation information.

Qualifiers:

- Value exceeds Maximum Contaminant Level.
- D Sample Diluted Due to Matrix
- H Holding times for preparation or analysis exceeded
- ND Not Detected at the Reporting Limit
- PQL Practical Quanitative Limit
- S % Recovery outside of range due to dilution or matrix

- B Analyte detected in the associated Method Blank
- E Value above quantitation range
- J Analyte detected below quantitation limits
- P Sample pH Not In Range
- RL Reporting Limit

Page 5 of 21

Date Reported: 5/4/2021

Hall Environmental Analysis Laboratory, Inc.

CLIENT: Souder, Miller & Associates Client Sample ID: CSW1 4-Base

 Project:
 Poker Lake
 Collection Date: 4/30/2021 11:25:00 AM

 Lab ID:
 2105001-006
 Matrix: MEOH (SOIL)
 Received Date: 5/1/2021 9:20:00 AM

Analyses	Result	RL	Qual Units	DF	Date Analyzed	Batch
EPA METHOD 300.0: ANIONS					Analyst	: VP
Chloride	ND	60	mg/Kg	20	5/1/2021 1:11:31 PM	59753
EPA METHOD 8015M/D: DIESEL RANGE ORG	ANICS				Analyst	: SB
Diesel Range Organics (DRO)	ND	9.2	mg/Kg	1	5/1/2021 8:09:45 PM	59752
Motor Oil Range Organics (MRO)	ND	46	mg/Kg	1	5/1/2021 8:09:45 PM	59752
Surr: DNOP	93.4	70-130	%Rec	1	5/1/2021 8:09:45 PM	59752
EPA METHOD 8015D: GASOLINE RANGE					Analyst	: NSB
Gasoline Range Organics (GRO)	ND	3.5	mg/Kg	1	5/3/2021 11:16:05 AM	G77102
Surr: BFB	94.2	70-130	%Rec	1	5/3/2021 11:16:05 AM	G77102
EPA METHOD 8021B: VOLATILES					Analyst	: NSB
Benzene	ND	0.018	mg/Kg	1	5/3/2021 11:16:05 AM	B77102
Toluene	ND	0.035	mg/Kg	1	5/3/2021 11:16:05 AM	B77102
Ethylbenzene	ND	0.035	mg/Kg	1	5/3/2021 11:16:05 AM	B77102
Xylenes, Total	ND	0.070	mg/Kg	1	5/3/2021 11:16:05 AM	B77102
Surr: 4-Bromofluorobenzene	104	70-130	%Rec	1	5/3/2021 11:16:05 AM	B77102

Refer to the QC Summary report and sample login checklist for flagged QC data and preservation information.

Qualifiers:

- Value exceeds Maximum Contaminant Level.
- D Sample Diluted Due to Matrix
- H Holding times for preparation or analysis exceeded
- ND Not Detected at the Reporting Limit
- PQL Practical Quanitative Limit
- S % Recovery outside of range due to dilution or matrix

- B Analyte detected in the associated Method Blank
- E Value above quantitation range
- J Analyte detected below quantitation limits
- P Sample pH Not In Range
- RL Reporting Limit

Page 6 of 21

Lab Order **2105001**Date Reported: **5/4/2021**

Hall Environmental Analysis Laboratory, Inc.

CLIENT: Souder, Miller & Associates Client Sample ID: CSW2 4-Base

 Project:
 Poker Lake
 Collection Date: 4/30/2021 11:30:00 AM

 Lab ID:
 2105001-007
 Matrix: MEOH (SOIL)
 Received Date: 5/1/2021 9:20:00 AM

Analyses	Result	RL	Qual Units	DF	Date Analyzed	Batch
EPA METHOD 300.0: ANIONS					Analyst	: VP
Chloride	ND	60	mg/Kg	20	5/1/2021 1:23:55 PM	59753
EPA METHOD 8015M/D: DIESEL RANGE ORG	ANICS				Analyst	SB
Diesel Range Organics (DRO)	ND	9.7	mg/Kg	1	5/1/2021 8:19:40 PM	59752
Motor Oil Range Organics (MRO)	ND	48	mg/Kg	1	5/1/2021 8:19:40 PM	59752
Surr: DNOP	93.4	70-130	%Rec	1	5/1/2021 8:19:40 PM	59752
EPA METHOD 8015D: GASOLINE RANGE					Analyst	NSB
Gasoline Range Organics (GRO)	ND	2.6	mg/Kg	1	5/3/2021 11:39:41 AM	G77102
Surr: BFB	91.6	70-130	%Rec	1	5/3/2021 11:39:41 AM	G77102
EPA METHOD 8021B: VOLATILES					Analyst	: NSB
Benzene	ND	0.013	mg/Kg	1	5/3/2021 11:39:41 AM	B77102
Toluene	ND	0.026	mg/Kg	1	5/3/2021 11:39:41 AM	B77102
Ethylbenzene	ND	0.026	mg/Kg	1	5/3/2021 11:39:41 AM	B77102
Xylenes, Total	ND	0.052	mg/Kg	1	5/3/2021 11:39:41 AM	B77102
Surr: 4-Bromofluorobenzene	103	70-130	%Rec	1	5/3/2021 11:39:41 AM	B77102

Refer to the QC Summary report and sample login checklist for flagged QC data and preservation information.

Qualifiers:

- Value exceeds Maximum Contaminant Level.
- D Sample Diluted Due to Matrix
- H Holding times for preparation or analysis exceeded
- ND Not Detected at the Reporting Limit
- PQL Practical Quanitative Limit

- B Analyte detected in the associated Method Blank
- E Value above quantitation range
- J Analyte detected below quantitation limits
- P Sample pH Not In Range
- RL Reporting Limit

Page 7 of 21

Lab Order **2105001**Date Reported: **5/4/2021**

Hall Environmental Analysis Laboratory, Inc.

CLIENT: Souder, Miller & Associates Client Sample ID: CSW3 0-4

 Project:
 Poker Lake
 Collection Date: 4/30/2021 11:35:00 AM

 Lab ID:
 2105001-008
 Matrix: MEOH (SOIL)
 Received Date: 5/1/2021 9:20:00 AM

Analyses	Result	RL	Qual Units	DF	Date Analyzed	Batch
EPA METHOD 300.0: ANIONS					Analyst	: VP
Chloride	ND	60	mg/Kg	20	5/1/2021 1:36:20 PM	59753
EPA METHOD 8015M/D: DIESEL RANGE ORG	ANICS				Analyst	SB
Diesel Range Organics (DRO)	ND	9.2	mg/Kg	1	5/1/2021 8:29:29 PM	59752
Motor Oil Range Organics (MRO)	ND	46	mg/Kg	1	5/1/2021 8:29:29 PM	59752
Surr: DNOP	96.4	70-130	%Rec	1	5/1/2021 8:29:29 PM	59752
EPA METHOD 8015D: GASOLINE RANGE					Analyst	: NSB
Gasoline Range Organics (GRO)	ND	3.2	mg/Kg	1	5/3/2021 12:03:25 PM	G77102
Surr: BFB	90.1	70-130	%Rec	1	5/3/2021 12:03:25 PM	G77102
EPA METHOD 8021B: VOLATILES					Analyst	: NSB
Benzene	ND	0.016	mg/Kg	1	5/3/2021 12:03:25 PM	B77102
Toluene	ND	0.032	mg/Kg	1	5/3/2021 12:03:25 PM	B77102
Ethylbenzene	ND	0.032	mg/Kg	1	5/3/2021 12:03:25 PM	B77102
Xylenes, Total	ND	0.063	mg/Kg	1	5/3/2021 12:03:25 PM	B77102
Surr: 4-Bromofluorobenzene	101	70-130	%Rec	1	5/3/2021 12:03:25 PM	B77102

Refer to the QC Summary report and sample login checklist for flagged QC data and preservation information.

Qualifiers:

- Value exceeds Maximum Contaminant Level.
- D Sample Diluted Due to Matrix
- H Holding times for preparation or analysis exceeded
- ND Not Detected at the Reporting Limit
- PQL Practical Quanitative Limit
- S % Recovery outside of range due to dilution or matrix

- B Analyte detected in the associated Method Blank
- E Value above quantitation range
- J Analyte detected below quantitation limits
- P Sample pH Not In Range
- RL Reporting Limit

Page 8 of 21

Lab Order **2105001**

Date Reported: 5/4/2021

Hall Environmental Analysis Laboratory, Inc.

CLIENT: Souder, Miller & Associates Client Sample ID: CSW3 4-Base

 Project:
 Poker Lake
 Collection Date: 4/30/2021 11:40:00 AM

 Lab ID:
 2105001-009
 Matrix: MEOH (SOIL)
 Received Date: 5/1/2021 9:20:00 AM

Analyses	Result	RL	Qual Units	DF	Date Analyzed	Batch
EPA METHOD 300.0: ANIONS					Analyst	: VP
Chloride	ND	61	mg/Kg	20	5/1/2021 2:13:33 PM	59753
EPA METHOD 8015M/D: DIESEL RANGE ORG	ANICS				Analyst	: SB
Diesel Range Organics (DRO)	ND	9.8	mg/Kg	1	5/1/2021 8:39:20 PM	59752
Motor Oil Range Organics (MRO)	ND	49	mg/Kg	1	5/1/2021 8:39:20 PM	59752
Surr: DNOP	95.2	70-130	%Rec	1	5/1/2021 8:39:20 PM	59752
EPA METHOD 8015D: GASOLINE RANGE					Analyst	: NSB
Gasoline Range Organics (GRO)	ND	3.7	mg/Kg	1	5/3/2021 12:27:03 PM	G77102
Surr: BFB	92.3	70-130	%Rec	1	5/3/2021 12:27:03 PM	G77102
EPA METHOD 8021B: VOLATILES					Analyst	: NSB
Benzene	ND	0.019	mg/Kg	1	5/3/2021 12:27:03 PM	B77102
Toluene	ND	0.037	mg/Kg	1	5/3/2021 12:27:03 PM	B77102
Ethylbenzene	ND	0.037	mg/Kg	1	5/3/2021 12:27:03 PM	B77102
Xylenes, Total	ND	0.074	mg/Kg	1	5/3/2021 12:27:03 PM	B77102
Surr: 4-Bromofluorobenzene	104	70-130	%Rec	1	5/3/2021 12:27:03 PM	B77102

Refer to the QC Summary report and sample login checklist for flagged QC data and preservation information.

Qualifiers:

- Value exceeds Maximum Contaminant Level.
- D Sample Diluted Due to Matrix
- H Holding times for preparation or analysis exceeded
- ND Not Detected at the Reporting Limit
- PQL Practical Quanitative Limit
- S % Recovery outside of range due to dilution or matrix

- B Analyte detected in the associated Method Blank
- E Value above quantitation range
- J Analyte detected below quantitation limits
- P Sample pH Not In Range
- RL Reporting Limit

Page 9 of 21

Date Reported: 5/4/2021

Hall Environmental Analysis Laboratory, Inc.

CLIENT: Souder, Miller & Associates Client Sample ID: CSW4 0-4

 Project:
 Poker Lake
 Collection Date: 4/30/2021 11:45:00 AM

 Lab ID:
 2105001-010
 Matrix: MEOH (SOIL)
 Received Date: 5/1/2021 9:20:00 AM

Analyses	Result	RL	Qual Units	DF	Date Analyzed	Batch
EPA METHOD 300.0: ANIONS					Analyst	: VP
Chloride	ND	61	mg/Kg	20	5/1/2021 2:25:58 PM	59753
EPA METHOD 8015M/D: DIESEL RANGE ORG	ANICS				Analyst	SB
Diesel Range Organics (DRO)	ND	9.1	mg/Kg	1	5/1/2021 8:49:16 PM	59752
Motor Oil Range Organics (MRO)	ND	46	mg/Kg	1	5/1/2021 8:49:16 PM	59752
Surr: DNOP	96.1	70-130	%Rec	1	5/1/2021 8:49:16 PM	59752
EPA METHOD 8015D: GASOLINE RANGE					Analyst	NSB
Gasoline Range Organics (GRO)	ND	3.7	mg/Kg	1	5/3/2021 12:50:40 PM	G77102
Surr: BFB	91.8	70-130	%Rec	1	5/3/2021 12:50:40 PM	G77102
EPA METHOD 8021B: VOLATILES					Analyst	: NSB
Benzene	ND	0.018	mg/Kg	1	5/3/2021 12:50:40 PM	B77102
Toluene	ND	0.037	mg/Kg	1	5/3/2021 12:50:40 PM	B77102
Ethylbenzene	ND	0.037	mg/Kg	1	5/3/2021 12:50:40 PM	B77102
Xylenes, Total	ND	0.074	mg/Kg	1	5/3/2021 12:50:40 PM	B77102
Surr: 4-Bromofluorobenzene	102	70-130	%Rec	1	5/3/2021 12:50:40 PM	B77102

Refer to the QC Summary report and sample login checklist for flagged QC data and preservation information.

Qualifiers:

- * Value exceeds Maximum Contaminant Level.
- D Sample Diluted Due to Matrix
- H Holding times for preparation or analysis exceeded
- ND Not Detected at the Reporting Limit
- PQL Practical Quanitative Limit

- B Analyte detected in the associated Method Blank
- E Value above quantitation range
- J Analyte detected below quantitation limits
- P Sample pH Not In Range
- RL Reporting Limit

Page 10 of 21

Date Reported: 5/4/2021

Hall Environmental Analysis Laboratory, Inc.

CLIENT: Souder, Miller & Associates Client Sample ID: CSW4 4-Base

 Project:
 Poker Lake
 Collection Date: 4/30/2021 11:50:00 AM

 Lab ID:
 2105001-011
 Matrix: MEOH (SOIL)
 Received Date: 5/1/2021 9:20:00 AM

Analyses	Result	RL	Qual	Units	DF	Date Analyzed	Batch
EPA METHOD 300.0: ANIONS						Analyst	:: VP
Chloride	1700	61		mg/Kg	20	5/1/2021 2:38:22 PM	59753
EPA METHOD 8015M/D: DIESEL RANGE ORG	SANICS					Analyst	:: SB
Diesel Range Organics (DRO)	63	19		mg/Kg	2	5/3/2021 9:52:47 AM	59752
Motor Oil Range Organics (MRO)	1500	95		mg/Kg	2	5/3/2021 9:52:47 AM	59752
Surr: DNOP	0	70-130	S	%Rec	2	5/3/2021 9:52:47 AM	59752
EPA METHOD 8015D: GASOLINE RANGE						Analyst	:: NSB
Gasoline Range Organics (GRO)	ND	3.3		mg/Kg	1	5/3/2021 1:38:04 PM	G77102
Surr: BFB	88.5	70-130		%Rec	1	5/3/2021 1:38:04 PM	G77102
EPA METHOD 8021B: VOLATILES						Analyst	: NSB
Benzene	ND	0.017		mg/Kg	1	5/3/2021 1:38:04 PM	B77102
Toluene	ND	0.033		mg/Kg	1	5/3/2021 1:38:04 PM	B77102
Ethylbenzene	ND	0.033		mg/Kg	1	5/3/2021 1:38:04 PM	B77102
Xylenes, Total	ND	0.066		mg/Kg	1	5/3/2021 1:38:04 PM	B77102
Surr: 4-Bromofluorobenzene	96.6	70-130		%Rec	1	5/3/2021 1:38:04 PM	B77102

Refer to the QC Summary report and sample login checklist for flagged QC data and preservation information.

Qualifiers:

- Value exceeds Maximum Contaminant Level.
- D Sample Diluted Due to Matrix
- H Holding times for preparation or analysis exceeded
- ND Not Detected at the Reporting Limit
- PQL Practical Quanitative Limit
- S % Recovery outside of range due to dilution or matrix

- B Analyte detected in the associated Method Blank
- E Value above quantitation range
- J Analyte detected below quantitation limits
- P Sample pH Not In Range
- RL Reporting Limit

Page 11 of 21

Lab Order **2105001**Date Reported: **5/4/2021**

Hall Environmental Analysis Laboratory, Inc.

CLIENT: Souder, Miller & Associates Client Sample ID: CSW5

 Project:
 Poker Lake
 Collection Date: 4/30/2021 11:55:00 AM

 Lab ID:
 2105001-012
 Matrix: MEOH (SOIL)
 Received Date: 5/1/2021 9:20:00 AM

Analyses	Result	RL	Qual Units	DF	Date Analyzed	Batch
EPA METHOD 300.0: ANIONS					Analyst	: VP
Chloride	ND	60	mg/Kg	20	5/1/2021 2:50:46 PM	59753
EPA METHOD 8015M/D: DIESEL RANGE ORGANICS					Analyst	SB
Diesel Range Organics (DRO)	ND	9.8	mg/Kg	1	5/1/2021 9:18:48 PM	59752
Motor Oil Range Organics (MRO)	ND	49	mg/Kg	1	5/1/2021 9:18:48 PM	59752
Surr: DNOP	97.2	70-130	%Rec	1	5/1/2021 9:18:48 PM	59752
EPA METHOD 8015D: GASOLINE RANGE					Analyst	NSB
Gasoline Range Organics (GRO)	ND	3.9	mg/Kg	1	5/3/2021 2:01:52 PM	G77102
Surr: BFB	90.9	70-130	%Rec	1	5/3/2021 2:01:52 PM	G77102
EPA METHOD 8021B: VOLATILES					Analyst	: NSB
Benzene	ND	0.020	mg/Kg	1	5/3/2021 2:01:52 PM	B77102
Toluene	ND	0.039	mg/Kg	1	5/3/2021 2:01:52 PM	B77102
Ethylbenzene	ND	0.039	mg/Kg	1	5/3/2021 2:01:52 PM	B77102
Xylenes, Total	ND	0.078	mg/Kg	1	5/3/2021 2:01:52 PM	B77102
Surr: 4-Bromofluorobenzene	100	70-130	%Rec	1	5/3/2021 2:01:52 PM	B77102

Refer to the QC Summary report and sample login checklist for flagged QC data and preservation information.

Qualifiers:

- Value exceeds Maximum Contaminant Level.
- D Sample Diluted Due to Matrix
- H Holding times for preparation or analysis exceeded
- ND Not Detected at the Reporting Limit
- PQL Practical Quanitative Limit

- B Analyte detected in the associated Method Blank
- E Value above quantitation range
- J Analyte detected below quantitation limits
- P Sample pH Not In Range
- RL Reporting Limit

Page 12 of 21

Lab Order **2105001**Date Reported: **5/4/2021**

Hall Environmental Analysis Laboratory, Inc.

CLIENT: Souder, Miller & Associates Client Sample ID: CSW6

 Project:
 Poker Lake
 Collection Date: 4/30/2021 12:00:00 PM

 Lab ID:
 2105001-013
 Matrix: MEOH (SOIL)
 Received Date: 5/1/2021 9:20:00 AM

Analyses	Result	RL	Qual Units	DF	Date Analyzed	Batch
EPA METHOD 300.0: ANIONS					Analyst	: VP
Chloride	ND	59	mg/Kg	20	5/1/2021 3:03:10 PM	59753
EPA METHOD 8015M/D: DIESEL RANGE ORG	ANICS				Analyst	: SB
Diesel Range Organics (DRO)	ND	9.6	mg/Kg	1	5/1/2021 9:28:42 PM	59752
Motor Oil Range Organics (MRO)	ND	48	mg/Kg	1	5/1/2021 9:28:42 PM	59752
Surr: DNOP	98.4	70-130	%Rec	1	5/1/2021 9:28:42 PM	59752
EPA METHOD 8015D: GASOLINE RANGE					Analyst	: NSB
Gasoline Range Organics (GRO)	ND	3.3	mg/Kg	1	5/3/2021 2:25:21 PM	G77102
Surr: BFB	89.8	70-130	%Rec	1	5/3/2021 2:25:21 PM	G77102
EPA METHOD 8021B: VOLATILES					Analyst	: NSB
Benzene	ND	0.016	mg/Kg	1	5/3/2021 2:25:21 PM	B77102
Toluene	ND	0.033	mg/Kg	1	5/3/2021 2:25:21 PM	B77102
Ethylbenzene	ND	0.033	mg/Kg	1	5/3/2021 2:25:21 PM	B77102
Xylenes, Total	ND	0.065	mg/Kg	1	5/3/2021 2:25:21 PM	B77102
Surr: 4-Bromofluorobenzene	99.3	70-130	%Rec	1	5/3/2021 2:25:21 PM	B77102

Refer to the QC Summary report and sample login checklist for flagged QC data and preservation information.

Qualifiers:

- Value exceeds Maximum Contaminant Level.
- D Sample Diluted Due to Matrix
- H Holding times for preparation or analysis exceeded
- ND Not Detected at the Reporting Limit
- PQL Practical Quanitative Limit

- B Analyte detected in the associated Method Blank
- E Value above quantitation range
- J Analyte detected below quantitation limits
- P Sample pH Not In Range
- RL Reporting Limit

Page 13 of 21

Date Reported: 5/4/2021

Hall Environmental Analysis Laboratory, Inc.

CLIENT: Souder, Miller & Associates Client Sample ID: CSW7

 Project:
 Poker Lake
 Collection Date: 4/30/2021 12:05:00 PM

 Lab ID:
 2105001-014
 Matrix: MEOH (SOIL)
 Received Date: 5/1/2021 9:20:00 AM

Analyses	Result	RL	Qual Unit	S DF	Date Analyzed	Batch
EPA METHOD 300.0: ANIONS					Analys	t: VP
Chloride	ND	60	mg/K	g 20	5/1/2021 3:15:35 PM	59753
EPA METHOD 8015M/D: DIESEL RANGE ORG	ANICS				Analys	t: SB
Diesel Range Organics (DRO)	ND	8.8	mg/K	g 1	5/1/2021 9:38:34 PM	59752
Motor Oil Range Organics (MRO)	ND	44	mg/K	g 1	5/1/2021 9:38:34 PM	59752
Surr: DNOP	99.2	70-130	%Re	1	5/1/2021 9:38:34 PM	59752
EPA METHOD 8015D: GASOLINE RANGE					Analys	t: NSB
Gasoline Range Organics (GRO)	ND	3.0	mg/K	g 1	5/3/2021 2:48:51 PM	G77102
Surr: BFB	90.2	70-130	%Re	1	5/3/2021 2:48:51 PM	G77102
EPA METHOD 8021B: VOLATILES					Analys	t: NSB
Benzene	ND	0.015	mg/K	g 1	5/3/2021 2:48:51 PM	B77102
Toluene	ND	0.030	mg/K	g 1	5/3/2021 2:48:51 PM	B77102
Ethylbenzene	ND	0.030	mg/K	g 1	5/3/2021 2:48:51 PM	B77102
Xylenes, Total	ND	0.061	mg/K	g 1	5/3/2021 2:48:51 PM	B77102
Surr: 4-Bromofluorobenzene	99.4	70-130	%Re	1	5/3/2021 2:48:51 PM	B77102

Refer to the QC Summary report and sample login checklist for flagged QC data and preservation information.

Qualifiers:

- * Value exceeds Maximum Contaminant Level.
- D Sample Diluted Due to Matrix
- H Holding times for preparation or analysis exceeded
- ND Not Detected at the Reporting Limit
- PQL Practical Quanitative Limit

- B Analyte detected in the associated Method Blank
- E Value above quantitation range
- J Analyte detected below quantitation limits
- P Sample pH Not In Range
- RL Reporting Limit

Page 14 of 21

Analytical Report Lab Order 2105001

Date Reported: 5/4/2021

Hall Environmental Analysis Laboratory, Inc.

CLIENT: Souder, Miller & Associates Client Sample ID: CSW8

 Project:
 Poker Lake
 Collection Date: 4/30/2021 12:10:00 PM

 Lab ID:
 2105001-015
 Matrix: MEOH (SOIL)
 Received Date: 5/1/2021 9:20:00 AM

Analyses	Result	RL	Qual Units	DF	Date Analyzed	Batch
EPA METHOD 300.0: ANIONS					Analyst	: VP
Chloride	ND	59	mg/Kg	20	5/1/2021 3:27:59 PM	59753
EPA METHOD 8015M/D: DIESEL RANGE ORG	ANICS				Analyst	SB
Diesel Range Organics (DRO)	ND	9.5	mg/Kg	1	5/1/2021 9:48:34 PM	59752
Motor Oil Range Organics (MRO)	ND	47	mg/Kg	1	5/1/2021 9:48:34 PM	59752
Surr: DNOP	102	70-130	%Rec	1	5/1/2021 9:48:34 PM	59752
EPA METHOD 8015D: GASOLINE RANGE					Analyst	: NSB
Gasoline Range Organics (GRO)	ND	3.4	mg/Kg	1	5/3/2021 3:12:19 PM	G77102
Surr: BFB	92.6	70-130	%Rec	1	5/3/2021 3:12:19 PM	G77102
EPA METHOD 8021B: VOLATILES					Analyst	: NSB
Benzene	ND	0.017	mg/Kg	1	5/3/2021 3:12:19 PM	B77102
Toluene	ND	0.034	mg/Kg	1	5/3/2021 3:12:19 PM	B77102
Ethylbenzene	ND	0.034	mg/Kg	1	5/3/2021 3:12:19 PM	B77102
Xylenes, Total	ND	0.067	mg/Kg	1	5/3/2021 3:12:19 PM	B77102
Surr: 4-Bromofluorobenzene	102	70-130	%Rec	1	5/3/2021 3:12:19 PM	B77102

Refer to the QC Summary report and sample login checklist for flagged QC data and preservation information.

Qualifiers:

- Value exceeds Maximum Contaminant Level.
- D Sample Diluted Due to Matrix
- H Holding times for preparation or analysis exceeded
- ND Not Detected at the Reporting Limit
- PQL Practical Quanitative Limit
- S % Recovery outside of range due to dilution or matrix

- B Analyte detected in the associated Method Blank
- E Value above quantitation range
- J Analyte detected below quantitation limits
- P Sample pH Not In Range
- RL Reporting Limit

Page 15 of 21

Hall Environmental Analysis Laboratory, Inc.

WO#: **2105001**

04-May-21

Client: Souder, Miller & Associates

Project: Poker Lake

Sample ID: MB-59753 SampType: MBLK TestCode: EPA Method 300.0: Anions

Client ID: PBS Batch ID: 59753 RunNo: 77084

Prep Date: 5/1/2021 Analysis Date: 5/1/2021 SeqNo: 2732632 Units: mg/Kg

Analyte Result PQL SPK value SPK Ref Val %REC LowLimit HighLimit %RPD RPDLimit Qual

Chloride ND 1.5

Sample ID: LCS-59753 SampType: LCS TestCode: EPA Method 300.0: Anions

Client ID: LCSS Batch ID: 59753 RunNo: 77084

Prep Date: 5/1/2021 Analysis Date: 5/1/2021 SeqNo: 2732633 Units: mg/Kg

Analyte Result PQL SPK value SPK Ref Val %REC LowLimit HighLimit %RPD RPDLimit Qual

Chloride 14 1.5 15.00 0 92.0 90 110

Qualifiers:

Value exceeds Maximum Contaminant Level.

D Sample Diluted Due to Matrix

H Holding times for preparation or analysis exceeded

ND Not Detected at the Reporting Limit

PQL Practical Quanitative Limit

S % Recovery outside of range due to dilution or matrix

B Analyte detected in the associated Method Blank

E Value above quantitation range

J Analyte detected below quantitation limits

P Sample pH Not In Range

RL Reporting Limit

Page 16 of 21

Hall Environmental Analysis Laboratory, Inc.

WO#: **2105001**

04-May-21

Client: Souder, Miller & Associates

Project: Poker Lake

Sample ID: LCS-59724 SampType: LCS TestCode: EPA Method 8015M/D: Diesel Range Organics

Client ID: LCSS Batch ID: 59724 RunNo: 77087

Prep Date: 4/30/2021 Analysis Date: 5/1/2021 SegNo: 2732831 Units: %Rec

Analyte Result PQL SPK value SPK Ref Val %REC LowLimit HighLimit %RPD RPDLimit Qual

Surr: DNOP 5.4 5.000 108 70 130

Sample ID: LCS-59746 SampType: LCS TestCode: EPA Method 8015M/D: Diesel Range Organics

Client ID: LCSS Batch ID: 59746 RunNo: 77087

Prep Date: 4/30/2021 Analysis Date: 5/1/2021 SeqNo: 2732834 Units: %Rec

Analyte Result PQL SPK value SPK Ref Val %REC LowLimit HighLimit %RPD RPDLimit Qual

Surr: DNOP 5.1 5.000 101 70 130

Sample ID: LCS-59752 SampType: LCS TestCode: EPA Method 8015M/D: Diesel Range Organics Client ID: LCSS Batch ID: 59752 RunNo: 77087 Prep Date: 5/1/2021 Analysis Date: 5/1/2021 SeqNo: 2732837 Units: mq/Kq Result **PQL** SPK value SPK Ref Val %REC LowLimit HighLimit %RPD **RPDLimit** Analyte Qual

 Diesel Range Organics (DRO)
 46
 10
 50.00
 0
 92.8
 68.9
 141

 Surr: DNOP
 4.4
 5.000
 87.1
 70
 130

Sample ID: MB-59724 SampType: MBLK TestCode: EPA Method 8015M/D: Diesel Range Organics

Client ID: PBS Batch ID: 59724 RunNo: 77087

Prep Date: 4/30/2021 Analysis Date: 5/1/2021 SeqNo: 2732844 Units: %Rec

Analyte Result PQL SPK value SPK Ref Val %REC LowLimit HighLimit %RPD RPDLimit Qual

Surr: DNOP 9.5 10.00 94.9 70 130

Sample ID: MB-59746 SampType: MBLK TestCode: EPA Method 8015M/D: Diesel Range Organics

Client ID: **PBS** Batch ID: **59746** RunNo: **77087**

Prep Date: 4/30/2021 Analysis Date: 5/1/2021 SeqNo: 2732846 Units: %Rec

Analyte Result PQL SPK value SPK Ref Val %REC LowLimit HighLimit %RPD RPDLimit Qual

Surr: DNOP 9.5 10.00 94.6 70 130

Sample ID: MB-59752 SampType: MBLK TestCode: EPA Method 8015M/D: Diesel Range Organics

Client ID: PBS Batch ID: 59752 RunNo: 77087

Prep Date: 5/1/2021 Analysis Date: 5/1/2021 SeqNo: 2732847 Units: mg/Kg

Analyte Result PQL SPK value SPK Ref Val %REC LowLimit HighLimit %RPD RPDLimit Qual

Diesel Range Organics (DRO) ND 10

Motor Oil Range Organics (MRO) ND 50

Surr: DNOP 9.6 10.00 95.5 70 130

Qualifiers:

- * Value exceeds Maximum Contaminant Level
- D Sample Diluted Due to Matrix
- H Holding times for preparation or analysis exceeded
- ND Not Detected at the Reporting Limit
- PQL Practical Quanitative Limit
- S % Recovery outside of range due to dilution or matrix

- B Analyte detected in the associated Method Blank
- E Value above quantitation range
- J Analyte detected below quantitation limits
- P Sample pH Not In Range
- RL Reporting Limit

Page 17 of 21

Hall Environmental Analysis Laboratory, Inc.

WO#: **2105001** *04-May-21*

Client: Souder, Miller & Associates

Project: Poker Lake

Sample ID: 2105001-001AMS SampType: MS TestCode: EPA Method 8015M/D: Diesel Range Organics Client ID: CS1 Batch ID: 59752 RunNo: 77087 Prep Date: 5/1/2021 Analysis Date: 5/1/2021 SeqNo: 2732930 Units: mq/Kq SPK value SPK Ref Val %REC HighLimit %RPD **RPDLimit** Analyte Result PQL LowLimit Qual

 Diesel Range Organics (DRO)
 63
 9.5
 47.48
 17.45
 96.4
 15
 184

 Surr: DNOP
 4.5
 4.748
 94.5
 70
 130

Sample ID: 2105001-001AMSD SampType: MSD TestCode: EPA Method 8015M/D: Diesel Range Organics

Client ID: CS1 Batch ID: 59752 RunNo: 77087

Prep Date: 5/1/2021 Analysis Date: 5/1/2021 SeqNo: 2732931 Units: mg/Kg

Analyte Result PQL SPK value SPK Ref Val %REC LowLimit HighLimit %RPD **RPDLimit** Qual Diesel Range Organics (DRO) 59 48.26 17.45 86.5 15 184 6.60 23.9 Surr: DNOP 70 4.5 4.826 94.1 130 0 0

Sample ID: MB-59723 SampType: MBLK TestCode: EPA Method 8015M/D: Diesel Range Organics

Client ID: PBS Batch ID: 59723 RunNo: 77092

Prep Date: 4/29/2021 Analysis Date: 5/3/2021 SeqNo: 2733162 Units: %Rec

Analyte Result PQL SPK value SPK Ref Val %REC LowLimit HighLimit %RPD RPDLimit Qual Surr: DNOP 11 10.00 113 70 130

Sample ID: LCS-59723 SampType: LCS TestCode: EPA Method 8015M/D: Diesel Range Organics
Client ID: LCS Batch ID: 59723 RunNo: 77092

Prep Date: 4/29/2021 Analysis Date: 5/3/2021 SeqNo: 2733163 Units: %Rec

Analyte Result PQL SPK value SPK Ref Val %REC LowLimit HighLimit %RPD RPDLimit Qual Surr: DNOP 5.9 5.000 117 70 130

Qualifiers:

Value exceeds Maximum Contaminant Level

D Sample Diluted Due to Matrix

H Holding times for preparation or analysis exceeded

ND Not Detected at the Reporting Limit

PQL Practical Quanitative Limit

S % Recovery outside of range due to dilution or matrix

B Analyte detected in the associated Method Blank

E Value above quantitation range

J Analyte detected below quantitation limits

P Sample pH Not In Range

RL Reporting Limit

Page 18 of 21

Hall Environmental Analysis Laboratory, Inc.

WO#: **2105001** *04-May-21*

Client: Souder, Miller & Associates

Project: Poker Lake

Sample ID: mb SampType: MBLK TestCode: EPA Method 8015D: Gasoline Range

Client ID: PBS Batch ID: G77102 RunNo: 77102

Prep Date: Analysis Date: 5/3/2021 SeqNo: 2733575 Units: mg/Kg

Analyte Result PQL SPK value SPK Ref Val %REC LowLimit HighLimit %RPD RPDLimit Qual

Gasoline Range Organics (GRO) ND 5.0

Surr: BFB 900 1000 90.5 70 130

Sample ID: 2.5ug gro Ics SampType: LCS TestCode: EPA Method 8015D: Gasoline Range

Client ID: LCSS Batch ID: G77102 RunNo: 77102

Prep Date: Analysis Date: 5/3/2021 SeqNo: 2733576 Units: mg/Kg

HighLimit Analyte Result PQL SPK value SPK Ref Val %REC LowLimit %RPD **RPDLimit** Qual Gasoline Range Organics (GRO) 5.0 25.00 O 92.2 78.6 131

Surr: BFB 1100 1000 106 70 130

Sample ID: 2105001-001ams SampType: MS TestCode: EPA Method 8015D: Gasoline Range

Client ID: **CS1** Batch ID: **G77102** RunNo: **77102**

Prep Date: Analysis Date: 5/3/2021 SeqNo: 2733580 Units: mg/Kg

SPK value SPK Ref Val %REC %RPD **RPDLimit** Analyte Result PQL LowLimit HighLimit Qual Gasoline Range Organics (GRO) 19 4.2 21.19 91.2 61.3 114 Surr: BFB 910 847.5 108 70 130

Sample ID: 2105001-001amsd SampType: MSD TestCode: EPA Method 8015D: Gasoline Range

Client ID: CS1 Batch ID: G77102 RunNo: 77102

Prep Date: Analysis Date: 5/3/2021 SeqNo: 2733588 Units: mq/Kq

SPK value SPK Ref Val %REC HighLimit %RPD **RPDLimit** Result PQL LowLimit Qual Gasoline Range Organics (GRO) 20 4.2 21.19 92.2 61.3 20 114 1.13 Surr: BFB 920 847.5 109 70 130 0 0

Sample ID: mb-59749 SampType: MBLK TestCode: EPA Method 8015D: Gasoline Range

Client ID: PBS Batch ID: 59749 RunNo: 77102

Prep Date: 4/30/2021 Analysis Date: 5/3/2021 SeqNo: 2733595 Units: %Rec

Analyte Result PQL SPK value SPK Ref Val %REC LowLimit HighLimit %RPD RPDLimit Qual

Surr: BFB 910 1000 90.9 70 130

Sample ID: Ics-59749 SampType: LCS TestCode: EPA Method 8015D: Gasoline Range

Client ID: LCSS Batch ID: 59749 RunNo: 77102

Prep Date: 4/30/2021 Analysis Date: 5/3/2021 SeqNo: 2733601 Units: %Rec

Analyte Result PQL SPK value SPK Ref Val %REC LowLimit HighLimit %RPD RPDLimit Qual

Surr: BFB 1000 1000 100 70 130

Qualifiers:

- * Value exceeds Maximum Contaminant Level
- D Sample Diluted Due to Matrix
- H Holding times for preparation or analysis exceeded
- ND Not Detected at the Reporting Limit
- PQL Practical Quantitative Limit
- S % Recovery outside of range due to dilution or matrix

- B Analyte detected in the associated Method Blank
- E Value above quantitation range
- J Analyte detected below quantitation limits
- P Sample pH Not In Range
- RL Reporting Limit

Page 19 of 21

Hall Environmental Analysis Laboratory, Inc.

0.81

0.82

WO#: **2105001**

04-May-21

Client: Souder, Miller & Associates

Project: Poker Lake

Sample ID: mb SampType: MBLK TestCode: EPA Method 8021B: Volatiles

Client ID: PBS Batch ID: B77102 RunNo: 77102

Prep Date: Analysis Date: 5/3/2021 SeqNo: 2733708 Units: mq/Kq

Analyte Result PQL SPK value SPK Ref Val %REC LowLimit HighLimit %RPD RPDLimit Qual

 Benzene
 ND
 0.025

 Toluene
 ND
 0.050

 Ethylbenzene
 ND
 0.050

 Xylenes, Total
 ND
 0.10

Surr: 4-Bromofluorobenzene 0.99 1.000 98.5 70 130

Sample ID: 100ng btex Ics SampType: LCS TestCode: EPA Method 8021B: Volatiles

0.7675

0.7675

Client ID: LCSS Batch ID: B77102 RunNo: 77102

Prep Date:	Analysis [Date: 5/	3/2021	9	SeqNo: 2	733709	Units: mg/K	(g		
Analyte	Result	PQL	SPK value	SPK Ref Val	%REC	LowLimit	HighLimit	%RPD	RPDLimit	Qual
Benzene	1.0	0.025	1.000	0	102	80	120			
Toluene	1.0	0.050	1.000	0	103	80	120			
Ethylbenzene	1.0	0.050	1.000	0	102	80	120			
Xylenes, Total	3.1	0.10	3.000	0	103	80	120			
Surr: 4-Bromofluorobenzene	1.0		1.000		104	70	130			

Sample ID: 2105001-002ams SampType: MS TestCode: EPA Method 8021B: Volatiles Client ID: CS3 Batch ID: **B77102** RunNo: 77102 Prep Date: Analysis Date: 5/3/2021 SeqNo: 2733710 Units: mg/Kg Analyte Result PQL SPK value SPK Ref Val %REC LowLimit HighLimit %RPD **RPDLimit** Qual 104 76.3 0.80 0.019 0.7675 120 Benzene O Toluene 0.80 0.038 0.7675 0 104 78.5 120 0 103 78.1 Ethylbenzene 0.79 0.038 0.7675 124 Xylenes, Total 2.4 0.077 2.302 0 103 79.3 125

TestCode: EPA Method 8021B: Volatiles Sample ID: 2105001-002amsd SampType: MSD Client ID: CS3 Batch ID: **B77102** RunNo: 77102 Prep Date: Analysis Date: 5/3/2021 SeqNo: 2733711 Units: mg/Kg SPK value SPK Ref Val %REC HighLimit **RPDLimit** Analyte Result PQL LowLimit %RPD Qual Benzene 0.78 0.019 0.7675 0 101 80 120 2.47 20 Toluene 0.78 0.038 0.7675 0 102 80 120 2.11 20 Ethylbenzene 0.78 0.038 0.7675 0 102 80 120 1 18 20 Xylenes, Total 2.3 0.077 2.302 0 101 80 120 1.79 20

Qualifiers:

* Value exceeds Maximum Contaminant Level

D Sample Diluted Due to Matrix

Surr: 4-Bromofluorobenzene

Surr: 4-Bromofluorobenzene

H Holding times for preparation or analysis exceeded

ND Not Detected at the Reporting Limit

PQL Practical Quanitative Limit

S % Recovery outside of range due to dilution or matrix

B Analyte detected in the associated Method Blank

107

106

70

70

130

130

0

E Value above quantitation range

J Analyte detected below quantitation limits

P Sample pH Not In Range

RL Reporting Limit

Page 20 of 21

0

Hall Environmental Analysis Laboratory, Inc.

WO#: **2105001**

04-May-21

Client: Souder, Miller & Associates

Project: Poker Lake

Sample ID: mb-59749 SampType: MBLK TestCode: EPA Method 8021B: Volatiles

Client ID: PBS Batch ID: 59749 RunNo: 77102

Prep Date: 4/30/2021 Analysis Date: 5/3/2021 SeqNo: 2733712 Units: %Rec

Analyte Result PQL SPK value SPK Ref Val %REC LowLimit HighLimit %RPD RPDLimit Qual

Surr: 4-Bromofluorobenzene 1.0 1.000 101 70 130

Sample ID: LCS-59749 SampType: LCS TestCode: EPA Method 8021B: Volatiles

Client ID: LCSS Batch ID: 59749 RunNo: 77102

Prep Date: 4/30/2021 Analysis Date: 5/3/2021 SeqNo: 2733713 Units: %Rec

Analyte Result PQL SPK value SPK Ref Val %REC LowLimit HighLimit %RPD RPDLimit Qual

Surr: 4-Bromofluorobenzene 1.0 1.000 100 70 130

Qualifiers:

Value exceeds Maximum Contaminant Level.

D Sample Diluted Due to Matrix

H Holding times for preparation or analysis exceeded

ND Not Detected at the Reporting Limit

PQL Practical Quanitative Limit

S % Recovery outside of range due to dilution or matrix

B Analyte detected in the associated Method Blank

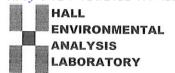
E Value above quantitation range

J Analyte detected below quantitation limits

P Sample pH Not In Range

RL Reporting Limit

Page 21 of 21



Hall Environmental Analysis Laboratory 4901 Hawkins NE Albuquerque, NM 87109

TEL: 505-345-3975 FAX: 505-345-4107 Website: clients.hallenvironmental.com

Sample Log-In Check List

Client Name:	Souder, Miller & Associates	Work Order Numbe	r: 21050	01		RcptNo	1
Received By:	Cheyenne Cason	5/1/2021 9:20:00 AM		Ch	l		
Completed By:	Cheyenne Cason	5/1/2021 9:41:04 AM		Che	l		
Reviewed By: ((n) 05/01/202/						
Chain of Cust	tody						
1. Is Chain of Cu	ustody complete?		Yes [Z N	o 🗌	Not Present	
2. How was the	sample delivered?		Courie	ī			
<u>Log In</u>							
3. Was an attem	pt made to cool the samples?		Yes 🛚	N	o 🗌	NA 🗌	
4. Were all samp	les received at a temperature	of >0° C to 6.0°C	Yes 🖪	N	o 🗌	NA 🗆	
5. Sample(s) in p	proper container(s)?		Yes 🛚	N	o 🗆		
6. Sufficient samp	ple volume for indicated test(s)?	Yes 🔽	• No	o 🗌		
7. Are samples (e	except VOA and ONG) proper	y preserved?	Yes 🛂	No			
8. Was preservat	ive added to bottles?		Yes [] No	V	NA 🗌	
9. Received at lea	ast 1 vial with headspace <1/4	" for AQ VOA?	Yes] No	o 🗌	NA 🗸	
10. Were any sam	nple containers received broke	n?	Yes	N	0	# of preserved	
11 Does naperwo	rk match bottle labels?		Yes 💌	No		bottles checked for pH:	
	ncies on chain of custody)		res 💌				>12 unless noted)
12. Are matrices c	orrectly identified on Chain of	Custody?	Yes 🗸	No		Adjusted?	
	analyses were requested?		Yes 🗸	No			a 1 1
	ng times able to be met? stomer for authorization.)		Yes 🗸	No	o 🗌	Checked by:	u 5/1/21
Special Handli	ing (if applicable)						
15. Was client not	tified of all discrepancies with	this order?	Yes [N	o 🗆	NA 🗸	
Person I	Notified:	Date:	Planting of the State of the St		and the second		
By Who	m:	Via:	eMail	Phone [Fax	☐ In Person	
Regardii	ng:					The second sector sector in the second sector secto	
Client In	structions:					New restriction of the Control of th	
16. Additional ren	narks:						
17. <u>Cooler Inforr</u> Cooler No		eal Intact Seal No	Seal Date	e Signed	д Ву		

Received	by O	CD:	7/10	5/20.	21 6	:49:	22 AM						Π													Pag	;e 81	t of 92
HALL ENVIRONMENTAL		www.hallenvironmental.com	4901 Hawkins NE - Albuquerque, NM 87109	505-345-3975 Fax 505-345-4107	Analysis		SMISO , PO ₄ , S	10 ^s	or s	910 103 103	y 83 ا Mظ اد, 1 AO	V) 0928 S) 0728	> -															190 Committed to the Englishment of the properties of this processibility Any or the properties of the analytical procession.
			1 Ha	. 505			bcB.a						_															4
			490	Tel.		(0	NO / MR	DE	05	(GF	12D	.08:HGT	_			_							7	\neg	Remarks			3
						()	.208) e'8	LWE	L /	38.	TM	(X∃TE) -										-(Ren			100
Stamesand	N STATE OF THE STA		j				l) and		□ No	5.5	(0.) 2:5.6 (°C)	2105001 HEAL NO.	- B	G22	CEZ	COY	0005	CCE	007	CCS	009	010	011		Date Time	K	Date Time 5∤i/z≀	tur 0921
	⊠ Rush	. .	r Lalc			ager:	y Max		⊠ Yes		O(including CF): S. 6	Preservative Type	(co)												Via:	9	Via:	Carry to
Turn-Around Time:	□ Standard	Project Name:	10/6	Project #:		Project Manager:	AShey	Sampler:	On Ice:	# of Coolers:	Cooler Temp(including CF):	Container Type and #	402	_									-		Received by:		Received by:	Contraction of the contraction o
Chain-of-Custody Record	Jac 1 Sback						☐ Level 4 (Full Validation)	☐ Az Compliance	er			Sample Name		C_S3	C.S.Y.	CS5	65W1-0-4	CSWI 4-605E	CSUZ 4-base	CSW3 0-4	CSUB 4-base	C5w4 0-4	CSWY 4-bose		shed by:	The Tark	shed by:	
hain-of-C	SM4-0		Address:		a.·	Fax#:	ackage: dard		\C □ Other	(Type)		Time Matrix	0	11:05	11:10	11:15	02:11	52:11	11:30	11:35	11:40	11:uS	11:50		Time: Relinquished by:	$\hat{\mathcal{C}}$	Time: Relinquished by:	to Cel
Released	Client:	nasi	Mailing Address:	8/19/	202 202	email or Fax#:	QA/QC Package: Verse: Standard	Accreditation:	□ NELAC	☐ EDD (Type)		Date	0	-									-			30		8

Kec	eive	d by (OCD.	: 7/10	5/202	21.6	49:	22 AM-						T									— Pa	ge 82 o	f 92
	E HAMMA COLVINA	ANALYSTS LABORATORY	ental.com	4901 Hawkins NE - Albuquerque, NM 87109	505-345-3975 Fax 505-345-4107	Analysis		SMIS0	, ₂ O	3 10 8 N ,	910 919 3 10 ³	y 83 ا Mظ اد, 1 (AO	3 AЯ; 9 ,Я 00 (V	82 82 83 85				-)					Interprise		b-contracted data will be clearly notated on the analytical report.
			3	01 F	Tel. 5(bcB _i 2	280)8/s	əpi	oite	91 P	08									W _{isi}		Any st
				49	ř			O / MR						_	_	_	-	-1					Remarks:		ibility.
							(1	.208) s'	BW.	L /	38.	TM	EX)	Lġ	-	_		-1					Rer		s poss
	Turn-Around Time: Gunellaw	□ Standard ☑ Rush	Project Name:	Foles Calle	Project #:		Project Manager:	AShley Maxuell		On Ice: Yes Do	# of Coolers:	Vincluding CF): $56-0.1$	Preservative	Type and # Type 7th	40c Cool 012	013	710	015					Received by: Via: Pate Time	S/172	to other accredited laboratories. This serves
Rel	Chain-of-Custody Record	13 Client: Sm / - Carl Sback	magi	Mailing Address:	8/19/	25 Phone #:	email or Fax#:	297	☐ Az Compliance	□ Other	□ EDD (Type)			Date Time Matrix Sample Name	4130 11:55 Soil CSW S	1 12:00 1 65.51	7 CS CS CS	- 12:10 - CSUS					Date: Time: Relinquished by: 4130 550 + 1	Date; Time: Relinquished by:	If necessary, samples submitted to Hall Environmental may be subco



Hall Environmental Analysis Laboratory 4901 Hawkins NE Albuquerque, NM 87109 TEL: 505-345-3975 FAX: 505-345-4107 Website: clients.hallenvironmental.com

May 11, 2021

Ashley Maxwell Souder, Miller & Associates 201 S Halagueno Carlsbad, NM 88221 TEL: (575) 689-7040

FAX:

RE: Poker Lake OrderNo.: 2105385

Dear Ashley Maxwell:

Hall Environmental Analysis Laboratory received 2 sample(s) on 5/8/2021 for the analyses presented in the following report.

These were analyzed according to EPA procedures or equivalent. To access our accredited tests please go to www.hallenvironmental.com or the state specific web sites. In order to properly interpret your results, it is imperative that you review this report in its entirety. See the sample checklist and/or the Chain of Custody for information regarding the sample receipt temperature and preservation. Data qualifiers or a narrative will be provided if the sample analysis or analytical quality control parameters require a flag. When necessary, data qualifiers are provided on both the sample analysis report and the QC summary report, both sections should be reviewed. All samples are reported, as received, unless otherwise indicated. Lab measurement of analytes considered field parameters that require analysis within 15 minutes of sampling such as pH and residual chlorine are qualified as being analyzed outside of the recommended holding time.

Please don't hesitate to contact HEAL for any additional information or clarifications.

ADHS Cert #AZ0682 -- NMED-DWB Cert #NM9425 -- NMED-Micro Cert #NM0901

Sincerely,

Andy Freeman

Laboratory Manager

andy

4901 Hawkins NE

Albuquerque, NM 87109

Analytical Report

Lab Order **2105385**Date Reported: **5/11/2021**

Hall Environmental Analysis Laboratory, Inc.

CLIENT: Souder, Miller & Associates Client Sample ID: SW2 0-4

Project: Poker Lake
 Collection Date: 5/7/2021 10:30:00 AM

 Lab ID: 2105385-001
 Matrix: SOIL
 Received Date: 5/8/2021 8:45:00 AM

Analyses	Result	RL	Qual Units	DF	Date Analyzed	Batch
EPA METHOD 300.0: ANIONS					Analyst	: VP
Chloride	ND	60	mg/Kg	20	5/8/2021 11:34:10 AM	59891
EPA METHOD 8015M/D: DIESEL RANGE ORG	ANICS				Analyst	SB
Diesel Range Organics (DRO)	31	9.5	mg/Kg	1	5/8/2021 3:52:32 PM	59890
Motor Oil Range Organics (MRO)	ND	47	mg/Kg	1	5/8/2021 3:52:32 PM	59890
Surr: DNOP	98.7	70-130	%Rec	1	5/8/2021 3:52:32 PM	59890
EPA METHOD 8015D: GASOLINE RANGE					Analyst	NSB
Gasoline Range Organics (GRO)	ND	5.0	mg/Kg	1	5/10/2021 10:24:45 AM	59887
Surr: BFB	88.3	70-130	%Rec	1	5/10/2021 10:24:45 AM	59887
EPA METHOD 8021B: VOLATILES					Analyst	NSB
Benzene	ND	0.025	mg/Kg	1	5/10/2021 10:24:45 AM	59887
Toluene	ND	0.050	mg/Kg	1	5/10/2021 10:24:45 AM	59887
Ethylbenzene	ND	0.050	mg/Kg	1	5/10/2021 10:24:45 AM	59887
Xylenes, Total	ND	0.10	mg/Kg	1	5/10/2021 10:24:45 AM	59887
Surr: 4-Bromofluorobenzene	98.4	70-130	%Rec	1	5/10/2021 10:24:45 AM	59887

Refer to the QC Summary report and sample login checklist for flagged QC data and preservation information.

Qualifiers:

- * Value exceeds Maximum Contaminant Level.
- D Sample Diluted Due to Matrix
- H Holding times for preparation or analysis exceeded
- ND Not Detected at the Reporting Limit
- PQL Practical Quanitative Limit
- S % Recovery outside of range due to dilution or matrix

- B Analyte detected in the associated Method Blank
- E Value above quantitation range
- J Analyte detected below quantitation limits
- P Sample pH Not In Range
- RL Reporting Limit

Page 1 of 6

Analytical Report Lab Order 2105385

Date Reported: 5/11/2021

Hall Environmental Analysis Laboratory, Inc.

CLIENT: Souder, Miller & Associates Client Sample ID: CS2

 Project:
 Poker Lake
 Collection Date: 5/7/2021 10:45:00 AM

 Lab ID:
 2105385-002
 Matrix: SOIL
 Received Date: 5/8/2021 8:45:00 AM

Analyses	Result	RL	Qual Units	DF	Date Analyzed	Batch
EPA METHOD 300.0: ANIONS					Analyst	: VP
Chloride	ND	61	mg/Kg	20	5/8/2021 11:46:34 AM	59891
EPA METHOD 8015M/D: DIESEL RANGE ORG	SANICS				Analyst	SB
Diesel Range Organics (DRO)	ND	9.9	mg/Kg	1	5/8/2021 4:16:31 PM	59890
Motor Oil Range Organics (MRO)	ND	50	mg/Kg	1	5/8/2021 4:16:31 PM	59890
Surr: DNOP	95.8	70-130	%Rec	1	5/8/2021 4:16:31 PM	59890
EPA METHOD 8015D: GASOLINE RANGE					Analyst	NSB
Gasoline Range Organics (GRO)	ND	5.0	mg/Kg	1	5/10/2021 10:48:19 AM	59887
Surr: BFB	92.8	70-130	%Rec	1	5/10/2021 10:48:19 AM	59887
EPA METHOD 8021B: VOLATILES					Analyst	NSB
Benzene	ND	0.025	mg/Kg	1	5/10/2021 10:48:19 AM	59887
Toluene	ND	0.050	mg/Kg	1	5/10/2021 10:48:19 AM	59887
Ethylbenzene	ND	0.050	mg/Kg	1	5/10/2021 10:48:19 AM	59887
Xylenes, Total	ND	0.099	mg/Kg	1	5/10/2021 10:48:19 AM	59887
Surr: 4-Bromofluorobenzene	104	70-130	%Rec	1	5/10/2021 10:48:19 AM	59887

Refer to the QC Summary report and sample login checklist for flagged QC data and preservation information.

Qualifiers:

- Value exceeds Maximum Contaminant Level.
- D Sample Diluted Due to Matrix
- H Holding times for preparation or analysis exceeded
- ND Not Detected at the Reporting Limit
- PQL Practical Quanitative Limit
- S % Recovery outside of range due to dilution or matrix

- B Analyte detected in the associated Method Blank
- E Value above quantitation range
- J Analyte detected below quantitation limits
- P Sample pH Not In Range
- RL Reporting Limit

eporting Limit Page 2 of 6

Hall Environmental Analysis Laboratory, Inc.

WO#: **2105385**

11-May-21

Client: Souder, Miller & Associates

Project: Poker Lake

Sample ID: MB-59891 SampType: MBLK TestCode: EPA Method 300.0: Anions

Client ID: PBS Batch ID: 59891 RunNo: 77242

Prep Date: 5/8/2021 Analysis Date: 5/8/2021 SeqNo: 2739133 Units: mg/Kg

Analyte Result PQL SPK value SPK Ref Val %REC LowLimit HighLimit %RPD RPDLimit Qual

Chloride ND 1.5

Sample ID: LCS-59891 SampType: LCS TestCode: EPA Method 300.0: Anions

Client ID: LCSS Batch ID: 59891 RunNo: 77242

Prep Date: 5/8/2021 Analysis Date: 5/8/2021 SeqNo: 2739134 Units: mg/Kg

Analyte Result PQL SPK value SPK Ref Val %REC LowLimit HighLimit %RPD RPDLimit Qual

Chloride 14 1.5 15.00 0 93.0 90 110

Qualifiers:

Value exceeds Maximum Contaminant Level.

D Sample Diluted Due to Matrix

H Holding times for preparation or analysis exceeded

ND Not Detected at the Reporting Limit

PQL Practical Quanitative Limit

S % Recovery outside of range due to dilution or matrix

B Analyte detected in the associated Method Blank

E Value above quantitation range

J Analyte detected below quantitation limits

P Sample pH Not In Range

RL Reporting Limit

Page 3 of 6

Hall Environmental Analysis Laboratory, Inc.

WO#: **2105385**

11-May-21

Client: Souder, Miller & Associates

Project: Poker Lake

Surr: DNOP

Sample ID: MB-59890 SampType: MBLK TestCode: EPA Method 8015M/D: Diesel Range Organics
Client ID: PBS Batch ID: 59890 RunNo: 77247

Prep Date: 5/8/2021 Analysis Date: 5/8/2021 SeqNo: 2740470 Units: mg/Kg

Analyte Result PQL SPK value SPK Ref Val %REC LowLimit HighLimit %RPD RPDLimit Qual
Diesel Range Organics (DRO) ND 10

Motor Oil Range Organics (MRO) ND 50

Surr: DNOP 9.1 10.00 90.8 70 130

Sample ID: LCS-59890 SampType: LCS TestCode: EPA Method 8015M/D: Diesel Range Organics

Client ID: LCSS Batch ID: 59890 RunNo: 77247

4.4

Prep Date: 5/8/2021 Analysis Date: 5/8/2021 SeqNo: 2740471 Units: mg/Kg

5.000

SPK value SPK Ref Val %REC Analyte PQL LowLimit HighLimit %RPD **RPDLimit** Qual Diesel Range Organics (DRO) 49 10 50.00 98.8 68.9 141

88.1

70

130

Qualifiers:

- Value exceeds Maximum Contaminant Level
- D Sample Diluted Due to Matrix
- H Holding times for preparation or analysis exceeded
- ND Not Detected at the Reporting Limit
- PQL Practical Quanitative Limit
- S % Recovery outside of range due to dilution or matrix

- B Analyte detected in the associated Method Blank
- E Value above quantitation range
- J Analyte detected below quantitation limits
- P Sample pH Not In Range
- RL Reporting Limit

Page 4 of 6

Hall Environmental Analysis Laboratory, Inc.

WO#: **2105385**

11-May-21

Client: Souder, Miller & Associates

Project: Poker Lake

Sample ID: MB-59887 SampType: MBLK TestCode: EPA Method 8015D: Gasoline Range

Client ID: **PBS** Batch ID: **59887** RunNo: **77262**

Prep Date: 5/8/2021 Analysis Date: 5/10/2021 SeqNo: 2740941 Units: mg/Kg

Analyte Result PQL SPK value SPK Ref Val %REC LowLimit HighLimit %RPD RPDLimit Qual

Gasoline Range Organics (GRO) ND 5.0

Surr: BFB 930 1000 92.9 70 130

Sample ID: Ics-59887 SampType: LCS TestCode: EPA Method 8015D: Gasoline Range

Client ID: LCSS Batch ID: 59887 RunNo: 77262

Prep Date: 5/8/2021 Analysis Date: 5/10/2021 SeqNo: 2740942 Units: mg/Kg

Result Analyte PQL SPK value SPK Ref Val %REC LowLimit HighLimit %RPD **RPDLimit** Qual Gasoline Range Organics (GRO) 26 5.0 25.00 O 102 78.6 131

Surr: BFB 1000 1000 104 70 130

Sample ID: 2105385-001ams SampType: MS TestCode: EPA Method 8015D: Gasoline Range

Client ID: **SW2 0-4** Batch ID: **59887** RunNo: **77262**

Prep Date: 5/8/2021 Analysis Date: 5/10/2021 SeqNo: 2740955 Units: mg/Kg

RPDLimit Result SPK value SPK Ref Val %REC %RPD Analyte PQL LowLimit HighLimit Qual Gasoline Range Organics (GRO) 25 5.0 24.95 0 99.8 61.3 114

 Gasoline Range Organics (GRO)
 25
 5.0
 24.95
 0
 99.8
 61.3
 114

 Surr: BFB
 1000
 998.0
 105
 70
 130

Sample ID: 2105385-001amsd SampType: MSD TestCode: EPA Method 8015D: Gasoline Range

Client ID: **SW2 0-4** Batch ID: **59887** RunNo: **77262**

Prep Date: 5/8/2021 Analysis Date: 5/10/2021 SeqNo: 2740956 Units: mg/Kg

SPK value SPK Ref Val %REC HighLimit %RPD **RPDLimit** Result PQL LowLimit Qual Gasoline Range Organics (GRO) 24 5.0 24.80 98.1 61.3 2.25 114 20 Surr: BFB 1000 992.1 104 70 130 0 0

Qualifiers:

Value exceeds Maximum Contaminant Level

D Sample Diluted Due to Matrix

H Holding times for preparation or analysis exceeded

ND Not Detected at the Reporting Limit

PQL Practical Quanitative Limit

S % Recovery outside of range due to dilution or matrix

B Analyte detected in the associated Method Blank

E Value above quantitation range

J Analyte detected below quantitation limits

P Sample pH Not In Range

RL Reporting Limit

Page 5 of 6

Hall Environmental Analysis Laboratory, Inc.

WO#: **2105385**

11-May-21

Client: Souder, Miller & Associates

Project: Poker Lake

Client ID:

LCSS

Sample ID: MB-59887 SampType: MBLK TestCode: EPA Method 8021B: Volatiles

Client ID: PBS Batch ID: 59887 RunNo: 77262

Batch ID: 59887

Prep Date: 5/8/2021 Analysis Date: 5/10/2021 SeqNo: 2740963 Units: mg/Kg

Analyte Result PQL SPK value SPK Ref Val %REC LowLimit HighLimit %RPD RPDLimit Qual

 Benzene
 ND
 0.025

 Toluene
 ND
 0.050

 Ethylbenzene
 ND
 0.050

 Xylenes, Total
 ND
 0.10

Surr: 4-Bromofluorobenzene 1.0 1.000 104 70 130

Sample ID: LCS-59887 SampType: LCS TestCode: EPA Method 8021B: Volatiles

Prep Date: 5/8/2021 Analysis Date: 5/10/2021 SeqNo: 2740964 Units: mg/Kg

Analyte PQL SPK value SPK Ref Val %REC LowLimit HighLimit %RPD **RPDLimit** Qual 1.000 1.0 0.025 0 99.5 80 120 Benzene

RunNo: 77262

Toluene 1.0 0.050 1.000 0 101 80 120 0 101 80 Ethylbenzene 0.050 1.000 120 1.0 0 101 Xylenes, Total 3.0 0.10 3.000 80 120 Surr: 4-Bromofluorobenzene 1.0 1.000 105 70 130

Sample ID: 2105385-002ams SampType: MS TestCode: EPA Method 8021B: Volatiles

Client ID: CS2 Batch ID: 59887 RunNo: 77262

Prep Date: 5/8/2021 Analysis Date: 5/10/2021 SeqNo: 2740979 Units: mg/Kg Analyte Result PQL SPK value SPK Ref Val %REC LowLimit HighLimit %RPD **RPDLimit** Qual 97.0 76.3 0.95 0.024 0.9794 120 Benzene O Toluene 0.97 0.049 0.9794 0 98.8 78.5 120 0 98.4 78.1 Ethylbenzene 0.96 0.049 0.9794 124 Xylenes, Total 2.9 0.098 2.938 0 98.5 79.3 125 Surr: 4-Bromofluorobenzene 0.9794 1.0 107 70 130

Sample ID: 2105385-002amsd SampType: MSD TestCode: EPA Method 8021B: Volatiles

Client ID: CS2 Batch ID: 59887 RunNo: 77262

Prep Date: 5/8/2021	Analysis D	Date: 5/	10/2021	s	SeqNo: 2	740980	Units: mg/K	(g		
Analyte	Result	PQL	SPK value	SPK Ref Val	%REC	LowLimit	HighLimit	%RPD	RPDLimit	Qual
Benzene	0.95	0.025	0.9950	0	95.1	80	120	0.377	20	
Toluene	0.96	0.050	0.9950	0	96.8	80	120	0.444	20	
Ethylbenzene	0.96	0.050	0.9950	0	96.1	80	120	0.816	20	
Xylenes, Total	2.9	0.10	2.985	0	97.4	80	120	0.463	20	
Surr: 4-Bromofluorobenzene	1.0		0.9950		105	70	130	0	0	

Qualifiers:

* Value exceeds Maximum Contaminant Level

D Sample Diluted Due to Matrix

H Holding times for preparation or analysis exceeded

ND Not Detected at the Reporting Limit

PQL Practical Quanitative Limit

S % Recovery outside of range due to dilution or matrix

B Analyte detected in the associated Method Blank

E Value above quantitation range

J Analyte detected below quantitation limits

P Sample pH Not In Range

RL Reporting Limit

Page 6 of 6



Hall Environmental Analysis Laboratory 4901 Hawkins NE Albuquerque, NM 87109 TEL: 505-345-3975 FAX: 505-345-4107

IEL: 303-343-39/3 FAX: 303-343-410/ Website: clients.hallenvironmental.com

Sample Log-In Check List

	der, Miller & ociates	Work Order Nun	nber: 2105385		RcptNo:	1
Received By: Isa	iah Ortiz	5/7/2021 2:30:00 [РМ	I C	an frança de la companya del companya de la companya del companya de la companya	
Completed By: Isa	iah Ortiz	5/8/2021 9:03:55 /	λM)	
Reviewed By:	05/08/202	1		,		
Chain of Custody	<u>′</u>					
1. Is Chain of Custod	y complete?		Yes 🗹	No 🗌	Not Present	
2. How was the samp	ole delivered?		Courier			
<u>Log In</u>						
3. Was an attempt ma	ade to cool the sai	mples?	Yes 🗹	No 🗌	NA 🗆	
4. Were all samples re	eceived at a tempe	erature of >0° C to 6.0°C	Yes 🗸	No 🗀	NA 🗆	
5. Sample(s) in prope	r container(s)?		Yes 🗸	No 🗌		
6. Sufficient sample ve	olume for indicated	i test(s)?	Yes 🗹	No 🗌		**
7. Are samples (excep	ot VOA and ONG)	properly preserved?	Yes 🗹	No 🗌		
8. Was preservative a	dded to bottles?		Yes 🗌	No 🗹	NA \square	
9. Received at least 1	vial with headspa	ce <1/4" for AQ VOA?	Yes 🗌	No 🗌	NA 🗹	
10. Were any sample o	ontainers receive	f broken?	Yes	No 🗹		
11. Does paperwork ma (Note discrepancies		dy)	Yes 🗹	No 🗆	# of preserved bottles checked for pH: (<2 or	5 (6) 7 ,
2. Are matrices correc		• •	Yes 🗹	No 🗆	Adjusted?	
3. Is it clear what anal	yses were request	ed?	Yes 🗹	No 🗌		
 Were all holding tim (If no, notify custom) 			Yes 🔽	No 🗆	Checked by:	
Special Handling (,				
15. Was client notified	of all discrepancie	s with this order?	Yes 🗌	No 🗌	NA 🗹	
Person Notifi	ed:	Date		¥14.*		
By Whom:		Via:	eMail	Phone Fax	n Person	
Regarding:	400				The state of the s	
Client Instruc	tions:				realts server .	
16. Additional remarks	»:					
17. Cooler Information Cooler No Te	on emp °C Condition Good	n Seal Intact Seal No Not Present	Sëal Date	Signed By		

HALL ENVIR ANALYSIS L www.hallenvironmenta www.hallenvironmenta www.hallenvironmenta www.hallenvironmenta www.hallenvironmenta www.hallenvironmenta www.hallenvironmenta	(BTEX) MTBE / TMB's (8021) TPH:8015D(GRO / DRO / MRO) 8081 Pesticides/8082 PCB's PAHs by 8310 or 8270SIMS RCRA 8 Metals RCRA 8 Metals RCRA 8 Metals 8270 (Semi-VOA) Total Coliform (Present/Absent)	Remarks: The centracted data will be clearly
Turn-Around Time: Savne Carl Project Name: Project #.	Project Manager: Ashley Maxwil Sampler: On Ice:	
Client: Sm A - Carisball Mailing Address: Phone #:	QA/QC Package: □ Standard □ Level 4 (Full Validation) Accreditation: □ Az Compliance □ NELAC □ Other □ EDD (Type) □ Date Time Matrix Sample Name	10:30 5.02 10 10 10 10 10 10 10

District I
1625 N. French Dr., Hobbs, NM 88240
Phone: (575) 393-6161 Fax: (575) 393-0720

District II 811 S. First St., Artesia, NM 88210 Phone:(575) 748-1283 Fax:(575) 748-9720

District III 1000 Rio Brazos Rd., Aztec, NM 87410 Phone:(505) 334-6178 Fax:(505) 334-6170

1220 S. St Francis Dr., Santa Fe, NM 87505 Phone:(505) 476-3470 Fax:(505) 476-3462

State of New Mexico Energy, Minerals and Natural Resources Oil Conservation Division 1220 S. St Francis Dr. **Santa Fe, NM 87505**

CONDITIONS

Action 36596

CONDITIONS

Operator:	OGRID:
Enterprise Field Services, LLC	241602
PO Box 4324	Action Number:
Houston, TX 77210	36596
	Action Type:
	[C-141] Release Corrective Action (C-141)

CONDITIONS

Created By	Condition	Condition Date
chensley	None	8/19/2021