District I 1625 N. French Dr., Hobbs, NM 88240 District II 811 S. First St., Artesia, NM 88210 District III 1000 Rio Brazos Road, Aztec, NM 87410 District IV 1220 S. St. Francis Dr., Santa Fe, NM 87505

State of New Mexico Energy Minerals and Natural **Resources Department** 

**Oil Conservation Division** 1220 South St. Francis Dr. Santa Fe, NM 87505

Form C-141 Revised August 24, 2018 Submit to appropriate OCD District office

)

Page 1 of 10

Incident ID 'nAPP2131437130 District RP Facility ID Application ID

# **Release Notification**

#### **Responsible Party**

Responsible Party Marathon Oil Permian LLC	OGRID 372098
Contact Name Melodie Sanjari	Contact Telephone 575-988-8753
Contact email msanjari@marathonoil.com	Incident # (assigned by OCD)
Contact mailing address 4111 S. Tidwell Rd., Carlsbad, NM 8220	

#### **Location of Release Source**

Latitude <u>32.19502156</u>

Longitude

-103.43610129 (NAD 83 in decimal degrees to 5 decimal places)

Site Name: DEE BOOT FEE 24 34 26 WXY #003H	Site Type: Oil & Gas Facility
Date Release Discovered: 11/10/2021	API# (if applicable) 30-025-44162

Unit Letter	Section	Township	Range	County
А	26	24S	34E	Lea

Surface Owner: State Federal Tribal Private (Name:

### **Nature and Volume of Release**

Material(s) Released (Select all that apply and attach calculations or specific justification for the volumes provided below) Crude Oil Volume Released (bbls) Volume Recovered (bbls)

	volume Released (bbis)	Volume Recovered (bbls)
Produced Water	Volume Released (bbls) 655	Volume Recovered (bbls) 655
	Is the concentration of dissolved chloride in the produced water >10,000 mg/l?	Yes No
Condensate	Volume Released (bbls)	Volume Recovered (bbls)
🗌 Natural Gas	Volume Released (Mcf)	Volume Recovered (Mcf)
Other (describe)	Volume/Weight Released (provide units)	Volume/Weight Recovered (provide units)

Cause of Release

The 1" nipple of the Wye Strainer failed, resulting in the release of approx.. 655 bbl. of produced water into the lined, secondary containment. The source was isolated immediately upon discovery and trucks were dispatched to recover all standing fluid. The initial inspection showed that the liner and containment maintained integrity and the entire release volume was contained. A formal notification will be sent out prior to a liner integrity inspection.

e 2   Oil Conservation Division   Incident ID   InAFP2131437130     District RP	<i>ved by OCD: 11/11/2021 7:52:21 AM</i> State of New Mexico		Incident ID 'nAPP2131437	
Was this a major release as defined by 19.15.29.7(A) NMAC?   If YES, for what reason(s) does the responsible party consider this a major release?	- 1			'nAPP2131437130
Was this a major release as defined by 19.15.29.7(A) NMAC?   If YES, for what reason(s) does the responsible party consider this a major release? Volume.	62	On Conservation Division		
Was this a major   If YES, for what reason(s) does the responsible party consider this a major release?     Volume.   Volume.			Facility ID	
release as defined by 19.15.29.7(A) NMAC?			Application ID	
	release as defined by 19.15.29.7(A) NMAC?		ty consider this a major release?	?

#### **Initial Response**

The responsible party must undertake the following actions immediately unless they could create a safety hazard that would result in injury

 $\square$  The source of the release has been stopped.

The impacted area has been secured to protect human health and the environment.

Released materials have been contained via the use of berms or dikes, absorbent pads, or other containment devices.

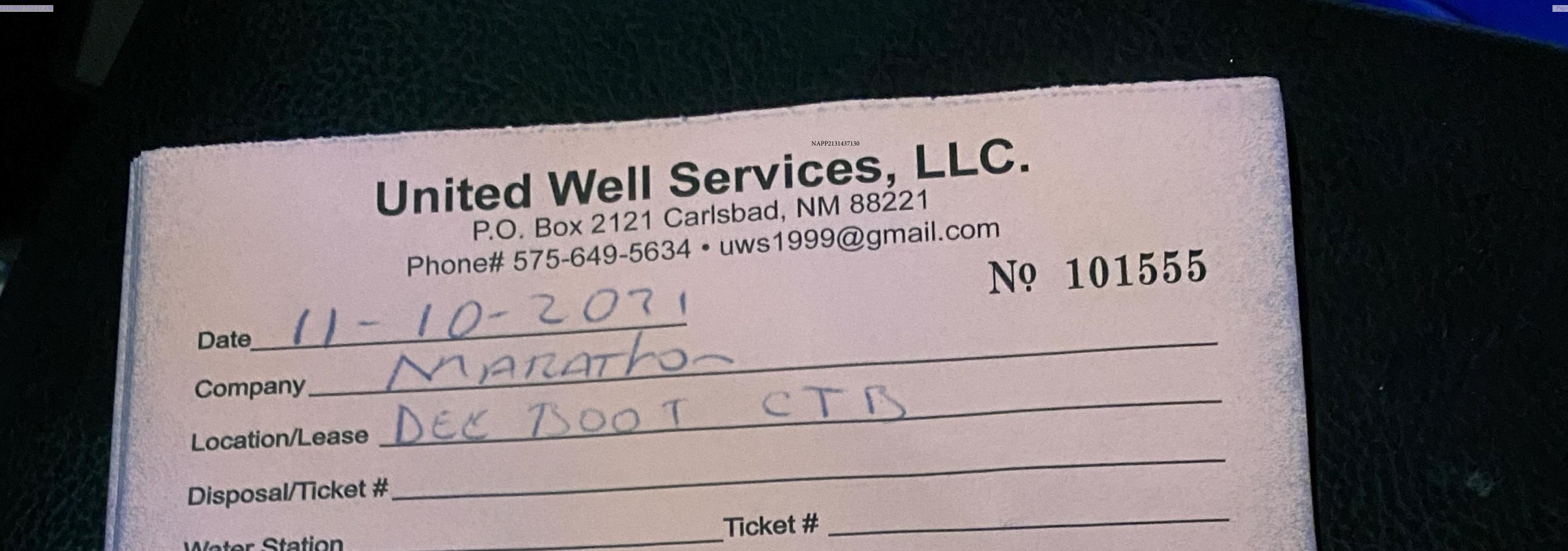
All free liquids and recoverable materials have been removed and managed appropriately.

If all the actions described above have not been undertaken, explain why:

Per 19.15.29.8 B. (4) NMAC the responsible party may commence remediation immediately after discovery of a release. If remediation has begun, please attach a narrative of actions to date. If remedial efforts have been successfully completed or if the release occurred within a lined containment area (see 19.15.29.11(A)(5)(a) NMAC), please attach all information needed for closure evaluation.

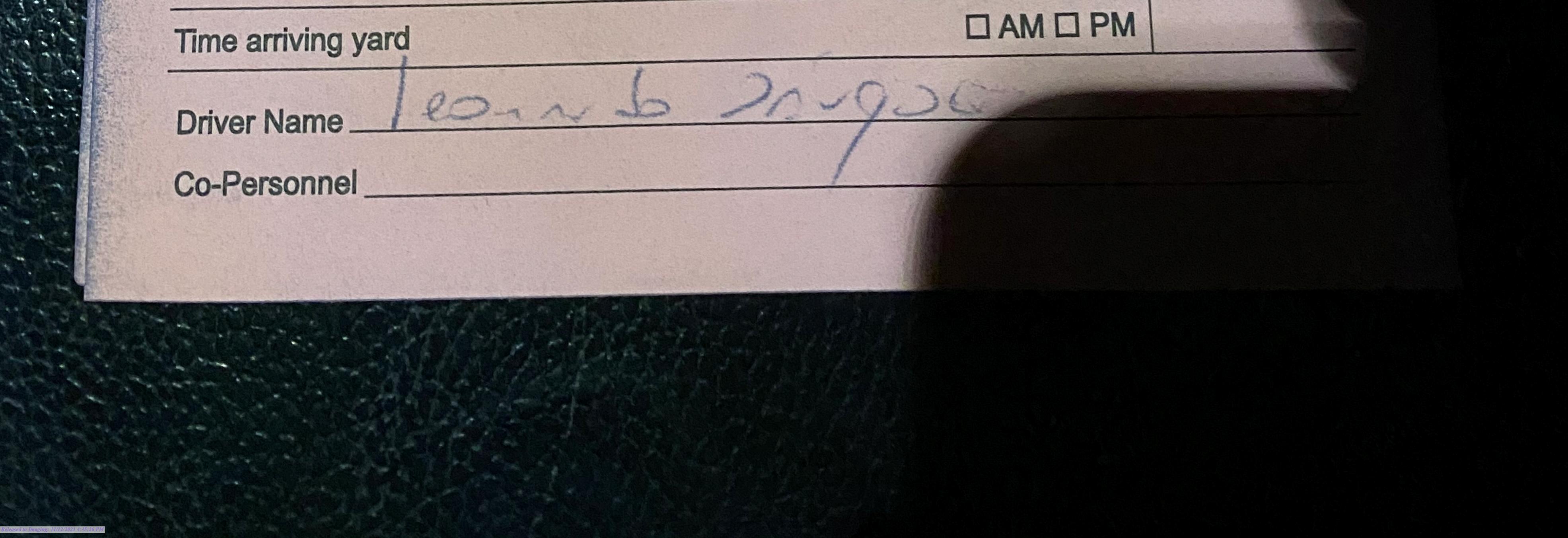
I hereby certify that the information given above is true and complete to the best of my knowledge and understand that pursuant to OCD rules and regulations all operators are required to report and/or file certain release notifications and perform corrective actions for releases which may endanger public health or the environment. The acceptance of a C-141 report by the OCD does not relieve the operator of liability should their operations have failed to adequately investigate and remediate contamination that pose a threat to groundwater, surface water, human health or the environment. In addition, OCD acceptance of a C-141 report does not relieve the operator of responsibility for compliance with any other federal, state, or local laws and/or regulations.

Printed Name: <u>Melodie Sanjari</u>	Title:Environmental Professional
Signature: <u>Melodie Sanjari</u>	Date: 11/11/2021
email: <u>msanjari@marathonoil.com</u>	Telephone: <u>575-988-8753</u>
OCD Only	
Received by: <u>Ramona Marcus</u>	Date:11/12/2021



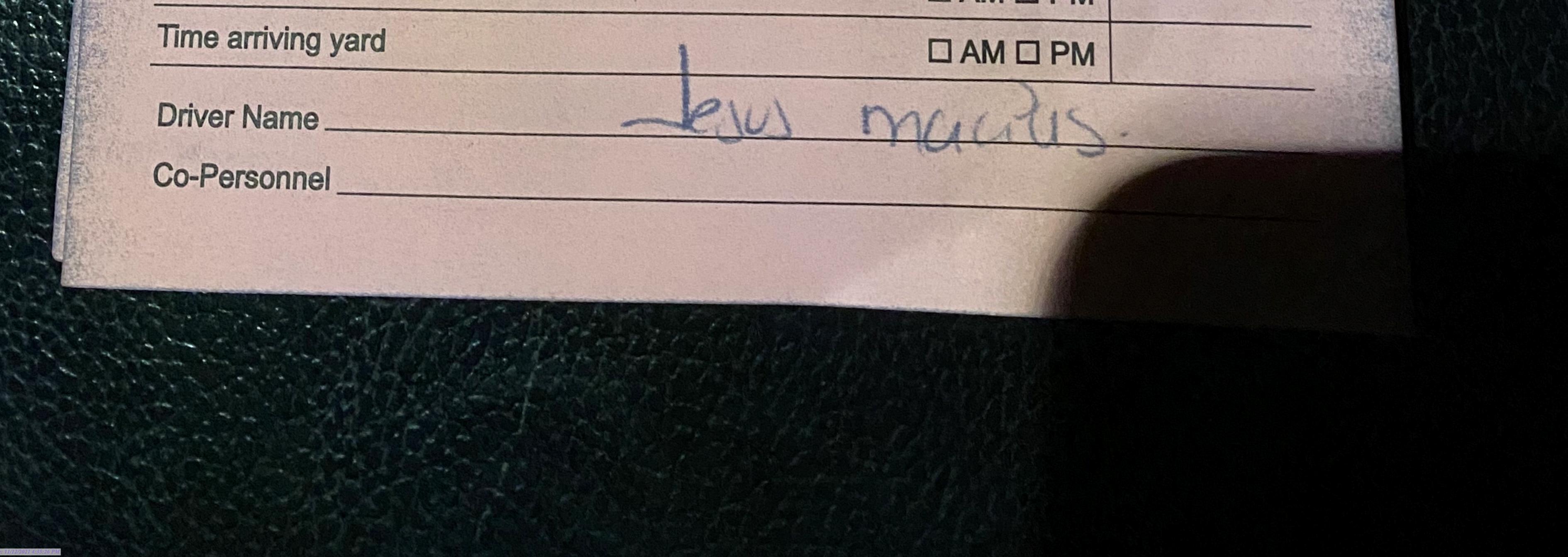
Top Gage		Bottom Gage	
Truck No. 443X	AM PM END TIME	AM EM	TOTAL HOURS
START TIME:		Barrels	
Brine water		Barrels	
Produced water	1	5 Barrels	
Other		Barrels	
		Barrels	
Job Description			

ChitRinkenT disposal	10	
Time leaving yard		
Time arriving location		
Time leaving location		
Time arriving disposal/water st.		
Time leaving disposal/water st.		



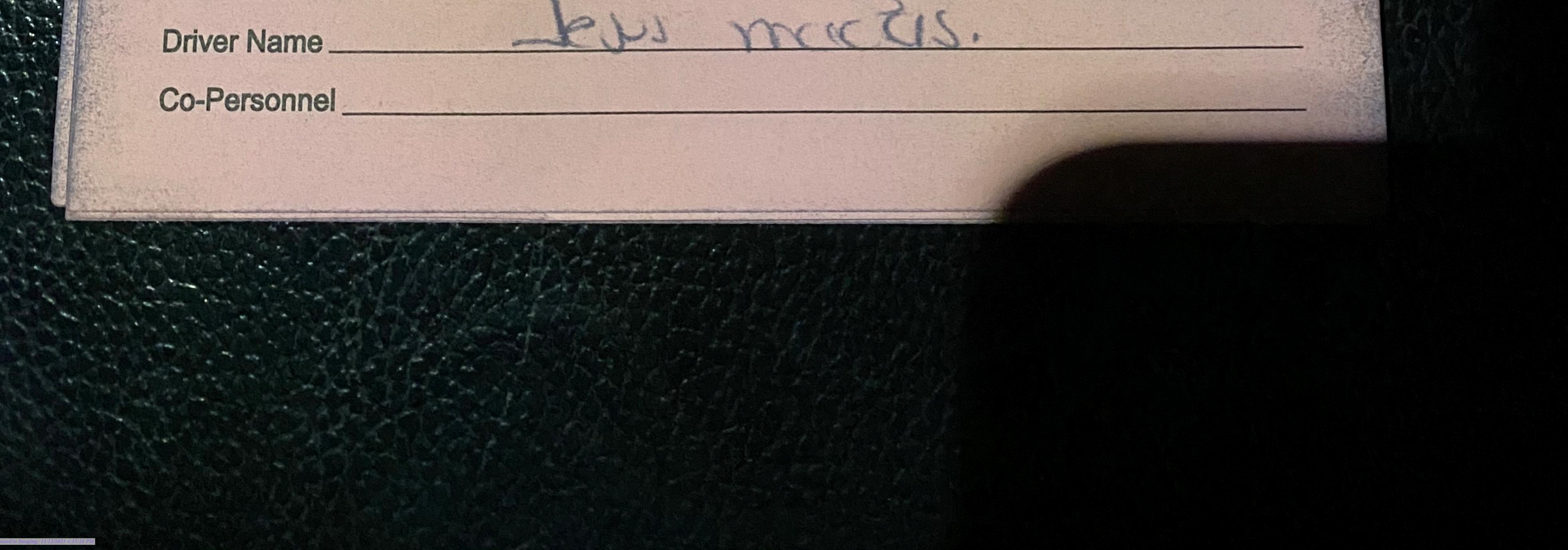


Disposal/Ticket #	
Water Station	_Ticket #
Top Gage	Bottom Gage
Truck No. CKK12	
START TIME 12:30 AM END TIME	AM TOTAL PM HOURS
Fresh water	Barrels
Brine water	Barrels
Produced water 90	Barrels
Other	Barrels
	Barrels
Job Description	
whiching on Locator	Larled
Placs of in	wher on 100 burnen
Her Grab drive -	to have 1
drue Lack to	r vil.
ime leaving yard	
Time arriving location 12: 90	
ime leaving location 3: 30	
me arriving disposal/water st.	
me leaving disposal/water st.	

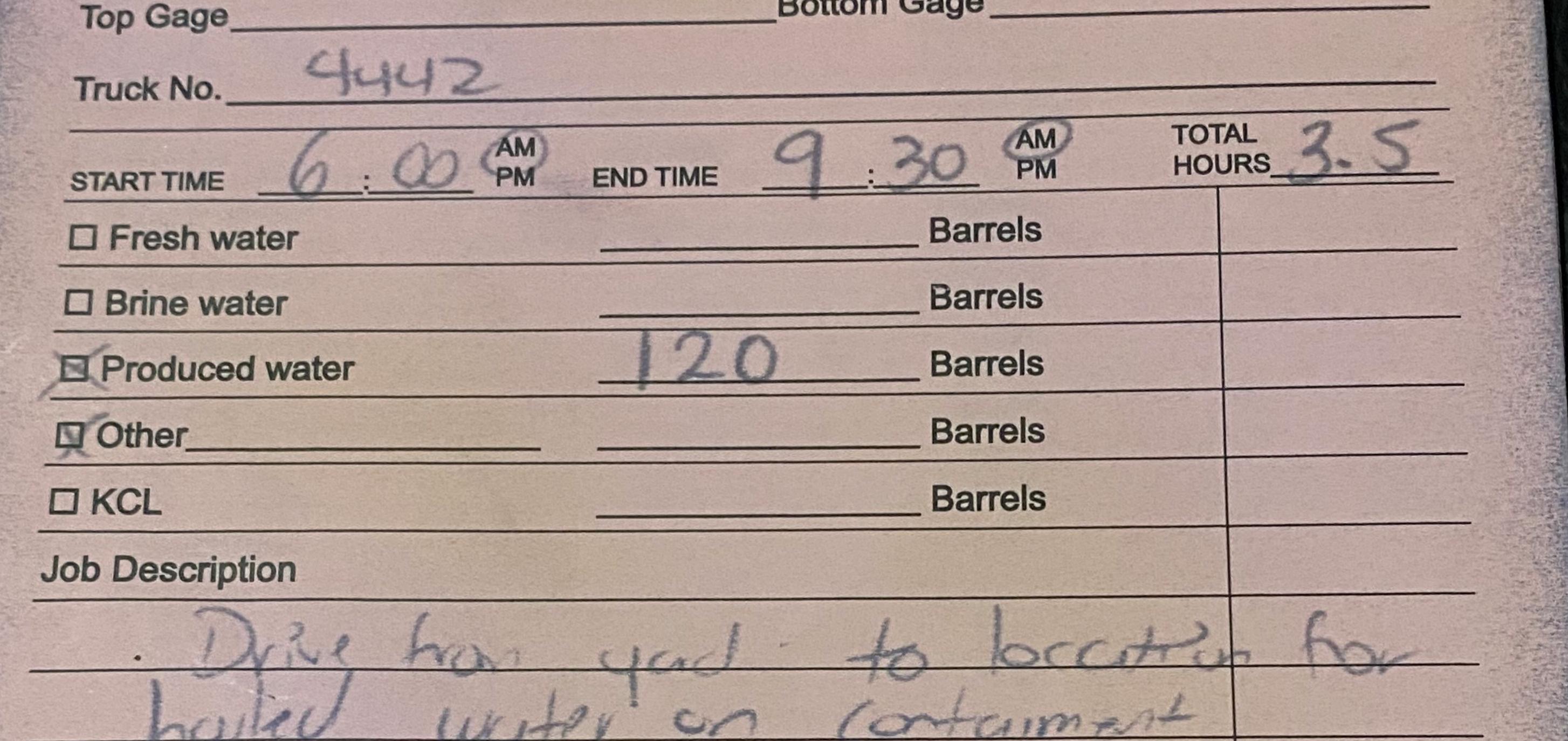




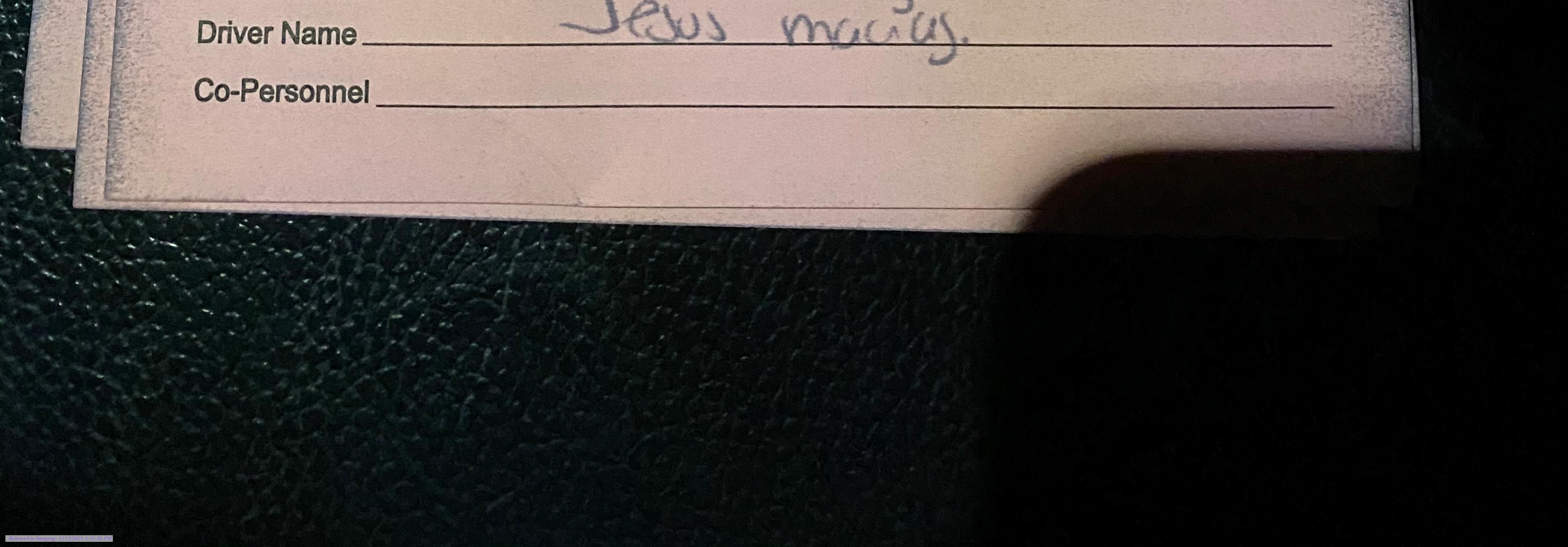
Time leaving yard	
Time arriving location	
Time leaving location	
Time arriving disposal/water st.	
Time leaving disposal/water st.	
Time arriving yard	

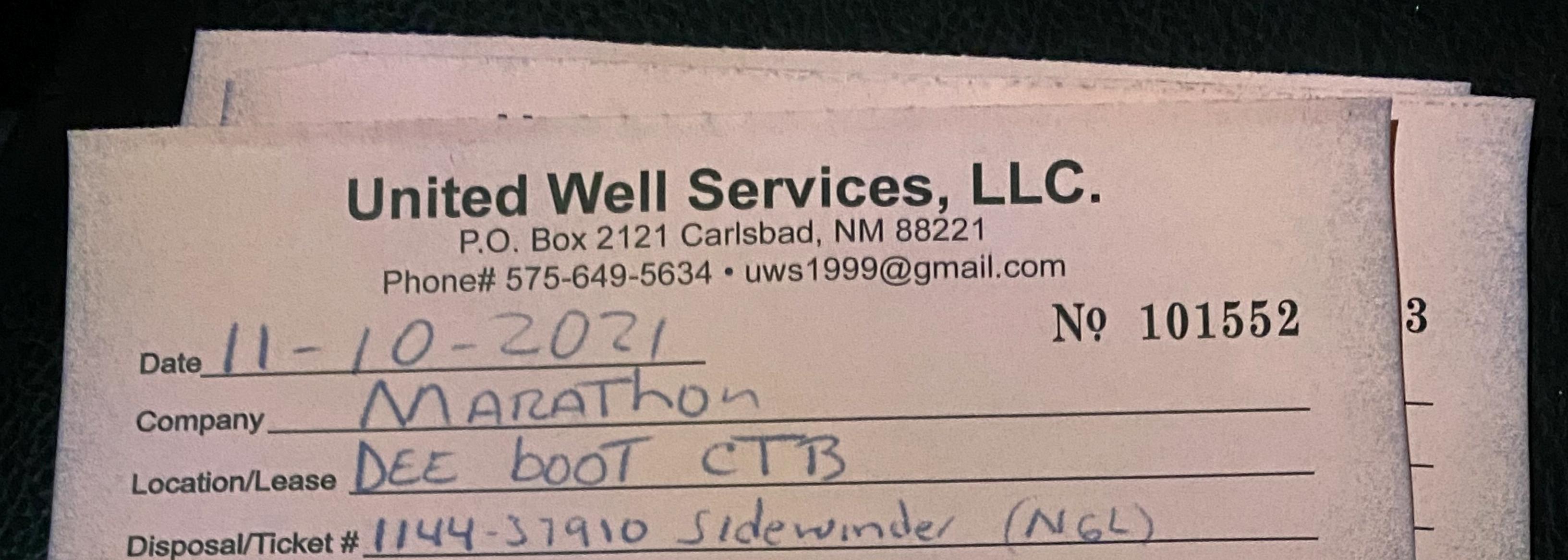


	A have to all of the second of
U	nited Well Services, LLC.
	P.O. Box 2121 Carisbad, Nill 0022 1 hone# 575-649-5634 • uws1999@gmail.com
11/10/00	Nº 101322
Date <u>Date</u> Company	murathon OFI Remain
Location/Lease	Dee Poot CTB
Disposal/Ticket #	Sidenieder Surs.
Water Station	Ticket # 1149-33409
	Rottom Gage

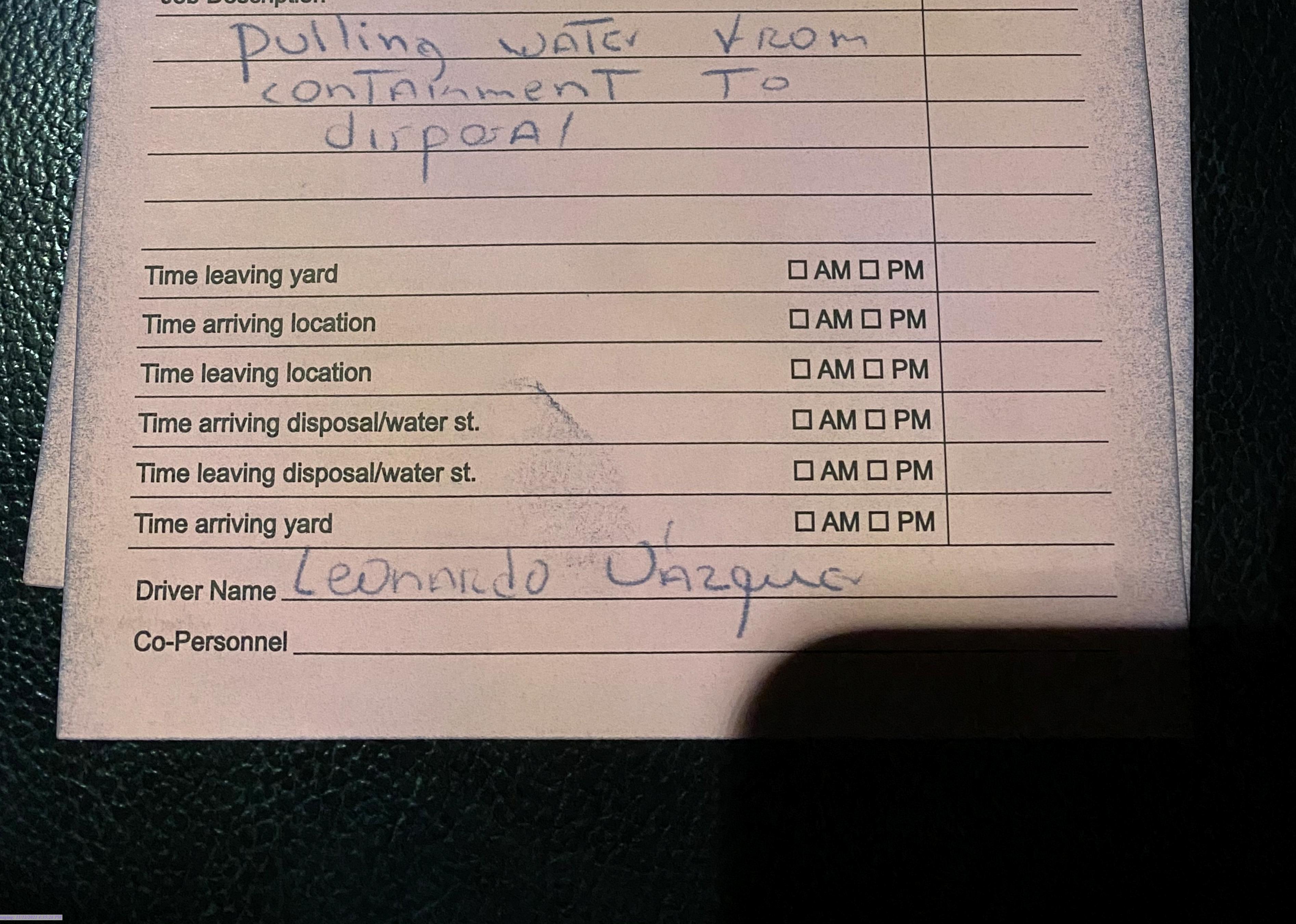


(Soull week) the	- Finish dive to
Che cont a	a gobill to kid.
Time leaving yard	
Time arriving location	
Time leaving location	
Time arriving disposal/water st.	
Time leaving disposal/water st.	
Time arriving yard	





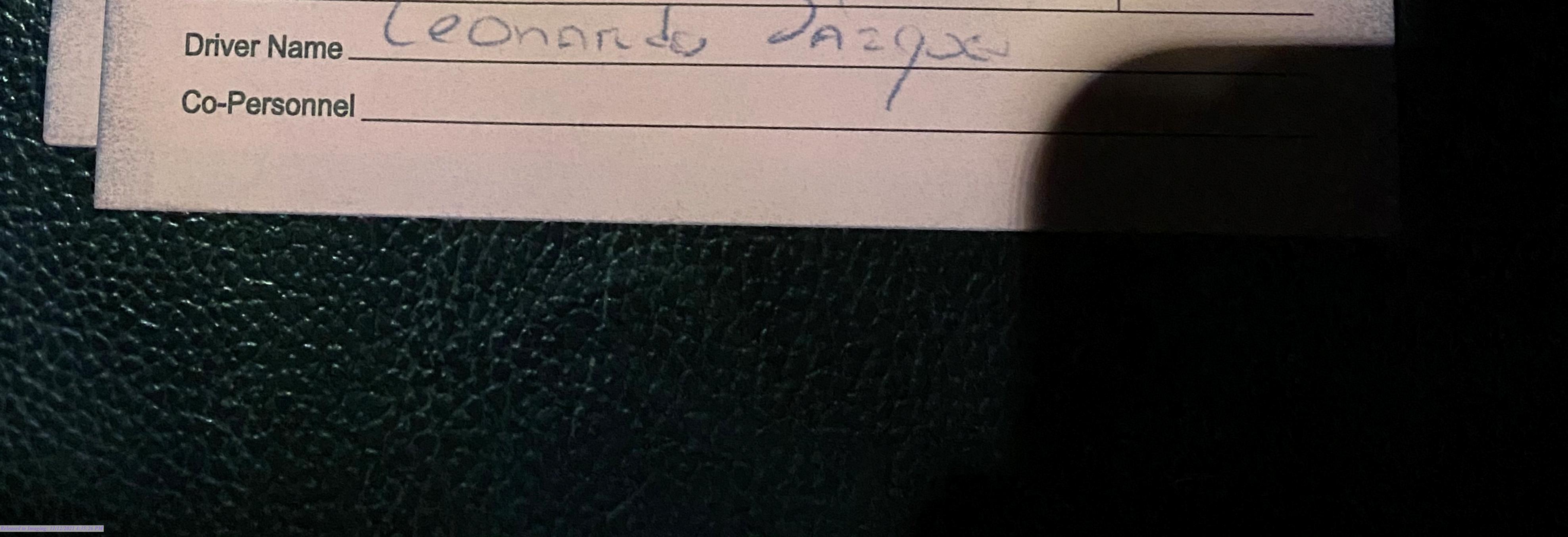
Water Station			Ticket #		
Top Gage			_Bottom G	Sage	
Truck No. 443					RC-2324194-1
START TIME :	AM PM	END TIME		AM PM	TOTAL HOURS
J Fresh water				Barrels	
3 Brine water				Barrels	
Produced water			20	Barrels	
] Other				Barrels	
IKCL				_ Barrels	
ob Description					

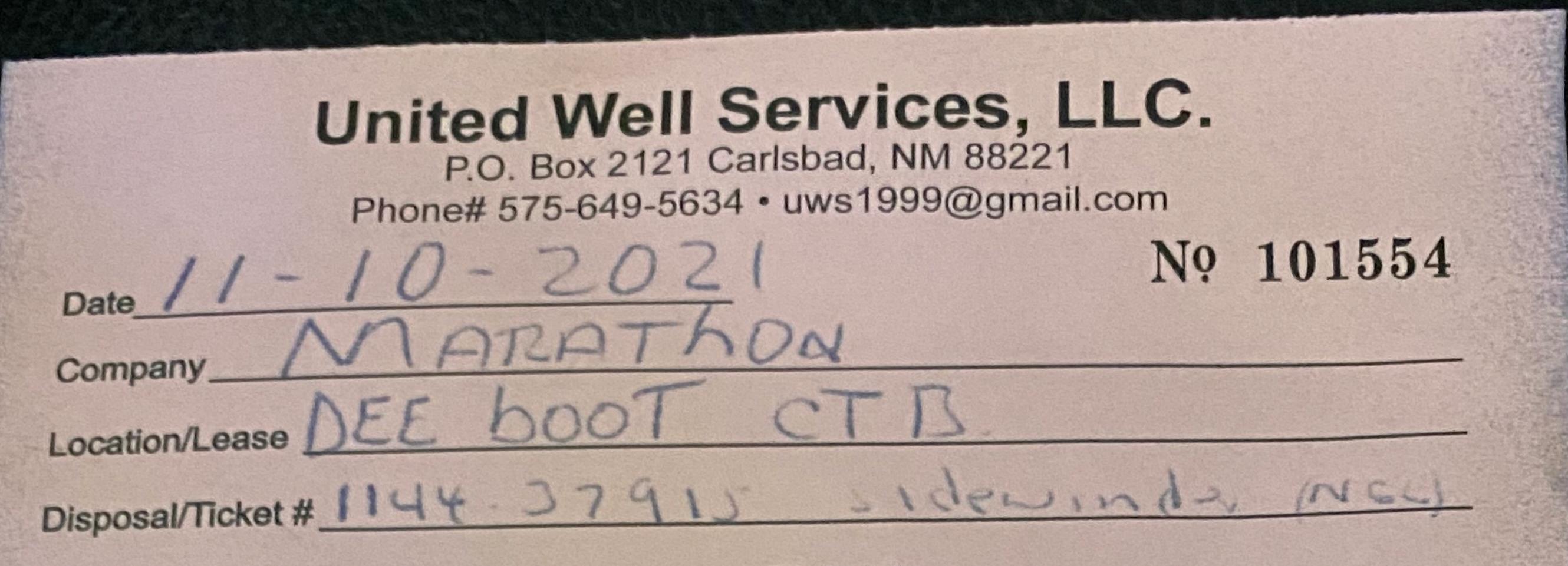


United Well Se P.O. Box 2121 Carls	end NM 88221	
P.O. Box 2121 Cans Phone# 575-649-5634 • 1	uws1999@gmail.com	
Date 11-10-2021	N9	101553
Company MARATHO-		
Location/Lease DEE BOOT	CIB	
Disposal/Ticket # 1144 37912	Jideninda	(NGL)
	Ficket #	

Top Gage		Bottom Gage	
Truck No. 4435			REC 232484-
START TIME :	AM PM END TIME	AM PM	TOTAL HOURS
Fresh water		Barrels	
Brine water		Barrels	
DProduced water		120 <sub>Barrels</sub>	
Other		Barrels	
		Barrels	
Job Description			
Dulling	WATER	4 ROm	
		+	

CISPOSAI	
Time leaving yard	
Time arriving location	
Time leaving location	
Time arriving disposal/water st.	
Time leaving disposal/water st.	
Time arriving yard	





Ticket #

Water Station	Ticket #
Top Gage	Bottom Gage
Truck No. 4435.	REC 232484
START TIME AM PM	AM TOTAL   END TIME : PM HOURS
Fresh water	Barrels
Brine water	Barrels
D Produced water	<u>    120</u> Barrels
O Other	Barrels
	Barrels
Job Description	
Dullina	WATER KROW

<u>containdent</u>	to Usposal		
Time leaving yard			
Time arriving location			
Time leaving location			
Time arriving disposal/water st.			
Time leaving disposal/water st.			
Time arriving yard			

LAMUPM Driver Name (Comando Upzque Co-Personnel

District I 1625 N. French Dr., Hobbs, NM 88240 Phone:(575) 393-6161 Fax:(575) 393-0720 District II

811 S. First St., Artesia, NM 88210 Phone:(575) 748-1283 Fax:(575) 748-9720

District III

1000 Rio Brazos Rd., Aztec, NM 87410 Phone:(505) 334-6178 Fax:(505) 334-6170

District IV

1220 S. St Francis Dr., Santa Fe, NM 87505 Phone: (505) 476-3470 Fax: (505) 476-3462

## **State of New Mexico Energy, Minerals and Natural Resources Oil Conservation Division** 1220 S. St Francis Dr. Santa Fe, NM 87505

CONDITIONS

Operator:	OGRID:
MARATHON OIL PERMIAN LLC	372098
990 Town & Country Blvd.	Action Number:
Houston, TX 77024	61287
	Action Type:
	[C-141] Release Corrective Action (C-141)

#### CONDITIONS

Created By	Condition	Condition Date
rmarcus	None	11/12/2021

CONDITIONS

Page 10 of 10

Action 61287