By Nelson Velez at 7:50 am, Dec 29, 2021

First Quarter 2021 Groundwater Monitoring and Activities Summary Report

Burton Flats Booster Station Eddy County, New Mexico

#2R799

Prepared for:



370 17th St., Suite 2500 Denver, CO 802 Review of Second Quarter 2021 Groundwater Monitoring and Activities Summary Report: Content satisfactory

- 1. Follow recommendations stated within 2Q 2021 Groundwater Monitoring and Activities Summary Report.
- a. Continue quarterly groundwater monitoring and sampling at the monitoring locations illustrated on Figure 2
- b. Continue monitoring and evaluation of the passive LNAPL skimmer and recovery system
- c. Continue quarterly EFR event(s) at monitoring wells MW-1 and MW-4 during the third quarter 2021

Prepared by:



6855 W. 119th Ave. Broomfield, Colorado 80020

April 22, 2021





Table of Contents

1.	Intro	oduction1
2.	Site	Location and Background1
3.	Gro	undwater Monitoring1
	3.1	Groundwater and LNAPL Elevation Monitoring2
	3.2	Groundwater Quality Monitoring
	3.3	Data Quality Assurance / Quality Control
4.	Rem	ediation Activities4
5.	Con	clusions4
6.	Reco	ommendations5
Та	ibles 1 2	
Fi	gures 1 2 3 4	Site Map with Monitoring Well Locations Groundwater Elevation Map – March 24, 2021
Αŗ	pendio A E	Historical Analytical Results – BTEX and Chloride Concentrations in Groundwater



1. Introduction

This report summarizes groundwater monitoring and remediation activities conducted during the first quarter 2021 at the Burton Flats Booster Station (Site) in Eddy County, New Mexico (Figure 1). Tasman Geosciences (Tasman) performed these activities on behalf of DCP Midstream, LP (DCP). Field activities were conducted with the purpose of monitoring groundwater flow and quality conditions and assessing the presence of light non-aqueous phase liquid (LNAPL) hydrocarbons in the Site subsurface. Current Site conditions were evaluated from field data and laboratory analytical results collected on March 24, 2021.

2. Site Location and Background

The Site is located in the Fourth and Fifth Lots of Section 1, Township 21 South, Range 27 East (approximate coordinates 32.5195 degrees north and 104.1507 degrees west). It is approximately 3.4 miles northwest of the intersection of US Highway 62 and County Road 243. The area is sparsely populated, and land use is primarily associated with livestock grazing and oil and gas production and gathering.

Based on information included in historical Site investigation reports, a release of approximately 10 barrels (bbl) of oil and produced water occurred on October 5, 2009, of which approximately 8 bbls were recovered from within the tank secondary containment area. The C-141 report was submitted on October 12, 2009, and Site investigation and soil sampling within the release area occurred during the third quarter of 2009 and early fourth quarter of 2010 (BH-1 through BH-5). Elevated levels of petroleum hydrocarbons within the soil were encountered at depths of 20-feet below ground surface (bgs). Groundwater was encountered between 16-feet and 20-feet bgs during Site characterization activities. Subsequent to soil investigation efforts, four groundwater monitoring wells were installed around and down-gradient from the release area during the fourth quarter of 2011 (MW-1 through MW-4). Elevated petroleum hydrocarbon concentrations in soil were observed during well installation. Consequently, two additional soil borings were completed to a depth of 20 feet bgs in the suspected source area (SB 11-1 and SB 11-2). Monitoring well locations are shown in Figure 2.

Boring logs for the Site monitoring wells indicate that the subsurface geology contains unconsolidated fine-grained sand, silt, and clay sediments. This general characteristic has been utilized in evaluating the historical and current LNAPL behavior. Ongoing monitoring and sampling of the four (4) Site monitoring wells listed above has been conducted on a quarterly basis following installation.

3. Groundwater Monitoring

This section describes the field and laboratory activities performed during the first quarter 2021 groundwater monitoring event. Quarterly monitoring activities were conducted on March 24, 2021, which included Site-wide groundwater gauging, LNAPL measurements, and groundwater sampling. Figure 2 illustrates the groundwater monitoring network (MW-1 through MW-4) utilized to perform these activities at the Site.



3.1 Groundwater and LNAPL Elevation Monitoring

Groundwater and LNAPL levels are measured in order to evaluate hydraulic characteristics and provide information regarding seasonal fluctuations of groundwater and LNAPL elevations at the Site. During the first quarter 2021, groundwater levels were measured at four (4) Site monitoring well locations (MW-1 through MW-4).

Groundwater levels were measured on the north side of the well casing to the nearest 0.01-foot using an oil-water interface probe (IP). Groundwater level data was subsequently converted to elevation (feet above mean sea level [AMSL]). Measured groundwater levels, LNAPL measurements, and calculated groundwater elevations are presented in Table 1.

A first quarter 2021 groundwater elevation contour map, included as Figure 3, indicates that the groundwater gradient at the Site trends to the west-northwest which is consistent with the previous three quarterly monitoring events, and with historical trends prior to second quarter 2016 at the Site. Although this is inconsistent with the trends between second quarter 2016 to first quarter 2019. It is our opinion that an unchecked QA/QC error was made during the data entry in the second quarter 2016 and was not fixed during subsequent reports, leading to an irregular hydraulic gradient direction at the Site. The corrected groundwater elevation ranges, average elevation change from the previous monitoring event, and the calculated hydraulic gradient at the Site are summarized in the table below.

Summary of Measured Hydraulic Parameters

	First Quarter 2021 (3/24/2021)
Maximum Elevation (Well ID)	3,177.42 ft (MW-3)
Minimum Elevation (Well ID)	3,177.13 ft (MW-1)
Average Change from Previous Monitoring Event	0.05 ft
Hydraulic Gradient / (Well IDs)	0.002 ft/ft (MW-3 to MW-1)

LNAPL was observed at MW-4 (0.23 ft) during the first quarter 2021, which is a decrease since the last measurable groundwater event in the fourth quarter 2020 (0.25 ft). Historically, the presence of LNAPL at this location has fluctuated since 2015.

3.2 Groundwater Quality Monitoring

Subsequent to recording groundwater level measurements at each monitoring well, groundwater samples were collected from three (3) of the four (4) locations (MW-1 through MW-3). A minimum of three well casing volumes of groundwater were purged from each monitoring well prior to collection of groundwater samples. Due to the presence of LNAPL observed at MW-4, no groundwater sample was collected at this location.



Groundwater samples were collected using disposable polyethylene bailers, placed in clean laboratory supplied containers, packed in an ice-filled cooler and maintained at approximately four (4) degrees Celsius (°C) for transportation to the laboratory. Groundwater samples were then shipped under chain-of-custody procedures to Pace Analytical laboratory in Mount Juliet, Tennessee (Pace).

Water quality samples were submitted for analysis of benzene, toluene, ethylbenzene, and total xylenes (BTEX) by United States Environmental Protection Agency (USEPA) Method 8260B and chloride by USEPA Method 9056A.

Table 2 summarizes BTEX and chloride concentrations in groundwater samples collected during the reporting period. Historical laboratory analytical results up to and including the March 2021 event are provided in Appendix A and the laboratory analytical report for the first quarter 2021 event is included in Appendix B. The laboratory analytical results are also displayed on Figure 4.

First quarter 2021 field observations and analytical results for samples collected from MW-1 through MW-3 indicate the following:

- Benzene was detected in exceedance of the updated NMWQCC groundwater standard of 0.005 mg/L (effective 7/1/2020) in MW-1 (0.0386 mg/L, and 0.0323 mg/L [Duplicate]). Benzene was not detected above the NMWQCC groundwater standard or reported detection limit at MW-2 (0.000195 J mg/L) and MW-3 (0.000352 J mg/L).
- Toluene was not detected above the NMWQCC groundwater standard of 1.00 mg/L in any of the sampled Site monitoring wells.
- Ethylbenzene was not detected above the NMWQCC groundwater standard of 0.70 mg/L in any of the sampled Site monitoring wells.
- Total xylenes were not detected above the NMWQCC groundwater standard of 0.62 mg/L in any
 of the analyzed Site monitoring wells.
- Chloride was detected in exceedance of the NMWQCC secondary maximum contaminant level (SMCL) guideline of 250 mg/L at all sampled monitoring well locations with concentrations ranging from 410 mg/L at MW-3 to 1,860 mg/L at MW-2.

3.3 Data Quality Assurance / Quality Control

A trip blank and field duplicate sample (MW-1) was collected during the sampling event. The data were reviewed for compliance with the analytical method and the associated quality assurance/quality control (QA/QC) procedures. All samples were analyzed using the correct analytical methods and within the correct holding times. Chain of custody forms were in order and properly executed indicating that samples were received with no headspace. All data were reported using the correct method number and reporting units. QA/QC items of note for the first quarter 2021 include the following:

The trip blank was fully in control, having no detection of target analytes.



- The parent sample collected from MW-1 and the associated duplicate sample exhibited Benzene concentrations of 0.0386 mg/L and 0.0323 mg/L, respectively, yielding a relative percent difference (RPD) of 17.77 percent (%) which is within the target range of 20%.
- Subsequent to collection of the first quarter 2021 groundwater samples, the sample transport
 coolers were properly packaged with ice and shipped to Pace laboratory in Mount Juliet,
 Tennessee with priority overnight shipping. All coolers were received within laboratory
 temperature specifications as well as Chain of Custody (COC) forms properly executed.

Based on the data review, the QA/QC assessment indicates that overall data precision and accuracy are within acceptable limits.

4. Remediation Activities

Remediation activities conducted during the first quarter 2021 reporting period include vacuum enhanced fluid recovery (EFR) activities. EFR events were initiated in December 2014 and began on a routine frequency at monitoring wells MW-1 and MW-4. EFR events are scheduled to continue, pending observation of the effectiveness of the effort in addressing persistent free phase and dissolved phase petroleum hydrocarbons on-Site.

One first quarter 2021 EFR event was conducted at the site on March 24, 2021, which included application of high vacuum (utilizing a vacuum truck) at MW-1 and MW-4 through flexible hosing inserted into each well. The stingers were placed slightly below the current groundwater level to facilitate removal of groundwater, LNAPL, and vapors from the subsurface. Approximately 30 bbls (1260 gallons) of fluid was recovered during the first quarter 2021 EFR event.

A passive LNAPL skimmer was installed in MW-4 in an effort to collect and dispose of free-phase liquids in between groundwater sampling and EFR events. Between the fourth quarter 2020 and first quarter 2021 sampling and EFR events, the skimmer collected approximately 0.20 gallons of product. The passive LNAPL skimmer was reinstalled after the first quarter 2021 EFR event.

5. Conclusions

Evaluation of the first quarter 2021 monitoring data and historical information provides the following general observations:

- Groundwater elevations at the Site indicated an overall increase compared to the levels that were observed during the fourth quarter 2020.
- LNAPL was observed at monitoring well MW-4 during the first quarter 2021. The presence of LNAPL at this location has historically fluctuated since 2015.
- BTEX concentrations were detected in exceedance of NMWQCC maximum allowable concentration standards in MW-1 (0.0386 mg/L, and 0.0323 mg/L [Duplicate]).
- Chloride concentrations were above the NMWQCC SMCL guideline at all sampled Site monitoring wells.



6. Recommendations

Based on evaluation of first quarter 2021 and historical Site monitoring results, recommendations for future activities include:

- Continue quarterly groundwater monitoring and sampling at the monitoring locations illustrated on Figure 2.
- Continue monitoring and evaluation of the passive LNAPL skimmer and recovery system.
- Continue quarterly EFR event(s) at monitoring wells MW-1 and MW-4 during the second quarter 2021.

Tables

TABLE 1 FIRST QUARTER 2021 SUMMARY OF GROUNDWATER ELEVATION DATA BURTON FLATS BOOSTER STATION EDDY COUNTY, NEW MEXICO

Location	Date	Depth to Groundwater (feet)	Depth to Product (feet)	Free Phase Hydrocarbon Thickness (LNAPL) (feet)	Total Depth (feet)	TOC Elevation (feet amsl) (2)	Groundwater Elevation (*) (feet amsl)	Change in Groundwater Elevation Since Previous Event ¹ (feet)
MW-1	6/19/2020	20.18			NM	3197.65	3177.47	-0.45
MW-1	9/15/2020	20.51			NM	3197.65	3177.14	-0.33
MW-1	12/11/2020	20.55			NM	3197.65	3177.10	-0.04
MW-1	3/24/2021	20.52			NM	3197.65	3177.13	0.03
	ı			1				
MW-2	6/19/2020	22.49			NM	3200.00	3177.51	-0.40
MW-2	9/15/2020	22.84			NM	3200.00	3177.16	-0.35
MW-2	12/11/2020	22.80			NM	3200.00	3177.20	0.04
MW-2	3/24/2021	22.75			NM	3200.00	3177.25	0.05
MW-3	6/19/2020	22.98			NM	3200.84	3177.86	-0.28
MW-3	9/15/2020	23.38			NM	3200.84	3177.46	-0.40
MW-3	12/11/2020	23.45			NM	3200.84	3177.39	-0.07
MW-3	3/24/2021	23.42			NM	3200.84	3177.42	0.03
MW-4	6/19/2020	NM	23.20	NC	NM	3200.98	NC	NC
MW-4	9/15/2020	NM	24.65	NC	NM	3200.98	NC	NC
MW-4	12/11/2020	24.85	24.60	0.25	NM	3200.98	3176.33	NC
MW-4	3/24/2021	24.73	24.50	0.23	NM	3200.98	3176.43	0.10
N				Average	change in groun	dwater elevation (12	/11/20 to 3/24/21)	0.05

Notes:

2- The TOC elevation for MW-1 through MW-4 have been calculated based on a relative elevation re-survey conducted on 8/7/2019.

amsl = feet above mean sea level

TOC = top of casing

LNAPL - Light non-aqueous phase liquid

Groundwater elevation = (TOC Elevation - Measured Depth to Water)

*Groundwater elevation was corrected for product thickness using the following calculation, when applicable:

Groundwater elevation = (TOC Elevation - Measured Depth to Water) + (LNAPL Thickness in Well * LNAPL Relative Density) LNAPL relative density was calculated to be approximately 0.792 grams per cubic centimeter (g/cm³)

NM = Not measured.

NC= Not calculated.

¹⁻ Changes in groundwater elevation calculated by subtracting the measurement collected during the previous monitoring event from the measurement collected during the most recent monitoring event.

TABLE 2 FIRST QUARTER 2021 SUMMARY OF BTEX AND CHLORIDE CONCENTRATIONS IN GROUNDWATER BURTON FLATS BOOSTER STATION EDDY COUNTY, NEW MEXICO

Location Identification	Sample Date	Benzene (mg/l)	Toluene (mg/l)	Ethylbenzene (mg/l)	Total Xylenes (mg/l)	Chlorides (mg/l)	Comments
NMWQCC Groundwater Standards (mg/L)		0.005	1.00	0.70	0.62	250	
MW-1	3/24/2021	0.0386	< 0.00100	0.0224	0.00599	786	Duplicate Sample Collected
MW-1 (Duplicate)	3/24/2021	0.0323	< 0.00100	0.0188	0.00456	781	
MW-2	3/24/2021	0.000195 J	< 0.00100	< 0.00100	< 0.00300	1,860	
MW-3	3/24/2021	0.000352 J	0.000345 J	< 0.00100	< 0.00300	410	
MW-4	3/24/2021	LNAPL					LNAPL
Trip Blank	3/24/2021	< 0.00100	< 0.00100	< 0.00100	< 0.00300	NA	

Notes:

Bold red values indicate an exceedance of the associated NMWQCC standard (Effective 7/1/2020) or, for chlorides, the secondary maximum contaminant level (SMC which has been established as a guideline in the National Secondary Drinking Water Regulations.

NMWQCC = New Mexico Water Quality Control Commission

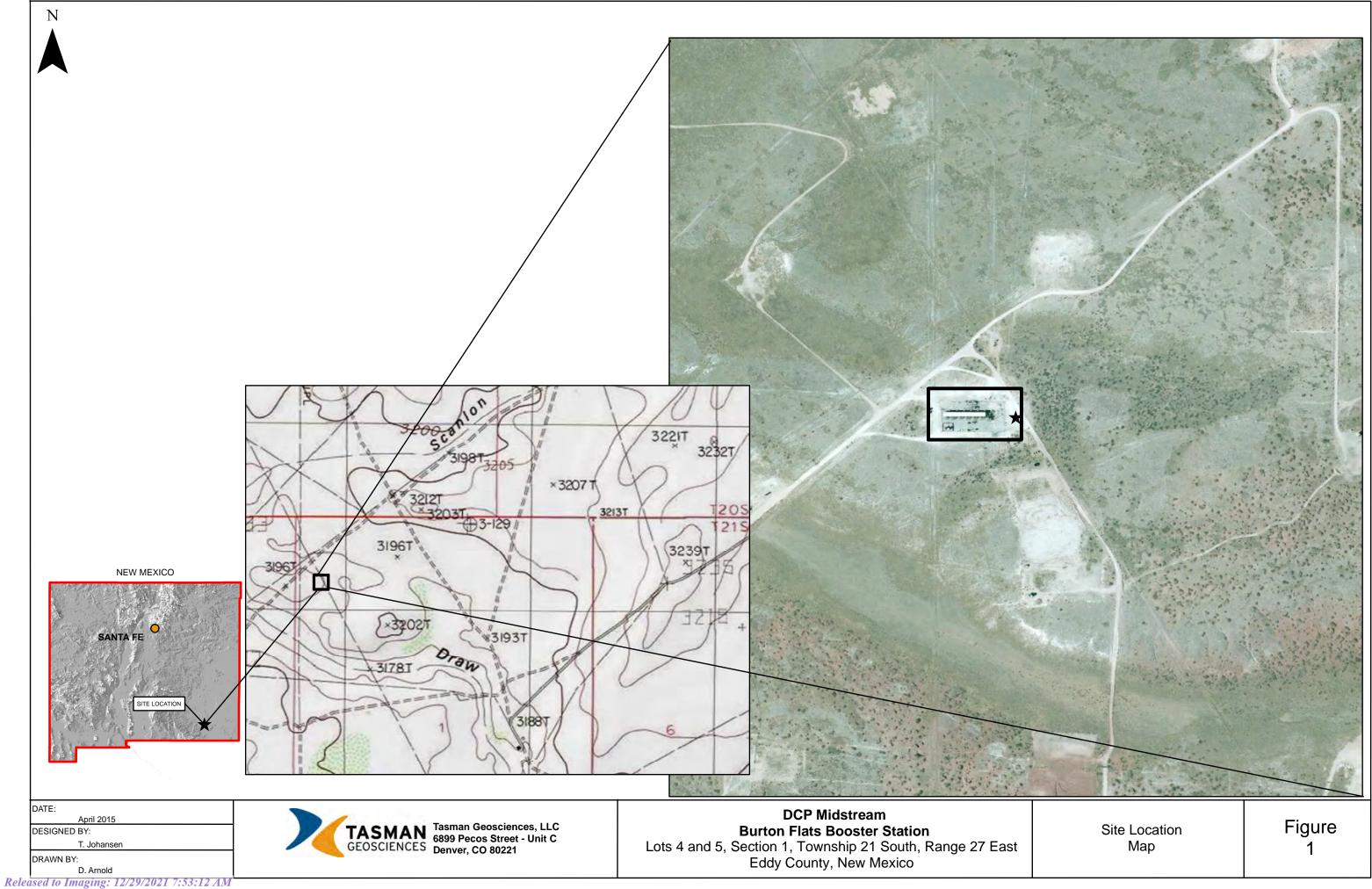
LNAPL = Light Non-Aqueous Phase Liquid

NA = Not Analyzed

J = The identification of the analyte is acceptable, the reported value is an estimate.

mg/L = milligrams per liter

Figures





DATE:

December 2019

DESIGNED BY:

B. Humphrey

DRAWN BY:



TASMAN
GEOSCIENCES
Tasman Geosciences, Inc.
6855 W. 119th Ave
Broomfield, CO 80020

DCP Midstream
Burton Flats Booster Station
Third Quarter 2020 Groundwater Monitoring

Summary Report

Site Map with Monitoring Well Locations

Figure 2



DATE:
April 2021

DESIGNED BY:
B. Humphrey

DRAWN BY:
J. Clonts

Released to Imaging: 12/29/2021 7:53:12 AM




TASMAN
GEOSCIENCES
Tasman Geosciences, Inc.
6855 W. 119th Ave
Broomfield, CO 80020

DCP Midstream Burton Flats Booster Station

First Quarter 2021 Groundwater Monitoring Summary Report

Groundwater Elevation Contour Map (Macrh 24, 2021) Figure 3



DESIGNED BY:
B. Humphrey

DRAWN BY:
J. Clonts

Released to Imaging: 12/29/2021 7:53:12 AM



TASMAN
GEOSCIENCES
Tasman Geosciences, Inc.
6855 W. 119th Ave
Broomfield, CO 80020

Burton Flats Booster Station
First Quarter 2021 Groundwater Monitoring
Summary Report

Analytical Results Map (March 24, 2021)

Figure 4

Appendix A

Historical Analytical Results

Location Identification	Sample Date	Benzene (mg/l)	Toluene (mg/l)	Ethylbenzene (mg/l)	Total Xylenes (mg/l)	Chlorides (mg/l)	Comments
NMWQCC Groundwater						, 3 /	
Standards (mg/L)		0.005	1.00	0.70	0.62	250	
MW-1	12/14/2011	0.140	0.0034	0.200	0.111	665	Duplicate sample collected
MW-1	4/26/2012	0.153	< 0.001	0.229	0.0073	584	•
MW-1	6/20/2012	0.0967	< 0.001	0.284	0.0474	651	Duplicate sample collected
MW-1	9/26/2012	0.0615	< 0.001	0.0803	0.0015	590	-
MW-1	12/5/2012	0.020	< 0.001	0.17	0.037	599	
MW-1	2/21/2013	0.0021	< 0.001	0.0058	< 0.003	668	Duplicate sample collected
MW-1	6/3/2013	0.0049	< 0.001	0.0048	< 0.001	703	Duplicate sample collected
MW-1	9/11/2013			LNAPL			
MW-1	12/3/2013			LNAPL			
MW-1	2/26/2014			LNAPL			
MW-1	6/2/2014			LNAPL			
MW-1	9/24/2014	Third	l Quarter 2014 S	ampling Suspende	ed - Regional Floo	oding	
MW-1	12/3/2014			LNAPL			
MW-1	2/27/2015			LNAPL			
MW-1	6/2/2015			LNAPL			
MW-1	8/31/2015			LNAPL			
MW-1	12/15/2015			LNAPL			
MW-1	3/21/2016	0.0450	< 0.0010	0.080	0.010	685	
MW-1	6/20/2016	0.082	< 0.0010	0.10	0.0072	700	
MW-1	9/26/2016	0.035	< 0.0050	0.033	< 0.015	705	
MW-1	12/19/2016	0.051	< 0.0010	0.040	0.0035	769	
MW-1	3/6/2017	0.044	< 0.0010	0.025	0.0012	733	Duplicate sample collected
MW-1 (Duplicate)	3/6/2017	0.054	< 0.0010	0.035	0.0014	740	•
MW-1	6/19/2017	0.043	< 0.0010	0.020	< 0.0010	671	
MW-1	9/27/2017	0.00867	< 0.0010	0.00359	< 0.0030	649	Duplicate Sample Collected
MW-1 (Duplicate)	9/27/2017	0.00958	< 0.0010	0.00389	< 0.0030	608	•
MW-1	12/18/2017	0.0204	< 0.0010	0.00522	< 0.0030	679	Duplicate Sample Collected
MW-1 (Duplicate)	12/18/2017	0.0179	< 0.0010	0.00502	< 0.0030	778	•
MW-1	3/12/2018	0.0299	< 0.0010	0.0199	0.00114 J	764	Duplicate Sample Collected
MW-1 (Duplicate)	3/12/2018	0.0399	< 0.0010	0.0230	< 0.0030	770	-
MW-1	6/25/2018	0.0255	< 0.0010	0.0255	< 0.0030	623	Duplicate Sample Collected
MW-1 (Duplicate)	6/25/2018	0.0281	< 0.0010	0.0277	< 0.0030	632	-
MW-1	9/17/2018	0.0115	< 0.0010	0.0063	< 0.0030	668	Duplicate Sample Collected
MW-1 (Duplicate)	9/17/2018	0.0105	< 0.0010	0.0060	< 0.0030	641	-
MW-1	12/10/2018	0.000641 J	< 0.0010	0.00115	< 0.0030	1,180	Duplicate Sample Collected
MW-1 (Duplicate)	12/10/2018	0.000712 J	< 0.0010	0.00126	< 0.0030	1,230	
MW-1	3/21/2019	0.0018	< 0.0010	0.00159	< 0.0030	667	Duplicate Sample Collected
MW-1 (Duplicate)	3/21/2019	0.0026	< 0.0010	0.00144	< 0.0030	680	
MW-1	6/13/2019	0.0316	< 0.0010	0.0232	< 0.0030	774	Duplicate Sample Collected
MW-1 (Duplicate)	6/13/2019	0.0294	< 0.0010	0.0216	< 0.0030	768	
MW-1	9/17/2019	0.00456	< 0.0010	0.00219	< 0.0030	654	Duplicate Sample Collected
MW-1 (Duplicate)	9/17/2019	0.0059	< 0.0010	0.00272	< 0.0030	768	
MW-1	12/9/2019	0.00713	< 0.0010	0.00789	0.00161 J	681	Duplicate Sample Collected
MW-1 (Duplicate)	12/9/2019	0.00772	< 0.0010	0.00827	0.00166 J	684	
MW-1	6/19/2020	0.02780	< 0.0010	0.01900	0.00160 J	908	Duplicate Sample Collected
MW-1 (Duplicate)	6/19/2020	0.02770	< 0.0010	0.01870	0.00139 J	927	
MW-1	9/15/2020	0.03230	< 0.00100	0.01110	0.000948 J	771	Duplicate Sample Collected
MW-1 (Duplicate)	9/15/2020	0.03370	< 0.00100	0.01260	0.00111 J	751	-
MW-1	12/11/2020	0.0439	< 0.00100	0.0247	0.00770	743	Duplicate Sample Collected
MW-1 (Duplicate)	12/11/2020	0.0445	< 0.00100	0.0248	0.00769	734	-

Location Identification	Sample Date	Benzene (mg/l)	Toluene (mg/l)	Ethylbenzene (mg/l)	Total Xylenes (mg/l)	Chlorides (mg/l)	Comments
NMWQCC Groundwater		0.005	1.00	0.70	0.62	250	
Standards (mg/L)		0.005	1.00	0.70	0.62	250	
MW-1	3/24/2021	0.0386	< 0.00100	0.0224	0.00599	786	Duplicate Sample Collected
MW-1 (Duplicate)	3/24/2021	0.0323	< 0.00100	0.0188	0.00456	781	•
MW-2	12/14/2011	< 0.001	< 0.001	< 0.001	< 0.003	1,170	
MW-2	4/26/2012	<0.001	< 0.001	<0.001	<0.003	1,040	
MW-2	6/20/2012	<0.001	< 0.001	<0.001	<0.003	1,150	
MW-2	9/26/2012	<0.001	<0.001	<0.001	<0.003	1,130	
MW-2	12/5/2012	<0.001	< 0.001	<0.001	<0.003	1,120	Duplicate sample collected
MW-2	2/21/2013	<0.001	<0.001	<0.001	<0.003	1,120	Duplicate sample confected
MW-2 MW-2	6/3/2013	<0.001	<0.001	<0.001	<0.003	1,250	
							Deall's terroral and best 1
MW-2	9/11/2013	< 0.001	<0.001	<0.001	<0.001	1,410	Duplicate sample collected
MW-2	12/3/2013	< 0.001	<0.001	<0.001	<0.001	1,120	Duplicate sample collected
MW-2	2/26/2014	<0.001	<0.001	<0.001	<0.001	1,220	Duplicate sample collected
MW-2 (Duplicate)	2/26/2014	<0.001	< 0.001	< 0.001	<0.001	1,270	
MW-2	6/2/2014	< 0.001	< 0.001	< 0.001	<0.001	1,270	Duplicate sample collected
MW-2 (Duplicate)	6/2/2014	< 0.001	< 0.001	<0.001	<0.001	1,290	
MW-2	9/24/2014			Sampling Suspende		,	
MW-2	12/3/2014	< 0.001	< 0.001	< 0.001	< 0.001	1,300	Duplicate sample collected
MW-2 (Duplicate)	12/3/2014	< 0.001	< 0.001	< 0.001	< 0.001	1,410	
MW-2	2/27/2015	< 0.001	< 0.001	< 0.001	< 0.003	1,440	Duplicate sample collected
MW-2 (Duplicate)	2/27/2015	< 0.001	< 0.001	< 0.001	< 0.003	1,440	
MW-2	6/2/2015	< 0.001	< 0.001	< 0.001	< 0.003	1,650	Duplicate sample collected
MW-2 (Duplicate)	6/2/2015	< 0.001	< 0.001	< 0.001	< 0.003	1,810	
MW-2	8/31/2015	< 0.001	< 0.001	< 0.001	< 0.003	1,420	Duplicate sample collected
MW-2 (Duplicate)	8/31/2015	< 0.001	< 0.001	< 0.001	< 0.003	1,440	
MW-2	12/15/2015	< 0.001	< 0.001	< 0.001	< 0.003	1,350	Duplicate sample collected
MW-2 (Duplicate)	12/15/2015	< 0.001	< 0.001	< 0.001	< 0.003	1,350	
MW-2	3/21/2016	< 0.0010	< 0.0010	< 0.0010	< 0.0030	1,300	
MW-2	6/20/2016	< 0.0010	< 0.0010	< 0.0010	< 0.0030	1,280	
MW-2	9/26/2016	< 0.0010	< 0.0010	< 0.0010	< 0.0030	1,310	
MW-2	12/19/2016	< 0.0010	< 0.0010	< 0.0010	< 0.0030	1,560	Duplicate sample collected
MW-2 (Duplicate)	12/19/2016	< 0.0010	< 0.0010	< 0.0010	< 0.0030	1,350	•
MW-2	3/6/2017	< 0.0010	< 0.0010	< 0.0010	< 0.0010	1,210	
MW-2	6/19/2017	< 0.0010	< 0.0010	< 0.0010	< 0.0010	1,480	
MW-2	9/27/2017	< 0.0010	< 0.0010	< 0.0010	< 0.0030	1,530	
MW-2	12/18/2017	< 0.0010	< 0.0010	< 0.0010	< 0.0030	1,300	
MW-2	3/12/2018	< 0.0010	< 0.0010	< 0.0010	< 0.0030	1,290	
MW-2	6/25/2018	< 0.0010	< 0.0010	< 0.0010	< 0.0030	1,490	
MW-2	9/17/2018	< 0.0010	< 0.0010	< 0.0010	< 0.0030	2,130	
MW-2	12/10/2018	< 0.0010	< 0.0010	< 0.0010	< 0.0030	3,780	
MW-2	3/21/2019	< 0.0010	< 0.0010	< 0.0010	< 0.0030	1,380	
MW-2	6/13/2019	< 0.0010	< 0.0010	< 0.0010	< 0.0030	1,860	
MW-2	9/17/2019	< 0.0010	< 0.0010	< 0.0010	< 0.0030	2,380	
MW-2	12/9/2019	< 0.0010	< 0.0010	< 0.0010	< 0.0030	1,870	
MW-2	6/19/2020	<0.0010	<0.0010	<0.0010	< 0.0030	2,220	
MW-2	9/15/2020	< 0.0010	< 0.0010	<0.0010	<0.0030	2,650	
MW-2	12/11/2020	<0.0010	< 0.0010	<0.0010	<0.00300	2,160	
MW-2	3/24/2021	0.00100 0.000195 J	< 0.00100	<0.00100	<0.00300	1,860	

Location Identification	Sample Date	Benzene (mg/l)	Toluene (mg/l)	Ethylbenzene (mg/l)	Total Xylenes (mg/l)	Chlorides (mg/l)	Comments
NMWQCC Groundwater		0.005	1.00	0.70	0.62	250	
Standards (mg/L)		0.005	1.00	0.70	0.02	250	
MW-3	12/14/2011	< 0.001	< 0.001	< 0.001	< 0.003	426	
MW-3	4/26/2012	< 0.001	< 0.001	< 0.001	< 0.003	406	Duplicate sample collected
MW-3	6/20/2012	< 0.001	< 0.001	< 0.001	< 0.003	435	-
MW-3	9/26/2012	< 0.001	< 0.001	0.00057	< 0.003	447	Duplicate sample collected
MW-3	12/5/2012	< 0.001	< 0.001	< 0.001	< 0.003	444	
MW-3	2/21/2013	< 0.001	< 0.001	< 0.001	< 0.003	503	
MW-3	6/12/2013	< 0.001	< 0.001	< 0.001	< 0.001	474	
MW-3	9/11/2013	< 0.001	< 0.001	< 0.001	< 0.001	589	
MW-3	12/3/2013	< 0.001	< 0.001	< 0.001	< 0.001	432	
MW-3	2/26/2014	< 0.001	< 0.001	< 0.001	< 0.001	484	
MW-3	6/2/2014	< 0.001	< 0.001	< 0.001	< 0.001	519	
MW-3	9/24/2014	Third	d Quarter 2014 S	ampling Suspende	ed - Regional Flo	oding	
MW-3	12/3/2014	< 0.001	< 0.001	< 0.001	< 0.001	294	
MW-3	2/27/2015	< 0.001	< 0.001	< 0.001	< 0.003	301	
MW-3	6/2/2015	< 0.001	< 0.001	< 0.001	< 0.003	384	
MW-3	8/31/2015	< 0.001	< 0.001	< 0.001	< 0.003	386	
MW-3	12/15/2015	< 0.001	< 0.001	< 0.001	< 0.003	568	
MW-3	3/21/2016	< 0.0010	< 0.0010	< 0.0010	< 0.0030	484	Duplicate sample collected
MW-3(Duplicate)	3/21/2016	< 0.0010	< 0.0010	< 0.0010	< 0.0030	526	
MW-3	6/20/2016	< 0.0010	< 0.0010	< 0.0010	< 0.0030	414	Duplicate sample collected
MW-3 (Duplicate)	6/20/2016	< 0.0010	< 0.0010	< 0.0010	< 0.0030	383	•
MW-3	9/26/2016	< 0.0010	< 0.0010	< 0.0010	< 0.0030	320	Duplicate sample collected
MW-3 (Duplicate)	9/26/2016	< 0.0010	< 0.0010	< 0.0010	< 0.0030	324	
MW-3	12/19/2016	< 0.0010	< 0.0010	< 0.0010	< 0.0030	285	
MW-3	3/6/2017	< 0.0010	< 0.0010	< 0.0010	< 0.0010	466	
MW-3	6/19/2017	< 0.0010	< 0.0010	< 0.0010	< 0.0010	247	
MW-3 (Duplicate)	6/19/2017	< 0.0010	< 0.0010	< 0.0010	< 0.0010	251	
MW-3	9/27/2017	< 0.0010	< 0.0010	< 0.0010	< 0.0030	269	
MW-3	12/18/2017	< 0.0010	< 0.0010	< 0.0010	< 0.0030	310	
MW-3	3/12/2018	< 0.0010	< 0.0010	< 0.0010	< 0.0030	253	
MW-3	6/25/2018	< 0.0010	< 0.0010	< 0.0010	< 0.0030	258	
MW-3	9/17/2018	< 0.0010	< 0.0010	< 0.0010	< 0.0030	277	
MW-3	12/10/2018	< 0.0010	< 0.0010	< 0.0010	< 0.0030	429	
MW-3	3/21/2019	< 0.0010	< 0.0010	< 0.0010	< 0.0030	309	
MW-3	6/13/2019	< 0.0010	< 0.0010	< 0.0010	< 0.0030	369	
MW-3	9/17/2019	0.00426	< 0.0010	< 0.0010	< 0.0030	333	
MW-3	12/9/2019	0.00216	< 0.0010	< 0.0010	< 0.0030	339	
MW-3	6/19/2020	0.000240 J	< 0.0010	< 0.0010	< 0.0030	372	
MW-3	9/15/2020	0.000102 J	< 0.0010	< 0.0010	< 0.0030	403	
MW-3	12/11/2020	< 0.00100	< 0.00100	< 0.00100	< 0.00300	420	
MW-3	3/24/2021	0.000352 J	0.000345 J	< 0.00100	< 0.00300	410	

Location Identification	Sample Date	Benzene (mg/l)	Toluene (mg/l)	Ethylbenzene (mg/l)	Total Xylenes (mg/l)	Chlorides (mg/l)	Comments					
NMWQCC Groundwater Standards (mg/L)		0.005	1.00	0.70	0.62	250						
MW-4	4/26/2012											
MW-4	6/20/2012			LNAPL LNAPL								
MW-4	9/26/2012			LNAPL								
MW-4	12/5/2012			LNAPL								
MW-4	2/21/2013			LNAPL								
MW-4	6/3/2013			LNAPL								
MW-4	9/11/2013			LNAPL								
MW-4	12/3/2013			LNAPL								
MW-4	2/26/2014			LNAPL								
MW-4	6/2/2014			LNAPL								
MW-4	9/24/2014	Third	d Quarter 2014	Sampling Suspende	ed - Regional Fl	ooding						
MW-4	12/3/2014			LNAPL		<u> </u>						
MW-4	2/27/2015											
MW-4	6/2/2015											
MW-4	8/31/2015											
MW-4	12/15/2015			LNAPL								
MW-4	3/21/2016	0.58	0.17	0.48	0.90	10,700						
MW-4	6/20/2016	0.46	0.16	0.64	1.2	9,700						
MW-4	9/26/2016	0.51	0.14	0.54	1.0	7,780						
MW-4	12/19/2016	0.37	0.12	0.56	0.99	7,530						
MW-4	3/6/2017	0.37	0.086	0.49	0.8	6,370						
MW-4	6/19/2017	0.14	0.035	0.46	0.50	6,420	LNAPL (0.30 feet)					
MW-4	9/27/2017	0.104	0.0718	0.706	1.12	7,520	LNAPL (0.24 feet)					
MW-4	12/18/2017	0.433	0.0979	0.570	1.12	6,450	LNAPL (0.10 feet)					
MW-4	3/12/2018	0.293	0.0641	0.319	0.627	6,160						
MW-4	6/25/2018			LNAPL			LNAPL (0.18 feet)					
MW-4	9/17/2018			LNAPL			LNAPL (0.5 feet)					
MW-4	12/10/2018			LNAPL			LNAPL (0.59 feet)					
MW-4	3/21/2019			LNAPL			LNAPL (0.65 feet)					
MW-4	6/13/2019			LNAPL			LNAPL (0.55 feet)					
MW-4	9/17/2019			LNAPL			LNAPL (0.23 feet)					
MW-4	12/9/2019			LNAPL			LNAPL (0.39 feet)					
MW-4	6/19/2020			LNAPL			LNAPL (0.45 feet)					
MW-4	9/15/2020			LNAPL			LNAPL (0.20 feet)					
MW-4	12/11/2020			LNAPL			LNAPL (0.25 feet)					
MW-4	3/24/2021			LNAPL			LNAPL					

Location Identification	Sample Date	Benzene (mg/l)	Toluene (mg/l)	Ethylbenzene (mg/l)	Total Xylenes (mg/l)	Chlorides (mg/l)	Comments
NMWQCC Groundwater Standards (mg/L)		0.005	1.00	0.70	0.62	250	
Trip Blank	6/2/2014	< 0.001	< 0.001	< 0.001	< 0.001	NA	
Trip Blank	12/3/2014	< 0.001	< 0.001	< 0.001	< 0.001	NA	
Trip Blank	2/27/2015	< 0.001	< 0.001	< 0.001	< 0.003	NA	
Trip Blank	6/2/2015	< 0.001	< 0.001	< 0.001	< 0.003	NA	
Trip Blank	8/31/2015	< 0.001	< 0.001	< 0.001	< 0.003	NA	
Trip Blank	12/15/2015	< 0.001	< 0.001	< 0.001	< 0.003	NA	
Trip Blank	3/21/2016	< 0.0010	< 0.0010	< 0.0010	< 0.0030	NA	
Trip Blank	6/20/2016	< 0.0010	< 0.0010	< 0.0010	< 0.0030	NA	
Trip Blank	9/26/2016	< 0.0010	< 0.0010	< 0.0010	< 0.0030	NA	
Trip Blank	12/19/2016	< 0.0010	< 0.0010	< 0.0010	< 0.0010	NA	
Trip Blank	3/6/2017	< 0.0010	< 0.0010	< 0.0010	< 0.0010	NA	
Trip Blank	6/19/2017	< 0.0010	< 0.0010	< 0.0010	< 0.0010	NA	
Trip Blank	9/27/2017	< 0.0010	< 0.0010	< 0.0010	< 0.0030	NA	
Trip Blank	12/18/2017	< 0.0010	< 0.0010	< 0.0010	< 0.0030	NA	
Trip Blank	3/12/2018	< 0.0010	< 0.0010	< 0.0010	< 0.0030	NA	
Trip Blank	3/12/2018	< 0.0010	< 0.0010	< 0.0010	< 0.0030	NA	
Trip Blank	6/25/2018	< 0.0010	< 0.0010	< 0.0010	< 0.0030	NA	
Trip Blank	9/17/2018	< 0.0010	< 0.0010	< 0.0010	< 0.0030	NA	
Trip Blank	12/10/2018	< 0.0010	< 0.0010	< 0.0010	< 0.0030	NA	
Trip Blank	3/21/2019	< 0.0010	< 0.0010	< 0.0010	< 0.0030	NA	
Trip Blank	6/13/2019	< 0.0010	< 0.0010	< 0.0010	< 0.0030	NA	
Trip Blank	9/17/2019	< 0.0010	< 0.0010	< 0.0010	< 0.0030	NA	
Trip Blank	12/9/2019	< 0.0010	< 0.0010	< 0.0010	< 0.0030	NA	
Trip Blank	6/19/2020	< 0.0010	< 0.0010	< 0.0010	< 0.0030	NA	
Trip Blank	9/15/2020	0.000104 J	< 0.0010	< 0.0010	0.000235 J	NA	
Trip Blank	12/11/2020	< 0.00100	< 0.00100	< 0.00100	< 0.00300	NA	
Trip Blank	3/24/2021	< 0.00100	< 0.00100	< 0.00100	< 0.00300	NA	

Notes:

Bold red values indicate an exceedance of the associated NMWQCC standard or, for chlorides, the secondary maximum contaminant level (SMCL) which has been established as a guideline in the National Secondary Drinking Water Regulations.

NMWQCC = New Mexico Water Quality Control Commission

LNAPL = Light Non-Aqueous Phase Liquid

NA = Not Analyzed

J = The identification of the analyte is acceptable, the reported value is an estimate.

 $mg/L = milligrams \ per \ liter$

Appendix B

Laboratory Analytical Report

- Pace Analytical Report #: L1330633



Pace Analytical® ANALYTICAL REPORT





Ss













DCP Midstream - Tasman

L1330633 Sample Delivery Group: Samples Received: 03/25/2021

Project Number:

Description: **Burton Flats Booster Station**


Report To: Brian Humphrey

2620 W. Marland Blvd

Hobbs, NM 88240

Entire Report Reviewed By:

Chris Word



Mount Juliet, TN 37122 12065 Lebanon Rd

615-758-5858

800-767-5859

www.pacenational.com

Cp: Cover Page	1
Tc: Table of Contents	2
Ss: Sample Summary	3
Cn: Case Narrative	4
Sr: Sample Results	5
MW-1 L1330633-01	5
MW-2 L1330633-02	6
MW-3 L1330633-03	7
DUPLICATE L1330633-04	8
TRIP BLANK L1330633-05	9
Qc: Quality Control Summary	10
Wet Chemistry by Method 9056A	10
Volatile Organic Compounds (GC/MS) by Method 8260B	11
GI: Glossary of Terms	12
Al: Accreditations & Locations	13
Sc: Sample Chain of Custody	14









Ss











SAMPLE SUMMARY

			Collected by	Collected date/time	Received da	te/time
MW-1 L1330633-01 GW			Becky Griffin	03/24/21 07:00	03/25/21 09:	:00
Method	Batch	Dilution	Preparation date/time	Analysis date/time	Analyst	Location
Wet Chemistry by Method 9056A	WG1641897	20	03/29/21 05:27	03/29/21 05:27	ELN	Mt. Juliet, TN
Volatile Organic Compounds (GC/MS) by Method 8260B	WG1641108	1	03/27/21 11:43	03/27/21 11:43	DWR	Mt. Juliet, TN
			Collected by	Collected date/time	Received da	te/time
MW-2 L1330633-02 GW			Becky Griffin	03/24/21 07:25	03/25/21 09:	:00
Method	Batch	Dilution	Preparation date/time	Analysis date/time	Analyst	Location
Wet Chemistry by Method 9056A	WG1641897	100	03/29/21 05:40	03/29/21 05:40	ELN	Mt. Juliet, TN
Volatile Organic Compounds (GC/MS) by Method 8260B	WG1641108	1	03/27/21 12:03	03/27/21 12:03	DWR	Mt. Juliet, TN
			Collected by	Collected date/time	Received da	te/time
MW-3 L1330633-03 GW			Becky Griffin	03/24/21 07:55	03/25/21 09:	:00
Method	Batch	Dilution	Preparation	Analysis	Analyst	Location
			date/time	date/time		
Wet Chemistry by Method 9056A	WG1641897	10	03/29/21 05:53	03/29/21 05:53	ELN	Mt. Juliet, TN
Volatile Organic Compounds (GC/MS) by Method 8260B	WG1641108	1	03/27/2112:24	03/27/21 12:24	DWR	Mt. Juliet, TN
			Collected by	Collected date/time	Received da	te/time
DUPLICATE L1330633-04 GW			Becky Griffin	03/24/21 00:00	03/25/21 09:	:00
Method	Batch	Dilution	Preparation date/time	Analysis date/time	Analyst	Location
Wet Chemistry by Method 9056A	WG1641897	20	03/29/21 06:06	03/29/21 06:06	ELN	Mt. Juliet, TN
Volatile Organic Compounds (GC/MS) by Method 8260B	WG1641108	1	03/27/2112:44	03/27/2112:44	DWR	Mt. Juliet, TN
			Collected by	Collected date/time	Received da	te/time
TRIP BLANK L1330633-05 GW			Becky Griffin	03/24/21 14:00	03/25/21 09:	:00
Method	Batch	Dilution	Preparation	Analysis	Analyst	Location

WG1641108



















Volatile Organic Compounds (GC/MS) by Method 8260B

date/time

03/27/21 10:43

date/time

03/27/21 10:43

DWR

Mt. Juliet, TN

All sample aliquots were received at the correct temperature, in the proper containers, with the appropriate preservatives, and within method specified holding times, unless qualified or notated within the report. Where applicable, all MDL (LOD) and RDL (LOQ) values reported for environmental samples have been corrected for the dilution factor used in the analysis. All Method and Batch Quality Control are within established criteria except where addressed in this case narrative, a non-conformance form or properly qualified within the sample results. By my digital signature below, I affirm to the best of my knowledge, all problems/anomalies observed by the laboratory as having the potential to affect the quality of the data have been identified by the laboratory, and no information or data have been knowingly withheld that would affect the quality of the data.



















Chris Ward Project Manager

his Word

L1330633

Page 27 of 38

SAMPLE RESULTS - 01

L1330633

Dilution

1

Analysis

date / time

03/27/2021 11:43

03/27/2021 11:43

03/27/2021 11:43

03/27/2021 11:43

03/27/2021 11:43

03/27/2021 11:43

03/27/2021 11:43

Batch

WG1641108

WG1641108

WG1641108

WG1641108

WG1641108

WG1641108

WG1641108

Wet Chemistry by Method 9056A

Volatile Organic Compounds (GC/MS) by Method 8260B

Qualifier

MDL

mg/l

0.0000941

0.000278

0.000137

0.000174

Result

0.0386

0.0224

0.00599

mg/l

U

111

99.9

90.2

Collected date/time: 03/24/21 07:00

Analyte

Benzene

Toluene

Ethylbenzene

Total Xylenes

(S) Toluene-d8

(S) 4-Bromofluorobenzene

(S) 1,2-Dichloroethane-d4

	Result	Qualifier	MDL	RDL	Dilution	Analysis	<u>Batch</u>
Analyte	mg/l		mg/l	mg/l		date / time	
Chloride	786		7.58	20.0	20	03/29/2021 05:27	WG1641897

RDL

mg/l

0.00100

0.00100

0.00100

0.00300

80.0-120

77.0-126

70.0-130

¹Cp





ı	Ss	
l		_













Page 28 of 38

SAMPLE RESULTS - 02

Wet Chemistry by Method 9056A

Collected date/time: 03/24/21 07:25

	Result	Qualifier	MDL	RDL	Dilution	Analysis	Batch
Analyte	mg/l		mg/l	mg/l		date / time	
Chloride	1860		37.9	100	100	03/29/2021 05:40	WG1641897

Ss

	Result	Qualifier	MDL	RDL	Dilution	Analysis	Batch
Analyte	mg/l		mg/l	mg/l		date / time	
Benzene	0.000195	<u>J</u>	0.0000941	0.00100	1	03/27/2021 12:03	WG1641108
Toluene	U		0.000278	0.00100	1	03/27/2021 12:03	WG1641108
Ethylbenzene	U		0.000137	0.00100	1	03/27/2021 12:03	WG1641108
Total Xylenes	U		0.000174	0.00300	1	03/27/2021 12:03	WG1641108
(S) Toluene-d8	114			80.0-120		03/27/2021 12:03	WG1641108
(S) 4-Bromofluorobenzene	103			77.0-126		03/27/2021 12:03	WG1641108
(S) 1,2-Dichloroethane-d4	98.4			70.0-130		03/27/2021 12:03	WG1641108













Page 29 of 38

SAMPLE RESULTS - 03

Wet Chemistry by Method 9056A

Collected date/time: 03/24/21 07:55

	Result	Qualifier	MDL	RDL	Dilution	Analysis	Batch
Analyte	mg/l		mg/l	mg/l		date / time	
Chloride	410		3.79	10.0	10	03/29/2021 05:53	WG1641897



Ss

	Result	Qualifier	MDL	RDL	Dilution	Analysis	<u>Batch</u>
Analyte	mg/l		mg/l	mg/l		date / time	
Benzene	0.000352	J	0.0000941	0.00100	1	03/27/2021 12:24	WG1641108
Toluene	0.000345	J	0.000278	0.00100	1	03/27/2021 12:24	WG1641108
Ethylbenzene	U		0.000137	0.00100	1	03/27/2021 12:24	WG1641108
Total Xylenes	U		0.000174	0.00300	1	03/27/2021 12:24	WG1641108
(S) Toluene-d8	115			80.0-120		03/27/2021 12:24	WG1641108
(S) 4-Bromofluorobenzene	103			77.0-126		03/27/2021 12:24	WG1641108
(S) 1,2-Dichloroethane-d4	89.8			70.0-130		03/27/2021 12:24	WG1641108













Page 30 of 38

SAMPLE RESULTS - 04

Collected date/time: 03/24/21 00:00 Wet Chemistry by Method 9056A

	Result	Qualifier	MDL	RDL	Dilution	Analysis	<u>Batch</u>
Analyte	mg/l		mg/l	mg/l		date / time	
Chloride	781		7.58	20.0	20	03/29/2021 06:06	WG1641897



Ss

	Result	Qualifier	MDL	RDL	Dilution	Analysis	<u>Batch</u>
Analyte	mg/l		mg/l	mg/l		date / time	
Benzene	0.0323		0.0000941	0.00100	1	03/27/2021 12:44	WG1641108
Toluene	U		0.000278	0.00100	1	03/27/2021 12:44	WG1641108
Ethylbenzene	0.0188		0.000137	0.00100	1	03/27/2021 12:44	WG1641108
Total Xylenes	0.00456		0.000174	0.00300	1	03/27/2021 12:44	WG1641108
(S) Toluene-d8	112			80.0-120		03/27/2021 12:44	WG1641108
(S) 4-Bromofluorobenzene	101			77.0-126		03/27/2021 12:44	WG1641108
(S) 1,2-Dichloroethane-d4	93.6			70.0-130		03/27/2021 12:44	WG1641108













Collected date/time: 03/24/21 14:00

Page 31 of 38

SAMPLE RESULTS - 05

L1330633

	Result	Qualifier	MDL	RDL	Dilution	Analysis	Batch
Analyte	mg/l		mg/l	mg/l		date / time	
Benzene	U		0.0000941	0.00100	1	03/27/2021 10:43	WG1641108
Toluene	U		0.000278	0.00100	1	03/27/2021 10:43	WG1641108
Ethylbenzene	U		0.000137	0.00100	1	03/27/2021 10:43	WG1641108
Total Xylenes	U		0.000174	0.00300	1	03/27/2021 10:43	WG1641108
(S) Toluene-d8	121	<u>J1</u>		80.0-120		03/27/2021 10:43	WG1641108
(S) 4-Bromofluorobenzene	96.3			77.0-126		03/27/2021 10:43	WG1641108
(S) 1,2-Dichloroethane-d4	71.0			70.0-130		03/27/2021 10:43	WG1641108



















QUALITY CONTROL SUMMARY

Page 32 of 38

Wet Chemistry by Method 9056A

L1330633-01,02,03,04

Method Blank (MB)

(MB) R3635953-1 03/28/21 23:13											
	MB Result	MB Qualifier	MB MDL	MB RDL							
Analyte	mg/l		mg/l	mg/l							
Chloride	U		0.379	1.00							

L1330519-05 Original Sample (OS) • Duplicate (DUP)

(OS) L1330519-05 03/29/21 02:11 • (DUP) R3635953-3 03/29/21 02:24

(00, 2.0000.0 00 00, 20, 2					DUP Qualifier	DUP RPD Limits
Analyte	mg/l	mg/l		%		%
Chloride	U	U	1	0.000		5





L1330769-03 Original Sample (OS) • Duplicate (DUP)

(OS) L1330769-03 03/29/21 07:50 • (DUP) R3635953-7 03/29/21 08:03

· ,	Original Result	DUP Result	Dilution	DUP RPD	DUP Qualifier	DUP RPD Limits
Analyte	mg/l	mg/l		%		%
Chloride	38.5	38.5	1	0.0556		15





Laboratory Control Sample (LCS)

(LCS) R3635953-2 03/28/21 23:26

	Spike Amount	LCS Result	LCS Rec.	Rec. Limits	LCS Qualifier
Analyte	mg/l	mg/l	%	%	
Chloride	40.0	39.8	99.6	80.0-120	

L1330519-05 Original Sample (OS) • Matrix Spike (MS)

(OS) | 1330519-05 | 03/29/21 02:11 • (MS) | P3635953-4 | 03/29/21 02:37

(03) [1330319-03 03/29/2	21 02.11 • (IVIS) K	3033333-4 00	3/23/21 02.3/			
	Spike Amount	Original Result	MS Result	MS Rec.	Dilution	Rec. Limits
Analyte	mg/l	mg/l	mg/l	%		%
Chloride	50.0	U	49.5	99.1	1	80.0-120

L1330769-02 Original Sample (OS) • Matrix Spike (MS) • Matrix Spike Duplicate (MSD)

(OS) L1330769-02 03/29/21 07:11 • (MS) R3635953-5 03/29/21 07:24 • (MSD) R3635953-6 03/29/21 07:37

	Spike Amount	Original Result	MS Result	MSD Result	MS Rec.	MSD Rec.	Dilution	Rec. Limits	MS Qualifier	MSD Qualifier	RPD	RPD Limits
Analyte	mg/l	mg/l	mg/l	mg/l	%	%		%			%	%
Chloride	50.0	38.6	88.3	88.3	99.4	99.5	1	80.0-120			0.0374	15

QUALITY CONTROL SUMMARY

Page 33 of 38

Volatile Organic Compounds (GC/MS) by Method 8260B

L1330633-01,02,03,04,05

Method Blank (MB)

(MB) R3636761-2 03/27/2	21 09:20				L
	MB Result	MB Qualifier	MB MDL	MB RDL	2
Analyte	mg/l		mg/l	mg/l	ľ
Benzene	U		0.0000941	0.00100	L
Ethylbenzene	U		0.000137	0.00100	3
Toluene	U		0.000278	0.00100	
Xylenes, Total	U		0.000174	0.00300	4
(S) Toluene-d8	116			80.0-120	
(S) 4-Bromofluorobenzene	101			77.0-126	Ļ
(S) 1,2-Dichloroethane-d4	93.3			70.0-130	5

Laboratory Control Sample (LCS)

(LCS) R3636761-1 03/27/2	LCS) R3636761-1 03/27/21 08:40											
	Spike Amount	LCS Result	LCS Rec.	Rec. Limits	LCS Qualifier							
Analyte	mg/l	mg/l	%	%								
Benzene	0.00500	0.00441	88.2	70.0-123								
Ethylbenzene	0.00500	0.00502	100	79.0-123								
Toluene	0.00500	0.00496	99.2	79.0-120								
Xylenes, Total	0.0150	0.0144	96.0	79.0-123								
(S) Toluene-d8			115	80.0-120								
(S) 4-Bromofluorobenzene			101	77.0-126								
(S) 1,2-Dichloroethane-d4			94.1	70.0-130								













Guide to Reading and Understanding Your Laboratory Report

The information below is designed to better explain the various terms used in your report of analytical results from the Laboratory. This is not intended as a comprehensive explanation, and if you have additional questions please contact your project representative.

Results Disclaimer - Information that may be provided by the customer, and contained within this report, include Permit Limits, Project Name, Sample ID, Sample Matrix, Sample Preservation, Field Blanks, Field Spikes, Field Duplicates, On-Site Data, Sampling Collection Dates/Times, and Sampling Location. Results relate to the accuracy of this information provided, and as the samples are received.

Abbreviations and Definitions

MDL	Method Detection Limit.
RDL	Reported Detection Limit.
Rec.	Recovery.
RPD	Relative Percent Difference.
SDG	Sample Delivery Group.
(S)	Surrogate (Surrogate Standard) - Analytes added to every blank, sample, Laboratory Control Sample/Duplicate and Matrix Spike/Duplicate; used to evaluate analytical efficiency by measuring recovery. Surrogates are not expected to be detected in all environmental media.
U	Not detected at the Reporting Limit (or MDL where applicable).
Analyte	The name of the particular compound or analysis performed. Some Analyses and Methods will have multiple analytes reported.
Dilution	If the sample matrix contains an interfering material, the sample preparation volume or weight values differ from the standard, or if concentrations of analytes in the sample are higher than the highest limit of concentration that the laboratory can accurately report, the sample may be diluted for analysis. If a value different than 1 is used in this field, the result reported has already been corrected for this factor.
Limits	These are the target % recovery ranges or % difference value that the laboratory has historically determined as normal for the method and analyte being reported. Successful QC Sample analysis will target all analytes recovered or duplicated within these ranges.
Original Sample	The non-spiked sample in the prep batch used to determine the Relative Percent Difference (RPD) from a quality control sample. The Original Sample may not be included within the reported SDG.
Qualifier	This column provides a letter and/or number designation that corresponds to additional information concerning the resul reported. If a Qualifier is present, a definition per Qualifier is provided within the Glossary and Definitions page and potentially a discussion of possible implications of the Qualifier in the Case Narrative if applicable.
Result	The actual analytical final result (corrected for any sample specific characteristics) reported for your sample. If there was no measurable result returned for a specific analyte, the result in this column may state "ND" (Not Detected) or "BDL" (Below Detectable Levels). The information in the results column should always be accompanied by either an MDL (Method Detection Limit) or RDL (Reporting Detection Limit) that defines the lowest value that the laboratory could detect or report for this analyte.
Uncertainty (Radiochemistry)	Confidence level of 2 sigma.
Case Narrative (Cn)	A brief discussion about the included sample results, including a discussion of any non-conformances to protocol observed either at sample receipt by the laboratory from the field or during the analytical process. If present, there will be a section in the Case Narrative to discuss the meaning of any data qualifiers used in the report.
Quality Control Summary (Qc)	This section of the report includes the results of the laboratory quality control analyses required by procedure or analytical methods to assist in evaluating the validity of the results reported for your samples. These analyses are not being performed on your samples typically, but on laboratory generated material.
Sample Chain of Custody (Sc)	This is the document created in the field when your samples were initially collected. This is used to verify the time and date of collection, the person collecting the samples, and the analyses that the laboratory is requested to perform. This chain of custody also documents all persons (excluding commercial shippers) that have had control or possession of the samples from the time of collection until delivery to the laboratory for analysis.
Sample Results (Sr)	This section of your report will provide the results of all testing performed on your samples. These results are provided by sample ID and are separated by the analyses performed on each sample. The header line of each analysis section for each sample will provide the name and method number for the analysis reported.
Sample Summary (Ss)	This section of the Analytical Report defines the specific analyses performed for each sample ID, including the dates and times of preparation and/or analysis.
Qualifier	Description





















J1

Surrogate recovery limits have been exceeded; values are outside upper control limits.

Pace Analy	utical National	12065 Lebanon	Rd Mount Julie	t TN 37122
race Allai	yticai Nationai		i Ku Mourit Julie	:L, TIN 3/122

, , , , , , , , , , , , , , , , , , , ,		-/ -	
Alabama	40660	Nebraska	NE-OS-15-05
Alaska	17-026	Nevada	TN000032021-1
Arizona	AZ0612	New Hampshire	2975
Arkansas	88-0469	New Jersey-NELAP	TN002
California	2932	New Mexico ¹	TN00003
Colorado	TN00003	New York	11742
Connecticut	PH-0197	North Carolina	Env375
Florida	E87487	North Carolina 1	DW21704
Georgia	NELAP	North Carolina ³	41
Georgia ¹	923	North Dakota	R-140
Idaho	TN00003	Ohio-VAP	CL0069
Illinois	200008	Oklahoma	9915
Indiana	C-TN-01	Oregon	TN200002
lowa	364	Pennsylvania	68-02979
Kansas	E-10277	Rhode Island	LAO00356
Kentucky 16	KY90010	South Carolina	84004002
Kentucky ²	16	South Dakota	n/a
Louisiana	Al30792	Tennessee 1 4	2006
Louisiana	LA018	Texas	T104704245-20-18
Maine	TN00003	Texas ⁵	LAB0152
Maryland	324	Utah	TN000032021-11
Massachusetts	M-TN003	Vermont	VT2006
Michigan	9958	Virginia	110033
Minnesota	047-999-395	Washington	C847
Mississippi	TN00003	West Virginia	233
Missouri	340	Wisconsin	998093910
Montana	CERT0086	Wyoming	A2LA
A2LA – ISO 17025	1461.01	AIHA-LAP,LLC EMLAP	100789
A2LA – ISO 17025 ⁵	1461.02	DOD	1461.01
Canada	1461.01	USDA	P330-15-00234



^{*} Not all certifications held by the laboratory are applicable to the results reported in the attached report.

TN00003

EPA-Crypto



















 $^{^* \, \}text{Accreditation is only applicable to the test methods specified on each scope of accreditation held by Pace Analytical.} \\$

ceived by OCD: 7/27/2021 Company Name/Address:		in the first	Billing Info	ormation:				The Tables	Analysis / (Container / Pro	servative	76277	Chain of Custody	Page 30
2620 W. Marland Blvd Hobbs, NM 88240 Report to:			370 17tl	Steve Weathers 370 17th St, Ste 2500 Denver, CO 80202							2 / 2 2 / 20 2 / 20		Pace A National Ca	Analytical® nter for Testing & Innovati
				knorman@tasi ohumphrey@t									12065 Lebanon Road M Phone: 615-758-5858 A	
Project Description: Burton Flats Booster Station		City/State Collected:	18.2.2.		Please C								Submitting a sample via constitutes acknowledg Pace Terms and Conditi https://info.pacelabs.co	ment and acceptance of the
Phone: 720-218-4003	Cliente Orași e de H			Lab Project DCPTASM	F 1205-24		Pres	ס					SP BO	53063
Collected by (print):	Site/Facility	ID#		P.O. # 00005242	17		25mlHDPE-NoPres	40mIAmb-HC				Acctnum: DCP	Acctnum: DCPTASMAN	
Collected by (signature)	1	(Lab MUST Be	307 - 19	Quote #			mIHD	OmlA					Template: T12 Prelogin: P83	
Immediately Packed on Ice N Y		Day 5 Day Day 10 Da		Date Re	sults Needed	No.	-	V8260BTEX 4					PM: 824 - Chris PB: 3	Ward 10/21
Sample ID	Comp/Grab	Matrix *	Depth	Date	Time	Cntrs	Chloride	/826					Shipped Via: Fe Remarks	Sample # (lab on
MW-1		GW	and design	3-24	210700	4	X	V			La C			-C1
MW-2		GW	17.3		21 0725	-4	X	2	-20				Jan Jan	-cz
MW-3		GW		The second secon	210753	4	V	X	6542			F F F F F		-03
MW-4		gw		321	-10 133		~							
		GW						1						
DUPLICATE		GW		3-24-	21	4	V	X						-04
esus established and a second		GW		321			^							- 09
TRIP BLANK		GW		3-24-	21 1400									-05
												至		
Matrix: SS - Soil AIR - Air F - Filter SW - Groundwater B - Bioassay WW - WasteWater	Remarks:								pH	Temp Other		COC Sea COC Sign Bottles	Sample Receipt Ch 1 Present/Intact: ned/Accurate: arrive intact:	
OW - Drinking Water OT - Other	Samples returned UPS FedE		Tra	cking# 95	117	5767					Suffici	bottles used: ent volume sent: If Applicab	le N	
Relinquished by : (Signature)	D	ate:	71 /4	Rec	eived by: (Signat	re)				Received: Ye	No CI / MeoH	Preserva	o Headspace: ation Correct/Che een <0.5 mR/hr:	ecked: Y
Relinquished by : (Signature)		ate:	Time:		eived by: (Signat	·re)	g/ enits		Temper		s Received:	If preserv	ration required by Log	in: Date/Time
Relinquished by : (Signature)	D	ate:	Time:	Rec	eived for lab by:	Signatu	ire)		Date: 3/25/	Time		Hold:		Condition:

Melson (responsible) Chris Ward [Aurification needed feustody is incomplete specify Metals requested dadditional samples not listed on COC IDs on containers do not match IDs on COC lid not "X" analysis of Custody is missing OC: Received by: OC: Date/Time: OC: Tracking #: Informed by Cont. Rec./pH: OC: Carrier: OC: Carrier: Contact: Contact: Lts Melson Ink not marked for analysis. Logged per P# for V8260BTE ard g per P#	Melson (responsible) Abelson (responsible) Abelson (responsible) Arification needed Arification needed	## Spent: oh Time spent: oh ## Aleson (responsible)	mate: oh Time spent: oh // Melson (responsible) (Chris Ward // Melson (responsible) (Chris Ward // Melson (responsible) (Chris Ward // Additional needed // Additional samples not listed on COC // IDs on containers do not match IDs on COC // IDs on containers do not match IDs on COC // Idl not "X" analysis // Custody is missing //
chris Ward d ot listed on COC ot match IDs on COC Not	## Chris Ward Parification needed Parification needed Parification needed Parification needed	/ Melson (responsible) / Melson (responsible) / Melson (responsible) / Cartification needed / Custody is incomplete / Additional samples not listed on COC / Bo on containers do not match IDs on COC / Bo on containers do not match IDs on COC / Bo on containers do not match IDs on COC / Bo on containers do not match IDs on COC / Bo on Containers do not match IDs on COC / Cartier: / Coc. Tareking #: / Coc. Tareki	Amelson (responsible) Amelson (responsible) Arification needed f custody is incomplete specify Metals requested specify TCLP requested cd additional samples not listed on COC IDs on containers do not match IDs on COC lid not "X" analysis of Custody is missing OC: Received by: OC: Temp./Cont.Rec./pH: OC: Tracking #: Informed by Call Informed by Email Informed by Email Informed by Woicemail Ime: John Tacking #: John Tracking #: John Trackin
welson (responsible) Chris Ward rification needed custody is incomplete ecify Metals requested additional samples not listed on COC Ds on containers do not match IDs on COC Inot "X" analysis Custody is missing : Received by: : Date/Time: : Temp./Cont.Rec./pH: : Carrier: : Tracking #: : ormed by Email ormed by Voicemail te: antact: antact: d per P# per P#	chris Ward d ot listed on COC ot match IDs on COC Nots: Logged per P# for V8260BTE	chris Ward d d ot listed on COC ot match IDs on COC ysis. Logged per P# for V8260BTE ysis. Logged per P# for V8260BTE	chris Ward d iot listed on COC oot match IDs on COC OH: ysis. Logged per P# for V8260BTE2
custody is incomplete ecify Metals requested additional samples not listed on COC Bs on containers do not match IDs on COC I not "X" analysis Custody is missing S: Received by: Custody is missing Custody is missing Custody is missing Custody is missing Tracking #: Carrier: Tracking #: Cormed by Cont. Rec./pH: Cormed by Enail Cormed by Voicemail ac: Intact: Intact: Intact: Intact: Intact: Intact: Intact: Interpretable for analysis. Logged per P# for V8260BTE The per P#	rrification needed custody is incomplete ecify Metals requested additional samples not listed on COC Ds on containers do not match IDs on COC I not "X" analysis Custody is missing S: Received by: Date/Time: Carrier: Carrier: Tracking #: Ormed by Email Cormed by Voicemail icined by Voicemail is: Is: Is: Is: Is: Is: Is: Is: Is: I	urification needed custody is incomplete ecify Metals requested additional samples not listed on COC Ds on containers do not match IDs on COC I not "X" analysis Custody is missing S: Received by: Carrier: Carrier: Tracking #: Ormed by Call Ormed by Call Ormed by Call Ormed by Call Ormed by Woicemail ne: and c. not marked for analysis. Logged per P# for V8260BTE aper P#	custody is incomplete ecify Metals requested ecify Metals requested additional samples not listed on COC Ds on containers do not match IDs on COC I not "X" analysis Custody is missing S: Received by: Carrier: Carrier: Carrier: Cormed by Cont. Rec. / pH: Cormed by Email Cormed by Email Cormed by Woicemail De: Carrier: Cormed by Email Cormed by Pemail Cormed by Pemail Cormed by Pemail Cormed by Pemail Cormed by Voicemail De: Cormed by Voicemail
ecify Metals requested ecify Metals requested additional samples not listed on COC Ds on containers do not match IDs on COC I not "X" analysis Custody is missing S: Received by: Carrier: Carrier: Carrier: Carrier: Carrier: Cormed by Call Cormed by Call Cormed by Woicemail Cormed by Voicemail Te: Is: Intact: Intact	ecify Metals requested additional samples not listed on COC Ds on containers do not match IDs on COC I not "X" analysis Custody is missing S: Received by: Date/Time: Carrier: Tracking #: Ormed by Email Ormed by Voicemail I so: I second is marked for analysis. Logged per P# for V8260BTE? "d per P#	ecify Metals requested additional samples not listed on COC Bs on containers do not match IDs on COC Inot "X" analysis Custody is missing S: Received by: Date/Time: Temp./Cont.Rec./pH: Carrier: Carrier: Intact: Intact: Intact: Intact: Intact:	ecify Metals requested additional samples not listed on COC Bs on containers do not match IDs on COC I not "X" analysis Custody is missing S: Received by: C: Carrier: C: Carrier: C: Carrier: C: Carrier: C: Tracking #: Cormed by Coicemail I ormed by Voicemail I
ecify Metals requested additional samples not listed on COC Ds on containers do not match IDs on COC I not "X" analysis Custody is missing S: Received by: Carrier: Carrier: Carrier: Cormed by Email Cormed by Email Cormed by Voicemail is: I too marked for analysis. Logged per P# for V8260BTE per P# per P#	ecify Metals requested additional samples not listed on COC Ds on containers do not match IDs on COC I not "X" analysis Custody is missing S: Received by: Carrier: Carrier: Carrier: Carrier: Intacking #: Intacking	ecify Metals requested additional samples not listed on COC Ds on containers do not match IDs on COC Inot "X" analysis Custody is missing S: Received by: Date/Time: Carrier: Carrier: Interching #: I	ecify Metals requested additional samples not listed on COC Ds on containers do not match IDs on COC I not "X" analysis Custody is missing S: Received by: Carrier: C: Temp./Cont.Rec./pH: Cormed by Cont.Rec./pH: Cormed by Email Cormed by Voicemail De: Carrier: Cormed by Voicemail De: Carrier: Cormed by Voicemail De: Cormed by Voicemail
additional samples not listed on COC Bs on containers do not match IDs on COC I not "X" analysis Custody is missing S: Received by: Carrier: Carrier: Carrier: Cormed by Email Cormed by Voicemail Be: Bi: Antact: Antact: Character Character Cormed by Parall Cormed by Parall Cormed by Logged per P# for V8260BTEX Character Char	additional samples not listed on COC Be on containers do not match IDs on COC Inot "X" analysis Custody is missing S: Received by. S: Date/Time: Carrier: Carrier: Carrier: Cormed by Cont. Rec. / pH: Cormed by Voicemail Cormed by Voicemail Inc. Is: Intact: Intact: Intact: Intact: Intact: Intac	additional samples not listed on COC Bo on containers do not match IDs on COC Inot "X" analysis Custody is missing Stracking #: Carrier: Carrier: Carrier: Carrier: Corned by Voicemail iorned by Voicemail iorned by Smail iorned by Coll iorne	additional samples not listed on COC Be on containers do not match IDs on COC I not "X" analysis Custody is missing S: Received by: Custody is missing Custody i
additional samples not listed on COC Ds on containers do not match IDs on COC I not "X" analysis Custody is missing S: Received by: Carrier: Carrier: Carrier: Cormed by call Cormed by Voicemail Cormed by Vo	additional samples not listed on COC Ds on containers do not match IDs on COC I not "X" analysis Custody is missing S: Received by: Carrier: Carrier: Cormed by call Cormed by Woicemail Re: Intact: Intact: I not marked for analysis. Logged per P# for V8260BTEX The marked for analysis. Logged per P# for V8260BTEX The marked for analysis. Logged per P# for V8260BTEX The marked for analysis. Logged per P# for V8260BTEX The marked for analysis. Logged per P# for V8260BTEX The marked for analysis. Logged per P# for V8260BTEX The marked for analysis. Logged per P# for V8260BTEX The marked for analysis. Logged per P# for V8260BTEX	additional samples not listed on COC Bo on containers do not match IDs on COC I not "X" analysis Custody is missing S. Received by: Carrier: Carrier: Carrier: Corned by Voicemail Is: Intact: Is: Intact: Is: Is: Is: Is: Is: Is: Is: I	additional samples not listed on COC Ds on containers do not match IDs on COC I not "X" analysis Custody is missing S: Received by: Carrier: C: Temp./Cont.Rec./pH: Corned by Cont.Rec./pH: Corned by Email Corned by Voicemail De: Is: Its: It
Ds on contamers do not match IDs on COC I not "X" analysis Custody is missing : Received by: : Date/Time: : Temp./Cont.Rec./pH: : Carrier: : Tracking #: : Carrier: : Tracking #: : ormed by Call : ormed by Voicemail ie: las: als: als: als: als: als: als: ber P# per P#	Ds on containers do not match IDs on COC I not "X" analysis Custody is missing S: Received by: Date/Time: Carrier: Carrier: Carrier: Cormed by Coll Rec. (pH: Cormed by Email Cormed by Voicemail Inc: Intact: Intact	Dis on containers do not match IDs on COC I not "X" analysis Custody is missing S: Received by: S: Date/Time: Carrier: Corned by Call Corned by Voicemail Corned by Voicemail Corned by Panal Corned by Panal Corned by Small Corned by Email Corned by Email Corned by Corned by Email Corned by Email Corned by Corned by Email Corned by Corned by Email Corned by	Ds on containers do not match IDs on COC I not "X" analysis Custody is missing :: Received by: :: Date/Time: :: Carrier: :: Carrier: :: Carrier: :: Cracking #: :: Carrier:
I not "X" analysis Custody is missing S: Received by: Date/Time: Carrier: Carrier: Corned by call Corned by Email Corned by Voicemail Be: Is: Is: Is: Is: Is: Is: Is: Is: Is	l not "X" analysis Custody is missing S. Received by: S. Date/Time: Carrier: Ormed by call Ormed by Voicemail In: Intact: Inta	l nor "X" analysis Custody is missing S: Received by: Currich: Carrier: Cormed by call ormed by Voicemail He: Hact: Intact: Charles: Charles: Char	l not "X" analysis Custody is missing S: Received by: C: Date/Time: C: Tamp./Cont.Rec./pH: C: Tracking #: Cormed by Call Cormed by Woicemail iormed by Voicemail iormed by Famil iormed by Voicemail
Custody is missing Custody is missing S. Received by: Date/Time: Carrier: Tracking #: Ormed by Call Ormed by Woicemail Inc: Is: Is: Is: Is: Is: Is to the marked for analysis. Logged per P# for V8260BTEX The per P#	Custody is missing I: Received by: I: Date/Time: I: Temp./Cont.Rec./pH: I: Carrier: I: Carrier: I: Carrier: Iorned by Call Iorned by Voicemail Intact: Interest of analysis. Logged per P# for V8260BTEX Intact: Interest of analysis. Logged per P# for V8260BTEX	Custody is missing S: Received by: S: Date/Time: Carrier: Corrier:	Custody is missing S: Received by: Carrier: C: Temp./Cont.Rec./pH: Cormed by call Cormed by Email Cormed by Voicemail Set of Marked for analysis. Logged per P# for V8260BTEX
S: Received by: S: Date/Time: S: Temp./Cont.Rec./pH: S: Carrier: Cormed by Colemail Sormed by Voicemail De: A: A: A: A: A: A: A: A: A:	S: Received by: S: Date/Time: S: Carrier: Corned by call Sormed by Voicemail 1e: Intact: Intact: Intact: Intact: Interes and by Second per P# for V8260BTEX The per P#	S: Received by: S: Date/Time: S: Temp./Cont.Rec./pH: S: Carrier: S: Tracking #: Somed by vail Somed by Voicemail Se: Starch 2021 2:04 Ph Starch 2021 2:04 Ph The continuated for analysis. Logged per P# for V8260BTEX The continuated for analysis. Logged per P# for V8260BTEX The continuated for analysis and the continuated for analysis. Logged per P# for V8260BTEX The continuated for analysis and the continuated for analysi	S: Received by: Date/Time: C: Temp./Cont.Rec./pH: C: Carrier: C: Tracking #: Cormed by Call Cormed by Voicemail Ine: Intact: Intact: C. Togged per P# for V8260BTEX
S: Date/Time: S: Temp./Cont.Rec./pH: S: Carrier: Corned by Colimal incomed by Voicemail iorned by Voicemail i	S: Date/Time: Carrier: Carrier: Tracking #: ormed by call ormed by Woicemail ie: Is: Is: Is: Is: Is: Is: Is: Is: Intact: Intact: Intact: Intact: Intact: Intact: Intact: Intact: Intact: Interpret	2: Date/Time: 3: Temp./Cont.Rec./pH: 3: Carrier: 4: Ormed by Voicemail 5: Ormed by Voicemail 6: Ormed by Voicemail 10: Is: 10: Is: 10: Intact: 10: Intac	2: Date/Time: 2: Temp./Cont.Rec./pH: 3: Carrier: 3: Carrier: 3: Carrier: 3: Cracking #: 3: Cormed by call 3: Cormed by Voicemail 3: Cormed by Voicemail 4: Cormed by Voicemail 5: Cormed by Voicemail 6: Cormed by Voicemail 7: Cormed by Voicemail 8: Cormed by Voicemail
2: Temp./Cont.Rec./pH:	S: Temp./Cont.Rec./pH:	2: Temp./Cont.Rec./pH:	2: Temp./Cont.Rec./pH:
Carrier: Cormed by call Cormed by Voicemail Cormed by Corm	Carrier:	25 March 2021 2:04 PM iormed by Voicemail lormed by Voicemail last: antact: antact: antact: antact: antact: aper P# per P# 25 March 2021 2:04 PM 25 March 2021 2:54 PM	2: Carrier:
ormed by Email ormed by Woicemail iormed by Voicemail ne: ls: ntact: ntact: t not marked for analysis. Logged per P# for V8260BTEX yd per P#	iormed by call iormed by Email iormed by Voicemail ie: ls: ls: ls: ntact: ntact: or not marked for analysis. Logged per P# for V8260BTEX per P#	is Tracking #: formed by call formed by Voicemail formed by Woicemail formed by Woice	ormed by Email formed by Voicemail formed for analysis. Logged per P# for V8260BTEX
iormed by call iormed by Email iormed by Voicemail se: Intact: Is: Is: Intact: Intact	iormed by call iormed by Brail iormed by Voicemail ior is: is: is: intact: int	ormed by call ormed by Pemail nract: and marked for analysis. Logged per P# for V8260BTEX per P# per P#	iormed by call iormed by Email iormed by Voicemail ne: ls: ls: at not marked for analysis. Logged per P# for V8260BTEX
formed by Email formed by Voicemail ne: lls: antact: antact: c not marked for analysis. Logged per P# for V8260BTEX per P#	iormed by Email iormed by Voicemail ie: ls: ntact: ntact: c not marked for analysis. Logged per P# for V8260BTEX per P#	formed by Email la: la: la: la: la: la: la:	formed by Email formed by Voicemail fe:
iormed by Voicemail ls: ls: ls: ls: ls on that ct: c not marked for analysis. Logged per P# for V8260BTEX per P#	iormed by Voicemail la: la: la: strong marked for analysis. Logged per P# for V8260BTEX per P#	analysis. Logged per P# for V8260BTEX 25 March 2021 2:04 PM 25 March 2021 2:54 PM	formed by Voicemail 1e:
ne: Is: Intact: Intact	ntact: ntact: c not marked for analysis. Logged per P# for V8260BTEX d per P#	ls:	ntact:
untact: slson c not marked for analysis. Logged per P# for V8260BTEX d per P#	untact:t not marked for analysis. Logged per P# for V8260BTEX -d per P#	18:	ns:
ntact: slson t not marked for analysis. Logged per P# for V8260BTEX d per P#	stront marked for analysis. Logged per P# for V8260BTEX d per P#	## 15 March 2021 2:04 PW 25 March 2021 2:04 PW 25 March 2021 2:04 PW 25 March 2021 2:54 PW 25	ntact: slson c not marked for analysis. Logged per P# for V8260BTEX
e not marked for analysis. Logged per P# for V8260BTEX d per P#	t not marked for analysis. Logged per P# for V8260BTEX d per P#	## 15 March 2021 2:04 PM 1	elson c not marked for analysis. Logged per P# for V8260BTEX
		25 March 2021 2:04 PM 25 March 2021 2:54 PM	
		25 March 2021 2:54 PN	rip blank not marked for analysis. Logged per P# for V8260BTEX
er P#	er P#	er P#	
ease log per P#	ease log per P#		
			¬ D T O
			lease log per P#

District I
1625 N. French Dr., Hobbs, NM 88240
Phone: (575) 393-6161 Fax: (575) 393-0720

District II 811 S. First St., Artesia, NM 88210 Phone: (575) 748-1283 Fax: (575) 748-9720

District III 1000 Rio Brazos Rd., Aztec, NM 87410 Phone:(505) 334-6178 Fax:(505) 334-6170

1220 S. St Francis Dr., Santa Fe, NM 87505 Phone:(505) 476-3470 Fax:(505) 476-3462

State of New Mexico Energy, Minerals and Natural Resources Oil Conservation Division 1220 S. St Francis Dr. **Santa Fe, NM 87505**

CONDITIONS

Action 38426

CONDITIONS

Operator:	OGRID:
DCP OPERATING COMPANY, LP	36785
370 17th Street, Suite 2500	Action Number:
Denver, CO 80202	38426
	Action Type:
	[UF-GWA] Ground Water Abatement (GROUND WATER ABATEMENT)

CONDITIONS

Created By	Condition	Condition Date
nvelez	Review of Second Quarter 2021 Groundwater Monitoring and Activities Summary Report: Content satisfactory 1. Follow recommendations stated within 2Q 2021 Groundwater Monitoring and Activities Summary Report. a. Continue quarterly groundwater monitoring and sampling at the monitoring locations illustrated on Figure 2 b. Continue monitoring and evaluation of the passive LNAPL skimmer and recovery system c. Continue quarterly EFR event(s) at monitoring wells MW-1 and MW-4 during the third quarter 2021	12/29/2021