Page 1 of 18

	- "8" - ") -
Incident ID	nAPP2206374276
District RP	
Facility ID	fAPP2201752272
Application ID	

# Closure

The responsible party must attach information demonstrating they have complied with all applicable closure requirements and any conditions or directives of the OCD. This demonstration should be in the form of a comprehensive report (electronic submittals in .pdf format are preferred) including a scaled site map, sampling diagrams, relevant field notes, photographs of any excavation prior to backfilling, laboratory data including chain of custody documents of final sampling, and a narrative of the remedial activities. Refer to 19.15.29.12 NMAC.

Closure Report Attachment Checklist: Each of the following ite	ems must be included in the closure report.		
☐ A scaled site and sampling diagram as described in 19.15.29.11 NMAC			
Photographs of the remediated site prior to backfill or photos of must be notified 2 days prior to liner inspection)	of the liner integrity if applicable (Note: appropriate OCD District office		
Laboratory analyses of final sampling (Note: appropriate ODC	District office must be notified 2 days prior to final sampling)		
☐ Description of remediation activities			
and regulations all operators are required to report and/or file certain may endanger public health or the environment. The acceptance of a	nediate contamination that pose a threat to groundwater, surface water, C-141 report does not relieve the operator of responsibility for tions. The responsible party acknowledges they must substantially aditions that existed prior to the release or their final land use in		
Printed Name: Laci Luig	Title: ESH Specialist		
Signature: QQC'	Date: 5/30/2022		
email: laci.luig@coterra.com	Telephone: (432) 208-3035		
OCD Only			
Received by: Robert Hamlet	Date: 6/29/2022		
	of liability should their operations have failed to adequately investigate and vater, human health, or the environment nor does not relieve the responsible or regulations.		
Closure Approved by: Robert Hamlet	Date: <u>6/29/2022</u>		
Printed Name: Robert Hamlet	Title: Environmental Specialist - Advanced		

District I
1625 N. French Dr., Hobbs, NM 88240
District II
811 S. First St., Artesia, NM 88210
District III
1000 Rio Brazos Road, Aztec, NM 87410
District IV
1220 S. St. Francis Dr., Santa Fe, NM 87505

State of New Mexico Energy Minerals and Natural Resources Department

Oil Conservation Division 1220 South St. Francis Dr. Santa Fe, NM 87505 Form C-141 Revised August 24, 2018 Submit to appropriate OCD District office

Incident ID	nAPP2206374276
District RP	
Facility ID	fAPP2201752272
Application ID	

# **Release Notification**

#### **Responsible Party**

Responsible Party: Cimarex Energy Co.		OGRID: 215099					
Contact Name: Laci Luig		Contact Telephone: (432) 571-7800					
Contact ema	il: laci.luig@	coterra.com			Incident #	(assigned by OCD)	nAPP2206374276
Contact mail Midland, TX		600 N Marienfel	d Street, Ste. 600	١	1		
			Location	n of R	delease So	ource	
Latitude 32.0	8031		(NAD 83 in a	decimal de	Longitude -	104.21810 nal places)	
Site Name: C	ottonwood I	Hills 32 State Cor	n		Site Type:	Battery	
Date Release	Discovered:	3/4/2022			API# (if app	licable)	
Unit Letter	Section	Township	Range		Coun	ity	7
M	32	25S	27E	Eddy	y		_
	Materia	Federal T	Nature an	nd Vo	lume of I		e volumes provided below)
Crude Oi		Volume Releas	ed (bbls) 50			Volume Reco	overed (bbls) 50
Noduced Produced	Water	Volume Releas	ed (bbls) 30			Volume Reco	overed (bbls) 30
		Is the concentrate produced water	ation of dissolved >10,000 mg/l?	chloride	e in the	Yes N	No
Condensa	ite	Volume Releas	ed (bbls)			Volume Reco	overed (bbls)
Natural Gas Volume Released (Mcf)				Volume Recovered (Mcf)			
Other (describe) Volume/Weight Released (provide units)			)	Volume/Weig	ght Recovered (provide units)		
and stop the	ss on a 250 s flow. Releas	separator broke.	and 30 barrels pr	oduced			te in the seat not allowing the ball to seal ent. All fluids were recovered, the

Page 3 of 18

Incident ID	nAPP2206374276
District RP	
Facility ID	fAPP2201752272
Application ID	

Was this a major		sponsible party consider this a major release?
release as defined by	Total amount of release is greater than	1 25 barrels.
19.15.29.7(A) NMAC?		
⊠ Yes □ No		
If YES, was immediate no	Lotice given to the OCD? By whom? To	o whom? When and by what means (phone, email, etc)?
By: Laci Luig	since given to the GGB. By whom:	whom: whom and of what means (phone, email, etc).
To: OCD Enviro, BLM		
By: Email		
	Initial	Response
The responsible	party must undertake the following actions immed	diately unless they could create a safety hazard that would result in injury
The source of the rele	ease has been stopped.	
	s been secured to protect human health	and the environment
I <u> </u>	•	or dikes, absorbent pads, or other containment devices.
		•
	ecoverable materials have been removed	<u> </u>
If all the actions described	d above have <u>not</u> been undertaken, expl	ain why:
Per 19.15.29.8 B. (4) NM	AC the responsible party may commen	ce remediation immediately after discovery of a release. If remediation
has begun, please attach	a narrative of actions to date. If remed	lial efforts have been successfully completed or if the release occurred
within a lined containmer	it area (see 19.15.29.11(A)(5)(a) NMAG	C), please attach all information needed for closure evaluation.
		the best of my knowledge and understand that pursuant to OCD rules and
		notifications and perform corrective actions for releases which may endanger the OCD does not relieve the operator of liability should their operations have
failed to adequately investig	ate and remediate contamination that pose a	threat to groundwater, surface water, human health or the environment. In
addition, OCD acceptance o and/or regulations.	f a C-141 report does not relieve the operator	or of responsibility for compliance with any other federal, state, or local laws
and/or regulations.		
Printed Name: Laci Luig_		Title: ESH Specialist
Signature:		Date: 3/4/2022
email: laci.luig@coterra.c	com	Telephone: (432) 208-3035
OCD Only		
Received by:Jocelyn	n Harimon	Date: 05/31/2022

nAPP2206374276

Incident ID District RP Facility ID fAPP2201752272 Application ID

#### **Site Assessment/Characterization**

This information must be provided to the appropriate district office no later than 90 days after the release discovery date.

What is the shallowest depth to groundwater beneath the area affected by the release?	_19 (ft bgs)		
Did this release impact groundwater or surface water?			
Are the lateral extents of the release within 300 feet of a continuously flowing watercourse or any other significant watercourse?			
Are the lateral extents of the release within 200 feet of any lakebed, sinkhole, or playa lake (measured from the ordinary high-water mark)?	☐ Yes ⊠ No		
Are the lateral extents of the release within 300 feet of an occupied permanent residence, school, hospital, institution, or church?	☐ Yes ⊠ No		
Are the lateral extents of the release within 500 horizontal feet of a spring or a private domestic fresh water well used by less than five households for domestic or stock watering purposes?	☐ Yes ⊠ No		
Are the lateral extents of the release within 1000 feet of any other fresh water well or spring?	☐ Yes ⊠ No		
Are the lateral extents of the release within incorporated municipal boundaries or within a defined municipal fresh water well field?			
Are the lateral extents of the release within 300 feet of a wetland?	☐ Yes ⊠ No		
Are the lateral extents of the release overlying a subsurface mine?	☐ Yes ⊠ No		
Are the lateral extents of the release overlying an unstable area such as karst geology?	⊠ Yes □ No		
Are the lateral extents of the release within a 100-year floodplain?	☐ Yes ⊠ No		
Did the release impact areas <b>not</b> on an exploration, development, production, or storage site?			
Attach a comprehensive report (electronic submittals in .pdf format are preferred) demonstrating the lateral and vertical extents of soil contamination associated with the release have been determined. Refer to 19.15.29.11 NMAC for specifics.			
Characterization Report Checklist: Each of the following items must be included in the report.			
Scaled site map showing impacted area, surface features, subsurface features, delineation points, and monitoring wells.  Field data  Data table of soil contaminant concentration data  Depth to water determination  Determination of water sources and significant watercourses within ⅓-mile of the lateral extents of the release  Boring or excavation logs  Photographs including date and GIS information  Topographic/Aerial maps  Laboratory data including chain of custody			

If the site characterization report does not include completed efforts at remediation of the release, the report must include a proposed remediation plan. That plan must include the estimated volume of material to be remediated, the proposed remediation technique, proposed sampling plan and methods, anticipated timelines for beginning and completing the remediation. The closure criteria for a release are contained in Table 1 of 19.15.29.12 NMAC, however, use of the table is modified by site- and release-specific parameters.

Received by OCD: 5/30/2022 3:29:10 PM Form C-141 State of New Mexico Page 4 Oil Conservation Division

	Page 5 of	18
Incident ID	nAPP2206374276	
District RP		
Facility ID	fAPP2201752272	
Application ID		

public health or the environment. The acceptance of a C-141 report by the failed to adequately investigate and remediate contamination that pose a the	otifications and perform corrective actions for releases which may endanger e OCD does not relieve the operator of liability should their operations have
Printed Name: Laci Luig	Title: ESH Specialist
Signature: \accidentermination \accidentermina	Date: 5/30/2022
email: laci.luig@coterra.com	Telephone: (432) 208-3035
OCD Only	
Received by:	Date:

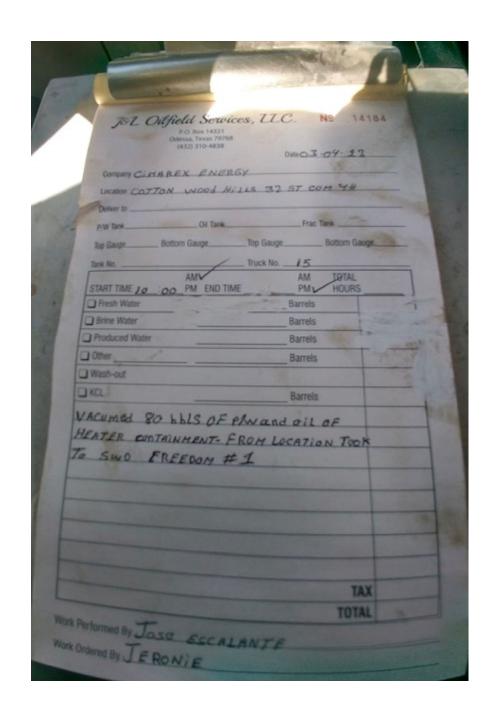
Page 6 of 18

	1 1180 0 0)
Incident ID	nAPP2206374276
District RP	
Facility ID	fAPP2201752272
Application ID	

# Closure

The responsible party must attach information demonstrating they have complied with all applicable closure requirements and any conditions or directives of the OCD. This demonstration should be in the form of a comprehensive report (electronic submittals in .pdf format are preferred) including a scaled site map, sampling diagrams, relevant field notes, photographs of any excavation prior to backfilling, laboratory data including chain of custody documents of final sampling, and a narrative of the remedial activities. Refer to 19.15.29.12 NMAC.

Closure Report Attachment Checklist: Each of the following	items must be included in the closure report.	
☐ A scaled site and sampling diagram as described in 19.15.29.11 NMAC		
Photographs of the remediated site prior to backfill or photos of the liner integrity if applicable (Note: appropriate OCD District office must be notified 2 days prior to liner inspection)		
Laboratory analyses of final sampling (Note: appropriate OD	C District office must be notified 2 days prior to final sampling)	
Description of remediation activities		
and regulations all operators are required to report and/or file certain may endanger public health or the environment. The acceptance of should their operations have failed to adequately investigate and rehuman health or the environment. In addition, OCD acceptance of compliance with any other federal, state, or local laws and/or regulatore, reclaim, and re-vegetate the impacted surface area to the coaccordance with 19.15.29.13 NMAC including notification with 19.15.29.13 NMA	ations. The responsible party acknowledges they must substantially onditions that existed prior to the release or their final land use in	
Printed Name: Laci Luig	Title: ESH Specialist	
Signature: \( \lambda \alpha \cdot \)	Date: 5/30/2022	
email: laci.luig@coterra.com	Telephone: (432) 208-3035	
OCD Only		
Received by:	Date:	
	of liability should their operations have failed to adequately investigate and water, human health, or the environment nor does not relieve the responsible /or regulations.	
Closure Approved by:	Date:	
Printed Name:	Title:	



From: Hamlet, Robert, EMNRD

To: Laci Luig

Cc: Bratcher, Mike, EMNRD; Nobui, Jennifer, EMNRD; Harimon, Jocelyn, EMNRD

Subject: RE: [EXTERNAL] nAPP2206374276 Cottonwood Hills 32 State Liner Inspection

**Date:** Friday, April 29, 2022 10:08:04 AM

Attachments: <u>image001.jpg</u>

image002.jpg 0.jpg

**WARNING:** This email originated from outside of Coterra Energy. Do not click links or open attachments unless you recognize the sender, are expecting the content and know it is safe.



Laci,

Thank you for the notification. Please include a copy of this and all notifications in the remedial and/or closure reports to ensure the notifications are documented in the project file.

Robert Hamlet • Environmental Specialist - Advanced

Environmental Bureau
EMNRD - Oil Conservation Division
811 S. First Street | Artesia, NM 88210
575.909.0302 | robert.hamlet@state.nm.us

http://www.emnrd.state.nm.us/OCD/



From: Enviro, OCD, EMNRD < OCD. Enviro@state.nm.us>

**Sent:** Friday, April 29, 2022 8:11 AM

To: Hamlet, Robert, EMNRD < Robert. Hamlet@state.nm.us>

Subject: Fw: [EXTERNAL] nAPP2206374276 Cottonwood Hills 32 State Liner Inspection

From: Laci Luig < Laci.Luig@coterra.com > Sent: Friday, April 29, 2022 7:23 AM

To: Enviro, OCD, EMNRD < OCD. Enviro@state.nm.us >; BLM NM CFO Spill

<<u>BLM\_NM\_CFO\_Spill@blm.gov</u>>

Subject: [EXTERNAL] nAPP2206374276 Cottonwood Hills 32 State Liner Inspection

CAUTION: This email originated outside of our organization. Exercise caution prior to clicking on

links or opening attachments.

Good morning,

A liner inspection at the Cimarex, Cottonwood Hills 32 State Battery has been scheduled for Tuesday, May 3<sup>rd</sup> at 9:30am (MST).

Incident ID: nAPP2206374276 Coordinates: 32.08036, -104.21858

Thank you,



Laci Luig | Environmental Safety & Health Specialist
T: 432.571.7810 | M: 432.208.3035 | laci.luig@coterra.com | www.coterra.com
Coterra Energy Inc. | 600 N. Marienfeld Street, Suite 600 | Midland, TX 79701

Coterra Energy Inc. is the result of the merger of Cimarex Energy Co. and Cabot Oil & Gas Corporation on October 1, 2021.

This message may contain confidential and/or privileged information. If you are not the addressee or authorized to receive this for the addressee, you must not use, copy, disclose or take any action based on this message or any information herein. If you have received this message in error, please advise the sender immediately by reply e-mail and delete this message.



# **Liner Integrity Certification**

The following serves to verify that the affected liner has been inspected and found to be in serviceable condition in accordance with 19.15.29.11 A.(5)(a)(i-ii) of the New Mexico Administrative Code.

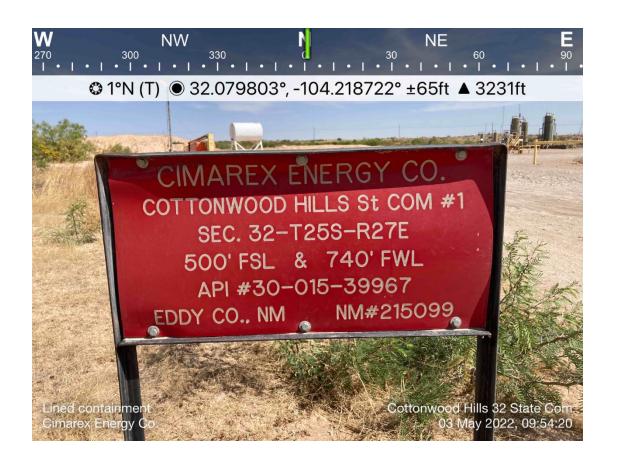
Facility ID: fAPP2201752272


Date: 5/3/2022

Incident ID(s): nAPP2206374276


- ☑ Responsible Party has visually inspected the liner.
- ✓ Liner remains intact and was able to contain the leak in question.
- At least two business days' notice was given to the appropriate division district office before conducting the liner inspection.
- ☑ Photographs illustrating liner integrity are included.







































District I
1625 N. French Dr., Hobbs, NM 88240
Phone: (575) 393-6161 Fax: (575) 393-0720 District II

811 S. First St., Artesia, NM 88210 Phone:(575) 748-1283 Fax:(575) 748-9720 District III

1000 Rio Brazos Rd., Aztec, NM 87410 Phone:(505) 334-6178 Fax:(505) 334-6170

1220 S. St Francis Dr., Santa Fe, NM 87505 Phone:(505) 476-3470 Fax:(505) 476-3462

**State of New Mexico Energy, Minerals and Natural Resources Oil Conservation Division** 1220 S. St Francis Dr. **Santa Fe, NM 87505** 

COMMENTS

Action 111820

#### **COMMENTS**

Operator:	OGRID:
CIMAREX ENERGY CO.	215099
600 N. Marienfeld Street	Action Number:
Midland, TX 79701	111820
	Action Type:
	[C-141] Release Corrective Action (C-141)

#### COMMENTS

Created By		Comment Date
jharimon	Initial to Closure	5/31/2022

District I
1625 N. French Dr., Hobbs, NM 88240
Phone: (575) 393-6161 Fax: (575) 393-0720

District II 811 S. First St., Artesia, NM 88210 Phone:(575) 748-1283 Fax:(575) 748-9720

District III 1000 Rio Brazos Rd., Aztec, NM 87410 Phone:(505) 334-6178 Fax:(505) 334-6170

1220 S. St Francis Dr., Santa Fe, NM 87505 Phone:(505) 476-3470 Fax:(505) 476-3462

**State of New Mexico Energy, Minerals and Natural Resources Oil Conservation Division** 1220 S. St Francis Dr. **Santa Fe, NM 87505** 

CONDITIONS

Action 111820

#### **CONDITIONS**

Operator:	OGRID:
CIMAREX ENERGY CO.	215099
600 N. Marienfeld Street	Action Number:
Midland, TX 79701	111820
	Action Type:
	[C-141] Release Corrective Action (C-141)

#### CONDITIONS

Created B	Condition	Condition Date
rhamlet	We have received your closure report and final C-141 for Incident #NAPP2206374276 COTTONWOOD HILLS 32 STATE COM BATTERY, thank you. This closure is approved.	6/29/2022