

July 25, 2022

District 1 New Mexico Oil Conservation Division 1625 North French Drive Hobbs, New Mexico 88240

Re: Closure Request Pork Pie State Com 704H Incident Number NAPP2204938905 Lea County, New Mexico

To Whom It May Concern:

Ensolum, LLC (Ensolum), on behalf of COG Operating, LLC (COG), has prepared this Closure Request to document excavation and soil sampling activities performed at the Pork Pie State Com 704H (Site). The purpose of the excavation and soil sampling activities was to address stained soil resulting from a crude oil flare fire at the Site. Based on the excavation activities and laboratory analytical results from the soil sampling events, COG is submitting this Closure Request, describing remediation that has occurred and requesting closure for Incident Number NAPP2204938905.

SITE DESCRIPTION AND RELEASE SUMMARY

The Site is located in Unit O, Section 15, Township 24 South, Range 35 East, in Lea County, New Mexico (32.21152° N, 103.35421° W) and is associated with oil and gas exploration and production operations on New Mexico State Land.

On February 4, 2022, high pressure fluids were pushed through the flare, resulting in approximately 0.037 barrels (bbls) of crude oil to release out of the flare. The released crude oil ignited and extinguished itself after reaching the ground. COG reported the release immediately via email to the New Mexico Oil Conservation Division (NMOCD) on February 7, 2022 and submitted a Release Notification Form C-141 (Form C-141) on February 18, 2022. The release was assigned Incident Number NAPP2204938905.

SITE CHARACTERIZATION AND CLOSURE CRITERIA

The Site was characterized according to Table 1, Closure Criteria for Soils Impacted by a Release, of Title 19, Chapter 15, Part 29, Section 12 (19.15.29.12) of the New Mexico Administrative Code (NMAC). Results from the characterization desktop review are presented on page 3 of the Form C-141, Site Assessment/Characterization. Potential site receptors are identified on Figure 1.

Depth to groundwater at the Site is estimated to be less than 50 feet below ground surface (bgs) based on the nearest groundwater well data. The closest permitted groundwater well with depth to groundwater data is United States Geological Survey (USGS) well 321249103211101, located approximately 767 feet northeast of the Site. The groundwater well has a reported depth to groundwater of 10 feet bgs and the total depth is unknown. Ground surface elevation at the groundwater well location is 3,345 feet above Pork Pie State Com 704H

E ENSOLUM

mean sea level (amsl), which is approximately 6 feet higher in elevation than the Site. All wells used for depth to groundwater determination are presented on Figure 1. The referenced well records are included in Attachment 1.

The closest continuously flowing or significant watercourse to the Site is a riverine, located approximately 670 feet west of the Site. The Site is greater than 200 feet from a lakebed, sinkhole, or playa lake and greater than 300 feet from an occupied residence, school, hospital, institution, church, or wetland. The Site is not within a 100-year floodplain or overlying a subsurface mine. The Site is less than 1,000 feet to a freshwater well. The Site is not underlain by unstable geology (low potential karst designation area). Site receptors are identified on Figure 1.

Based on the results of the Site Characterization, the following NMOCD Table 1 Closure Criteria (Closure Criteria) apply:

- Benzene: 10 milligrams per kilogram (mg/kg)
- Benzene, toluene, ethylbenzene, and total xylenes (BTEX): 50 mg/kg
- Total petroleum hydrocarbons (TPH): 100 mg/kg
- Chloride: 600 mg/kg

EXCAVATION AND SOIL SAMPLING ACTIVITIES AND ANALYTICAL RESULTS

On May 4, 2022, Ensolum personnel were at the Site to oversee excavation activities based on information provided on the Form C-141 and visible staining in the release area. Excavation activities were performed using a track-mounted backhoe, hand shovels, and a transport vehicle. To direct excavation activities, soil was field screened for volatile organic compounds (VOCs) and chloride utilizing a calibrated photoionization detector (PID) and Hach[®] chloride QuanTab[®] test strips, respectively. The excavation was completed to a depth of 1-foot bgs. Photographic documentation of the excavation activities is included in Appendix B.

Following removal of the stained soil, 5-point composite soil samples were collected every 200 square feet from the floor of the excavation. The 5-point composite samples were collected by placing five equivalent aliquots of soil into a 1-gallon, resealable plastic bag and homogenizing the samples by thoroughly mixing. Composite soil samples FS01 through FS03 were collected from the floor of the excavation at a depth of 1-foot bgs. Due to the shallow depth of the excavation, soil from the sidewalls was incorporated into the floor samples. The soil samples were handled and analyzed following the same procedures as described above. The excavation extent and soil sample locations are presented on Figure 2.

The excavation area measured approximately 525 square feet in areal extent. A total of approximately 10 cubic yards of stained soil was removed during the excavation activities. The soil was transported and properly disposed of at the R360 Facility in Hobbs, New Mexico.

Additionally, four lateral delineation soil samples (SS01 through SS04) were collected around the release extent at a depth of 0.5 feet bgs to confirm the lateral extent of the release.

Laboratory analytical results for excavation floor samples FS01 through FS03 and lateral delineation soil samples SS01 through SS04 indicated benzene, BTEX, TPH, and chloride concentrations were compliant with the Site Closure Criteria, which is the most stringent Table 1 Closure Criteria. Laboratory analytical results are summarized in Table 1 and the complete laboratory analytical reports are included as Appendix C.

Pork Pie State Com 704H

E ENSOLUM

CLOSURE REQUEST

Site assessment and excavation activities were conducted at the Site to address the February 4, 2022, crude oil flare fire release. Laboratory analytical results for the excavation soil samples, collected from the final excavation extent and lateral delineation soil samples, indicated benzene, BTEX, TPH, and chloride concentrations were compliant with the Site Closure Criteria. Based on the soil sample analytical results, no further remediation was required. COG will backfill the excavation with material purchased locally and recontour the Site to match pre-existing site conditions.

Excavation of stained soil has mitigated impacts at this Site. COG believes the remedial actions are protective of human health, the environment, and groundwater. As such, COG respectfully requests closure for Incident Number NAPP2204938905. The Final C-141 is included in Appendix E.

If you have any questions or comments, please contact Ms. Kalei Jennings at (817) 683-2503 or kjennings@ensolum.com.

Sincerely, Ensolum, LLC

Jennings

Kalei Jennings Senior Scientist

Daniel R. Moir, P.G. Senior Managing Geologist

cc: Charles Beauvais, COG Operating, LLC New Mexico State Land Office

Appendices:

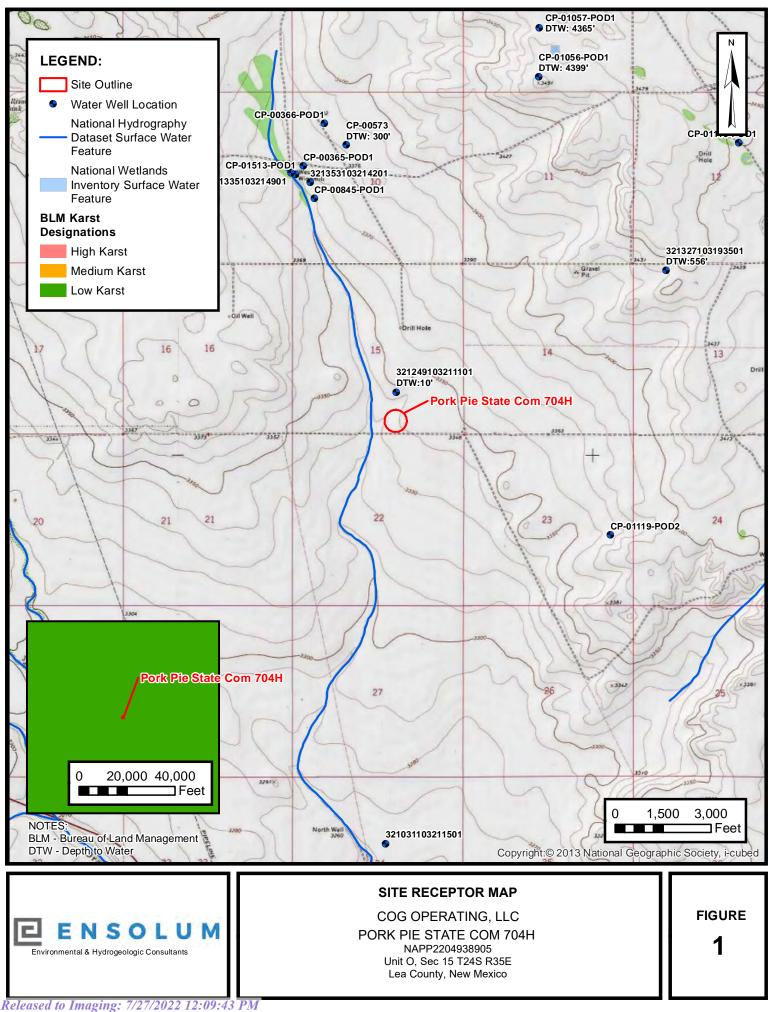
- Figure 1 Site Location Map
- Figure 2 Soil Sample Locations
- Table 1Soil Sample Analytical Results
- Appendix A Referenced Well Records
- Appendix B Photographic Log
- Appendix C Laboratory Analytical Reports & Chain-of-Custody Documentation
- Appendix D NMOCD Sample Notification
- Appendix E Final C-141




FIGURES

.

Received by OCD: 7/25/2022 4:13:12 PM







TABLES

•

Released to Imaging: 7/27/2022 12:09:43 PM

ENSOLUM

	TABLE 1 SOIL SAMPLE ANALYTICAL RESULTS Pork Pie State Com #704H COG Operating, LLC Lea County, New Mexico									
Sample I.D.	Sample Date	Sample Depth (feet bgs)	Benzene (mg/kg)	Total BTEX (mg/kg)	TPH GRO (mg/kg)	TPH DRO (mg/kg)	TPH ORO (mg/kg)	GRO+DRO (mg/kg)	Total TPH (mg/kg)	Chloride (mg/kg)
NMOCD Table 1 C	losure Criteria (NMAC 19.15.29)	10	50	NE	NE	NE	NE	100	600
				Excava	ation Floor Soil S	amples	•			•
FS01	05/04/2022	1	<0.000383	<0.00100	<15.0	<15.0	<15.0	<15.0	<15.0	13.8
FS02	05/04/2022	1	<0.000386	<0.00101	<15.0	<15.0	<15.0	<15.0	<15.0	8.48
FS03	05/04/2022	1	<0.000384	<0.00101	59.9	<15.0	26.1	59.9	86.0	181
				Del	ineation Soil Sam	ples				
SS01	07/19/2022	0.5	<0.00200	<0.00399	<50.0	<50.0	<50.0	<50.0	<50.0	7.24
SS02	07/19/2022	0.5	<0.00199	<0.00398	<49.9	<49.9	<49.9	<49.9	<49.9	9.98
SS03	07/19/2022	0.5	<0.00201	<0.00402	<50.0	<50.0	<50.0	<50.0	<50.0	12.1
SS04	07/19/2022	0.5	<0.00200	<0.00399	<50.0	<50.0	<50.0	<50.0	<50.0	<4.96

Notes:

bgs: below ground surface

mg/kg: milligrams per kilogram

NMOCD: New Mexico Oil Conservation Division

BTEX: Benzene, Toluene, Ethylbenzene, and Xylenes

Concentrations in bold exceed the NMOCD Table 1 Closure Criteria or reclamation standard where applicable.

GRO: Gasoline Range Organics
DRO: Diesel Range Organics
ORO: Oil Range Organics
TPH: Total Petroleum Hydrocarbon
* indicates sample was collected in area to be reclaimed after remediation is complete; reclamation standard for chloride in the top 4 feet is 600 mg/kg
Grey text represents samples that have been excavated

.



APPENDIX A

Referenced Well Records

Released to Imaging: 7/27/2022 12:09:43 PM



USGS Home Contact USGS Search USGS

National Water Information System: Web Interface

USGS Water Resources	(Cooperator Access)	Data Category:		Geographic Area:		
			\checkmark	United States	\checkmark	GO

Click to hideNews Bulletins

- Explore the NEW <u>USGS National Water Dashboard</u> interactive map to access realtime water data from over 13,500 stations nationwide.
- Full News 🔊

USGS 321249103211101 24S.35E.15.234

Available data for this site SUMMARY OF ALL AVAILABLE DATA 🗸 GO

Well Site

DESCRIPTION:

Latitude 32°12'49", Longitude 103°21'11" NAD27 Lea County, New Mexico , Hydrologic Unit 13070007 Well depth: not determined. Land surface altitude: 3,346 feet above NAVD88. Well completed in "Other aquifers" (N99990THER) national aquifer.

AVAILABLE DATA:

Data Type	Begin Date	End Date	Count
Field groundwater-level measurements	1968-06-12	1976-01-16	3
Revisions	Unavailable (site:0) (timese	eries:0)

OPERATION:

Record for this site is maintained by the USGS New Mexico Water Science Center Email questions about this site to <u>New Mexico Water Science Center Water-Data</u> <u>Inquiries</u>

<u>Questions about sites/data?</u> <u>Feedback on this web site</u> <u>Automated retrievals</u> <u>Help</u> <u>Data Tips</u> <u>Explanation of terms</u> <u>Subscribe for system changes</u> <u>News</u> Accessibility FOIA Privacy Policies and Notices

U.S. Department of the Interior | U.S. Geological Survey

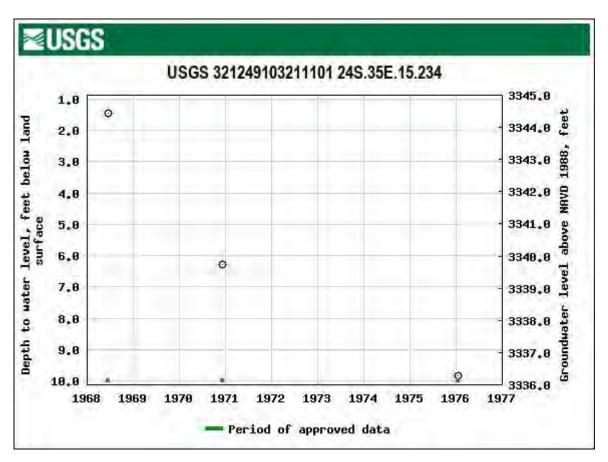
Title: NWIS Site Information for USA: Site Inventory URL: https://waterdata.usgs.gov/nwis/inventory? agency_code=USGS&site_no=321249103211101

Page Contact Information: <u>New Mexico Water Data Support Team</u> Page Last Modified: 2022-03-08 17:53:34 EST 0.27 0.26 vaww02



Page 11 of 50

Received by OCD: 7/25/2022 4:13:12 PM



F	WR File Nu	ımber	•• CP 005	73		Subbasin: CP	Cross Re	eference:	-	
	Primary Pu	rpose	: STK	72-12	-1 LIV	ESTOCK WATERING	Ē			
t image list	Primary St	atus:	PMT	PERN	ΛIT					
	Total Acres	:				Subfile: -			Header:	-
	Total Diver	sion:	3			Cause/Case: -				
cuments	x	vner:				E JAL PUBLIC LIBRA				
	s on File				atus		From/			
-	x	Fil	le/Act	Sta 1	atus 2	Transaction Desc.		Acres	Diversion 3	Consumptiv
g <u>et</u> images	x on File Trn # Doc	Fil 199:	le/Act 5-02-09	Sta 1 PMT	atus 2 APR	Transaction Desc. CP 00573	From/ To	Acres		Consumptive
g <u>et</u> images get images	x s on File Trn # Doc 474405 72121	Fil 199: NF 1	le/Act 5-02-09 994-11-28	Sta 1 PMT CHG	atus 2 APR PRC	Transaction Desc. CP 00573	From/ To T	Acres	3	Consumptiv
get images get images get images	x s on File Trn # Doc 474405 72121 474402 COW	Fil 199: NF 1 ¹ 1978	le/Act 5-02-09 994-11-28	Sta 1 PMT CHG	atus 2 APR PRC LOG	Transaction Desc. CP 00573 CP 00573 CP 00573	From/ To T T	Acres	3 0	Consumptiv

The data is furnished by the NMOSE/ISC and is accepted by the recipient with the expressed understanding that the OSE/ISC make no warranties, expressed or implied, concerning the accuracy, completeness, reliability, or suitability for any particular purpose of the data.

3/8/22 3:52 PM

WATER RIGHT SUMMARY



New Mexico Office of the State Engineer **Point of Diversion Summary**

			· •	s are 1=N rs are sm				MAD92 II	TM in meters)	
Well Tag	POD	Number		15 are sin 16 Q4				(NAD65 U X	Y	
i i i i i i i i i i i i i i i i i i i	CP 0		1	4 1	10	24S	0	654657	3567638* 🌍	
x Driller Lice	ense:	46	Driller	Compa	ny:	AB	BOTT E	BROTHERS	S COMPANY	
Driller Nai	me:	ABBOTT, MURI	RELL							
Drill Start	Date:	09/28/1978	Drill Fi	nish Da	te:	10	0/12/197	78 Pl	ug Date:	11/01/1978
Log File Da	ate:	10/19/1978	PCW R	cv Date	:			So	urce:	Shallow
Pump Type	e:		Pipe Dis	scharge	Size	:		Es	timated Yield:	20 GPM
Casing Size	e:	5.50	Depth V	Vell:		40	05 feet	De	epth Water:	300 feet
X	Wate	r Bearing Stratif	ications:	Ta	p E	ottom	Descr	iption		
				30)0	405	Sands	tone/Grave	/Conglomerate	
X		Casing Perf	orations:	To	p B	ottom				
				35	55	405				

*UTM location was derived from PLSS - see Help

The data is furnished by the NMOSE/ISC and is accepted by the recipient with the expressed understanding that the OSE/ISC make no warranties, expressed or implied, concerning the accuracy, completeness, reliability, usability, or suitability for any particular purpose of the data.

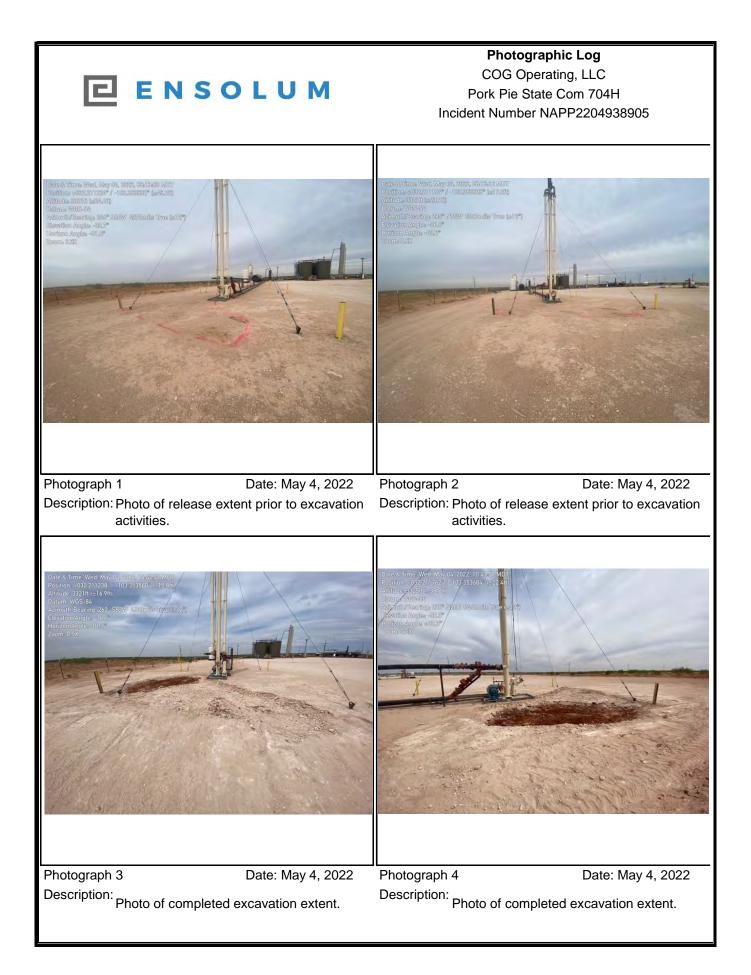
3/8/22 3:53 PM

POINT OF DIVERSION SUMMARY



APPENDIX B

Photographic Log





APPENDIX C

Laboratory Analytical Reports & Chain of Custody Documentation

Received by OCD: 7/25/2022 4:13:12 PM

🔅 eurofins

Environment Testing America

ANALYTICAL REPORT

Eurofins Midland 1211 W. Florida Ave Midland, TX 79701 Tel: (432)704-5440

Laboratory Job ID: 880-14492-1

Client Project/Site: Pork Pie State Com 704H

For:

Ensolum 705 W. Wadley Suite 210 Midland, Texas 79701

Attn: Kalei Jennings

VRAMER

Authorized for release by: 5/16/2022 11:44:15 AM

Jessica Kramer, Project Manager (432)704-5440 Jessica.Kramer@et.eurofinsus.com

This report has been electronically signed and authorized by the signatory. Electronic signature is intended to be the legally binding equivalent of a traditionally handwritten signature.

Results relate only to the items tested and the sample(s) as received by the laboratory.

Review your project results through Total Access Have a Question? Ask The Expert Visit us at: www.eurofinsus.com/Env Released to Imaging: 7/27/2022 12:09:43 PM

LINKS

Table of Contents

Cover Page	1
Table of Contents	2
Definitions/Glossary	3
Case Narrative	4
Client Sample Results	5
Surrogate Summary	8
QC Sample Results	9
QC Association Summary	12
Lab Chronicle	14
Certification Summary	15
Method Summary	16
Sample Summary	17
Chain of Custody	18
Receipt Checklists	19

Page 20 of 50

	Definitions/Glossary		
Client: Ensolum Project/Site: Po	n rk Pie State Com 704H	Job ID: 880-14492-1	
Qualifiers			k
GC VOA Qualifier	Qualifier Description		
U	Indicates the analyte was analyzed for but not detected.		
GC Semi VOA Qualifier	Qualifier Description		
	Result is less than the RL but greater than or equal to the MDL and the concentration is an approximate value.		
S1+	Surrogate recovery exceeds control limits, high biased.		
U	Indicates the analyte was analyzed for but not detected.		
HPLC/IC			
Qualifier	Qualifier Description		
U	Indicates the analyte was analyzed for but not detected.		
Glossary			
Abbreviation	These commonly used abbreviations may or may not be present in this report.		
¤	Listed under the "D" column to designate that the result is reported on a dry weight basis		
%R	Percent Recovery		
CFL	Contains Free Liquid		
CFU	Colony Forming Unit		
CNF	Contains No Free Liquid		
DER	Duplicate Error Ratio (normalized absolute difference)		
Dil Fac	Dilution Factor		
DL	Detection Limit (DoD/DOE)		
DL, RA, RE, IN	Indicates a Dilution, Re-analysis, Re-extraction, or additional Initial metals/anion analysis of the sample		
DLC	Decision Level Concentration (Radiochemistry)		
EDL	Estimated Detection Limit (Dioxin)		
LOD	Limit of Detection (DoD/DOE)		
LOQ	Limit of Quantitation (DoD/DOE)		
MCL	EPA recommended "Maximum Contaminant Level"		
MDA	Minimum Detectable Activity (Radiochemistry)		
MDC	Minimum Detectable Concentration (Radiochemistry)		
MDL	Method Detection Limit		
ML MPN	Minimum Level (Dioxin) Most Probable Number		
MQL	Most Probable Number		
NC	Not Calculated		
ND	Not Calculated Not Detected at the reporting limit (or MDL or EDL if shown)		
NEG	Not Detected at the reporting infinit (of MDE of EDE if Shown) Negative / Absent		
POS	Positive / Present		
PQL	Practical Quantitation Limit		
PRES	Presumptive		
QC	Quality Control		
RER	Relative Error Ratio (Radiochemistry)		
RL	Reporting Limit or Requested Limit (Radiochemistry)		
RPD	Relative Percent Difference, a measure of the relative difference between two points		
TEF	Toxicity Equivalent Factor (Dioxin)		
TEQ	Toxicity Equivalent Quotient (Dioxin)		
TNTC	Too Numerous To Count		

TNTC Too Numerous To Count

Job ID: 880-14492-1

Laboratory: Eurofins Midland

Narrative

Job Narrative 880-14492-1

Receipt

The samples were received on 5/6/2022 10:35 AM. Unless otherwise noted below, the samples arrived in good condition, and, where required, properly preserved and on ice. The temperature of the cooler at receipt time was 4.0°C

GC VOA

No additional analytical or quality issues were noted, other than those described above or in the Definitions/ Glossary page.

GC Semi VOA

Method 8015MOD_NM: The method blank for preparation batch 880-25059 and analytical batch 880-25068 contained <AffectedAnalytes> above the method detection limit. This target analyte concentration was less than the reporting limit (RL); therefore, re-extraction and/or re-analysis of samples was not performed.

Method 8015MOD_NM: Surrogate recovery for the following sample was outside control limits: (LCSD 880-25059/3-A). Evidence of matrix interferences is not obvious.

No additional analytical or quality issues were noted, other than those described above or in the Definitions/ Glossary page.

HPLC/IC

Method 300_ORGFM_28D: The matrix spike / matrix spike duplicate (MS/MSD) recoveries and precision for preparation batch 880-24971 and analytical batch 880-25317 were outside control limits. Sample matrix interference and/or non-homogeneity are suspected because the associated laboratory control sample / laboratory sample control duplicate (LCS/LCSD) precision was within acceptance limits.

No additional analytical or quality issues were noted, other than those described above or in the Definitions/ Glossary page.

RL

0.00199

0.00199

Unit

0.000383 mg/Kg

0.000453 mg/Kg

D

Prepared

05/11/22 09:22

05/11/22 09:22

Job ID: 880-14492-1

Client: Ensolum Project/Site: Pork Pie State Com 704H

Method: 8021B - Volatile Organic Compounds (GC)

Result Qualifier

<0.000383 U

<0.000453 U

Client Sample ID: FS01

Date Collected: 05/04/22 10:27 Date Received: 05/06/22 10:35

Sample Depth: 1'

Analyte

Benzene

Toluene

Lab Sample ID: 880-14492-1

Analyzed

05/13/22 20:35

05/13/22 20:35

Matrix: Solid

Dil Fac

1

1

Ethylbenzene	<0.000562	U	0.00199	0.000562	mg/Kg		05/11/22 09:22	05/13/22 20:35	1
m-Xylene & p-Xylene	<0.00100	U	0.00398	0.00100	mg/Kg		05/11/22 09:22	05/13/22 20:35	1
o-Xylene	<0.000342	U	0.00199	0.000342	mg/Kg		05/11/22 09:22	05/13/22 20:35	1
Xylenes, Total	<0.00100	U	0.00398	0.00100	mg/Kg		05/11/22 09:22	05/13/22 20:35	1
Surrogate	%Recovery	Qualifier	Limits				Prepared	Analyzed	Dil Fac
4-Bromofluorobenzene (Surr)	98		70 - 130				05/11/22 09:22	05/13/22 20:35	1
1,4-Difluorobenzene (Surr)	103		70 - 130				05/11/22 09:22	05/13/22 20:35	1
Method: Total BTEX - Total BTEX	Calculation								
Analyte	Result	Qualifier	RL		Unit	D	Prepared	Analyzed	Dil Fac
Total BTEX	<0.00100	U	0.00398	0.00100	mg/Kg			05/14/22 16:04	1
- Method: 8015 NM - Diesel Range	Organics (DR	O) (GC)							
Analyte	Result	Qualifier	RL		Unit	D	Prepared	Analyzed	Dil Fac
Total TPH	<15.0	U	49.9	15.0	mg/Kg			05/09/22 12:05	1
- Method: 8015B NM - Diesel Rang	e Organics (D	RO) (GC)							
Analyte		Qualifier	RL		Unit	D	Prepared	Analyzed	Dil Fac
Gasoline Range Organics	<15.0	U	49.9	15.0	mg/Kg		05/09/22 08:51	05/09/22 13:36	1
(GRO)-C6-C10 Diesel Range Organics (Over	<15.0		49.9	15.0	mg/Kg		05/09/22 08:51	05/09/22 13:36	1
C10-C28)	10.0	0	40.0	10.0	mg/rtg		00/03/22 00:01	00/03/22 10:00	
Oll Range Organics (Over C28-C36)	<15.0	U	49.9	15.0	mg/Kg		05/09/22 08:51	05/09/22 13:36	1
Total TPH	<15.0	U	49.9	15.0	mg/Kg		05/09/22 08:51	05/09/22 13:36	1
Surrogate	%Recovery	Qualifier	Limits				Prepared	Analyzed	Dil Fac
1-Chlorooctane	109		70 - 130				05/09/22 08:51	05/09/22 13:36	1
o-Terphenyl	108		70 - 130				05/09/22 08:51	05/09/22 13:36	1
- Method: 300.0 - Anions, Ion Chro	matography -	Soluble							
Analyte	Result	Qualifier	RL		Unit	D	Prepared	Analyzed	Dil Fac
Chloride	13.8		5.00	0.858	mg/Kg			05/11/22 15:16	1
Client Sample ID: FS02							Lab Sam	ple ID: 880-1	4492-2
Date Collected: 05/04/22 10:29									x: Solid
Date Received: 05/06/22 10:35									

Method: 8021B - Volatile Or	ganic Compounds (GC)							
Analyte	Result	Qualifier	RL		Unit	D	Prepared	Analyzed	Dil Fac
Benzene	<0.000386	U	0.00200	0.000386	mg/Kg		05/11/22 09:22	05/13/22 21:53	1
Toluene	<0.000457	U	0.00200	0.000457	mg/Kg		05/11/22 09:22	05/13/22 21:53	1
Ethylbenzene	<0.000566	U	0.00200	0.000566	mg/Kg		05/11/22 09:22	05/13/22 21:53	1
m-Xylene & p-Xylene	<0.00101	U	0.00401	0.00101	mg/Kg		05/11/22 09:22	05/13/22 21:53	1
o-Xylene	<0.000345	U	0.00200	0.000345	mg/Kg		05/11/22 09:22	05/13/22 21:53	1
Xylenes, Total	<0.00101	U	0.00401	0.00101	mg/Kg		05/11/22 09:22	05/13/22 21:53	1

Eurofins Midland

Released to Imaging: 7/27/2022 12:09:43 PM

5/16/2022

Client: Ensolum

5

Job ID: 880-14492-1

Client Sample ID: FS02							Lab Sam	ple ID: 880-1	4492-2
Date Collected: 05/04/22 10:29								Matri	x: Solid
Date Received: 05/06/22 10:35									
Sample Depth: 1'									
• •									
Surrogate	%Recovery	Qualifier	Limits				Prepared	Analyzed	Dil Fac
4-Bromofluorobenzene (Surr)			70 - 130				05/11/22 09:22	05/13/22 21:53	1
1,4-Difluorobenzene (Surr)	101		70 - 130				05/11/22 09:22	05/13/22 21:53	1
Method: Total BTEX - Total BTEX	(Calculation								
Analyte		Qualifier	RL		Unit	D	Prepared	Analyzed	Dil Fac
Total BTEX	<0.00101		0.00401	0.00101			Toparoa	05/14/22 16:04	1
Method: 8015 NM - Diesel Range						_			
Analyte		Qualifier	RL		Unit	D	Prepared	Analyzed	Dil Fac
Total TPH	<15.0	U	50.0	15.0	mg/Kg			05/09/22 12:05	1
Method: 8015B NM - Diesel Rang	ge Organics (D	RO) (GC)							
Analyte	Result	Qualifier	RL		Unit	D	Prepared	Analyzed	Dil Fa
Gasoline Range Organics (GRO)-C6-C10	<15.0	U	50.0	15.0	mg/Kg		05/09/22 08:51	05/09/22 13:57	
Diesel Range Organics (Over C10-C28)	<15.0	U	50.0	15.0	mg/Kg		05/09/22 08:51	05/09/22 13:57	
Oll Range Organics (Over C28-C36)	<15.0	U	50.0	15.0	mg/Kg		05/09/22 08:51	05/09/22 13:57	
Total TPH	<15.0	U	50.0		mg/Kg		05/09/22 08:51	05/09/22 13:57	1
Surrogate	%Recovery	Qualifier	Limits				Prepared	Analyzed	Dil Fac
1-Chlorooctane			70 - 130				05/09/22 08:51	05/09/22 13:57	
o-Terphenyl	117		70 - 130				05/09/22 08:51	05/09/22 13:57	÷
Method: 300.0 - Anions, Ion Chro	matography -	Soluble							
Analyte		Qualifier	RL		Unit	D	Prepared	Analyzed	Dil Fac
Chloride	8.48		5.00	0.858	mg/Kg			05/11/22 15:26	1
lient Sample ID: FS03							l ah Sam	ple ID: 880-1	1102-7
							Lab Sam	-	
ate Collected: 05/04/22 10:20								watri	x: Solid
ate Received: 05/06/22 10:35 ample Depth: 1'									
Method: 8021B - Volatile Organic		· · · ·				_	_		
Analyte		Qualifier	RL		Unit	<u>D</u>	Prepared	Analyzed	Dil Fac
Benzene	< 0.000384		0.00200	0.000384			05/11/22 09:22	05/13/22 22:19	1
Toluene	< 0.000455		0.00200	0.000455			05/11/22 09:22	05/13/22 22:19	1
Ethylbenzene	<0.000564		0.00200	0.000564			05/11/22 09:22	05/13/22 22:19	1
m-Xylene & p-Xylene	<0.00101		0.00399	0.00101			05/11/22 09:22	05/13/22 22:19	1
o-Xylene	<0.000343		0.00200	0.000343			05/11/22 09:22	05/13/22 22:19	1
Xylenes, Total	<0.00101	U	0.00399	0.00101	mg/Kg		05/11/22 09:22	05/13/22 22:19	1
Surrogate	%Recovery	Qualifier	Limits				Prepared	Analyzed	Dil Fac
4-Bromofluorobenzene (Surr)	105		70 - 130				05/11/22 09:22	05/13/22 22:19	1

Method: Total BTEX - Total BTEX C	Calculation							
Analyte	Result	Qualifier	RL	Unit	D	Prepared	Analyzed	Dil Fac
Total BTEX	<0.00101	U	0.00399	0.00101 mg/ł	(g		05/14/22 16:04	1

70 - 130

96

Eurofins Midland

05/11/22 09:22 05/13/22 22:19

1,4-Difluorobenzene (Surr)

1

Job ID: 880-14492-1

Matrix: Solid

5

Lab Sample ID: 880-14492-3

Client: Ensolum Project/Site: Pork Pie State Com 704H

Client	Sample	ID: FS03
--------	--------	----------

Date Collected: 05/04/22 10:20 Date Received: 05/06/22 10:35

Date Received:	05/06/22
Sample Depth:	1'

Analyte	Result	Qualifier	RL		Unit	D	Prepared	Analyzed	Dil Fac
Total TPH	86.0		49.9	15.0	mg/Kg			05/09/22 12:05	1
Method: 8015B NM - Diesel Ra	nge Organics (D	RO) (GC)							
Analyte	Result	Qualifier	RL		Unit	D	Prepared	Analyzed	Dil Fac
Gasoline Range Organics (GRO)-C6-C10	59.9		49.9	15.0	mg/Kg		05/06/22 14:38	05/08/22 05:45	1
Diesel Range Organics (Over C10-C28)	<15.0	U	49.9	15.0	mg/Kg		05/06/22 14:38	05/08/22 05:45	1
Oll Range Organics (Over C28-C36)	26.1	J	49.9	15.0	mg/Kg		05/06/22 14:38	05/08/22 05:45	1
Total TPH	86.0		49.9	15.0	mg/Kg		05/06/22 14:38	05/08/22 05:45	1
Surrogate	%Recovery	Qualifier	Limits				Prepared	Analyzed	Dil Fac
1-Chlorooctane	102		70 - 130				05/06/22 14:38	05/08/22 05:45	1
o-Terphenyl	112		70 - 130				05/06/22 14:38	05/08/22 05:45	1
Method: 300.0 - Anions, Ion Cl	romatography -	Soluble							
Analyte	Result	Qualifier	RL		Unit	D	Prepared	Analyzed	Dil Fac
Chloride			4.96	0.851	mg/Kg			05/11/22 15:35	1

Eurofins Midland

Released to Imaging: 7/27/2022 12:09:43 PM

Method: 8021B - Volatile Organic Compounds (GC) Matrix: Solid

-			
		BFB1	DFBZ1
Lab Sample ID	Client Sample ID	(70-130)	(70-130)
880-14491-A-1-E MS	Matrix Spike	109	104
880-14491-A-1-F MSD	Matrix Spike Duplicate	87	99
880-14492-1	FS01	98	103
880-14492-2	FS02	115	101
880-14492-3	FS03	105	96
LCS 880-25310/1-A	Lab Control Sample	95	101
LCSD 880-25310/2-A	Lab Control Sample Dup	96	107
MB 880-25310/5-A	Method Blank	74	96
Surrogate Legend			

BFB = 4-Bromofluorobenzene (Surr)

DFBZ = 1,4-Difluorobenzene (Surr)

Method: 8015B NM - Diesel Range Organics (DRO) (GC)

Matrix: Solid

		1CO1	OTPH1
Lab Sample ID	Client Sample ID	(70-130)	(70-130)
880-14491-A-1-C MS	Matrix Spike	96	85
880-14491-A-1-D MSD	Matrix Spike Duplicate	99	87
880-14492-1	FS01	109	108
880-14492-2	FS02	114	117
880-14492-3	FS03	102	112
890-2276-A-1-D MS	Matrix Spike	89	86
890-2276-A-1-E MSD	Matrix Spike Duplicate	89	84
LCS 880-24992/2-A	Lab Control Sample	102	107
LCS 880-25059/2-A	Lab Control Sample	118	106
LCSD 880-24992/3-A	Lab Control Sample Dup	108	114
LCSD 880-25059/3-A	Lab Control Sample Dup	137 S1+	120
MB 880-24992/1-A	Method Blank	101	115
MB 880-25059/1-A	Method Blank	95	96

Surrogate Legend

1CO = 1-Chlorooctane

OTPH = o-Terphenyl

Job ID: 880-14492-1

Prep Type: Total/NA

Prep Type: Total/NA

2 3 4 5 6 7

Eurofins Midland

QC Sample Results

MB MB

		Job ID: 880-	14492-1	2
				3
	Client Sa	mple ID: Metho Prep Type: 1	Total/NA	4
		Prep Batch	n: 25310	5
D	Prepared	Analyzed	Dil Fac	
_	05/11/22 09:22	05/13/22 11:47	1	6
	05/11/22 09:22	05/13/22 11:47	1	
	05/11/22 09:22	05/13/22 11:47	1	7
	05/11/22 09:22	05/13/22 11:47	1	
	05/11/22 09:22	05/13/22 11:47	1	8
	05/11/22 09:22	05/13/22 11:47	1	
				9
	Prepared	Analyzed	Dil Fac	
	05/11/22 09:22	05/13/22 11:47	1	10
	05/11/22 09:22	05/13/22 11:47	1	
С	lient Sample I	D: Lab Control	Sample	11
	-	Prep Type: 1 Prep Batch		12

Lab Sample ID: MB 880-25310/5-A

Matrix: Solid Analysis Batch: 25497

Analyte	Result	Qualifier	RL		Unit	D	Prepared	Analyzed	Dil Fac
Benzene	<0.000385	U	0.00200	0.000385	mg/Kg		05/11/22 09:22	05/13/22 11:47	1
Toluene	<0.000456	U	0.00200	0.000456	mg/Kg		05/11/22 09:22	05/13/22 11:47	1
Ethylbenzene	<0.000565	U	0.00200	0.000565	mg/Kg		05/11/22 09:22	05/13/22 11:47	1
m-Xylene & p-Xylene	<0.00101	U	0.00400	0.00101	mg/Kg		05/11/22 09:22	05/13/22 11:47	1
o-Xylene	<0.000344	U	0.00200	0.000344	mg/Kg		05/11/22 09:22	05/13/22 11:47	1
Xylenes, Total	<0.00101	U	0.00400	0.00101	mg/Kg		05/11/22 09:22	05/13/22 11:47	1
	МВ	МВ							
Surrogate	%Recovery	Qualifier	Limits				Prepared	Analyzed	Dil Fac
4-Bromofluorobenzene (Surr)	74		70 _ 130				05/11/22 09:22	05/13/22 11:47	1
1,4-Difluorobenzene (Surr)	96		70 _ 130				05/11/22 09:22	05/13/22 11:47	1

Lab Sample ID: LCS 880-25310/1-A Matrix: Solid

Analysis Batch: 25497

	Spike	LCS	LCS				%Rec	
Analyte	Added	Result	Qualifier	Unit	D	%Rec	Limits	
Benzene	0.100	0.1103		mg/Kg		110	70 - 130	
Toluene	0.100	0.1036		mg/Kg		104	70 - 130	
Ethylbenzene	0.100	0.09909		mg/Kg		99	70 - 130	
m-Xylene & p-Xylene	0.200	0.1991		mg/Kg		100	70 - 130	
o-Xylene	0.100	0.09989		mg/Kg		100	70 - 130	

	LCS	LCS	
Surrogate	%Recovery	Qualifier	Limits
4-Bromofluorobenzene (Surr)	95		70 - 130
1,4-Difluorobenzene (Surr)	101		70 - 130

Lab Sample ID: LCSD 880-25310/2-A

Matrix: Solid

Analysis Batch: 25497							Prep	Batch:	25310
	Spike	LCSD	LCSD				%Rec		RPD
Analyte	Added	Result	Qualifier	Unit	D	%Rec	Limits	RPD	Limit
Benzene	0.100	0.1099		mg/Kg		110	70 - 130	0	35
Toluene	0.100	0.1003		mg/Kg		100	70 - 130	3	35
Ethylbenzene	0.100	0.1019		mg/Kg		102	70 - 130	3	35
m-Xylene & p-Xylene	0.200	0.2070		mg/Kg		103	70 - 130	4	35
o-Xylene	0.100	0.09990		mg/Kg		100	70 - 130	0	35

	LCSD	LCSD	
Surrogate	%Recovery	Qualifier	Limits
4-Bromofluorobenzene (Surr)	96		70 - 130
1,4-Difluorobenzene (Surr)	107		70 - 130

Client Sample ID: Lab Control Sample Dup

Prep Type: Total/NA

QC Sample Results

Client: Ensolum Project/Site: Pork Pie State Com 704H

Method: 8015B NM - Diesel Range Organics (DRO) (GC)

Lab Sample ID: MB 880-24992	2/1 -A											Client Sa	mple ID: Me	thod	Blank
Matrix: Solid													Prep Typ		
Analysis Batch: 25017													Prep B		
-		MB	МВ												
Analyte	Re	sult	Qualifier		RL			Unit		D	P	repared	Analyzed		Dil Fac
Gasoline Range Organics	<1	15.0	U		50.0		15.0	mg/Kg		_	05/0	6/22 14:38	05/07/22 21:	59	1
(GRO)-C6-C10															
Diesel Range Organics (Over	<1	15.0	U		50.0		15.0	mg/Kg			05/0	6/22 14:38	05/07/22 21:	59	1
C10-C28) Oll Range Organics (Over C28-C36)	<1	15.0			50.0		15.0	mg/Kg			05/0	6/22 14:38	05/07/22 21:	59	1
Total TPH		15.0			50.0			mg/Kg				6/22 14:38	05/07/22 21:		
		10.0	0		50.0		15.0	iiig/itg			00/0	0/22 14.00	05/01/22 21.	55	
		MВ	МВ												
Surrogate	%Recov	very	Qualifier	Lim	its						P	repared	Analyzed		Dil Fac
1-Chlorooctane		101		70 -	130						05/0	6/22 14:38	05/07/22 21:	59	1
o-Terphenyl		115		70 -	130						05/0	6/22 14:38	05/07/22 21:	59	1
										_					
Lab Sample ID: LCS 880-2499)2/2-A									C	lient	Sample	D: Lab Con		
Matrix: Solid													Prep Typ		
Analysis Batch: 25017				Cuilco		LCS	LCS						Prep B	atch:	24992
Awahata				Spike					11		_	0/ D	%Rec		
Analyte Gasoline Range Organics				Added 1000		Result 1095	Qua	lifier	Unit		<u>D</u>	%Rec	Limits		
(GRO)-C6-C10				1000		1095			mg/Kg			109	70 - 130		
Diesel Range Organics (Over				1000		926.5			mg/Kg			93	70 - 130		
C10-C28)									5 5						
	LCS														
Summamoto				l insite											
Surrogate 1-Chlorooctane	%Recovery 102	Qua	imer	Limits 70 - 130	-										
	102			10-130											
	107			70 130											
o-Terphenyl	107			70 - 130											
				70 - 130					Cli	ient	Sam	ple ID: L	ab Control S	Samp	le Dup
Lab Sample ID: LCSD 880-249				70 - 130					Cli	ient	Sam	iple ID: L	ab Control S Prep Typ		
Lab Sample ID: LCSD 880-249 Matrix: Solid				70 - 130					Cli	ient	Sam	iple ID: L	Ргер Тур	e: To	otal/NA
Lab Sample ID: LCSD 880-249				70 ₋ 130 Spike		LCSD	LCS	D	Cli	ient	Sam	iple ID: Li		e: To	otal/NA
Lab Sample ID: LCSD 880-249 Matrix: Solid						LCSD Result			Cli Unit	ient	Sam D	ple ID: La %Rec	Prep Typ Prep B	e: To	otal/NA 24992
Lab Sample ID: LCSD 880-249 Matrix: Solid Analysis Batch: 25017				Spike						ient			Prep Typ Prep B %Rec	e: To atch:	otal/NA 24992 RPD
Lab Sample ID: LCSD 880-249 Matrix: Solid Analysis Batch: 25017 Analyte				Spike Added		Result			Unit	ient		%Rec	Prep Typ Prep B %Rec Limits	e: To atch: RPD	otal/NA 24992 RPD Limit
Lab Sample ID: LCSD 880-249 Matrix: Solid Analysis Batch: 25017 Analyte Gasoline Range Organics (GRO)-C6-C10 Diesel Range Organics (Over				Spike Added		Result			Unit	ient		%Rec	Prep Typ Prep B %Rec Limits	e: To atch: RPD	otal/NA 24992 RPD Limit
Lab Sample ID: LCSD 880-249 Matrix: Solid Analysis Batch: 25017 Analyte Gasoline Range Organics (GRO)-C6-C10				Spike Added 1000		Result 1087			Unit mg/Kg	ient		%Rec	Prep Typ Prep B %Rec Limits 70 - 130	e: To atch: RPD 1	24992 RPD Limit 20
Lab Sample ID: LCSD 880-249 Matrix: Solid Analysis Batch: 25017 Analyte Gasoline Range Organics (GRO)-C6-C10 Diesel Range Organics (Over		LCS		Spike Added 1000		Result 1087			Unit mg/Kg	ient		%Rec	Prep Typ Prep B %Rec Limits 70 - 130	e: To atch: RPD 1	24992 RPD Limit 20
Lab Sample ID: LCSD 880-249 Matrix: Solid Analysis Batch: 25017 Analyte Gasoline Range Organics (GRO)-C6-C10 Diesel Range Organics (Over	992/3-A			Spike Added 1000		Result 1087			Unit mg/Kg	ient		%Rec	Prep Typ Prep B %Rec Limits 70 - 130	e: To atch: RPD 1	24992 RPD Limit 20
Lab Sample ID: LCSD 880-249 Matrix: Solid Analysis Batch: 25017 Analyte Gasoline Range Organics (GRO)-C6-C10 Diesel Range Organics (Over C10-C28)	992/3-A			Spike Added 1000 1000		Result 1087			Unit mg/Kg	ient		%Rec	Prep Typ Prep B %Rec Limits 70 - 130	e: To atch: RPD 1	24992 RPD Limit 20
Lab Sample ID: LCSD 880-249 Matrix: Solid Analysis Batch: 25017 Analyte Gasoline Range Organics (GRO)-C6-C10 Diesel Range Organics (Over C10-C28) Surrogate	992/3-A LCSD %Recovery			Spike Added 1000 1000 Limits		Result 1087			Unit mg/Kg	ient		%Rec	Prep Typ Prep B %Rec Limits 70 - 130	e: To atch: RPD 1	24992 RPD Limit 20
Lab Sample ID: LCSD 880-249 Matrix: Solid Analysis Batch: 25017 Analyte Gasoline Range Organics (GRO)-C6-C10 Diesel Range Organics (Over C10-C28) Surrogate 1-Chlorooctane o-Terphenyl	2992/3-A <i>LCSD</i> %Recovery 108 114			Spike Added 1000 1000 Limits 70 - 130		Result 1087			Unit mg/Kg	ient	<u>D</u>	%Rec	Prep Typ Prep B %Rec Limits 70 - 130 70 - 130	e: To atch: <u>RPD</u> 1	24992 RPD Limit 20 20
Lab Sample ID: LCSD 880-249 Matrix: Solid Analysis Batch: 25017 Analyte Gasoline Range Organics (GRO)-C6-C10 Diesel Range Organics (Over C10-C28) Surrogate 1-Chlorooctane o-Terphenyl Lab Sample ID: MB 880-25059	2992/3-A <i>LCSD</i> %Recovery 108 114			Spike Added 1000 1000 Limits 70 - 130		Result 1087			Unit mg/Kg	ient	<u>D</u>	%Rec	Prep Typ Prep B %Rec Limits 70 - 130 70 - 130	e: To atch: <u>RPD</u> 1 1	Blank
Lab Sample ID: LCSD 880-249 Matrix: Solid Analysis Batch: 25017 Analyte Gasoline Range Organics (GRO)-C6-C10 Diesel Range Organics (Over C10-C28) Surrogate 1-Chlorooctane o-Terphenyl Lab Sample ID: MB 880-25059 Matrix: Solid	2992/3-A <i>LCSD</i> %Recovery 108 114			Spike Added 1000 1000 Limits 70 - 130		Result 1087			Unit mg/Kg	ient	<u>D</u>	%Rec	Prep Typ Prep B %Rec Limits 70 - 130 70 - 130	ethod	Blank
Lab Sample ID: LCSD 880-249 Matrix: Solid Analysis Batch: 25017 Analyte Gasoline Range Organics (GRO)-C6-C10 Diesel Range Organics (Over C10-C28) Surrogate 1-Chlorooctane o-Terphenyl Lab Sample ID: MB 880-25059	2992/3-A <i>LCSD</i> %Recovery 108 114 2/1-A	Qua	lifier	Spike Added 1000 1000 Limits 70 - 130		Result 1087			Unit mg/Kg	ient	<u>D</u>	%Rec	Prep Typ Prep B %Rec Limits 70 - 130 70 - 130	ethod	Blank
Lab Sample ID: LCSD 880-249 Matrix: Solid Analysis Batch: 25017 Analyte Gasoline Range Organics (GRO)-C6-C10 Diesel Range Organics (Over C10-C28) Surrogate 1-Chlorooctane o-Terphenyl Lab Sample ID: MB 880-25059 Matrix: Solid Analysis Batch: 25068	292/3-A <i>LCSD</i> %Recovery 108 114 2/1-A	Qua MB	lifier	Spike Added 1000 1000 Limits 70 - 130		Result 1087		lifier	Unit mg/Kg		_ <u>D</u>	<u>%Rec</u> 109 92 Client Sa	Prep Typ Prep B %Rec Limits 70 - 130 70 - 130 70 - 130	RPD 1 1 1 1 1 1 1 1 1 1 1 1 1 1 1 1 1 1 1	Blank btal/NA 24992 RPD 20 20
Lab Sample ID: LCSD 880-249 Matrix: Solid Analysis Batch: 25017 Analyte Gasoline Range Organics (GRO)-C6-C10 Diesel Range Organics (Over C10-C28) Surrogate 1-Chlorooctane o-Terphenyl Lab Sample ID: MB 880-25059 Matrix: Solid Analysis Batch: 25068	292/3-A <i>LCSD</i> %Recovery 108 114 2/1-A Ret	Qua MB sult	MB Qualifier	Spike Added 1000 1000 Limits 70 - 130		Result 1087 918.9	Qua	Unit	Unit mg/Kg	<u>D</u>	_ D_	<u>%Rec</u> 109 92 Client Sa	Prep Typ Prep B %Rec Limits 70 - 130 70 - 130 70 - 130 70 - 130 Prep Typ Prep B Analyzed	RPD 1 1 1 1 1 1 1 1 1 1 1 1 1 1 1 1 1 1 1	Blank 25059 Dil Fac
Lab Sample ID: LCSD 880-249 Matrix: Solid Analysis Batch: 25017 Analyte Gasoline Range Organics (GRO)-C6-C10 Diesel Range Organics (Over C10-C28) Surrogate 1-Chlorooctane o-Terphenyl Lab Sample ID: MB 880-25059 Matrix: Solid Analysis Batch: 25068 Analyte Gasoline Range Organics	292/3-A <i>LCSD</i> %Recovery 108 114 2/1-A Ret	Qua MB	MB Qualifier	Spike Added 1000 1000 Limits 70 - 130		Result 1087 918.9	Qua	lifier	Unit mg/Kg		_ D_	<u>%Rec</u> 109 92 Client Sa	Prep Typ Prep B %Rec Limits 70 - 130 70 - 130 70 - 130	RPD 1 1 1 1 1 1 1 1 1 1 1 1 1 1 1 1 1 1 1	Blank btal/NA 24992 RPD 20 20
Lab Sample ID: LCSD 880-249 Matrix: Solid Analysis Batch: 25017 Analyte Gasoline Range Organics (GRO)-C6-C10 Diesel Range Organics (Over C10-C28) Surrogate 1-Chlorooctane o-Terphenyl Lab Sample ID: MB 880-25059 Matrix: Solid Analysis Batch: 25068 Analyte Gasoline Range Organics (GRO)-C6-C10	2992/3-A LCSD %Recovery 108 114 2/1-A Re: 20	MB sult 0.25	MB Qualifier J	Spike Added 1000 1000 Limits 70 - 130	50.0	Result 1087 918.9	Qual	Unit mg/Kg	Unit mg/Kg		- D - Pr 05/01	<u>%Rec</u> 109 92 Client Sa repared 9/22 08:51	Prep Typ Prep B %Rec Limits 70 - 130 70 - 130 70 - 130 70 - 130 70 - 130 Prep Typ Prep B Analyzed 05/09/22 11:	RPD 1 1 1 2 29 -	Blank 25059 Dil Fac
Lab Sample ID: LCSD 880-249 Matrix: Solid Analysis Batch: 25017 Analyte Gasoline Range Organics (GRO)-C6-C10 Diesel Range Organics (Over C10-C28) Surrogate 1-Chlorooctane o-Terphenyl Lab Sample ID: MB 880-25059 Matrix: Solid Analysis Batch: 25068 Analyte Gasoline Range Organics	2992/3-A LCSD %Recovery 108 114 2/1-A Re: 20	Qua MB sult	MB Qualifier J	Spike Added 1000 1000 Limits 70 - 130		Result 1087 918.9	Qual	Unit	Unit mg/Kg		- D - Pr 05/01	<u>%Rec</u> 109 92 Client Sa	Prep Typ Prep B %Rec Limits 70 - 130 70 - 130 70 - 130 70 - 130 Prep Typ Prep B Analyzed	RPD 1 1 1 2 29 -	Blank 25059 Dil Fac
Lab Sample ID: LCSD 880-249 Matrix: Solid Analysis Batch: 25017 Analyte Gasoline Range Organics (GRO)-C6-C10 Diesel Range Organics (Over C10-C28) Surrogate 1-Chlorooctane o-Terphenyl Lab Sample ID: MB 880-25059 Matrix: Solid Analyte Gasoline Range Organics (GRO)-C6-C10 Diesel Range Organics (GRO)-C6-C10 Diesel Range Organics (Over	292/3-A LCSD %Recovery 108 114 20/1-A Re: 20 <1	MB sult 0.25	MB Qualifier J	Spike Added 1000 1000 Limits 70 - 130	50.0	Result 1087 918.9	Qual 15.0	Unit mg/Kg	Unit mg/Kg		Pr 05/01	<u>%Rec</u> 109 92 Client Sa repared 9/22 08:51	Prep Typ Prep B %Rec Limits 70 - 130 70 - 130 70 - 130 70 - 130 70 - 130 Prep Typ Prep B Analyzed 05/09/22 11:	e: To atch: 1 1 1 ethod be: To atch: 29 -	Blank 25059 Dil Fac

Page 27 of 50 Job ID: 880-14492-1

5

Released to Imaging: 7/27/2022 12:09:43 PM

QC Sample Results

Client: Ensolum Project/Site: Pork Pie State Com 704H

Method: 8015B NM - Diesel Range Organics (DRO) (GC) (Continued)

	%Reco	very Qualifier	Limits					repared	Analyze	nd.	Dil Fa
Surrogate 1-Chlorooctane	///////////////////////////////	95 Quanner	70 - 130					9/22 08:51	05/09/22 1		DIIF
		95 96	70 - 130 70 - 130					9/22 08:51	05/09/22 1		
o-Terphenyl		90	70 - 730				05/0	9/22 00.01	05/09/22 1	1.29	
Lab Sample ID: LCS 880-250	059/2-A						Client	Sample	ID: Lab Co	ntrol S	amp
Matrix: Solid									Prep T	ype: To	tal/N
Analysis Batch: 25068									Prep	Batch:	2505
			Spike	LCS	LCS				%Rec		
Analyte			Added	Result	Qualifier	Unit	D	%Rec	Limits		
Gasoline Range Organics			1000	951.9		mg/Kg		95	70 - 130		
(GRO)-C6-C10											
Diesel Range Organics (Over			1000	1188		mg/Kg		119	70 - 130		
C10-C28)											
	LCS	LCS									
Surrogate	%Recovery	Qualifier	Limits								
1-Chlorooctane	118		70 - 130								
	118 106		70 ₋ 130 70 ₋ 130								
o-Terphenyl	106					Clie	nt Sam		ah Control	Sampl	
o-Terphenyl Lab Sample ID: LCSD 880-2	106					Clie	nt Sam	ple ID: L	ab Control		
o- <i>Terphenyl</i> Lab Sample ID: LCSD 880-2 Matrix: Solid	106					Clie	nt San	ple ID: L	Prep T	ype: To	tal/N
1-Chlorooctane o-Terphenyl Lab Sample ID: LCSD 880-2 Matrix: Solid Analysis Batch: 25068	106		70 - 130			Clie	nt Sam	iple ID: L	Prep Ty Prep		tal/N 2505
o- <i>Terphenyl</i> Lab Sample ID: LCSD 880-2 Matrix: Solid Analysis Batch: 25068	106		70 ₋ 130 Spike		LCSD Qualifier				Prep Ty Prep %Rec	ype: To Batch:	tal/N 2505 RF
o- <i>Terphenyl</i> Lab Sample ID: LCSD 880-2 Matrix: Solid Analysis Batch: 25068 Analyte	106		70 - 130 Spike Added	Result	LCSD Qualifier	Unit	nt Sam <u>D</u>	%Rec	Prep Ty Prep %Rec Limits	ype: To Batch: RPD	tal/N 2508 RF Lin
o-Terphenyl Lab Sample ID: LCSD 880-2 Matrix: Solid Analysis Batch: 25068 Analyte Gasoline Range Organics	106		70 ₋ 130 Spike						Prep Ty Prep %Rec	ype: To Batch:	tal/N 2508 RF Lin
D-Terphenyl Lab Sample ID: LCSD 880-2 Matrix: Solid Analysis Batch: 25068 Analyte Gasoline Range Organics (GRO)-C6-C10	106		70 - 130 Spike Added	Result		- <mark>Unit</mark> mg/Kg		%Rec	Prep Ty Prep %Rec Limits	ype: To Batch: RPD	tal/N 2505 RF Lin
D-Terphenyl Lab Sample ID: LCSD 880-2 Matrix: Solid Analysis Batch: 25068 Analyte Gasoline Range Organics (GRO)-C6-C10 Diesel Range Organics (Over	106		70 - 130 Spike Added 1000	Result 1119		Unit		%Rec	Prep Ty Prep %Rec Limits 70 - 130	ype: To Batch: <u>RPD</u> 16	tal/N 2505 RF Lin
o-Terphenyl Lab Sample ID: LCSD 880-2 Matrix: Solid Analysis Batch: 25068 Analyte Gasoline Range Organics (GRO)-C6-C10 Diesel Range Organics (Over	106		70 - 130 Spike Added 1000	Result 1119		- <mark>Unit</mark> mg/Kg		%Rec	Prep Ty Prep %Rec Limits 70 - 130	ype: To Batch: <u>RPD</u> 16	tal/N 2505 RF Lin
o-Terphenyl Lab Sample ID: LCSD 880-24 Matrix: Solid Analysis Batch: 25068 Analyte Gasoline Range Organics (GRO)-C6-C10 Diesel Range Organics (Over C10-C28)	106 5059/3-A		70 - 130 Spike Added 1000	Result 1119		- <mark>Unit</mark> mg/Kg		%Rec	Prep Ty Prep %Rec Limits 70 - 130	ype: To Batch: <u>RPD</u> 16	tal/N 2505 RF Lin
o-Terphenyl Lab Sample ID: LCSD 880-24 Matrix: Solid Analysis Batch: 25068 Analyte Gasoline Range Organics (GRO)-C6-C10 Diesel Range Organics (Over C10-C28) Surrogate	106 5059/3-A	Qualifier	70 - 130 Spike Added 1000	Result 1119		- <mark>Unit</mark> mg/Kg		%Rec	Prep Ty Prep %Rec Limits 70 - 130	ype: To Batch: <u>RPD</u> 16	tal/N 2505 RF Lin
o-Terphenyl Lab Sample ID: LCSD 880-24 Matrix: Solid Analysis Batch: 25068 Analyte Gasoline Range Organics (GRO)-C6-C10 Diesel Range Organics (Over C10-C28) Surrogate 1-Chlorooctane	106 5059/3-A 	Qualifier	70 - 130 Spike Added 1000 1000 Limits	Result 1119		- <mark>Unit</mark> mg/Kg		%Rec	Prep Ty Prep %Rec Limits 70 - 130	ype: To Batch: <u>RPD</u> 16	tal/N 2505 RF Lin
o- <i>Terphenyl</i> Lab Sample ID: LCSD 880-2 Matrix: Solid	106 5059/3-A 	Qualifier S1+	70 - 130 Spike Added 1000 1000 Limits 70 - 130	Result 1119		- <mark>Unit</mark> mg/Kg		%Rec	Prep Ty Prep %Rec Limits 70 - 130	ype: To Batch: <u>RPD</u> 16	tal/N

Lab Sample ID: MB 880-24971/1-A Matrix: Solid Analysis Batch: 25317											Client S	ample ID: Prep	Method Type: S	
	МВ	МВ												
Analyte	Result	Qualifier		RL			Unit		D	Pr	repared	Analyz	ed	Dil Fac
Chloride	<0.858	U		5.00	(0.858	mg/Kg					05/11/22	10:12	1
Lab Sample ID: LCS 880-24971/2-A									Cli	ent	Sample	ID: Lab C	ontrol S	ample
Matrix: Solid												Prep	Type: S	oluble
Analysis Batch: 25317														
			Spike		LCS	LCS						%Rec		
Analyte			Added		Result	Qual	lifier	Unit		D	%Rec	Limits		
Chloride			250		247.0			mg/Kg			99	90 - 110		
Lab Sample ID: LCSD 880-24971/3-A Matrix: Solid								Cli	ent S	am	ple ID: I	Lab Contro Prep	ol Sampl Type: S	
Analysis Batch: 25317														
			Spike		LCSD		D					%Rec		RPD
Analyte			Added		Result	Qual	lifier	Unit		<u>D</u>	%Rec	Limits	RPD	Limit
Chloride			250		245.4			mg/Kg			98	90 - 110	1	20

5

7

QC Association Summary

Prep Type

Total/NA

Total/NA

Total/NA

Total/NA

Total/NA

Total/NA

Prep Type

Total/NA

Total/NA

Total/NA

Total/NA

Total/NA

Total/NA

Matrix

Solid

Solid

Solid

Solid

Solid

Solid

Matrix

Solid

Solid

Solid

Solid

Solid

Solid

Method

5035

5035

5035

5035

5035

5035

Method

8021B

8021B

8021B

8021B

8021B

8021B

Client: Ensolum Project/Site: Pork Pie State Com 704H

Client Sample ID

Method Blank

Lab Control Sample

Client Sample ID

Method Blank

Lab Control Sample

Lab Control Sample Dup

Lab Control Sample Dup

FS01

FS02

FS03

FS01

FS02

FS03

Prep Batch

Prep Batch

25310

25310

25310

25310

25310

25310

Page 29 of 50

Job ID: 880-14492-1

8

Analysis Batch: 25572

GC VOA

880-14492-1

880-14492-2

880-14492-3

MB 880-25310/5-A

LCS 880-25310/1-A

Lab Sample ID

880-14492-1

880-14492-2

880-14492-3

MB 880-25310/5-A

LCS 880-25310/1-A

LCSD 880-25310/2-A

LCSD 880-25310/2-A

Analysis Batch: 25497

Prep Batch: 25310 Lab Sample ID

Lab Sample ID	Client Sample ID	Ргер Туре	Matrix	Method	Prep Batch	
880-14492-1	FS01	Total/NA	Solid	Total BTEX		
880-14492-2	FS02	Total/NA	Solid	Total BTEX		
880-14492-3	FS03	Total/NA	Solid	Total BTEX		
—						

GC Semi VOA

Prep Batch: 24992

Lab Sample ID	Client Sample ID	Ргер Туре	Matrix	Method	Prep Batch
880-14492-3	FS03	Total/NA	Solid	8015NM Prep	
MB 880-24992/1-A	Method Blank	Total/NA	Solid	8015NM Prep	
LCS 880-24992/2-A	Lab Control Sample	Total/NA	Solid	8015NM Prep	
LCSD 880-24992/3-A	Lab Control Sample Dup	Total/NA	Solid	8015NM Prep	

Analysis Batch: 25017

Lab Sample ID	Client Sample ID	Ргер Туре	Matrix	Method	Prep Batch
880-14492-3	FS03	Total/NA	Solid	8015B NM	24992
MB 880-24992/1-A	Method Blank	Total/NA	Solid	8015B NM	24992
LCS 880-24992/2-A	Lab Control Sample	Total/NA	Solid	8015B NM	24992
LCSD 880-24992/3-A	Lab Control Sample Dup	Total/NA	Solid	8015B NM	24992

Prep Batch: 25059

Lab Sample ID	Client Sample ID	Prep Type	Matrix	Method	Prep Batch
880-14492-1	FS01	Total/NA	Solid	8015NM Prep	
880-14492-2	FS02	Total/NA	Solid	8015NM Prep	
MB 880-25059/1-A	Method Blank	Total/NA	Solid	8015NM Prep	
LCS 880-25059/2-A	Lab Control Sample	Total/NA	Solid	8015NM Prep	
LCSD 880-25059/3-A	Lab Control Sample Dup	Total/NA	Solid	8015NM Prep	

Analysis Batch: 25068

Lab Sample ID	Client Sample ID	Prep Type	Matrix	Method	Prep Batch
880-14492-1	FS01	Total/NA	Solid	8015B NM	25059
880-14492-2	FS02	Total/NA	Solid	8015B NM	25059
MB 880-25059/1-A	Method Blank	Total/NA	Solid	8015B NM	25059

Eurofins Midland

Analysis	Batch:	25017

Released to Imaging:	7/27/2022 12:09:43 PM
-----------------------------	-----------------------

QC Association Summary

GC Semi VOA (Continued)

Analysis Batch: 25068 (Continued)

Lab Sample ID	Client Sample ID	Prep Type	Matrix	Method	Prep Batch
LCS 880-25059/2-A	Lab Control Sample	Total/NA	Solid	8015B NM	25059
LCSD 880-25059/3-A	Lab Control Sample Dup	Total/NA	Solid	8015B NM	25059
Analysis Batch: 25095					
Analysis Batch: 25095 _					
Lab Sample ID	Client Sample ID	Prep Type	Matrix	Method	Prep Batch
	Client Sample ID FS01	Total/NA	Solid	8015 NM	Prep Batch
Lab Sample ID	Client Sample ID				Prep Batch

HPLC/IC

Leach Batch: 24971

LCS 880-24971/2-A

LCSD 880-24971/3-A

Lab Control Sample

Lab Control Sample Dup

Lab Sample ID	Client Sample ID	Prep Type	Matrix	Method	Prep Batch
880-14492-1	FS01	Soluble	Solid	DI Leach	
880-14492-2	FS02	Soluble	Solid	DI Leach	
880-14492-3	FS03	Soluble	Solid	DI Leach	
MB 880-24971/1-A	Method Blank	Soluble	Solid	DI Leach	
LCS 880-24971/2-A	Lab Control Sample	Soluble	Solid	DI Leach	
LCSD 880-24971/3-A	Lab Control Sample Dup	Soluble	Solid	DI Leach	
Analysis Batch: 25317					
Lab Sample ID	Client Sample ID	Prep Type	Matrix	Method	Prep Batch
880-14492-1	FS01	Soluble	Solid	300.0	24971
880-14492-2	FS02	Soluble	Solid	300.0	24971
880-14492-3	FS03	Soluble	Solid	300.0	24971
MB 880-24971/1-A	Method Blank	Soluble	Solid	300.0	24971

Soluble

Soluble

Solid

Solid

300.0

300.0

Page 30 of 50

24971

24971

Eurofins Midland

Project/Site: Pork Pie State Com 704H

Job ID: 880-14492-1

Lab Sample ID: 880-14492-1

Lab Sample ID: 880-14492-3

Client Sample ID: FS01 Date Collected: 05/04/22 10:27 Date Received: 05/06/22 10:35

Client: Ensolum

	Batch	Batch		Dilution	Batch	Prepared		
Ргер Туре	Туре	Method	Run	Factor	Number	or Analyzed	Analyst	Lab
Total/NA	Prep	5035			25310	05/11/22 09:22	MR	XEN MID
Total/NA	Analysis	8021B		1	25497	05/13/22 20:35	MR	XEN MID
Total/NA	Analysis	Total BTEX		1	25572	05/14/22 16:04	MR	XEN MID
Total/NA	Analysis	8015 NM		1	25095	05/09/22 12:05	AJ	XEN MID
Total/NA	Prep	8015NM Prep			25059	05/09/22 08:51	DM	XEN MID
Total/NA	Analysis	8015B NM		1	25068	05/09/22 13:36	AJ	XEN MID
Soluble	Leach	DI Leach			24971	05/06/22 16:02	SC	XEN MID
Soluble	Analysis	300.0		1	25317	05/11/22 15:16	СН	XEN MID

Client Sample ID: FS02

Date Collected: 05/04/22 10:29

Date Received: 05/06/22 10:35

	Batch	Batch		Dilution	Batch	Prepared		
Prep Type	Туре	Method	Run	Factor	Number	or Analyzed	Analyst	Lab
Total/NA	Prep	5035			25310	05/11/22 09:22	MR	XEN MID
Total/NA	Analysis	8021B		1	25497	05/13/22 21:53	MR	XEN MID
Total/NA	Analysis	Total BTEX		1	25572	05/14/22 16:04	MR	XEN MID
Total/NA	Analysis	8015 NM		1	25095	05/09/22 12:05	AJ	XEN MID
Total/NA	Prep	8015NM Prep			25059	05/09/22 08:51	DM	XEN MID
Total/NA	Analysis	8015B NM		1	25068	05/09/22 13:57	AJ	XEN MID
Soluble	Leach	DI Leach			24971	05/06/22 16:02	SC	XEN MID
Soluble	Analysis	300.0		1	25317	05/11/22 15:26	СН	XEN MID

Client Sample ID: FS03

Date Collected: 05/04/22 10:20 Date Received: 05/06/22 10:35

	Batch	Batch		Dilution	Batch	Prepared		
Prep Type	Туре	Method	Run	Factor	Number	or Analyzed	Analyst	Lab
Total/NA	Prep	5035			25310	05/11/22 09:22	MR	XEN MID
Total/NA	Analysis	8021B		1	25497	05/13/22 22:19	MR	XEN MID
Total/NA	Analysis	Total BTEX		1	25572	05/14/22 16:04	MR	XEN MID
Total/NA	Analysis	8015 NM		1	25095	05/09/22 12:05	AJ	XEN MID
Total/NA	Prep	8015NM Prep			24992	05/06/22 14:38	DM	XEN MID
Total/NA	Analysis	8015B NM		1	25017	05/08/22 05:45	AJ	XEN MID
Soluble	Leach	DI Leach			24971	05/06/22 16:02	SC	XEN MID
Soluble	Analysis	300.0		1	25317	05/11/22 15:35	СН	XEN MID

Laboratory References:

XEN MID = Eurofins Midland, 1211 W. Florida Ave, Midland, TX 79701, TEL (432)704-5440

Lab Sample ID: 880-14492-2 Matrix: Solid

Matrix: Solid

12 13 14

Accreditation/Certification Summary

Page 32 of 50

ss otherwise noted, all an	ns Midland nalytes for this laboratory wer	e covered under each accre	editation/certification below.	
thority	Pro	gram	Identification Number	Expiration Date
tas The following analytes a	are included in this report, but	_AP the laboratory is not certifie	T104704400-21-22 ad by the governing authority. This list ma	06-30-22 ay include analytes for which
tas The following analytes a	are included in this report, but			
The following analytes a the agency does not off	are included in this report, but er certification.	the laboratory is not certific	ed by the governing authority. This list ma	
the following analytes a the agency does not off Analysis Method	are included in this report, but er certification.	the laboratory is not certific	ed by the governing authority. This list ma	

Eurofins Midland

.

Method Summary

J

Client: Ensolum Project/Site: Pork Pie State Com 704H

	Job	ID:	880-	14492-1
--	-----	-----	------	---------

Method	Method Description	Protocol	Laboratory
8021B	Volatile Organic Compounds (GC)	SW846	XEN MID
Total BTEX	Total BTEX Calculation	TAL SOP	XEN MID
8015 NM	Diesel Range Organics (DRO) (GC)	SW846	XEN MID
8015B NM	Diesel Range Organics (DRO) (GC)	SW846	XEN MID
300.0	Anions, Ion Chromatography	MCAWW	XEN MID
5035	Closed System Purge and Trap	SW846	XEN MID
8015NM Prep	Microextraction	SW846	XEN MID
DI Leach	Deionized Water Leaching Procedure	ASTM	XEN MID

Protocol References:

ASTM = ASTM International

MCAWW = "Methods For Chemical Analysis Of Water And Wastes", EPA-600/4-79-020, March 1983 And Subsequent Revisions. SW846 = "Test Methods For Evaluating Solid Waste, Physical/Chemical Methods", Third Edition, November 1986 And Its Updates.

TAL SOP = TestAmerica Laboratories, Standard Operating Procedure

Laboratory References:

XEN MID = Eurofins Midland, 1211 W. Florida Ave, Midland, TX 79701, TEL (432)704-5440

Page 33 of 50

Sample Summary

Matrix

Solid

Solid

Solid

Collected

05/04/22 10:27

05/04/22 10:29

05/04/22 10:20

Received

05/06/22 10:35

05/06/22 10:35

05/06/22 10:35 1'

Depth

1'

1'

Client: Ensolum Project/Site: Pork Pie State Com 704H

FS01

FS02

FS03

Client Sample ID

Lab Sample ID

880-14492-1

880-14492-2

880-14492-3

Job ID: 880-14492-1

14492-1	
	5
	8
	9
	12
	13

Revised Date 101419 Rev 2019 1							
		6					5
		4	10,32				3 *
		2	56122	K	LUA1	areen	1 Marti
Date/Time	Received by: (Signature)	Relinquished by: (Signature)	Date/Time	ature)	Received by (Signature	y (Signature)	Relinquished by: (Signature)
	fard terms and conditions istances beyond the control previously negotiated.	of service. Xenco will be liable only for the cost of samples and shall not assume any responsibility for any losses or expenses incurred by the cilent if such losses are due to circumstances beyond the control of Xenco. A minimum charge of \$75.00 will be applied to each project and a charge of \$5 for each sample submitted to Xenco, but not analyzed. These terms will be enforced unless previously negotiated.	losses or expenses incurred l bmitted to Xenco, but not and	responsibility for any \$5 for each sample si	of samples and shall not assume any pilled to each project and a charge o	e liable only for the cost on harge of \$75.00 will be appresented by the second s	of service. Xenco will b of Xenco. A minimum c
			lient compony to Young it.	nurchase order from	hment of samples constitutes a valid	document and relinguis	Notice Signature of this
02 Na Sr TI Sn U V Zn	Mg Mn Mo Ni K Se Ag SiO2 Na Sr Ni Se Ag TI U 1631/245	Ca Ca Cr Co Cu Fe Pb Cd Cr Co Cu Pb Mn Mo	Sb As Ba Be	TCLP / SPLP 6010 8RCRA		nd	Circle Method
				1300M Toyoo 11	VaJa8	6010 200 8 / 6020·	Total 200.7 / 6010
	- - -						
	n of Custody	880-14492 Chain of C					
				-	•		/
			* * *		0101 1		FS03
					1 1 1029		2951
			- X X X	1	L101 21 h-5 75		E201
Sample Comments			TPF BTE CHI	d Depth	Matrix Date Time Sampled Sampled		Sample Identification
lab if received by 4 30pm			ł X				
TAT starts the day recevied by the	ТАТ		80	, ' N	K.	Tes	Sample Custody Seals
Zn Acetate+ NaOH Zn	Zn Ac		019 80) E	Vie Vie	Cooler Custody So
MeOH Me	MeOł		; 71		HUU Thermometer		Temperature ("C)
NaOH Na	NaOH		s/Pre	cer (Yes) No	Temp Blank Yes No Wet Ice		SAMPLE RECEIPT
NO	None NO		ser			-	PO#
=	HCL HL		vativ	Due Date S DAN	Green DI	Hadiu Gu	Sampler's Name
H2S04 H2	H2S0		/e C	Rush	Ru		Project Location
HNO3 HN	HNO		ode	Routine 🔀	R		Project Number
Preservative Codes		ANALYSIS REQUEST		Turn Around	TOUH	Pork Pie State Com	Project Name
Other:	Deliverables EDD 🔀 ADaPT		KJennings@ensolum.com		-2503 Email	817-683-2503	Phone
	Reporting Level 🕅 Level 🖟 PST/US	Repo		City State ZIP	IN JAINI	Midiana, TX	City State ZIP
	State of Project	S		Address	601 N Marunfuld Arest, St 400	601 N Mark	Address
	Program. UST/PST PRP Brownfield RRC			Company Name		ENJOINM	Company Name.
	Ϋ́	Jennings	Kalei	Bill to (if different)	Ings	Kalei Jennings	Project Manager
Page of	www.xenco.com P.						
		Atlanta GA (770) 449-8800	Atlanta GA (770) 449-8800				



Chain of Custody

13

Tampa FL (813) 620-2000 Tallahassee FL (850) 756-0747 Delray Beach FL (561) 689-6701 Houston TX (281) 240-4200 Dallas, TX (214) 902-0300 San Antonio TX (210) 509-3334 Midland TX (432) 704-5440 EL Paso TX (915) 585-3443 Lubbock TX (806) 794-1296 Hobbs NM (575) 392 7550 Carlsbad NM (575) 988-3199 Phoenix AZ (480) 355-0900

Work Order No: 14492

14

Job Number: 880-14492-1

List Source: Eurofins Midland

Login Sample Receipt Checklist

Client: Ensolum

Login Number: 14492 List Number: 1 Creator: Rodriguez, Leticia

Question	Answer	Comment
The cooler's custody seal, if present, is intact.	N/A	
Sample custody seals, if present, are intact.	N/A	
The cooler or samples do not appear to have been compromised or tampered with.	True	
Samples were received on ice.	True	
Cooler Temperature is acceptable.	True	
Cooler Temperature is recorded.	True	
COC is present.	True	
COC is filled out in ink and legible.	True	
COC is filled out with all pertinent information.	True	
Is the Field Sampler's name present on COC?	True	
There are no discrepancies between the containers received and the COC.	True	
Samples are received within Holding Time (excluding tests with immediate HTs)	True	
Sample containers have legible labels.	True	
Containers are not broken or leaking.	True	
Sample collection date/times are provided.	True	
Appropriate sample containers are used.	True	
Sample bottles are completely filled.	True	
Sample Preservation Verified.	N/A	
There is sufficient vol. for all requested analyses, incl. any requested MS/MSDs	True	
Containers requiring zero headspace have no headspace or bubble is	N/A	

Containers requiring zero headspace have no headspace or bubble is <6mm (1/4").



APPENDIX D

NMOCD Notifications

Released to Imaging: 7/27/2022 12:09:43 PM

From:	Hamlet, Robert, EMNRD
To:	Kalei Jennings
Cc:	Beauvais, Charles R; Bratcher, Mike, EMNRD; Nobui, Jennifer, EMNRD; Harimon, Jocelyn, EMNRD
Subject:	RE: [EXTERNAL] COP - Sampling Notification (Week of 5/2/22 - 5/6/22)
Date:	Friday, April 29, 2022 9:06:09 AM
Attachments:	image005.ipg
	image006.png
	image007.png
	image008.png
	image009.png

[**EXTERNAL EMAIL**]

Kalei,

Thank you for the notification. Please include a copy of this and all notifications in the remedial and/or closure reports to ensure the notifications are documented in the project file.

Robert Hamlet • Environmental Specialist - Advanced Environmental Bureau EMNRD - Oil Conservation Division 811 S. First Street | Artesia, NM 88210 575.909.0302 | robert.hamlet@state.nm.us http://www.emnrd.state.nm.us/OCD/



From: Enviro, OCD, EMNRD <OCD.Enviro@state.nm.us>
Sent: Thursday, April 28, 2022 1:38 PM
To: Hamlet, Robert, EMNRD <Robert.Hamlet@state.nm.us>
Subject: Fw: [EXTERNAL] COP - Sampling Notification (Week of 5/2/22 - 5/6/22)

From: Kalei Jennings <<u>kjennings@ensolum.com</u>>
Sent: Thursday, April 28, 2022 1:37 PM
To: Enviro, OCD, EMNRD <<u>OCD.Enviro@state.nm.us</u>>
Cc: Beauvais, Charles R <<u>Charles.R.Beauvais@conocophillips.com</u>>
Subject: [EXTERNAL] COP - Sampling Notification (Week of 5/2/22 - 5/6/22)

CAUTION: This email originated outside of our organization. Exercise caution prior to clicking on links or opening attachments.

All,

ConocoPhillips plans to complete final sampling activities at the following sites the week of May 2, 2022.

Monday:

Tuesday:

Wednesday:

- Pork Pie State Com 704H/ NAPP2204938905
- King Cobra 2 State 001H / NAPP2205234848

Thursday:

• Zia Hills 25E / NAPP2205439117

Friday:

Thank you,



Kalei Jennings Senior Scientist 817-683-2503 Ensolum, LLC

From:	Beauvais, Charles R
To:	Kalei Jennings
Subject:	FW: [EXTERNAL](Extension Approval) Pork Pie State Com 704H (NAPP2204938905) 05-04-2022
Date:	Friday, May 6, 2022 4:34:31 PM
Attachments:	image002.jpg
	image003.png

[**EXTERNAL EMAIL**]

FYI

From: Hamlet, Robert, EMNRD <Robert.Hamlet@state.nm.us>

Sent: Wednesday, May 4, 2022 1:50 PM

To: Beauvais, Charles R < Charles.R.Beauvais@conocophillips.com>; Esparza, Brittany

<Brittany.Esparza@conocophillips.com>

Cc: Fejervary Morena, Gustavo A <G.Fejervary@conocophillips.com>; Bratcher, Mike, EMNRD <mike.bratcher@state.nm.us>; Nobui, Jennifer, EMNRD <Jennifer.Nobui@state.nm.us>; Harimon, Jocelyn, EMNRD <Jocelyn.Harimon@state.nm.us>

Subject: [EXTERNAL](Extension Approval) Pork Pie State Com 704H (NAPP2204938905) 05-04-2022

CAUTION: This email originated from outside of the organization. Do not click links or open attachments unless you recognize the sender and know the content is safe.

RE: Incident #NAPP2204938905

Charles,

Your request for an extension to **August 3rd, 2022** is approved. Please include this e-mail correspondence in the remediation and/or closure report.

Robert Hamlet • Environmental Specialist - Advanced Environmental Bureau EMNRD - Oil Conservation Division 811 S. First Street | Artesia, NM 88210 575.909.0302 | robert.hamlet@state.nm.us http://www.emnrd.state.nm.us/OCD/



From: Beauvais, Charles R <<u>Charles.R.Beauvais@conocophillips.com</u>> Sent: Wednesday, May 4, 2022 1:13 PM To: EMNRD-OCD-District1spills <<u>EMNRD-OCD-District1spills@state.nm.us</u>>; Hamlet, Robert, EMNRD <<u>Robert.Hamlet@state.nm.us</u>>; Esparza, Brittany <<u>Brittany.Esparza@conocophillips.com</u>>
Cc: Bratcher, Mike, EMNRD <<u>mike.bratcher@state.nm.us</u>>; Fejervary Morena, Gustavo A <<u>G.Fejervary@conocophillips.com</u>>

Subject: [EXTERNAL] (Extension Request #2) Pork Pie State Com 704H (NAPP2204938905) 05-04-2022

CAUTION: This email originated outside of our organization. Exercise caution prior to clicking on links or opening attachments.

To Whom It May Concern,

COP is requesting an extension for the current deadline of May 4, 2022 for submitting a remediation work plan or closure report required in 19.15.29.12.B.(1) NMAC at Pork Pie State Com 704H (Incident Number NAPP2204938905). The release was discovered on February 4, 2022 and remediation activities are expected to complete this week. In order to complete remediation activities and allow time to submit a remediation work plan or closure report COP requests a 90-day extension of this deadline until August 3, 2022.

Respectfully,

Charles R. Beauvais II

Senior Environmental Engineer | Environmental Operations | ConocoPhillips (M) 575-988-2043 Charles.R.Beauvais@conocophillips.com

Our work is never so urgent or important that we cannot take the time to do it safely and in an environmentally responsible manner.





APPENDIX E

Final C-141

.

State of New Mexico Energy Minerals and Natural Resources Department

Oil Conservation Division 1220 South St. Francis Dr. Santa Fe, NM 87505 Page 43 bf 50

Form C-141 Revised August 24, 2018 Submit to appropriate OCD District office

)

Incident ID	
District RP	
Facility ID	
Application ID	

Release Notification

Responsible Party

Responsible Party	OGRID
Contact Name	Contact Telephone
Contact email	Incident # (assigned by OCD)
Contact mailing address	

Location of Release Source

Latitude	Longitude
	(NAD 83 in decimal degrees to 5 decimal places)
Cita Mana	Site Terre

Site Name	Site Type
Date Release Discovered	API# (if applicable)

Unit Letter	Section	Township	Range	County

Surface Owner: State Federal Tribal Private (Name: _

Nature and Volume of Release

Material(s) Released (Select all that apply and attach calculations or specific justification for the volumes provided below)

Crude Oil	Volume Released (bbls)	Volume Recovered (bbls)		
Produced Water	Volume Released (bbls)	Volume Recovered (bbls)		
	Is the concentration of dissolved chloride in the produced water >10,000 mg/l?	Yes No		
Condensate	Volume Released (bbls)	Volume Recovered (bbls)		
Natural Gas	Volume Released (Mcf)	Volume Recovered (Mcf)		
Other (describe)	Volume/Weight Released (provide units)	Volume/Weight Recovered (provide units)		
Cause of Release				

Page 2

Oil Conservation Division

Incident ID	
District RP	
Facility ID	
Application ID	

Was this a major release as defined by 19.15.29.7(A) NMAC?	If YES, for what reason(s) does the responsible party consider this a major release?
Yes No	
If YES, was immediate not	otice given to the OCD? By whom? To whom? When and by what means (phone, email, etc)?

Initial Response

The responsible party must undertake the following actions immediately unless they could create a safety hazard that would result in injury

The impacted area has been secured to protect human health and the environment.

Released materials have been contained via the use of berms or dikes, absorbent pads, or other containment devices.

All free liquids and recoverable materials have been removed and managed appropriately.

If all the actions described above have not been undertaken, explain why:

The source of the release has been stopped.

Per 19.15.29.8 B. (4) NMAC the responsible party may commence remediation immediately after discovery of a release. If remediation has begun, please attach a narrative of actions to date. If remedial efforts have been successfully completed or if the release occurred within a lined containment area (see 19.15.29.11(A)(5)(a) NMAC), please attach all information needed for closure evaluation.

I hereby certify that the information given above is true and complete to the best of my knowledge and understand that pursuant to OCD rules and regulations all operators are required to report and/or file certain release notifications and perform corrective actions for releases which may endanger public health or the environment. The acceptance of a C-141 report by the OCD does not relieve the operator of liability should their operations have failed to adequately investigate and remediate contamination that pose a threat to groundwater, surface water, human health or the environment. In addition, OCD acceptance of a C-141 report does not relieve the operator of responsibility for compliance with any other federal, state, or local laws and/or regulations.

Printed Name	Title:
Signature: _ Partiane Jopanne	Date:
email:	Telephone:
OCD Only	
Received by:	Date:

L48 Spill Volume Estimate Form

				L40 Spin volume	e Estimate ronn	
Received by OCD:	7/25/2022 4013	312 PMI Name & Number:	Pork Pie ST 15 O			Page 45 3650
		Asset Area:	DELAWARE BASI	ELAWARE BASIN EAST		
	Rele	ase Discovery Date & Time:	2/4/2022 11:00		NAPP220	4938905
Release Type: (Other			
	Provide any know	own details about the event:	FLARE BURP	Contractor and the	and the second second second	
				Spill Calculation - Subsu	urface Spill - Rectangle	
	Was the	e release on pad or off-pad?			See reference table	e below
Has it	rained at least a h	alf inch in the last 24 hours?			See reference table	e below
Convert Irregular shape into a series of rectangles	Length (ft.)	Width (ft.)	Depth (in.)	Soil Spilled-Fluid Saturation	Estimated volume of each area (bbl.)	Total Estimated Volume of Spill (bbl.)
Rectangle A	26.0	20.0	0.06	8.00%	0.463	0.037
Rectangle B				3	0.000	0.000
Rectangle C	1			1	0.000	0.000
Rectangle D			1	1	0.000	0.000
Rectangle E]	D	0.000	0.000
Rectangle F	8				0.000	0.000
Rectangle G	8				0.000	0.000
Rectangle H	8		3		0.000	0.000
Rectangle I					0.000	0.000
Released to Imagi	ng: 7/27/2022 1	2:09:43 PM			0.000	0.000
	0				Total Volume Release:	0.037

District I 1625 N. French Dr., Hobbs, NM 88240 Phone:(575) 393-6161 Fax:(575) 393-0720 District II

811 S. First St., Artesia, NM 88210 Phone:(575) 748-1283 Fax:(575) 748-9720

District III

1000 Rio Brazos Rd., Aztec, NM 87410 Phone:(505) 334-6178 Fax:(505) 334-6170

District IV 1220 S. St Francis Dr., Santa Fe, NM 87505 Phone: (505) 476-3470 Fax: (505) 476-3462

State of New Mexico Energy, Minerals and Natural Resources Oil Conservation Division 1220 S. St Francis Dr. Santa Fe, NM 87505

CONDITIONS

Operator:	OGRID:
COG OPERATING LLC	229137
600 W Illinois Ave	Action Number:
Midland, TX 79701	82645
	Action Type:
	[C-141] Release Corrective Action (C-141)
CONDITIONS	

Created By Condition Condition Date 2/21/2022 rmarcus None

CONDITIONS

Page 46 66 50

.

Action 82645

Received by OCD: 7/25/2022 4:13:12 PM Form C-141 State of New Mexico

Page 3

Oil Conservation Division

	Page 47 of 5
Incident ID	NAPP2204938905
District RP	
Facility ID	
Application ID	

Site Assessment/Characterization

This information must be provided to the appropriate district office no later than 90 days after the release discovery date.

What is the shallowest depth to groundwater beneath the area affected by the release?	<u><50</u> (ft bgs)
Did this release impact groundwater or surface water?	🗌 Yes 🛛 No
Are the lateral extents of the release within 300 feet of a continuously flowing watercourse or any other significant watercourse?	🗌 Yes 🛛 No
Are the lateral extents of the release within 200 feet of any lakebed, sinkhole, or playa lake (measured from the ordinary high-water mark)?	🗌 Yes 🛛 No
Are the lateral extents of the release within 300 feet of an occupied permanent residence, school, hospital, institution, or church?	🗌 Yes 🛛 No
Are the lateral extents of the release within 500 horizontal feet of a spring or a private domestic fresh water well used by less than five households for domestic or stock watering purposes?	🗌 Yes 🛛 No
Are the lateral extents of the release within 1000 feet of any other fresh water well or spring?	🗌 Yes 🛛 No
Are the lateral extents of the release within incorporated municipal boundaries or within a defined municipal fresh water well field?	🗌 Yes 🛛 No
Are the lateral extents of the release within 300 feet of a wetland?	🗌 Yes 🛛 No
Are the lateral extents of the release overlying a subsurface mine?	🗌 Yes 🛛 No
Are the lateral extents of the release overlying an unstable area such as karst geology?	🗌 Yes 🛛 No
Are the lateral extents of the release within a 100-year floodplain?	🗌 Yes 🛛 No
Did the release impact areas not on an exploration, development, production, or storage site?	🗌 Yes 🛛 No

Attach a comprehensive report (electronic submittals in .pdf format are preferred) demonstrating the lateral and vertical extents of soil contamination associated with the release have been determined. Refer to 19.15.29.11 NMAC for specifics.

Characterization Report Checklist: Each of the following items must be included in the report.

- Scaled site map showing impacted area, surface features, subsurface features, delineation points, and monitoring wells.
- Field data
- Data table of soil contaminant concentration data
- \square Depth to water determination
- Determination of water sources and significant watercourses within ¹/₂-mile of the lateral extents of the release
- \boxtimes Boring or excavation logs
- Photographs including date and GIS information
- Topographic/Aerial maps
- Laboratory data including chain of custody

If the site characterization report does not include completed efforts at remediation of the release, the report must include a proposed remediation plan. That plan must include the estimated volume of material to be remediated, the proposed remediation technique, proposed sampling plan and methods, anticipated timelines for beginning and completing the remediation. The closure criteria for a release are contained in Table 1 of 19.15.29.12 NMAC, however, use of the table is modified by site- and release-specific parameters.

Received by OCD: 7/25/2022 4:13:12 PM Form C-141 State of New Mexico				Page 48 of 50	
			Incident ID	NAPP2204938905	
Page 4	Oil Conservation Division	n	District RP		
			Facility ID		
			Application ID		
regulations all operators are r public health or the environm failed to adequately investiga addition, OCD acceptance of and/or regulations. Printed Name:Charles I Signature: <u>Charles R. E</u>	mation given above is true and complete to the equired to report and/or file certain release nent. The acceptance of a C-141 report by the and remediate contamination that pose at a C-141 report does not relieve the operator Beauvais	otifications and perform co e OCD does not relieve the hreat to groundwater, surfa of responsibility for comp _ Title:Senior Env _ Date:07/25/2022	orrective actions for rele e operator of liability shace water, human health liance with any other fea rironmental Engineer_	eases which may endanger ould their operations have or the environment. In deral, state, or local laws	
OCD Only					
Received by:		_ Date:			

Page 6

Oil Conservation Division

Incident ID	NAPP2204938905
District RP	
Facility ID	
Application ID	

Closure

The responsible party must attach information demonstrating they have complied with all applicable closure requirements and any conditions or directives of the OCD. This demonstration should be in the form of a comprehensive report (electronic submittals in .pdf format are preferred) including a scaled site map, sampling diagrams, relevant field notes, photographs of any excavation prior to backfilling, laboratory data including chain of custody documents of final sampling, and a narrative of the remedial activities. Refer to 19.15.29.12 NMAC.

Closure Report Attachment Checklist: Each of the following items must be included in the closure report. A scaled site and sampling diagram as described in 19.15.29.11 NMAC Photographs of the remediated site prior to backfill or photos of the liner integrity if applicable (Note: appropriate OCD District office must be notified 2 days prior to liner inspection) Laboratory analyses of final sampling (Note: appropriate ODC District office must be notified 2 days prior to final sampling) Description of remediation activities I hereby certify that the information given above is true and complete to the best of my knowledge and understand that pursuant to OCD rules and regulations all operators are required to report and/or file certain release notifications and perform corrective actions for releases which may endanger public health or the environment. The acceptance of a C-141 report by the OCD does not relieve the operator of liability should their operations have failed to adequately investigate and remediate contamination that pose a threat to groundwater, surface water, human health or the environment. In addition, OCD acceptance of a C-141 report does not relieve the operator of responsibility for compliance with any other federal, state, or local laws and/or regulations. The responsible party acknowledges they must substantially restore, reclaim, and re-vegetate the impacted surface area to the conditions that existed prior to the release or their final land use in accordance with 19.15.29.13 NMAC including notification to the OCD when reclamation and re-vegetation are complete. Printed Name: __Charles Beauvais_____ Title: __Senior Environmental Engineer_____ Signature: _______ Date: _______ Date: __________ email: __Charles.R.Beauvais@conocophillips.com_____ Telephone: ___575-988-2043_____ **OCD Only** Received by: Date: Closure approval by the OCD does not relieve the responsible party of liability should their operations have failed to adequately investigate and remediate contamination that poses a threat to groundwater, surface water, human health, or the environment nor does not relieve the responsible party of compliance with any other federal, state, or local laws and/or regulations. Title: Environmental Specialist A

District I 1625 N. French Dr., Hobbs, NM 88240 Phone: (575) 393-6161 Fax: (575) 393-0720 District II

811 S. First St., Artesia, NM 88210 Phone:(575) 748-1283 Fax:(575) 748-9720

District III

1000 Rio Brazos Rd., Aztec, NM 87410 Phone:(505) 334-6178 Fax:(505) 334-6170

District IV 1220 S. St Francis Dr., Santa Fe, NM 87505 Phone: (505) 476-3470 Fax: (505) 476-3462

State of New Mexico Energy, Minerals and Natural Resources Oil Conservation Division 1220 S. St Francis Dr. Santa Fe, NM 87505

CONDITIONS

Operator:	OGRID:
COG OPERATING LLC	229137
600 W Illinois Ave	Action Number:
Midland, TX 79701	128543
	Action Type:
	[C-141] Release Corrective Action (C-141)

CONDITIONS

Created By		Condition Date
jnobui	Closure Report Approved.	7/27/2022

Page 50 of 50

.

Action 128543