District I
1625 N. French Dr., Hobbs, NM 88240
District II
811 S. First St., Artesia, NM 88210
District III
1000 Rio Brazos Road, Aztec, NM 87410
District IV
1220 S. St. Francis Dr., Santa Fe, NM 87505

State of New Mexico Energy Minerals and Natural Resources Department

Oil Conservation Division 1220 South St. Francis Dr. Santa Fe, NM 87505 Form C-141 Revised August 24, 2018 Submit to appropriate OCD District office

Incident ID	nAPP2223621082
District RP	
Facility ID	fAPP2123545401
Application ID	

Release Notification

Responsible Party

Responsible	Party: Cima	rex Energy Co.		С	OGRID: 2	15099		
Contact Name: Laci Luig		C	Contact Telephone: (432) 571-7800					
Contact ema	il: laci.luig@	coterra.com		Iı	ncident#	(assigned by OCD)	nAPP22236210	082
Contact mail Midland, TX		600 N Marienfel	d Street, Ste. 600)				
			Location	n of Rel	ease So	ource		
Latitude 32.3	3863		(NAD 83 in a	Lo decimal degree	ongitude - es to 5 decim	103.62224 aal places)		
Site Name: C	oriander AC	C 1-12 State Cor	n Battery	Si	ite Type: 1	Battery		
Date Release	Discovered:	8/23/2022		A	PI# (if app	licable)		
Unit Letter	Section	Township	Range		Coun	ty	7	
A	1	23S	32E	Lea			=	
	Materia		ribal ☐ Private Nature an all that apply and attace	nd Volui			e volumes provided l	below)
Crude Oi	1	Volume Releas	ed (bbls)			Volume Reco	overed (bbls)	
Noduced Produced	Water	Volume Releas	ed (bbls) 22			Volume Reco	overed (bbls) 22	
		Is the concentrate produced water	ation of dissolved >10,000 mg/l?	l chloride in	the	Yes N	No	
Condensa	nte	Volume Releas	ed (bbls)			Volume Reco	overed (bbls)	
☐ Natural Gas Volume Released (Mcf)				Volume Recovered (Mcf)				
Other (de	scribe)	Volume/Weigh	t Released (provi	ide units)		Volume/Weig	ght Recovered (p	provide units)
The section of	p discharge of pipe was i	pipe coming off a solated, replaced	a separator had wa with stainless stee ed to be washed an	el and put b	ack into s	ervice. A vac	truck recovered	to lined containment. all fluids inside

Page 2 of 15

Incident ID	nAPP2223621082
District RP	
Facility ID	fAPP2123545401
Application ID	

Was this a major release as defined by 19.15.29.7(A) NMAC?	If YES, for what reason(s) does the re	esponsible party consider this a major release?
☐ Yes ⊠ No		
If YES, was immediate no By: Laci Luig To: OCD Enviro, Ryan M By: Email		o whom? When and by what means (phone, email, etc)?
	Initial	Response
The responsible p	party must undertake the following actions immed	diately unless they could create a safety hazard that would result in injury
The source of the rele	ease has been stopped.	
∑ The impacted area ha	s been secured to protect human health	and the environment.
Released materials ha	ave been contained via the use of berms	or dikes, absorbent pads, or other containment devices.
All free liquids and re	ecoverable materials have been remove	d and managed appropriately.
If all the actions described	d above have <u>not</u> been undertaken, expl	ain why:
D 10.15.20.0 D (4) ND	M.C.4. 31	
has begun, please attach	a narrative of actions to date. If remed	ace remediation immediately after discovery of a release. If remediation dial efforts have been successfully completed or if the release occurred C), please attach all information needed for closure evaluation.
regulations all operators are public health or the environr failed to adequately investig	required to report and/or file certain release ment. The acceptance of a C-141 report by ate and remediate contamination that pose a	the best of my knowledge and understand that pursuant to OCD rules and notifications and perform corrective actions for releases which may endanger the OCD does not relieve the operator of liability should their operations have a threat to groundwater, surface water, human health or the environment. In or of responsibility for compliance with any other federal, state, or local laws
Printed Name: Laci Luig		Title: ESH Specialist
Signature:	·· 0	Date: 8/24/2022
email: laci.luig@coterra.c	com	Telephone: (432) 208-3035
OCD O		
OCD Only		
Received by:Jocely	n Harimon	Date:09/12/2022_

	Page 3 of	<i>15</i>
Incident ID	nAPP2223621082	
District RP		
Facility ID	fAPP2123545401	
Application ID		

Site Assessment/Characterization

This information must be provided to the appropriate district office no later than 90 days after the release discovery date.

What is the shallowest depth to groundwater beneath the area affected by the release?	_486 (ft bgs)
Did this release impact groundwater or surface water?	☐ Yes ⊠ No
Are the lateral extents of the release within 300 feet of a continuously flowing watercourse or any other significant watercourse?	☐ Yes ⊠ No
Are the lateral extents of the release within 200 feet of any lakebed, sinkhole, or playa lake (measured from the ordinary high-water mark)?	☐ Yes ⊠ No
Are the lateral extents of the release within 300 feet of an occupied permanent residence, school, hospital, institution, or church?	☐ Yes ⊠ No
Are the lateral extents of the release within 500 horizontal feet of a spring or a private domestic fresh water well used by less than five households for domestic or stock watering purposes?	☐ Yes ⊠ No
Are the lateral extents of the release within 1000 feet of any other fresh water well or spring?	☐ Yes ⊠ No
Are the lateral extents of the release within incorporated municipal boundaries or within a defined municipal fresh water well field?	☐ Yes ⊠ No
Are the lateral extents of the release within 300 feet of a wetland?	☐ Yes ⊠ No
Are the lateral extents of the release overlying a subsurface mine?	☐ Yes ⊠ No
Are the lateral extents of the release overlying an unstable area such as karst geology?	☐ Yes ⊠ No
Are the lateral extents of the release within a 100-year floodplain?	☐ Yes ⊠ No
Did the release impact areas not on an exploration, development, production, or storage site?	☐ Yes ⊠ No
Attach a comprehensive report (electronic submittals in .pdf format are preferred) demonstrating the lateral and ver contamination associated with the release have been determined. Refer to 19.15.29.11 NMAC for specifics.	tical extents of soil
Characterization Report Checklist: Each of the following items must be included in the report.	
Scaled site map showing impacted area, surface features, subsurface features, delineation points, and monitoring well Field data Data table of soil contaminant concentration data Depth to water determination Determination of water sources and significant watercourses within ½-mile of the lateral extents of the release Boring or excavation logs Photographs including date and GIS information Topographic/Aerial maps Laboratory data including chain of custody	ls.

If the site characterization report does not include completed efforts at remediation of the release, the report must include a proposed remediation plan. That plan must include the estimated volume of material to be remediated, the proposed remediation technique, proposed sampling plan and methods, anticipated timelines for beginning and completing the remediation. The closure criteria for a release are contained in Table 1 of 19.15.29.12 NMAC, however, use of the table is modified by site- and release-specific parameters.

Received by OCD: 9/12/2022 9:12:29 AM Form C-141 State of New Mexico Page 4 Oil Conservation Division

	Page 4 of	15
Incident ID	nAPP2223621082	
District RP		
Facility ID	fAPP2123545401	
Application ID		

	otifications and perform corrective actions for releases which may endanger e OCD does not relieve the operator of liability should their operations have areat to groundwater, surface water, human health or the environment. In
Printed Name: Laci Luig	Title: ESH Specialist
Signature:	Date: 9/9/2022
email: laci.luig@coterra.com	Telephone: (432) 208-3035
OCD Only	
Received by:Jocelyn Harimon	Date:09/12/2022

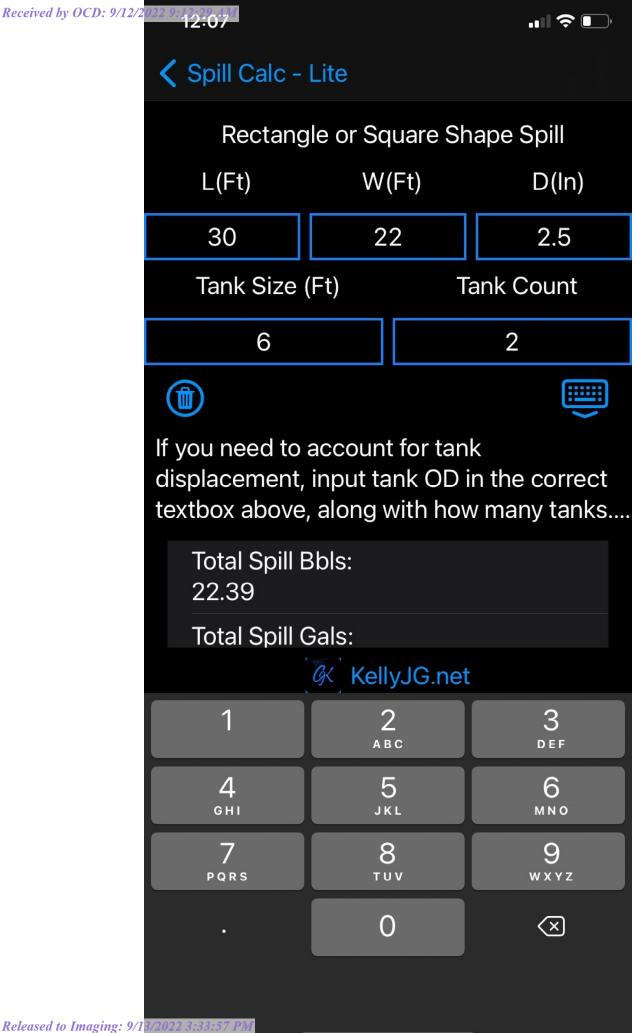
Page 5 of 15

	I uge o oj .
Incident ID	nAPP2223621082
District RP	
Facility ID	fAPP2123545401
Application ID	

Closure

The responsible party must attach information demonstrating they have complied with all applicable closure requirements and any conditions or directives of the OCD. This demonstration should be in the form of a comprehensive report (electronic submittals in .pdf format are preferred) including a scaled site map, sampling diagrams, relevant field notes, photographs of any excavation prior to backfilling, laboratory data including chain of custody documents of final sampling, and a narrative of the remedial activities. Refer to 19.15.29.12 NMAC.

OCD Only Received by:	Closure Report Attachment Checklist: Each of the following it	items must be included in the closure report.
must be notified 2 days prior to liner inspection) Laboratory analyses of final sampling (Note: appropriate ODC District office must be notified 2 days prior to final sampling) Description of remediation activities Thereby certify that the information given above is true and complete to the best of my knowledge and understand that pursuant to OCD rules and regulations all operators are required to report and/or file certain release notifications and perform corrective actions for releases which may endanger public health or the environment. The acceptance of a C-141 report by the OCD does not relieve the operator of liability should their operations have failed to adequately investigate and remediate contamination that pose a threat to groundwater, surface water, human health or the environment. In addition, OCD acceptance of a C-141 report does not relieve the operator of responsibility for compliance with any other federal, state, or local laws and/or regulations. The responsible party aknowledges they must substantially restore, reclaim, and re-vegetate the impacted surface area to the conditions that existed prior to the release or their final land use in accordance with 19.15.29.13 NMAC including notification to the OCD when reclamation and re-vegetation are complete. Printed Name: Laci Luig	☐ A scaled site and sampling diagram as described in 19.15.29.1	11 NMAC
Description of remediation activities		of the liner integrity if applicable (Note: appropriate OCD District office
Thereby certify that the information given above is true and complete to the best of my knowledge and understand that pursuant to OCD rules and regulations all operators are required to report and/or file certain release notifications and perform corrective actions for releases which may endanger public health or the environment. The acceptance of a C-141 report by the OCD does not relieve the operator of liability should their operations have failed to adequately investigate and remediate contamination that pose a threat to groundwater, surface water, human health or the environment. In addition, OCD acceptance of a C-141 report by the OCD does not relieve the operator of responsibility for compliance with any other federal, state, or local laws and/or regulations. The responsible party acknowledges they must substantially restore, reclaim, and re-vegetate the impacted surface area to the conditions that existed prior to the release or their final land use in accordance with 19.15.29.13 NMAC including notification to the OCD when reclamation and re-vegetation are complete. Printed Name: Laci Luig	☐ Laboratory analyses of final sampling (Note: appropriate ODG	C District office must be notified 2 days prior to final sampling)
and regulations all operators are required to report and/or file certain release notifications and perform corrective actions for releases which may endanger public health or the environment. The acceptance of a C-141 report by the OCD does not relieve the operator of liability should their operations have failed to adequately investigate and remediate contamination that pose a threat to groundwater, surface water, human health or the environment. In addition, OCD acceptance of a C-141 report does not relieve the operator of responsibility for compliance with any other federal, state, or local laws and/or regulations. The responsible party acknowledges they must substantially restore, reclaim, and re-vegetate the impacted surface area to the conditions that existed prior to the release or their final land use in accordance with 19.15.29.13 NMAC including notification to the OCD when reclamation and re-vegetation are complete. Printed Name: Laci Luig	☐ Description of remediation activities	
and regulations all operators are required to report and/or file certain release notifications and perform corrective actions for releases which may endanger public health or the environment. The acceptance of a C-141 report by the OCD does not relieve the operator of liability should their operations have failed to adequately investigate and remediate contamination that pose a threat to groundwater, surface water, human health or the environment. In addition, OCD acceptance of a C-141 report does not relieve the operator of responsibility for compliance with any other federal, state, or local laws and/or regulations. The responsible party acknowledges they must substantially restore, reclaim, and re-vegetate the impacted surface area to the conditions that existed prior to the release or their final land use in accordance with 19.15.29.13 NMAC including notification to the OCD when reclamation and re-vegetation are complete. Printed Name: Laci Luig		
Date: 9/9/2022	and regulations all operators are required to report and/or file certain may endanger public health or the environment. The acceptance of should their operations have failed to adequately investigate and result human health or the environment. In addition, OCD acceptance of compliance with any other federal, state, or local laws and/or regular restore, reclaim, and re-vegetate the impacted surface area to the content of th	In release notifications and perform corrective actions for releases which of a C-141 report by the OCD does not relieve the operator of liability mediate contamination that pose a threat to groundwater, surface water, a C-141 report does not relieve the operator of responsibility for ations. The responsible party acknowledges they must substantially anditions that existed prior to the release or their final land use in
OCD Only Received by:	Printed Name: Laci Luig	Title: ESH Specialist
OCD Only Received by: Jocelyn Harimon Date: 09/12/2022 Closure approval by the OCD does not relieve the responsible party of liability should their operations have failed to adequately investigate and remediate contamination that poses a threat to groundwater, surface water, human health, or the environment nor does not relieve the responsible party of compliance with any other federal, state, or local laws and/or regulations. Closure Approved by: Date: Date: Date:	Signature:	Date: 9/9/2022
Received by:	email: laci.luig@coterra.com	Telephone: (432) 208-3035
Received by:		
Closure approval by the OCD does not relieve the responsible party of liability should their operations have failed to adequately investigate and remediate contamination that poses a threat to groundwater, surface water, human health, or the environment nor does not relieve the responsible party of compliance with any other federal, state, or local laws and/or regulations. Closure Approved by:	OCD Only	
remediate contamination that poses a threat to groundwater, surface water, human health, or the environment nor does not relieve the responsible party of compliance with any other federal, state, or local laws and/or regulations. Closure Approved by:	Received by: Jocelyn Harimon	Date: 09/12/2022
	remediate contamination that poses a threat to groundwater, surface	water, human health, or the environment nor does not relieve the responsible
	Closure Approved by:	Date: 09/13/2022
	Printed Name: Jennifer Nobui	Title: Environmental Specialist A



From: Nobui, Jennifer, EMNRD

To: <u>Laci Luig</u>

Cc: Bratcher, Mike, EMNRD; Hamlet, Robert, EMNRD; Harimon, Jocelyn, EMNRD

Subject: FW: [EXTERNAL] nAPP2223621082 Coriander AOC 1-12 State Com Liner Inspection

Date: Friday, September 2, 2022 10:10:32 AM

Attachments: <u>image003.jpg</u>

<u>0.jpq</u>

WARNING: This email originated from outside of Coterra Energy. Do not click links or open attachments unless you recognize the sender, are expecting the content and know it is safe.



Laci

Thank you for the notification. Please include a copy of this and all notifications in the remedial and/or closure reports to ensure the notifications are documented in the project file.

Thanks, Jennifer Nobui

From: Enviro, OCD, EMNRD < OCD. Enviro@state.nm.us>

Sent: Friday, September 2, 2022 8:04 AM

To: Bratcher, Mike, EMNRD <mike.bratcher@state.nm.us>; Nobui, Jennifer, EMNRD <Jennifer.Nobui@state.nm.us>; Harimon, Jocelyn, EMNRD <Jocelyn.Harimon@state.nm.us>; Hamlet, Robert, EMNRD <Robert.Hamlet@state.nm.us>; Velez, Nelson, EMNRD <Nelson.Velez@state.nm.us>

Subject: Fw: [EXTERNAL] nAPP2223621082 Coriander AOC 1-12 State Com Liner Inspection

From: Laci Luig < Laci.Luig@coterra.com > Sent: Friday, September 2, 2022 7:34 AM

To: Enviro, OCD, EMNRD < OCD. Enviro@state.nm.us >; Ryan Mann - NM SLO

<rmann@slo.state.nm.us>

Subject: [EXTERNAL] nAPP2223621082 Coriander AOC 1-12 State Com Liner Inspection

CAUTION: This email originated outside of our organization. Exercise caution prior to clicking on links or opening attachments.

A liner inspection at the Coriander AOC 1-12 State Com Battery has been scheduled for Thursday, September 8th at 1pm (MST).

Incident ID: nAPP2223621082 Coordinates: 32.33863, -103.62224

Thank you,



Laci Luig | Environmental Safety & Health Specialist
T: 432.571.7810 | M: 432.208.3035 | laci.luig@coterra.com | www.coterra.com
Coterra Energy Inc. | 600 N. Marienfeld Street, Suite 600 | Midland, TX 79701

Coterra Energy Inc. is the result of the merger of Cimarex Energy Co. and Cabot Oil & Gas Corporation on October 1, 2021.

This message may contain confidential and/or privileged information. If you are not the addressee or authorized to receive this for the addressee, you must not use, copy, disclose or take any action based on this message or any information herein. If you have received this message in error, please advise the sender immediately by reply e-mail and delete this message.



Liner Integrity Certification

The following serves to verify that the affected liner has been inspected and found to be in serviceable condition in accordance with 19.15.29.11 A.(5)(a)(i-ii) of the New Mexico Administrative Code.

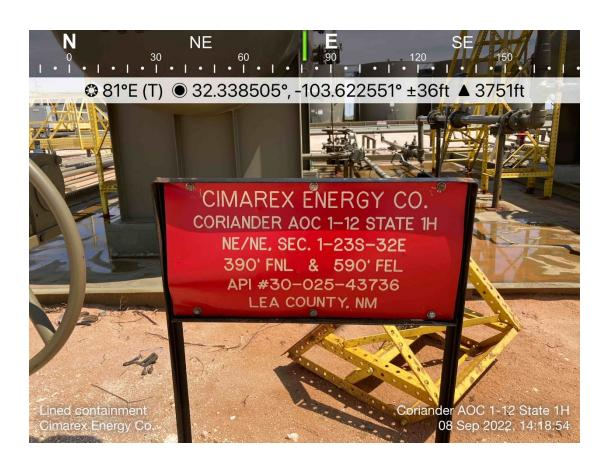
Facility ID: fAPP2123545401

Date: 9/8/2022

Incident ID(s): nAPP2223621082

- ☑ Responsible Party has visually inspected the liner.
- ✓ Liner remains intact and was able to contain the leak in question.
- At least two business days' notice was given to the appropriate division district office before conducting the liner inspection.
- ☑ Photographs illustrating liner integrity are included.
































District I
1625 N. French Dr., Hobbs, NM 88240
Phone: (575) 393-6161 Fax: (575) 393-0720

District II 811 S. First St., Artesia, NM 88210 Phone:(575) 748-1283 Fax:(575) 748-9720

District III 1000 Rio Brazos Rd., Aztec, NM 87410 Phone:(505) 334-6178 Fax:(505) 334-6170

1220 S. St Francis Dr., Santa Fe, NM 87505 Phone:(505) 476-3470 Fax:(505) 476-3462

State of New Mexico Energy, Minerals and Natural Resources Oil Conservation Division 1220 S. St Francis Dr. **Santa Fe, NM 87505**

CONDITIONS

Action 142285

CONDITIONS

Operator:	OGRID:
CIMAREX ENERGY CO.	215099
600 N. Marienfeld Street	Action Number:
Midland, TX 79701	142285
	Action Type:
	[C-141] Release Corrective Action (C-141)

CONDITIONS

Created By		Condition Date
jnobui	Closure Approved.	9/13/2022