Page 6

Oil Conservation Division

Incident ID	nAPP2229147743
District RP	
Facility ID	
Application ID	

Page 1 of 12

Closure

The responsible party must attach information demonstrating they have complied with all applicable closure requirements and any conditions or directives of the OCD. This demonstration should be in the form of a comprehensive report (electronic submittals in .pdf format are preferred) including a scaled site map, sampling diagrams, relevant field notes, photographs of any excavation prior to backfilling, laboratory data including chain of custody documents of final sampling, and a narrative of the remedial activities. Refer to 19.15.29.12 NMAC.

Closure Report Attachment Checklist: Each of the following items must be included in the closure report. A scaled site and sampling diagram as described in 19.15.29.11 NMAC Photographs of the remediated site prior to backfill or photos of the liner integrity if applicable (Note: appropriate OCD District office must be notified 2 days prior to liner inspection) Laboratory analyses of final sampling (Note: appropriate ODC District office must be notified 2 days prior to final sampling) Description of remediation activities I hereby certify that the information given above is true and complete to the best of my knowledge and understand that pursuant to OCD rules and regulations all operators are required to report and/or file certain release notifications and perform corrective actions for releases which may endanger public health or the environment. The acceptance of a C-141 report by the OCD does not relieve the operator of liability should their operations have failed to adequately investigate and remediate contamination that pose a threat to groundwater, surface water, human health or the environment. In addition, OCD acceptance of a C-141 report does not relieve the operator of responsibility for compliance with any other federal, state, or local laws and/or regulations. The responsible party acknowledges they must substantially restore, reclaim, and re-vegetate the impacted surface area to the conditions that existed prior to the release or their final land use in accordance with 19.15.29.13 NMAC including notification to the OCD when reclamation and re-vegetation are complete. Printed Name: <u>Melodie Sanjari</u> Title: Environmental Professional Signature: <u>Melodie Sanjavi</u> Date: 12/7/2022 email: msanjari@marathonoil.com Telephone: 575-988-8753 **OCD Only** Date: 3/15/2023 Received by: Robert Hamlet Closure approval by the OCD does not relieve the responsible party of liability should their operations have failed to adequately investigate and remediate contamination that poses a threat to groundwater, surface water, human health, or the environment nor does not relieve the responsible party of compliance with any other federal, state, or local laws and/or regulations. Closure Approved by: <u>Robert Hamlet</u> Date: <u>3/15/2023</u> Printed Name: Robert Hamlet Title: Environmental Specialist - Advanced

District I 1625 N. French Dr., Hobbs, NM 88240 District II 811 S. First St., Artesia, NM 88210 District III 1000 Rio Brazos Road, Aztec, NM 87410 District IV 1220 S. St. Francis Dr., Santa Fe, NM 87505 State of New Mexico Energy Minerals and Natural Resources Department

Oil Conservation Division 1220 South St. Francis Dr. Santa Fe, NM 87505 Form C-141 Revised August 24, 2018 Submit to appropriate OCD District office

)

Page 2 of 12

Incident ID	nAPP2229147743
District RP	
Facility ID	
Application ID	

Release Notification

Responsible Party

Responsible Party Marathon Oil Permian LLC	OGRID 372098
Contact Name Melodie Sanjari	Contact Telephone 575-988-8753
Contact email msanjari@marathonoil.com	Incident # (assigned by OCD)
Contact mailing address 4111 S. Tidwell Rd., Carlsbad, NM 8220	

Location of Release Source

Latitude 32.3419249

Longitude -104.2417534

(NAD 83 in decimal degrees to 5 decimal places)

Site Name CATAPULT FEE 510 TB	Site Type Oil & Gas CTB
Date Release Discovered: 10/18/2022	Facility ID: fAPP2126037113

Unit Letter	Section	Township	Range	County
0	36	22S	26E	Eddy

Surface Owner: State Federal Tribal Private (Name:

Nature and Volume of Release

Material(s) Released (Select all that apply and attach calculations or specific justification for the volumes provided below)

Crude Oil	Volume Released (bbls)	Volume Recovered (bbls)
Produced Water	Volume Released (bbls) 240	Volume Recovered (bbls) 240
	Is the concentration of dissolved chloride in the produced water >10,000 mg/l?	Yes No
Condensate	Volume Released (bbls)	Volume Recovered (bbls)
Natural Gas	Volume Released (Mcf)	Volume Recovered (Mcf)
Other (describe)	Volume/Weight Released (provide units)	Volume/Weight Recovered (provide units)

Cause of Release

The E Transmitter for the Water Transfer Pump flatlined, which resulted in an overflow failure from 2 of the tanks that resulted in the release of 240 bbl. of produced water within the lined, secondary containment. A notice will be sent out prior to a liner integrity inspection.

breeived by OCD: 12/7/2022 7:12:18 AM State of New Mexico		Page 3	
e 2 Oil Conservation Division	Incident ID	nAPP2229147743	
	District RP		
		Facility ID	
		Application ID	
Was this a major release as defined by 19.15.29.7(A) NMAC?	If YES, for what reason(s) does the responsible party Volume	consider this a major release	,
🛛 Yes 🗌 No			
If YES, was immediate n NOR Submitted 10/18/20	notice given to the OCD? By whom? To whom? When 022	n and by what means (phone,	email, etc)?
	Initial Response		ld result in injury
The responsible	party must under take the jottowing actions inineatately antess they e		
The source of the rel	ease has been stopped.	nment.	
\boxtimes The source of the rel \boxtimes The impacted area has	ease has been stopped. as been secured to protect human health and the environ		nt devices
 The source of the rel The impacted area had a second to the impact of the	ease has been stopped. as been secured to protect human health and the environ ave been contained via the use of berms or dikes, absor	bent pads, or other containme	nt devices.
 The source of the rel The impacted area had a second second	ease has been stopped. as been secured to protect human health and the environ	bent pads, or other containme	nt devices.

Per 19.15.29.8 B. (4) NMAC the responsible party may commence remediation immediately after discovery of a release. If remediation has begun, please attach a narrative of actions to date. If remedial efforts have been successfully completed or if the release occurred within a lined containment area (see 19.15.29.11(A)(5)(a) NMAC), please attach all information needed for closure evaluation.

I hereby certify that the information given above is true and complete to the best of my knowledge and understand that pursuant to OCD rules and regulations all operators are required to report and/or file certain release notifications and perform corrective actions for releases which may endanger public health or the environment. The acceptance of a C-141 report by the OCD does not relieve the operator of liability should their operations have failed to adequately investigate and remediate contamination that pose a threat to groundwater, surface water, human health or the environment. In addition, OCD acceptance of a C-141 report does not relieve the operator of responsibility for compliance with any other federal, state, or local laws and/or regulations.

Printed Name: <u>Melodie Sanjari</u>	Title: <u>Environmental Professional</u>
Signature: <u>Melodie Sanjari</u>	Date: 10/21/2022
email: <u>msanjari@marathonoil.com</u>	Telephone: <u>575-988-8753</u>
OCD Only	
Received by:	Date:

Page 6

Oil Conservation Division

Incident ID	nAPP2229147743
District RP	
Facility ID	
Application ID	

Page 4 of 12

Closure

The responsible party must attach information demonstrating they have complied with all applicable closure requirements and any conditions or directives of the OCD. This demonstration should be in the form of a comprehensive report (electronic submittals in .pdf format are preferred) including a scaled site map, sampling diagrams, relevant field notes, photographs of any excavation prior to backfilling, laboratory data including chain of custody documents of final sampling, and a narrative of the remedial activities. Refer to 19.15.29.12 NMAC.

Closure Report Attachment Checklist: Each of the following items must be included in the closure report. A scaled site and sampling diagram as described in 19.15.29.11 NMAC Photographs of the remediated site prior to backfill or photos of the liner integrity if applicable (Note: appropriate OCD District office must be notified 2 days prior to liner inspection) Laboratory analyses of final sampling (Note: appropriate ODC District office must be notified 2 days prior to final sampling) Description of remediation activities I hereby certify that the information given above is true and complete to the best of my knowledge and understand that pursuant to OCD rules and regulations all operators are required to report and/or file certain release notifications and perform corrective actions for releases which may endanger public health or the environment. The acceptance of a C-141 report by the OCD does not relieve the operator of liability should their operations have failed to adequately investigate and remediate contamination that pose a threat to groundwater, surface water, human health or the environment. In addition, OCD acceptance of a C-141 report does not relieve the operator of responsibility for compliance with any other federal, state, or local laws and/or regulations. The responsible party acknowledges they must substantially restore, reclaim, and re-vegetate the impacted surface area to the conditions that existed prior to the release or their final land use in accordance with 19.15.29.13 NMAC including notification to the OCD when reclamation and re-vegetation are complete. Printed Name: <u>Melodie Sanjari</u> Title: <u>Environmental Professional</u> Signature: <u>Melodie Sanjari</u> Date: 12/7/2022 Telephone: 575-988-8753 email: msanjari@marathonoil.com **OCD Only** Received by: Date: Closure approval by the OCD does not relieve the responsible party of liability should their operations have failed to adequately investigate and remediate contamination that poses a threat to groundwater, surface water, human health, or the environment nor does not relieve the responsible party of compliance with any other federal, state, or local laws and/or regulations. Closure Approved by: _____ Date: _____ Title: Printed Name:

From:	Sanjari, Melodie (MRO)
To:	OCDOnline@state.nm.us; Enviro, OCD, EMNRD
Subject:	Marathon Oil - 48 Hour Notice - nAPP2229147743
Date:	Tuesday, November 22, 2022 3:15:40 PM
Attachments:	image001.jpg

Melodie Sanjari

Environmental Professional Permian & Oklahoma 575-988-8753



From: Sanjari, Melodie (MRO)
Sent: Tuesday, November 22, 2022 3:14 PM
To: OCDOnline@emnrd.nm.gov
Subject: Marathon Oil - 48 Hour Notice - nAPP2229147743

Good Afternoon,

Please let this email serve as the required notification prior to a liner integrity inspection to take place on November 30th at the Catapult location to close out incident nAPP2229147743.

Please let me know if you have any questions or plan to attend.

Thank you

Melodie Sanjari

Environmental Professional Permian & Oklahoma 575-988-8753



Liner Integrity Inspection (Photos Attached)

Date: 11 30/2022 Facility: Arrport / Cataputt Fee 48 Hour Notification Given On: 11/22/2022

Responsible party has visually inspected the liner

Liner remains intact

Liner had the ability to contain the leak in question:

Notes:

pressure washed facility week of 11/28 Small ampunt of rainwater incontainment no pps, tears & Failures.

Company Representative(s)


M. Sanjari


Received by OCD: 12/7/2022 7:12:18 AM


Melodie Sanjari


() () () N () N











District I 1625 N. French Dr., Hobbs, NM 88240 Phone: (575) 393-6161 Fax: (575) 393-0720 District II

811 S. First St., Artesia, NM 88210 Phone:(575) 748-1283 Fax:(575) 748-9720

District III

1000 Rio Brazos Rd., Aztec, NM 87410 Phone:(505) 334-6178 Fax:(505) 334-6170

District IV 1220 S. St Francis Dr., Santa Fe, NM 87505 Phone:(505) 476-3470 Fax:(505) 476-3462

State of New Mexico Energy, Minerals and Natural Resources Oil Conservation Division 1220 S. St Francis Dr. Santa Fe, NM 87505

CONDITIONS

Operator:	OGRID:
MARATHON OIL PERMIAN LLC	372098
990 Town & Country Blvd.	Action Number:
Houston, TX 77024	164676
	Action Type:
	[C-141] Release Corrective Action (C-141)

CONDITIONS

Created By Condition

We have received your closure report and final C-141 for Incident #NAPP2229147743 CATAPULT CTB, thank you. This closure is approved. 3/15/2023 rhamlet

CONDITIONS

Action 164676

Condition Date