### **NM OIL CONSERVATION**

ARTESIA DISTRICT

SEP 28 2017

Form C-141 Revised April 3, 2017

State of New Mexico Energy Minerals and Natural Resources

> Oil Conservation Division 1220 South St. Francis Dr. Santa Fe. NM 87505

Submit Peopy to appropriate District Office in accordance with 19.15.29 NMAC.

District I
1625 N. French Dr., Hobbs, NM 88240
District II
811 S. First St., Artesia, NM 88210
District III
1000 Rio Brazos Road, Aztec, NM 87410
District IV
1220 S. St. Francis Dr. Santa Fe. NM 875

1220 S. St. Francis I	Dr., Santa F	e, NM 87505	;	Sa	anta Fe	e, NM 875	05					
			Rele	ase Notific	cation	n and Co	rrective A	ction				
					OPE	ERATOR						
	27254	1031							✓ Initia	l Report		Final Repor
Name of Comp	oany					Contact						
EOG Y Resour	rces, Inc.		2	.5575		Chase Settle		<u> </u>				
Address		37 C 0001	^		1	Telephone N						
	104 S. 4th Street Artesia NM 88210					575-748-14						
Facility Name Kleeman PD & Platt PA Battery						Facility Typ Battery	e					
Recentan FD & Flatt FA Battery						Dattery			·			
Surface Owner	•			Mineral (	Owner				API No.			
Private				Private					30-015-	00253		
				·····		N OF REI	LEASE		***************************************		····	
1 1		Township	Range 26E	Feet from the 1950	North Sou	/South Line	Feet from the 990	1	Vest Line Vest	County		
L	20 ]	18S	L			······································		I	rest	Eddy		
				Latitude <u>32.71</u>	<u>1563</u> Lo	ongitude <u>-10</u>	<u>4.35731</u> NAD8	3				
				NAT	<b>TURE</b>	OF RELI	EASE					
Type of Release						Volume of			Volume R			
Crude Oil/Produ Source of Releas		•				27 B/O, 11			1 B/O, 0 1		COTIATU	,
Tank	se					Date and Hour of Occurrence Date and Hour of Discovery 9/12/2017; 7:42 AM 9/12/2017; 7:42 AM						
Was Immediate	Notice Gi					If YES, To Whom?						
		×	Yes _	No 🔲 Not R	equired							
By Whom?						Date and H		λď				
Robert Asher Was a Watercou	rse Reach	ed?		· · · · · · · · · · · · · · · · · · ·			12, 2017, 1:40 Plolume Impacting (		ercourse.			
			Yes 🏻	No								
If a Watercourse	was Impa	cted, Descr	ibe Fully.	' N/A								***************************************
Describe Cause												
The cause of the	release w	as determin	ed to be fr	om a hole in the	bottom c	of the producti	ion tank.					
Describe Area A										**************************************		
							eported when th					
NMOCD. Vert	tical and h	orizontal de	lineation s	amples will be to	iken and	analysis ran f	for TPH & BTEX will be submitted	(chloric	des for docu	mentation).	If init	tial analytical
							ound Water: >50					
							ody: >1000', SIT				,	~, p
I hereby certify t	that the in	formation gi	ven above	is true and comp	olete to t	he best of my	knowledge and u	ınderstar	nd that purs	uant to NM		
							nd perform correc					
							arked as "Final R on that pose a thr					
							e the operator of					
federal, state, or				And the second s			-					
S:						OIL CON	<u>SERV</u>	ATION	DIVISIO	<u>N</u>		
Signature:						Signed	n 📡	11. 1	٧.			
Printed Name: Chase Settle				Approved by	Environmental S			) strated ad C.	*			
Title: Rep Safet	y & Envir	onmental II				Approval Da	MAGL	a	Expiration I	Date: N/	$\overline{A}$	
											P	
E-mail Address:	chase_se	ttle@eogres	sources.com	m		Conditions of	t Approval:	۸ ۱۱ ۸	اممياما	Attached	AL.	MAAN
Date: September 28, 2017 Phone: 575-748-4171					171		Dee)	WT1	1chec	1 0	KY	-44-66

\* Attach Additional Sheets If Necessary

Page 2 of 160

Incident ID	nAB1727254031
District RP	
Facility ID	
Application ID	

### Closure

The responsible party must attach information demonstrating they have complied with all applicable closure requirements and any conditions or directives of the OCD. This demonstration should be in the form of a comprehensive report (electronic submittals in .pdf format are preferred) including a scaled site map, sampling diagrams, relevant field notes, photographs of any excavation prior to backfilling, laboratory data including chain of custody documents of final sampling, and a narrative of the remedial activities. Refer to 19.15.29.12 NMAC.

Closure Report Attachment Checklist: Each of the following is	tems must be included in the closure report.
X A scaled site and sampling diagram as described in 19.15.29.1	11 NMAC
X Photographs of the remediated site prior to backfill or photos must be notified 2 days prior to liner inspection)	of the liner integrity if applicable (Note: appropriate OCD District office
X Laboratory analyses of final sampling (Note: appropriate ODC	C District office must be notified 2 days prior to final sampling)
X Description of remediation activities	
and regulations all operators are required to report and/or file certai may endanger public health or the environment. The acceptance of should their operations have failed to adequately investigate and rer human health or the environment. In addition, OCD acceptance of	ations. The responsible party acknowledges they must substantially onditions that existed prior to the release or their final land use in
OCD Only	
Received by: OCD	Date:
	of liability should their operations have failed to adequately investigate and water, human health, or the environment nor does not relieve the responsible or regulations.
Closure Approved by: Ashley Maxwell	Date: 8/18/2023
Closure Approved by:  Ashley Maxwell  Printed Name:  Ashley Maxwell	Title: Environmental Specialist



July 28, 2023 Vertex Project #: 22E-00123-13

Spill Closure Report: Kleeman PB Battery

Unit L, Section 26, Township 18 South, Range 26 East

API: 30-015-00253 County: Eddy

Incident ID: nAB1727254031 Incident Report: 2RP-4422

Prepared For: EOG Resources, Inc.

104 S. 4th Street

Artesia, New Mexico 88210

New Mexico Oil Conservation Division - District 2 - Artesia

811 S. 1st Street

Artesia, New Mexico 88210

EOG Resources, Inc. (EOG) retained Vertex Resource Services Inc. (Vertex) to conduct a spill assessment and remediation for an oil release that occurred on September 12, 2017, at Kleeman PB Battery, API 30-015-00253 (hereafter referred to as "Kleeman"). EOG submitted an initial C-141 Release Notification (Attachment 1) to New Mexico Oil Conservation Division (NMOCD) District 2 on September 12, 2017. Incident ID number nAB1727254031 was assigned to this incident.

This letter provides a description of the release assessment and remediation activities and demonstrates that closure criteria established in Table I of 19.15.29.12 New Mexico Administrative Code (NMAC; New Mexico Oil Conservation Division, 2018) are being met and all applicable regulations are being followed. This document is intended to serve as a final report to obtain approval from NMOCD for the closure of this release.

#### **Incident Description**

On September 12, 2017, a release at EOG's Kleeman site occurred when a hole in the bottom of the production tank caused fluid to dump out. The fluid was released from the tank to the area inside the earthen containment. The production tank breach resulted in the release of 27 barrels of oil and 110 barrels of produced water into the containment. The volume of the recovered fluids was estimated to be 1 barrel of oil. No fluids were released into any waterways.

#### **Site Characterization**

The release at Kleeman occurred on private land at 32.71563° N, 104.35731° W, approximately 9.12 miles southeast of Artesia, New Mexico. The legal description for the site is Unit L, Section 26, Township 18 South, Range 26 East in Eddy County, New Mexico. This location is within the Permian Basin in southeast New Mexico and has historically been used for oil and gas exploration and production, and rangeland.

2022 Spill Assessment and Closure January 2023

Kleeman is typical of oil and gas exploration and production sites on the northwest portion of the Permian Basin and is currently used for oil and gas production and storage. The following sections specifically describe the release area on the southern section of the constructed pad where the earthen containment is located, directly northwest of the lease road (Attachment 2 – Figure 1).

The surrounding landscape is associated with ridges, fans, fan remnants, and alluvial fans with elevations ranging between 1,100 and 5,300 feet. The climate is semiarid with average annual precipitation ranging between 7 and 15 inches. Using information from the United States Department of Agriculture, the dominant vegetation was determined to be principally tobosa, burro grass, and other short-perennial grasses. Grasses with mixed shrub communities dominate the historic plant community (United States Department of Agriculture, Natural Resources Conservation Service, 2021). Limited to no vegetation is observed growing on the compacted production pad, right-of-way, and access road.

The Geological Map of New Mexico indicates the surface geology at Kleeman is comprised primarily of Qp — Piedmont alluvial deposits from Holocene to upper Pleistocene ages (The New Mexico Bureau of Geology and Mineral Resources, 2022) The United States Department of Agriculture Web Soil Survey characterizes the soil at the site as Reagan Loam Soils. The soil is well-drained with low runoff and moderately high to high moisture levels in the profile. The karst geology potential for Kleeman is medium (United States Department of the Interior, Bureau of Land Management, 2022).

There is no surface water located at Kleeman. The nearest significant watercourse, as defined in Subsection P of 19.15.17.7 NMAC, is the Pecos River located approximately 3.14 miles east of the site (United States Fish and Wildlife Service, 2022). At Kleeman, there is no near continuously flowing watercourses or significant watercourses, lakebeds, sinkholes, playa lakes or other critical water or community features as outlined in Paragraph (4) of Subsection C of 19.15.29.12 NMAC.

The nearest groundwater data to Kleeman is a water well located approximately 0.46 miles northwest of the site (New Mexico Office of the State Engineer, 2023). Data from 2022 shows the USGS well had a depth to groundwater of 75 feet below ground surface (bgs). Information pertaining to the depth to groundwater determination is included in Attachment 4.

#### **Closure Criteria Determination**

Using site characterization information, a closure criteria determination worksheet (Attachment 4) was completed to determine if the release was subject to any of the special case scenarios outlined in Paragraph (4) of Subsection C of 19.15.29.12 NMAC.

Based on the data included in the closure criteria determination worksheet, the release at Kleeman is not subject to the requirements of Paragraph (4) of Subsection C of 19.15.29.12 NMAC. The nearest groundwater data is younger than 25 years and located closer than 0.5 miles from the release site; therefore, the depth to groundwater can accurately be determined. The closure criteria for the site is determined to be associated with the following constituent concentration

2022 Spill Assessment and Closure January 2023

limits (Table 1). The depth to groundwater was determined by drilling a borehole on site. The borehole was advanced to 55 feet bgs. The borehole was left to recharge as per the NMOSE requirements. It was determined that no water was present after the 72-hour recharge period. The borehole was plugged and abandoned. The bore logs that documented this information are included in Attachment 4.

Table 1. Closure Criteria for Soils to Remediation & Reclamation Standards							
	Constituent	Limit					
0.4 foot has (10.15.20.12)	Chloride	600 mg/kg					
0-4 feet bgs (19.15.29.13)	TPH (GRO+DRO+MRO)	100 mg/kg					
	Chloride	10,000 mg/kg					
	TPH (GRO+DRO+MRO)	2,500 mg/kg					
DTGW 51-100 feet (19.15.29.12)	GRO+DRO	1,000 mg/kg					
	BTEX	50 mg/kg					
	Benzene	10 mg/kg					

TDS – total dissolved solids, TPH – total petroleum hydrocarbons, GRO – gas range organics, DRO – diesel range organics, MRO – motor oil range organics, BTEX – benzene, toluene, ethylbenzene and xylenes.

#### **Remedial Actions**

On December 15, 2022, EOG contracted Vertex to complete release remediation at Kleeman through field screening procedures, oversight of the excavation, and final confirmatory sampling. The daily field reports with final excavation documentation are included in Attachment 5

Remediation began on December 15, 2022, and was halted on January 12, 2023, due to production equipment obstructing a portion of the remediation area on the west side, deeming it unsafe to excavate with machinery. Excavation and confirmation sampling continued on July 24, 2023, after the production equipment had been moved by the current operator to allow for safe excavation. Vertex had a representative on-site during both events to conduct field screening procedures and collected a total of 34 five-point composite confirmatory samples from the base and sidewalls of the excavation, at depths ranging between 4 feet and 14 feet bgs. The top four feet of the excavation was remediated to NMOCD's strictest closure criteria to horizontally delineate the release. Notifications that confirmatory samples were being collected were provided to NMOCD before every sampling event and are included in Attachment 6, as required by Subparagraph (a) of Paragraph (1) of Subsection D 19.15.29.12 NMAC.

Each composite sample was representative of no more than 200 square feet per the alternate sampling method outlined in Subparagraph (c) of Paragraph (1) of Subsection D 19.15.29.12 NMAC, which does not require prior NMOCD approval. The composite samples were placed into laboratory-provided containers, preserved on ice, and submitted to a National Environmental Laboratory Accreditation Program-approved laboratory for chemical analysis.

Laboratory analyses included Method 300.0 for chlorides, Method 8021B for volatile organics, including BTEX, and EPA Method 8015 for TPH, including MRO, DRO, and GRO. Confirmatory sample analytical data are summarized in Table 2 (Attachment 3). Laboratory data reports and chain of custody forms are included in Attachment 7.

2022 Spill Assessment and Closure January 2023

A GeoExplorer 7000 Series Trimble global positioning system unit, or equivalent, was used to map the approximate center of each of the five-point composite samples. The confirmatory sample locations are presented in Figure 2 (Attachment 2). Relevant equipment and prominent features/reference points at the site are mapped as well.

#### **Closure Request**

Vertex recommends no additional remediation action to address the release at Kleeman. Laboratory analyses of confirmation samples collected at Kleeman show final confirmatory values below NMOCD closure criteria for areas where depth to groundwater is between 51-100 feet bgs with the top four feet meeting the reclamation requirements of 19.15.29.13 NMAC. There are no anticipated risks to human, ecological, or hydrological receptors at the release site.

The excavation was backfilled with non-waste-containing, uncontaminated, earthen material, sourced locally, and placed to meet the site's existing grade to prevent water ponding and erosion.

Vertex requests that this incident (nAB1727254031) be closed as all closure requirements set forth in Subsection E of 19.15.29.12 NMAC have been met. EOG certifies that all information in this report and the attachments is correct and that they have complied with all applicable closure requirements and conditions specified in Division rules and directives to meet NMOCD requirements to obtain closure on the September 12, 2017, release at Kleeman.

Should you have any questions or concerns, please do not hesitate to contact the undersigned at 575.988.1472 or cdixon@vertex.ca.

Fernando Rodriguez	8/17/2023
Fernando Rodriguez B.Sc.	Date
NTERMEDIATE BIOLOGIST, REPORTING	
01 -	
Chance Dixon	8/17/2023
Chance Dixon B.Sc. ′	Date
PROJECT MANAGER, REPORT REVIEW	

2022 Spill Assessment and Closure January 2023

#### **Attachments**

Attachment 1.	NMOCD C-141 Report
---------------	--------------------

Attachment 2. Figures

Attachment 3. Summarized Lab Data Tables

Attachment 4. Closure Criteria for Soils Impacted by a Release Research Determination Documentation

Attachment 5. Daily Field Reports with Photographs

Attachment 6. Required 48-Hour Notification of Confirmatory Sampling to Regulatory Agencies

Attachment 7. Laboratory Data Reports and Chain of Custody Forms

2022 Spill Assessment and Closure January 2023

#### References

- Google Inc. (2022). Google Earth Pro (Version 7.3.3) [Software]. Retrieved from https://earth.google.com
- New Mexico Bureau of Geology and Mineral Resources. (2019). *Interactive Geologic Map*. Retrieved from http://geoinfo.nmt.edu
- New Mexico Office of the State Engineer, New Mexico Water Rights Reporting System. (2019). *Well Log/Meter Information Report*. Retrieved from http://nmwrrs.ose.state.nm.us/nmwrrs/meterReport.html
- New Mexico Water Rights Reporting System. (2019a). Water Column/Average Depth to Water Report. Retrieved from http://nmwrrs.ose.state.nm.us/nmwrrs/waterColumn.html
- New Mexico Water Rights Reporting System. (2019b). Point of Diversion Location Report. Retrieved from http://nmwrrs.ose.state.nm.us/nmwrrs/wellSurfaceDiversion.html
- United States Department of Agriculture, Soil Conservation Service in Cooperation with New Mexico Agricultural Experiment Station. (1971). Soil Survey, New Mexico. Retrieved from http://www.wipp.energy.gov/librar y/Information\_Repository\_A/Supplemental\_Information/Chugg%20et%20al%201971%20w-map.pdf
- United States Department of Homeland Security, FEMA Flood Map Service Center. (2010). *Flood Map Number* 35015C1875D. Retrieved from https://msc.fema.gov/portal/search?AddressQuery=malaga%20new%20mexic o#searchresultsanchor
- United States Department of the Interior, Bureau of Land Management. (2019) *New Mexico Cave/Karsts*. Retrieved from https://www.blm.gov/programs/recreation/recreation-programs/caves/new-mexico
- United State Fish and Wildlife Service. (2019). *National Wetland Inventory Surface Waters and Wetland*. Retrieved from https://www.fws.gov/wetlands/data/mapper.html

2022 Spill Assessment and Closure January 2023

#### Limitations

This report has been prepared for the sole benefit of EOG Resources, Inc. This document may not be used by any other person or entity, with the exception of the New Mexico Oil Conservation Division, without the express written consent of Vertex Resource Services Inc. (Vertex) and EOG. Any use of this report by a third party, or any reliance on decisions made based on it, or damages suffered as a result of the use of this report are the sole responsibility of the user.

The information and conclusions contained in this report are based upon work undertaken by trained professionals and technical staff in accordance with generally accepted scientific practices current at the time the work was performed. The conclusions and recommendations presented represent the best judgment of Vertex based on the data collected during the assessment. Due to the nature of the assessment and the data available, Vertex cannot warrant undiscovered environmental liabilities. Conclusions and recommendations presented in this report should not be considered legal advice.

### ATTACHMENT 1

### NM OIL CONSERVATION

ARTESIA DISTRICT

SEP 28 2017

Form C-141 Revised April 3, 2017

District I
1625 N. French Dr., Hobbs, NM 88240
District II
811 S. First St., Artesia, NM 88210
District III
1000 Rio Brazos Road, Aztec, NM 87410
District IV
1220 S. St. Francis Dr., Santa Fe, NM 87505

State of New Mexico Energy Minerals and Natural Resources

> Oil Conservation Division 1220 South St. Francis Dr. Santa Fe, NM 87505

Submer People to appropriate District Office in accordance with 19.15.29 NMAC.

	on and Corrective Action						
NAB1727254031	PERATOR						
Name of Company	☐ Initial Report ☐ Final Report ☐ Contact						
EOG Y Resources, Inc. 25675	Chase Settle						
Address	Telephone No.						
104 S. 4th Street Artesia NM 88210	575-748-1471						
Facility Name Kleeman PD & Platt PA Battery	Facility Type Battery						
Surface Owner Mineral Owner Private Private	API No. 30-015-00253						
	DN OF RELEASE th/South Line   Feet from the   East/West Line   County						
	outh 990 West Eddy						
Latitude <u>32.71563</u>	Longitude <u>-104.35731</u> NAD83						
NATUR	E OF RELEASE						
Type of Release Crude Oil/Produced Water	Volume of Release Volume Recovered 27 B/O, 110 B/PW 1 B/O, 0 B/PW						
Source of Release	Date and Hour of Occurrence Date and Hour of Discovery						
Tank	9/12/2017; 7:42 AM 9/12/2017; 7:42 AM If YES, To Whom?						
Was Immediate Notice Given?  ☐ Yes ☐ No ☐ Not Require							
By Whom? Robert Asher	Date and Hour September 12, 2017, 1:40 PM						
Was a Watercourse Reached?	If YES, Volume Impacting the Watercourse.						
☐ Yes ☒ No							
If a Watercourse was Impacted, Describe Fully.* N/A							
Describe Cause of Problem and Remedial Action Taken.*  The cause of the release was determined to be from a hole in the bottom	n of the production tank.						
Describe Area Affected and Cleanup Action Taken.*							
	acted will be reported when the characterization plan is submitted to						
NMOCD. Vertical and horizontal delineation samples will be taken a	nd analysis ran for TPH & BTEX (chlorides for documentation). If initial analytical Report, C-141 will be submitted to the OCD requesting closure. If the analytical						
	D. Depth to Ground Water: >50 -99' (58', Section 26, T18S, R26E, per						
NMOSE & USGS), Wellhead Protection Area: No, Distance to S	irface Water Body: >1000', SITE RANKING IS 10.						
I hereby certify that the information given above is true and complete t	o the best of my knowledge and understand that pursuant to NMOCD rules and enotifications and perform corrective actions for releases which may endanger						
public health or the environment. The acceptance of a C-141 report by	the NMOCD marked as "Final Report" does not relieve the operator of liability						
	iate contamination that pose a threat to ground water, surface water, human health t does not relieve the operator of responsibility for compliance with any other						
federal, state, or local laws and/or regulations.	t does not reneve the operator of responsibility for compliance with any other						
6: 1	OIL CONSERVATION DIVISION						
Signature:	Signed By Mike Breasness						
Printed Name: Chase Settle	Approved by Environmental Specialist:						
Title: Rep Safety & Environmental II	Approval Date: 4 29 17 Expiration Date: N/A						
E-mail Address: chase_settle@eogresources.com	Conditions of Approval:						
Date: September 28, 2017 Phone: 575-748-4171	See) Oftochool 300-4422						
Attach Additional Sheets If Necessary							

Page 12 of 160

Incident ID	nAB1727254031
District RP	
Facility ID	
Application ID	

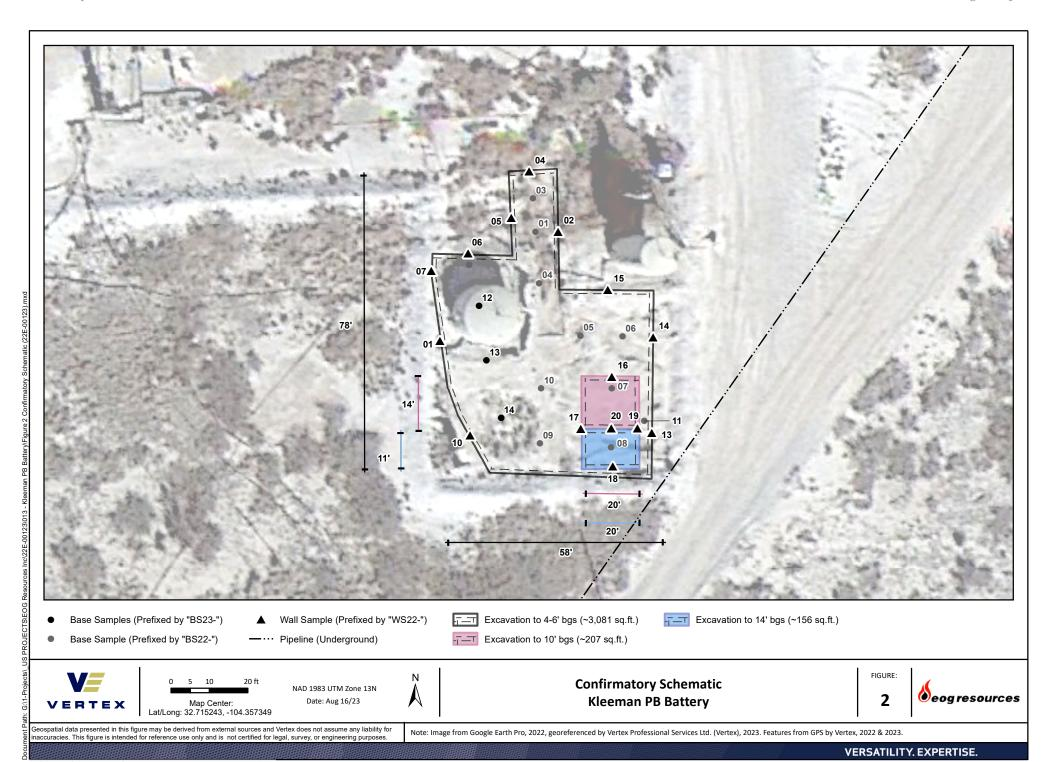
### Closure

The responsible party must attach information demonstrating they have complied with all applicable closure requirements and any conditions or directives of the OCD. This demonstration should be in the form of a comprehensive report (electronic submittals in .pdf format are preferred) including a scaled site map, sampling diagrams, relevant field notes, photographs of any excavation prior to backfilling, laboratory data including chain of custody documents of final sampling, and a narrative of the remedial activities. Refer to 19.15.29.12 NMAC.

Closure Report Attachment Checklist: Each of the following items must be included in the closure report.

	-
$\overline{X}$ A scaled site and sampling diagram as described in 19.15.29.	11 NMAC
Note That Photographs of the remediated site prior to backfill or photos must be notified 2 days prior to liner inspection)	s of the liner integrity if applicable (Note: appropriate OCD District office
X Laboratory analyses of final sampling (Note: appropriate OD	C District office must be notified 2 days prior to final sampling)
X Description of remediation activities	
and regulations all operators are required to report and/or file certain may endanger public health or the environment. The acceptance of should their operations have failed to adequately investigate and replacement human health or the environment. In addition, OCD acceptance of compliance with any other federal, state, or local laws and/or regular restore, reclaim, and re-vegetate the impacted surface area to the confidence with 19.15.29.13 NMAC including notification to the Confidence of the confidence with 19.15.29.13 NMAC including notification to the Confidence of the confiden	ations. The responsible party acknowledges they must substantially onditions that existed prior to the release or their final land use in
OCD Only	
Received by:	Date:
	of liability should their operations have failed to adequately investigate and water, human health, or the environment nor does not relieve the responsible for regulations.
Closure Approved by:	Date:
Printed Name:	Title:

### ATTACHMENT 2



### **ATTACHMENT 3**

Client Name: EOG Resources, Inc. Site Name: Kleeman PB Battery NMOCD Tracking #: nAB1727254031

Project #: 22E-00123-13

Lab Reports: 2212A72, 2212B88, 2212D98, 2212F02, 2301269, 2308195, 2308378

	Table 3. Co	onfirmatory Sam	ole Field S	creen and	Laborator	y Results	- Depth to	Groundw	ater 51-10	0 Feet BG	S (Reclam	ation)	
S	ample Descrip	otion	Fi	eld Screeni	ng			Petrole	um Hydro	carbons			
			qs			Vol	atile			Extractable	;		Inorganic
Sample ID	Depth (ft)	Sample Date	Volatile Organic Compounds	Extractable Organic  Compounds (PetroFlag)	(3) Chloride Concentration	Benzene (mg/kg)	Barex (Total)	(GRO)	Diesel Range Organics (DRO)	Motor Oil Range Organics (MRO)	(mg/kg)	Total Petroleum 전 Hydrocarbons (TPH)	3) Chloride Concentration
BES22-01	4	12/22/2022	ND	50	2,639	ND	ND	ND	ND	ND	ND	ND	840
BES22-02	4	12/16/2022	-	105	940	ND	ND	ND	150	150	150	300	ND
BES22-03	4	12/16/2022	-	513	875	ND	ND	ND	510	1000	510	1510	ND
BES22-04	4	12/16/2022	-	420	783	ND	ND	ND	240	390	240	630	ND
BES22-05	4	12/16/2022	-	332	753	ND	ND	ND	290	600	290	890	ND
BES22-06	4	12/16/2022	-	375	1,013	ND	ND	ND	270	690	270	960	ND
BES22-07	10	12/21/2022	28	430	630	ND	ND	ND	32	ND	32	32	120
BES22-08	14	12/21/2022	15	310	620	ND	ND	ND	75	ND	75	75	160
BES22-09	4	12/28/2022		711	617	ND	ND	ND	96	480	96	576	700
BES22-10	4	12/28/2022		941	1,488	ND	ND	ND	330	1000	330	1330	1600
BES22-11	4	1/11/2023	-	87	1,495	ND	ND	ND	ND	ND	ND	ND	1300
BES23-12	6	8/1/2023	5	610	1,093	ND	ND	ND	41	50	41	91	700
BES23-13	6	8/1/2023	3	748	1,275	ND	ND	ND	41	55	41	96	490
BES23-14	6	8/4/2023	0	46	1,800	ND	ND	ND	ND	ND	ND	ND	200
WES22-01	0-4	8/4/2023	0	31	430	ND	ND	ND	12	ND	12	12	150
WES22-01	4-6	8/4/2023	0	51	1,038	ND	ND	ND	ND	ND	ND	ND	750
WES22-02	0-4	12/19/2022	10	245	305	ND	ND	ND	ND	ND	ND	ND	ND
WES22-02	4-6	12/15/2022	ND	87	530	ND	ND	ND	ND	71	ND	71	ND
WES22-04	0-4	12/19/2022		122	575	ND	ND	ND	22	ND	22	22	ND
WES22-05	0-4	12/22/2022	-	25	525	ND	ND	ND	ND	ND	ND	ND	ND
WES22-06	0-4	12/22/2022	-	26	588	ND	ND	ND	ND	ND	ND	ND	ND
WES22-07	0-4	12/22/2022	-	24	485	ND	ND	ND	ND	ND	ND	ND	ND
WES22-10	0-4	12/28/2022		139	278	ND	ND	ND	ND	58	ND	58	ND
WES22-10	4-6	8/4/2023	0	51	1038	ND	ND	ND	22	ND	22	22	770
WES22-13	0-4	1/11/2023	-	55	438	ND	ND	ND	ND	ND	ND	ND	ND
WES22-14	0-4	1/11/2023	-	22	539	ND	ND	ND	ND	ND	ND	ND	ND
WES22-15	0-4	1/5/2023	-	13	578	ND	ND	ND	ND	78	ND	78	300
WES22-16	4-10	12/16/2022	-	134	5,509	ND	ND	ND	41	ND	41	41	3200
WES22-17	4-10	12/16/2022	-	1,073	1,674	ND	ND	ND	250	130	250	380	630
WES22-18	4-10	12/16/2022	-	17	1,717	ND	ND	ND	ND	ND	ND	ND	590
WES22-19	4-10	12/21/2022	-	20	1,915	ND	ND	ND	ND	ND	ND	ND	130
WES22-20	10-14	12/21/2022	-	98	4,862	ND	ND	ND	36	ND	36	36	2900

<sup>&</sup>quot;ND" Not Detected at the Reporting Limit



<sup>&</sup>quot;-" indicates not analyzed/assessed

### **ATTACHMENT 4**

	e: Kleeman PB Battery/Platt PA Battery			
	rdinates:	X: 32.715484	Y: -104.357324	
Site Spec	ific Conditions	Value	Unit	
1	Depth to Groundwater	75	feet	
2	Within 300 feet of any continuously flowing	16,271	feet	
2	watercourse or any other significant watercourse	10,271	leet	
3	Within 200 feet of any lakebed, sinkhole or playa lake	40,874	feet	
<u> </u>	(measured from the ordinary high-water mark)	40,874	icet	
4	Within 300 feet from an occupied residence, school,	1,888	feet	
4	hospital, institution or church	1,888	ieet	
	i) Within 500 feet of a spring or a private, domestic			
5	fresh water well used by less than five households for	2,623	feet	
3	domestic or stock watering purposes, <b>or</b>			
	ii) Within 1000 feet of any fresh water well or spring	2,623	feet	
	Within incorporated municipal boundaries or within a			
	defined municipal fresh water field covered under a			
6	municipal ordinance adopted pursuant to Section 3-27-	No	(Y/N)	
	3 NMSA 1978 as amended, unless the municipality			
	specifically approves			
7	Within 300 feet of a wetland	7,996	feet	
8	Within the area overlying a subsurface mine	No	(Y/N)	
			Critical	
9	Within an unstable area (Karst Map)	Medium	High	
	, , , , , , , , , , , , , , , , , , , ,		Medium	
			Low	
10	Within a 100-year Floodplain	500	year	
11	Soil Type	Paggan loam 0.1 s	lopes and 1 to 3 slope	
11	зоп туре	veakaii inqiii n-1 2	iopes and 1 to 5 slope	
12	Ecological Classification	Loamy		
13	Geology	Qp		
			<50'	
	NMAC 19.15.29.12 E (Table 1) Closure Criteria	51-100'	51-100'	
			>100'	

### **BORING LOG**

Project No.: 700438.242.01

Site Name: Kleeman PB Battery

Date: 5/18/2021

Boring Number: B-1

Location: Eddy County, New Mexico Field Instrument: NA

Latitude: 32.71559 N

Logger: D. Adkins

Longitude: -104.35707 W

Weather: Clear, Temp.: 75°F

Driller: D. Londagin

Rig Type: Reich Drill

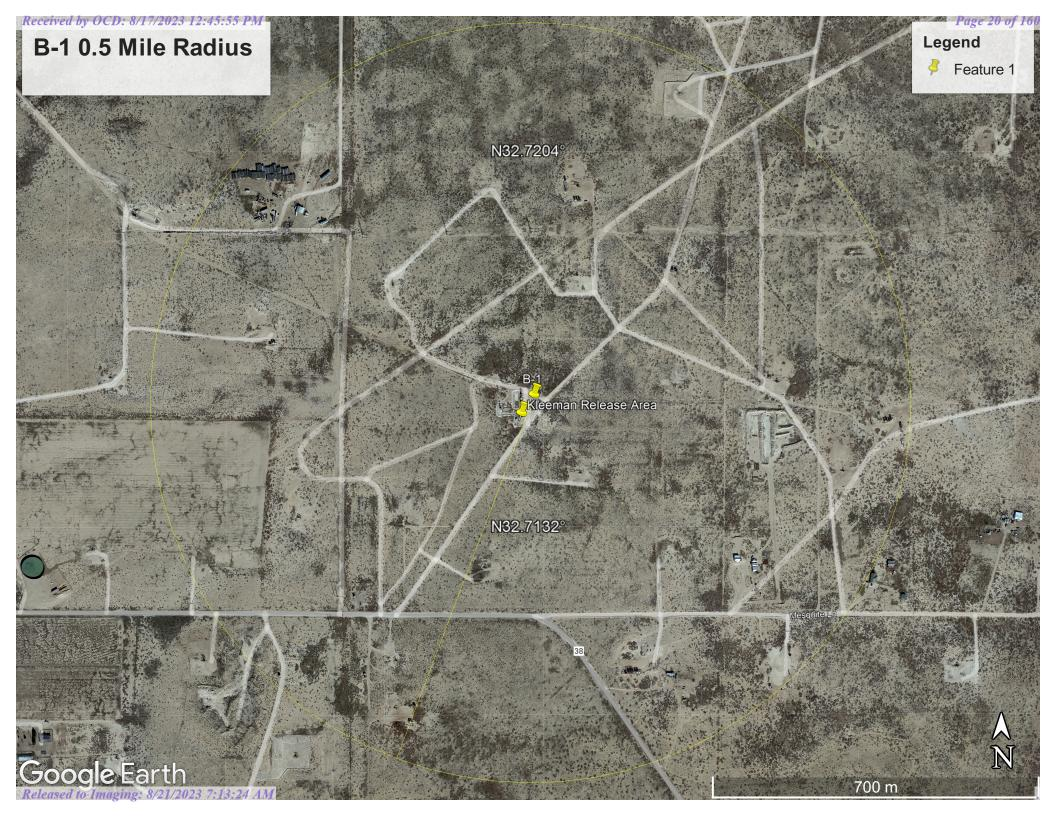
Bit Size: 5-7/8"

**Drilling Method: Air Rotary** 

Sample Retrieval Method: Drill Cuttings

Time	Lab Sample Collected	Sample Interval (ft)	Sample Recovery (ft)	nscs	Composition (%)	Sample Material/Comments Include composition, color, grain size, moisture, hardness, plasticity, density		PID (ppm)
•	Lab Co	S. L	S. Re	ر	Сот		Hydrocarbon Odor	PIC
		0-10'				Light red/brown sandy Loam	None Slight Mod. Strong	
		10-15'				Light brown clayey fine Sand (SC) and caliche	None Slight Mod.	
		15-35′				Gray to light gray sandy Clay (CL) with varying amounts of caliche.	None Slight Mod.	
		35-55′				Light olive/gray to light red/brown fine Sand (SP)	None Slight Mod.	
						TD 55'	None Slight Mod. Strong	
							None Slight Mod.	
							None Slight Mod.	
							None Slight Mod.	
							None Slight Mod.	
							None Slight Mod.	
							None Slight Mod. Strong	
							None Slight Mod. Strong	
	Surface Elevation: Notes: Groundwater Not Encountered @ 55' BGS – 72 hr. Logger Initials: _DJA							

Page \_\_\_\_ of \_\_









November 15, 2021

#### Wetlands

Estuarine and Marine Deepwater

Estuarine and Marine Wetland

Freshwater Emergent Wetland

Freshwater Forested/Shrub Wetland

Freshwater Pond

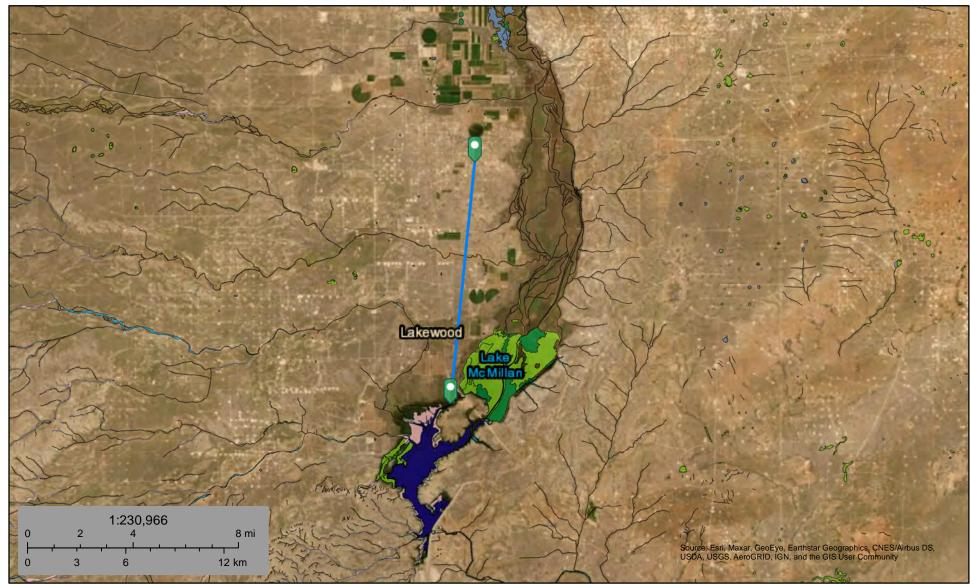
Lake

Other

Riverine

This map is for general reference only. The US Fish and Wildlife Service is not responsible for the accuracy or currentness of the base data shown on this map. All wetlands related data should be used in accordance with the layer metadata found on the Wetlands Mapper web site.





November 15, 2021

#### Wetlands

Estuarine and Marine Deepwater

Estuarine and Marine Wetland

Freshwater Emergent Wetland

Freshwater Forested/Shrub Wetland

Freshwater Pond

Lake

Other

Riverine

Othe

r

This map is for general reference only. The US Fish and Wildlife Service is not responsible for the accuracy or currentness of the base data shown on this map. All wetlands related data should be used in accordance with the layer metadata found on the Wetlands Mapper web site.






11/15/2021, 4:10:58 PM GIS WATERS PODs

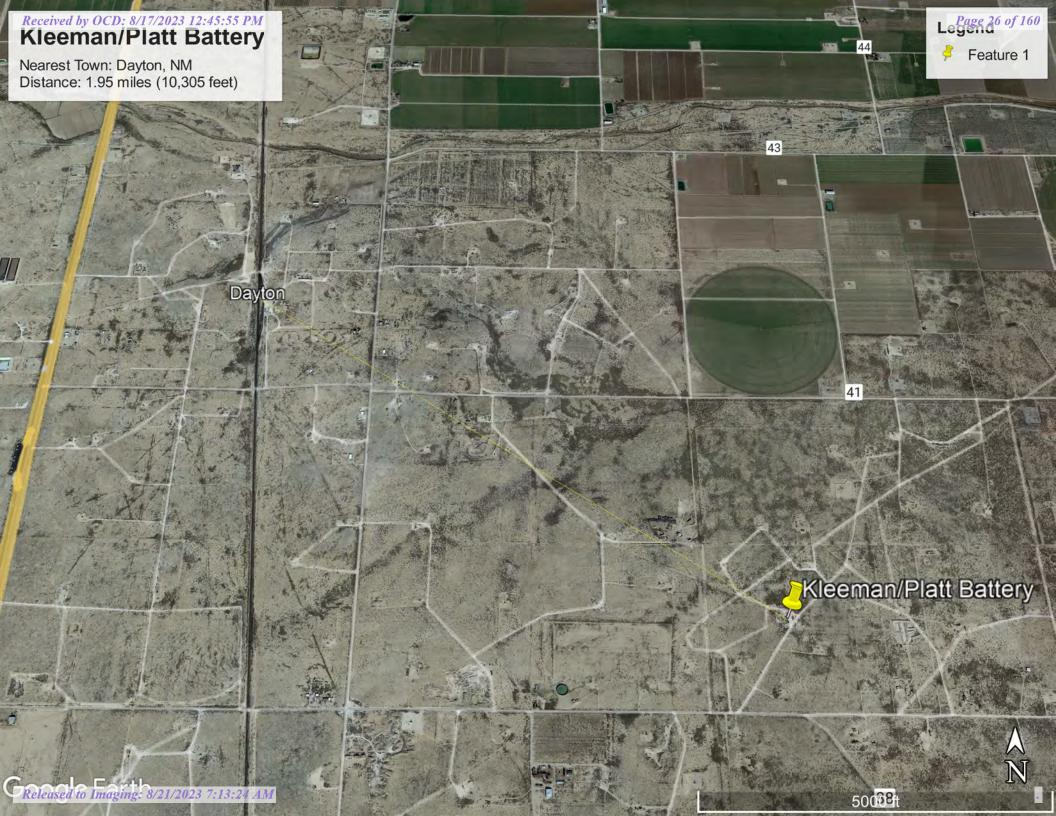
- Active
- Pending

OSE District Boundary

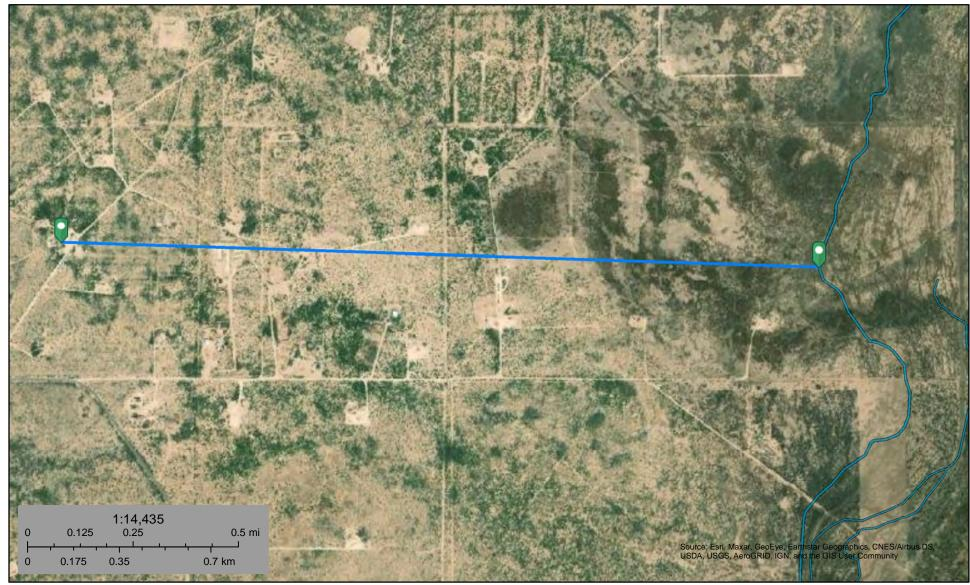
SiteBoundaries



Esri, HERE, iPC, U.S. Department of Energy Office of Legacy Management, Esri, HERE, Garmin, iPC, Maxar







November 15, 2021

#### Wetlands

Estuarine and Marine Deepwater

Estuarine and Marine Wetland

Freshwater Emergent Wetland

Freshwater Forested/Shrub Wetland

Freshwater Pond

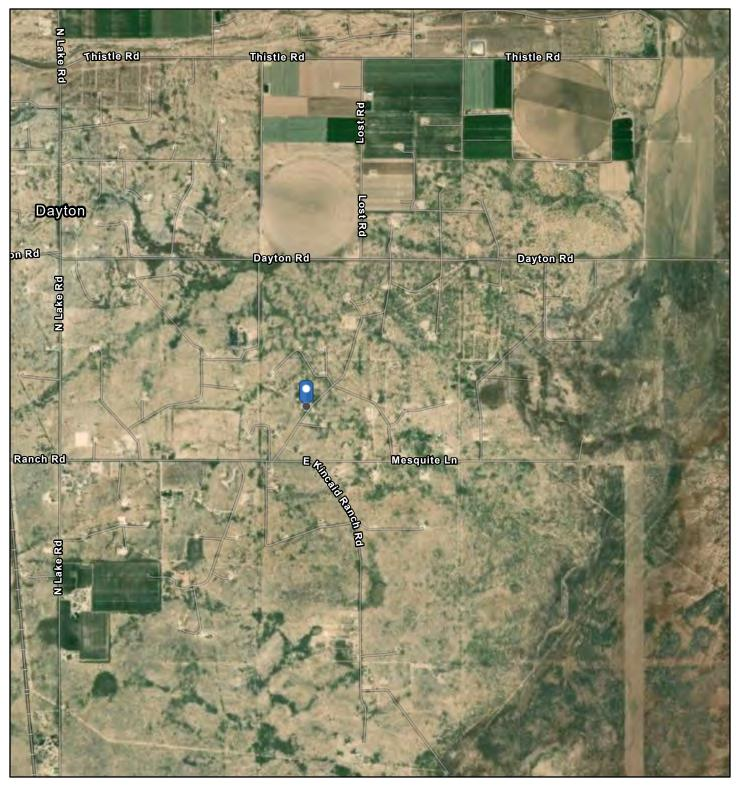
Lake

Riverine


Other



This map is for general reference only. The US Fish and Wildlife Service is not responsible for the accuracy or currentness of the base data shown on this map. All wetlands related data should be used in accordance with the layer metadata found on the Wetlands Mapper web site.



11/15/2021, 4:13:18 PM



Maxar, New Mexico State University, Texas Parks & Wildlife, CONANP, Esri, HERE, Garmin, SafeGraph, INCREMENT P, METI/NASA, USGS, EPA, NPS, US Census Bureau, USDA

# National Flood Hazard Layer FIRMette





SEE FIS REPORT FOR DETAILED LEGEND AND INDEX MAP FOR FIRM PANEL LAYOUT Without Base Flood Elevation (BFE)

SPECIAL FLOOD **HAZARD AREAS** 

With BFE or Depth Zone AE, AO, AH, VE, AR Regulatory Floodway

0.2% Annual Chance Flood Hazard, Areas of 1% annual chance flood with average depth less than one foot or with drainage areas of less than one square mile Zone X

**Future Conditions 1% Annual** Chance Flood Hazard Zone X Area with Reduced Flood Risk due to Levee. See Notes. Zone X

OTHER AREAS OF FLOOD HAZARD

Area with Flood Risk due to Levee Zone D NO SCREEN Area of Minimal Flood Hazard Zone X

Effective LOMRs

OTHER AREAS

Area of Undetermined Flood Hazard Zone D

**GENERAL** 

 - - - Channel, Culvert, or Storm Sewer STRUCTURES | LILLI Levee, Dike, or Floodwall

> 20.2 Cross Sections with 1% Annual Chance 17.5 Water Surface Elevation **Coastal Transect**

Base Flood Elevation Line (BFE) Limit of Study Jurisdiction Boundary

OTHER **FEATURES**  **Coastal Transect Baseline** Profile Baseline

Hydrographic Feature

Digital Data Available

MAP PANELS

No Digital Data Available

Unmapped

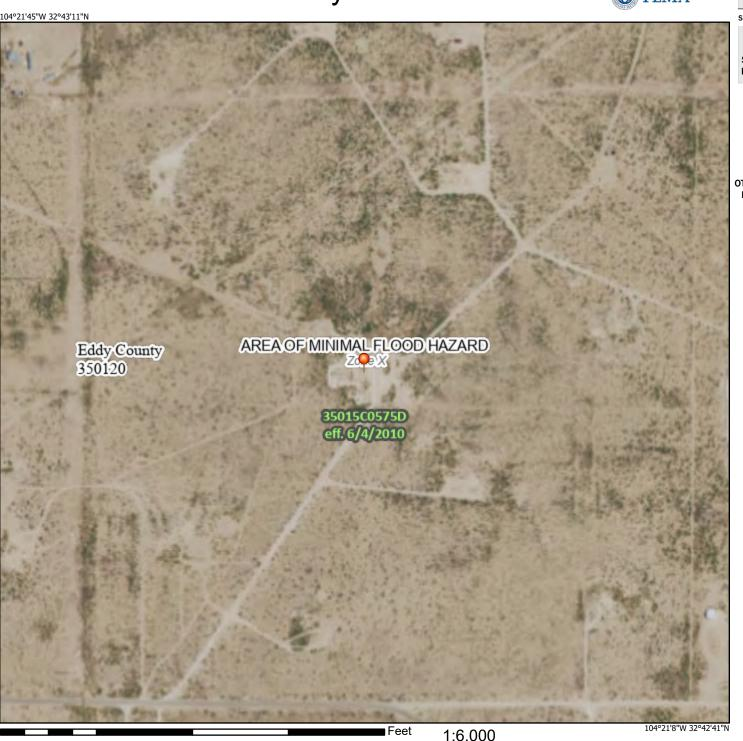


The pin displayed on the map is an approximate point selected by the user and does not represent an authoritative property location.

This map complies with FEMA's standards for the use of digital flood maps if it is not void as described below. The basemap shown complies with FEMA's basemap accuracy standards

The flood hazard information is derived directly from the authoritative NFHL web services provided by FEMA. This map was exported on 11/15/2021 at 5:43 PM and does not reflect changes or amendments subsequent to this date and time. The NFHL and effective information may change or become superseded by new data over time.

This map image is void if the one or more of the following map elements do not appear: basemap imagery, flood zone labels, legend, scale bar, map creation date, community identifiers, FIRM panel number, and FIRM effective date. Map images for unmapped and unmodernized areas cannot be used for regulatory purposes.





#### MAP LEGEND

#### Area of Interest (AOI)

Area of Interest (AOI)

#### Soils

Soil Map Unit Polygons



Soil Map Unit Lines



Soil Map Unit Points

#### **Special Point Features**

Blowout



Borrow Pit





Closed Depression



Gravel Pit



**Gravelly Spot** 



Landfill



Lava Flow Marsh or swamp

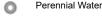




Mine or Quarry



Miscellaneous Water



Rock Outcrop



Saline Spot





Sandy Spot Severely Eroded Spot 0



Sinkhole



Slide or Slip



Sodic Spot

Spoil Area



Stony Spot



Very Stony Spot



Wet Spot Other



Special Line Features

#### **Water Features**

Streams and Canals

#### Transportation



Rails

Interstate Highways



**US Routes** 



Major Roads



Local Roads

#### Background



Aerial Photography

#### MAP INFORMATION

The soil surveys that comprise your AOI were mapped at 1:20.000.

Warning: Soil Map may not be valid at this scale.

Enlargement of maps beyond the scale of mapping can cause misunderstanding of the detail of mapping and accuracy of soil line placement. The maps do not show the small areas of contrasting soils that could have been shown at a more detailed

Please rely on the bar scale on each map sheet for map measurements.

Source of Map: Natural Resources Conservation Service Web Soil Survey URL:

Coordinate System: Web Mercator (EPSG:3857)

Maps from the Web Soil Survey are based on the Web Mercator projection, which preserves direction and shape but distorts distance and area. A projection that preserves area, such as the Albers equal-area conic projection, should be used if more accurate calculations of distance or area are required.

This product is generated from the USDA-NRCS certified data as of the version date(s) listed below.

Soil Survey Area: Eddy Area, New Mexico Survey Area Data: Version 17, Sep 12, 2021

Soil map units are labeled (as space allows) for map scales 1:50.000 or larger.

Date(s) aerial images were photographed: Feb 27, 2020—Feb 28. 2020

The orthophoto or other base map on which the soil lines were compiled and digitized probably differs from the background imagery displayed on these maps. As a result, some minor shifting of map unit boundaries may be evident.

## **Map Unit Legend**

Map Unit Symbol	Map Unit Name	Acres in AOI	Percent of AOI
Rc	Reagan loam, 0 to 1 percent slopes	4.1	92.2%
Rd	Reagan loam, 1 to 3 percent slopes	0.3	7.8%
Totals for Area of Interest		4.4	100.0%

#### **Eddy Area, New Mexico**

#### Rc—Reagan loam, 0 to 1 percent slopes

#### **Map Unit Setting**

National map unit symbol: 1w5l Elevation: 1,100 to 5,300 feet

Mean annual precipitation: 7 to 15 inches

Mean annual air temperature: 57 to 70 degrees F

Frost-free period: 200 to 240 days

Farmland classification: Farmland of statewide importance

#### **Map Unit Composition**

Reagan and similar soils: 97 percent *Minor components*: 3 percent

Estimates are based on observations, descriptions, and transects of

the mapunit.

#### **Description of Reagan**

#### Setting

Landform: Fan remnants, alluvial fans Landform position (three-dimensional): Rise

Down-slope shape: Convex, linear

Across-slope shape: Linear

Parent material: Alluvium and/or eolian deposits

#### **Typical profile**

H1 - 0 to 8 inches: loam H2 - 8 to 82 inches: loam

#### **Properties and qualities**

Slope: 0 to 1 percent

Depth to restrictive feature: More than 80 inches

Drainage class: Well drained

Runoff class: Low

Capacity of the most limiting layer to transmit water (Ksat): Moderately high to high (0.60 to 2.00 in/hr)

Depth to water table: More than 80 inches

Frequency of flooding: None Frequency of ponding: None

Calcium carbonate, maximum content: 40 percent

Maximum salinity: Very slightly saline to moderately saline (2.0 to

8.0 mmhos/cm)

Sodium adsorption ratio, maximum: 1.0


Available water supply, 0 to 60 inches: Moderate (about 8.2

inches)

#### Interpretive groups

Land capability classification (irrigated): 2e Land capability classification (nonirrigated): 6c

Hydrologic Soil Group: B



Ecological site: R042XC007NM - Loamy

Hydric soil rating: No

#### **Minor Components**

#### Reeves

Percent of map unit: 1 percent

Ecological site: R042XC007NM - Loamy

Hydric soil rating: No

#### Reagan

Percent of map unit: 1 percent

Ecological site: R042XC007NM - Loamy

Hydric soil rating: No

#### Upton

Percent of map unit: 1 percent

Ecological site: R042XC025NM - Shallow

Hydric soil rating: No

### **Data Source Information**

Soil Survey Area: Eddy Area, New Mexico Survey Area Data: Version 17, Sep 12, 2021

#### **Eddy Area, New Mexico**

#### Rd—Reagan loam, 1 to 3 percent slopes

#### **Map Unit Setting**

National map unit symbol: 1w5m Elevation: 1,100 to 4,400 feet

Mean annual precipitation: 7 to 15 inches

Mean annual air temperature: 60 to 70 degrees F

Frost-free period: 200 to 240 days

Farmland classification: Prime farmland if irrigated

#### **Map Unit Composition**

Reagan and similar soils: 98 percent Minor components: 2 percent

Estimates are based on observations, descriptions, and transects of

the mapunit.

#### **Description of Reagan**

#### Setting

Landform: Fan remnants, alluvial fans Landform position (three-dimensional): Rise

Down-slope shape: Convex, linear

Across-slope shape: Linear

Parent material: Alluvium and/or eolian deposits

#### **Typical profile**

H1 - 0 to 8 inches: loam H2 - 8 to 82 inches: loam

#### **Properties and qualities**

Slope: 1 to 3 percent

Depth to restrictive feature: More than 80 inches

Drainage class: Well drained

Runoff class: Low

Capacity of the most limiting layer to transmit water (Ksat): Moderately high to high (0.60 to 2.00 in/hr)

Depth to water table: More than 80 inches

Frequency of flooding: None Frequency of ponding: None

Calcium carbonate, maximum content: 40 percent

Maximum salinity: Very slightly saline to moderately saline (2.0 to

8.0 mmhos/cm)

Sodium adsorption ratio, maximum: 1.0


Available water supply, 0 to 60 inches: Moderate (about 8.2

inches)

#### Interpretive groups

Land capability classification (irrigated): 2e Land capability classification (nonirrigated): 6e

Hydrologic Soil Group: B



Ecological site: R042XC007NM - Loamy

Hydric soil rating: No

#### **Minor Components**

#### Reagan

Percent of map unit: 1 percent

Ecological site: R042XC007NM - Loamy

Hydric soil rating: No

#### Upton

Percent of map unit: 1 percent

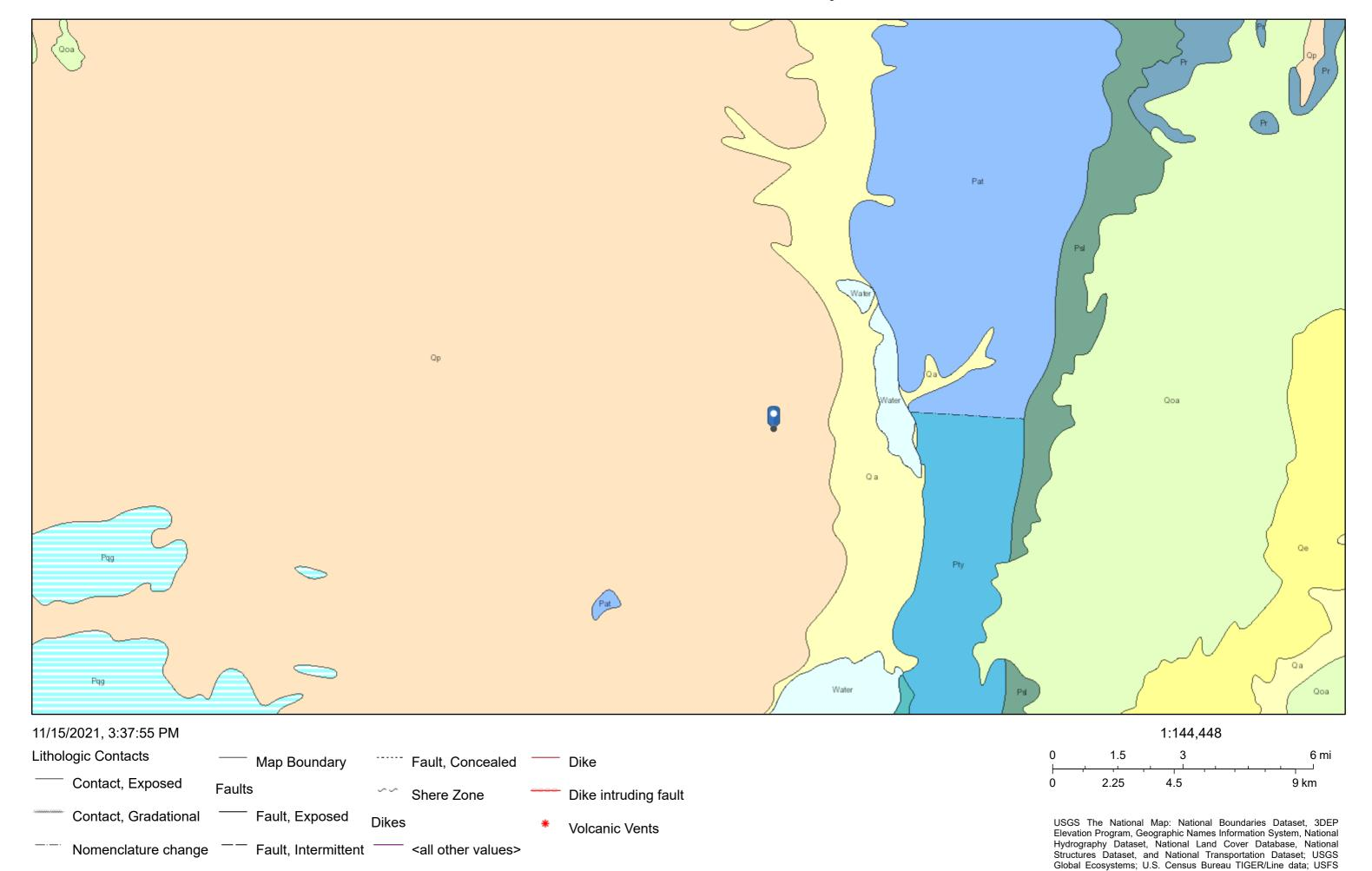
Ecological site: R042XC025NM - Shallow

Hydric soil rating: No

#### **Data Source Information**

Soil Survey Area: Eddy Area, New Mexico Survey Area Data: Version 17, Sep 12, 2021

# Kleeman/Platt Battery



# **ATTACHMENT 5**



Client:	EOG Resources Inc.	Inspection Date:	1/11/2023
Site Location Name:	Kleeman PB Battery	Report Run Date:	1/11/2023 11:36 PM
Client Contact Name:	Chase Settle	 API #:	
Client Contact Phone #:	575-703-6537	_	
Unique Project ID		Project Owner:	
Project Reference #		Project Manager:	
		Summary of	Times
Arrived at Site	1/11/2023 7:52 AM		
Departed Site	1/11/2023 3:48 PM		
		Field Not	~

#### **Field Notes**

- 8:32 Arrived on site and filled out safety paperwork. Met with Standard Safety contractor and discussed work plan for the day.
- **8:34** Progress from earlier: Hydrovac arrived and potholed additional holes. Started excavation at the East wall near the lease road. Will continue to step out by foot increments.
- **9:50** Collected first set of wall samples and tested them for chlorides using the EC probe. Will continue to step out and recollect wall samples.
- 9:52 Currently waiting on water truck to minimize dust blown by high winds.
- **15:00** Continued to collect wall samples. Managed to gather some clean samples from the East wall. Both tested clean for chlorides and TPH. Also, gathered a base sample for the new excavated base. Will also send this sample for laboratory analysis. Placed soil samples into glass jar and started DSS.
- **15:11** Done for the day, will come back to finish excavation after west tank is removed. Done writing DSS.

### **Next Steps & Recommendations**

1 Wait for lab analysis report.



### **Site Photos**

Viewing Direction: Southwest



Hydrovac utility locate

drovac utility locate



Gas pipe located

Viewing Direction: North



East wall

Viewing Direction: North



Gas pipe locate





West wall progress



Excavation overview



East wall



Excavation overview







Excavation overview

Excavation overview



### **Daily Site Visit Signature**

**Inspector:** Fernando Rodriguez

Signature: Signature



Client:	EOG Resources Inc.	Inspection Date:	8/4/2023
Site Location Name:	Kleeman PB Battery	Report Run Date:	8/4/2023 11:01 PM
Client Contact Name:	Chase Settle	API #:	
Client Contact Phone #:	575-703-6537	_	
Unique Project ID		— Project Owner:	
Project Reference #		Project Manager:	
		Summary of	Times
Arrived at Site	8/4/2023 8:01 AM		
Departed Site	8/4/2023 5:01 PM		
		Field Not	es

- **9:05** Arrived at location and filled out safety paperwork. Met with Standard Safety, held safety meeting, and discussed the work plan for the day. Will continue pushing out the west wall by foot increments.
- 16:25 Collected WS23-01 @ 0-4ft and 4-6ft. Both were under criteria for chlorides and TPH. Also collected WS23-10 @ 4-6ft and an a additional base sample labeled: BS23-14 @ 6ft. Both also tested under criteria. Placed soil samples into glass jars and will send in for laboratory analysis.
- 16:26 Done for the day, contractor will bring in dump trucks to haul materials to disposal. Added sample points to Field Maps and DSS.

### **Next Steps & Recommendations**

1



### **Site Photos**

Viewing Direction: Southwest



Overview of excavation

Viewing Direction: North



Overview of excavation

Viewing Direction: Southeast



Overview of excavation

Viewing Direction: Northwest



Overview of excavation



### **Daily Site Visit Signature**

**Inspector:** Fernando Rodriguez

Signature:

## **ATTACHMENT 6**

From: <u>Tina Huerta</u>

To: ocd.enviro@emnrd.nm.gov

Cc: Artesia S&E Spill Remediation; Artesia Regulatory

Subject: Kleeman PB Battery (NAB1727254031 & 2RP-4422) Sampling Notification

**Date:** December 12, 2022 10:47:55 AM

Attachments: <u>image001.png</u>

#### Good Morning,

EOG Resources, Inc. respectfully submits notification (2) business days prior to conducting sampling on the following location.

Kleeman PB Battery K-16-18S-26E Eddy County, NM NAB1727254031 & 2RP-4422

Sampling will begin at 10:45 a.m. on Wednesday, December 14, 2022 and continue through Saturday, December 17, 2022.

Thank you,

Tina Hverta Regulatory Specialist Direct: 575.748.4168 Cell: 575.703.3121

Email: tina huerta@eogresources.com



From: <u>Tina Huerta</u>

To: <u>ocd.enviro@emnrd.nm.gov</u>

Cc: <u>Artesia S&E Spill Remediation</u>; <u>Artesia Regulatory</u>

Subject: Kleeman PB Battery (NAB1727254031 & 2RP-4422) Sampling Notification

**Date:** December 15, 2022 8:28:45 AM

Attachments: <u>image001.png</u>

#### Good Morning,

EOG Resources, Inc. respectfully submits notification (2) business days prior to conducting sampling on the following location.

Kleeman PB Battery K-16-18S-26E Eddy County, NM NAB1727254031 & 2RP-4422

Sampling will begin at 8:000 a.m. on Monday, December 19, 2022 and continue through Friday, December 23, 2022.

Thank you,

Tina Hverta Regulatory Specialist Direct: 575.748.4168 Cell: 575.703.3121

Email: tina huerta@eogresources.com



From: Amber Griffin
To: Chance Dixon

Subject: FW: [EXTERNAL] Kleeman PB Battery (NAB1727254031 & 2RP-4422) Sampling Notification

**Date:** January 17, 2023 10:56:27 AM

Attachments: image002.jpg

image003.png

Thank you, Amber Griffin

From: Tina Huerta <Tina\_Huerta@eogresources.com>

Sent: Thursday, December 22, 2022 8:46 AM

To: Artesia S&E Spill Remediation <Artesia\_S&E\_Spill\_Remediation@eogresources.com>

**Cc:** Artesia Regulatory < Artesia\_Regulatory@eogresources.com>

Subject: FW: [EXTERNAL] Kleeman PB Battery (NAB1727254031 & 2RP-4422) Sampling Notification

FYI

From: Enviro, OCD, EMNRD < OCD. Enviro@emnrd.nm.gov>

Sent: Thursday, December 22, 2022 8:43 AM

**To:** Tina Huerta < <u>Tina Huerta@eogresources.com</u>>

Cc: Bratcher, Michael, EMNRD <mike.bratcher@emnrd.nm.gov>; Billings, Bradford, EMNRD

<<u>Bradford.Billings@emnrd.nm.gov</u>>

Subject: RE: [EXTERNAL] Kleeman PB Battery (NAB1727254031 & 2RP-4422) Sampling Notification

**CAUTION:** This email originated from outside of the organization. Do not click links or open attachments unless you recognize the sender and know the content is safe.

Good morning Tina,

Thank you for the notification. Please include a copy of this and all notifications in the remedial and/or closure reports to ensure the notifications are documented in the project file.

Have a happy holiday, Jocelyn Harimon

Jocelyn Harimon • Environmental Specialist

Environmental Bureau
EMNRD - Oil Conservation Division
1220 South St. Francis Drive | Santa Fe, NM 87505
(505)469-2821 | Jocelyn.Harimon@emnrd.nm.gov
http://www.emnrd.nm.gov



From: Tina Huerta < Tina Huerta@eogresources.com>

Sent: Thursday, December 22, 2022 5:20 AM

**To:** Enviro, OCD, EMNRD < OCD. Enviro@emnrd.nm.gov>

**Cc:** Artesia S&E Spill Remediation <<u>Artesia S&E Spill Remediation@eogresources.com</u>>; Artesia

Regulatory < Artesia\_Regulatory@eogresources.com >

Subject: [EXTERNAL] Kleeman PB Battery (NAB1727254031 & 2RP-4422) Sampling Notification

CAUTION: This email originated outside of our organization. Exercise caution prior to clicking on links or opening attachments.

Good Morning,

EOG Resources, Inc. respectfully submits notification (2) business days prior to conducting sampling on the following location.

Kleeman PB Battery K-16-18S-26E Eddy County, NM NAB1727254031 & 2RP-4422

Sampling will begin at 8:00 a.m. on Tuesday, December 27, 2022 and will continue through Saturday, December 31, 2022.

Thank you,

Tina Hverta Regulatory Specialist Direct: 575.748.4168 Cell: 575.703.3121

Email: tina huerta@eogresources.com



From: Chase Settle

To: <u>Chance Dixon</u>; <u>Michael Moffitt</u>

Subject: FW: Kleeman PB Battery (NAB1727254031/2RP-4422) Sampling Notification

**Date:** December 30, 2022 12:02:27 PM

Attachments: <u>image001.png</u>

From: Tina Huerta <Tina\_Huerta@eogresources.com>

Sent: Thursday, December 29, 2022 7:18 AM

To: ocd.enviro@emnrd.nm.gov

Cc: Artesia S&E Spill Remediation <Artesia\_S&E\_Spill\_Remediation@eogresources.com>; Artesia

Regulatory < Artesia\_Regulatory@eogresources.com>

Subject: Kleeman PB Battery (NAB1727254031/2RP-4422) Sampling Notification

Good Morning,

EOG Resources, Inc. respectfully submits notification (2) business days prior to conducting sampling on the following location.

Kleeman PB Battery K-16-18S-26E Eddy County, NM NAB1727254031/2RP-4422

Sampling will begin at 8:00 a.m. on Tuesday, January 3, 2023 and will continue through Saturday, January 7, 2023.

Thank you,

Tina Hverta Regulatory Specialist Direct: 575.748.4168 Cell: 575.703.3121

Email: tina huerta@eogresources.com



From: <u>Tina Huerta</u>

To: <u>ocd.enviro@emnrd.nm.gov</u>

Cc: <u>Artesia S&E Spill Remediation</u>; <u>Artesia Regulatory</u>

Subject: Kleeman PB Battery (NAB1727254031/2RP-4422) Sampling Notification

**Date:** January 5, 2023 8:14:25 AM

Attachments: <u>image001.png</u>

#### Good Morning,

EOG Resources, Inc. respectfully submits notification (2) business days prior to conducting sampling on the following location.

Kleeman PB Battery K-16-18S-26E Eddy County, NM NAB1727254031/2RP-4422

Sampling will begin at 8:30 a.m. on Monday, January 9, 2023 and will continue through Sunday, January 15, 2023.

Thank you,

Tina Hverta Regulatory Specialist Direct: 575.748.4168 Cell: 575.703.3121

Email: tina huerta@eogresources.com



From: Amber Griffin
To: Chance Dixon
Cc: Chase Settle

Subject: FW: [EXTERNAL] Kleeman PB Battery (NAB1727254031/2RP-4422) Sampling Notification

**Date:** January 12, 2023 10:55:40 AM

Attachments: <u>image003.png</u>

Thank you, Amber Griffin

From: Tina Huerta <Tina\_Huerta@eogresources.com>

Sent: Thursday, January 12, 2023 8:19 AM

To: Artesia S&E Spill Remediation <Artesia\_S&E\_Spill\_Remediation@eogresources.com>

**Cc:** Artesia Regulatory < Artesia\_Regulatory@eogresources.com>

Subject: FW: [EXTERNAL] Kleeman PB Battery (NAB1727254031/2RP-4422) Sampling Notification

FYI

From: Enviro, OCD, EMNRD < OCD. Enviro@emnrd.nm.gov>

Sent: Thursday, January 12, 2023 8:13 AM

**To:** Tina Huerta < <u>Tina Huerta@eogresources.com</u>>

Cc: Bratcher, Michael, EMNRD <mike.bratcher@emnrd.nm.gov>; Hamlet, Robert, EMNRD

<<u>Robert.Hamlet@emnrd.nm.gov</u>>

Subject: RE: [EXTERNAL] Kleeman PB Battery (NAB1727254031/2RP-4422) Sampling Notification

**CAUTION:** This email originated from outside of the organization. Do not click links or open attachments unless you recognize the sender and know the content is safe.

Tina,

Thank you for the notification. Please include a copy of this and all notifications in the remedial and/or closure reports to ensure the notifications are documented in the project file

JΗ

Jocelyn Harimon • Environmental Specialist

Environmental Bureau
EMNRD - Oil Conservation Division
1220 South St. Francis Drive | Santa Fe, NM 87505
(505)469-2821 | Jocelyn.Harimon@emnrd.nm.gov

http://www.emnrd.nm.gov



From: Tina Huerta < Tina Huerta@eogresources.com>

Sent: Thursday, January 12, 2023 5:12 AM

**To:** Enviro, OCD, EMNRD < OCD. Enviro@emnrd.nm.gov>

**Cc:** Artesia S&E Spill Remediation < <u>Artesia\_S&E\_Spill\_Remediation@eogresources.com</u>>; Artesia

Regulatory < Artesia\_Regulatory@eogresources.com >

**Subject:** [EXTERNAL] Kleeman PB Battery (NAB1727254031/2RP-4422) Sampling Notification

CAUTION: This email originated outside of our organization. Exercise caution prior to clicking on links or opening attachments.

Good Morning,

EOG Resources, Inc. respectfully submits notification (2) business days prior to conducting sampling on the following location.

Kleeman PB Battery K-16-18S-26E Eddy County, NM NAB1727254031/2RP-4422

Sampling will begin at 8:30 a.m. on Monday, January 16, 2023 and will continue through Sunday, January 22, 2023.

Thank you,

Tina Hverta Regulatory Specialist Direct: 575.748.4168 Cell: 575.703.3121

Email: tina huerta@eogresources.com

**eog resources** 

From: <u>Tina Huerta</u>

To: Artesia S&E Spill Remediation

Cc: Artesia Regulatory

Subject: FW: [EXTERNAL] Kleeman PB Battery (NAB1727254031/2RP-4422) Sampling Notification

**Date:** January 19, 2023 8:19:43 AM

Attachments: <u>image002.jpg</u>

image003.png

FYI

From: Enviro, OCD, EMNRD < OCD. Enviro@emnrd.nm.gov>

Sent: Thursday, January 19, 2023 8:11 AM

To: Tina Huerta <Tina\_Huerta@eogresources.com>

Cc: Bratcher, Michael, EMNRD <mike.bratcher@emnrd.nm.gov>; Hamlet, Robert, EMNRD

<Robert.Hamlet@emnrd.nm.gov>

Subject: RE: [EXTERNAL] Kleeman PB Battery (NAB1727254031/2RP-4422) Sampling Notification

**CAUTION:** This email originated from outside of the organization. Do not click links or open attachments unless you recognize the sender and know the content is safe.

Tina,

Thank you for the notification. Please include a copy of this and all notifications in the remedial and/or closure reports to ensure the notifications are documented in the project file.

JH

Jocelyn Harimon • Environmental Specialist

Environmental Bureau
EMNRD - Oil Conservation Division
1220 South St. Francis Drive | Santa Fe, NM 87505
(505)469-2821 | Jocelyn.Harimon@emnrd.nm.gov

http://www.emnrd.nm.gov



**From:** Tina Huerta < <u>Tina\_Huerta@eogresources.com</u>>

Sent: Thursday, January 19, 2023 5:40 AM

**To:** Enviro, OCD, EMNRD < OCD. Enviro@emnrd.nm.gov>

**Cc:** Artesia S&E Spill Remediation < <u>Artesia\_S&E\_Spill\_Remediation@eogresources.com</u>>; Artesia\_

Regulatory < Artesia Regulatory@eogresources.com >

Subject: [EXTERNAL] Kleeman PB Battery (NAB1727254031/2RP-4422) Sampling Notification

CAUTION: This email originated outside of our organization. Exercise caution prior to clicking on

### links or opening attachments.

Good Morning,

EOG Resources, Inc. respectfully submits notification (2) business days prior to conducting sampling on the following location.

Kleeman PB Battery K-16-18S-26E Eddy County, NM NAB1727254031/2RP-4422

Sampling will begin at 8:30 a.m. on Monday, January 23, 2023 and will continue through Saturday, January 28, 2023.

Thank you,

Tina Hverta Regulatory Specialist Direct: 575.748.4168 Cell: 575.703.3121

Email: tina\_huerta@eogresources.com

?

From: <u>Tina Huerta</u>

To: <u>Artesia S&E Spill Remediation</u>

Cc: Artesia Regulatory

Subject: FW: [EXTERNAL] Kleeman PB Battery (NAB1727254031/2RP-4422) Sampling Notification

**Date:** January 19, 2023 8:19:43 AM

Attachments: <u>image002.jpg</u>

image003.png

FYI

From: Enviro, OCD, EMNRD < OCD. Enviro@emnrd.nm.gov>

Sent: Thursday, January 19, 2023 8:11 AM

To: Tina Huerta <Tina\_Huerta@eogresources.com>

Cc: Bratcher, Michael, EMNRD <mike.bratcher@emnrd.nm.gov>; Hamlet, Robert, EMNRD

<Robert.Hamlet@emnrd.nm.gov>

Subject: RE: [EXTERNAL] Kleeman PB Battery (NAB1727254031/2RP-4422) Sampling Notification

**CAUTION:** This email originated from outside of the organization. Do not click links or open attachments unless you recognize the sender and know the content is safe.

Tina,

Thank you for the notification. Please include a copy of this and all notifications in the remedial and/or closure reports to ensure the notifications are documented in the project file.

JH

Jocelyn Harimon • Environmental Specialist

Environmental Bureau
EMNRD - Oil Conservation Division
1220 South St. Francis Drive | Santa Fe, NM 87505
(505)469-2821 | Jocelyn.Harimon@emnrd.nm.gov

http://www.emnrd.nm.gov



**From:** Tina Huerta < <u>Tina\_Huerta@eogresources.com</u>>

Sent: Thursday, January 19, 2023 5:40 AM

**To:** Enviro, OCD, EMNRD < OCD. Enviro@emnrd.nm.gov >

**Cc:** Artesia S&E Spill Remediation < <u>Artesia\_S&E\_Spill\_Remediation@eogresources.com</u>>; Artesia\_

Regulatory < Artesia Regulatory@eogresources.com >

Subject: [EXTERNAL] Kleeman PB Battery (NAB1727254031/2RP-4422) Sampling Notification

CAUTION: This email originated outside of our organization. Exercise caution prior to clicking on

### links or opening attachments.

Good Morning,

EOG Resources, Inc. respectfully submits notification (2) business days prior to conducting sampling on the following location.

Kleeman PB Battery K-16-18S-26E Eddy County, NM NAB1727254031/2RP-4422

Sampling will begin at 8:30 a.m. on Monday, January 23, 2023 and will continue through Saturday, January 28, 2023.

Thank you,

Tina Hverta Regulatory Specialist Direct: 575.748.4168 Cell: 575.703.3121

Email: tina\_huerta@eogresources.com

?

From: <u>Chase Settle</u>
To: <u>Chance Dixon</u>

Subject: FW: Kleeman PB Battery (nAB1727254031/2RP-4422) Sampling Notification

**Date:** July 19, 2023 2:05:58 PM

Attachments: <u>image001.png</u>

From: Tina Huerta <Tina\_Huerta@eogresources.com>

**Sent:** Wednesday, July 19, 2023 1:52 PM

To: ocd.enviro@emnrd.nm.gov

**Cc:** Artesia Regulatory <Artesia\_Regulatory@eogresources.com>; Artesia S&E Spill Remediation

<Artesia\_S&E\_Spill\_Remediation@eogresources.com>

Subject: Kleeman PB Battery (nAB1727254031/2RP-4422) Sampling Notification

Good afternoon,

EOG Resources, Inc. respectfully submits notification (2) business days prior to conducting sampling on the following location.

Kleeman PB Battery K-16-18S-26E Eddy County, NM nAB1727254031/2RP-4422

Sampling will begin at 8:30 a.m. on Monday, July 24, 2023, and will continue through Saturday, July 29, 2023.

Thank you,

Tina Hverta Regulatory Specialist Direct: 575.748.4168 Cell: 575.703.3121

Email: tina huerta@eogresources.com

eog resources

From: <u>Chase Settle</u>
To: <u>Chance Dixon</u>

Subject: FW: Kleeman PB Battery (NAB1727254031/2RP-4422) Sampling Notification

**Date:** July 31, 2023 8:28:09 AM

From: Miriam Morales < Miriam\_Morales@eogresources.com >

**Sent:** Wednesday, July 26, 2023 3:43 PM

**To:** ocd.enviro@emnrd.nm.gov

**Cc:** Artesia Regulatory <Artesia\_Regulatory@eogresources.com>; Artesia S&E Spill Remediation

<Artesia\_S&E\_Spill\_Remediation@eogresources.com>

Subject: Kleeman PB Battery (NAB1727254031/2RP-4422) Sampling Notification

Good afternoon,

EOG Resources, Inc. respectfully submits notification (2) business days prior to conducting sampling on the following location.

Kleeman PB Battery K-16-18S-26E Eddy County, NM NAB1727254031/2RP-4422

Sampling will begin at 8:30 a.m. on Monday, July 31, 2023 and will continue through Friday, August 4, 2023.

Thank you,

Miriam Morales

From: Chase Settle
To: Chance Dixon

Subject: FW: Kleeman PB Battery (nAB1727254031/2RP-4422) Sampling Notification

**Date:** August 2, 2023 5:17:54 PM

Attachments: <u>image001.png</u>

From: Tina Huerta <Tina\_Huerta@eogresources.com>

Sent: Wednesday, August 2, 2023 5:13 PM

To: ocd.enviro@emnrd.nm.gov

**Cc:** Artesia S&E Spill Remediation <Artesia\_S&E\_Spill\_Remediation@eogresources.com>; Artesia

Regulatory < Artesia\_Regulatory@eogresources.com >

Subject: Kleeman PB Battery (nAB1727254031/2RP-4422) Sampling Notification

Good afternoon,

EOG Resources, Inc. respectfully submits notification (2) business days prior to conducting sampling on the following location.

Kleeman PB Battery K-16-18S-26E Eddy County, NM nAB1727254031/2RP-4422

Sampling will begin at 8:30 a.m. on Monday, August 7, 2023, and will continue through Friday, August 11, 2023.

Thank you,

Tina Hverta Regulatory Specialist Direct: 575.748.4168 Cell: 575.703.3121

Email: tina huerta@eogresources.com

**eog resources** 

## **ATTACHMENT 7**



Hall Environmental Analysis Laboratory 4901 Hawkins NE Albuquerque, NM 87109 TEL: 505-345-3975 FAX: 505-345-4107 Website: www.hallenvironmental.com

January 12, 2023

Chance Dixon

Vertex Resources Services, Inc. 3101 Boyd Drive

Carlsbad, NM 88220 TEL: (505) 506-0040

FAX:

RE: Kleeman PB Battery OrderNo.: 2301269

#### Dear Chance Dixon:

Hall Environmental Analysis Laboratory received 1 sample(s) on 1/7/2023 for the analyses presented in the following report.

These were analyzed according to EPA procedures or equivalent. To access our accredited tests please go to www.hallenvironmental.com or the state specific web sites. In order to properly interpret your results, it is imperative that you review this report in its entirety. See the sample checklist and/or the Chain of Custody for information regarding the sample receipt temperature and preservation. Data qualifiers or a narrative will be provided if the sample analysis or analytical quality control parameters require a flag. When necessary, data qualifiers are provided on both the sample analysis report and the QC summary report, both sections should be reviewed. All samples are reported, as received, unless otherwise indicated. Lab measurement of analytes considered field parameters that require analysis within 15 minutes of sampling such as pH and residual chlorine are qualified as being analyzed outside of the recommended holding time.

Please don't hesitate to contact HEAL for any additional information or clarifications.

ADHS Cert #AZ0682 -- NMED-DWB Cert #NM9425 -- NMED-Micro Cert #NM0901

Sincerely,

Andy Freeman

Laboratory Manager

Indes

4901 Hawkins NE

Albuquerque, NM 87109

# Analytical Report Lab Order 2301269

Date Reported: 1/12/2023

### Hall Environmental Analysis Laboratory, Inc.

CLIENT: Vertex Resources Services, Inc.

Client Sample ID: WS22-15 0-4ft

 Project:
 Kleeman PB Battery
 Collection Date: 1/5/2023 12:00:00 PM

 Lab ID:
 2301269-001
 Matrix: MEOH (SOIL)
 Received Date: 1/7/2023 8:30:00 AM

Analyses	Result	RL Qu	al Units	DF	Date Analyzed
EPA METHOD 8015M/D: DIESEL RANGE ORG	ANICS				Analyst: <b>DGH</b>
Diesel Range Organics (DRO)	ND	9.8	mg/Kg	1	1/10/2023 2:25:42 PM
Motor Oil Range Organics (MRO)	78	49	mg/Kg	1	1/10/2023 2:25:42 PM
Surr: DNOP	87.2	21-129	%Rec	1	1/10/2023 2:25:42 PM
EPA METHOD 8015D: GASOLINE RANGE					Analyst: CCM
Gasoline Range Organics (GRO)	ND	3.3	mg/Kg	1	1/10/2023 1:17:00 PM
Surr: BFB	106	37.7-212	%Rec	1	1/10/2023 1:17:00 PM
EPA METHOD 8021B: VOLATILES					Analyst: CCM
Benzene	ND	0.016	mg/Kg	1	1/10/2023 1:17:00 PM
Toluene	ND	0.033	mg/Kg	1	1/10/2023 1:17:00 PM
Ethylbenzene	ND	0.033	mg/Kg	1	1/10/2023 1:17:00 PM
Xylenes, Total	ND	0.066	mg/Kg	1	1/10/2023 1:17:00 PM
Surr: 4-Bromofluorobenzene	119	70-130	%Rec	1	1/10/2023 1:17:00 PM
EPA METHOD 300.0: ANIONS					Analyst: NAI
Chloride	300	60	mg/Kg	20	1/10/2023 11:27:26 AM

Refer to the QC Summary report and sample login checklist for flagged QC data and preservation information.

Qualifiers:

- Value exceeds Maximum Contaminant Level.
- D Sample Diluted Due to Matrix
- H Holding times for preparation or analysis exceeded
- ND Not Detected at the Reporting Limit
- PQL Practical Quanitative Limit
- S % Recovery outside of standard limits. If undiluted results may be estimated.
- B Analyte detected in the associated Method Blank
- E Above Quantitation Range/Estimated Value
- J Analyte detected below quantitation limits
- P Sample pH Not In Range
- RL Reporting Limit

Page 1 of 5

### Hall Environmental Analysis Laboratory, Inc.

WO#: **2301269** 

12-Jan-23

Client: Vertex Resources Services, Inc.

**Project:** Kleeman PB Battery

Sample ID: MB-72544 SampType: mblk TestCode: EPA Method 300.0: Anions

Client ID: PBS Batch ID: 72544 RunNo: 93840

Prep Date: 1/10/2023 Analysis Date: 1/10/2023 SeqNo: 3388410 Units: mg/Kg

Analyte Result PQL SPK value SPK Ref Val %REC LowLimit HighLimit %RPD RPDLimit Qual

Chloride ND 1.5

Sample ID: LCS-72544 SampType: Ics TestCode: EPA Method 300.0: Anions

Client ID: LCSS Batch ID: 72544 RunNo: 93840

Prep Date: 1/10/2023 Analysis Date: 1/10/2023 SeqNo: 3388411 Units: mg/Kg

Analyte Result PQL SPK value SPK Ref Val %REC LowLimit HighLimit %RPD RPDLimit Qual

Chloride 14 1.5 15.00 0 94.7 90 110

#### Qualifiers:

Value exceeds Maximum Contaminant Level.

D Sample Diluted Due to Matrix

H Holding times for preparation or analysis exceeded

ND Not Detected at the Reporting Limit

PQL Practical Quantitative Limit

S % Recovery outside of standard limits. If undiluted results may be estimated.

B Analyte detected in the associated Method Blank

E Above Quantitation Range/Estimated Value

J Analyte detected below quantitation limits

P Sample pH Not In Range

RL Reporting Limit

Page 2 of 5

### Hall Environmental Analysis Laboratory, Inc.

2301269 12-Jan-23

WO#:

Client: Vertex Resources Services, Inc.

**Project:** Kleeman PB Battery

Sample ID: 23012	<b>69-001AMS</b> S	ampType: M	S	Tes	tCode: <b>EF</b>	PA Method	8015M/D: Die	sel Range	Organics	
Client ID: WS22	-15 0-4ft	Batch ID: 72	2538	F	RunNo: 93	3847				
Prep Date: 1/10/	<b>/2023</b> Analy	sis Date: 1	/10/2023	;	SeqNo: 33	387684	Units: mg/K	g		
Analyte	Res	ult PQL	SPK value	SPK Ref Val	%REC	LowLimit	HighLimit	%RPD	RPDLimit	Qual
Diesel Range Organics	(DRO)	35 8.8	43.94	0	78.9	36.1	154			
Surr: DNOP	4	.8	4.394		109	21	129			
Sample ID: LCS-7	<b>72538</b> S	ampType: <b>L</b> (	cs	Tes	tCode: <b>EF</b>	PA Method	8015M/D: Die	sel Range	Organics	
Client ID: LCSS		Batch ID: 72	2538	F	RunNo: 93	3847				
Prep Date: 1/10/	<b>/2023</b> Analy	sis Date: 1	/10/2023	;	SeqNo: 33	387687	Units: mg/K	g		
Analyte	Res	ult PQL	SPK value	SPK Ref Val	%REC	LowLimit	HighLimit	%RPD	RPDLimit	Qual
Diesel Range Organics	(DRO)	42 10	50.00	0	83.8	64.4	127			
Surr: DNOP	5	.3	5.000		106	21	129			
Sample ID: MB-72	<b>2538</b> S	ampType: <b>M</b>	BLK	Tes	tCode: <b>EF</b>	PA Method	8015M/D: Die	sel Range	Organics	
Client ID: PBS		Batch ID: 72	2538	F	RunNo: 93	3847				
Prep Date: 1/10/	<b>/2023</b> Analy	sis Date: 1	/10/2023	;	SeqNo: 33	387689	Units: mg/K	g		
Analyte	Res	ult PQL	SPK value	SPK Ref Val	%REC	LowLimit	HighLimit	%RPD	RPDLimit	Qual
Diesel Range Organics	(DRO)	ID 10								
Motor Oil Range Organ	ics (MRO)	ID 50								
Surr: DNOP		.8	10.00		88.2	21	129			

#### Qualifiers:

- Value exceeds Maximum Contaminant Level.
- D Sample Diluted Due to Matrix
- H Holding times for preparation or analysis exceeded
- ND Not Detected at the Reporting Limit
- PQL Practical Quanitative Limit
- B Analyte detected in the associated Method Blank
- E Above Quantitation Range/Estimated Value
- J Analyte detected below quantitation limits
- P Sample pH Not In Range
- RL Reporting Limit

Page 3 of 5

### Hall Environmental Analysis Laboratory, Inc.

WO#: **2301269** *12-Jan-23* 

Client: Vertex Resources Services, Inc.

**Project:** Kleeman PB Battery

Sample ID: 2.5ug gro lcs	SampTy	/pe: LC	S	Tes	tCode: EF	PA Method	8015D: Gasol	ine Range		
Client ID: LCSS	Batch	ID: <b>R9</b> :	3846	F	RunNo: 93	3846				
Prep Date:	Analysis Da	ate: <b>1/</b> 1	10/2023	5	SeqNo: 33	387661	Units: mg/K	g		
Analyte	Result	PQL	SPK value	SPK Ref Val	%REC	LowLimit	HighLimit	%RPD	RPDLimit	Qual
Gasoline Range Organics (GRO)	24	5.0	25.00	0	97.9	72.3	137			
Surr: BFB	2300		1000		227	37.7	212			S
Sample ID: mb	SampTy	/pe: <b>MB</b>	BLK	Tes	tCode: <b>EF</b>	PA Method	8015D: Gasol	ine Range	ı	
Client ID: PBS	Batch	ID: <b>R9</b> :	3846	F	RunNo: 93	3846				
Prep Date:	Analysis Da	ate: <b>1/</b> 1	10/2023	9	SeqNo: 33	387662	Units: mg/K	g		
Analyte	Result	PQL	SPK value	SPK Ref Val	%REC	LowLimit	HighLimit	%RPD	RPDLimit	Qual
Gasoline Range Organics (GRO)	ND	5.0								
Surr: BFB	1000		1000		103	37.7	212			
Sample ID: 2301269-001a ms	SampTy	/pe: <b>MS</b>	}	Tes	tCode: <b>EF</b>	PA Method	8015D: Gasol	ine Range		-
Client ID: WS22-15 0-4ft	Batch	ID: <b>R9</b> :	3846	F	RunNo: 93	3846				
Prep Date:	Analysis Da	ate: <b>1/</b> 1	10/2023	5	SeqNo: 33	387664	Units: mg/K	g		

Sample ID: 2301269-001A MS	<b>D</b> Samp∃	ype: <b>MS</b>	SD	Tes	tCode: <b>EF</b>	PA Method	8015D: Gasol	ine Range		
Client ID: WS22-15 0-4ft	Batcl	n ID: <b>R9</b>	3846	F	RunNo: 93	3846				
Prep Date:	Analysis [	Date: 1/	10/2023	5	SeqNo: 33	387665	Units: mg/K	g		
Analyte	Result	PQL	SPK value	SPK Ref Val	%REC	LowLimit	HighLimit	%RPD	RPDLimit	Qual
Gasoline Range Organics (GRO)	15	3.3	16.44	0	93.9	70	130	2.11	20	
Surr: BFB	1400		657.5		217	37.7	212	0	0	S

0

%REC

95.9

221

LowLimit

70

37.7

HighLimit

130

212

%RPD

**RPDLimit** 

Qual

S

SPK value SPK Ref Val

16.44

657.5

PQL

3.3

Result

16

1500

#### Qualifiers:

Analyte

Surr: BFB

Gasoline Range Organics (GRO)

- Value exceeds Maximum Contaminant Level.
- D Sample Diluted Due to Matrix
- H Holding times for preparation or analysis exceeded
- ND Not Detected at the Reporting Limit
- PQL Practical Quantitative Limit
- S % Recovery outside of standard limits. If undiluted results may be estimated.
- B Analyte detected in the associated Method Blank
- E Above Quantitation Range/Estimated Value
- J Analyte detected below quantitation limits
- P Sample pH Not In Range
- RL Reporting Limit

Page 4 of 5

### Hall Environmental Analysis Laboratory, Inc.

WO#: **2301269** 

12-Jan-23

Client: Vertex Resources Services, Inc.

**Project:** Kleeman PB Battery

Sample ID: 100ng btex Ics	SampT	ype: LC:	S	Tes	tCode: <b>EF</b>	PA Method	8021B: Volati	les		
Client ID: LCSS	Batcl	n ID: BS	93846	F	RunNo: 93	8846				
Prep Date:	Analysis D	Date: 1/1	10/2023	9	SeqNo: 33	887667	Units: mg/K	g		
Analyte	Result	PQL	SPK value	SPK Ref Val	%REC	LowLimit	HighLimit	%RPD	RPDLimit	Qual
Benzene	1.1	0.025	1.000	0	114	80	120			
Toluene	1.2	0.050	1.000	0	117	80	120			
Ethylbenzene	1.2	0.050	1.000	0	119	80	120			
Xylenes, Total	3.6	0.10	3.000	0	119	80	120			
Surr: 4-Bromofluorobenzene	1.3		1.000		127	70	130			

Sample ID: mb	Samp1	уре: МЕ	BLK	Tes	tCode: EF	PA Method	8021B: Volati	les		
Client ID: PBS	Batcl	n ID: BS	93846	F	RunNo: 93	3846				
Prep Date:	Analysis [	Date: 1/	10/2023	5	SeqNo: 33	387668	Units: mg/K	g		
Analyte	Result	PQL	SPK value	SPK Ref Val	%REC	LowLimit	HighLimit	%RPD	RPDLimit	Qual
Benzene	ND	0.025		_			_			
Toluene	ND	0.050								
Ethylbenzene	ND	0.050								
Xylenes, Total	ND	0.10								
Surr: 4-Bromofluorobenzene	1.2		1.000		123	70	130			

Sample ID: 2301269-001a ms	Samp	уре: МЅ	;	Tes	tCode: EF	PA Method	8021B: Volati	les		
Client ID: WS22-15 0-4ft	Batcl	n ID: BS	93846	F	RunNo: 93	3846				
Prep Date:	Analysis [	Date: 1/1	10/2023	9	SeqNo: 33	387670	Units: mg/K	g		
Analyte	Result	PQL	SPK value	SPK Ref Val	%REC	LowLimit	HighLimit	%RPD	RPDLimit	Qual
Benzene	0.73	0.016	0.6575	0	110	68.8	120			
Toluene	0.75	0.033	0.6575	0	114	73.6	124			
Ethylbenzene	0.75	0.033	0.6575	0	114	72.7	129			
Xylenes, Total	2.3	0.066	1.972	0	115	75.7	126			
Surr: 4-Bromofluorobenzene	0.80		0.6575		122	70	130			

Sample ID: 2301269-001A MS	Samp	Гуре: <b>МЅ</b>	SD .	Tes	tCode: EF	PA Method	8021B: Volati	les		
Client ID: WS22-15 0-4ft	Batc	h ID: BS	93846	F	RunNo: 93	3846				
Prep Date:	Analysis [	Date: <b>1/</b> 1	10/2023	5	SeqNo: 33	387671	Units: mg/K	g		
Analyte	Result	PQL	SPK value	SPK Ref Val	%REC	LowLimit	HighLimit	%RPD	RPDLimit	Qual
Benzene	0.70	0.016	0.6575	0	106	68.8	120	4.16	20	
Toluene	0.72	0.033	0.6575	0	109	73.6	124	4.20	20	
Ethylbenzene	0.72	0.033	0.6575	0	110	72.7	129	4.05	20	
Xylenes, Total	2.2	0.066	1.972	0	110	75.7	126	3.95	20	
Surr: 4-Bromofluorobenzene	0.79		0.6575		119	70	130	0	0	

### Qualifiers:

- Value exceeds Maximum Contaminant Level.
- D Sample Diluted Due to Matrix
- H Holding times for preparation or analysis exceeded
- ND Not Detected at the Reporting Limit
- PQL Practical Quanitative Limit
- S % Recovery outside of standard limits. If undiluted results may be estimated.
- B Analyte detected in the associated Method Blank
- E Above Quantitation Range/Estimated Value
- J Analyte detected below quantitation limits
- P Sample pH Not In Range
- RL Reporting Limit

Page 5 of 5



Hall Environmental Analysis Laboratory 4901 Hawkins NE Albuquerque, NM 87109

TEL: 505-345-3975 FAX: 505-345-4107 Website: www.hallenvironmental.com

# Sample Log-In Check List

Released to Imaging: 8/21/2023 7:13:24 AM

Client Name:	Vertex Rese Services, In		Work	Order Nun	nber: 2301269		RcptNo:	1
Received By:	Cheyenne	Cason	1/7/202	3 8:30:00	λM	Chul		
Completed By:	Cheyenne	Cason	1/7/202	3 8:47:09	\M	Chul		
Reviewed By:	yn 1/0	423						
Chain of Cus	tody							
1. Is Chain of C	ustody compl	ete?			Yes 🗌	No 🗹	Not Present	
2. How was the	sample delive	ered?			Courier			
Log In						_	_	
3. Was an attern	npt made to c	ool the sam	oles?		Yes 🗹	No 🗌	NA 🗌	
4. Were all samp	oles received	at a tempera	ature of >0° C	to 6.0°C	Yes 🗹	No 🗌	NA 🗆	
5. Sample(s) in	proper contai	ner(s)?			Yes 🗹	No 🗌		
6. Sufficient sam	iple volume fo	or indicated t	est(s)?		Yes 🗹	No 🗌		
7. Are samples (	except VOA a	and ONG) pr	operly preserve	ed?	Yes 🗹	No 🗌		
8. Was preserva	tive added to	bottles?			Yes 🗌	No 🗹	NA 🗆	
9. Received at le	ast 1 vial with	headspace	<1/4" for AQ \	OA?	Yes 🗌	No 🗌	NA 🗹	
10. Were any san	nple containe	rs received b	oroken?		Yes 🗌	No 🗹	# of preserved	/
11.Does paperwo (Note discrepa			·)		Yes 🗹	No 🗆	bottles checked for pH: (<2 or >	12 unless noted)
2. Are matrices o	correctly ident	ified on Cha	in of Custody?		Yes 🗹	No 🗌	Adjusted?	
3. Is it clear what			<b>!?</b>		Yes 🗹	No 🗌		000 11 1
l 4. Were all holdir If no, notify cu)	•		ı		Yes 🗹	No 🗌	Checked by:	WC (17/2
Special Handl	ing (if app	licable)						
15. Was client no	tified of all dis	screpancies	with this order?	?	Yes 🗌	No 🗌	NA 🗹	
Person	Notified:			Date	:			
By Who				Via:	eMail	Phone $\ \ \ \ \ \ \ \ \ \ \ \ \ \ \ \ \ \ \$	In Person	
Regardi	ing:					***************************************		
Client Ir	nstructions: [							
16. Additional rer	marks:							
17. <u>Cooler Infor</u>	mation							
Cooler No		Condition	Seal Intact	Seal No	Seal Date	Signed By	CO. Co	
m-1	3.0	Good	Not Present	Yogi			NACO MAN	

_
♠ 1
Part of
7
10
•
100
•
4 9
1
4
Oi -
$\sim$
2 3
- 1
0
200
- 4
0
-
0
3.74
_
_
~
90
~
٠.
٠.
~
D: 8
٠.
D: 8
D: 8
CD: 8
CD: 8
D: 8
CD: 8
OCD: 8
v OCD: 8
y OCD: 8
y OCD: 8
v OCD: 8
/ by OCD: 8
d by OCD: 8
d by OCD: 8
d by OCD: 8
ed by OCD: 8
ved by OCD: 8
ived by $OCD$ : $\delta$
ived by OCD: 8
ived by OCD: 8
eived by OCD: 8
ceived by OCD: 8
ceived by OCD: 8
eceived by OCD: 8
eceived by OCD: 8
eceived by OCD: 8
eceived by OCD: 8
eceived by OCD: 8
eceived by OCD: 8

	ANALYSIS LABORATORY	environment	4901 Hawkins NE - Albuquerque, NM 87109	Tel. 505-345-3975 Fax 505-345-4107	Anal		S ' <sup>†</sup> Oc	(1) 0728 1 , <sub>2</sub> 0	. \$04. 3 no 6 7 N	3 bd 5 d 5 d 5 d 5 d 5 d 5 d 5 d 5 d 5 d	etho 9 83 8 Me 1 , 18 9 Me	8081 P6 PAHs b RCRA 8 8260 (V 8270 (S Total Co									Chance Detect & Jerrando		A-8:11 to EOS	Any sub-contracted data will be clearly notated on the analytical report.
			490	H H								08:H9T	>				1	1	1				Direct	ssibility. 4
Turn-Around Time:	□ Standard KRush (V) Thv	Project Name:	Kreeman VR Bathern		UE-00123-15	Project Manager:	5970	1 8 21/2 8 UV	No O D No	olers: ( You!	luding CFJ: 30-0230 (°C)	Container Preservative HEAL No.	3							Timo	M. W. W. 18 930	Via: Date	CM Cont. 1/7/23 0830 0	Released recessions and the English Market of Hell Englishment of the subcontracted to other accredited laboratories. This serves as notice of this possibility. Any sub-contracted data will be clearly notated on the analytical report.
Chain-of-Custody Record	Client: Mar FDC (esouves	(メキる)	Mailing Address:		Phone #:	email or Fax#:	QA/QC Package:	:		ype)		Date Time Matrix Sample Name	1100 OUT							$\top$	Date: Trime: Reinfquished by:	Date: Time: Relinquished by:	1013 1900 aller	Released to Prisary sample serve softed Environmental may be sub



Hall Environmental Analysis Laboratory 4901 Hawkins NE Albuquerque, NM 87109 TEL: 505-345-3975 FAX: 505-345-4107 Website: www.hallenvironmental.com

January 17, 2023

Chance Dixon

Vertex Resources Services, Inc. 3101 Boyd Drive

Carlsbad, NM 88220 TEL: (505) 506-0040

FAX:

RE: Kleeman PB Battery OrderNo.: 2301521

#### Dear Chance Dixon:

Hall Environmental Analysis Laboratory received 3 sample(s) on 1/13/2023 for the analyses presented in the following report.

These were analyzed according to EPA procedures or equivalent. To access our accredited tests please go to www.hallenvironmental.com or the state specific web sites. In order to properly interpret your results, it is imperative that you review this report in its entirety. See the sample checklist and/or the Chain of Custody for information regarding the sample receipt temperature and preservation. Data qualifiers or a narrative will be provided if the sample analysis or analytical quality control parameters require a flag. When necessary, data qualifiers are provided on both the sample analysis report and the QC summary report, both sections should be reviewed. All samples are reported, as received, unless otherwise indicated. Lab measurement of analytes considered field parameters that require analysis within 15 minutes of sampling such as pH and residual chlorine are qualified as being analyzed outside of the recommended holding time.

Please don't hesitate to contact HEAL for any additional information or clarifications.

ADHS Cert #AZ0682 -- NMED-DWB Cert #NM9425 -- NMED-Micro Cert #NM0901

Sincerely,

Andy Freeman

Laboratory Manager

andyl

4901 Hawkins NE

Albuquerque, NM 87109

Date Reported: 1/17/2023

### Hall Environmental Analysis Laboratory, Inc.

CLIENT: Vertex Resources Services, Inc.

Client Sample ID: WS22-13 0-4ft

 Project:
 Kleeman PB Battery
 Collection Date: 1/11/2023 12:00:00 PM

 Lab ID:
 2301521-001
 Matrix: MEOH (SOIL)
 Received Date: 1/13/2023 7:40:00 AM

Analyses	Result	RL Qu	al Units	DF	Date Analyzed
EPA METHOD 8015M/D: DIESEL RANGE O	RGANICS				Analyst: <b>DGH</b>
Diesel Range Organics (DRO)	ND	9.2	mg/Kg	1	1/13/2023 4:54:41 PM
Motor Oil Range Organics (MRO)	ND	46	mg/Kg	1	1/13/2023 4:54:41 PM
Surr: DNOP	101	69-147	%Rec	1	1/13/2023 4:54:41 PM
EPA METHOD 8015D: GASOLINE RANGE					Analyst: CCM
Gasoline Range Organics (GRO)	ND	4.2	mg/Kg	1	1/13/2023 9:59:00 AM
Surr: BFB	101	37.7-212	%Rec	1	1/13/2023 9:59:00 AM
EPA METHOD 8021B: VOLATILES					Analyst: CCM
Benzene	ND	0.021	mg/Kg	1	1/13/2023 9:59:00 AM
Toluene	ND	0.042	mg/Kg	1	1/13/2023 9:59:00 AM
Ethylbenzene	ND	0.042	mg/Kg	1	1/13/2023 9:59:00 AM
Xylenes, Total	ND	0.084	mg/Kg	1	1/13/2023 9:59:00 AM
Surr: 4-Bromofluorobenzene	121	70-130	%Rec	1	1/13/2023 9:59:00 AM
EPA METHOD 300.0: ANIONS					Analyst: JTT
Chloride	ND	60	mg/Kg	20	1/13/2023 7:59:36 PM

Refer to the QC Summary report and sample login checklist for flagged QC data and preservation information.

Qualifiers:

- Value exceeds Maximum Contaminant Level.
- D Sample Diluted Due to Matrix
- H Holding times for preparation or analysis exceeded
- ND Not Detected at the Reporting Limit
- PQL Practical Quanitative Limit
- S % Recovery outside of standard limits. If undiluted results may be estimated.
- B Analyte detected in the associated Method Blank
- E Above Quantitation Range/Estimated Value
- J Analyte detected below quantitation limits
- P Sample pH Not In Range
- RL Reporting Limit

opting Limit Page 1 of 7

Date Reported: 1/17/2023

### Hall Environmental Analysis Laboratory, Inc.

CLIENT: Vertex Resources Services, Inc.

Client Sample ID: WS22-14 0-4ft

 Project:
 Kleeman PB Battery
 Collection Date: 1/11/2023 12:05:00 PM

 Lab ID:
 2301521-002
 Matrix: MEOH (SOIL)
 Received Date: 1/13/2023 7:40:00 AM

Analyses	Result	RL Qu	al Units	DF	Date Analyzed
EPA METHOD 8015M/D: DIESEL RANGE OR	GANICS				Analyst: <b>DGH</b>
Diesel Range Organics (DRO)	ND	9.0	mg/Kg	1	1/13/2023 5:26:32 PM
Motor Oil Range Organics (MRO)	ND	45	mg/Kg	1	1/13/2023 5:26:32 PM
Surr: DNOP	102	69-147	%Rec	1	1/13/2023 5:26:32 PM
EPA METHOD 8015D: GASOLINE RANGE					Analyst: CCM
Gasoline Range Organics (GRO)	ND	4.2	mg/Kg	1	1/13/2023 10:19:00 AM
Surr: BFB	104	37.7-212	%Rec	1	1/13/2023 10:19:00 AM
EPA METHOD 8021B: VOLATILES					Analyst: CCM
Benzene	ND	0.021	mg/Kg	1	1/13/2023 10:19:00 AM
Toluene	ND	0.042	mg/Kg	1	1/13/2023 10:19:00 AM
Ethylbenzene	ND	0.042	mg/Kg	1	1/13/2023 10:19:00 AM
Xylenes, Total	ND	0.085	mg/Kg	1	1/13/2023 10:19:00 AM
Surr: 4-Bromofluorobenzene	123	70-130	%Rec	1	1/13/2023 10:19:00 AM
EPA METHOD 300.0: ANIONS					Analyst: JTT
Chloride	ND	60	mg/Kg	20	1/13/2023 8:12:00 PM

Refer to the QC Summary report and sample login checklist for flagged QC data and preservation information.

Qualifiers:

Value exceeds Maximum Contaminant Level.

D Sample Diluted Due to Matrix

H Holding times for preparation or analysis exceeded

ND Not Detected at the Reporting Limit

PQL Practical Quanitative Limit

S % Recovery outside of standard limits. If undiluted results may be estimated.

B Analyte detected in the associated Method Blank

E Above Quantitation Range/Estimated Value

J Analyte detected below quantitation limits

P Sample pH Not In Range

RL Reporting Limit

ring Limit Page 2 of 7

Date Reported: 1/17/2023

### Hall Environmental Analysis Laboratory, Inc.

CLIENT: Vertex Resources Services, Inc.

Client Sample ID: BS22-11 4ft

 Project:
 Kleeman PB Battery
 Collection Date: 1/11/2023 12:10:00 PM

 Lab ID:
 2301521-003
 Matrix: MEOH (SOIL)
 Received Date: 1/13/2023 7:40:00 AM

Analyses	Result	RL Qu	al Units	DF	Date Analyzed
EPA METHOD 8015M/D: DIESEL RANGE ORG	GANICS				Analyst: <b>DGH</b>
Diesel Range Organics (DRO)	ND	9.6	mg/Kg	1	1/13/2023 6:08:33 PM
Motor Oil Range Organics (MRO)	ND	48	mg/Kg	1	1/13/2023 6:08:33 PM
Surr: DNOP	107	69-147	%Rec	1	1/13/2023 6:08:33 PM
EPA METHOD 8015D: GASOLINE RANGE					Analyst: CCM
Gasoline Range Organics (GRO)	ND	4.1	mg/Kg	1	1/13/2023 10:38:00 AM
Surr: BFB	99.7	37.7-212	%Rec	1	1/13/2023 10:38:00 AM
EPA METHOD 8021B: VOLATILES					Analyst: CCM
Benzene	ND	0.020	mg/Kg	1	1/13/2023 10:38:00 AM
Toluene	ND	0.041	mg/Kg	1	1/13/2023 10:38:00 AM
Ethylbenzene	ND	0.041	mg/Kg	1	1/13/2023 10:38:00 AM
Xylenes, Total	ND	0.081	mg/Kg	1	1/13/2023 10:38:00 AM
Surr: 4-Bromofluorobenzene	123	70-130	%Rec	1	1/13/2023 10:38:00 AM
EPA METHOD 300.0: ANIONS					Analyst: JTT
Chloride	1300	60	mg/Kg	20	1/13/2023 8:24:24 PM

Refer to the QC Summary report and sample login checklist for flagged QC data and preservation information.

Qualifiers:

- Value exceeds Maximum Contaminant Level.
- D Sample Diluted Due to Matrix
- H Holding times for preparation or analysis exceeded
- ND Not Detected at the Reporting Limit
- PQL Practical Quanitative Limit
- S % Recovery outside of standard limits. If undiluted results may be estimated.
- B Analyte detected in the associated Method Blank
- E Above Quantitation Range/Estimated Value
- J Analyte detected below quantitation limits
- P Sample pH Not In Range
- RL Reporting Limit

Page 3 of 7

### Hall Environmental Analysis Laboratory, Inc.

WO#: **2301521** 

17-Jan-23

Client: Vertex Resources Services, Inc.

**Project:** Kleeman PB Battery

Sample ID: MB-72624 SampType: MBLK TestCode: EPA Method 300.0: Anions

Client ID: PBS Batch ID: 72624 RunNo: 93954

Prep Date: 1/13/2023 Analysis Date: 1/13/2023 SeqNo: 3392199 Units: mg/Kg

Analyte Result PQL SPK value SPK Ref Val %REC LowLimit HighLimit %RPD RPDLimit Qual

Chloride ND 1.5

Sample ID: LCS-72624 SampType: LCS TestCode: EPA Method 300.0: Anions

Client ID: LCSS Batch ID: 72624 RunNo: 93954

Prep Date: 1/13/2023 Analysis Date: 1/13/2023 SeqNo: 3392200 Units: mg/Kg

Analyte Result PQL SPK value SPK Ref Val %REC LowLimit HighLimit %RPD RPDLimit Qual

Chloride 14 1.5 15.00 0 95.4 90 110

#### Qualifiers:

Value exceeds Maximum Contaminant Level.

D Sample Diluted Due to Matrix

H Holding times for preparation or analysis exceeded

ND Not Detected at the Reporting Limit

PQL Practical Quanitative Limit

S % Recovery outside of standard limits. If undiluted results may be estimated.

B Analyte detected in the associated Method Blank

E Above Quantitation Range/Estimated Value

J Analyte detected below quantitation limits

P Sample pH Not In Range

RL Reporting Limit

Page 4 of 7

## Hall Environmental Analysis Laboratory, Inc.

Analysis Date: 1/13/2023

PQL

8.6

Result

33

12

2301521 17-Jan-23

WO#:

Client: Vertex Resources Services, Inc.

**Project:** Kleeman PB Battery

Sample ID: LCS-72610	SampT	ype: <b>LC</b>	S	Tes	tCode: El	PA Method	8015M/D: Die	sel Range	Organics	
Client ID: LCSS	Batch	n ID: <b>72</b> 6	510	F	RunNo: 9:	3948				
Prep Date: 1/13/2023	Analysis D	Date: 1/	13/2023	9	SeqNo: 3	392044	Units: mg/K	(g		
Analyte	Result	PQL	SPK value	SPK Ref Val	%REC	LowLimit	HighLimit	%RPD	RPDLimit	Qual
Diesel Range Organics (DRO)	40	10	50.00	0	79.8	61.9	130			
Surr: DNOP	5.3		5.000		107	69	147			
Sample ID: <b>MB-72610</b>	SampT	уре: МЕ	BLK	Tes	tCode: El	PA Method	8015M/D: Die	sel Range	Organics	
Client ID: PBS	Batch	n ID: <b>72</b> 6	510	F	RunNo: 9:	3948				
Prep Date: 1/13/2023	Analysis D	Date: 1/	13/2023	5	SeqNo: 3	392046	Units: mg/K	(g		
Analyte	Result	PQL	SPK value	SPK Ref Val	%REC	LowLimit	HighLimit	%RPD	RPDLimit	Qual
				O	/01 (LO	LOWLINI	HighEnnit	701 XI D	TO DEITHE	Quai
Diesel Range Organics (DRO)	ND	10		<b>O</b>	701 CLO	LOWEITH	riignEimit	701KI D	TO BEITH	Quai
Diesel Range Organics (DRO) Motor Oil Range Organics (MRO)	ND ND	10 50			70INEO	LOWLINIK	riigiiLiiiii	701 C	THE DELINIE	Quai
• • • • •			10.00	<u> </u>	107	69	147	70IXI B	THE DEMINI	Qual
Motor Oil Range Organics (MRO)	ND 11				107	69	Ţ.			Quai

Sample ID: 2	301521-001AMSD	SampT	ype: MS	D	Tes	tCode: <b>EF</b>	PA Method	8015M/D: Die	sel Range	Organics	
Client ID: W	VS22-13 0-4ft	Batch	ID: <b>72</b> 6	510	F	RunNo: 93	3948				
Prep Date:	1/13/2023	Analysis D	ate: <b>1/</b> 1	13/2023	9	SeqNo: 33	392747	Units: mg/K	g		
Analyte		Result	PQL	SPK value	SPK Ref Val	%REC	LowLimit	HighLimit	%RPD	RPDLimit	Qual
Diesel Range Org	ganics (DRO)	36	9.5	47.48	0	76.2	54.2	135	10.1	29.2	
Surr: DNOP		5.1		4 748		107	69	147	0	0	

0

SPK value SPK Ref Val

43.07

12.92

SeqNo: 3392746

LowLimit

54.2

69

%REC

76.0

95.5

Units: mg/Kg

135

147

%RPD

**RPDLimit** 

Qual

HighLimit

#### Qualifiers:

Prep Date:

Surr: DNOP

Diesel Range Organics (DRO)

Analyte

1/13/2023

- Value exceeds Maximum Contaminant Level.
- D Sample Diluted Due to Matrix
- H Holding times for preparation or analysis exceeded
- ND Not Detected at the Reporting Limit
- PQL Practical Quanitative Limit
- B Analyte detected in the associated Method Blank
- E Above Quantitation Range/Estimated Value
- J Analyte detected below quantitation limits
- P Sample pH Not In Range
- RL Reporting Limit

Page 5 of 7

## Hall Environmental Analysis Laboratory, Inc.

WO#: **2301521** 

17-Jan-23

Client: Vertex Resources Services, Inc.

**Project:** Kleeman PB Battery

Sample ID: Ics-72605	SampT	ype: <b>LC</b>	s	Tes	tCode: EF	PA Method	8015D: Gaso	line Range		
Client ID: LCSS	Batch	n ID: <b>72</b> 6	605	F	RunNo: 93	3931				
Prep Date: 1/12/2023	Analysis D	oate: <b>1/</b>	13/2023	5	SeqNo: 33	391419	Units: mg/K	g		
Analyte	Result	PQL	SPK value	SPK Ref Val	%REC	LowLimit	HighLimit	%RPD	RPDLimit	Qual
Gasoline Range Organics (GRO)	26	5.0	25.00	0	104	72.3	137			
Surr: BFB	2300		1000		228	37.7	212			S

Sample ID: mb-72605	SampT	ype: ME	BLK	Tes	tCode: <b>EF</b>	PA Method	8015D: Gasol	ine Range		
Client ID: PBS	Batch	n ID: <b>72</b> 6	605	F	RunNo: 93	3931				
Prep Date: 1/12/2023	Analysis D	ate: <b>1/</b>	13/2023	5	SeqNo: 33	391577	Units: mg/K	g		
Analyte	Result	PQL	SPK value	SPK Ref Val	%REC	LowLimit	HighLimit	%RPD	RPDLimit	Qual
Gasoline Range Organics (GRO)	ND	5.0								
Surr: BFB	1000		1000		103	37.7	212			

#### Qualifiers:

- Value exceeds Maximum Contaminant Level.
- D Sample Diluted Due to Matrix
- H Holding times for preparation or analysis exceeded
- ND Not Detected at the Reporting Limit
- PQL Practical Quanitative Limit
- S % Recovery outside of standard limits. If undiluted results may be estimated.
- B Analyte detected in the associated Method Blank
- E Above Quantitation Range/Estimated Value
- J Analyte detected below quantitation limits
- P Sample pH Not In Range
- RL Reporting Limit

Page 6 of 7

## Hall Environmental Analysis Laboratory, Inc.

2301521

WO#:

17-Jan-23

Client: Vertex Resources Services, Inc.

**Project:** Kleeman PB Battery

Sample ID: Ics-72605	SampT	ype: LC	S	Tes	tCode: EF	PA Method	8021B: Volati	les		
Client ID: LCSS	Batcl	n ID: <b>726</b>	605	F	RunNo: 93	3931				
Prep Date: 1/12/2023	Analysis [	Date: 1/1	13/2023	5	SeqNo: 33	391420	Units: mg/K	g		
Analyte	Result	PQL	SPK value	SPK Ref Val	%REC	LowLimit	HighLimit	%RPD	RPDLimit	Qual
Benzene	1.1	0.025	1.000	0	114	80	120			
Toluene	1.2	0.050	1.000	0	116	80	120			
Ethylbenzene	1.2	0.050	1.000	0	115	80	120			
Xylenes, Total	3.5	0.10	3.000	0	115	80	120			
Surr: 4-Bromofluorobenzene	1.2		1.000		122	70	130			

Sample ID: <b>mb-72605</b>	SampT	уре: МЕ	BLK	Tes	tCode: EF	PA Method	8021B: Volati	les		
Client ID: PBS	Batcl	n ID: <b>72</b> 6	605	F	RunNo: 93	3931				
Prep Date: 1/12/2023	Analysis D	Date: 1/	13/2023	9	SeqNo: 33	391578	Units: mg/K	g		
Analyte	Result	PQL	SPK value	SPK Ref Val	%REC	LowLimit	HighLimit	%RPD	RPDLimit	Qual
Benzene	ND	0.025								
Toluene	ND	0.050								
Ethylbenzene	ND	0.050								
Xylenes, Total	ND	0.10								
Surr: 4-Bromofluorobenzene	1.2		1.000		122	70	130			

#### Qualifiers:

- Value exceeds Maximum Contaminant Level.
- D Sample Diluted Due to Matrix
- H Holding times for preparation or analysis exceeded
- ND Not Detected at the Reporting Limit
- PQL Practical Quanitative Limit
- S % Recovery outside of standard limits. If undiluted results may be estimated.
- B Analyte detected in the associated Method Blank
- E Above Quantitation Range/Estimated Value
- J Analyte detected below quantitation limits
- P Sample pH Not In Range
- RL Reporting Limit

Page 7 of 7



Hall Environmental Analysis Laboratory 4901 Hawkins NE Albuquerque, NM 87109

TEL: 505-345-3975 FAX: 505-345-4107

# Sample Log-In Check List

Released to Imaging: 8/21/2023 7:13:24 AM

Client Name:							F
Chain of Custody 1. Is Chain of Custody 1. Is Chain of Custody complete? 2. How was the sample delivered? 2. How was the sample delivered?  Log In 3. Was an attempt made to cool the samples? 4. Were all samples received at a temperature of >0°C to 6.0°C 4. Were all samples received at a temperature of >0°C to 6.0°C 5. Sample(s) in proper container(s)? 6. Sufficient sample volume for indicated test(s)? 7. Are samples (except VOA and ONG) properly preserved? 8. Was preservative added to bottles? 9. Received at least 1 vial with headspace <1/4" for AQ VOA? 10. Were any sample containers received broken? 11. Does paperwork match bottle labels? (Note discrepancies on chain of custody) 12. Are matrices correctly identified on Chain of Custody? 13. Is it clear what analyses were requested? 14. Were all holding times able to be met? (If no, notify customer for authorization.)  Special Handling (if applicable) 15. Was client notified of all discrepancies with this order?  Person Notified:  By Whom:  Person Notified:  By Whom:  Via:    Person Notified:   Date:   By Whom:   Via:   eMail   Phone   Fax   In Person			Order Number: 230	11521		RcptNo	1
Chain of Custody 1. Is Chain of Custody 1. Is Chain of Custody complete? 2. How was the sample delivered? 2. How was the sample delivered? 2. How was the sample selivered? 3. Was an attempt made to cool the samples? 4. Were all samples received at a temperature of >0°C to 6.0°C 4. Were all samples received at a temperature of >0°C to 6.0°C 5. Sample(s) in proper container(s)? 6. Sufficient sample volume for indicated test(s)? 7. Are samples (except VOA and ONG) properly preserved? 8. Was preservative added to bottles? 9. Received at least 1 vial with headspace <1/4" for AQ VOA? 10. Were any sample containers received broken? 11. Does paperwork match bottle labels? 12. Are matrices correctly identified on Chain of Custody? 13. Is it clear what analyses were requested? 14. Were all holding times able to be met? 15. Was client notified of all discrepancies with this order? 16. Was client notified of all discrepancies with this order? 17. Cooler Instructions: 18. Additional remarks: 19. Cooler No Temp *C Condition Seal Intact Seal No Seal Date Signed By	Received By: Juan Rojas	1/13/20	23 7:40:00 AM	Jun	way.		
Chain of Custody 1. Is Chain of Custody 1. Is Chain of Custody complete? 2. How was the sample delivered? 2. How was the sample delivered? 2. How was the sample selivered? 3. Was an attempt made to cool the samples? 4. Were all samples received at a temperature of >0°C to 6.0°C 4. Were all samples received at a temperature of >0°C to 6.0°C 5. Sample(s) in proper container(s)? 6. Sufficient sample volume for indicated test(s)? 7. Are samples (except VOA and ONG) properly preserved? 8. Was preservative added to bottles? 9. Received at least 1 vial with headspace <1/4" for AQ VOA? 10. Were any sample containers received broken? 11. Does paperwork match bottle labels? 12. Are matrices correctly identified on Chain of Custody? 13. Is it clear what analyses were requested? 14. Were all holding times able to be met? 15. Was client notified of all discrepancies with this order? 16. Was client notified of all discrepancies with this order? 17. Cooler Instructions: 18. Additional remarks: 19. Cooler No Temp *C Condition Seal Intact Seal No Seal Date Signed By	Completed By: Sean Living	ston 1/13/20	23 7:59:14 AM	<	: /.	m =4	
Chain of Custody 1. Is Chain of Custody complete? 2. How was the sample delivered? 2. How was the sample delivered? 3. Was an attempt made to cool the samples? 4. Were all samples received at a temperature of >0° C to 6.0°C 4. Were all samples received at a temperature of >0° C to 6.0°C 5. Sample(s) in proper container(s)? 6. Sufficient sample volume for indicated test(s)? 7. Are samples (except VOA and ONG) properly preserved? 8. Was preservative added to bottles? 9. Received at least 1 vial with headspace <1/4" for AQ VOA? 10. Were any sample containers received broken? 11. Does paperwork match bottle labels? 12. Are matrices correctly identified on Chain of Custody? 13. Is it clear what analyses were requested? 14. Were all holding times able to be met? 15. Was client notified of all discrepancies with this order? 16. Was client notified of all discrepancies with this order? 17. Was client notified of all discrepancies with this order? 18. Was preserved in the preserved bottles able to be met? 19. Was client notified of all discrepancies with this order? 19. Was client notified of all discrepancies with this order? 20. No	Reviewed By: CMC	1/13/2	5	_			
1. Is Chain of Custody complete? 2. How was the sample delivered?    Log In		•					
2. How was the sample delivered?  Log In 3. Was an attempt made to cool the samples?  4. Were all samples received at a temperature of >0° C to 6.0°C  4. Were all samples received at a temperature of >0° C to 6.0°C  5. Sample(s) in proper container(s)?  6. Sufficient sample volume for indicated test(s)?  7. Are samples (except VOA and ONG) property preserved?  8. Was preservative added to bottles?  9. Received at least 1 vial with headspace <1/4" for AQ VOA?  10. Were any sample containers received broken?  11. Does paperwork match bottle labels?  (Note discrepancies on chain of custody)  12. Are matrices correctly identified on Chain of Custody?  14. Were all holding times able to be met?  (If no, notify customer for authorization.)  Special Handling (if applicable)  15. Was client notified of all discrepancies with this order?  Yes No No NA MA  Adjusted?  Yes No No NA MA  Adjusted?  Yes No No NA MA  Person Notified:  By Whom:  Regarding:  Client Instructions:  16. Additional remarks:  17. Cooler Information  Cooler No Temp °C: Condition Seal Intact Seal No Seal Date Signed By	Chain of Custody						
Log In  3. Was an attempt made to cool the samples?  4. Were all samples received at a temperature of >0° C to 6.0°C  4. Were all samples received at a temperature of >0° C to 6.0°C  5. Sample(s) in proper container(s)?  6. Sufficient sample volume for indicated test(s)?  7. Are samples (except VOA and ONG) properly preserved?  8. Was preservative added to bottles?  9. Received at least 1 vial with headspace <1/4" for AQ VOA?  10. Were any sample containers received broken?  11. Does paperwork match bottle labels?  (Note discrepancies on chain of custody)  12. Are matrices correctly identified on Chain of Custody?  13. Is it clear what analyses were requested?  14. Were all holding times able to be met?  (If no, notify customer for authorization)  Special Handling (if applicable)  15. Was client notified of all discrepancies with this order?  Person Notified:  By Whom:  Regarding:  Client Instructions:  16. Additional remarks:  17. Cooler Information  Cooler No Temp *C Condition Seal Intact Seal No Seal Date Signed By	1. Is Chain of Custody comple	te?	Yes	; 🗹 N	lo 🗌	Not Present	
3. Was an attempt made to cool the samples?  4. Were all samples received at a temperature of >0° C to 6.0°C  4. Were all samples received at a temperature of >0° C to 6.0°C  4. Were all samples received at a temperature of >0° C to 6.0°C  4. Were all samples received at a temperature of >0° C to 6.0°C  5. Sample(s) in proper container(s)?  6. Sufficient sample volume for indicated test(s)?  7. Are samples (except VOA and ONG) properly preserved?  8. Was preservative added to bottles?  9. Received at least 1 vial with headspace <1/4" for AQ VOA?  9. Received at least 1 vial with headspace <1/4" for AQ VOA?  10. Were any sample containers received broken?  11. Does paperwork match bottle labels?  (Note discrepancies on chain of custody)  12. Are matrices correctly identified on Chain of Custody?  13. Is it clear what analyses were requested?  14. Were all holding times able to be met?  (17. Onoity customer for authorization.)  5. Special Handling (if applicable)  15. Was client notified of all discrepancies with this order?  16. Additional remarks:  17. Cooler Information  Cooler No Temp *C Condition Seal Intact Seal No Seal Date Signed By	2. How was the sample deliver	red?	<u>Co</u>	ırier			
3. Was an attempt made to cool the samples?  4. Were all samples received at a temperature of >0° C to 6.0°C  4. Were all samples received at a temperature of >0° C to 6.0°C  4. Were all samples received at a temperature of >0° C to 6.0°C  4. Were all samples received at a temperature of >0° C to 6.0°C  5. Sample(s) in proper container(s)?  6. Sufficient sample volume for indicated test(s)?  7. Are samples (except VOA and ONG) properly preserved?  8. Was preservative added to bottles?  9. Received at least 1 vial with headspace <1/4" for AQ VOA?  9. Received at least 1 vial with headspace <1/4" for AQ VOA?  10. Were any sample containers received broken?  11. Does paperwork match bottle labels?  (Note discrepancies on chain of custody)  12. Are matrices correctly identified on Chain of Custody?  13. Is it clear what analyses were requested?  14. Were all holding times able to be met?  (17. Onoity customer for authorization.)  5. Special Handling (if applicable)  15. Was client notified of all discrepancies with this order?  16. Additional remarks:  17. Cooler Information  Cooler No Temp *C Condition Seal Intact Seal No Seal Date Signed By	Log In						
5. Sample(s) in proper container(s)?  6. Sufficient sample volume for indicated test(s)?  7. Are samples (except VOA and ONG) properly preserved?  8. Was preservative added to bottles?  9. Received at least 1 vial with headspace <1/4" for AQ VOA?  9. Received at least 1 vial with headspace <1/4" for AQ VOA?  10. Were any sample containers received broken?  11. Does paperwork match bottle labels? (Note discrepancies on chain of custody)  12. Are matrices correctly identified on Chain of Custody?  13. Is it clear what analyses were requested?  14. Were all holding times able to be met? (If no, notify customer for authorization.)  Special Handling (if applicable)  15. Was client notified of all discrepancies with this order?  Person Notified:  By Whom:  Person Notified:  Date:  By Whom:  Regarding:  Client Instructions:  16. Additional remarks:  17. Cooler Information  Cooler No Temp °C Condition Seal Intact Seal No Seal Date Signed By		ol the samples?	Yes	; 🗹 N	lo 🗌	na 🗌	
5. Sample(s) in proper container(s)?  7. Are samples (except VOA and ONG) property preserved?  8. Was preservative added to bottles?  9. Received at least 1 vial with headspace <1/4" for AQ VOA?  10. Were any sample containers received broken?  11. Does paperwork match bottle labels?  (Note discrepancies on chain of custody)  12. Are matrices correctly identified on Chain of Custody?  13. Is it clear what analyses were requested?  14. Were all holding times able to be met?  (If no, notify customer for authorization.)  5. Peccial Handling (if applicable)  15. Was client notified of all discrepancies with this order?  Person Notified:  By Whom:  Regarding:  Client Instructions:  16. Additional remarks:  17. Cooler Information  Cooler No Temp °C Condition Seal Intact Seal No Seal Date Signed By				W440-1274			
6. Sufficient sample volume for indicated test(s)? 7. Are samples (except VOA and ONG) properly preserved? 8. Was preservative added to bottles? 9. Received at least 1 vial with headspace <1/4" for AQ VOA? 10. Were any sample containers received broken? 11. Does paperwork match bottle labels? (Note discrepancies on chain of custody) 12. Are matrices correctly identified on Chain of Custody? 13. Is it clear what analyses were requested? 14. Were all holding times able to be met? (If no, notify customer for authorization.)  Special Handling (if applicable) 15. Was client notified of all discrepancies with this order?  Person Notified:  By Whom:  Person Notified:  Date:  By Whom:  Client Instructions:  16. Additional remarks:  17. Cooler Information  Cooler No Temp °C Condition Seal Intact Seal No Seal Date Signed By	<ol> <li>Were all samples received a</li> </ol>	t a temperature of >0° C	to 6.0°C Yes	, 🔽 N	lo 📙	NA 🗌	
7. Are samples (except VOA and ONG) properly preserved?  8. Was preservative added to bottles?  9. Received at least 1 vial with headspace <1/4" for AQ VOA?  9. Received at least 1 vial with headspace <1/4" for AQ VOA?  10. Were any sample containers received broken?  11. Does paperwork match bottle labels?  (Note discrepancies on chain of custody)  12. Are matrices correctly identified on Chain of Custody?  13. Is it clear what analyses were requested?  14. Were all holding times able to be met?  (If no, notify customer for authorization.)  Special Handling (if applicable)  15. Was client notified of all discrepancies with this order?  Yes No No NA Person Notified:  By Whom:  Via:eMailPhoneFaxIn Person  Regarding:  Client Instructions:  16. Additional remarks:  17. Cooler Information  Cooler NoTemp °CConditionSeal IntactSeal NoSeal DateSigned By	5. Sample(s) in proper contain	er(s)?	Yes	; <b>✓</b> N	lo 🗌		
7. Are samples (except VOA and ONG) properly preserved?  8. Was preservative added to bottles?  9. Received at least 1 vial with headspace <1/4" for AQ VOA?  9. Received at least 1 vial with headspace <1/4" for AQ VOA?  10. Were any sample containers received broken?  11. Does papenwork match bottle labels?  (Note discrepancies on chain of custody)  2. Are matrices correctly identified on Chain of Custody?  3. Is it clear what analyses were requested?  4. Were all holding times able to be met?  (If no, notify customer for authorization.)  5. Peccial Handling (if applicable)  15. Was client notified:  By Whom:  Person Notified:  By Whom:  Via:  By Whom:  Via:  By Whom:  Via:  By Whom:  Client Instructions:  16. Additional remarks:  17. Cooler Information  Cooler No Temp °C Condition Seal Intact Seal No Seal Date Signed By							
8. Was preservative added to bottles?  9. Received at least 1 vial with headspace <1/4" for AQ VOA?  10. Were any sample containers received broken?  11. Does paperwork match bottle labels?  (Note discrepancies on chain of custody)  12. Are matrices correctly identified on Chain of Custody?  13. Is it clear what analyses were requested?  14. Were all holding times able to be met?  (If no, notify customer for authorization.)  Special Handling (if applicable)  15. Was client notified of all discrepancies with this order?  Person Notified:  By Whom:  Regarding:  Client Instructions:  16. Additional remarks:  17. Cooler Information  Cooler No Temp °C Condition Seal Intact Seal No Seal Date Signed By	•	• •		_			
9. Received at least 1 vial with headspace <1/4" for AQ VOA? Yes  No  Wes					• —	<b></b> □	
10. Were any sample containers received broken?	8. Was preservative added to b	oottles?	Yes	L) No	0 ▼1	NA LI	
# of preserved bottles checked for pH:  (Note discrepancies on chain of custody)  2. Are matrices correctly identified on Chain of Custody? Yes No Adjusted?  3. Is it clear what analyses were requested? Yes No Checked by:  4. Were all holding times able to be met? Yes No No Checked by:  (If no, notify customer for authorization.)  **Special Handling (if applicable)**  15. Was client notified of all discrepancies with this order? Yes No	9. Received at least 1 vial with	headspace <1/4" for AQ \	/OA? Yes	☐ No	o 🗆	NA 🗹	
11. Does paperwork match bottle labels?   Yes    No    bottles checked for pH:	0. Were any sample containers	s received broken?	Yes	, □ N	lo 🗹 [	# of presented	
(Note discrepancies on chain of custody)  12. Are matrices correctly identified on Chain of Custody?  13. Is it clear what analyses were requested?  14. Were all holding times able to be met? (If no, notify customer for authorization.)  Seecial Handling (if applicable)  15. Was client notified of all discrepancies with this order?  Person Notified:  By Whom:  Regarding:  Client Instructions:  16. Additional remarks:  17. Cooler Information  Cooler No Temp °C Condition Seal Intact Seal No Seal Date Signed By				Ta		bottles checked	
2. Are matrices correctly identified on Chain of Custody?  Yes No Adjusted?  Yes No Checked by: Mo Checked by:			Yes	<b>⊻</b> No	° ⊔	·	>12 unless noted)
4. Were all holding times able to be met?   Yes   No   Checked by:   3/2   2   2   3/2			Yes	<b>☑</b> No	• □ │	Adjusted?	
(If no, notify customer for authorization.)  Special Handling (if applicable)  15. Was client notified of all discrepancies with this order?  Person Notified:  By Whom:  Via:   eMail   Phone   Fax   In Person  Regarding:  Client Instructions:  16. Additional remarks:  17. Cooler Information  Cooler No   Temp °C   Condition   Seal Intact   Seal No   Seal Date   Signed By	3. Is it clear what analyses were	e requested?		_	• 🗆		عاديا د
Person Notified:  By Whom:  Client Instructions:  16. Additional remarks:  17. Cooler Information  Cooler No Temp °C Condition Seal Intact Seal No Seal Date Signed By	_		Yes	<b>✓</b> No	ا ا ه	Checked by:	3441312
Person Notified:  By Whom:  Regarding:  Client Instructions:  16. Additional remarks:  17. Cooler Information  Cooler No Temp °C Condition Seal Intact Seal No Seal Date Signed By		·					
Person Notified:  By Whom:  Regarding: Client Instructions:  16. Additional remarks:  17. Cooler Information Cooler No Temp °C Condition Seal Intact Seal No Seal Date Signed By							
By Whom: Via:eMailPhoneFaxIn Person  Regarding: Client Instructions:  16. Additional remarks:  17. Cooler Information Cooler No Temp °C Condition Seal Intact Seal No Seal Date Signed By	15. Was client notified of all disc	crepancies with this order	? Yes	. <u> </u>	lo 📙	NA 🗹	7
Regarding: Client Instructions:  16. Additional remarks:  17. Cooler Information Cooler No Temp °C Condition Seal Intact Seal No Seal Date Signed By							
Client Instructions:  16. Additional remarks:  17. Cooler Information  Cooler No Temp °C Condition Seal Intact Seal No Seal Date Signed By			Via: ☐ eM	tail 🗌 Phone [	Fax	☐ In Person	
16. Additional remarks:  17. Cooler Information  Cooler No Temp °C Condition Seal Intact Seal No Seal Date Signed By							
17. Cooler Information  Cooler No Temp °C Condition Seal Intact Seal No Seal Date Signed By	,						
Cooler No Temp °C Condition Seal Intact Seal No Seal Date Signed By	16. Additional remarks:						
	And the second s	*			3		
1 03 Cood Not Proport VOCI				)ate Signed	d By		
	1 0.3	Good Not Present	YOGI				

•
-
10
· C
10
43
• •
100
-
1
- N.
$\mathcal{O}$
00
233
(1)
9
0
5.4
-
-
00
00
٠.
0:
٠.
0:
0:
CD:
0:
CD:
y OCD:
y OCD:
.0CD:
by OCD:
1 by OCD:
d by OCD:
ed by OCD:
ed by OCD:
ved by OCD:
ived by OCD:
ived by OCD:
ived by OCD:
ceived by OCD:
ceived by OCD:
eceived by OCD:
eceived by OCD:
eceived by OCD:
eceived by OCD:
eceived by OCD:

ot-Custody Record	- arii-Aroana - Ilue:	HALL ENVIDONMENTAL
Client: FOG (GOUNCOS)	□ Standard	S
(Nertex)	Project Name:	allenvironmenta
Mailing Address:	Part Botter	4901 Hawkins NE - Albuquerque, NM 87109
١		Tel. 505-345-3975 Fax 505-345-4107
Phone #:	JE-00125-13	Analysis Request
email or Fax#:	). ِ	*O0
QA/QC Package:	Cherce Cites	S's SMS
☐ Standard ☐ Level 4 (Full Validation)	4	08l PC
☐ Az Compliance ☐ Other	Sampler: Ferrando (Reduígo Co On Ice: Des Days	(1.40.788 lo (2.40) (1.40) (1.40) (2.40) (2.40) (4.40)
	# of Coolers: \ \ \ \ \ \ \ \ \ \ \ \ \ \ \ \ \ \ \	(GK 110 110 110 110
	Cooler Temp(including cF): C.3-0=0.3 (°C)	estic Metho by 83 8 Me Br, 1 Br, 1
Date Time Matrix Sample Name	Container Preservative HEAL No.	3081 PH:80 3081 PH:80 3081 PH:80 3081 PH:80 3080 (308) 3080 (
1200 SULL WSD-12 0027	(0)/	
1000 Coil	31	
17-11-1258 1 50 01:51 1/10	18	
	D	
Time: Relinquished by:	Received by: Via: Date Time	Remarks: Chown O' You of Constant of Const
Relinquished by:	Received by: Ma: Date Time	
	7000/4/V 1/13/23	Separations
"Innecessary, samples submitted to half Environmental may be subco	ental may be subcontracted to other accredited laboratories. This serves as notice of this	possibility. Any sub-contracted data will be clearly notated on the analytical report.

Released to Imaging: 8/21/2023 7:13:24 AM



Hall Environmental Analysis Laboratory 4901 Hawkins NE Albuquerque, NM 87109 TEL: 505-345-3975 FAX: 505-345-4107 Website: www.hallenvironmental.com

August 07, 2023

Chance Dixon
Vertex Resources Services, Inc.
3101 Boyd Drive
Carlsbad, NM 88220
TEL: (505) 506-0040

FAX:

RE: Kleeman PB Battery OrderNo.: 2308195

#### Dear Chance Dixon:

Hall Environmental Analysis Laboratory received 2 sample(s) on 8/3/2023 for the analyses presented in the following report.

These were analyzed according to EPA procedures or equivalent. To access our accredited tests please go to www.hallenvironmental.com or the state specific web sites. In order to properly interpret your results, it is imperative that you review this report in its entirety. See the sample checklist and/or the Chain of Custody for information regarding the sample receipt temperature and preservation. Data qualifiers or a narrative will be provided if the sample analysis or analytical quality control parameters require a flag. When necessary, data qualifiers are provided on both the sample analysis report and the QC summary report, both sections should be reviewed. All samples are reported, as received, unless otherwise indicated. Lab measurement of analytes considered field parameters that require analysis within 15 minutes of sampling such as pH and residual chlorine are qualified as being analyzed outside of the recommended holding time.

Please don't hesitate to contact HEAL for any additional information or clarifications.

ADHS Cert #AZ0682 -- NMED-DWB Cert #NM9425 -- NMED-Micro Cert #NM0901

Sincerely,

Andy Freeman

Laboratory Manager

Indes

4901 Hawkins NE

Albuquerque, NM 87109

Date Reported: 8/7/2023

### Hall Environmental Analysis Laboratory, Inc.

CLIENT: Vertex Resources Services, Inc.

Client Sample ID: BS23-12 6ft

 Project:
 Kleeman PB Battery
 Collection Date: 8/1/2023 12:00:00 PM

 Lab ID:
 2308195-001
 Matrix: MEOH (SOIL)
 Received Date: 8/3/2023 7:20:00 AM

Analyses	Result	RL Qu	al Units	DF	Date Analyzed
EPA METHOD 8015M/D: DIESEL RANGE OF	RGANICS				Analyst: SB
Diesel Range Organics (DRO)	41	9.7	mg/Kg	1	8/4/2023 1:53:19 AM
Motor Oil Range Organics (MRO)	50	49	mg/Kg	1	8/4/2023 1:53:19 AM
Surr: DNOP	96.1	69-147	%Rec	1	8/4/2023 1:53:19 AM
EPA METHOD 8015D: GASOLINE RANGE					Analyst: <b>KMN</b>
Gasoline Range Organics (GRO)	ND	4.6	mg/Kg	1	8/4/2023 5:27:00 AM
Surr: BFB	94.3	15-244	%Rec	1	8/4/2023 5:27:00 AM
EPA METHOD 8021B: VOLATILES					Analyst: KMN
Benzene	ND	0.023	mg/Kg	1	8/4/2023 5:27:00 AM
Toluene	ND	0.046	mg/Kg	1	8/4/2023 5:27:00 AM
Ethylbenzene	ND	0.046	mg/Kg	1	8/4/2023 5:27:00 AM
Xylenes, Total	ND	0.092	mg/Kg	1	8/4/2023 5:27:00 AM
Surr: 4-Bromofluorobenzene	90.2	39.1-146	%Rec	1	8/4/2023 5:27:00 AM
EPA METHOD 300.0: ANIONS					Analyst: RBC
Chloride	700	60	mg/Kg	20	8/3/2023 5:40:23 PM

Refer to the QC Summary report and sample login checklist for flagged QC data and preservation information.

Qualifiers:

- Value exceeds Maximum Contaminant Level.
- D Sample Diluted Due to Matrix
- H Holding times for preparation or analysis exceeded
- ND Not Detected at the Reporting Limit
- PQL Practical Quanitative Limit
- S % Recovery outside of standard limits. If undiluted results may be estimated.
- B Analyte detected in the associated Method Blank
- E Above Quantitation Range/Estimated Value
- J Analyte detected below quantitation limits
- P Sample pH Not In Range
- RL Reporting Limit

Page 1 of 6

Date Reported: 8/7/2023

### Hall Environmental Analysis Laboratory, Inc.

**CLIENT:** Vertex Resources Services, Inc. Client Sample ID: BS23-13 6ft

**Project:** Kleeman PB Battery Collection Date: 8/1/2023 12:05:00 PM 2308195-002 Lab ID: Matrix: MEOH (SOIL) **Received Date:** 8/3/2023 7:20:00 AM

Analyses	Result	RL Qu	al Units	DF	Date Analyzed
EPA METHOD 8015M/D: DIESEL RANGE OR	GANICS				Analyst: SB
Diesel Range Organics (DRO)	41	9.7	mg/Kg	1	8/4/2023 2:18:03 AM
Motor Oil Range Organics (MRO)	55	48	mg/Kg	1	8/4/2023 2:18:03 AM
Surr: DNOP	96.4	69-147	%Rec	1	8/4/2023 2:18:03 AM
EPA METHOD 8015D: GASOLINE RANGE					Analyst: KMN
Gasoline Range Organics (GRO)	ND	5.1	mg/Kg	1	8/4/2023 5:49:00 AM
Surr: BFB	97.7	15-244	%Rec	1	8/4/2023 5:49:00 AM
EPA METHOD 8021B: VOLATILES					Analyst: KMN
Benzene	ND	0.025	mg/Kg	1	8/4/2023 5:49:00 AM
Toluene	ND	0.051	mg/Kg	1	8/4/2023 5:49:00 AM
Ethylbenzene	ND	0.051	mg/Kg	1	8/4/2023 5:49:00 AM
Xylenes, Total	ND	0.10	mg/Kg	1	8/4/2023 5:49:00 AM
Surr: 4-Bromofluorobenzene	94.5	39.1-146	%Rec	1	8/4/2023 5:49:00 AM
EPA METHOD 300.0: ANIONS					Analyst: RBC
Chloride	490	60	mg/Kg	20	8/3/2023 6:17:36 PM

Refer to the QC Summary report and sample login checklist for flagged QC data and preservation information.

Qualifiers:

- Value exceeds Maximum Contaminant Level.
- D Sample Diluted Due to Matrix
- Н Holding times for preparation or analysis exceeded
- ND Not Detected at the Reporting Limit
- Practical Quanitative Limit
- % Recovery outside of standard limits. If undiluted results may be estimated.
- Analyte detected in the associated Method Blank
- Above Quantitation Range/Estimated Value Ε
- J Analyte detected below quantitation limits
- Sample pH Not In Range
- RL Reporting Limit

Page 2 of 6

## Hall Environmental Analysis Laboratory, Inc.

WO#: 2308195

07-Aug-23

**Client:** Vertex Resources Services, Inc.

**Project:** Kleeman PB Battery

Sample ID: LCS-76659 SampType: LCS TestCode: EPA Method 300.0: Anions

Client ID: Batch ID: 76659 LCSS RunNo: 98737

Prep Date: 8/3/2023 Analysis Date: 8/3/2023 SeqNo: 3596542 Units: mg/Kg

Analyte PQL SPK value SPK Ref Val %REC LowLimit HighLimit %RPD **RPDLimit** Qual Result

Chloride 14 1.5 15.00 0 93.7 90 110

#### Qualifiers:

- Value exceeds Maximum Contaminant Level.
- D Sample Diluted Due to Matrix
- Н Holding times for preparation or analysis exceeded
- Not Detected at the Reporting Limit
- PQL Practical Quanitative Limit
- % Recovery outside of standard limits. If undiluted results may be estimated.
- Analyte detected in the associated Method Blank
- Above Quantitation Range/Estimated Value
- Analyte detected below quantitation limits
- Sample pH Not In Range
- RL Reporting Limit

Page 3 of 6

## Hall Environmental Analysis Laboratory, Inc.

Analysis Date: 8/4/2023

PQL

9.8

SPK value

49.07

4.907

Result

79

4.5

WO#: **2308195** 

07-Aug-23

Client: Vertex Resources Services, Inc.

**Project:** Kleeman PB Battery

Sample ID: <b>MB-76650</b>	Samp	Гуре: МЕ	BLK	TestCode: EPA Method 8015M/D: Diesel Range Organics										
Client ID: PBS	Batcl	h ID: <b>76</b> 6	650	F	RunNo: 98	8707								
Prep Date: 8/3/2023	Analysis [	Date: <b>8/</b> 3	3/2023	5	SeqNo: 3	595364	Units: mg/K	(g						
Analyte	Result	PQL	SPK value	SPK Ref Val	%REC	LowLimit	HighLimit	%RPD	RPDLimit	Qual				
Diesel Range Organics (DRO)	ND	10												
Motor Oil Range Organics (MRO)	ND	50												
Surr: DNOP	8.9		10.00		89.3	69								
Sample ID: LCS-76650	Samp1	Гуре: <b>LC</b>	s	TestCode: EPA Method 8015M/D: Diesel Range Organics										
Oliver ID 1 000				RunNo: <b>98707</b>										
Client ID: LCSS	Batcl	h ID: <b>76</b> 6	550	F	RunNo: <b>9</b> 8	8707								
Prep Date: 8/3/2023	Batcl Analysis [				RunNo: <b>98</b> SeqNo: <b>38</b>		Units: mg/K	(g						
							Units: mg/K	<b>(g</b> %RPD	RPDLimit	Qual				
Prep Date: 8/3/2023	Analysis [	Date: <b>8/</b> 3	3/2023	5	SeqNo: 3	595365	•	•	RPDLimit	Qual				
Prep Date: 8/3/2023 Analyte	Analysis [ Result	PQL	3/2023 SPK value	SPK Ref Val	SeqNo: 3!	595365 LowLimit	HighLimit	•	RPDLimit	Qual				
Prep Date: 8/3/2023 Analyte Diesel Range Organics (DRO)	Analysis I Result 44 4.5	PQL	SPK value 50.00 5.000	SPK Ref Val	%REC 88.7 89.1	595365 LowLimit 61.9 69	HighLimit	%RPD		Qual				

Sample ID: 2308195-002AMSD	SampT	ype: MS	D	TestCode: EPA Method 8015M/D: Diesel Range Organics										
Client ID: BS23-13 6ft	Batch	ID: <b>766</b>	550	F	RunNo: <b>98707</b>									
Prep Date: 8/3/2023	Analysis D	ate: 8/4	4/2023	5	SeqNo: 35	95657	Units: mg/Kg							
Analyte	Result	PQL	SPK value	SPK Ref Val	%REC	LowLimit	HighLimit	%RPD	RPDLimit	Qual				
Diesel Range Organics (DRO)	97	97 9.6 48.12			41.18 116 5			20.0	29.2					
Surr: DNOP	4.6		4.812		94.9	69	147	0	0					

SPK Ref Val

41.18

SeqNo: 3595656

LowLimit

54.2

69

%REC

77.9

91.2

Units: mg/Kg

135

147

%RPD

**RPDLimit** 

Qual

HighLimit

#### Qualifiers:

Prep Date:

Surr: DNOP

Analyte

8/3/2023

Diesel Range Organics (DRO)

- Value exceeds Maximum Contaminant Level.
- D Sample Diluted Due to Matrix
- H Holding times for preparation or analysis exceeded
- ND Not Detected at the Reporting Limit
- PQL Practical Quanitative Limit
- S % Recovery outside of standard limits. If undiluted results may be estimated.
- B Analyte detected in the associated Method Blank
- E Above Quantitation Range/Estimated Value
- J Analyte detected below quantitation limits
- P Sample pH Not In Range
- RL Reporting Limit

Page 4 of 6

## Hall Environmental Analysis Laboratory, Inc.

WO#: 2308195 07-Aug-23

**Client:** Vertex Resources Services, Inc.

Project: Kleeman	n PB Battery										
Sample ID: 100ug gro lcs	SampType: LCS	<u></u>	Tes	tCode: <b>EF</b>	PA Method	8015D: Gaso	line Range	)			
Client ID: LCSS	Batch ID: R98	8690	F	RunNo: <b>98</b>	3690						
Prep Date:	Analysis Date: 8/3	3/2023	\$	SeqNo: 35	594928	Units: mg/K	(g				
Analyte	Result PQL	SPK value	SPK Ref Val	%REC	LowLimit	HighLimit	%RPD	RPDLimit	Qual		
Gasoline Range Organics (GRO)	22 5.0	25.00	0	87.4	70	130					
Surr: BFB	2200	1000		215	15	244					
Sample ID: mb	SampType: MB	LK	TestCode: EPA Method 8015D: Gasoline Range								
Client ID: PBS	Batch ID: R98	3690	F	RunNo: <b>98</b>	3690						
Prep Date:	Analysis Date: 8/3	3/2023	\$	SeqNo: 35	594929	Units: mg/K	(g				
Analyte	Result PQL	SPK value	SPK Ref Val	%REC	LowLimit	HighLimit	%RPD	RPDLimit	Qual		
Gasoline Range Organics (GRO)	ND 5.0										
Surr: BFB	1000	1000		105	15	244					
Sample ID: 2.5ug gro Ics	SampType: LCS	3	TestCode: EPA Method 8015D: Gasoline Range								
Client ID: LCSS	Batch ID: R98	3690	F	RunNo: <b>98</b>	3690						
Prep Date:	Analysis Date: 8/3	3/2023	9	SeqNo: 35	596291	Units: mg/K	(g				
Analyte	Result PQL	SPK value	SPK Ref Val	%REC	LowLimit	HighLimit	%RPD	RPDLimit	Qual		
Gasoline Range Organics (GRO)	21 5.0	25.00	0	83.6	70	130					
Surr: BFB	2100	1000		207	15	244					
Sample ID: mb	SampType: MB	LK	Tes	tCode: <b>EF</b>	PA Method	8015D: Gaso	line Range	•			
Client ID: PBS	Batch ID: R98	8690	F	RunNo: <b>98</b>	3690						
Prep Date:	Analysis Date: 8/3	3/2023	5	SeqNo: 35	596292	Units: mg/K	(g				
Analyte	Result PQL	SPK value	SPK Ref Val	%REC	LowLimit	HighLimit	%RPD	RPDLimit	Qual		
Gasoline Range Organics (GRO)	ND 5.0										
C DED	050	4000		05.0	,-	044					

#### Qualifiers:

Surr: BFB

- Value exceeds Maximum Contaminant Level.
- D Sample Diluted Due to Matrix
- Н Holding times for preparation or analysis exceeded
- Not Detected at the Reporting Limit
- PQL Practical Quanitative Limit
- % Recovery outside of standard limits. If undiluted results may be estimated.

950

1000

Analyte detected in the associated Method Blank

95.0

244

- Above Quantitation Range/Estimated Value
- Analyte detected below quantitation limits
- Sample pH Not In Range
- Reporting Limit

Page 5 of 6

## Hall Environmental Analysis Laboratory, Inc.

WO#: **2308195** 

07-Aug-23

**Client:** Vertex Resources Services, Inc.

**Project:** Kleeman PB Battery

Sample ID: 100ng btex lcs	Samp <sup>-</sup>	Гуре: <b>LC</b>	S	TestCode: EPA Method 8021B: Volatiles											
Client ID: LCSS	Batc	h ID: <b>R9</b>	8690	F	RunNo: 98	3690									
Prep Date:	Analysis [	Date: <b>8/</b> 3	3/2023	5	SeqNo: 3	594931	Units: mg/Kg								
Analyte	Result	PQL	SPK value	SPK Ref Val	%REC	LowLimit	t HighLimit %RPD		RPDLimit	Qual					
Benzene	0.95	0.025	1.000	0	94.8	70	130								
Toluene	0.96	0.050	1.000	0	96.2	70	130								
Ethylbenzene	0.97	0.050	1.000	0	96.7	70	130								
Xylenes, Total	2.9	0.10	3.000	0	96.5	70	130								
Surr: 4-Bromofluorobenzene	0.97		1.000		96.7	39.1	146								

Sample ID: mb	Samp <sup>-</sup>	Гуре: МЕ	BLK	TestCode: EPA Method 8021B: Volatiles											
Client ID: PBS	Batc	h ID: <b>R9</b>	8690	F	RunNo: 98	3690									
Prep Date:	Analysis Date: 8/3/2023					594932	Units: mg/K	Jnits: mg/Kg							
Analyte	Result PQL SPK value			SPK Ref Val	%REC	LowLimit	HighLimit	%RPD	RPDLimit	Qual					
Benzene	ND	0.025													
Toluene	ND	0.050													
Ethylbenzene	ND	0.050													
Xylenes, Total	ND	0.10													
Surr: 4-Bromofluorobenzene	0.95		1.000		95.2	39.1	146								

Sample ID: 100ng btex lcs	Samp <sup>-</sup>	Type: <b>LC</b>	S	Tes	tCode: Ef							
Client ID: LCSS	Batc	h ID: <b>R9</b>	8690	F	RunNo: 98	3690						
Prep Date:	Analysis [	Date: <b>8/</b> 3	3/2023	;	SeqNo: 3	596324	Units: mg/Kg					
Analyte	Result	PQL	SPK value	SPK Ref Val	%REC	LowLimit	HighLimit	%RPD	RPDLimit	Qual		
Benzene	0.94	0.025	1.000	0	94.3	70	130					
Toluene	0.96	0.050	1.000	0	96.3	70	130					
Ethylbenzene	0.97	0.050	1.000	0	97.2	70	130					
Xylenes, Total	2.9 0.10 3.000			0	97.2	70	130					
Surr: 4-Bromofluorobenzene	0.95	0.95 1.000			95.4	39.1	146					

Sample ID: mb	Samp	Гуре: МЕ	BLK	TestCode: EPA Method 8021B: Volatiles									
Client ID: PBS	Batcl	h ID: <b>R9</b>	8690	F	RunNo: 98	3690							
Prep Date:	Analysis [	Date: 8/3	3/2023	5	SeqNo: 3	596325	Units: mg/K						
Analyte	Result	PQL	SPK value	SPK Ref Val	%REC	LowLimit	%RPD	RPDLimit	Qual				
Benzene	ND	0.025											
Toluene	ND	0.050											
Ethylbenzene	ND	0.050											
Xylenes, Total	ND	0.10											
Surr: 4-Bromofluorobenzene	0.95		1.000		95.2	39.1	146						

#### Qualifiers:

- Value exceeds Maximum Contaminant Level.
- D Sample Diluted Due to Matrix
- H Holding times for preparation or analysis exceeded
- ND Not Detected at the Reporting Limit
- PQL Practical Quanitative Limit
- B Analyte detected in the associated Method Blank
- E Above Quantitation Range/Estimated Value
- J Analyte detected below quantitation limits
- P Sample pH Not In Range
- RL Reporting Limit

Page 6 of 6

Hall Environmental Analysis Laboratory 4901 Hawkins NE Albuquerque, NM 87109

TEL: 505-345-3975 FAX: 505-345-4107 Website: www.hallenvironmental.com

# Sample Log-In Check List

Released to Imaging: 8/21/2023 7:13:24 AM

Client Name: Vertex Resources Services, Inc.	Work Order Number	2308195		RcptNo: 1
Received By: Tracy Casarrubias	8/3/2023 7:20:00 AM			
Completed By: Tracy Casarrubias	8/3/2023 8:27:05 AM			
Reviewed By: - 13/23	3			
Chain of Custody				
1. Is Chain of Custody complete?		Yes 🗌	No 🗹	Not Present
2. How was the sample delivered?		Courier		
Log In				
3. Was an attempt made to cool the sa	amples?	Yes 🗸	No 🗌	NA 🗌
4. Were all samples received at a temp	perature of >0° C to 6.0°C	Yes 🗸	No 🗌	na 🗆
5. Sample(s) in proper container(s)?		Yes 🗹	No 🗌	
6. Sufficient sample volume for indicate	ed test(s)?	Yes 🗹	No 🗌	
7. Are samples (except VOA and ONG	i) properly preserved?	Yes 🗹	No 🗌	
8. Was preservative added to bottles?		Yes 🗌	No 🗹	NA 🗌
9. Received at least 1 vial with headsp	ace <1/4" for AQ VOA?	Yes 🗌	No 🗌	NA 🗹
10. Were any sample containers receiv	ed broken?	Yes	No 🗹	# of preserved bottles checked
11. Does paperwork match bottle labels (Note discrepancies on chain of cus		Yes 🗹	No 🗌	for pH: (<2 or >12 unless noted)
12. Are matrices correctly identified on 0		Yes 🗹	No 🗌	Adjusted?
13. Is it clear what analyses were reque	sted?	Yes 🗸	No 🗌	61M 00 103/
14. Were all holding times able to be mediate (If no, notify customer for authorization)		Yes 🗹	No 🗌	Checked by
Special Handling (if applicable	<u>)</u>			
15. Was client notified of all discrepand	cies with this order?	Yes 🗌	No 🗌	NA 🗹
Person Notified:	Date:			
By Whom:	Via:	eMail F	Phone 🗌 Fax	☐ In Person
Regarding:	THE PROPERTY OF THE PERSON OF			description of the second of t
Client Instructions: Mailing a	address.phone number and Emai	I/Fax are missin	ng on COC - TM	IC 8/3/23
16. Additional remarks:				
17. Cooler Information  Cooler No Temp °C Condit  1 10.1 Good	tion Seal Intact Seal No Yes Yogi	Seal Date	Signed By	

•
P-4
10
10
- 1.
10
-
4
C
- 1
00
(13)
0
7.4
~
5.7
2.7
~~
9
• •
7.7
$\sim$
_
Ö
0
-
-
by
lby (
d by
ed by
ed by
ved by
ed by
ived by
ived by
ived by
eceived by
eceived by
ived by
Received by
Received by

INTERVIDORMENTAL		ä	4901 Hawkins NE - Albuquerque, NM 87109	Tel. 505-345-3975 Fax 505-345-4107	ysis Requ	†OS	5 bcB <sub>i</sub> 2	(1.40) (1.40) 728 10 200 (A(	ides stals (O <sub>3</sub>	estice letho y 83 8 Me 31, 18 AOV	8081 PA PAHs H RCRA 1 (3) F, H 8250 (7)	>							CC: Chance Dixon & Fanando Godrigues	77	19/3/13 7:20 DINCT BIH to to to this possibility. Any sub-contracted data will be clearly notated on the analytical report.	
			4				S08) <i>e</i> '8 RM \ O <i>F</i>				X3T8 08:H9T	>	>						Remar	2	Villeson:	
Turn-Around Time: AU-	Rus Rus	Project Name:			12E-00/13-15	Project Manager:	Chance Dixon	Sampler: & Covoldo Colvigue C	olers:	Cooler Temp(including cF): 4.4 + 0.2 - 10.1 (°C)	Container Preservative HEAL No.	160	402 Jay 106 002						Received by: Via: Date Time	Via: kount Date T		
Chain-of-Custody Record		(EOG)	Mailing Address: On Cille		Phone #:	email or Fax#:	QA/QC Package: ☐ Standard ☐ Level 4 (Full Validation)	☐ Az Compliance			Time Matrix Sample Name	M:00 50' 1 8<73-17 664	1, 12:05 50:1 8572-13 65+						Date: Time: Relinquished by:	,	91/13 (910   Olluman )	If necessary, samples submitted to mail Environmental unay personal



Hall Environmental Analysis Laboratory 4901 Hawkins NE Albuquerque, NM 87109 TEL: 505-345-3975 FAX: 505-345-4107 Website: www.hallenvironmental.com

August 14, 2023

Chance Dixon Vertex Resources Services, Inc. 3101 Boyd Drive Carlsbad, NM 88220

TEL: (505) 506-0040

FAX:

RE: Kleenman PB Battery OrderNo.: 2308378

#### Dear Chance Dixon:

Hall Environmental Analysis Laboratory received 4 sample(s) on 8/8/2023 for the analyses presented in the following report.

These were analyzed according to EPA procedures or equivalent. To access our accredited tests please go to www.hallenvironmental.com or the state specific web sites. In order to properly interpret your results, it is imperative that you review this report in its entirety. See the sample checklist and/or the Chain of Custody for information regarding the sample receipt temperature and preservation. Data qualifiers or a narrative will be provided if the sample analysis or analytical quality control parameters require a flag. When necessary, data qualifiers are provided on both the sample analysis report and the QC summary report, both sections should be reviewed. All samples are reported, as received, unless otherwise indicated. Lab measurement of analytes considered field parameters that require analysis within 15 minutes of sampling such as pH and residual chlorine are qualified as being analyzed outside of the recommended holding time.

Please don't hesitate to contact HEAL for any additional information or clarifications.

ADHS Cert #AZ0682 -- NMED-DWB Cert #NM9425 -- NMED-Micro Cert #NM0901

Sincerely,

Andy Freeman

Laboratory Manager

Indes

4901 Hawkins NE

Albuquerque, NM 87109

Date Reported: 8/14/2023

### Hall Environmental Analysis Laboratory, Inc.

CLIENT: Vertex Resources Services, Inc.

Client Sample ID: WS23-01 0-4ft

 Project:
 Kleenman PB Battery
 Collection Date: 8/4/2023 12:00:00 PM

 Lab ID:
 2308378-001
 Matrix: MEOH (SOIL)
 Received Date: 8/8/2023 7:20:00 AM

Analyses	Result	RL Qu	al Units	DF	Date Analyzed
EPA METHOD 8015M/D: DIESEL RANGE ORG	ANICS				Analyst: <b>DGH</b>
Diesel Range Organics (DRO)	12	9.6	mg/Kg	1	8/8/2023 12:46:39 PM
Motor Oil Range Organics (MRO)	ND	48	mg/Kg	1	8/8/2023 12:46:39 PM
Surr: DNOP	98.8	69-147	%Rec	1	8/8/2023 12:46:39 PM
EPA METHOD 8015D: GASOLINE RANGE					Analyst: KMN
Gasoline Range Organics (GRO)	ND	5.0	mg/Kg	1	8/8/2023 11:03:00 AM
Surr: BFB	101	15-244	%Rec	1	8/8/2023 11:03:00 AM
EPA METHOD 8021B: VOLATILES					Analyst: KMN
Benzene	ND	0.025	mg/Kg	1	8/8/2023 11:03:00 AM
Toluene	ND	0.050	mg/Kg	1	8/8/2023 11:03:00 AM
Ethylbenzene	ND	0.050	mg/Kg	1	8/8/2023 11:03:00 AM
Xylenes, Total	ND	0.10	mg/Kg	1	8/8/2023 11:03:00 AM
Surr: 4-Bromofluorobenzene	93.1	39.1-146	%Rec	1	8/8/2023 11:03:00 AM
EPA METHOD 300.0: ANIONS					Analyst: <b>JMT</b>
Chloride	150	60	mg/Kg	20	8/8/2023 6:19:14 PM

Refer to the QC Summary report and sample login checklist for flagged QC data and preservation information.

Qualifiers:

- Value exceeds Maximum Contaminant Level.
- D Sample Diluted Due to Matrix
- H Holding times for preparation or analysis exceeded
- ND Not Detected at the Reporting Limit
- PQL Practical Quanitative Limit
- S % Recovery outside of standard limits. If undiluted results may be estimated.
- B Analyte detected in the associated Method Blank
- E Above Quantitation Range/Estimated Value
- J Analyte detected below quantitation limits
- P Sample pH Not In Range
- RL Reporting Limit

Page 1 of 9

Date Reported: 8/14/2023

#### Hall Environmental Analysis Laboratory, Inc.

CLIENT: Vertex Resources Services, Inc.

Client Sample ID: WS23-01 4-6ft

 Project:
 Kleenman PB Battery
 Collection Date: 8/4/2023 12:05:00 PM

 Lab ID:
 2308378-002
 Matrix: MEOH (SOIL)
 Received Date: 8/8/2023 7:20:00 AM

Result **RL Qual Units** DF **Date Analyzed Analyses EPA METHOD 8015M/D: DIESEL RANGE ORGANICS** Analyst: **DGH** Diesel Range Organics (DRO) ND 9.9 mg/Kg 1 8/8/2023 1:06:53 PM Motor Oil Range Organics (MRO) ND 50 mg/Kg 1 8/8/2023 1:06:53 PM Surr: DNOP 100 69-147 %Rec 1 8/8/2023 1:06:53 PM **EPA METHOD 8015D: GASOLINE RANGE** Analyst: KMN Gasoline Range Organics (GRO) ND 8/8/2023 11:25:00 AM 5.0 mg/Kg 1 Surr: BFB 98.0 15-244 %Rec 1 8/8/2023 11:25:00 AM **EPA METHOD 8021B: VOLATILES** Analyst: KMN Benzene ND 8/8/2023 11:25:00 AM 0.025 mg/Kg 1 Toluene ND 0.050 mg/Kg 1 8/8/2023 11:25:00 AM Ethylbenzene ND 0.050 mg/Kg 1 8/8/2023 11:25:00 AM Xylenes, Total ND mg/Kg 8/8/2023 11:25:00 AM 0.10 1 Surr: 4-Bromofluorobenzene 94.4 39.1-146 %Rec 1 8/8/2023 11:25:00 AM **EPA METHOD 300.0: ANIONS** Analyst: JMT Chloride mg/Kg 8/8/2023 6:31:34 PM 750 60 20

Refer to the QC Summary report and sample login checklist for flagged QC data and preservation information.

Qualifiers:

Value exceeds Maximum Contaminant Level.

D Sample Diluted Due to Matrix

H Holding times for preparation or analysis exceeded

ND Not Detected at the Reporting Limit

PQL Practical Quanitative Limit

S % Recovery outside of standard limits. If undiluted results may be estimated.

B Analyte detected in the associated Method Blank

E Above Quantitation Range/Estimated Value

J Analyte detected below quantitation limits

P Sample pH Not In Range

RL Reporting Limit

Page 2 of 9

Date Reported: 8/14/2023

### Hall Environmental Analysis Laboratory, Inc.

CLIENT: Vertex Resources Services, Inc.

Client Sample ID: BS23-14 6ft

 Project:
 Kleenman PB Battery
 Collection Date: 8/4/2023 12:10:00 PM

 Lab ID:
 2308378-003
 Matrix: MEOH (SOIL)
 Received Date: 8/8/2023 7:20:00 AM

Analyses	Result	RL Qu	al Units	DF	Date Analyzed
EPA METHOD 8015M/D: DIESEL RANGE OR	GANICS				Analyst: <b>DGH</b>
Diesel Range Organics (DRO)	ND	10	mg/Kg	1	8/8/2023 1:26:27 PM
Motor Oil Range Organics (MRO)	ND	50	mg/Kg	1	8/8/2023 1:26:27 PM
Surr: DNOP	102	69-147	%Rec	1	8/8/2023 1:26:27 PM
EPA METHOD 8015D: GASOLINE RANGE					Analyst: KMN
Gasoline Range Organics (GRO)	ND	5.0	mg/Kg	1	8/8/2023 11:47:00 AM
Surr: BFB	101	15-244	%Rec	1	8/8/2023 11:47:00 AM
EPA METHOD 8021B: VOLATILES					Analyst: KMN
Benzene	ND	0.025	mg/Kg	1	8/8/2023 11:47:00 AM
Toluene	ND	0.050	mg/Kg	1	8/8/2023 11:47:00 AM
Ethylbenzene	ND	0.050	mg/Kg	1	8/8/2023 11:47:00 AM
Xylenes, Total	ND	0.10	mg/Kg	1	8/8/2023 11:47:00 AM
Surr: 4-Bromofluorobenzene	94.6	39.1-146	%Rec	1	8/8/2023 11:47:00 AM
EPA METHOD 300.0: ANIONS					Analyst: <b>JMT</b>
Chloride	200	60	mg/Kg	20	8/8/2023 6:43:54 PM

Refer to the QC Summary report and sample login checklist for flagged QC data and preservation information.

Qualifiers:

- Value exceeds Maximum Contaminant Level.
- D Sample Diluted Due to Matrix
- H Holding times for preparation or analysis exceeded
- ND Not Detected at the Reporting Limit
- PQL Practical Quanitative Limit
- S % Recovery outside of standard limits. If undiluted results may be estimated.
- B Analyte detected in the associated Method Blank
- E Above Quantitation Range/Estimated Value
- J Analyte detected below quantitation limits
- P Sample pH Not In Range
- RL Reporting Limit

porting Limit Page 3 of 9

Date Reported: 8/14/2023

### Hall Environmental Analysis Laboratory, Inc.

CLIENT: Vertex Resources Services, Inc.

Client Sample ID: WS23-10 4-6ft

 Project:
 Kleenman PB Battery
 Collection Date: 8/4/2023 12:15:00 PM

 Lab ID:
 2308378-004
 Matrix: MEOH (SOIL)
 Received Date: 8/8/2023 7:20:00 AM

Analyses	Result	RL Qu	al Units	DF	Date Analyzed
EPA METHOD 8015M/D: DIESEL RANGE OR	GANICS				Analyst: <b>DGH</b>
Diesel Range Organics (DRO)	22	9.4	mg/Kg	1	8/8/2023 1:45:16 PM
Motor Oil Range Organics (MRO)	ND	47	mg/Kg	1	8/8/2023 1:45:16 PM
Surr: DNOP	104	69-147	%Rec	1	8/8/2023 1:45:16 PM
EPA METHOD 8015D: GASOLINE RANGE					Analyst: <b>KMN</b>
Gasoline Range Organics (GRO)	ND	5.0	mg/Kg	1	8/8/2023 12:09:00 PM
Surr: BFB	104	15-244	%Rec	1	8/8/2023 12:09:00 PM
EPA METHOD 8021B: VOLATILES					Analyst: <b>KMN</b>
Benzene	ND	0.025	mg/Kg	1	8/8/2023 12:09:00 PM
Toluene	ND	0.050	mg/Kg	1	8/8/2023 12:09:00 PM
Ethylbenzene	ND	0.050	mg/Kg	1	8/8/2023 12:09:00 PM
Xylenes, Total	ND	0.10	mg/Kg	1	8/8/2023 12:09:00 PM
Surr: 4-Bromofluorobenzene	95.7	39.1-146	%Rec	1	8/8/2023 12:09:00 PM
EPA METHOD 300.0: ANIONS					Analyst: <b>JMT</b>
Chloride	770	60	mg/Kg	20	8/8/2023 6:56:14 PM

Refer to the QC Summary report and sample login checklist for flagged QC data and preservation information.

Qualifiers:

- Value exceeds Maximum Contaminant Level.
- D Sample Diluted Due to Matrix
- H Holding times for preparation or analysis exceeded
- ND Not Detected at the Reporting Limit
- PQL Practical Quanitative Limit
- S % Recovery outside of standard limits. If undiluted results may be estimated.
- B Analyte detected in the associated Method Blank
- E Above Quantitation Range/Estimated Value
- J Analyte detected below quantitation limits
- P Sample pH Not In Range
- RL Reporting Limit

orting Limit Page 4 of 9

## Hall Environmental Analysis Laboratory, Inc.

WO#: 2308378

14-Aug-23

**Client:** Vertex Resources Services, Inc.

**Project:** Kleenman PB Battery

Sample ID: MB-76733 SampType: mblk TestCode: EPA Method 300.0: Anions

PBS Client ID: Batch ID: 76733 RunNo: 98815

Prep Date: 8/8/2023 Analysis Date: 8/8/2023 SeqNo: 3600091 Units: mg/Kg

Analyte PQL SPK value SPK Ref Val %REC HighLimit %RPD **RPDLimit** Qual Result LowLimit

Chloride ND 1.5

Sample ID: LCS-76733 SampType: Ics TestCode: EPA Method 300.0: Anions

Client ID: LCSS Batch ID: 76733 RunNo: 98815

Prep Date: 8/8/2023 Analysis Date: 8/8/2023 SeqNo: 3600092 Units: mg/Kg

SPK value SPK Ref Val %REC %RPD **RPDLimit** Analyte LowLimit HighLimit Qual

Chloride 15.00 94.3 110

#### Qualifiers:

- Value exceeds Maximum Contaminant Level.
- D Sample Diluted Due to Matrix
- Н Holding times for preparation or analysis exceeded
- Not Detected at the Reporting Limit
- PQL Practical Quanitative Limit
- % Recovery outside of standard limits. If undiluted results may be estimated.
- Analyte detected in the associated Method Blank
- Above Quantitation Range/Estimated Value
- Analyte detected below quantitation limits
- Sample pH Not In Range
- RL Reporting Limit

Page 5 of 9

## Hall Environmental Analysis Laboratory, Inc.

WO#: **2308378** *14-Aug-23* 

**Client:** Vertex Resources Services, Inc.

**Project:** Kleenman PB Battery

Runk	Sample ID: <b>MB-76724</b>	SampTy	/pe: <b>ME</b>	BLK	Tes	tCode: El	PA Method	8015M/D: Die	esel Range	Organics		
Analyte	Client ID: PBS	Batch	ID: <b>76</b>	724	F	RunNo: 9	8804					
Diesel Range Organics (DRO)   ND   10   ND   50   ND   ND   50   ND   ND   ND   ND   ND   ND   ND   N	Prep Date: 8/8/2023	Analysis Da	ate: <b>8/</b>	8/2023	5	SeqNo: 3	599568	Units: mg/k	(g			
Motor Oil Range Organics (MRO) Surr. DNOP         ND 9.5         50         10.00         94.8         69         147           Sample ID: LCS-76724         Sample ID: 76724         Sample ID: 76724         Rate ID: 76724         Rate ID: 76724         RunNo: 98804           Prep Date: 8/8/2023         Analysis Date: 8/8/2023         SPK value SPK value SPK Ref Val SPK Value SPK	Analyte	Result	PQL	SPK value	SPK Ref Val	%REC	LowLimit	HighLimit	%RPD	RPDLimit	Qual	
Surr: DNOP         9.5         10.00         94.8         69         147           Sample ID: LCS-76724         SampType: LCS         TestCode: EPA Method 8015M/D: Diesel Range Organics           Client ID: LCSS         Batch ID: 76724         RunNo: 98804           Prep Date: 8/8/2023         Analysis Date: 8/8/2023         SPK Ref Val WREC LowLimit HighLimit MRPL WRED III MITS: mg/Kg           Analyte         Result PQL SPK value SPK Ref Val WREC LowLimit New Republication (PR)         LowLimit New Republication (PR)         S Sample ID: 2308378-004AMS         Sample ID: 76724         RunNo: 98804         Free Date: 8/8/2023         Analysis Date: 8/8/2023         SPK Ref Val WREC LowLimit HighLimit MREC         WREC INVERTIGATION (PR)         Repult PQL SPK Value SPK Ref Val WREC LowLimit HighLimit MREC         WRPD RPDLimit Qual Diesel Range Organics (DRO)         S SPK Ref Val WREC LowLimit HighLimit MREC         WRPD RPDLimit Qual Diesel Range Organics (DRO)         S SPK Ref Val WREC LowLimit HighLimit MREC         PREP IMS SPREE IN REPUBLICATION (PR)         S SPREE IN REPUBLICATION (PR)         S Republication (PR)         MREC LowLimit HighLimit MREC         NE PDL Imit MREC <th colspan<="" td=""><td>Diesel Range Organics (DRO)</td><td>ND</td><td>10</td><td></td><td></td><td></td><td></td><td></td><td></td><td></td><td></td></th>	<td>Diesel Range Organics (DRO)</td> <td>ND</td> <td>10</td> <td></td> <td></td> <td></td> <td></td> <td></td> <td></td> <td></td> <td></td>	Diesel Range Organics (DRO)	ND	10								
Sample ID: LCS-76724         SampType: LCS         TestCode: EPA Method 8015M/D: Diesel Range Organics           Client ID: LCSS         Batch ID: 76724         RunNo: 98804           Prep Date:         8/8/2023         Analysis Date:         8/8/2023         SeqNo: 3599569         Units: mg/Kg           Analyte         Result PQL         SPK value SPK value         SPK Ref Value SPK Ref Value         WREC SPK Method SPM (Figure 100)         130 SPM (Figure 100)         MRPD RPDLimit SPM (Figure 100)         Qualum (Figure 100)           Sum: DNOP Sum: DNO	Motor Oil Range Organics (MRO)	ND	50									
Client ID:   LCSS   Batch   ID:   76724   RunNo:   98804     Prep Date:   8/8/2023   Analysis Date:   8/8/2023   SeqNo:   3599569   Units:   mg/Kg     Analyte   Result   PQL   SPK value   SPK Ref Val   WREC   LowLimit   HighLimit   WRPD   RPDLimit   Qual     Diesel Range Organics (DRO)   67   10   50.00   0   134   61.9   130       Surr: DNOP   4.8   5.000   95.6   69   147       Sample ID:   2308378-004AMS   SampTye:   MS   TestCode:   EPA   Method   S015M/D:   Diesel   Range   Organics     Client ID:   WS23-10 4-6ft   Batch   ID:   76724   RunNo:   98804     Prep Date:   8/8/2023   Analysis Date:   8/8/2023   SeqNo:   S99574   Units:   mg/Kg     Analyte   Result   PQL   SPK value   SPK Ref Val   WREC   LowLimit   HighLimit   WRPD   RPDLimit   Qual     Diesel Range Organics (DRO)   52   9.7   48.54   22.13   62.0   54.2   135     Surr: DNOP   4.8   4.854   4.854   22.13   62.0   54.2   135     Surr: DNOP   4.8   8   4.854   22.13   62.0   54.2   135     Surr: DNOP   4.8   8   4.854   22.13   62.0   54.2   135     Surr: DNOP   4.8   8   4.854   22.13   62.0   54.2   135     Surr: DNOP   4.8   8   4.854   22.13   62.0   54.2   135     Surr: DNOP   4.8   8   4.854   22.13   62.0   54.2   135     Surr: DNOP   4.8   8   4.854   22.13   62.0   54.2   135     Surr: DNOP   4.8   8   4.854   22.13   62.0   54.2   135     Surr: DNOP   4.8   8   4.854   22.13   62.0   54.2   135     Surr: DNOP   4.8   8   4.854   22.13   62.0   54.2   135     Surr: DNOP   4.8   8   4.854   22.13   62.0   54.2   135     Surr: DNOP   4.8   8   4.854   22.13   62.0   54.2   135     Surr: DNOP   4.8   8   4.854   22.13   62.0   54.2   135     Surr: DNOP   4.8   4.854   22.13   62.0   54.2   135     Surr: DNOP   4.8   4.854   4.854   4.854   4.854   4.854   4.854   4.854   4.854   4.854     Surr: DNOP   4.8   4.854   4.8	Surr: DNOP	9.5		10.00		94.8	69	147				
Prep Date:         8/8/2023         Analysis Date:         8/8/2023         SeqNo:         3599569         Units:         mg/Kg           Analyte         Result         PQL         SPK value         SPK Ref Val         %REC         LowLimit         HighLimit         %RPD         RPDLimit         Qual           Diesel Range Organics (DRO)         67         10         50.00         0         134         61.9         130         S         S           Sample ID:         2308378-004AMS         SampType:         MS         TestCode:         EPA Method         8015M/D:         Diesel Range Organics           Client ID:         WS23-10 4-6ft         Batch ID:         76724         RunNo:         98804         Units:         mg/Kg           Analyte         Result         PQL         SPK value         SPK Ref Val         %REC         LowLimit         HighLimit         %RPD         RPDLimit         Qual           Diesel Range Organics (DRO)         52         9.7         48.54         22.13         62.0         54.2         135         147         148         14.85         4.854         99.1         69         147         147         148         14.854         14.854         14.854         14.854         14.854	Sample ID: LCS-76724	SampTy	/pe: <b>LC</b>	s	Tes	tCode: El	PA Method	8015M/D: Die	esel Range	Organics		
Analyte	Client ID: LCSS	Batch	ID: <b>76</b>	724	F	RunNo: 9	8804					
Diesel Range Organics (DRO)   67   10   50.00   0   134   61.9   130   S	Prep Date: 8/8/2023	Analysis Da	ate: <b>8/</b>	8/2023	5	SeqNo: 3	599569	Units: mg/k	(g			
Surr: DNOP         4.8         5.000         95.6         69         147           Sample ID: 2308378-004AMS         SampType: MS         TestCode: EPA Method 8015M/D: Diesel Range Organics           Client ID: WS23-10 4-6ft         Batch ID: 76724         RunNo: 98804           Prep Date: 8/8/2023         Analysis Date: 8/8/2023         SPK Ref Val white SPK Ref Val	Analyte	Result	PQL	SPK value	SPK Ref Val	%REC	LowLimit	HighLimit	%RPD	RPDLimit	Qual	
Sample ID:         2308378-004AMS         SampType:         MS         TestCode:         EPA Method 8015M/D:         Diesel Range Organics           Client ID:         WS23-10 4-6ft         Batch ID:         76724         RunNo:         98804           Prep Date:         8/8/2023         Analysis Date:         8/8/2023         SeqNo:         3599574         Units:         mg/Kg           Analyte         Result         PQL         SPK value         SPK Ref Val         %REC         LowLimit         HighLimit         %RPD         RPDLimit         Qual           Diesel Range Organics (DRO)         52         9.7         48.54         22.13         62.0         54.2         135         135         147         148         14.854         99.1         69         147         147         148         14.854	Diesel Range Organics (DRO)	67	10	50.00	0	134	61.9	130			S	
Client ID:         WS23-10 4-6ft         Batch ID:         76724         RunNo:         98804           Prep Date:         8/8/2023         Analysis Date:         8/8/2023         SeqNo:         3599574         Units:         mg/Kg           Analyte         Result         PQL         SPK value         SPK Ref Val         %REC         LowLimit         HighLimit         %RPD         RPDLimit         Qual           Diesel Range Organics (DRO)         52         9.7         48.54         22.13         62.0         54.2         135         147         148         14.854         99.1         69         147         147         148         14.854         14	Surr: DNOP	4.8		5.000		95.6	69	147				
Prep Date:         8/8/2023         Analysis Date:         8/8/2023         SeqNo:         3599574         Units:         mg/Kg           Analyte         Result         PQL         SPK value         SPK Ref Val         %REC         LowLimit         HighLimit         %RPD         RPDLimit         Qual           Diesel Range Organics (DRO)         52         9.7         48.54         22.13         62.0         54.2         135	Sample ID: 2308378-004AMS	SampTy	/pe: <b>MS</b>	3	Tes	tCode: El	PA Method	8015M/D: Die	esel Range	Organics		
Analyte         Result         PQL         SPK value         SPK Ref Val         %REC         LowLimit         HighLimit         %RPD         RPDLimit         Qual           Diesel Range Organics (DRO)         52         9.7         48.54         22.13         62.0         54.2         135	Client ID: WS23-10 4-6ft	Batch	ID: <b>76</b>	724	F	RunNo: 9	8804					
Diesel Range Organics (DRO)       52       9.7       48.54       22.13       62.0       54.2       135         Surr: DNOP       4.8       4.854       99.1       69       147    Sample ID: 2308378-004AMSD SampType: MSD TestCode: EPA Method 8015M/D: Diesel Range Organics Client ID: WS23-10 4-6ft Batch ID: 76724 RunNo: 98804 RunNo: 98804	Prep Date: 8/8/2023	Analysis Da	ate: <b>8/</b>	8/2023	5	SeqNo: 3	599574	Units: mg/k	(g			
Surr: DNOP         4.8         4.854         99.1         69         147           Sample ID:         2308378-004AMSD         SampType: MSD         TestCode: EPA Method 8015M/D: Diesel Range Organics           Client ID:         WS23-10 4-6ft         Batch ID: 76724         RunNo: 98804	Analyte	Result	PQL	SPK value	SPK Ref Val	%REC	LowLimit	HighLimit	%RPD	RPDLimit	Qual	
Sample ID: 2308378-004AMSD SampType: MSD TestCode: EPA Method 8015M/D: Diesel Range Organics Client ID: WS23-10 4-6ft Batch ID: 76724 RunNo: 98804	Diesel Range Organics (DRO)	52	9.7	48.54	22.13	62.0	54.2	135				
Client ID: WS23-10 4-6ft Batch ID: 76724 RunNo: 98804	Surr: DNOP	4.8		4.854		99.1	69	147				
	Sample ID: 2308378-004AMS	<b>D</b> SampTy	/pe: <b>MS</b>	SD	Tes	tCode: El	PA Method	8015M/D: Die	esel Range	Organics		
Prep Date: 8/8/2023 Analysis Date: 8/8/2023 SeqNo: 3599575 Units: mg/Kg	Client ID: WS23-10 4-6ft	Batch ID: <b>76724</b>			F	RunNo: 9	8804					
	Prep Date: 8/8/2023	Analysis Da	ate: <b>8/</b>	8/2023	Ş	SeqNo: 3	599575	Units: mg/K	(g			

Sample ID: MB-76708	SampType: <b>MBLK</b>	TestCode: EPA Method	8015M/D: Diesel Range Organics	
Client ID: PBS	Batch ID: 76708	RunNo: 98810		
Prep Date: 8/7/2023	Analysis Date: 8/8/2023	SeqNo: <b>3599929</b>	Units: %Rec	
Analyte	Result PQL SPK value	SPK Ref Val %REC LowLimit	HighLimit %RPD RPDLimit Qual	
Surr: DNOP	9.4 10.00	94.4 69	147	

22.13

SPK value SPK Ref Val

46.60

4.660

Sample ID: LCS-76708	SampType: <b>LCS</b>	TestCode: EPA Method 8015M/D: Diesel Range Organics
Client ID: LCSS	Batch ID: 76708	RunNo: 98810
Prep Date: 8/7/2023	Analysis Date: 8/8/2023	SeqNo: <b>3599930</b> Units: <b>%Rec</b>
Analyte	Result PQL SPK value	SPK Ref Val %REC LowLimit HighLimit %RPD RPDLimit Qual

#### Qualifiers:

Analyte

Surr: DNOP

Diesel Range Organics (DRO)

- Value exceeds Maximum Contaminant Level.
- D Sample Diluted Due to Matrix
- H Holding times for preparation or analysis exceeded
- ND Not Detected at the Reporting Limit
- PQL Practical Quanitative Limit

Result

54

4.8

PQL

9.3

- B Analyte detected in the associated Method Blank
- E Above Quantitation Range/Estimated Value

%REC

68.6

104

LowLimit

54.2

69

- J Analyte detected below quantitation limits
- P Sample pH Not In Range
- RL Reporting Limit

Page 6 of 9

%RPD

3.94

0

HighLimit

135

147

**RPDLimit** 

29.2

0

Qual

## Hall Environmental Analysis Laboratory, Inc.

WO#: 2308378

14-Aug-23

**Client:** Vertex Resources Services, Inc.

**Project:** Kleenman PB Battery

Sample ID: LCS-76708 SampType: LCS TestCode: EPA Method 8015M/D: Diesel Range Organics

Client ID: LCSS Batch ID: 76708 RunNo: 98810

Prep Date: 8/7/2023 Analysis Date: 8/8/2023 SeqNo: 3599930 Units: %Rec

Analyte SPK value SPK Ref Val %REC HighLimit %RPD **RPDLimit** Qual Result LowLimit

Surr: DNOP 5.6 5.000 113 69 147

Sample ID: LCS-76724 SampType: LCS TestCode: EPA Method 8015M/D: Diesel Range Organics Client ID: LCSS Batch ID: 76724 RunNo: 98810 Prep Date: 8/8/2023 Analysis Date: 8/8/2023 SeqNo: 3599947 Units: mg/Kg Analyte SPK value SPK Ref Val %REC HighLimit %RPD **RPDLimit** Result PQL LowLimit Qual

Diesel Range Organics (DRO) 40 10 50.00 80.9 61.9 130 Surr: DNOP 4.5 5.000 90.7 69 147

#### Qualifiers:

- Value exceeds Maximum Contaminant Level
- D Sample Diluted Due to Matrix
- Н Holding times for preparation or analysis exceeded
- Not Detected at the Reporting Limit
- PQL Practical Quanitative Limit
- % Recovery outside of standard limits. If undiluted results may be estimated.
- Analyte detected in the associated Method Blank
- Above Quantitation Range/Estimated Value
- Analyte detected below quantitation limits
- Sample pH Not In Range
- Reporting Limit

Page 7 of 9

### Hall Environmental Analysis Laboratory, Inc.

WO#: **2308378 14-Aug-23** 

Client: Vertex Resources Services, Inc.

**Project:** Kleenman PB Battery

Sample ID: 2.5ug gro Ics SampType: LCS TestCode: EPA Method 8015D: Gasoline Range Client ID: LCSS Batch ID: A98817 RunNo: 98817 Prep Date: Analysis Date: 8/8/2023 SeqNo: 3600198 Units: mg/Kg Analyte PQL SPK value SPK Ref Val %REC HighLimit %RPD **RPDLimit** Qual Result LowLimit Gasoline Range Organics (GRO) 24 5.0 25.00 n 96.6 70 130 Surr: BFB 2200 1000 223 15 244 Sample ID: mb SampType: MBLK TestCode: EPA Method 8015D: Gasoline Range Client ID: Batch ID: A98817 PBS RunNo: 98817 Prep Date: Analysis Date: 8/8/2023 SeqNo: 3600199 Units: mg/Kg Analyte Result PQL SPK value SPK Ref Val %REC LowLimit HighLimit %RPD **RPDLimit** Qual Gasoline Range Organics (GRO) ND 5.0 Surr: BFB 1000 1000 103 15 244

Sample ID: 2308378-001ams	Samp <sup>1</sup>	Гуре: МЅ	}	Tes	tCode: EF	PA Method	8015D: Gaso	ine Range		
Client ID: WS23-01 0-4ft	Batc	h ID: A9	8817	F	RunNo: 98	8817				
Prep Date:	Analysis [	Date: 8/8	8/2023	5	SeqNo: 36	600204	Units: mg/K	g		
Analyte	Result	PQL	SPK value	SPK Ref Val	%REC	LowLimit	HighLimit	%RPD	RPDLimit	Qual
Gasoline Range Organics (GRO)	24	5.0	25.00	0	94.8	70	130			
Surr: BFB	2100		1000		209	15	244			

Sample ID: 2308378-001amsd	SampT	ype: MS	SD	TestCode: EPA Method 8015D: Gasoline Range						
Client ID: WS23-01 0-4ft	Batch	ID: <b>A9</b>	8817	F	RunNo: 98	8817				
Prep Date:	Analysis D	ate: <b>8/</b> 8	8/2023	5	SeqNo: 30	600205	Units: mg/K	g		
Analyte	Result	PQL	SPK value	SPK Ref Val	%REC	LowLimit	HighLimit	%RPD	RPDLimit	Qual
Gasoline Range Organics (GRO)	23	5.0	25.00	0	91.4	70	130	3.74	20	
Surr: BFB	2100		1000		209	15	244	0	0	

#### Qualifiers:

- Value exceeds Maximum Contaminant Level
- D Sample Diluted Due to Matrix
- H Holding times for preparation or analysis exceeded
- ND Not Detected at the Reporting Limit
- PQL Practical Quanitative Limit
- B Analyte detected in the associated Method Blank
- E Above Quantitation Range/Estimated Value
- J Analyte detected below quantitation limits
- P Sample pH Not In Range
- RL Reporting Limit

Page 8 of 9

## Hall Environmental Analysis Laboratory, Inc.

WO#: **2308378** 

14-Aug-23

Client: Vertex Resources Services, Inc.

**Project:** Kleenman PB Battery

Sample ID: 100ng btex lcs	Samp <sup>-</sup>	Гуре: <b>LC</b> :	s	Tes	TestCode: EPA Method 8021B: Volatiles						
Client ID: LCSS	Batc	h ID: <b>R9</b> 8	8817	F	RunNo: <b>98</b>						
Prep Date:	Analysis [	Date: <b>8/8</b>	3/2023	5	SeqNo: <b>3600230</b> Units: <b>m</b>			g/Kg			
Analyte	Result	PQL	SPK value	SPK Ref Val	%REC	LowLimit	HighLimit	%RPD	RPDLimit	Qual	
Benzene	0.90	0.025	1.000	0	90.2	70	130				
Toluene	0.90	0.050	1.000	0	90.0	70	130				
Ethylbenzene	0.93	0.050	1.000	0	92.9	70	130				
Xylenes, Total	2.8	0.10	3.000	0	93.3	70	130				
Surr: 4-Bromofluorobenzene	0.98		1.000		98.0	39.1	146				

Sample ID: mb	Samp1	уре: МЕ	BLK	Tes	TestCode: EPA Method 8021B: Volatiles						
Client ID: PBS	Batch	Batch ID: <b>R98817</b>			RunNo: 98817						
Prep Date:	Analysis D	Analysis Date: 8/8/2023			SeqNo: 3600231 Units: mg/Kg						
Analyte	Result	PQL	SPK value	SPK Ref Val	%REC	LowLimit	HighLimit	%RPD	RPDLimit	Qual	
Benzene	ND	0.025									
Toluene	ND	0.050									
Ethylbenzene	ND	0.050									
Xylenes, Total	ND	0.10									
Surr: 4-Bromofluorobenzene	0.94		1.000		94.3	39.1	146				

Sample ID: 2308378-002ams	Samp	Гуре: МЅ	3	Tes	tCode: EF	8021B: Volat	iles				
Client ID: WS23-01 4-6ft	Batcl	h ID: <b>R9</b>	8817	F	RunNo: 98						
Prep Date:	Analysis [	Date: 8/8/2023 SeqNo: 3600236					Units: mg/Kg				
Analyte	Result	PQL	SPK value	SPK Ref Val	%REC	LowLimit	HighLimit	%RPD	RPDLimit	Qual	
Benzene	0.90	0.025	1.000	0	89.9	70	130				
Toluene	0.90	0.050	1.000	0	89.9	70	130				
Ethylbenzene	0.92	0.050	1.000	0	92.1	70	130				
Xylenes, Total	2.8	0.10	3.000	0	92.3	70	130				
Surr: 4-Bromofluorobenzene	0.92		1.000		92.0	39.1	146				

Sample ID: 2308378-002amsd	SampT	ype: MS	D	Tes	tCode: EF	PA Method	8021B: Volati	les			
Client ID: WS23-01 4-6ft	Batch	1D: <b>R9</b> 8	8817	F	RunNo: <b>98817</b>						
Prep Date:	Analysis D	ysis Date: <b>8/8/2023</b> SeqNo: <b>3600237</b> Units: <b>m</b> q						g			
Analyte	Result	PQL	SPK value	SPK Ref Val	%REC	LowLimit	HighLimit	%RPD	RPDLimit	Qual	
Benzene	0.88	0.025	1.000	0	87.8	70	130	2.44	20		
Toluene	0.88	0.050	1.000	0	88.0	70	130	2.18	20		
Ethylbenzene	0.90	0.050	1.000	0	90.3	70	130	1.93	20		
Xylenes, Total	2.7	0.10	3.000	0	90.8	70	130	1.65	20		
Surr: 4-Bromofluorobenzene	0.93		1.000		93.3	39.1	146	0	0		

#### Qualifiers:

- Value exceeds Maximum Contaminant Level.
- D Sample Diluted Due to Matrix
- H Holding times for preparation or analysis exceeded
- ND Not Detected at the Reporting Limit
- PQL Practical Quanitative Limit
- B Analyte detected in the associated Method Blank
- E Above Quantitation Range/Estimated Value
- J Analyte detected below quantitation limits
- P Sample pH Not In Range
- RL Reporting Limit

Page 9 of 9



Hall Environmental Analysis Laboratory 4901 Hawkins NE Albuquerque, NM 87109

TEL: 505-345-3975 FAX: 505-345-4107 Website: www.hallenvironmental.com

# Sample Log-In Check List

Released to Imaging: 8/21/2023 7:13:24 AM

Client Name: Vertex Resource	ces Work Order Nu	mber: 2308378		RcptNo: 1	
Services, Inc.					
Received By: Steve McQuis	ston 8/8/2023 7:20:00	АМ	Har Made		
Completed By: Tracy Casarro	ubias 8/8/2023 8:08:45	AM			
Reviewed By: 74 8/8	5/23				
Chain of Custody					
1. Is Chain of Custody complete	?	Yes	No 🗹	Not Present	
2. How was the sample delivered	d?	Courier			
<u>Log In</u>			_		
3. Was an attempt made to cool	the samples?	Yes 🗹	No 🗌	NA 🗌	
4. Were all samples received at a	a temperature of >0° C to 6.0°C	Yes 🗸	No 🗌	NA 🗌	
5. Sample(s) in proper container	(s)?	Yes 🗸	No 🗌		
6. Sufficient sample volume for in	ndicated test(s)?	Yes 🗹	No 🗌		
7. Are samples (except VOA and	ONG) properly preserved?	Yes 🗸	No 🗌		
8. Was preservative added to bot	ttles?	Yes	No 🗹	NA 🗆	
9. Received at least 1 vial with he	eadspace <1/4" for AQ VOA?	Yes	No 🗌	NA 🗹	
10. Were any sample containers i	received broken?	Yes	No 🗸	# of preserved	
11. Does paperwork match bottle (Note discrepancies on chain of		Yes 🗹	No 🗌	bottles checked for pH:	unless noted)
12. Are matrices correctly identifie		Yes 🗹	No 🗌	Adjusted?	
13. Is it clear what analyses were	requested?	Yes 🗹	No 🗌	1 Com	and at
14. Were all holding times able to (If no, notify customer for auth		Yes 🗹	No 🗌	Checked by:	08/08/0
Special Handling (if applic	eable)				
15. Was client notified of all discre	epancies with this order?	Yes 🗌	No 🗌	NA 🗹	
Person Notified:	Da	te:			
By Whom:	Via	: eMail P	hone 🗌 Fax	In Person	
Regarding:				Market State of the State of th	
Client Instructions: Ma	ailling address, phone number, and	Email/Fax - TMC 8/	8/23		
16. Additional remarks:					
	Condition Seal Intact Seal No	Seal Date	Signed By		

Chain-of-Custody Record	I urn-Around I ime: スタムC	
Client: Lev-tex Ces-10,1005	☐ Standard K Rush	ANALYSIS LABORATORY
	Project Name:	www.hallenvironmental.com
Mailing Address: On Pilo	programmy bothery	4901 Hawkins NE - Albuquerque, NM 87109
		Tel. 505-345-3975 Fax 505-345-4107
Phone #:	12E-00113-15	Anal
email or Fax#:	Project Manager:	†O!
QA/QC Package:	Chang DixOn	MS (*)
☐ Standard ☐ Level 4 (Full Validation)	Million and a second	) OS
n: ☐ Az Compliance	Sampler: Ferhando Lorigue 2	38088 (1.40) (1.40) (1.40) (1.40) (1.40)
	377	GR(OV)
	Cooler Temp(including cF): 3.0-0=3.0 (°C)	etho W 83 Mei r, M (AO)
	Preservative	71:801 181:801 198:00 (W 199:00 (W 199:00 (S
Sample Name	Type 73	808 813 82 82 82 83
1253-01	0-464 you let 001	>
B/V 102:05 Soi 1 W503-01 84-6F4	1 002	
1 RF23-14		
USB-10	V V	
2 (0.5)		
100		
Date: Time: Relinquished by:	Via: Date Time	Remarks:
e: Time: Relinquished by:		
Philos Igor advances	50M COURTER 8/8/83 000	Direct Bill to EOG

If necessary samples submitted to Hall Environmental may be subcontracted to other accredited laboratories. This serves as notice of this possibility. Any sub-contracted data will be clearly notated on the analytical report.



Hall Environmental Analysis Laboratory 4901 Hawkins NE Albuquerque, NM 87109 TEL: 505-345-3975 FAX: 505-345-4107 Website: www.hallenvironmental.com

December 21, 2022

Chance Dixon
Vertex Resources Services, Inc.
3101 Boyd Drive
Carlsbad, NM 88220
TEL: (505) 506-0040

FAX:

RE: Kleeman PB Battery OrderNo.: 2212A72

#### Dear Chance Dixon:

Hall Environmental Analysis Laboratory received 4 sample(s) on 12/17/2022 for the analyses presented in the following report.

These were analyzed according to EPA procedures or equivalent. To access our accredited tests please go to www.hallenvironmental.com or the state specific web sites. In order to properly interpret your results, it is imperative that you review this report in its entirety. See the sample checklist and/or the Chain of Custody for information regarding the sample receipt temperature and preservation. Data qualifiers or a narrative will be provided if the sample analysis or analytical quality control parameters require a flag. When necessary, data qualifiers are provided on both the sample analysis report and the QC summary report, both sections should be reviewed. All samples are reported, as received, unless otherwise indicated. Lab measurement of analytes considered field parameters that require analysis within 15 minutes of sampling such as pH and residual chlorine are qualified as being analyzed outside of the recommended holding time.

Please don't hesitate to contact HEAL for any additional information or clarifications.

ADHS Cert #AZ0682 -- NMED-DWB Cert #NM9425 -- NMED-Micro Cert #NM0901

Sincerely,

Andy Freeman

Laboratory Manager

Indes

4901 Hawkins NE

Albuquerque, NM 87109

Lab Order 2212A72

Date Reported: 12/21/2022

### Hall Environmental Analysis Laboratory, Inc.

CLIENT: Vertex Resources Services, Inc.

Client Sample ID: WES22-02 4'

 Project:
 Kleeman PB Battery
 Collection Date: 12/15/2022 10:00:00 AM

 Lab ID:
 2212A72-001
 Matrix: MEOH (SOIL)
 Received Date: 12/17/2022 10:00:00 AM

Analyses	Result	RL Qu	al Units	DF	Date Analyzed
EPA METHOD 8015M/D: DIESEL RANGE OR	GANICS				Analyst: <b>DGH</b>
Diesel Range Organics (DRO)	ND	14	mg/Kg	1	12/19/2022 11:35:02 AM
Motor Oil Range Organics (MRO)	71	48	mg/Kg	1	12/19/2022 11:35:02 AM
Surr: DNOP	108	21-129	%Rec	1	12/19/2022 11:35:02 AM
EPA METHOD 8015D: GASOLINE RANGE					Analyst: NSB
Gasoline Range Organics (GRO)	ND	3.5	mg/Kg	1	12/18/2022 9:05:12 AM
Surr: BFB	83.4	37.7-212	%Rec	1	12/18/2022 9:05:12 AM
EPA METHOD 8021B: VOLATILES					Analyst: NSB
Benzene	ND	0.017	mg/Kg	1	12/18/2022 9:05:12 AM
Toluene	ND	0.035	mg/Kg	1	12/18/2022 9:05:12 AM
Ethylbenzene	ND	0.035	mg/Kg	1	12/18/2022 9:05:12 AM
Xylenes, Total	ND	0.070	mg/Kg	1	12/18/2022 9:05:12 AM
Surr: 4-Bromofluorobenzene	85.1	70-130	%Rec	1	12/18/2022 9:05:12 AM
EPA METHOD 300.0: ANIONS					Analyst: NAI
Chloride	ND	59	mg/Kg	20	12/19/2022 10:40:52 AM

Refer to the QC Summary report and sample login checklist for flagged QC data and preservation information.

Qualifiers:

- Value exceeds Maximum Contaminant Level.
- D Sample Diluted Due to Matrix
- H Holding times for preparation or analysis exceeded
- ND Not Detected at the Reporting Limit
- PQL Practical Quanitative Limit
- S % Recovery outside of standard limits. If undiluted results may be estimated.
- B Analyte detected in the associated Method Blank
- E Above Quantitation Range/Estimated Value
- J Analyte detected below quantitation limits
- P Sample pH Not In Range
- RL Reporting Limit

ple pH Not In Range
outling Limit Page 1 of 8

Lab Order **2212A72** 

## Hall Environmental Analysis Laboratory, Inc.

Date Reported: 12/21/2022

CLIENT: Vertex Resources Services, Inc.

Client Sample ID: WES22-02 2'

 Project:
 Kleeman PB Battery
 Collection Date: 12/15/2022 10:05:00 AM

 Lab ID:
 2212A72-002
 Matrix: MEOH (SOIL)
 Received Date: 12/17/2022 10:00:00 AM

Analyses	Result	RL Qu	al Units	DF	Date Analyzed
EPA METHOD 8015M/D: DIESEL RANGE OF	RGANICS				Analyst: <b>DGH</b>
Diesel Range Organics (DRO)	ND	14	mg/Kg	1	12/18/2022 2:32:27 PM
Motor Oil Range Organics (MRO)	ND	48	mg/Kg	1	12/18/2022 2:32:27 PM
Surr: DNOP	105	21-129	%Rec	1	12/18/2022 2:32:27 PM
EPA METHOD 8015D: GASOLINE RANGE					Analyst: NSB
Gasoline Range Organics (GRO)	ND	3.1	mg/Kg	1	12/18/2022 10:14:42 AM
Surr: BFB	84.3	37.7-212	%Rec	1	12/18/2022 10:14:42 AM
EPA METHOD 8021B: VOLATILES					Analyst: NSB
Benzene	ND	0.016	mg/Kg	1	12/18/2022 10:14:42 AM
Toluene	ND	0.031	mg/Kg	1	12/18/2022 10:14:42 AM
Ethylbenzene	ND	0.031	mg/Kg	1	12/18/2022 10:14:42 AM
Xylenes, Total	ND	0.063	mg/Kg	1	12/18/2022 10:14:42 AM
Surr: 4-Bromofluorobenzene	86.4	70-130	%Rec	1	12/18/2022 10:14:42 AM
EPA METHOD 300.0: ANIONS					Analyst: NAI
Chloride	1500	60	mg/Kg	20	12/19/2022 10:53:17 AM

Refer to the QC Summary report and sample login checklist for flagged QC data and preservation information.

Qualifiers:

- Value exceeds Maximum Contaminant Level.
- D Sample Diluted Due to Matrix
- H Holding times for preparation or analysis exceeded
- ND Not Detected at the Reporting Limit
- PQL Practical Quanitative Limit
- S % Recovery outside of standard limits. If undiluted results may be estimated.
- B Analyte detected in the associated Method Blank
- E Above Quantitation Range/Estimated Value
- J Analyte detected below quantitation limits
- P Sample pH Not In Range
- RL Reporting Limit

Page 2 of 8

Lab Order 2212A72

Date Reported: 12/21/2022

### Hall Environmental Analysis Laboratory, Inc.

CLIENT: Vertex Resources Services, Inc.

Client Sample ID: WES22-01 2'

 Project:
 Kleeman PB Battery
 Collection Date: 12/15/2022 10:10:00 AM

 Lab ID:
 2212A72-003
 Matrix: MEOH (SOIL)
 Received Date: 12/17/2022 10:00:00 AM

Analyses	Result	RL (	Qual	Units	DF	Date Analyzed
EPA METHOD 8015M/D: DIESEL RANGE ORG	SANICS					Analyst: <b>DGH</b>
Diesel Range Organics (DRO)	570	290		mg/Kg	20	12/19/2022 12:27:42 PM
Motor Oil Range Organics (MRO)	2500	980		mg/Kg	20	12/19/2022 12:27:42 PM
Surr: DNOP	0	21-129	S	%Rec	20	12/19/2022 12:27:42 PM
EPA METHOD 8015D: GASOLINE RANGE						Analyst: NSB
Gasoline Range Organics (GRO)	ND	3.6		mg/Kg	1	12/18/2022 11:24:13 AM
Surr: BFB	81.0	37.7-212		%Rec	1	12/18/2022 11:24:13 AM
EPA METHOD 8021B: VOLATILES						Analyst: NSB
Benzene	ND	0.018		mg/Kg	1	12/18/2022 11:24:13 AM
Toluene	ND	0.036		mg/Kg	1	12/18/2022 11:24:13 AM
Ethylbenzene	ND	0.036		mg/Kg	1	12/18/2022 11:24:13 AM
Xylenes, Total	ND	0.071		mg/Kg	1	12/18/2022 11:24:13 AM
Surr: 4-Bromofluorobenzene	82.6	70-130		%Rec	1	12/18/2022 11:24:13 AM
EPA METHOD 300.0: ANIONS						Analyst: NAI
Chloride	130	60		mg/Kg	20	12/19/2022 11:05:41 AM

Refer to the QC Summary report and sample login checklist for flagged QC data and preservation information.

Qualifiers:

- Value exceeds Maximum Contaminant Level.
- D Sample Diluted Due to Matrix
- H Holding times for preparation or analysis exceeded
- ND Not Detected at the Reporting Limit
- PQL Practical Quanitative Limit
- S % Recovery outside of standard limits. If undiluted results may be estimated.
- B Analyte detected in the associated Method Blank
- E Above Quantitation Range/Estimated Value
- J Analyte detected below quantitation limits
- P Sample pH Not In Range
- RL Reporting Limit

Page 3 of 8

Lab Order **2212A72** 

#### Date Reported: 12/21/2022

### Hall Environmental Analysis Laboratory, Inc.

CLIENT: Vertex Resources Services, Inc. Client Sample ID: WES22-01 4'

 Project:
 Kleeman PB Battery
 Collection Date: 12/15/2022 10:15:00 AM

 Lab ID:
 2212A72-004
 Matrix: MEOH (SOIL)
 Received Date: 12/17/2022 10:00:00 AM

Analyses	Result	RL (	Qual	Units	DF	Date Analyzed
EPA METHOD 8015M/D: DIESEL RANGE ORGANIC						Analyst: <b>DGH</b>
Diesel Range Organics (DRO)	400	150		mg/Kg	10	12/19/2022 12:59:16 PM
Motor Oil Range Organics (MRO)	2100	500		mg/Kg	10	12/19/2022 12:59:16 PM
Surr: DNOP	0	21-129	S	%Rec	10	12/19/2022 12:59:16 PM
EPA METHOD 8015D: GASOLINE RANGE						Analyst: NSB
Gasoline Range Organics (GRO)	ND	3.8		mg/Kg	1	12/18/2022 11:47:24 AM
Surr: BFB	82.6	37.7-212		%Rec	1	12/18/2022 11:47:24 AM
EPA METHOD 8021B: VOLATILES						Analyst: NSB
Benzene	ND	0.019		mg/Kg	1	12/18/2022 11:47:24 AM
Toluene	ND	0.038		mg/Kg	1	12/18/2022 11:47:24 AM
Ethylbenzene	ND	0.038		mg/Kg	1	12/18/2022 11:47:24 AM
Xylenes, Total	ND	0.077		mg/Kg	1	12/18/2022 11:47:24 AM
Surr: 4-Bromofluorobenzene	83.2	70-130		%Rec	1	12/18/2022 11:47:24 AM
EPA METHOD 300.0: ANIONS						Analyst: NAI
Chloride	ND	60		mg/Kg	20	12/19/2022 11:18:05 AM

Refer to the QC Summary report and sample login checklist for flagged QC data and preservation information.

Qualifiers:

- Value exceeds Maximum Contaminant Level.
- D Sample Diluted Due to Matrix
- H Holding times for preparation or analysis exceeded
- ND Not Detected at the Reporting Limit
- PQL Practical Quanitative Limit
- S % Recovery outside of standard limits. If undiluted results may be estimated.
- B Analyte detected in the associated Method Blank
- E Above Quantitation Range/Estimated Value
- J Analyte detected below quantitation limits
- P Sample pH Not In Range
- RL Reporting Limit

Page 4 of 8

## Hall Environmental Analysis Laboratory, Inc.

2212A72 21-Dec-22

WO#:

Client: Vertex Resources Services, Inc.

**Project:** Kleeman PB Battery

Sample ID: MB-72170 SampType: mblk TestCode: EPA Method 300.0: Anions

Client ID: PBS Batch ID: 72170 RunNo: 93390

Prep Date: 12/19/2022 Analysis Date: 12/19/2022 SeqNo: 3369283 Units: mg/Kg

Analyte Result PQL SPK value SPK Ref Val %REC LowLimit HighLimit %RPD RPDLimit Qual

Chloride ND 1.5

Sample ID: LCS-72170 SampType: Ics TestCode: EPA Method 300.0: Anions

Client ID: LCSS Batch ID: 72170 RunNo: 93390

Prep Date: 12/19/2022 Analysis Date: 12/19/2022 SeqNo: 3369284 Units: mg/Kg

Analyte Result PQL SPK value SPK Ref Val %REC LowLimit HighLimit %RPD RPDLimit Qual

Chloride 14 1.5 15.00 0 94.9 90 110

#### Qualifiers:

- Value exceeds Maximum Contaminant Level.
- D Sample Diluted Due to Matrix
- H Holding times for preparation or analysis exceeded
- ND Not Detected at the Reporting Limit
- PQL Practical Quanitative Limit
- S % Recovery outside of standard limits. If undiluted results may be estimated.
- B Analyte detected in the associated Method Blank
- E Above Quantitation Range/Estimated Value
- J Analyte detected below quantitation limits
- P Sample pH Not In Range
- RL Reporting Limit

Page 5 of 8

### Hall Environmental Analysis Laboratory, Inc.

2212A72 21-Dec-22

WO#:

Client: Vertex Resources Services, Inc.

**Project:** Kleeman PB Battery

Sample ID: LCS-72164	SampT	ype: LC	s	Tes	tCode: EF	PA Method	8015M/D: Die	sel Range	Organics		
Client ID: LCSS	Batch	ID: <b>721</b>	64	F	RunNo: 93	3383					
Prep Date: 12/18/2022	Analysis D	ate: <b>12</b>	/18/2022	SeqNo: <b>3367600</b>			Units: mg/Kg				
Analyte	Result	PQL	SPK value	SPK Ref Val	%REC	LowLimit	HighLimit	%RPD	RPDLimit	Qual	
Diesel Range Organics (DRO)	41	15	50.00	0	82.0	64.4	127				
Surr: DNOP	5.2		5.000		104	21	129				

Sample ID: MB-72164	SampT	ype: <b>ME</b>	BLK	Tes	tCode: EF	PA Method	8015M/D: Die	sel Range	Organics	
Client ID: PBS	Batch	n ID: <b>72</b> 1	164	F	RunNo: 9	3383				
Prep Date: <b>12/18/2022</b>	Analysis D	oate: 12	/18/2022	5	SeqNo: 3	367602	Units: mg/K	g		
Analyte	Result	PQL	SPK value	SPK Ref Val	%REC	LowLimit	HighLimit	%RPD	RPDLimit	Qual
Diesel Range Organics (DRO)	ND	15								
Motor Oil Range Organics (MRO)	ND	50								
Surr: DNOP	9.7		10.00		97.3	21	129			

#### Qualifiers:

- Value exceeds Maximum Contaminant Level.
- D Sample Diluted Due to Matrix
- H Holding times for preparation or analysis exceeded
- ND Not Detected at the Reporting Limit
- PQL Practical Quanitative Limit
- S % Recovery outside of standard limits. If undiluted results may be estimated.
- B Analyte detected in the associated Method Blank
- E Above Quantitation Range/Estimated Value
- J Analyte detected below quantitation limits
- P Sample pH Not In Range
- RL Reporting Limit

Page 6 of 8

#### Hall Environmental Analysis Laboratory, Inc.

2212A72 21-Dec-22

WO#:

Client: Vertex Resources Services, Inc.

**Project:** Kleeman PB Battery

Sample ID: mb	SampType: MBLK	TestCode: EPA Method 8015D: Gasoline Range
Client ID: PBS	Batch ID: <b>A93375</b>	RunNo: 93375
Prep Date:	Analysis Date: 12/18/2022	SeqNo: 3367045 Units: mg/Kg

Analyte Result PQL SPK value SPK Ref Val %REC LowLimit HighLimit %RPD RPDLimit Qual
Gasoline Range Organics (GRO) ND 5.0

Surr: BFB 900 1000 89.8 37.7 212

Sample ID: 2.5ug gro Ics SampType: LCS TestCode: EPA Method 8015D: Gasoline Range Client ID: LCSS Batch ID: A93375 RunNo: 93375 Prep Date: Analysis Date: 12/18/2022 SeqNo: 3367046 Units: mg/Kg Analyte Result **PQL** SPK value SPK Ref Val %REC LowLimit HighLimit %RPD **RPDLimit** Qual Gasoline Range Organics (GRO) 26 25.00 103 72.3 137 Surr: BFB 1900 1000 185 37.7 212

Sample ID: 2212a72-001ams SampType: MS TestCode: EPA Method 8015D: Gasoline Range Client ID: WES22-02 4' Batch ID: A93375 RunNo: 93375 Prep Date: Analysis Date: 12/18/2022 SeqNo: 3367067 Units: mg/Kg SPK value SPK Ref Val %REC %RPD **RPDLimit** Analyte Result PQI LowLimit HighLimit Qual Gasoline Range Organics (GRO) 17 3.5 17.40 98.2 70 130 Surr: BFB 1200 695.9 175 37.7 212

Sample ID: 2212a72-001amsd SampType: MSD TestCode: EPA Method 8015D: Gasoline Range Client ID: WES22-02 4' Batch ID: A93375 RunNo: 93375 Prep Date: Analysis Date: 12/18/2022 SeqNo: 3367068 Units: mg/Kg LowLimit Result **PQL** SPK value SPK Ref Val %REC HighLimit %RPD **RPDLimit** Qual Gasoline Range Organics (GRO) 17 3.5 17.40 97.5 70 130 0.736 20 Surr: BFB 1200 695.9 179 37.7 212 0 0

#### Qualifiers:

- Value exceeds Maximum Contaminant Level.
- D Sample Diluted Due to Matrix
- H Holding times for preparation or analysis exceeded
- ND Not Detected at the Reporting Limit
- PQL Practical Quantitative Limit
- B Analyte detected in the associated Method Blank
- E Above Quantitation Range/Estimated Value
- J Analyte detected below quantitation limits
- P Sample pH Not In Range
- RL Reporting Limit

Page 7 of 8

### Hall Environmental Analysis Laboratory, Inc.

2212A72 21-Dec-22

WO#:

**Client:** Vertex Resources Services, Inc.

**Project:** Kleeman PB Battery

Sample ID: mb	Samp <sup>-</sup>	Гуре: МЕ	BLK	Tes	tCode: EF	PA Method	8021B: Volati	les		
Client ID: PBS	Batc	h ID: <b>C9</b>	3375	F	RunNo: 9	3375				
Prep Date:	Analysis [	Date: <b>12</b>	/18/2022	9	SeqNo: 3	367082	Units: mg/K	g		
Analyte	Result	PQL	SPK value	SPK Ref Val	%REC	LowLimit	HighLimit	%RPD	RPDLimit	Qual
Benzene	ND	0.025								
Toluene	ND	0.050								
Ethylbenzene	ND	0.050								
Xylenes, Total	ND	0.10								
Surr: 4-Bromofluorobenzene	0.90		1.000		90.0	70	130			

Sample ID: 100ng btex Ics	Samp	Гуре: <b>LC</b>	S	Tes	tCode: EF	PA Method	8021B: Volati	les			
Client ID: LCSS	Batcl	h ID: <b>C9</b> :	3375	F	RunNo: 9	3375					
Prep Date:	Analysis [	Date: <b>12</b>	/18/2022	SeqNo: 3367083			Units: mg/Kg				
Analyte	Result	PQL	SPK value	SPK Ref Val	%REC	LowLimit	HighLimit	%RPD	RPDLimit	Qual	
Benzene	0.94	0.025	1.000	0	93.5	80	120				
Toluene	0.94	0.050	1.000	0	94.2	80	120				
Ethylbenzene	0.94	0.050	1.000	0	93.6	80	120				
Xylenes, Total	2.8	0.10	3.000	0	93.6	80	120				
Surr: 4-Bromofluorobenzene	0.87		1.000		86.9	70	130				

Sample ID: 2212a72-002ams	Samp <sup>-</sup>	Гуре: МЅ	5	Tes	tCode: El	PA Method	8021B: Volati	iles		
Client ID: WES22-02 2'	Batc	h ID: <b>C9</b>	3375	F	RunNo: 9	3375				
Prep Date:	Analysis [	Date: <b>12</b>	2/18/2022	5	SeqNo: 3	367104	Units: mg/K	(g		
Analyte	Result	PQL	SPK value	SPK Ref Val	%REC	LowLimit	HighLimit	%RPD	RPDLimit	Qual
Benzene	0.59	0.016	0.6266	0	94.2	68.8	120			
Toluene	0.60	0.031	0.6266	0	95.1	73.6	124			
Ethylbenzene	0.59	0.031	0.6266	0	93.8	72.7	129			
Xylenes, Total	1.8	0.063	1.880	0.01165	92.5	75.7	126			
Surr: 4-Bromofluorobenzene	0.54		0.6266		86.8	70	130			

Sample ID: 2212a72-002amsd	SampT	Гуре: <b>МЅ</b>	D	Tes	tCode: EF	PA Method	8021B: Volati	les				
Client ID: <b>WES22-02 2'</b>	Batcl	h ID: <b>C9</b> :	3375	F	RunNo: 93	3375						
Prep Date:	Analysis D	Date: <b>12</b>	/18/2022	SeqNo: <b>3367105</b> Units				ts: mg/Kg				
Analyte	Result	PQL	SPK value	SPK Ref Val	%REC	LowLimit	HighLimit	%RPD	RPDLimit	Qual		
Benzene	0.60	0.016	0.6266	0	95.3	68.8	120	1.09	20			
Toluene	0.60	0.031	0.6266	0	95.8	73.6	124	0.660	20			
Ethylbenzene	0.60	0.031	0.6266	0	95.3	72.7	129	1.59	20			
Xylenes, Total	1.8	0.063	1.880	0.01165	94.6	75.7	126	2.24	20			
Surr: 4-Bromofluorobenzene	0.53		0.6266		85.2	70	130	0	0			

#### Qualifiers:

- \* Value exceeds Maximum Contaminant Level.
- D Sample Diluted Due to Matrix
- H Holding times for preparation or analysis exceeded
- ND Not Detected at the Reporting Limit
- PQL Practical Quanitative Limit
- B Analyte detected in the associated Method Blank
- E Above Quantitation Range/Estimated Value
- J Analyte detected below quantitation limits
- P Sample pH Not In Range
- RL Reporting Limit

Page 8 of 8

Released to Imaging: 8/21/2023 7:13:24 AM

HALL ENVIRONMENTAL ANALYSIS LABORATORY

LABOR	AIUKI		V	Vebsite: www	v.hallenviron	nento	al.com		
	Vertex Reso Services, In		Work	Order Num	ber: <b>2212A</b> 7	72		RcptNo:	1
Received By:	Desiree De	ominguez	12/17/20	022 10:00:0	00 AM		TD2		
Completed By:	Desiree De	ominguez	12/17/20	)22 10:26:2	23 AM		D		
Reviewed By:	Cmc	J.	12/17	12c					
Chain of Cust	<u>ody</u>								
1. Is Chain of Cu	stody compl	ete?			Yes 🕨		No 🗌	Not Present	
2. How was the s	ample delive	ered?			Courier				
Log In  3. Was an attempt	ot made to c	ool the sample	es?		Yes 🗹	2	No 🗌	NA 🗆	
4. Were all samp	les received	at a temperat	ure of >0° C t	o 6.0°C	Yes <b>⊻</b>	•]	No 🗌	NA 🗌	
5. Sample(s) in p	roper contai	ner(s)?			Yes 🛂	•]	No 🗌		
6. Sufficient samp	ole volume fo	or indicated te	st(s)?		Yes 🗹	]	No 🗌		
7. Are samples (e	xcept VOA	and ONG) pro	perly preserve	d?	Yes 🗸	]	No 🗌		
8. Was preservat	ive added to	bottles?			Yes [		No 🗹	NA $\square$	
9. Received at lea	ast 1 vial with	h headspace <	:1/4" for AQ V	OA?	Yes [	]	No 🗆	NA 🗹	
10. Were any sam	ple containe	ers received br	oken?		Yes L	J	No 🗹	# of preserved bottles checked	
11. Does paperwoo					Yes 🗹	]	No 🗌	for pH:	
(Note discrepa						1	No 🗆	(<2.0# Adjusted?	>12 unless noted)
12. Are matrices co 13. Is it clear what					Yes ✓ Yes ✓	_	No ∐ No □		
13. Is it clear what 14. Were all holdin					Yes 🗹		No 🗆	Checked by: D	AD 12/17/72
(If no, notify cu	_				103	,			
Special Handli	ng (if app	olicable)			_		_	_	
15. Was client not	ified of all di	screpancies w	rith this order?	-11 (3)	Yes [	]	No 📙	NA 🗹	1
Person I	Notified:			Date		(ACCORDING	*		
By Who	m:			Via:	☐ eMail		Phone  Fax	☐ In Person	
Regardi	-								
	structions:								
16. Additional ren	narks:								
17. Cooler Inform				In annual contract				46	
Cooler No	Temp °C	Condition	Seal Intact	Seal No	Seal Date		Signed By	- Address of the Control of the Cont	
[1	0.4	Good	l					rearran	

Hall Environmental Analysis Laboratory

TEL: 505-345-3975 FAX: 505-345-4107

4901 Hawkins NE

Albuquerque, NM 87109

<b>M</b>
-
10
200
10
10
4
- 2.5
C
-
7
8
-
2
0
0
-
10
2
$\overline{}$
_
90
7
$\sim$
-
0
=
9
P
~
9
-
_
* Prod
ei.
ei
cei
Recei
cei

Chain	Chain-of-Custody Record	Turn-Around Time: Same Day	ame-Day		HAI	FNV	HALL ENVIRONMENTAL	ENTAL
Client:	504/Verrey	□ Standard	Rush		ANA	YSIS	ANALYSIS LABORATORY	ATORY
			3.50 RO 41000		sd.www	www.hallenvironmental.com	ental.com	
Mailing Address:	s: On E,16	ceman	6 12 27 20 0 -1	4901 F	4901 Hawkins NE -		Albuquerque, NM 87109	99
			ņ	Tel. 5(	505-345-3975	Fax	505-345-4107	1
Phone #:		-57100-2727	973			/sis	Request	
email or Fax#:		Project Manager:		(0)		<sup>†</sup> OS	(յս։	
QA/QC Package:	: □ Level 4 (Full Validation)	Chance D	Dixon	3's (802 3O / MF 2 PCB's	SWISO.	, PO4,	edA\tn	
Accreditation:		Sampler: CO		HQ / C		<sup>z</sup> ON		
D NELAC	Other	Unice: Winds	ON I	วษอ	0 0			
		Cooler Temp(including CF): A	(0°) 4.0:1=0,4 (°C)	2D(c	158	Ν '		14
		Container	1	108:1	ы (Ме На by 8 AЯ		oO (Se	
Date Time	Matrix Sample Name	#	3212 A43 (	ЧТ	ΙΑЧ	Ci')		
12/15/2 10:00	16 \$225377 1:08 0		Ŧ	/		7		
10:05	-	1	200-	1 1				
10:10	1 4 ESZZ-01 Z'		- 003	) )	100			2 ±
\$1.01	WES22-01 4/		h00-	* /			The second secon	
		3 = 2	Constitution of the constitution of					
							The state of the state of	
			Table 1 1 1 made Water day		The state of the s			
							4 5 C F	
			1 to 20 positions also as will 31 to 32 to 32 position [180 at		H 1	14		= 1
			ingestation of which is not		74			
Date: Time:	Relinquished by:	Received by: Via:	Date Time	Remarks: 2	Direct	8111 6	608	
		3	22					
Date: Time:	Relinquished by:	Received by: Via:	Date Time					
100P1 150M	demon	En courier	ier 18/17/22 10:00		1			

|f necessary, samples submitted to Hall Environmental may be subcontracted to other accredited laboratories. This serves as notice of this possibility. Any sub-contracted data will be clearly notated on the analytical report.



Hall Environmental Analysis Laboratory 4901 Hawkins NE Albuquerque, NM 87109 TEL: 505-345-3975 FAX: 505-345-4107 Website: www.hallenvironmental.com

December 30, 2022

Michael Moffit EOG 105 South Fourth Street Artesia, NM 88210 TEL: (575) 748-4195

FAX:

RE: Kleeman PB Battery OrderNo.: 2212B21

#### Dear Michael Moffit:

Hall Environmental Analysis Laboratory received 5 sample(s) on 12/20/2022 for the analyses presented in the following report.

These were analyzed according to EPA procedures or equivalent. To access our accredited tests please go to www.hallenvironmental.com or the state specific web sites. In order to properly interpret your results, it is imperative that you review this report in its entirety. See the sample checklist and/or the Chain of Custody for information regarding the sample receipt temperature and preservation. Data qualifiers or a narrative will be provided if the sample analysis or analytical quality control parameters require a flag. When necessary, data qualifiers are provided on both the sample analysis report and the QC summary report, both sections should be reviewed. All samples are reported, as received, unless otherwise indicated. Lab measurement of analytes considered field parameters that require analysis within 15 minutes of sampling such as pH and residual chlorine are qualified as being analyzed outside of the recommended holding time.

Please don't hesitate to contact HEAL for any additional information or clarifications.

ADHS Cert #AZ0682 -- NMED-DWB Cert #NM9425 -- NMED-Micro Cert #NM0901

Sincerely,

Andy Freeman

Laboratory Manager

Indes

4901 Hawkins NE

Albuquerque, NM 87109

Date Reported: 12/30/2022

### Hall Environmental Analysis Laboratory, Inc.

**CLIENT: EOG** Client Sample ID: BS22-02 4ft

**Project:** Kleeman PB Battery Collection Date: 12/16/2022 12:00:00 PM 2212B21-001 Lab ID: Matrix: MEOH (SOIL) **Received Date:** 12/20/2022 7:50:00 AM

Analyses	Result	RL Qu	al Units	DF	Date Analyzed
EPA METHOD 8015M/D: DIESEL RANGE ORG	ANICS				Analyst: <b>DGH</b>
Diesel Range Organics (DRO)	150	15	mg/Kg	1	12/27/2022 8:04:21 PM
Motor Oil Range Organics (MRO)	150	50	mg/Kg	1	12/27/2022 8:04:21 PM
Surr: DNOP	116	21-129	%Rec	1	12/27/2022 8:04:21 PM
EPA METHOD 8015D: GASOLINE RANGE					Analyst: NSB
Gasoline Range Organics (GRO)	ND	17	mg/Kg	5	12/21/2022 1:18:15 AM
Surr: BFB	82.8	37.7-212	%Rec	5	12/21/2022 1:18:15 AM
EPA METHOD 8021B: VOLATILES					Analyst: NSB
Benzene	ND	0.086	mg/Kg	5	12/21/2022 1:18:15 AM
Toluene	ND	0.17	mg/Kg	5	12/21/2022 1:18:15 AM
Ethylbenzene	ND	0.17	mg/Kg	5	12/21/2022 1:18:15 AM
Xylenes, Total	ND	0.35	mg/Kg	5	12/21/2022 1:18:15 AM
Surr: 4-Bromofluorobenzene	83.4	70-130	%Rec	5	12/21/2022 1:18:15 AM
EPA METHOD 300.0: ANIONS					Analyst: <b>JMT</b>
Chloride	ND	60	mg/Kg	20	12/20/2022 10:00:31 PM

Refer to the QC Summary report and sample login checklist for flagged QC data and preservation information.

Qualifiers:

- Value exceeds Maximum Contaminant Level.
- D Sample Diluted Due to Matrix
- Н Holding times for preparation or analysis exceeded
- ND Not Detected at the Reporting Limit
- Practical Quanitative Limit
- % Recovery outside of standard limits. If undiluted results may be estimated.
- Analyte detected in the associated Method Blank
- Above Quantitation Range/Estimated Value Ε
- J Analyte detected below quantitation limits
- Sample pH Not In Range
- RL Reporting Limit

Page 1 of 9

Date Reported: 12/30/2022

### Hall Environmental Analysis Laboratory, Inc.

**CLIENT: EOG** Client Sample ID: BS22-03 4ft

**Project:** Kleeman PB Battery Collection Date: 12/16/2022 12:05:00 PM 2212B21-002 Lab ID: Matrix: MEOH (SOIL) **Received Date:** 12/20/2022 7:50:00 AM

Analyses	Result	RL (	Qual	Units	DF	Date Analyzed
EPA METHOD 8015M/D: DIESEL RANGE ORG	SANICS					Analyst: <b>DGH</b>
Diesel Range Organics (DRO)	510	300		mg/Kg	20	12/22/2022 4:48:56 AM
Motor Oil Range Organics (MRO)	1000	990		mg/Kg	20	12/22/2022 4:48:56 AM
Surr: DNOP	0	21-129	S	%Rec	20	12/22/2022 4:48:56 AM
EPA METHOD 8015D: GASOLINE RANGE						Analyst: NSB
Gasoline Range Organics (GRO)	ND	17		mg/Kg	5	12/21/2022 2:27:53 AM
Surr: BFB	83.0	37.7-212		%Rec	5	12/21/2022 2:27:53 AM
EPA METHOD 8021B: VOLATILES						Analyst: NSB
Benzene	ND	0.085		mg/Kg	5	12/21/2022 2:27:53 AM
Toluene	ND	0.17		mg/Kg	5	12/21/2022 2:27:53 AM
Ethylbenzene	ND	0.17		mg/Kg	5	12/21/2022 2:27:53 AM
Xylenes, Total	ND	0.34		mg/Kg	5	12/21/2022 2:27:53 AM
Surr: 4-Bromofluorobenzene	84.6	70-130		%Rec	5	12/21/2022 2:27:53 AM
EPA METHOD 300.0: ANIONS						Analyst: <b>JMT</b>
Chloride	ND	60		mg/Kg	20	12/20/2022 10:12:56 PM

Refer to the QC Summary report and sample login checklist for flagged QC data and preservation information.

Qualifiers:

- Value exceeds Maximum Contaminant Level.
- D Sample Diluted Due to Matrix
- Н Holding times for preparation or analysis exceeded
- ND Not Detected at the Reporting Limit
- Practical Quanitative Limit
- % Recovery outside of standard limits. If undiluted results may be estimated.
- Analyte detected in the associated Method Blank
- Above Quantitation Range/Estimated Value Ε
- J Analyte detected below quantitation limits
- Sample pH Not In Range
- RL

Reporting Limit

Page 2 of 9

Date Reported: 12/30/2022

### Hall Environmental Analysis Laboratory, Inc.

CLIENT: EOG Client Sample ID: BS22-04 4ft

 Project:
 Kleeman PB Battery
 Collection Date: 12/16/2022 12:10:00 PM

 Lab ID:
 2212B21-003
 Matrix: MEOH (SOIL)
 Received Date: 12/20/2022 7:50:00 AM

Analyses	Result	RL Qu	al Units	DF	Date Analyzed
EPA METHOD 8015M/D: DIESEL RANGE ORG	ANICS				Analyst: <b>DGH</b>
Diesel Range Organics (DRO)	240	14	mg/Kg	1	12/27/2022 8:36:07 PM
Motor Oil Range Organics (MRO)	390	48	mg/Kg	1	12/27/2022 8:36:07 PM
Surr: DNOP	119	21-129	%Rec	1	12/27/2022 8:36:07 PM
EPA METHOD 8015D: GASOLINE RANGE					Analyst: NSB
Gasoline Range Organics (GRO)	ND	14	mg/Kg	5	12/21/2022 3:37:27 AM
Surr: BFB	81.3	37.7-212	%Rec	5	12/21/2022 3:37:27 AM
EPA METHOD 8021B: VOLATILES					Analyst: NSB
Benzene	ND	0.069	mg/Kg	5	12/21/2022 3:37:27 AM
Toluene	ND	0.14	mg/Kg	5	12/21/2022 3:37:27 AM
Ethylbenzene	ND	0.14	mg/Kg	5	12/21/2022 3:37:27 AM
Xylenes, Total	ND	0.28	mg/Kg	5	12/21/2022 3:37:27 AM
Surr: 4-Bromofluorobenzene	83.2	70-130	%Rec	5	12/21/2022 3:37:27 AM
EPA METHOD 300.0: ANIONS					Analyst: <b>JMT</b>
Chloride	ND	60	mg/Kg	20	12/20/2022 10:25:20 PM

Refer to the QC Summary report and sample login checklist for flagged QC data and preservation information.

Qualifiers:

Value exceeds Maximum Contaminant Level.

D Sample Diluted Due to Matrix

H Holding times for preparation or analysis exceeded

ND Not Detected at the Reporting Limit

PQL Practical Quanitative Limit

S % Recovery outside of standard limits. If undiluted results may be estimated.

B Analyte detected in the associated Method Blank

E Above Quantitation Range/Estimated Value

J Analyte detected below quantitation limits

P Sample pH Not In Range

RL Reporting Limit

Page 3 of 9

Date Reported: 12/30/2022

### Hall Environmental Analysis Laboratory, Inc.

CLIENT: EOG Client Sample ID: BS22-05 4ft

 Project:
 Kleeman PB Battery
 Collection Date: 12/16/2022 12:15:00 PM

 Lab ID:
 2212B21-004
 Matrix: MEOH (SOIL)
 Received Date: 12/20/2022 7:50:00 AM

Analyses	Result	RL Qu	al Units	DF	Date Analyzed
EPA METHOD 8015M/D: DIESEL RANGE ORG	GANICS				Analyst: <b>DGH</b>
Diesel Range Organics (DRO)	290	14	mg/Kg	1	12/27/2022 9:07:55 PM
Motor Oil Range Organics (MRO)	600	48	mg/Kg	1	12/27/2022 9:07:55 PM
Surr: DNOP	126	21-129	%Rec	1	12/27/2022 9:07:55 PM
EPA METHOD 8015D: GASOLINE RANGE					Analyst: NSB
Gasoline Range Organics (GRO)	ND	17	mg/Kg	5	12/21/2022 4:00:35 AM
Surr: BFB	82.8	37.7-212	%Rec	5	12/21/2022 4:00:35 AM
EPA METHOD 8021B: VOLATILES					Analyst: NSB
Benzene	ND	0.084	mg/Kg	5	12/21/2022 4:00:35 AM
Toluene	ND	0.17	mg/Kg	5	12/21/2022 4:00:35 AM
Ethylbenzene	ND	0.17	mg/Kg	5	12/21/2022 4:00:35 AM
Xylenes, Total	ND	0.34	mg/Kg	5	12/21/2022 4:00:35 AM
Surr: 4-Bromofluorobenzene	84.1	70-130	%Rec	5	12/21/2022 4:00:35 AM
EPA METHOD 300.0: ANIONS					Analyst: <b>JMT</b>
Chloride	ND	60	mg/Kg	20	12/20/2022 10:37:44 PM

Refer to the QC Summary report and sample login checklist for flagged QC data and preservation information.

Qualifiers:

- Value exceeds Maximum Contaminant Level.
- D Sample Diluted Due to Matrix
- H Holding times for preparation or analysis exceeded
- ND Not Detected at the Reporting Limit
- PQL Practical Quanitative Limit
- S % Recovery outside of standard limits. If undiluted results may be estimated.
- B Analyte detected in the associated Method Blank
- E Above Quantitation Range/Estimated Value
- J Analyte detected below quantitation limits
- P Sample pH Not In Range
- RL Reporting Limit

Page 4 of 9

Date Reported: 12/30/2022

### Hall Environmental Analysis Laboratory, Inc.

CLIENT: EOG Client Sample ID: BS22-06 4ft

 Project:
 Kleeman PB Battery
 Collection Date: 12/16/2022 12:20:00 PM

 Lab ID:
 2212B21-005
 Matrix: MEOH (SOIL)
 Received Date: 12/20/2022 7:50:00 AM

Analyses	Result	RL Qu	al Units	DF	Date Analyzed
EPA METHOD 8015M/D: DIESEL RANGE ORG	GANICS				Analyst: <b>DGH</b>
Diesel Range Organics (DRO)	270	14	mg/Kg	1	12/27/2022 9:39:43 PM
Motor Oil Range Organics (MRO)	690	48	mg/Kg	1	12/27/2022 9:39:43 PM
Surr: DNOP	115	21-129	%Rec	1	12/27/2022 9:39:43 PM
EPA METHOD 8015D: GASOLINE RANGE					Analyst: NSB
Gasoline Range Organics (GRO)	ND	17	mg/Kg	5	12/21/2022 4:23:44 AM
Surr: BFB	82.2	37.7-212	%Rec	5	12/21/2022 4:23:44 AM
EPA METHOD 8021B: VOLATILES					Analyst: NSB
Benzene	ND	0.083	mg/Kg	5	12/21/2022 4:23:44 AM
Toluene	ND	0.17	mg/Kg	5	12/21/2022 4:23:44 AM
Ethylbenzene	ND	0.17	mg/Kg	5	12/21/2022 4:23:44 AM
Xylenes, Total	ND	0.33	mg/Kg	5	12/21/2022 4:23:44 AM
Surr: 4-Bromofluorobenzene	83.7	70-130	%Rec	5	12/21/2022 4:23:44 AM
EPA METHOD 300.0: ANIONS					Analyst: <b>JMT</b>
Chloride	ND	60	mg/Kg	20	12/20/2022 10:50:09 PM

Refer to the QC Summary report and sample login checklist for flagged QC data and preservation information.

Qualifiers:

- Value exceeds Maximum Contaminant Level.
- D Sample Diluted Due to Matrix
- H Holding times for preparation or analysis exceeded
- ND Not Detected at the Reporting Limit
- PQL Practical Quanitative Limit
- S % Recovery outside of standard limits. If undiluted results may be estimated.
- B Analyte detected in the associated Method Blank
- E Above Quantitation Range/Estimated Value
- J Analyte detected below quantitation limits
- P Sample pH Not In Range
- RL Reporting Limit

popular Not In Range Page 5 of 9

#### Hall Environmental Analysis Laboratory, Inc.

WO#: **2212B21** 

30-Dec-22

Client: EOG

**Project:** Kleeman PB Battery

Sample ID: MB-72237 SampType: mblk TestCode: EPA Method 300.0: Anions

Client ID: PBS Batch ID: 72237 RunNo: 93446

Prep Date: 12/20/2022 Analysis Date: 12/20/2022 SeqNo: 3370463 Units: mg/Kg

Analyte Result PQL SPK value SPK Ref Val %REC LowLimit HighLimit %RPD RPDLimit Qual

Chloride ND 1.5

Sample ID: LCS-72237 SampType: Ics TestCode: EPA Method 300.0: Anions

Client ID: LCSS Batch ID: 72237 RunNo: 93446

Prep Date: 12/20/2022 Analysis Date: 12/20/2022 SeqNo: 3370464 Units: mg/Kg

Analyte Result PQL SPK value SPK Ref Val %REC LowLimit HighLimit %RPD RPDLimit Qual

Chloride 14 1.5 15.00 0 96.5 90 110

#### Qualifiers:

Value exceeds Maximum Contaminant Level.

D Sample Diluted Due to Matrix

H Holding times for preparation or analysis exceeded

ND Not Detected at the Reporting Limit

PQL Practical Quantitative Limit

S % Recovery outside of standard limits. If undiluted results may be estimated.

B Analyte detected in the associated Method Blank

E Above Quantitation Range/Estimated Value

J Analyte detected below quantitation limits

P Sample pH Not In Range

RL Reporting Limit

Page 6 of 9

### Hall Environmental Analysis Laboratory, Inc.

11

2212B21 30-Dec-22

WO#:

Client: EOG

Surr: DNOP

**Project:** Kleeman PB Battery

Sample ID: LCS-72228	SampT	ype: <b>LC</b>	S	TestCode: EPA Method 8015M/D: Diesel Range Organics										
Client ID: LCSS	Batch	n ID: <b>72</b> 2	228	F	RunNo: 9:	3461								
Prep Date: 12/20/2022	Analysis D	ate: 12	/22/2022	5	SeqNo: 3	372867	Units: mg/Kg							
Analyte	Result	PQL	SPK value	SPK Ref Val	%REC	LowLimit	HighLimit	%RPD	RPDLimit	Qual				
Diesel Range Organics (DRO)	46	15	50.00	0	92.5	64.4	127							
Surr: DNOP	6.2	6.2 5.000			125	21	129							

Sample ID: MB-72228	SampT	ype: <b>ME</b>	BLK	TestCode: EPA Method 8015M/D: Diesel Range Organics										
Client ID: PBS	Batch	ID: <b>722</b>	228	F	RunNo: 93	3461								
Prep Date: 12/20/2022	Analysis D	ate: <b>12</b>	/22/2022	5	SeqNo: 33	372868	Units: mg/Kg							
Analyte	Result	PQL	SPK value	SPK Ref Val	%REC	LowLimit	HighLimit	%RPD	RPDLimit	Qual				
Diesel Range Organics (DRO)	ND	15												
Motor Oil Range Organics (MRO)	ge Organics (MRO) ND 50													

110

129

10.00

#### Qualifiers:

- Value exceeds Maximum Contaminant Level.
- D Sample Diluted Due to Matrix
- H Holding times for preparation or analysis exceeded
- ND Not Detected at the Reporting Limit
- PQL Practical Quanitative Limit
- B Analyte detected in the associated Method Blank
- E Above Quantitation Range/Estimated Value
- J Analyte detected below quantitation limits
- P Sample pH Not In Range
- RL Reporting Limit

Page 7 of 9

#### Hall Environmental Analysis Laboratory, Inc.

WO#: **2212B21** 

30-Dec-22

Client: EOG

**Project:** Kleeman PB Battery

Sample ID: mb SampType: MBLK TestCode: EPA Method 8015D: Gasoline Range

Client ID: PBS Batch ID: G93433 RunNo: 93433

Prep Date: Analysis Date: 12/21/2022 SeqNo: 3369863 Units: mq/Kq

Analyte Result PQL SPK value SPK Ref Val %REC LowLimit HighLimit %RPD RPDLimit Qual

Gasoline Range Organics (GRO) ND 5.0

Surr: BFB 860 1000 86.3 37.7 212

Sample ID: 2.5ug gro Ics SampType: LCS TestCode: EPA Method 8015D: Gasoline Range

Client ID: LCSS Batch ID: G93433 RunNo: 93433

Prep Date: Analysis Date: 12/21/2022 SeqNo: 3369864 Units: mg/Kg

Analyte Result **PQL** SPK value SPK Ref Val %REC I owl imit HighLimit %RPD **RPDLimit** Qual Gasoline Range Organics (GRO) 23 25.00 92.1 72.3 137

Surr: BFB 1800 1000 180 37.7 212

Sample ID: 2212b21-001ams SampType: MS TestCode: EPA Method 8015D: Gasoline Range

Client ID: BS22-02 4ft Batch ID: G93433 RunNo: 93433

Prep Date: Analysis Date: 12/21/2022 SeqNo: 3369871 Units: mg/Kg

SPK value SPK Ref Val %REC %RPD **RPDLimit** Analyte Result POI LowLimit HighLimit Qual Gasoline Range Organics (GRO) 79 86.44 91.1 70 130

Surr: BFB 6200 3458 178 37.7 212

Sample ID: 2212b21-001amsd SampType: MSD TestCode: EPA Method 8015D: Gasoline Range

Client ID: BS22-02 4ft Batch ID: G93433 RunNo: 93433

Prep Date: Analysis Date: 12/21/2022 SeqNo: 3369872 Units: mg/Kg

Result PQL SPK value SPK Ref Val %REC LowLimit HighLimit %RPD **RPDLimit** Qual Gasoline Range Organics (GRO) 76 17 86.44 88.4 70 130 3.03 20 Surr: BFB 6100 3458 176 37.7 212 0 0

#### Qualifiers:

Value exceeds Maximum Contaminant Level.

D Sample Diluted Due to Matrix

H Holding times for preparation or analysis exceeded

ND Not Detected at the Reporting Limit

PQL Practical Quanitative Limit

S % Recovery outside of standard limits. If undiluted results may be estimated.

B Analyte detected in the associated Method Blank

E Above Quantitation Range/Estimated Value

J Analyte detected below quantitation limits

P Sample pH Not In Range

RL Reporting Limit

Page 8 of 9

### Hall Environmental Analysis Laboratory, Inc.

WO#: **2212B21** 

30-Dec-22

Client: EOG

**Project:** Kleeman PB Battery

Sample ID: mb	Samp	Гуре: МЕ	BLK	Tes	tCode: EF						
Client ID: PBS	Batcl	h ID: <b>R9</b>	3433	F	RunNo: 93	3433					
Prep Date:	Analysis [	Date: 12	/21/2022	5	SeqNo: 33	369909	Units: mg/Kg				
Analyte	Result	PQL	SPK value	SPK Ref Val	%REC	LowLimit	HighLimit	%RPD	RPDLimit	Qual	
Benzene	ND	0.025									
Toluene	ND	0.050									
Ethylbenzene	ND	0.050									
Xylenes, Total	ND	0.10									
Surr: 4-Bromofluorobenzene	0.87		1.000		87.0	70	130				

Sample ID: 100ng btex lcs	Samp <sup>-</sup>	Type: <b>LC</b>	S	Tes						
Client ID: LCSS	Batc	h ID: <b>R9</b>	3433	F	RunNo: 9	3433				
Prep Date:	Analysis [	Date: <b>12</b>	/21/2022	9	SeqNo: 3	369910	Units: mg/K			
Analyte	Result	PQL	SPK value	SPK Ref Val	%REC	LowLimit	HighLimit	%RPD	RPDLimit	Qual
Benzene	0.92	0.025	1.000	0	91.5	80	120			
Toluene	0.93	0.050	1.000	0	93.4	80	120			
Ethylbenzene	0.92	0.050	1.000	0	92.5	80	120			
Xylenes, Total	2.8	2.8 0.10 3.000			92.7	80	120			
Surr: 4-Bromofluorobenzene	0.90		1.000		90.1	70	130			

Sample ID: 2212b21-002ams	s Samp	Туре: М	3	Tes	tCode: El	iles				
Client ID: BS22-03 4ft	Bato	ch ID: R9	3433	F	RunNo: 9					
Prep Date:	Analysis	Date: 12	2/21/2022	9	SeqNo: 3	369917	Units: mg/K	(g		
Analyte	Result	PQL	SPK value	SPK Ref Val	%REC	LowLimit	HighLimit	%RPD	RPDLimit	Qual
Benzene	3.0	0.085	3.415	0	88.3	68.8	120			
Toluene	3.1	0.17	3.415	0	90.7	73.6	124			
Ethylbenzene	3.0	0.17	3.415	0	89.1	72.7	129			
Xylenes, Total	9.1	9.1 0.34 10.25			89.1	75.7	126			
Surr: 4-Bromofluorobenzene	2.9		3.415		85.8	70	130			

Sample ID: 2212b21-002amsd	SampT	ype: MS	SD.	Tes	tCode: EF	les				
Client ID: BS22-03 4ft	Batcl	n ID: <b>R9</b> :	3433	F	RunNo: 93	3433				
Prep Date:	Analysis D	Date: <b>12</b>	/21/2022	5	SeqNo: 33	369918	Units: mg/K	g		
Analyte	Result	PQL	SPK value	SPK Ref Val	%REC	LowLimit	HighLimit	%RPD	RPDLimit	Qual
Benzene	3.0	0.085	3.415	0	87.6	68.8	120	0.807	20	
Toluene	3.1	0.17	3.415	0	90.1	73.6	124	0.719	20	
Ethylbenzene	3.1	0.17	3.415	0	89.6	72.7	129	0.515	20	
Xylenes, Total	9.2	0.34	10.25	0	89.5	75.7	126	0.414	20	
Surr: 4-Bromofluorobenzene	3.0 3.415				87.6	70	130	0	0	

#### Qualifiers:

Value exceeds Maximum Contaminant Level.

D Sample Diluted Due to Matrix

H Holding times for preparation or analysis exceeded

ND Not Detected at the Reporting Limit

PQL Practical Quanitative Limit

S % Recovery outside of standard limits. If undiluted results may be estimated.

B Analyte detected in the associated Method Blank

E Above Quantitation Range/Estimated Value

J Analyte detected below quantitation limits

P Sample pH Not In Range

RL Reporting Limit

Page 9 of 9



Hall Environmental Analysis Laboratory 4901 Hawkins NE Albuquerque, NM 87109

TEL: 505-345-3975 FAX: 505-345-4107 Website: www.hallenvironmental.com

## Sample Log-In Check List

Released to Imaging: 8/21/2023 7:13:24 AM

Client Name:	EOG Resou	ırces	Work	Order Num	ber: 2212B21		RcptNo:	1
Received By:	Sean Livir	ngston	12/20/2	022 7:50:00	O AM	S.L.	yol	
Completed By:	Sean Livir	ngston	12/20/2	022 8:36:04	4 AM	S-L. S-L	not	
Reviewed By:	Jn 12	120/22	2_			<i></i>		
Chain of Cust	tody							
1. Is Chain of Cu	stody compl	ete?			Yes 🗹	No 🗌	Not Present	
2. How was the s	sample deliv	ered?			Courier			
<u>Log In</u>					🗖	🗂	NA 🗆	
3. Was an attem	pt made to c	ool the samp	les?		Yes 🗹	No 🗌	na 🗆	
4. Were all samp	les received	at a tempera	ture of >0° C	to 6.0°C	Yes 🗹	No 🗌	na 🗆	
5. Sample(s) in p	oroper contai	ner(s)?			Yes 🗹	No 🗌		
6. Sufficient samp	ple volume fo	or indicated te	est(s)?		Yes 🗹	No 🗌		
7. Are samples (e	except VOA	and ONG) pro	perly preserve	ed?	Yes 🗹	No 🗌		
8. Was preservat	ive added to	bottles?			Yes 🗌	No 🗹	na 🗆	
9. Received at lea	ast 1 vial witi	n headspace	<1/4" for AQ V	OA?	Yes 🗌	No 🗆	NA 🗹	
10. Were any sam	ple containe	ers received b	roken?		Yes 🗌	No 🗹	# of preserved	
11. Does paperwo			)		Yes 🗹	No 🗆	bottles checked for pH:	>12 unless noted)
2 Are matrices o	orrectly iden	tified on Chai	n of Custody?		Yes 🗹	No 🗌	Adjusted?	
13. Is it clear what	analyses we	ere requested	?		Yes 🗹	No 🗌	/ ,	(M) ( 1 ) ( )
14. Were all holdin (If no, notify cu	-				Yes 🗹	No 🗆	Checked by:	WU 12-20
Special Handli	ng (if app	licable)						
15. Was client not	tified of all di	screpancies v	vith this order?	>	Yes 🗌	No 🗌	NA 🗹	
Person I	Notified:			Date	:			
By Who				Via:	eMail [	] Phone [] Fax	☐ In Person	
Regardii Client In	ng: structions:							
16. Additional ren	narks:							1
17. <u>Cooler Inforr</u>	nation							
Cooler No	Temp °C	Condition	Seal Intact	Seal No	Seal Date	Signed By	Assessment	
1	0.4	Good	***			-		

	HALL ENVIRONMENTAL	Mari Pollondizonandol com	www.nailenviionmentai.com 4901 Hawkins NE - Albuquerque NM 87109		Analysis	†C	PO¢, Se PCB's D / MRG	8082   (8082   (1)	CB(CGB(CGB)	eticio ethoo 831 Met r, No r, No A)	6ТЕХ) 8081 Ре 8081 Ре РАНѕ Бу RCRA 8 (С), F, В 8250 (V) 8250 (У)	\rightarrow \right		>	>	\rightarrow \frac{1}{2}				Remarks: C.C. Nichold Nothit	Gers EOG Resources	
Turn-Around Time:	□ Standard Rush		George Control	77.00	JUE-00125-15	Project Manager:	Michael Noffitt	wiguez	olers:	(Including CF): 0, U ±0=0, U (°C)	Container Preservative HEAL No.	402 Du 100	2+ 402pv 100	409pox 1CC	Mogran 100	the ox 100 ox 1			Ī	Via: Uate lime	Via: Date Time	XX Confirm (2/19/41)
Chain-of-Custody Record	Client: EOG (RSOUNCES	(Nortex)	Mailing Address:		Phone #:	email or Fax#:	QA/QC Package:  Standard   Level 4 (Full Validation)	Accreditation:   Az Compliance  NELAC	□ EDD (Type)		Date Time Matrix Sample Name	12:00/20:1	14/10 1205 2011 8522-03 UR	15:10 50il B502-	146 12:15 50:1 8572-05 YG	17/10 12:30 Doi 1 8522-06 4/51			Date: Time: Belinarijshed hv.	080109	Rel	INTER 1900 WHILE

Released to Imaging: 8/21/2023 7:13:24 AM

### Hall Environmental Analysis Laboratory, Inc.

Date Reported:

CLIENT: Vertex Resources Services, Inc.

Client Sample ID: WS22-02 2ft

 Project:
 Kleeman PB Battery
 Collection Date: 12/19/2022 10:30:00 AM

 Lab ID:
 2212B88-001
 Matrix: MEOH (SOIL)
 Received Date: 12/21/2022 7:20:00 AM

Analyses	Result	RL Qu	al Units	DF	Date Analyzed
EPA METHOD 8015M/D: DIESEL RANGE OR	GANICS				Analyst: <b>JME</b>
Diesel Range Organics (DRO)	ND	14	mg/Kg	1	12/21/2022 11:34:34 AM
Motor Oil Range Organics (MRO)	ND	46	mg/Kg	1	12/21/2022 11:34:34 AM
Surr: DNOP	110	21-129	%Rec	1	12/21/2022 11:34:34 AM
EPA METHOD 8015D: GASOLINE RANGE					Analyst: NSB
Gasoline Range Organics (GRO)	ND	3.0	mg/Kg	1	12/21/2022 12:24:04 PM
Surr: BFB	89.5	37.7-212	%Rec	1	12/21/2022 12:24:04 PM
EPA METHOD 8021B: VOLATILES					Analyst: NSB
Benzene	ND	0.015	mg/Kg	1	12/21/2022 12:24:04 PM
Toluene	ND	0.030	mg/Kg	1	12/21/2022 12:24:04 PM
Ethylbenzene	ND	0.030	mg/Kg	1	12/21/2022 12:24:04 PM
Xylenes, Total	ND	0.060	mg/Kg	1	12/21/2022 12:24:04 PM
Surr: 4-Bromofluorobenzene	87.4	70-130	%Rec	1	12/21/2022 12:24:04 PM
EPA METHOD 300.0: ANIONS					Analyst: MRA
Chloride	ND	60	mg/Kg	20	12/21/2022 10:43:42 PM

Refer to the QC Summary report and sample login checklist for flagged QC data and preservation information.

Qualifiers:

Value exceeds Maximum Contaminant Level.

D Sample Diluted Due to Matrix

H Holding times for preparation or analysis exceeded

ND Not Detected at the Reporting Limit

PQL Practical Quanitative Limit

B Analyte detected in the associated Method Blank

E Above Quantitation Range/Estimated Value

J Analyte detected below quantitation limits

P Sample pH Not In Range

RL Reporting Limit

Page 1 of 0

### Hall Environmental Analysis Laboratory, Inc.

Date Reported:

CLIENT: Vertex Resources Services, Inc.

Client Sample ID: WS22-02 4ft

 Project:
 Kleeman PB Battery
 Collection Date: 12/19/2022 10:35:00 AM

 Lab ID:
 2212B88-002
 Matrix: MEOH (SOIL)
 Received Date: 12/21/2022 7:20:00 AM

Analyses	Result	RL Qu	al Units	DF	Date Analyzed
EPA METHOD 8015M/D: DIESEL RANGE OR		Analyst: <b>JME</b>			
Diesel Range Organics (DRO)	22	14	mg/Kg	1	12/21/2022 11:48:10 AM
Motor Oil Range Organics (MRO)	ND	46	mg/Kg	1	12/21/2022 11:48:10 AM
Surr: DNOP	106	21-129	%Rec	1	12/21/2022 11:48:10 AM
EPA METHOD 8015D: GASOLINE RANGE					Analyst: NSB
Gasoline Range Organics (GRO)	ND	3.8	mg/Kg	1	12/21/2022 3:09:58 PM
Surr: BFB	91.3	37.7-212	%Rec	1	12/21/2022 3:09:58 PM
EPA METHOD 8021B: VOLATILES					Analyst: NSB
Benzene	ND	0.019	mg/Kg	1	12/21/2022 3:09:58 PM
Toluene	ND	0.038	mg/Kg	1	12/21/2022 3:09:58 PM
Ethylbenzene	ND	0.038	mg/Kg	1	12/21/2022 3:09:58 PM
Xylenes, Total	ND	0.076	mg/Kg	1	12/21/2022 3:09:58 PM
Surr: 4-Bromofluorobenzene	88.1	70-130	%Rec	1	12/21/2022 3:09:58 PM
EPA METHOD 300.0: ANIONS					Analyst: MRA
Chloride	ND	60	mg/Kg	20	12/21/2022 10:56:07 PM

Refer to the QC Summary report and sample login checklist for flagged QC data and preservation information.

Qualifiers:

- Value exceeds Maximum Contaminant Level.
- D Sample Diluted Due to Matrix
- H Holding times for preparation or analysis exceeded
- ND Not Detected at the Reporting Limit
- PQL Practical Quanitative Limit
- B Analyte detected in the associated Method Blank
- E Above Quantitation Range/Estimated Value
- J Analyte detected below quantitation limits
- P Sample pH Not In Range
- RL Reporting Limit

Page 2 of 0



Hall Environmental Analysis Laboratory 4901 Hawkins NE Albuquerque, NM 87109 TEL: 505-345-3975 FAX: 505-345-4107 Website: www.hallenvironmental.com

January 03, 2023

Chance Dixon
Vertex Resources Services, Inc.
3101 Boyd Drive
Carlsbad, NM 88220
TEL: (505) 506-0040

FAX

RE: Kleeman PB OrderNo.: 2212D98

#### Dear Chance Dixon:

Hall Environmental Analysis Laboratory received 11 sample(s) on 12/28/2022 for the analyses presented in the following report.

These were analyzed according to EPA procedures or equivalent. To access our accredited tests please go to www.hallenvironmental.com or the state specific web sites. In order to properly interpret your results, it is imperative that you review this report in its entirety. See the sample checklist and/or the Chain of Custody for information regarding the sample receipt temperature and preservation. Data qualifiers or a narrative will be provided if the sample analysis or analytical quality control parameters require a flag. When necessary, data qualifiers are provided on both the sample analysis report and the QC summary report, both sections should be reviewed. All samples are reported, as received, unless otherwise indicated. Lab measurement of analytes considered field parameters that require analysis within 15 minutes of sampling such as pH and residual chlorine are qualified as being analyzed outside of the recommended holding time.

Please don't hesitate to contact HEAL for any additional information or clarifications.

ADHS Cert #AZ0682 -- NMED-DWB Cert #NM9425 -- NMED-Micro Cert #NM0901

Sincerely,

Andy Freeman

Laboratory Manager

Indes

4901 Hawkins NE

Albuquerque, NM 87109

Date Reported: 1/3/2023

### Hall Environmental Analysis Laboratory, Inc.

CLIENT: Vertex Resources Services, Inc.

Client Sample ID: WS22-05 0-4ft

 Project:
 Kleeman PB
 Collection Date: 12/22/2022 12:00:00 PM

 Lab ID:
 2212D98-001
 Matrix: MEOH (SOIL)
 Received Date: 12/28/2022 6:50:00 AM

Analyses	Result	RL Qu	al Units	DF	Date Analyzed
EPA METHOD 8015M/D: DIESEL RANGE ORG	SANICS				Analyst: <b>DGH</b>
Diesel Range Organics (DRO)	ND	15	mg/Kg	1	12/28/2022 2:58:34 PM
Motor Oil Range Organics (MRO)	ND	49	mg/Kg	1	12/28/2022 2:58:34 PM
Surr: DNOP	99.8	21-129	%Rec	1	12/28/2022 2:58:34 PM
EPA METHOD 8015D: GASOLINE RANGE					Analyst: NSB
Gasoline Range Organics (GRO)	ND	3.2	mg/Kg	1	12/28/2022 4:09:12 PM
Surr: BFB	93.8	37.7-212	%Rec	1	12/28/2022 4:09:12 PM
EPA METHOD 8021B: VOLATILES					Analyst: NSB
Benzene	ND	0.016	mg/Kg	1	12/28/2022 4:09:12 PM
Toluene	ND	0.032	mg/Kg	1	12/28/2022 4:09:12 PM
Ethylbenzene	ND	0.032	mg/Kg	1	12/28/2022 4:09:12 PM
Xylenes, Total	ND	0.065	mg/Kg	1	12/28/2022 4:09:12 PM
Surr: 4-Bromofluorobenzene	88.4	70-130	%Rec	1	12/28/2022 4:09:12 PM
EPA METHOD 300.0: ANIONS					Analyst: <b>JTT</b>
Chloride	ND	60	mg/Kg	20	12/29/2022 12:40:35 PM

Refer to the QC Summary report and sample login checklist for flagged QC data and preservation information.

Qualifiers:

- Value exceeds Maximum Contaminant Level.
- D Sample Diluted Due to Matrix
- H Holding times for preparation or analysis exceeded
- ND Not Detected at the Reporting Limit
- PQL Practical Quanitative Limit
- S % Recovery outside of standard limits. If undiluted results may be estimated.
- B Analyte detected in the associated Method Blank
- E Above Quantitation Range/Estimated Value
- J Analyte detected below quantitation limits
- P Sample pH Not In Range
- RL Reporting Limit

Page 1 of 17

Date Reported: 1/3/2023

### Hall Environmental Analysis Laboratory, Inc.

CLIENT: Vertex Resources Services, Inc.

Client Sample ID: WS22-06 0-4ft

 Project:
 Kleeman PB
 Collection Date: 12/22/2022 12:05:00 PM

 Lab ID:
 2212D98-002
 Matrix: MEOH (SOIL)
 Received Date: 12/28/2022 6:50:00 AM

Analyses	Result	RL Qu	al Units	DF	Date Analyzed
EPA METHOD 8015M/D: DIESEL RANGE ORG	ANICS				Analyst: <b>DGH</b>
Diesel Range Organics (DRO)	ND	14	mg/Kg	1	12/28/2022 3:30:43 PM
Motor Oil Range Organics (MRO)	ND	48	mg/Kg	1	12/28/2022 3:30:43 PM
Surr: DNOP	101	21-129	%Rec	1	12/28/2022 3:30:43 PM
EPA METHOD 8015D: GASOLINE RANGE					Analyst: NSB
Gasoline Range Organics (GRO)	ND	3.0	mg/Kg	1	12/28/2022 4:32:48 PM
Surr: BFB	93.7	37.7-212	%Rec	1	12/28/2022 4:32:48 PM
EPA METHOD 8021B: VOLATILES					Analyst: NSB
Benzene	ND	0.015	mg/Kg	1	12/28/2022 4:32:48 PM
Toluene	ND	0.030	mg/Kg	1	12/28/2022 4:32:48 PM
Ethylbenzene	ND	0.030	mg/Kg	1	12/28/2022 4:32:48 PM
Xylenes, Total	ND	0.061	mg/Kg	1	12/28/2022 4:32:48 PM
Surr: 4-Bromofluorobenzene	87.2	70-130	%Rec	1	12/28/2022 4:32:48 PM
EPA METHOD 300.0: ANIONS					Analyst: <b>JTT</b>
Chloride	ND	60	mg/Kg	20	12/29/2022 1:17:48 PM

Refer to the QC Summary report and sample login checklist for flagged QC data and preservation information.

Qualifiers:

- Value exceeds Maximum Contaminant Level.
- D Sample Diluted Due to Matrix
- H Holding times for preparation or analysis exceeded
- ND Not Detected at the Reporting Limit
- PQL Practical Quanitative Limit
- S % Recovery outside of standard limits. If undiluted results may be estimated.
- B Analyte detected in the associated Method Blank
- E Above Quantitation Range/Estimated Value
- J Analyte detected below quantitation limits
- P Sample pH Not In Range
- RL Reporting Limit

Page 2 of 17

Hall Environmental Analysis Laboratory, Inc.

Date Reported: 1/3/2023

CLIENT: Vertex Resources Services, Inc.

Client Sample ID: WS22-07 0-4ft

 Project:
 Kleeman PB
 Collection Date: 12/22/2022 12:10:00 PM

 Lab ID:
 2212D98-003
 Matrix: MEOH (SOIL)
 Received Date: 12/28/2022 6:50:00 AM

Analyses	Result	RL Qu	al Units	DF	Date Analyzed
EPA METHOD 8015M/D: DIESEL RANGE ORG	ANICS				Analyst: <b>DGH</b>
Diesel Range Organics (DRO)	ND	15	mg/Kg	1	12/28/2022 3:41:23 PM
Motor Oil Range Organics (MRO)	ND	50	mg/Kg	1	12/28/2022 3:41:23 PM
Surr: DNOP	102	21-129	%Rec	1	12/28/2022 3:41:23 PM
EPA METHOD 8015D: GASOLINE RANGE					Analyst: NSB
Gasoline Range Organics (GRO)	ND	3.0	mg/Kg	1	12/28/2022 4:56:14 PM
Surr: BFB	95.3	37.7-212	%Rec	1	12/28/2022 4:56:14 PM
EPA METHOD 8021B: VOLATILES					Analyst: NSB
Benzene	ND	0.015	mg/Kg	1	12/28/2022 4:56:14 PM
Toluene	ND	0.030	mg/Kg	1	12/28/2022 4:56:14 PM
Ethylbenzene	ND	0.030	mg/Kg	1	12/28/2022 4:56:14 PM
Xylenes, Total	ND	0.060	mg/Kg	1	12/28/2022 4:56:14 PM
Surr: 4-Bromofluorobenzene	89.4	70-130	%Rec	1	12/28/2022 4:56:14 PM
EPA METHOD 300.0: ANIONS					Analyst: <b>JTT</b>
Chloride	ND	60	mg/Kg	20	12/29/2022 1:30:13 PM

Refer to the QC Summary report and sample login checklist for flagged QC data and preservation information.

Qualifiers:

- Value exceeds Maximum Contaminant Level.
- D Sample Diluted Due to Matrix
- H Holding times for preparation or analysis exceeded
- ND Not Detected at the Reporting Limit
- PQL Practical Quanitative Limit
- S % Recovery outside of standard limits. If undiluted results may be estimated.
- B Analyte detected in the associated Method Blank
- E Above Quantitation Range/Estimated Value
- J Analyte detected below quantitation limits
- P Sample pH Not In Range
- RL Reporting Limit

porting Limit Page 3 of 17

Date Reported: 1/3/2023

### Hall Environmental Analysis Laboratory, Inc.

**CLIENT:** Vertex Resources Services, Inc. Client Sample ID: WS22-16 4-10ft

 Project:
 Kleeman PB
 Collection Date: 12/22/2022 12:15:00 PM

 Lab ID:
 2212D98-004
 Matrix: MEOH (SOIL)
 Received Date: 12/28/2022 6:50:00 AM

Analyses	Result	RL Qu	al Units	DF	Date Analyzed
EPA METHOD 8015M/D: DIESEL RANGE OR	GANICS				Analyst: <b>DGH</b>
Diesel Range Organics (DRO)	41	14	mg/Kg	1	12/28/2022 3:52:04 PM
Motor Oil Range Organics (MRO)	ND	46	mg/Kg	1	12/28/2022 3:52:04 PM
Surr: DNOP	103	21-129	%Rec	1	12/28/2022 3:52:04 PM
EPA METHOD 8015D: GASOLINE RANGE					Analyst: NSB
Gasoline Range Organics (GRO)	ND	23	mg/Kg	5	12/28/2022 5:19:38 PM
Surr: BFB	96.9	37.7-212	%Rec	5	12/28/2022 5:19:38 PM
EPA METHOD 8021B: VOLATILES					Analyst: NSB
Benzene	ND	0.12	mg/Kg	5	12/28/2022 5:19:38 PM
Toluene	ND	0.23	mg/Kg	5	12/28/2022 5:19:38 PM
Ethylbenzene	ND	0.23	mg/Kg	5	12/28/2022 5:19:38 PM
Xylenes, Total	ND	0.46	mg/Kg	5	12/28/2022 5:19:38 PM
Surr: 4-Bromofluorobenzene	91.1	70-130	%Rec	5	12/28/2022 5:19:38 PM
EPA METHOD 300.0: ANIONS					Analyst: <b>JMT</b>
Chloride	3200	150	mg/Kg	50	12/29/2022 11:19:35 AM

Refer to the QC Summary report and sample login checklist for flagged QC data and preservation information.

Qualifiers:

- Value exceeds Maximum Contaminant Level.
- D Sample Diluted Due to Matrix
- H Holding times for preparation or analysis exceeded
- ND Not Detected at the Reporting Limit
- PQL Practical Quanitative Limit
- S % Recovery outside of standard limits. If undiluted results may be estimated.
- B Analyte detected in the associated Method Blank
- E Above Quantitation Range/Estimated Value
- J Analyte detected below quantitation limits
- P Sample pH Not In Range
- RL Reporting Limit

Page 4 of 17

Date Reported: 1/3/2023

### Hall Environmental Analysis Laboratory, Inc.

**CLIENT:** Vertex Resources Services, Inc. Client Sample ID: WS22-17 4-10ft

 Project:
 Kleeman PB
 Collection Date: 12/22/2022 12:20:00 PM

 Lab ID:
 2212D98-005
 Matrix: MEOH (SOIL)
 Received Date: 12/28/2022 6:50:00 AM

Analyses	Result	RL Qu	al Units	DF	Date Analyzed
EPA METHOD 8015M/D: DIESEL RANGE OF	RGANICS				Analyst: <b>DGH</b>
Diesel Range Organics (DRO)	250	14	mg/Kg	1	12/28/2022 4:02:42 PM
Motor Oil Range Organics (MRO)	130	46	mg/Kg	1	12/28/2022 4:02:42 PM
Surr: DNOP	107	21-129	%Rec	1	12/28/2022 4:02:42 PM
EPA METHOD 8015D: GASOLINE RANGE					Analyst: NSB
Gasoline Range Organics (GRO)	ND	24	mg/Kg	5	12/28/2022 5:43:16 PM
Surr: BFB	93.8	37.7-212	%Rec	5	12/28/2022 5:43:16 PM
<b>EPA METHOD 8021B: VOLATILES</b>					Analyst: NSB
Benzene	ND	0.12	mg/Kg	5	12/28/2022 5:43:16 PM
Toluene	ND	0.24	mg/Kg	5	12/28/2022 5:43:16 PM
Ethylbenzene	ND	0.24	mg/Kg	5	12/28/2022 5:43:16 PM
Xylenes, Total	ND	0.49	mg/Kg	5	12/28/2022 5:43:16 PM
Surr: 4-Bromofluorobenzene	86.4	70-130	%Rec	5	12/28/2022 5:43:16 PM
EPA METHOD 300.0: ANIONS					Analyst: NAI
Chloride	630	60	mg/Kg	20	12/28/2022 8:25:06 PM

Refer to the QC Summary report and sample login checklist for flagged QC data and preservation information.

Qualifiers:

- Value exceeds Maximum Contaminant Level.
- D Sample Diluted Due to Matrix
- H Holding times for preparation or analysis exceeded
- ND Not Detected at the Reporting Limit
- PQL Practical Quanitative Limit
- S % Recovery outside of standard limits. If undiluted results may be estimated.
- B Analyte detected in the associated Method Blank
- E Above Quantitation Range/Estimated Value
- J Analyte detected below quantitation limits
- P Sample pH Not In Range
- RL Reporting Limit

Page 5 of 17

Date Reported: 1/3/2023

### Hall Environmental Analysis Laboratory, Inc.

**CLIENT:** Vertex Resources Services, Inc. Client Sample ID: WS22-18 4-10ft

 Project:
 Kleeman PB
 Collection Date: 12/22/2022 12:25:00 PM

 Lab ID:
 2212D98-006
 Matrix: MEOH (SOIL)
 Received Date: 12/28/2022 6:50:00 AM

Analyses	Result	RL Qu	al Units	DF	Date Analyzed
EPA METHOD 8015M/D: DIESEL RANGE ORG	ANICS				Analyst: <b>DGH</b>
Diesel Range Organics (DRO)	ND	13	mg/Kg	1	12/28/2022 4:13:19 PM
Motor Oil Range Organics (MRO)	ND	44	mg/Kg	1	12/28/2022 4:13:19 PM
Surr: DNOP	108	21-129	%Rec	1	12/28/2022 4:13:19 PM
EPA METHOD 8015D: GASOLINE RANGE					Analyst: NSB
Gasoline Range Organics (GRO)	ND	4.1	mg/Kg	1	12/29/2022 1:09:53 AM
Surr: BFB	94.1	37.7-212	%Rec	1	12/29/2022 1:09:53 AM
EPA METHOD 8021B: VOLATILES					Analyst: NSB
Benzene	ND	0.020	mg/Kg	1	12/29/2022 1:09:53 AM
Toluene	ND	0.041	mg/Kg	1	12/29/2022 1:09:53 AM
Ethylbenzene	ND	0.041	mg/Kg	1	12/29/2022 1:09:53 AM
Xylenes, Total	ND	0.081	mg/Kg	1	12/29/2022 1:09:53 AM
Surr: 4-Bromofluorobenzene	89.5	70-130	%Rec	1	12/29/2022 1:09:53 AM
EPA METHOD 300.0: ANIONS					Analyst: NAI
Chloride	590	60	mg/Kg	20	12/28/2022 8:37:31 PM

Refer to the QC Summary report and sample login checklist for flagged QC data and preservation information.

Qualifiers:

- Value exceeds Maximum Contaminant Level.
- D Sample Diluted Due to Matrix
- H Holding times for preparation or analysis exceeded
- ND Not Detected at the Reporting Limit
- PQL Practical Quanitative Limit
- S % Recovery outside of standard limits. If undiluted results may be estimated.
- B Analyte detected in the associated Method Blank
- E Above Quantitation Range/Estimated Value
- J Analyte detected below quantitation limits
- P Sample pH Not In Range
- RL Reporting Limit

ple pH Not In Range
Orting Limit Page 6 of 17

Date Reported: 1/3/2023

### Hall Environmental Analysis Laboratory, Inc.

**CLIENT:** Vertex Resources Services, Inc. Client Sample ID: WS22-19 4-10ft

 Project:
 Kleeman PB
 Collection Date: 12/22/2022 12:30:00 PM

 Lab ID:
 2212D98-007
 Matrix: MEOH (SOIL)
 Received Date: 12/28/2022 6:50:00 AM

Analyses	Result	RL Qu	al Units	DF	Date Analyzed
EPA METHOD 8015M/D: DIESEL RANGE ORG	SANICS				Analyst: <b>DGH</b>
Diesel Range Organics (DRO)	ND	15	mg/Kg	1	12/28/2022 4:24:45 PM
Motor Oil Range Organics (MRO)	ND	49	mg/Kg	1	12/28/2022 4:24:45 PM
Surr: DNOP	107	21-129	%Rec	1	12/28/2022 4:24:45 PM
EPA METHOD 8015D: GASOLINE RANGE					Analyst: NSB
Gasoline Range Organics (GRO)	ND	4.2	mg/Kg	1	12/29/2022 2:20:06 AM
Surr: BFB	91.8	37.7-212	%Rec	1	12/29/2022 2:20:06 AM
EPA METHOD 8021B: VOLATILES					Analyst: NSB
Benzene	ND	0.021	mg/Kg	1	12/29/2022 2:20:06 AM
Toluene	ND	0.042	mg/Kg	1	12/29/2022 2:20:06 AM
Ethylbenzene	ND	0.042	mg/Kg	1	12/29/2022 2:20:06 AM
Xylenes, Total	ND	0.084	mg/Kg	1	12/29/2022 2:20:06 AM
Surr: 4-Bromofluorobenzene	87.5	70-130	%Rec	1	12/29/2022 2:20:06 AM
EPA METHOD 300.0: ANIONS					Analyst: NAI
Chloride	130	59	mg/Kg	20	12/28/2022 8:49:56 PM

Refer to the QC Summary report and sample login checklist for flagged QC data and preservation information.

Qualifiers:

- Value exceeds Maximum Contaminant Level.
- D Sample Diluted Due to Matrix
- H Holding times for preparation or analysis exceeded
- ND Not Detected at the Reporting Limit
- PQL Practical Quanitative Limit
- S % Recovery outside of standard limits. If undiluted results may be estimated.
- B Analyte detected in the associated Method Blank
- E Above Quantitation Range/Estimated Value
- J Analyte detected below quantitation limits
- P Sample pH Not In Range
- RL Reporting Limit

Page 7 of 17

Date Reported: 1/3/2023

### Hall Environmental Analysis Laboratory, Inc.

CLIENT: Vertex Resources Services, Inc.

Client Sample ID: WS22-20 10-14ft

 Project:
 Kleeman PB
 Collection Date: 12/22/2022 12:35:00 PM

 Lab ID:
 2212D98-008
 Matrix: MEOH (SOIL)
 Received Date: 12/28/2022 6:50:00 AM

Analyses	Result	RL Qu	al Units	DF	Date Analyzed
EPA METHOD 8015M/D: DIESEL RANGE ORG	GANICS				Analyst: <b>DGH</b>
Diesel Range Organics (DRO)	36	15	mg/Kg	1	12/28/2022 4:35:22 PM
Motor Oil Range Organics (MRO)	ND	49	mg/Kg	1	12/28/2022 4:35:22 PM
Surr: DNOP	107	21-129	%Rec	1	12/28/2022 4:35:22 PM
EPA METHOD 8015D: GASOLINE RANGE					Analyst: NSB
Gasoline Range Organics (GRO)	ND	19	mg/Kg	5	12/29/2022 3:30:11 AM
Surr: BFB	91.9	37.7-212	%Rec	5	12/29/2022 3:30:11 AM
EPA METHOD 8021B: VOLATILES					Analyst: NSB
Benzene	ND	0.094	mg/Kg	5	12/29/2022 3:30:11 AM
Toluene	ND	0.19	mg/Kg	5	12/29/2022 3:30:11 AM
Ethylbenzene	ND	0.19	mg/Kg	5	12/29/2022 3:30:11 AM
Xylenes, Total	ND	0.38	mg/Kg	5	12/29/2022 3:30:11 AM
Surr: 4-Bromofluorobenzene	87.6	70-130	%Rec	5	12/29/2022 3:30:11 AM
EPA METHOD 300.0: ANIONS					Analyst: <b>JMT</b>
Chloride	2900	150	mg/Kg	50	12/29/2022 11:31:55 AM

Refer to the QC Summary report and sample login checklist for flagged QC data and preservation information.

Qualifiers:

- Value exceeds Maximum Contaminant Level.
- D Sample Diluted Due to Matrix
- H Holding times for preparation or analysis exceeded
- ND Not Detected at the Reporting Limit
- PQL Practical Quanitative Limit
- S % Recovery outside of standard limits. If undiluted results may be estimated.
- B Analyte detected in the associated Method Blank
- E Above Quantitation Range/Estimated Value
- J Analyte detected below quantitation limits
- P Sample pH Not In Range
- RL Reporting Limit

Page 8 of 17

Date Reported: 1/3/2023

### Hall Environmental Analysis Laboratory, Inc.

**CLIENT:** Vertex Resources Services, Inc. Client Sample ID: BS22-07 10ft

 Project:
 Kleeman PB
 Collection Date: 12/21/2022 10:00:00 AM

 Lab ID:
 2212D98-009
 Matrix: MEOH (SOIL)
 Received Date: 12/28/2022 6:50:00 AM

Analyses	Result	RL Qu	al Units	DF	Date Analyzed
EPA METHOD 8015M/D: DIESEL RANGE ORG	SANICS				Analyst: <b>DGH</b>
Diesel Range Organics (DRO)	32	15	mg/Kg	1	12/28/2022 4:46:00 PM
Motor Oil Range Organics (MRO)	ND	50	mg/Kg	1	12/28/2022 4:46:00 PM
Surr: DNOP	107	21-129	%Rec	1	12/28/2022 4:46:00 PM
EPA METHOD 8015D: GASOLINE RANGE					Analyst: NSB
Gasoline Range Organics (GRO)	ND	17	mg/Kg	5	12/29/2022 3:53:31 AM
Surr: BFB	91.6	37.7-212	%Rec	5	12/29/2022 3:53:31 AM
EPA METHOD 8021B: VOLATILES					Analyst: NSB
Benzene	ND	0.087	mg/Kg	5	12/29/2022 3:53:31 AM
Toluene	ND	0.17	mg/Kg	5	12/29/2022 3:53:31 AM
Ethylbenzene	ND	0.17	mg/Kg	5	12/29/2022 3:53:31 AM
Xylenes, Total	ND	0.35	mg/Kg	5	12/29/2022 3:53:31 AM
Surr: 4-Bromofluorobenzene	84.6	70-130	%Rec	5	12/29/2022 3:53:31 AM
EPA METHOD 300.0: ANIONS					Analyst: NAI
Chloride	120	60	mg/Kg	20	12/28/2022 9:14:45 PM

Refer to the QC Summary report and sample login checklist for flagged QC data and preservation information.

Qualifiers:

- Value exceeds Maximum Contaminant Level.
- D Sample Diluted Due to Matrix
- H Holding times for preparation or analysis exceeded
- ND Not Detected at the Reporting Limit
- PQL Practical Quanitative Limit
- S % Recovery outside of standard limits. If undiluted results may be estimated.
- B Analyte detected in the associated Method Blank
- E Above Quantitation Range/Estimated Value
- J Analyte detected below quantitation limits
- P Sample pH Not In Range
- RL Reporting Limit

ple pH Not In Range Page 9 of 17

Date Reported: 1/3/2023

### Hall Environmental Analysis Laboratory, Inc.

CLIENT: Vertex Resources Services, Inc.

Client Sample ID: BS22-08 14ft

 Project:
 Kleeman PB
 Collection Date: 12/21/2022 10:05:00 AM

 Lab ID:
 2212D98-010
 Matrix: MEOH (SOIL)
 Received Date: 12/28/2022 6:50:00 AM

Analyses	Result	RL Qu	al Units	DF	Date Analyzed
EPA METHOD 8015M/D: DIESEL RANGE ORG	GANICS				Analyst: <b>DGH</b>
Diesel Range Organics (DRO)	75	15	mg/Kg	1	12/28/2022 4:56:36 PM
Motor Oil Range Organics (MRO)	ND	48	mg/Kg	1	12/28/2022 4:56:36 PM
Surr: DNOP	107	21-129	%Rec	1	12/28/2022 4:56:36 PM
EPA METHOD 8015D: GASOLINE RANGE					Analyst: NSB
Gasoline Range Organics (GRO)	ND	20	mg/Kg	5	12/29/2022 4:16:49 AM
Surr: BFB	94.6	37.7-212	%Rec	5	12/29/2022 4:16:49 AM
EPA METHOD 8021B: VOLATILES					Analyst: NSB
Benzene	ND	0.098	mg/Kg	5	12/29/2022 4:16:49 AM
Toluene	ND	0.20	mg/Kg	5	12/29/2022 4:16:49 AM
Ethylbenzene	ND	0.20	mg/Kg	5	12/29/2022 4:16:49 AM
Xylenes, Total	ND	0.39	mg/Kg	5	12/29/2022 4:16:49 AM
Surr: 4-Bromofluorobenzene	87.5	70-130	%Rec	5	12/29/2022 4:16:49 AM
EPA METHOD 300.0: ANIONS					Analyst: NAI
Chloride	160	60	mg/Kg	20	12/28/2022 9:27:09 PM

Refer to the QC Summary report and sample login checklist for flagged QC data and preservation information.

Qualifiers:

- Value exceeds Maximum Contaminant Level.
- D Sample Diluted Due to Matrix
- H Holding times for preparation or analysis exceeded
- $ND \qquad Not \ Detected \ at \ the \ Reporting \ Limit$
- PQL Practical Quanitative Limit
- S % Recovery outside of standard limits. If undiluted results may be estimated.
- B Analyte detected in the associated Method Blank
- E Above Quantitation Range/Estimated Value
- J Analyte detected below quantitation limits
- P Sample pH Not In Range
- RL Reporting Limit

Page 10 of 17

Date Reported: 1/3/2023

### Hall Environmental Analysis Laboratory, Inc.

CLIENT: Vertex Resources Services, Inc.

Client Sample ID: BS22-01 4ft

 Project:
 Kleeman PB
 Collection Date: 12/22/2022 12:40:00 PM

 Lab ID:
 2212D98-011
 Matrix: MEOH (SOIL)
 Received Date: 12/28/2022 6:50:00 AM

Analyses	Result	RL Qu	al Units	DF	Date Analyzed
EPA METHOD 8015M/D: DIESEL RANGE ORG	ANICS				Analyst: <b>DGH</b>
Diesel Range Organics (DRO)	ND	15	mg/Kg	1	12/28/2022 5:07:10 PM
Motor Oil Range Organics (MRO)	ND	50	mg/Kg	1	12/28/2022 5:07:10 PM
Surr: DNOP	107	21-129	%Rec	1	12/28/2022 5:07:10 PM
EPA METHOD 8015D: GASOLINE RANGE					Analyst: NSB
Gasoline Range Organics (GRO)	ND	4.2	mg/Kg	1	12/29/2022 4:40:12 AM
Surr: BFB	90.7	37.7-212	%Rec	1	12/29/2022 4:40:12 AM
EPA METHOD 8021B: VOLATILES					Analyst: NSB
Benzene	ND	0.021	mg/Kg	1	12/29/2022 4:40:12 AM
Toluene	ND	0.042	mg/Kg	1	12/29/2022 4:40:12 AM
Ethylbenzene	ND	0.042	mg/Kg	1	12/29/2022 4:40:12 AM
Xylenes, Total	ND	0.083	mg/Kg	1	12/29/2022 4:40:12 AM
Surr: 4-Bromofluorobenzene	86.6	70-130	%Rec	1	12/29/2022 4:40:12 AM
EPA METHOD 300.0: ANIONS					Analyst: <b>JMT</b>
Chloride	840	60	mg/Kg	20	12/30/2022 3:02:22 AM

Refer to the QC Summary report and sample login checklist for flagged QC data and preservation information.

Qualifiers:

- Value exceeds Maximum Contaminant Level.
- D Sample Diluted Due to Matrix
- H Holding times for preparation or analysis exceeded
- $ND \qquad Not \ Detected \ at \ the \ Reporting \ Limit$
- PQL Practical Quanitative Limit
- S % Recovery outside of standard limits. If undiluted results may be estimated.
- B Analyte detected in the associated Method Blank
- E Above Quantitation Range/Estimated Value
- J Analyte detected below quantitation limits
- P Sample pH Not In Range
- RL Reporting Limit

Page 11 of 17

#### Hall Environmental Analysis Laboratory, Inc.

WO#: **2212D98** 

03-Jan-23

Client: Vertex Resources Services, Inc.

**Project:** Kleeman PB

Sample ID: MB-72355 SampType: mblk TestCode: EPA Method 300.0: Anions

Client ID: **PBS** Batch ID: **72355** RunNo: **93596** 

Prep Date: 12/28/2022 Analysis Date: 12/28/2022 SeqNo: 3378040 Units: mq/Kq

Analyte Result PQL SPK value SPK Ref Val %REC LowLimit HighLimit %RPD RPDLimit Qual

Chloride ND 1.5

Sample ID: LCS-72355 SampType: Ics TestCode: EPA Method 300.0: Anions

Client ID: LCSS Batch ID: 72355 RunNo: 93596

Prep Date: 12/28/2022 Analysis Date: 12/28/2022 SeqNo: 3378041 Units: mg/Kg

Analyte Result PQL SPK value SPK Ref Val %REC LowLimit HighLimit %RPD RPDLimit Qual

Chloride 14 1.5 15.00 0 92.8 90 110

Sample ID: MB-72348 SampType: mblk TestCode: EPA Method 300.0: Anions

Client ID: PBS Batch ID: 72348 RunNo: 93596

Prep Date: 12/28/2022 Analysis Date: 12/28/2022 SeqNo: 3378080 Units: mg/Kg

Analyte Result PQL SPK value SPK Ref Val %REC LowLimit HighLimit %RPD RPDLimit Qual

Chloride ND 1.5

Sample ID: LCS-72348 SampType: Ics TestCode: EPA Method 300.0: Anions

Client ID: LCSS Batch ID: 72348 RunNo: 93596

Prep Date: 12/28/2022 Analysis Date: 12/28/2022 SeqNo: 3378081 Units: mg/Kg

Analyte Result PQL SPK value SPK Ref Val %REC LowLimit HighLimit %RPD RPDLimit Qual

Chloride 14 1.5 15.00 0 94.6 90 110

Sample ID: MB-72363 SampType: mblk TestCode: EPA Method 300.0: Anions

Client ID: PBS Batch ID: 72363 RunNo: 93641

Prep Date: 12/28/2022 Analysis Date: 12/29/2022 SeqNo: 3379383 Units: mg/Kg

Analyte Result PQL SPK value SPK Ref Val %REC LowLimit HighLimit %RPD RPDLimit Qual

Chloride ND 1.5

Sample ID: LCS-72363 SampType: Ics TestCode: EPA Method 300.0: Anions

Client ID: LCSS Batch ID: 72363 RunNo: 93641

Prep Date: 12/28/2022 Analysis Date: 12/30/2022 SeqNo: 3379384 Units: mg/Kg

Analyte Result PQL SPK value SPK Ref Val %REC LowLimit HighLimit %RPD RPDLimit Qual

Chloride 14 1.5 15.00 0 95.1 90 110

#### Qualifiers:

Value exceeds Maximum Contaminant Level

D Sample Diluted Due to Matrix

H Holding times for preparation or analysis exceeded

ND Not Detected at the Reporting Limit

PQL Practical Quanitative Limit

B Analyte detected in the associated Method Blank

E Above Quantitation Range/Estimated Value

J Analyte detected below quantitation limits

P Sample pH Not In Range

RL Reporting Limit

Page 12 of 17

#### Hall Environmental Analysis Laboratory, Inc.

2212D98 03-Jan-23

WO#:

Client: Vertex Resources Services, Inc.

**Project:** Kleeman PB

Sample ID: LCS-72338 SampType: LCS TestCode: EPA Method 8015M/D: Diesel Range Organics Client ID: LCSS Batch ID: 72338 RunNo: 93583 Prep Date: 12/28/2022 Analysis Date: 12/28/2022 SeqNo: 3376644 Units: mq/Kq PQL SPK value SPK Ref Val %REC HighLimit %RPD **RPDLimit** Analyte Result LowLimit Qual Diesel Range Organics (DRO) 45 15 50.00 Λ 90.0 64.4 127 Surr: DNOP 4.6 5.000 92.9 21 129

 Surr: DNOP
 4.6
 5.000
 92.9
 21
 129

 Sample ID: MB-72338
 SampType: MBLK
 TestCode: EPA Method 8015M/D: Diesel Range Organics

Client ID: **PBS** Batch ID: **72338** RunNo: **93583** 

Prep Date: 12/28/2022 Analysis Date: 12/28/2022 SeqNo: 3376646 Units: mg/Kg

Analyte Result PQL SPK value SPK Ref Val %REC LowLimit HighLimit %RPD RPDLimit Qual

 Diesel Range Organics (DRO)
 ND
 15

 Motor Oil Range Organics (MRO)
 ND
 50

 Surr: DNOP
 8.6
 10.00
 86.4
 21
 129

Sample ID: 2212D98-001AMS SampType: MS TestCode: EPA Method 8015M/D: Diesel Range Organics

Client ID: WS22-05 0-4ft Batch ID: 72338 RunNo: 93583

Prep Date: 12/28/2022 Analysis Date: 12/28/2022 SeqNo: 3378440 Units: mg/Kg

Result PQL SPK value SPK Ref Val %REC LowLimit HighLimit %RPD **RPDLimit** Qual Diesel Range Organics (DRO) 45 14 48.12 0 93.7 36.1 154

Surr: DNOP 5.1 4.812 106 21 129

Sample ID: 2212D98-001AMSD SampType: MSD TestCode: EPA Method 8015M/D: Diesel Range Organics

Client ID: W\$22-05 0-4ft Batch ID: 72338 RunNo: 93583

Prep Date: 12/28/2022 Analysis Date: 12/28/2022 SeqNo: 3378441 Units: mg/Kg

%RPD Result PQL SPK value SPK Ref Val %REC LowLimit HighLimit **RPDLimit** Qual Analyte Diesel Range Organics (DRO) 46 14 48.03 0 94.8 36.1 154 1.01 33.9 Surr: DNOP 5.2 4.803 108 21 129 0 0

#### Qualifiers:

- Value exceeds Maximum Contaminant Level
- D Sample Diluted Due to Matrix
- H Holding times for preparation or analysis exceeded
- ND Not Detected at the Reporting Limit
- PQL Practical Quantitative Limit
- S % Recovery outside of standard limits. If undiluted results may be estimated.
- B Analyte detected in the associated Method Blank
- E Above Quantitation Range/Estimated Value
- J Analyte detected below quantitation limits
- P Sample pH Not In Range
- RL Reporting Limit

Page 13 of 17

#### Hall Environmental Analysis Laboratory, Inc.

WO#: **2212D98** 

03-Jan-23

Client: Vertex Resources Services, Inc.

**Project:** Kleeman PB

Sample ID: mb-72309 SampType: MBLK TestCode: EPA Method 8015D: Gasoline Range

Client ID: **PBS** Batch ID: **72309** RunNo: **93580** 

Prep Date: 12/23/2022 Analysis Date: 12/28/2022 SeqNo: 3377237 Units: mq/Kq

Analyte Result PQL SPK value SPK Ref Val %REC LowLimit HighLimit %RPD RPDLimit Qual

Gasoline Range Organics (GRO) ND 5.0

Surr: BFB 970 1000 96.9 37.7 212

Sample ID: Ics-72309 SampType: LCS TestCode: EPA Method 8015D: Gasoline Range

Client ID: LCSS Batch ID: 72309 RunNo: 93580

Prep Date: 12/23/2022 Analysis Date: 12/28/2022 SeqNo: 3377238 Units: mg/Kg

HighLimit Analyte Result PQL SPK value SPK Ref Val %REC LowLimit %RPD **RPDLimit** Qual Gasoline Range Organics (GRO) 26 5.0 25.00 O 103 72.3 137

Surr: BFB 1900 1000 194 37.7 212

Sample ID: mb SampType: MBLK TestCode: EPA Method 8015D: Gasoline Range

Client ID: PBS Batch ID: R93580 RunNo: 93580

Prep Date: Analysis Date: 12/28/2022 SeqNo: 3377272 Units: mg/Kg

Analyte Result PQL SPK value SPK Ref Val %REC LowLimit HighLimit %RPD RPDLimit Qual

Gasoline Range Organics (GRO) ND 5.0

Surr: BFB 970 1000 97.0 37.7 212

Sample ID: 2.5ug gro Ics SampType: LCS TestCode: EPA Method 8015D: Gasoline Range

Client ID: LCSS Batch ID: R93580 RunNo: 93580

Prep Date: Analysis Date: 12/28/2022 SeqNo: 3377273 Units: mq/Kq

SPK value SPK Ref Val %REC %RPD **RPDLimit** Analyte Result PQL LowLimit HighLimit Qual Gasoline Range Organics (GRO) 25 5.0 0 101 25.00 72.3 137

Surr: BFB 2000 1000 195 37.7 212

Sample ID: 2212d98-006ams SampType: MS TestCode: EPA Method 8015D: Gasoline Range

Client ID: WS22-18 4-10ft Batch ID: R93580 RunNo: 93580

Prep Date: Analysis Date: 12/29/2022 SeqNo: 3377283 Units: mg/Kg

Result **PQL** SPK value SPK Ref Val %REC LowLimit HighLimit %RPD **RPDLimit** Qual Gasoline Range Organics (GRO) 4.1 0 70 19 20.28 92.0 130 Surr: BFB 1500 811.0 184 37.7 212

Sample ID: 2212d98-006amsd SampType: MSD TestCode: EPA Method 8015D: Gasoline Range

Client ID: WS22-18 4-10ft Batch ID: R93580 RunNo: 93580

Prep Date: Analysis Date: 12/29/2022 SeqNo: 3377284 Units: mg/Kg

Analyte Result PQL SPK value SPK Ref Val %REC LowLimit HighLimit %RPD RPDLimit Qual

#### Qualifiers:

Value exceeds Maximum Contaminant Level

D Sample Diluted Due to Matrix

H Holding times for preparation or analysis exceeded

ND Not Detected at the Reporting Limit PQL Practical Quanitative Limit

S % Recovery outside of standard limits. If undiluted results may be estimated.

B Analyte detected in the associated Method Blank

E Above Quantitation Range/Estimated Value

J Analyte detected below quantitation limits

P Sample pH Not In Range

RL Reporting Limit

Page 14 of 17

### Hall Environmental Analysis Laboratory, Inc.

WO#: **2212D98 03-Jan-23** 

Client: Vertex Resources Services, Inc.

**Project:** Kleeman PB

Sample ID: 2212d98-006amsd SampType: MSD TestCode: EPA Method 8015D: Gasoline Range

Client ID: WS22-18 4-10ft Batch ID: R93580 RunNo: 93580

Prep Date: Analysis Date: 12/29/2022 SegNo: 3377284 Units: mg/Kg

	· · · · · · · · · · · · · · · · · · ·			_			<b>g</b> ,	.9		
Analyte	Result	PQL	SPK value	SPK Ref Val	%REC	LowLimit	HighLimit	%RPD	RPDLimit	Qual
Gasoline Range Organics (GRO)	18	4.1	20.28	0	90.2	70	130	1.93	20	
Surr: BFB	1500		811.0		185	37.7	212	0	0	

#### Qualifiers:

- Value exceeds Maximum Contaminant Level.
- D Sample Diluted Due to Matrix
- H Holding times for preparation or analysis exceeded
- ND Not Detected at the Reporting Limit
- PQL Practical Quanitative Limit
- B Analyte detected in the associated Method Blank
- E Above Quantitation Range/Estimated Value
- J Analyte detected below quantitation limits
- P Sample pH Not In Range
- RL Reporting Limit

Page 15 of 17

#### Hall Environmental Analysis Laboratory, Inc.

0.90

WO#: **2212D98** 

03-Jan-23

Client: Vertex Resources Services, Inc.

**Project:** Kleeman PB

Surr: 4-Bromofluorobenzene

Sample ID: mb-72309 SampType: MBLK TestCode: EPA Method 8021B: Volatiles Client ID: PBS Batch ID: 72309 RunNo: 93580 SeqNo: 3377289 Prep Date: 12/23/2022 Analysis Date: 12/28/2022 Units: mq/Kq PQL SPK value SPK Ref Val %REC LowLimit %RPD **RPDLimit** Analyte Result HighLimit Qual Benzene ND 0.025 Toluene ND 0.050 0.050 Ethylbenzene ND Xylenes, Total ND 0.10

90.4

70

130

1.000

Sample ID: LCS-72309 SampType: LCS TestCode: EPA Method 8021B: Volatiles Client ID: LCSS Batch ID: 72309 RunNo: 93580 Analysis Date: 12/28/2022 SeqNo: 3377290 Prep Date: 12/23/2022 Units: mg/Kg PQL SPK value SPK Ref Val %REC LowLimit HighLimit %RPD **RPDLimit** Qual 1.000 0.84 0.025 0 83.8 80 120 Benzene Toluene 0.87 0.050 1.000 0 86.7 80 120 0 86.7 80 Ethylbenzene 0.87 0.050 1.000 120 0 87.0 80 Xylenes, Total 2.6 0.10 3.000 120 Surr: 4-Bromofluorobenzene 0.94 1.000 93.5 70 130

Sample ID: mb SampType: MBLK TestCode: EPA Method 8021B: Volatiles Client ID: PBS Batch ID: **R93580** RunNo: 93580 Prep Date: Analysis Date: 12/28/2022 SeqNo: 3377313 Units: mg/Kg Analyte Result PQL SPK value SPK Ref Val %REC LowLimit HighLimit %RPD **RPDLimit** Qual ND 0.025 Benzene Toluene ND 0.050 ND 0.050 Ethylbenzene Xylenes, Total ND 0.10 Surr: 4-Bromofluorobenzene 1.000 90.6 70 130 0.91

Sample ID: 100ng btex Ics	SampType: LCS TestCode: EPA Method					8021B: Volatiles						
Client ID: LCSS	Batch ID: R93580 RunNo: 93					3580						
Prep Date:	Analysis Date: 12/28/2022			SeqNo: <b>3377314</b>			Units: mg/Kg					
Analyte	Result	PQL	SPK value	SPK Ref Val	%REC	LowLimit	HighLimit	%RPD	RPDLimit	Qual		
Benzene	0.96	0.025	1.000	0	95.7	80	120	•		•		
Toluene	0.98	0.050	1.000	0	97.5	80	120					
Ethylbenzene	0.95	0.050	1.000	0	94.8	80	120					
Xylenes, Total	2.9	0.10	3.000	0	95.4	80	120					
Surr: 4-Bromofluorobenzene	0.92		1.000		92.2	70	130					

#### Qualifiers:

- Value exceeds Maximum Contaminant Level
- D Sample Diluted Due to Matrix
- H Holding times for preparation or analysis exceeded
- ND Not Detected at the Reporting Limit
- PQL Practical Quantitative Limit
- B Analyte detected in the associated Method Blank
- E Above Quantitation Range/Estimated Value
- J Analyte detected below quantitation limits
- P Sample pH Not In Range
- RL Reporting Limit

Page 16 of 17

## Hall Environmental Analysis Laboratory, Inc.

WO#: **2212D98** 

03-Jan-23

Client: Vertex Resources Services, Inc.

**Project:** Kleeman PB

Sample ID: 2212d98-007ams	SampT	ype: <b>MS</b>	3	Tes	8021B: Volat	iles						
Client ID: WS22-19 4-10ft	Batch	n ID: <b>R9</b>	3580	F	RunNo: 9	3580						
Prep Date:	Analysis D	nalysis Date: 12/29/2022 SeqNo: 3377328						B Units: mg/Kg				
Analyte	Result	PQL	SPK value	SPK Ref Val	%REC	LowLimit	HighLimit	%RPD	RPDLimit	Qual		
Benzene	0.72	0.021	0.8368	0	85.8	68.8	120					
Toluene	0.73	0.042	0.8368	0	87.3	73.6	124					
Ethylbenzene	0.73	0.042	0.8368	0	86.7	72.7	129					
Xylenes, Total	2.2	0.084	2.510	0	87.2	75.7	126					
Surr: 4-Bromofluorobenzene	0.73		0.8368		86.9	70	130					

Sample ID: 2212d98-007am	sd Samp1	Гуре: М	SD	Tes	tCode: El	PA Method	8021B: Vola	tiles		
Client ID: WS22-19 4-10ft	Batcl	h ID: <b>R9</b>	3580	F	RunNo: 9	3580				
Prep Date:	Analysis D	Date: 12	2/29/2022	\$	SeqNo: 3	377329	Units: mg/k	(g		
Analyte	Result	PQL	SPK value	SPK Ref Val	%REC	LowLimit	HighLimit	%RPD	RPDLimit	Qual
Benzene	0.72	0.021	0.8368	0	85.7	68.8	120	0.0817	20	
Toluene	0.72	0.042	0.8368	0	85.9	73.6	124	1.58	20	
Ethylbenzene	0.72	0.042	0.8368	0	86.6	72.7	129	0.115	20	
Xylenes, Total	2.2	0.084	2.510	0	86.7	75.7	126	0.625	20	
Surr: 4-Bromofluorobenzene	0.77		0.8368		91.9	70	130	0	0	

#### Qualifiers:

Value exceeds Maximum Contaminant Level.

D Sample Diluted Due to Matrix

H Holding times for preparation or analysis exceeded

ND Not Detected at the Reporting Limit

PQL Practical Quanitative Limit

B Analyte detected in the associated Method Blank

E Above Quantitation Range/Estimated Value

J Analyte detected below quantitation limits

P Sample pH Not In Range

RL Reporting Limit

Page 17 of 17



#### Hall Environmental Analysis Laboratory 4901 Hawkins NE Albuquerque, NM 87109

TEL: 505-345-3975 FAX: 505-345-4107 Website: www.hallenvironmental.com

# Sample Log-In Check List

Released to Imaging: 8/21/2023 7:13:24 AM

Client Name: Vertex R Services		Work Order Numb	er: 2212	2D98			RcptNo:	1
Received By: Isaiah C	Ortiz	12/28/2022 6:50:00	АМ		I	~C	X	
Completed By: Isaiah C	Ortiz	12/28/2022 7:06:04	АМ		I	~0	4	
Reviewed By: // /Z	78-77						. 🗸 🗵	
Chain of Custody							_	
1. Is Chain of Custody cor	nplete?		Yes	<b>V</b>	No		Not Present	
2. How was the sample de	elivered?		Cou	<u>rier</u>				
Log In							<b>-</b>	
<ol><li>Was an attempt made t</li></ol>	o cool the samples?		Yes	$\checkmark$	No	Ц	na 🗆	
4. Were all samples receiv	ed at a temperature o	f >0° C to 6.0°C	Yes	$\checkmark$	No		NA □	
5. Sample(s) in proper cor	itainer(s)?		Yes	<b>✓</b>	No			
6. Sufficient sample volum	e for indicated test(s)?	?	Yes	<b>✓</b>	No			
7. Are samples (except VC	A and ONG) properly	preserved?	Yes	<b>Y</b>	No			
8. Was preservative added	to bottles?		Yes		No	$\checkmark$	NA 🗆	
9. Received at least 1 vial	with headspace <1/4"	for AQ VOA?	Yes		No		NA 🗹	
10. Were any sample conta	iners received broken	?	Yes		No	V	# of preserved	
11. Does paperwork match	bottle labels?		Yes	<b>V</b>	No		bottles checked for pH:	
(Note discrepancies on							(<2-or Adjusted?	>12 unless noted)
2. Are matrices correctly id		ustody?	Yes		No		/ lajusicu :	
13. Is it clear what analyses			Yes		No No		Checked by: 5	1 17/20/17
14. Were all holding times a (If no, notify customer for			Yes		NO	_ <	enconce by:	30 (6)63 100
Special Handling (if a	pplicable)							
15. Was client notified of al	I discrepancies with th	is order?	Yes		No		NA 🗹	
Person Notified:	Actions	Date:				-		
By Whom:		Via:	☐ eM	ail 🗌 l	Phone [	] Fax	In Person	
Regarding:								
Client Instructions	3:							
16. Additional remarks:								
17. Cooler Information								
Cooler No Temp	C Condition Se	al Intact   Seal No	Seal D	ate	Signed	Ву	- Income	
1 3.3	Good Yes							

~	٠	
	٦	
R		
-	۲	
40	١.	
	è	
	ò	
-	1	
	۰	
v	5	
-	•	
4	۰	
- 6	٠	
	č	
4	4	
-		
	۹	
C	ĸ	
2"	è	
	a	
-	3	
6	3	
-	c	
2	4	
N	7	
٠,	•	
-	×	
_		
-00	5	
	_	
-	٠	
	١	
	١	
۶	ì	
5		
S		
Š		
Š		
0		
0	1	
, OC.		
, OC.		
hy OC		
1 hv OC		
JU my		
JO ay P		
Od hy OC		
OU wy po		
nod hy OC		
nod hy OC		
DO al pou		
Oinod hy OC		
Coinod In OC		
Coinod In OC		
Ocomod by OC	To make a	
Ocomod by OC	To make a	
Coinod In OC	To make a	
Ocomod by OC	To make a	
Ocomod by OC	To make a	
Ocomod by OC	To make a	
Ocomod by OC	To make a	

Chain-or-Custody Record	Turn-Around Time:	
Client: FOC 1 850 VTOS	Standard	HALL ENVIRONMENTAL
4		ANALISIS LABORATORY
Mailing Address:	Kleemon RS 4901 Hawkins NE	www.rianetivitorimerial.com kins NE - Albuquerque, NM 87109
Phone #:	12E-00123	Analysis
email or Fax#:	_	
age:	S08)	S ԠC
	B's (RO)	)d ''
Accreditation:	Sampler: Young (adviced 1)	728 10 NO <sub>2</sub>
уре)	olers: (GR ides	10 o
	PD(	58 \ Me r, <i>N</i> (AO)
	HEAL No.	Hs b) F, B (V(
Sample Name	Type and # Type   2212098   原 序	DA (D) 826 528
12/12/12:00 Co-15/12/105 0-4/FF	yor Jar	
1 12:05 1 2522-06 0-464		
12:10 LUSIZ-07 0-487	\$000	
12:15 W512-16 U-10Pt		
12:20 WS72-17 Y-10PT		
4301-1 81-225m 92:27	=	
12:30 N 2522-19 Y-10627		
W 12:35 V WSQ-20 10-14Ft		>
21 10:00 50:1 RESIZ-07 10FT	400 LCB 1009 VV	>
SERV-08 IMPT	ارمی	>
せか	410 011 VV	>
•		
Date: Time: Relinquished by:	Via: Date Time Rei	
	Desi refra con	C. Crerce Corol de despero
	(1)	
min in all	10 Com 12/28/22 065011 CT 8/1/ to to	11 to the
	and the second s	

If necessary, samples submitted to Hall Environmental may be subcontracted to other accredited laboratories. This serves as notice of this possibility. Any sub-contracted data will be clearly notated on the analytical report.



Hall Environmental Analysis Laboratory 4901 Hawkins NE Albuquerque, NM 87109 TEL: 505-345-3975 FAX: 505-345-4107 Website: www.hallenvironmental.com

January 05, 2023

Chance Dixon
Vertex Resources Services, Inc.
3101 Boyd Drive
Carlsbad, NM 88220
TEL: (505) 506-0040

**FAX** 

RE: Kleeman PB Battery OrderNo.: 2212F02

#### Dear Chance Dixon:

Hall Environmental Analysis Laboratory received 3 sample(s) on 12/30/2022 for the analyses presented in the following report.

These were analyzed according to EPA procedures or equivalent. To access our accredited tests please go to www.hallenvironmental.com or the state specific web sites. In order to properly interpret your results, it is imperative that you review this report in its entirety. See the sample checklist and/or the Chain of Custody for information regarding the sample receipt temperature and preservation. Data qualifiers or a narrative will be provided if the sample analysis or analytical quality control parameters require a flag. When necessary, data qualifiers are provided on both the sample analysis report and the QC summary report, both sections should be reviewed. All samples are reported, as received, unless otherwise indicated. Lab measurement of analytes considered field parameters that require analysis within 15 minutes of sampling such as pH and residual chlorine are qualified as being analyzed outside of the recommended holding time.

Please don't hesitate to contact HEAL for any additional information or clarifications.

ADHS Cert #AZ0682 -- NMED-DWB Cert #NM9425 -- NMED-Micro Cert #NM0901

Sincerely,

Andy Freeman

Laboratory Manager

Indes

4901 Hawkins NE

Albuquerque, NM 87109

# Analytical Report Lab Order 2212F02

Date Reported: 1/5/2023

## Hall Environmental Analysis Laboratory, Inc.

CLIENT: Vertex Resources Services, Inc.

Client Sample ID: WS22-10 0-4ft

 Project:
 Kleeman PB Battery
 Collection Date: 12/28/2022 12:00:00 PM

 Lab ID:
 2212F02-001
 Matrix: MEOH (SOIL)
 Received Date: 12/30/2022 7:30:00 AM

Analyses	Result	RL Qu	al Units	DF	Date Analyzed
EPA METHOD 8015M/D: DIESEL RANGE ORG	ANICS				Analyst: <b>DGH</b>
Diesel Range Organics (DRO)	ND	13	mg/Kg	1	1/3/2023 2:25:59 PM
Motor Oil Range Organics (MRO)	58	44	mg/Kg	1	1/3/2023 2:25:59 PM
Surr: DNOP	112	21-129	%Rec	1	1/3/2023 2:25:59 PM
EPA METHOD 8015D: GASOLINE RANGE					Analyst: RAA
Gasoline Range Organics (GRO)	ND	4.2	mg/Kg	1	12/30/2022 9:22:21 AM
Surr: BFB	91.2	37.7-212	%Rec	1	12/30/2022 9:22:21 AM
EPA METHOD 8021B: VOLATILES					Analyst: RAA
Benzene	ND	0.021	mg/Kg	1	12/30/2022 9:22:21 AM
Toluene	ND	0.042	mg/Kg	1	12/30/2022 9:22:21 AM
Ethylbenzene	ND	0.042	mg/Kg	1	12/30/2022 9:22:21 AM
Xylenes, Total	ND	0.085	mg/Kg	1	12/30/2022 9:22:21 AM
Surr: 4-Bromofluorobenzene	87.4	70-130	%Rec	1	12/30/2022 9:22:21 AM
EPA METHOD 300.0: ANIONS					Analyst: <b>JMT</b>
Chloride	ND	60	mg/Kg	20	12/30/2022 9:24:26 PM

Refer to the QC Summary report and sample login checklist for flagged QC data and preservation information.

Qualifiers:

- Value exceeds Maximum Contaminant Level.
- D Sample Diluted Due to Matrix
- H Holding times for preparation or analysis exceeded
- ND Not Detected at the Reporting Limit
- PQL Practical Quanitative Limit
- S % Recovery outside of standard limits. If undiluted results may be estimated.
- B Analyte detected in the associated Method Blank
- E Above Quantitation Range/Estimated Value
- J Analyte detected below quantitation limits
- P Sample pH Not In Range
- RL Reporting Limit

Sample pH Not In Range
Reporting Limit

Page 1 of 9

# Analytical Report Lab Order 2212F02

Date Reported: 1/5/2023

## Hall Environmental Analysis Laboratory, Inc.

CLIENT: Vertex Resources Services, Inc.

Client Sample ID: BS22-09 4ft

 Project:
 Kleeman PB Battery
 Collection Date: 12/28/2022 12:05:00 PM

 Lab ID:
 2212F02-002
 Matrix: MEOH (SOIL)
 Received Date: 12/30/2022 7:30:00 AM

Analyses	Result	RL Qu	al Units	DF	Date Analyzed
EPA METHOD 8015M/D: DIESEL RANGE OF	RGANICS				Analyst: <b>DGH</b>
Diesel Range Organics (DRO)	96	14	mg/Kg	1	1/3/2023 2:36:36 PM
Motor Oil Range Organics (MRO)	480	48	mg/Kg	1	1/3/2023 2:36:36 PM
Surr: DNOP	105	21-129	%Rec	1	1/3/2023 2:36:36 PM
EPA METHOD 8015D: GASOLINE RANGE					Analyst: RAA
Gasoline Range Organics (GRO)	ND	3.8	mg/Kg	1	12/30/2022 9:45:56 AM
Surr: BFB	89.0	37.7-212	%Rec	1	12/30/2022 9:45:56 AM
EPA METHOD 8021B: VOLATILES					Analyst: RAA
Benzene	ND	0.019	mg/Kg	1	12/30/2022 9:45:56 AM
Toluene	ND	0.038	mg/Kg	1	12/30/2022 9:45:56 AM
Ethylbenzene	ND	0.038	mg/Kg	1	12/30/2022 9:45:56 AM
Xylenes, Total	ND	0.075	mg/Kg	1	12/30/2022 9:45:56 AM
Surr: 4-Bromofluorobenzene	84.9	70-130	%Rec	1	12/30/2022 9:45:56 AM
EPA METHOD 300.0: ANIONS					Analyst: <b>JMT</b>
Chloride	700	60	mg/Kg	20	12/30/2022 9:36:51 PM

Refer to the QC Summary report and sample login checklist for flagged QC data and preservation information.

Qualifiers:

- Value exceeds Maximum Contaminant Level.
- D Sample Diluted Due to Matrix
- H Holding times for preparation or analysis exceeded
- ND Not Detected at the Reporting Limit
- PQL Practical Quanitative Limit
- S % Recovery outside of standard limits. If undiluted results may be estimated.
- B Analyte detected in the associated Method Blank
- E Above Quantitation Range/Estimated Value
- J Analyte detected below quantitation limits
- P Sample pH Not In Range
- RL Reporting Limit

Page 2 of 9

# Analytical Report Lab Order 2212F02

Date Reported: 1/5/2023

## Hall Environmental Analysis Laboratory, Inc.

CLIENT: Vertex Resources Services, Inc.

Client Sample ID: BS22-10 4ft

 Project:
 Kleeman PB Battery
 Collection Date: 12/28/2022 12:15:00 PM

 Lab ID:
 2212F02-003
 Matrix: MEOH (SOIL)
 Received Date: 12/30/2022 7:30:00 AM

Analyses	Result	RL (	Qual	Units	DF	Date Analyzed
EPA METHOD 8015M/D: DIESEL RANGE ORG	ANICS					Analyst: <b>DGH</b>
Diesel Range Organics (DRO)	330	300		mg/Kg	20	12/30/2022 1:03:23 PM
Motor Oil Range Organics (MRO)	1000	990		mg/Kg	20	12/30/2022 1:03:23 PM
Surr: DNOP	0	21-129	S	%Rec	20	12/30/2022 1:03:23 PM
EPA METHOD 8015D: GASOLINE RANGE						Analyst: RAA
Gasoline Range Organics (GRO)	ND	3.9		mg/Kg	1	12/30/2022 10:09:30 AM
Surr: BFB	89.8	37.7-212		%Rec	1	12/30/2022 10:09:30 AM
EPA METHOD 8021B: VOLATILES						Analyst: RAA
Benzene	ND	0.020		mg/Kg	1	12/30/2022 10:09:30 AM
Toluene	ND	0.039		mg/Kg	1	12/30/2022 10:09:30 AM
Ethylbenzene	ND	0.039		mg/Kg	1	12/30/2022 10:09:30 AM
Xylenes, Total	ND	0.078		mg/Kg	1	12/30/2022 10:09:30 AM
Surr: 4-Bromofluorobenzene	85.8	70-130		%Rec	1	12/30/2022 10:09:30 AM
EPA METHOD 300.0: ANIONS						Analyst: <b>JMT</b>
Chloride	1600	59		mg/Kg	20	12/30/2022 9:49:16 PM

Refer to the QC Summary report and sample login checklist for flagged QC data and preservation information.

Qualifiers:

- Value exceeds Maximum Contaminant Level.
- D Sample Diluted Due to Matrix
- H Holding times for preparation or analysis exceeded
- ND Not Detected at the Reporting Limit
- PQL Practical Quanitative Limit
- S % Recovery outside of standard limits. If undiluted results may be estimated.
- B Analyte detected in the associated Method Blank
- E Above Quantitation Range/Estimated Value
- J Analyte detected below quantitation limits
- P Sample pH Not In Range
- RL Reporting Limit

Page 3 of 9

### Hall Environmental Analysis Laboratory, Inc.

WO#: **2212F02 05-Jan-23** 

Client: Vertex Resources Services, Inc.

**Project:** Kleeman PB Battery

Sample ID: MB-72391 SampType: mblk TestCode: EPA Method 300.0: Anions

Client ID: PBS Batch ID: 72391 RunNo: 93647

Prep Date: 12/30/2022 Analysis Date: 12/30/2022 SeqNo: 3380712 Units: mg/Kg

Analyte Result PQL SPK value SPK Ref Val %REC LowLimit HighLimit %RPD RPDLimit Qual

Chloride ND 1.5

Sample ID: LCS-72391 SampType: Ics TestCode: EPA Method 300.0: Anions

Client ID: LCSS Batch ID: 72391 RunNo: 93647

Prep Date: 12/30/2022 Analysis Date: 12/30/2022 SeqNo: 3380713 Units: mg/Kg

Analyte Result PQL SPK value SPK Ref Val %REC LowLimit HighLimit %RPD RPDLimit Qual

Chloride 15 1.5 15.00 0 101 90 110

#### Qualifiers:

Value exceeds Maximum Contaminant Level.

D Sample Diluted Due to Matrix

H Holding times for preparation or analysis exceeded

ND Not Detected at the Reporting Limit

PQL Practical Quanitative Limit

S % Recovery outside of standard limits. If undiluted results may be estimated.

B Analyte detected in the associated Method Blank

E Above Quantitation Range/Estimated Value

J Analyte detected below quantitation limits

P Sample pH Not In Range

RL Reporting Limit

Page 4 of 9

#### Hall Environmental Analysis Laboratory, Inc.

WO#: 2212F02 05-Jan-23

Client: Vertex Resources Services, Inc.

**Project:** Kleeman PB Battery

Sample ID: LCS-72383 SampType: LCS TestCode: EPA Method 8015M/D: Diesel Range Organics

Client ID: LCSS Batch ID: 72383 RunNo: 93644

Prep Date: 12/29/2022 Analysis Date: 12/30/2022 SeqNo: 3379607 Units: %Rec

SPK value SPK Ref Val %RPD **RPDLimit** Analyte Result %REC LowLimit HighLimit Qual

Surr: DNOP 6.2 5.000 125 21 129

Sample ID: MB-72383 SampType: MBLK TestCode: EPA Method 8015M/D: Diesel Range Organics

Client ID: PBS Batch ID: 72383 RunNo: 93644

Prep Date: 12/29/2022 Analysis Date: 12/30/2022 SeqNo: 3379608 Units: %Rec

SPK value SPK Ref Val %REC %RPD **RPDLimit** Analyte Result PQL LowLimit HighLimit Qual

Surr: DNOP 12 10.00 121 129

Sample ID: MB-72389 SampType: MBLK TestCode: EPA Method 8015M/D: Diesel Range Organics Client ID: PBS Batch ID: 72389 RunNo: 93644 Prep Date: 12/30/2022 Analysis Date: 12/30/2022 SeqNo: 3379609 Units: mg/Kg Result PQL SPK value SPK Ref Val %REC LowLimit HighLimit %RPD **RPDLimit** Qual Analyte Diesel Range Organics (DRO) ND 15

Motor Oil Range Organics (MRO) ND 50

Surr: DNOP 11 10.00 110 21 129

Sample ID: LCS-72389 SampType: LCS TestCode: EPA Method 8015M/D: Diesel Range Organics Client ID: LCSS Batch ID: 72389 RunNo: 93644 Prep Date: 12/30/2022 Analysis Date: 12/30/2022 SeqNo: 3379941 Units: mq/Kq Analyte Result PQL SPK value SPK Ref Val %REC LowLimit HighLimit %RPD **RPDLimit** Qual Diesel Range Organics (DRO) 43 15 64.4 50.00 n 86.5 127

Surr: DNOP 5.000 5.6 113 21 129

Sample ID: LCS-72405 SampType: LCS TestCode: EPA Method 8015M/D: Diesel Range Organics

Client ID: LCSS Batch ID: 72405 RunNo: 93677

Prep Date: 1/2/2023 Analysis Date: 1/3/2023 SeqNo: 3381146 Units: %Rec

SPK value SPK Ref Val %REC LowLimit %RPD **RPDLimit** Analyte Result PQL HighLimit Qual

Surr: DNOP 5.6 5.000 111 129

Sample ID: MB-72405 SampType: MBLK TestCode: EPA Method 8015M/D: Diesel Range Organics

Client ID: PBS Batch ID: 72405 RunNo: 93677

Prep Date: 1/2/2023 Analysis Date: 1/3/2023 SeqNo: 3381148 Units: %Rec

Analyte Result PQL SPK value SPK Ref Val %REC LowLimit HighLimit %RPD **RPDLimit** Qual

Surr: DNOP 10.00 9.9 99.2 21 129

#### Qualifiers:

Value exceeds Maximum Contaminant Level

D Sample Diluted Due to Matrix

Holding times for preparation or analysis exceeded Н

Not Detected at the Reporting Limit

PQL Practical Quanitative Limit

% Recovery outside of standard limits. If undiluted results may be estimated.

Analyte detected in the associated Method Blank

Above Quantitation Range/Estimated Value

Analyte detected below quantitation limits

Sample pH Not In Range

RL Reporting Limit Page 5 of 9

#### Hall Environmental Analysis Laboratory, Inc.

WO#: 2212F02

05-Jan-23

Client: Vertex Resources Services, Inc.

**Project:** Kleeman PB Battery

Sample ID: 2212f02-001amsd

Surr: BFB

Sample ID: 2.5ug gro Ics SampType: LCS TestCode: EPA Method 8015D: Gasoline Range

Client ID: LCSS Batch ID: **R93665** RunNo: 93665

Prep Date: Analysis Date: 12/30/2022 SeqNo: 3380423 Units: mg/Kg

SPK value SPK Ref Val **RPDLimit** Analyte Result PQL %REC LowLimit HighLimit %RPD Qual Gasoline Range Organics (GRO) 25 5.0 25.00 Λ 101 72.3 137 Surr: BFB 1900 1000 189 37.7 212

Sample ID: 2212f02-001ams SampType: MS TestCode: EPA Method 8015D: Gasoline Range

Client ID: WS22-10 0-4ft Batch ID: **R93665** RunNo: 93665

SampType: MSD

1600

Prep Date: Analysis Date: 12/30/2022 SeqNo: 3380469 Units: mg/Kg

848.2

HighLimit Analyte Result PQL SPK value SPK Ref Val %REC LowLimit %RPD **RPDLimit** Qual Gasoline Range Organics (GRO) 4.2 21.20 O 104 70 130 Surr: BFB 1600 848.2 191 37.7 212

Client ID: WS22-10 0-4ft Batch ID: **R93665** RunNo: 93665 Prep Date: Analysis Date: 12/30/2022 SeqNo: 3380470 Units: mg/Kg HighLimit SPK value SPK Ref Val %REC %RPD **RPDLimit** Analyte Result POI LowLimit Qual Gasoline Range Organics (GRO) 22 4.2 21.20 0 104 70 130 0.154 20

194

TestCode: EPA Method 8015D: Gasoline Range

37.7

212

0

Sample ID: Ics-72379 TestCode: EPA Method 8015D: Gasoline Range SampType: LCS Client ID: LCSS Batch ID: 72379 RunNo: 93665 Prep Date: 12/29/2022 Analysis Date: 12/30/2022 SeqNo: 3380473 Units: %Rec SPK value SPK Ref Val %REC %RPD **RPDLimit** Result POL LowLimit HighLimit Qual Surr: BFB 2000 1000 198 37 7 212

Sample ID: Ics-72384 SampType: LCS TestCode: EPA Method 8015D: Gasoline Range Client ID: LCSS Batch ID: 72384 RunNo: 93665 Prep Date: SeqNo: 3380474 12/29/2022 Analysis Date: 12/31/2022 Units: %Rec SPK value SPK Ref Val %RPD **RPDLimit** Analyte Result PQL %REC LowLimit HighLimit Qual Surr: BFB 1900 1000 194 212

Sample ID: mb SampType: MBLK TestCode: EPA Method 8015D: Gasoline Range Client ID: PBS Batch ID: **R93665** RunNo: 93665 Prep Date: Analysis Date: 12/30/2022 SeqNo: 3380475 Units: mg/Kg Analyte Result PQL SPK value SPK Ref Val %REC LowLimit HighLimit %RPD **RPDLimit** Qual Gasoline Range Organics (GRO) ND 5.0

Surr: BFB 910

1000 90.8 37.7 212

#### Qualifiers:

- Value exceeds Maximum Contaminant Level
- D Sample Diluted Due to Matrix
- Holding times for preparation or analysis exceeded
- Not Detected at the Reporting Limit
- PQL Practical Quanitative Limit
- % Recovery outside of standard limits. If undiluted results may be estimated.
- Analyte detected in the associated Method Blank
- Above Quantitation Range/Estimated Value
- Analyte detected below quantitation limits
- Sample pH Not In Range
- RL. Reporting Limit

Page 6 of 9

0

## Hall Environmental Analysis Laboratory, Inc.

WO#: **2212F02** 

05-Jan-23

**Client:** Vertex Resources Services, Inc.

**Project:** Kleeman PB Battery

Sample ID: mb-72379 SampType: MBLK TestCode: EPA Method 8015D: Gasoline Range

Client ID: PBS Batch ID: 72379 RunNo: 93665

Prep Date: 12/29/2022 Analysis Date: 12/30/2022 SeqNo: 3380476 Units: %Rec

Analyte Result PQL SPK value SPK Ref Val %REC LowLimit HighLimit %RPD RPDLimit Qual

Surr: BFB 920 1000 91.5 37.7 212

Sample ID: mb-72384 SampType: MBLK TestCode: EPA Method 8015D: Gasoline Range

Client ID: PBS Batch ID: 72384 RunNo: 93665

Prep Date: 12/29/2022 Analysis Date: 12/31/2022 SeqNo: 3380477 Units: %Rec

Analyte Result PQL SPK value SPK Ref Val %REC LowLimit HighLimit %RPD RPDLimit Qual

Surr: BFB 910 1000 90.8 37.7 212

#### Qualifiers:

- Value exceeds Maximum Contaminant Level.
- D Sample Diluted Due to Matrix
- H Holding times for preparation or analysis exceeded
- ND Not Detected at the Reporting Limit
- PQL Practical Quanitative Limit
- B Analyte detected in the associated Method Blank
- E Above Quantitation Range/Estimated Value
- J Analyte detected below quantitation limits
- P Sample pH Not In Range
- RL Reporting Limit

Page 7 of 9

## Hall Environmental Analysis Laboratory, Inc.

WO#: **2212F02** 

05-Jan-23

Client: Vertex Resources Services, Inc.

**Project:** Kleeman PB Battery

Sample ID: 100ng btex Ics	Sampl	ype: <b>LC</b>	S	Tes						
Client ID: LCSS	Batcl	n ID: <b>R9</b>	3665	F						
Prep Date:	Analysis D	Date: 12	2/30/2022	S	SeqNo: 3	380484	Units: mg/k	(g		
Analyte	Result	PQL	SPK value	SPK Ref Val	%REC	LowLimit	HighLimit	%RPD	RPDLimit	Qual
Benzene	0.85	0.025	1.000	0	85.2	80	120			
Toluene	0.89	0.050	1.000	0	88.5	80	120			
Ethylbenzene	0.89	0.050	1.000	0	89.4	80	120			
Xylenes, Total	2.7	0.10	3.000	0	89.7	80	120			
Surr: 4-Bromofluorobenzene	0.87		1.000		86.7	70	130			

Sample ID: 2212f02-002ams	SampT	ype: MS	3	Tes	tCode: El					
Client ID: BS22-09 4ft	Batch	1D: <b>R9</b>	3665	F	RunNo: 9					
Prep Date:	Batch ID: R93665       Analysis Date:     12/30/2022       Result     PQL     SPK value       0.66     0.019     0.7524       0.68     0.038     0.7524       0.68     0.038     0.7524			5	SeqNo: 3					
Analyte	Result	PQL	SPK value	SPK Ref Val	%REC	LowLimit	HighLimit	%RPD	RPDLimit	Qual
Benzene	0.66	0.019	0.7524	0	88.1	68.8	120			
Toluene	0.68	0.038	0.7524	0	89.8	73.6	124			
Ethylbenzene	0.68	0.038	0.7524	0	90.2	72.7	129			
Xylenes, Total	2.0	0.075	2.257	0	89.5	75.7	126			
Surr: 4-Bromofluorobenzene	0.65		0.7524		86.2	70	130			

Sample ID: 2212f02-002amsd	SampT	ype: MS	SD	Tes	tCode: <b>El</b>	PA Method	8021B: Volat	iles		
Client ID: BS22-09 4ft	Batch	ID: <b>R9</b>	3665	F	RunNo: <b>9</b> :	3665				
Prep Date:	Analysis D	ate: 12	/30/2022	8	SeqNo: 3	380532	Units: mg/K	(g		
Analyte	Result	PQL	SPK value	SPK Ref Val	%REC	LowLimit	HighLimit	%RPD	RPDLimit	Qual
Benzene	0.62	0.019	0.7524	0	83.1	68.8	120	5.88	20	
Toluene	0.65	0.038	0.7524	0	86.3	73.6	124	3.99	20	
Ethylbenzene	0.66	0.038	0.7524	0	87.3	72.7	129	3.28	20	
Xylenes, Total	2.0	0.075	2.257	0	87.7	75.7	126	2.05	20	
Surr: 4-Bromofluorobenzene	0.64		0.7524		85.5	70	130	0	0	

Sample ID: LCS-72379	SampTy <sub>l</sub>	pe: LCS	3	Tes	tCode: El	PA Method	8021B: Volat	iles		
Client ID: LCSS	Batch I	ID: <b>723</b>	79	F	RunNo: 9	3665				
Prep Date: 12/29/2022	Analysis Da	ite: 12/	30/2022	S	SeqNo: 3	380534	Units: %Rec	;		
Analyte	Result	PQL	SPK value	SPK Ref Val	%REC	LowLimit	HighLimit	%RPD	RPDLimit	Qual
Surr: 4-Bromofluorobenzene	0.89		1.000		88.7	70	130			

Sample ID: LCS-72384	SampType: <b>LCS</b>	TestCode: EPA Method 8021B: Volatiles
Client ID: LCSS	Batch ID: 72384	RunNo: <b>93665</b>
Prep Date: 12/29/2022	Analysis Date: 12/31/2022	SeqNo: <b>3380535</b> Units: <b>%Rec</b>
Analyte	Result PQL SPK value S	SPK Ref Val %REC LowLimit HighLimit %RPD RPDLimit Qual

#### Qualifiers:

- Value exceeds Maximum Contaminant Level.
- D Sample Diluted Due to Matrix
- H Holding times for preparation or analysis exceeded
- ND Not Detected at the Reporting Limit
- PQL Practical Quanitative Limit
- B Analyte detected in the associated Method Blank
- E Above Quantitation Range/Estimated Value
- J Analyte detected below quantitation limits
- P Sample pH Not In Range
- RL Reporting Limit

Page 8 of 9

### Hall Environmental Analysis Laboratory, Inc.

WO#: **2212F02 05-Jan-23** 

**Client:** Vertex Resources Services, Inc.

**Project:** Kleeman PB Battery

Sample ID: LCS-72384 SampType: LCS TestCode: EPA Method 8021B: Volatiles

Client ID: LCSS Batch ID: 72384 RunNo: 93665

Prep Date: 12/29/2022 Analysis Date: 12/31/2022 SegNo: 3380535 Units: %Rec

Analyte Result PQL SPK value SPK Ref Val %REC LowLimit HighLimit %RPD RPDLimit Qual

Surr: 4-Bromofluorobenzene 0.88 1.000 87.7 70 130

Sample ID: mb-72379 SampType: MBLK TestCode: EPA Method 8021B: Volatiles

Client ID: PBS Batch ID: 72379 RunNo: 93665

Prep Date: 12/29/2022 Analysis Date: 12/30/2022 SeqNo: 3380536 Units: %Rec

Analyte Result PQL SPK value SPK Ref Val %REC LowLimit HighLimit %RPD RPDLimit Qual

Surr: 4-Bromofluorobenzene 0.87 1.000 86.9 70 130

Sample ID: mb-72384 SampType: MBLK TestCode: EPA Method 8021B: Volatiles

Client ID: PBS Batch ID: 72384 RunNo: 93665

Prep Date: 12/29/2022 Analysis Date: 12/31/2022 SeqNo: 3380537 Units: %Rec

Analyte Result PQL SPK value SPK Ref Val %REC LowLimit HighLimit %RPD RPDLimit Qual

Surr: 4-Bromofluorobenzene 0.86 1.000 85.7 70 130

Sample ID: mb SampType: MBLK TestCode: EPA Method 8021B: Volatiles

Client ID: PBS Batch ID: R93665 RunNo: 93665

Prep Date: Analysis Date: 12/30/2022 SeqNo: 3380538 Units: mg/Kg

Analyte Result PQL SPK value SPK Ref Val %REC LowLimit HighLimit %RPD RPDLimit Qual

 Benzene
 ND
 0.025

 Toluene
 ND
 0.050

 Ethylbenzene
 ND
 0.050

 Xylenes, Total
 ND
 0.10

 Surr: 4-Bromofluorobenzene
 0.87
 1.000
 87.0
 70
 130

#### Qualifiers:

- Value exceeds Maximum Contaminant Level
- D Sample Diluted Due to Matrix
- H Holding times for preparation or analysis exceeded
- ND Not Detected at the Reporting Limit
- PQL Practical Quanitative Limit
- S % Recovery outside of standard limits. If undiluted results may be estimated.
- B Analyte detected in the associated Method Blank
- E Above Quantitation Range/Estimated Value
- J Analyte detected below quantitation limits
- P Sample pH Not In Range RL Reporting Limit

Not In Range Page 9 of 9



Hall Environmental Analysis Laboratory 4901 Hawkins NE

Albuquerque, NM 87109 TEL: 505-345-3975 FAX: 505-345-4107

# Sample Log-In Check List

Client Name: Vertex Resources Services, Inc.	Work Order Nun	nber: 2212F02		RcptNo: 1	
Received By: Cheyenne Cason	12/30/2022 7:30:0	O AM	Chul		
Completed By: Cheyenne Cason	12/30/2022 7:43:2	3 AM	Chul		
Reviewed By:	12/3dr	-			
Chain of Custody					
1. Is Chain of Custody complete?		Yes 🗌	No 🗹	Not Present	
2. How was the sample delivered?		Courier			
Log In  3. Was an attempt made to cool the sample	es?	Yes 🗹	No 🗌	na 🗆	
4. Were all samples received at a temperate	ire of >0° C to 6.0°C	Yes 🗹	No 🗌	NA 🗆	
5. Sample(s) in proper container(s)?		Yes 🗹	No 🗌		
6. Sufficient sample volume for indicated tes	st(s)?	Yes 🗸	No 🗌		
7. Are samples (except VOA and ONG) prop	erly preserved?	Yes 🗸	No 🗌		
8. Was preservative added to bottles?		Yes 🗌	No 🗸	NA 🗌	
9. Received at least 1 vial with headspace <	1/4" for AQ VOA?	Yes 🗌	No 🗌	NA 🗹	
10. Were any sample containers received bro	oken?	Yes	No 🗹	# of property of	
11. Does paperwork match bottle labels?		Yes 🗹	No 🗌	# of preserved bottles checked for pH:	
(Note discrepancies on chain of custody)		F-78	🖂	(<2 or >12 uni Adjusted?	less noted)
2. Are matrices correctly identified on Chain of Custody?		Yes 🗹	No 🗌	Adjusted:	
<ul><li>3. Is it clear what analyses were requested?</li><li>4. Were all holding times able to be met?</li></ul>		Yes ✔ Yes ✔	No □ No □	enecked by: 12	2012
(If no, notify customer for authorization.)		ies 💌	140	Johnson Syr. (2	3014
Special Handling (if applicable)				C.	
15. Was client notified of all discrepancies wi	th this order?	Yes 🗌	No 🗌	NA 🗹	
Person Notified:	Date	£.			
By Whom:	Via:	eMail I	Phone 🗌 Fax	In Person	
Regarding: Client Instructions:					
,					
16. Additional remarks:					
17. Cooler Information		Seal Date	Signed By		
Cooler No Temp °C Condition	Seal Intact Seal No Not Present Morty	Ocui Duto	3		

|--|

District I
1625 N. French Dr., Hobbs, NM 88240
Phone: (575) 393-6161 Fax: (575) 393-0720

District II 811 S. First St., Artesia, NM 88210 Phone:(575) 748-1283 Fax:(575) 748-9720

District III 1000 Rio Brazos Rd., Aztec, NM 87410 Phone:(505) 334-6178 Fax:(505) 334-6170

1220 S. St Francis Dr., Santa Fe, NM 87505 Phone:(505) 476-3470 Fax:(505) 476-3462

**State of New Mexico Energy, Minerals and Natural Resources Oil Conservation Division** 1220 S. St Francis Dr. **Santa Fe, NM 87505** 

CONDITIONS

Action 253322

#### **CONDITIONS**

Operator:	OGRID:
EOG RESOURCES INC	7377
P.O. Box 2267	Action Number:
Midland, TX 79702	253322
	Action Type:
	[C-141] Release Corrective Action (C-141)

#### CONDITIONS

Created By	Condition	Condition Date
amaxwell	None None	8/18/2023