Site Assessment Report

BTA Oil Producers, LLC Grama 8817 JV-P Federal Com #002H

Lea County, New Mexico Section 16, Township 22 South, Range 34 East Latitude 32.38609 North, Longitude -103.48185 West

> Prepared By: Charger Services, LLC 23 W. Industrial Loop Midland, Tx 79701

> > Marcus Gipson



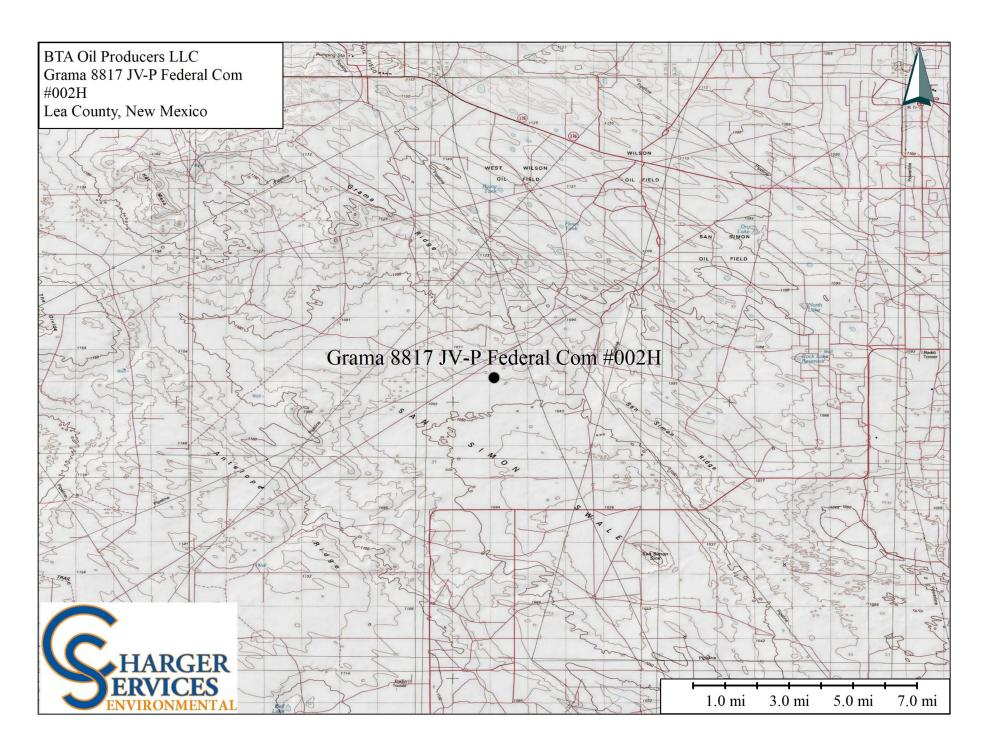
SITE ASSESSMENT

On Wednesday August 8th, Charger Services conducted a site assessment. During the site assessment, an inspection was conducted on the liner floor, seams, side walls, corners, top of side wall, and outside side wall. Charger Services did not observe any defects or abnormalities that would compromise the integrity of the containments ability to retain fluids.

LIMITATIONS

Charger Services, LLC has prepared this Site Assessment Report to the best of its ability. No other warranty, expressed or implied, is made or intended. Charger has examined and relied upon documents referenced in the report and on oral statements made by certain individuals. Charger has not conducted an independent examination of the facts contained in referenced materials and statements. Charger has presumed the genuineness of these documents and statements and that the information provided therein is true and accurate. Charger notes that the facts and conditions referenced in this report may change over time, and the conclusions and recommendations set forth herein are applicable only to the facts and conditions as described at the time of this report.

This report has been prepared for the benefit of BTA Oil Producers, LLC. Use of the information contained in this report is prohibited without the consent of Charger and/or BTA Oil Producers, LLC.



Charger Services

Photographic Log Grama 8817 JV-P Federal Com#002H

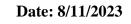






Charger Services

Photographic Log Grama 8817 JV-P Federal Com#002H









Charger Services

Photographic Log Grama 8817 JV-P Federal Com#002H







Charger Services

Photographic Log Grama 8817 JV-P Federal Com#002H







Charger Services

Photographic Log Grama 8817 JV-P Federal Com#002H







Charger Services

Photographic Log Grama 8817 JV-P Federal Com#002H







Charger Services

Photographic Log Grama 8817 JV-P Federal Com#002H







Charger Services

Photographic Log Grama 8817 JV-P Federal Com#002H








Charger Services

Photographic Log Grama 8817 JV-P Federal Com#002H








Charger Services

Photographic Log Grama 8817 JV-P Federal Com#002H







Charger Services

Photographic Log Grama 8817 JV-P Federal Com#002H








Charger Services

Photographic Log Grama 8817 JV-P Federal Com#002H







Charger Services

Photographic Log Grama 8817 JV-P Federal Com#002H







Charger Services

Photographic Log Grama 8817 JV-P Federal Com#002H







Charger Services

Photographic Log Grama 8817 JV-P Federal Com#002H







Charger Services

Photographic Log Grama 8817 JV-P Federal Com#002H







Charger Services

Photographic Log Grama 8817 JV-P Federal Com#002H







Charger Services

Photographic Log Grama 8817 JV-P Federal Com#002H







Charger Services

Photographic Log Grama 8817 JV-P Federal Com#002H







Charger Services

Photographic Log Grama 8817 JV-P Federal Com#002H







Charger Services

Photographic Log Grama 8817 JV-P Federal Com#002H







Charger Services

Photographic Log Grama 8817 JV-P Federal Com#002H







Charger Services

Photographic Log Grama 8817 JV-P Federal Com#002H







Charger Services

Photographic Log Grama 8817 JV-P Federal Com#002H







Charger Services

Photographic Log Grama 8817 JV-P Federal Com#002H







Charger Services

Photographic Log Grama 8817 JV-P Federal Com#002H







Charger Services

Photographic Log Grama 8817 JV-P Federal Com#002H







Charger Services

Photographic Log Grama 8817 JV-P Federal Com#002H







Charger Services

Photographic Log Grama 8817 JV-P Federal Com#002H







Charger Services

Photographic Log Grama 8817 JV-P Federal Com#002H







Charger Services

Photographic Log Grama 8817 JV-P Federal Com#002H







From: Kelton Beaird

To: Rodgers, Scott, EMNRD

Subject: [EXTERNAL] Fwd: BTA - Grama 8817 JV-P Federal Com #002H - 2 day notice

Date: Friday, December 8, 2023 11:29:52 AM

Attachments: Outlook-photo.png

Outlook-photo.png

CAUTION: This email originated outside of our organization. Exercise caution prior to clicking on links or opening attachments.

Scott,

Per our earlier conversation, please see the liner notification below.

Thanks

Get Outlook for iOS

From: MARCUS GIPSON <marcus.gipson@chargerservices.com>

Sent: Friday, December 8, 2023 12:15:11 PM **To:** Kelton Beaird < KBeaird @btaoil.com >

Cc: sterling.hohensee@chargerservices.com <sterling.hohensee@chargerservices.com>

Subject: Fw: BTA - Grama 8817 JV-P Federal Com #002H - 2 day notice

Caution: This email originated from outside of BTA. Do not click links or open attachments unless you recognize the sender and know the content is safe.

Liner notification



Marcus Gipson

Environmental Operations Manager Charger Services, LLC

(432) 557-2296 | www.chargerservices.com marcus.gipson@chargerservices.com 23 W Industrial Loop, Midland, TX 79701

IMPORTANT: The contents of this email and any attachments are confidential. They are intended for the named recipient(s) only. If you have received this email by mistake, please notify the sender immediately and do not disclose the contents to anyone or make copies thereof.

From: MARCUS GIPSON <marcus.gipson@chargerservices.com>

Sent: Thursday, August 3, 2023 3:01 PM

To: nelson.velez@emnrd.nm.gov <nelson.velez@emnrd.nm.gov>

Cc: Kelton Beaird < KBeaird@btaoil.com>; derek.tranum@chargerservices.com

<derek.tranum@chargerservices.com>; jay williamson <jay.williamson@chargerservices.com>;

Shelton Hohensee <shelton.hohensee@chargerservices.com>;

sterling.hohensee@chargerservices.com <sterling.hohensee@chargerservices.com>; Tracie Hecht <tracie.hecht@chargerservices.com>; Zach Cruz <zach.cruz@chargerservices.com> **Subject:** BTA - Grama 8817 JV-P Federal Com #002H - 2 day notice

Good Afternoon,

On Tuesday August 8th Charger Services will perform a liner inspection at the Grama 8817 JV-P Federal Com #002H(nRM2018242652). During the inspection we will gather photographic evidence showing the integrity of the liner, i.e. seams, all connecting points and floor surface. Please let me know if you have any questions or concerns.

Best, Marcus



Marcus Gipson Environmental Project Manager Charger Services, LLC

(432) 557-4822 | www.chargerservices.com marcus.gipson@chargerservices.com 23 W Industrial Loop, Midland, TX 79701

IMPORTANT: The contents of this email and any attachments are confidential. They are intended for the named recipient(s) only. If you have received this email by mistake, please notify the sender immediately and do not disclose the contents to anyone or make copies thereof.

District I
1625 N. French Dr., Hobbs, NM 88240
District II
811 S. First St., Artesia, NM 88210
District III
1000 Rio Brazos Road, Aztec, NM 87410
District IV
1220 S. St. Francis Dr., Santa Fe, NM 87505

State of New Mexico Energy Minerals and Natural Resources Department

Oil Conservation Division 1220 South St. Francis Dr. Santa Fe, NM 87505 Form C-141 Revised August 24, 2018 Submit to appropriate OCD District office

Incident ID	NRM2018242652
District RP	
Facility ID	
Application ID	

Release Notification

Responsible Party

Responsible Party: BTA Oil Producers, LLC	OGRID: 260297
Contact Name: Bob Hall	Contact Telephone: 432-682-3753
Contact email: bhall@btaoil.com	Incident # (assigned by OCD)
Contact mailing address: 104 S. Pecos St., Midland, TX 79701	

Location of Release Source

Site Name.	Site Name: Grama 8817 Fed Com #002H Tank Battery		Site Type: Tank Battery		
Date Release	Discovered	: 6/14/2020		1	olicable) Nearest well: Grama 8817 Fed Com #21 25-43426
Unit Letter	Section	Township	Range	Cour	nty
М	16	225	34E	Le	a
Crude Oil		l(s) Released (Select :		culations or specific	justification for the volumes provided below) Volume Recovered (bbls)
Crude Oil				culations or specific	
	Water		ed (bbls) 35 BBL	ride in the	Volume Recovered (bbls) 35 BBL ☐ Yes ☐ No
		produced water	>10,000 mg/l?		
Condensa	te	Volume Releas	ed (bbls)		Volume Recovered (bbls)
☐ Natural G	as	Volume Releas	ed (Mcf)		Volume Recovered (Mcf)
Other (des	scribe)	Volume/Weigh	t Released (provide ur	nits)	Volume/Weight Recovered (provide units)
		L			

Received by OCD: 9/19/2023 7:35:37 AM ate of New Mexico
Page 2 Oil Conservation Division

Incident ID	NRM2018242652
District RP	
Facility ID	
Application ID	

Was this a major release as defined by	If YES, for what reason(s) does the responsible party consider this a major release?			
19.15.29.7(A) NMAC?	The spill volume was greater than 25 BBL, which the NMOCD Rules define as a major			
☐ Yes ☐ No	release.			
·	otice given to the OCD? By whom? To whom? When and by what means (phone, email, etc)? ling a report of the major release was sent out on 6/14/2020 to NMOCD and BLM personnel			
overseeing the area.				
	Initial Response			
The responsible	party must undertake the following actions immediately unless they could create a safety hazard that would result in injury			
☐ The source of the rele	ossa has boon stonned			
	as been secured to protect human health and the environment.			
	ave been contained via the use of berms or dikes, absorbent pads, or other containment devices.			
	ecoverable materials have been removed and managed appropriately.			
	d above have <u>not</u> been undertaken, explain why:			
has begun, please attach	AC the responsible party may commence remediation immediately after discovery of a release. If remediation a narrative of actions to date. If remedial efforts have been successfully completed or if the release occurred nt area (see 19.15.29.11(A)(5)(a) NMAC), please attach all information needed for closure evaluation.			
	ormation given above is true and complete to the best of my knowledge and understand that pursuant to OCD rules and			
	required to report and/or file certain release notifications and perform corrective actions for releases which may endanger ment. The acceptance of a C-141 report by the OCD does not relieve the operator of liability should their operations have			
failed to adequately investigate and remediate contamination that pose a threat to groundwater, surface water, human health or the environment. In addition, OCD acceptance of a C-141 report does not relieve the operator of responsibility for compliance with any other federal, state, or local laws				
and/or regulations.	The confidence and operator of temperators for compliance with any cuter reacting outer, or recall that			
Printed Name: Bob Hal	Title: Environmental Manager			
Simulation B0	1/1/			
Signature:	Date: 6/30/2020			
email: bhall@btaoil.com Telephone: 432-682-3753				
OCD Only				
D	na Marcus			
Received by:Ramo	na Marcus Date: 6/30/2020 _			

Received by OCD: 9/19/2023 Form C-141	7:35:37 AM State of New Mexico
Page 6	Oil Conservation Division

	Page 39 of 40
Incident ID	
District RP	
Facility ID	
Application ID	

Closure

The responsible party must attach information demonstrating they have complied with all applicable closure requirements and any conditions or directives of the OCD. This demonstration should be in the form of a comprehensive report (electronic submittals in .pdf format are preferred) including a scaled site map, sampling diagrams, relevant field notes, photographs of any excavation prior to backfilling, laboratory data including chain of custody documents of final sampling, and a narrative of the remedial activities. Refer to 19.15.29.12 NMAC.

Closure Report Attachment Checklist: Each of the following items must be included in the closure report.

A scaled site and sampling diagram as described in 19.15.29.1	11 NMAC
Photographs of the remediated site prior to backfill or photos must be notified 2 days prior to liner inspection)	of the liner integrity if applicable (Note: appropriate OCD District office
Laboratory analyses of final sampling (Note: appropriate ODG	C District office must be notified 2 days prior to final sampling)
Description of remediation activities	
and regulations all operators are required to report and/or file certai may endanger public health or the environment. The acceptance of	ations. The responsible party acknowledges they must substantially onditions that existed prior to the release or their final land use in
	Title: Environmental Manager
	Date: 9-19-23
email: kbeaird@btaoil.com	Date:9-19-23 Telephone:
OCD Only	
Received by:	Date:
	of liability should their operations have failed to adequately investigate and water, human health, or the environment nor does not relieve the responsible or regulations.
Closure Approved by: Scott Rodgers	12/08/2023 Date:
Printed Name: Scott Rodgers	Title: Environmental Specialist Advanced
	

District I
1625 N. French Dr., Hobbs, NM 88240
Phone: (575) 393-6161 Fax: (575) 393-0720 District II

811 S. First St., Artesia, NM 88210 Phone:(575) 748-1283 Fax:(575) 748-9720 District III

1000 Rio Brazos Rd., Aztec, NM 87410 Phone:(505) 334-6178 Fax:(505) 334-6170

1220 S. St Francis Dr., Santa Fe, NM 87505 Phone:(505) 476-3470 Fax:(505) 476-3462

State of New Mexico Energy, Minerals and Natural Resources Oil Conservation Division 1220 S. St Francis Dr. **Santa Fe, NM 87505**

CONDITIONS

Action 266672

CONDITIONS

Operator:	OGRID:
BTA OIL PRODUCERS, LLC	260297
104 S Pecos	Action Number:
Midland, TX 79701	266672
	Action Type:
	[C-141] Release Corrective Action (C-141)

CONDITIONS

Created By	Condition	Condition Date
nvelez	None	11/30/2023