

SITE INFORMATION

Closure Report James 29 Federal Com SWD Incident ID: nAPP2321320663 Lea County, New Mexico Unit C Sec 29 T23S R32E 32.280523°, -103.698194°

Point of Release: Gash to a poly flowline in the ROW Release Date: 07.31.2023 Volume Released: 9 Barrels of Produced Water Volume Recovered: 0 Barrels of Produced Water

CARMONA RESOURCES

Prepared for: Cimarex Energy Co. 6001 Deauville Blvd. Suite 300N Midland, Texas 79706

Prepared by: Carmona Resources, LLC 310 West Wall Street Suite 500 Midland, Texas 79701 S

310 West Wall Street, Suite 500 Midland TX, 79701 432.813.1992



TABLE OF CONTENTS

1.0 SITE INFORMATION AND BACKGROUND

2.0 SITE CHARACTERIZATION AND GROUNDWATER

3.0 NMAC REGULATORY CRITERIA

4.0 REMEDIATION ACTIVITIES

5.0 CONCLUSIONS

FIGURES

FIGURE 1OVERVIEWFIGURE 2TOPO	GRAPHIC
------------------------------	---------

FIGURE 3 EXCAVATION

APPENDICES

- APPENDIX A TABLES
- APPENDIX B PHOTOS
- APPENDIX C INITIAL AND FINAL C-141/NMOCD CORRESPONDENCE
- APPENDIX D SITE CHARACTERIZATION AND GROUNDWATER
- APPENDIX E LABORATORY REPORTS



September 11, 2023

New Mexico Oil Conservation Division 1220 South St, Francis Drive Santa Fe, New Mexico 87505

Re: Closure Report James 29 Federal Com SWD Incident ID: nAPP2321320663 Cimarex Energy Co. Site Location: Unit C, S29, T23S, R32E (Lat 32.280523°, Long -103.698194°) Lea County, New Mexico

To whom it may concern:

On behalf of Cimarex Energy Co. (Cimarex), Carmona Resources, LLC has prepared this letter to document site activities for the James 29 Federal Com SWD right-of-way (ROW) spill. The site is located at 32.280523°, -103.698194° within Unit C, S29, T23S, R32E, in Lea County, New Mexico (Figures 1 and 2).

1.0 Site Information and Background

Based on the initial C-141 obtained from the New Mexico Oil Conservation Division (NMOCD), the leak was discovered on July 31, 2023, caused by a gash in a surface poly flowline laying in the ROW. It resulted in approximately nine (9) barrels of produced water, and zero (0) barrels of produced water were recovered. The impacted area was located in the ROW. The initial C-141 form is attached in Appendix C.

2.0 Site Characterization and Groundwater

The site is located within a low karst area. Based on a review of the New Mexico Office of State Engineers and USGS databases, one known water source is within a 0.50-mile radius of the location. The nearest identified well is approximately 0.31 miles Northeast of the site in S20, T23S, R32E and was drilled in 2015. The well has a reported depth to groundwater of 713 feet below the ground surface (ft bgs). A copy of the associated Summary Report is attached in Appendix D.

3.0 NMAC Regulatory Criteria

Per the NMOCD regulatory criteria established in 19.15.29.12 NMAC, the following criteria were utilized in assessing the site.

- Benzene: 10 milligrams per kilogram (mg/kg).
- Benzene, toluene, ethylbenzene, and total xylenes (BTEX): 50 mg/kg.
- TPH: 1,000 mg/kg (GRO + DRO).
- TPH: 2,500 mg/kg (GRO + DRO + MRO).
- Chloride: 20,000 mg/kg.

4.0 Remediation Activities

Carmona Resources personnel were onsite to supervise the remediation activities, collect confirmation samples, and document backfill activities. Before collecting composite confirmation samples, the NMOCD division office was notified via email on August 25, 2023, per Subsection D of 19.15.29.12 NMAC. See Appendix C. The area of CS-1 was excavated to a depth of 3.5' bgs. The areas of CS-2



through CS-5 were excavated to a depth of 4.5' bgs. A total of five (5) confirmation floor samples (CS-1 through CS-5) and nine (9) sidewall samples (SW-1 through SW-9) were collected every 200 square feet to ensure the proper removal of the contaminated soils. All collected samples were analyzed for TPH analysis by EPA method 8015 modified, BTEX by EPA Method 8021B, and chloride by EPA Method 4500. Copies of laboratory analysis and chain-of-custody documentation are included in Appendix E. The excavation depths and confirmation sample locations are shown in Figure 3.

All final confirmation samples were below the reclamation and regulatory requirements for TPH, BTEX, and chloride. Refer to Table 1.

Once the remediation activities were completed, the excavated areas were backfilled with clean material to surface grade. Approximately 80 cubic yards of material were excavated and transported offsite for proper disposal.

5.0 Conclusions

Based on the assessment results and the analytical data, no further actions are required at the site. The final C-141 is attached, and Cimarex formally requests the closure of the spill. If you have any questions regarding this report or need additional information, please get in touch with us at 432-813-1992.

Sincerely,

Carmona Resources, LLC

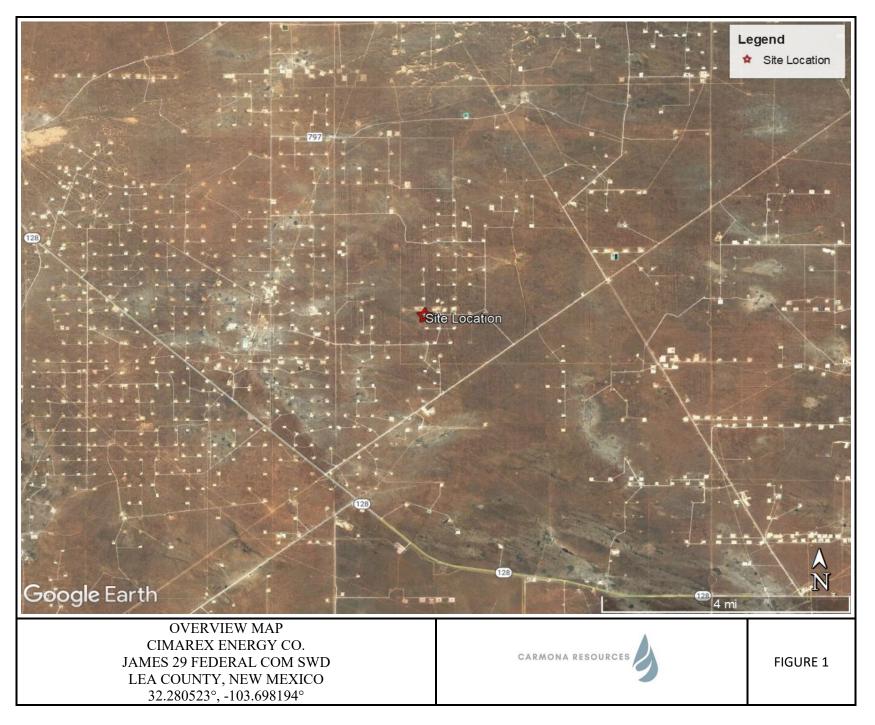
Ashton Thielke Sr. Project Manager

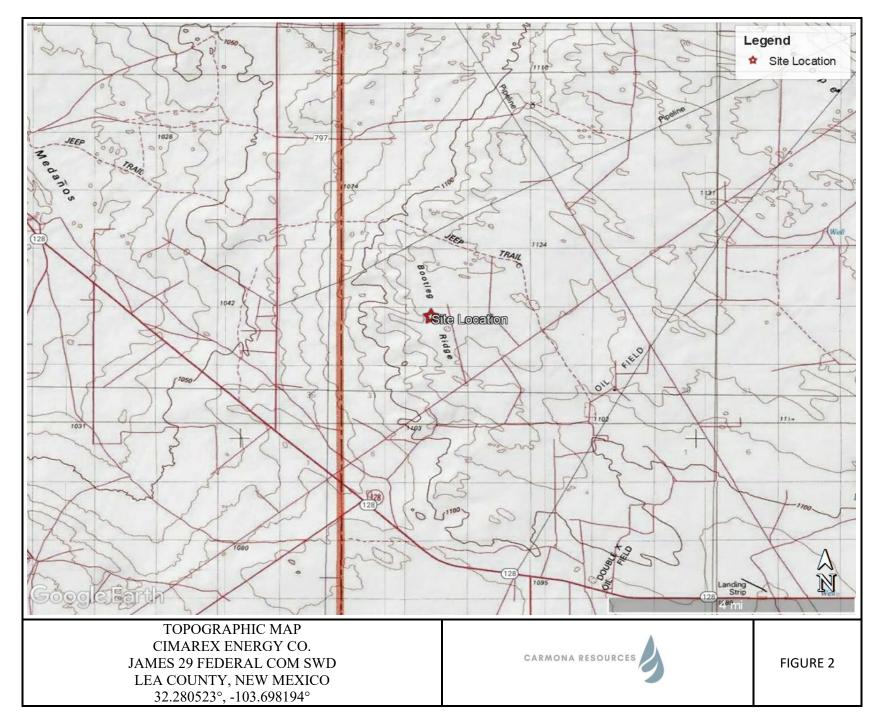
Conner Moehring Sr. Project Manager

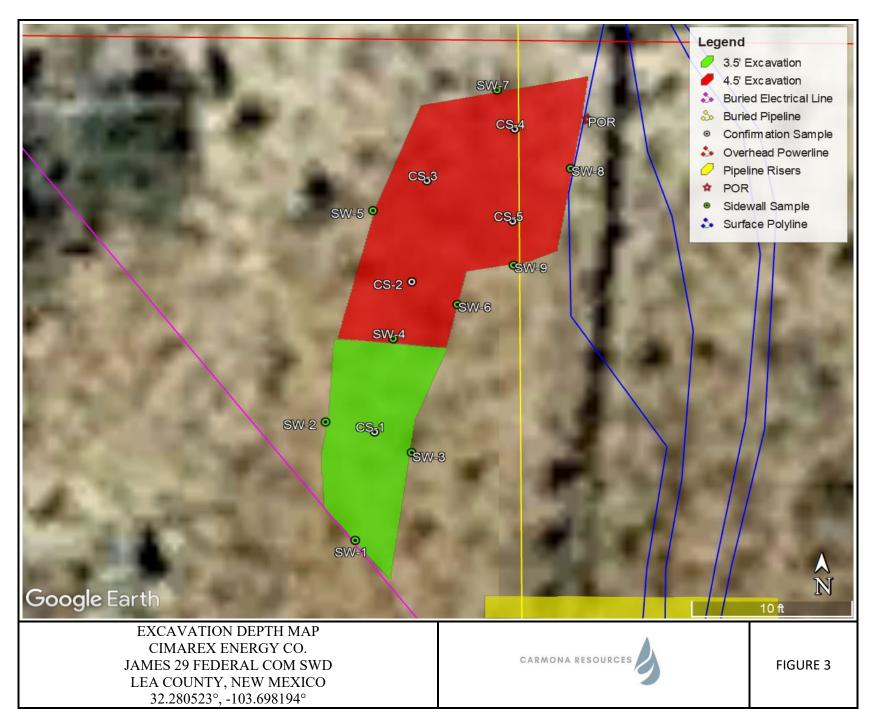
310 West Wall Street, Suite 500 Midland TX, 79701 432.813.1992











APPENDIX A



Table 1 Cimarex James 29 Federal Com SWD Lea County, New Mexico

				TPF	l (mg/kg)		Benzene	Toluene	Ethlybenzene	Xylene	Total BTEX	
Sample ID	Date	Depth (ft)	GRO	DRO	MRO	Total	(mg/kg)	(mg/kg)	(mg/kg)	(mg/kg)	(mg/kg)	Chloride (mg/kg)
CS-1	8/29/2023	3.5	<10.0	<10.0	<10.0	<10.0	<0.050	<0.050	<0.050	<0.150	<0.300	32.0
CS-2	8/29/2023	4.5	<10.0	<10.0	<10.0	<10.0	<0.050	<0.050	<0.050	<0.150	<0.300	6,160
CS-3	8/29/2023	4.5	<10.0	<10.0	<10.0	<10.0	<0.050	<0.050	<0.050	<0.150	<0.300	32.0
CS-4	8/29/2023	4.5	<10.0	<10.0	<10.0	<10.0	<0.050	<0.050	<0.050	<0.150	<0.300	80.0
CS-5	8/29/2023	4.5	<10.0	<10.0	<10.0	<10.0	<0.050	<0.050	<0.050	<0.150	<0.300	2,960
SW-1	8/29/2023	3.5	<10.0	<10.0	<10.0	<10.0	<0.050	<0.050	<0.050	<0.150	<0.300	114
SW-2	8/29/2023	3.5	<10.0	<10.0	<10.0	<10.0	<0.050	<0.050	<0.050	<0.150	<0.300	16.0
SW-3	8/29/2023	3.5	<10.0	<10.0	<10.0	<10.0	<0.050	<0.050	<0.050	<0.150	<0.300	<16.0
SW-4	8/29/2023	1.0	<10.0	<10.0	<10.0	<10.0	<0.050	<0.050	<0.050	<0.150	<0.300	64.0
SW-5	8/29/2023	4.5	<10.0	<10.0	<10.0	<10.0	<0.050	<0.050	<0.050	<0.150	<0.300	48.0
SW-6	8/29/2023	4.5	<10.0	<10.0	<10.0	<10.0	<0.050	<0.050	<0.050	<0.150	<0.300	48.0
SW-7	8/29/2023	4.5	<10.0	<10.0	<10.0	<10.0	<0.050	<0.050	<0.050	<0.150	<0.300	<16.0
SW-8	8/29/2023	4.5	<10.0	<10.0	<10.0	<10.0	<0.050	<0.050	<0.050	<0.150	<0.300	<16.0
SW-9	8/29/2023	4.5	<10.0	<10.0	<10.0	<10.0	<0.050	<0.050	<0.050	<0.150	<0.300	<16.0
	ory Criteria ^A		1,000	mg/kg		2,500 mg/kg	10 mg/kg				50 mg/kg	20,000 mg/kg

(-) Not Analyzed

^A – Table 1 - 19.15.29 NMAC

mg/kg - milligram per kilogram TPH - Total Petroleum Hydrocarbons

ft - feet (CS) Confirmation Smaple

(SW) Sidewall Sample

APPENDIX B



PHOTOGRAPHIC LOG

Cimarex Energy Co.


Photograph No. 1

Facility:	James 29 Federal Com SWD

County: Lea County, New Mexico

Description:

View North, area of CS-1 through CS-5.



Photograph No. 2

Facility: James 29 Federal Com SWD

County: Lea County, New Mexico

Description:

View North, area of CS-2 through CS-5.





Photograph No. 3

- Facility: James 29 Federal Com SWD
- County: Lea County, New Mexico

Description:

View South, area of CS-1 through CS-5.





APPENDIX C



District I 1625 N. French Dr., Hobbs, NM 88240 District II 811 S. First St., Artesia, NM 88210 District III 1000 Rio Brazos Road, Aztec, NM 87410 District IV 1220 S. St. Francis Dr., Santa Fe, NM 87505 State of New Mexico Energy Minerals and Natural Resources Department

Oil Conservation Division 1220 South St. Francis Dr. Santa Fe, NM 87505 Form C-141 Revised August 24, 2018 Submit to appropriate OCD District office

)

Incident ID	nAPP2321320663
District RP	
Facility ID	
Application ID	

Release Notification

Responsible Party

Responsible Party: Cimarex Energy Co.	OGRID: 215099
Contact Name: Laci Luig	Contact Telephone: (432) 571-7800
Contact email: laci.luig@coterra.com	Incident # (assigned by OCD) nAPP2321320663
Contact mailing address: 6001 Deauville Blvd., Suite 300N	
Midland, TX 79706	

Location of Release Source

Latitude 32.280523_

Longitude -103.698194_ (NAD 83 in decimal degrees to 5 decimal places)

Site Name: James 29 Federal Com SWD	Site Type: R.O.W.
Date Release Discovered: 7/31/2023	API# (if applicable)

Unit Letter	Section	Township	Range	County
С	29	23S	32E	Lea

Surface Owner: State Federal Tribal Private (Name:

Nature and Volume of Release

Material(s) Released (Select all that apply and attach calculations or specific justification for the volumes provided below)

	(b) itereased (bereet an mat appr) and attach eared attaches of speetine	
Crude Oil	Volume Released (bbls)	Volume Recovered (bbls)
Produced Water	Volume Released (bbls) 9	Volume Recovered (bbls) 0
	Is the concentration of dissolved chloride in the produced water >10,000 mg/l?	Yes No
Condensate	Volume Released (bbls)	Volume Recovered (bbls)
Natural Gas	Volume Released (Mcf)	Volume Recovered (Mcf)
Other (describe)	Volume/Weight Released (provide units)	Volume/Weight Recovered (provide units)
Cause of Release: Equip	ment Failure	
1	bly flowline laying in a ROW. The cause of the release is soil and develop a remediation plan.	s still being investigated. An environmental company
Amount released: 9 barro	els of produced water	
Amount recovered: 0		
1		

Oil Conservation Division

Incident ID	nAPP2321320663
District RP	
Facility ID	
Application ID	

Was this a major release as defined by 19.15.29.7(A) NMAC?	If YES, for what reason(s) does the responsible party consider this a major release?
If YES, was immediate no By: Gloria Garza To: OCD Enviro., BLM	otice given to the OCD? By whom? To whom? When and by what means (phone, email, etc)?
By: Email	

Initial Response

The responsible party must undertake the following actions immediately unless they could create a safety hazard that would result in injury

 \square The source of the release has been stopped.

The impacted area has been secured to protect human health and the environment.

Released materials have been contained via the use of berms or dikes, absorbent pads, or other containment devices.

All free liquids and recoverable materials have been removed and managed appropriately.

If all the actions described above have not been undertaken, explain why:

Per 19.15.29.8 B. (4) NMAC the responsible party may commence remediation immediately after discovery of a release. If remediation has begun, please attach a narrative of actions to date. If remedial efforts have been successfully completed or if the release occurred within a lined containment area (see 19.15.29.11(A)(5)(a) NMAC), please attach all information needed for closure evaluation.

I hereby certify that the information given above is true and complete to the best of my knowledge and understand that pursuant to OCD rules and regulations all operators are required to report and/or file certain release notifications and perform corrective actions for releases which may endanger public health or the environment. The acceptance of a C-141 report by the OCD does not relieve the operator of liability should their operations have failed to adequately investigate and remediate contamination that pose a threat to groundwater, surface water, human health or the environment. In addition, OCD acceptance of a C-141 report does not relieve the operator of responsibility for compliance with any other federal, state, or local laws and/or regulations.

Printed Name: Laci Luig	Title: ESH Specialist
Signature:	_ Date: 7/31/2023 Telephone: (432) 208-3035
OCD Only	
Received by:	Date:





< SVC-Pro

Saturated Soil Calculation

Spill Name					
L(Ft)	W(Ft)		D(ln)		Oil %
20	23		10		(%)
	Soil D	efinit	ions		
H20 Spil	l Total:	9.5	6 Bbls		
Oil Spill	Total:	0.0	0.00 Bbls		
Total Spi	Total Spilled: 9		6 Bbls		
Total Spilled:		40	1.43 Gal	S	
1			2 авс		3 Def
4 сні		-	5 JKL		<u>6</u> мно
7 pqrs		-	8 TUV		9 wxyz
•		0			$\langle \times \rangle$

Received by OCD: 9/13/2023 7:09:49 AM Form C-141 State of New Mexico

Page 3

Oil Conservation Division

	Page 19 of 52
Incident ID	
District RP	
Facility ID	
Application ID	

Site Assessment/Characterization

This information must be provided to the appropriate district office no later than 90 days after the release discovery date.

What is the shallowest depth to groundwater beneath the area affected by the release?	(ft bgs)
Did this release impact groundwater or surface water?	🗌 Yes 🗌 No
Are the lateral extents of the release within 300 feet of a continuously flowing watercourse or any other significant watercourse?	🗌 Yes 🗌 No
Are the lateral extents of the release within 200 feet of any lakebed, sinkhole, or playa lake (measured from the ordinary high-water mark)?	🗌 Yes 🗌 No
Are the lateral extents of the release within 300 feet of an occupied permanent residence, school, hospital, institution, or church?	🗌 Yes 🗌 No
Are the lateral extents of the release within 500 horizontal feet of a spring or a private domestic fresh water well used by less than five households for domestic or stock watering purposes?	🗌 Yes 🗌 No
Are the lateral extents of the release within 1000 feet of any other fresh water well or spring?	🗌 Yes 🗌 No
Are the lateral extents of the release within incorporated municipal boundaries or within a defined municipal fresh water well field?	🗌 Yes 🗌 No
Are the lateral extents of the release within 300 feet of a wetland?	🗌 Yes 🗌 No
Are the lateral extents of the release overlying a subsurface mine?	🗌 Yes 🗌 No
Are the lateral extents of the release overlying an unstable area such as karst geology?	🗌 Yes 🗌 No
Are the lateral extents of the release within a 100-year floodplain?	🗌 Yes 🗌 No
Did the release impact areas not on an exploration, development, production, or storage site?	🗌 Yes 🗌 No

Attach a comprehensive report (electronic submittals in .pdf format are preferred) demonstrating the lateral and vertical extents of soil contamination associated with the release have been determined. Refer to 19.15.29.11 NMAC for specifics.

Characterization Report Checklist: Each of the following items must be included in the report.

Scaled site map showing impacted area, surface features, subsurface features, delineation points, and monitoring wells.
Field data
Data table of soil contaminant concentration data
Depth to water determination
Determination of water sources and significant watercourses within 1/2-mile of the lateral extents of the release
Boring or excavation logs
Photographs including date and GIS information
Topographic/Aerial maps

Laboratory data including chain of custody

If the site characterization report does not include completed efforts at remediation of the release, the report must include a proposed remediation plan. That plan must include the estimated volume of material to be remediated, the proposed remediation technique, proposed sampling plan and methods, anticipated timelines for beginning and completing the remediation. The closure criteria for a release are contained in Table 1 of 19.15.29.12 NMAC, however, use of the table is modified by site- and release-specific parameters.

Received by OCD: 9/13/ Form C-141 Page 4	2023 7:09:49 AM State of New Mexico Oil Conservation Division		Incident ID	Page 20 of 5
rage 4		I	District RP Facility ID Application ID	
regulations all operators a public health or the envir failed to adequately inves addition, OCD acceptanc and/or regulations.	nformation given above is true and complete to the are required to report and/or file certain release no onment. The acceptance of a C-141 report by the tigate and remediate contamination that pose a the e of a C-141 report does not relieve the operator of	otifications and perform co OCD does not relieve the areat to groundwater, surfa of responsibility for comp	orrective actions for rele e operator of liability shace water, human health liance with any other fe	eases which may endanger ould their operations have or the environment. In deral, state, or local laws
Printed Name:		Title:		
Signature: <u>A</u> ac [·]	20	Date:		
email:		Telephone:		
OCD Only Received by: Scott	Rodgers	Date:09/	13/2023	

Page 6

Oil Conservation Division

Incident ID	
District RP	
Facility ID	
Application ID	

Closure

The responsible party must attach information demonstrating they have complied with all applicable closure requirements and any conditions or directives of the OCD. This demonstration should be in the form of a comprehensive report (electronic submittals in .pdf format are preferred) including a scaled site map, sampling diagrams, relevant field notes, photographs of any excavation prior to backfilling, laboratory data including chain of custody documents of final sampling, and a narrative of the remedial activities. Refer to 19.15.29.12 NMAC.

<u>Closure Report Attachment Checklist</u> : Each of the following it	tems must be included in the closure report.
A scaled site and sampling diagram as described in 19.15.29.1	1 NMAC
Photographs of the remediated site prior to backfill or photos must be notified 2 days prior to liner inspection)	of the liner integrity if applicable (Note: appropriate OCD District office
Laboratory analyses of final sampling (Note: appropriate ODC	C District office must be notified 2 days prior to final sampling)
Description of remediation activities	
and regulations all operators are required to report and/or file certain may endanger public health or the environment. The acceptance of	nediate contamination that pose a threat to groundwater, surface water, a C-141 report does not relieve the operator of responsibility for tions. The responsible party acknowledges they must substantially nditions that existed prior to the release or their final land use in CD when reclamation and re-vegetation are complete.
Signature: <u>Lac'</u>	
	Telephone:
	ı
OCD Only	
Received by: Scott Rodgers	Date: 09/13/2023
	of liability should their operations have failed to adequately investigate and water, human health, or the environment nor does not relieve the responsible or regulations.
Closure Approved by:	Date:
Printed Name:	Title:

From:	Wells, Shelly, EMNRD
То:	Laci Luig
Cc:	Bratcher, Michael, EMNRD; Velez, Nelson, EMNRD
Subject:	RE: [EXTERNAL] nAPP2321320663 James 29 Federal ROW sample notification
Date:	Friday, August 25, 2023 4:30:17 PM
Attachments:	image001.jpg
	<u>O.ipa</u>

WARNING: This email originated from outside of Coterra Energy. Do not click links or open attachments unless you recognize the sender, are expecting the content and know it is safe.



Good afternoon Laci,

The OCD has received your notification. Include a copy of this and all notifications in the remedial and/or closure reports to ensure the notifications are documented in the project file.

Thank you,

Shelly

Shelly Wells * Environmental Specialist-Advanced Environmental Bureau EMNRD-Oil Conservation Division 1220 S. St. Francis Drive|Santa Fe, NM 87505 (505)469-7520<u>|Shelly.Wells@emnrd.nm.gov</u> http://www.emnrd.state.nm.us/OCD/

From: Laci Luig <Laci.Luig@coterra.com>
Sent: Friday, August 25, 2023 1:26 PM
To: Enviro, OCD, EMNRD <OCD.Enviro@emnrd.nm.gov>; BLM Spill Notifications
<BLM_NM_CFO_Spill@blm.gov>
Cc: Ashton Thielke <Ashton.Thielke@coterra.com>; Gilbert Priego
<GilbertP@carmonaresources.com>
Subject: [EXTERNAL] nAPP2321320663 James 29 Federal ROW sample notification

CAUTION: This email originated outside of our organization. Exercise caution prior to clicking on links or opening attachments.

All,

This email serves as notification for confirmation sampling on the James 29 Federal SWD ROW. Confirmation sampling is scheduled to begin as early as 09:00 (MST)

Wednesday, August 30th, weather and soil conditions permitting. Carmona Resources will be onsite to collect the confirmation samples.

Coordinates: 32.280523, -103.698194

Thank you,



Laci Luig | Environmental, Health & Safety Specialist T: 432.571.7810 | M: 432.208.3035 | <u>laci.luig@coterra.com</u> | <u>www.coterra.com</u> Coterra Energy Inc. | 6001 Deauville Blvd., Suite 300N | Midland, TX 79706

Coterra Energy Inc. is the result of the merger of Cimarex Energy Co. and Cabot Oil & Gas Corporation on October 1, 2021.

This message may contain confidential and/or privileged information. If you are not the addressee or authorized to receive this for the addressee, you must not use, copy, disclose or take any action based on this message or any information herein. If you have received this message in error, please advise the sender immediately by reply e-mail and delete this message.

APPENDIX D



Received by OCD: 9/13/2023 7:09:49 AM Nearest water well Cimarex Energy Co.

478.47' - Drilled 1976 💡

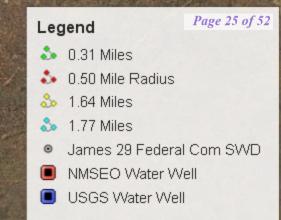
713' - Drilled 2015 💿

James 29 Federal Com SWD

ALL MAN

1

Released to Imaging: 1/10/2024 1:47:31 PM



400' - Drilled 1912

2 N

Qames 29 Federal Com SWD





1 mi

New Mexico Office of the State Engineer Water Column/Average Depth to Water

(A CLW##### in the POD suffix indicates the POD has been replaced & no longer serves a water right file.)	(R=POD has been replaced, O=orphaned, C=the file is closed)		· ·					2=NE 3	=SW 4=SE gest) (N	E) IAD83 UTM in me	eters)	(In feet)	
POD Number	POD Sub- Code basin C		Q	Q	Q				x		Distance	Depth	Depth	Water Column
C 03851 POD1	CUB	LE	-				23S		622880	-	481	1392	713	679
C 03529 POD1	С	LE	2	4	3	29	23S	32E	622651	3571212 🌍	1063	550		
C 04712 POD2	CUB	LE	4	4	4	17	23S	32E	623332	3574331 🌍	2186	55		
C 04712 POD1	CUB	LE	1	4	1	31	23S	32E	620917	3570289 🌍	2596	55		
<u>C 02216</u>	CUB	LE	2	2	4	21	23S	32E	625035	3573261* 🌍	2635	585	400	185
C 03555 POD1	С	LE	2	2	1	05	24S	32E	622748	3569233 🌍	3044	600	380	220
C 04712 POD3	CUB	ED	4	1	2	24	23S	31E	619651	3573877 🌍	3349	55		
										Avera	ge Depth to	Water:	497	feet
											Minimum	Depth:	380	feet
											Maximum	Depth:	713	feet
Record Count: 7														

Record Count: 7

UTMNAD83 Radius Search (in meters):

Easting (X): 622591.25

Northing (Y): 3572274.1

Radius: 4000

*UTM location was derived from PLSS - see Help

The data is furnished by the NMOSE/ISC and is accepted by the recipient with the expressed understanding that the OSE/ISC make no warranties, expressed or implied, concerning the accuracy, completeness, reliability, usability, or suitability for any particular purpose of the data.

Page 27 of 52



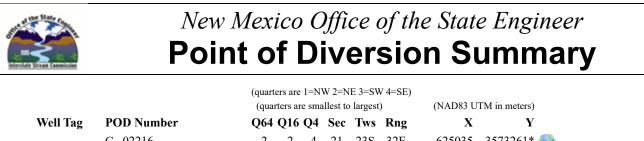
New Mexico Office of the State Engineer **Point of Diversion Summary**

			(quart	ers are	1=NV	W 2=N	E 3=SW	′ 4=SE)				
			(qua	rters ar	e sma	llest to	o largest)		(NAI	D83 UT	M in meters)	
Well Tag	POD	Number	Q64	Q16	Q4	Sec	Tws	Rng		Х	Y	
	C 0.	3851 POD1	3	3	4	20	23S	32E	622	2880	3572660 🌍	
x Driller Lic Driller Naı		1723	Driller	· Con	ıpan	ıy:	SBC CO.	~ /	C DBA	STEV	VART BROTH	ERS DRILLING
Drill Start	Date:	08/19/2015	Drill F	inish	Dat	e:	10	0/02/20	15	Plu	g Date:	
Log File Date: 11/10/2015			PCW	Rev I	Date	:				Source:		Artesian
Pump Type	e:		Pipe D	ischa	rge	Size:	:			Estimated Yield:		3 GPM
Casing Size: 5.00			Depth	Well	:		1392 feet			De	pth Water:	713 feet
ζ.	Wate	er Bearing Stratif	fications:		То	p l	Bottom	Desc	ription	1		
					135	54	1380	Lim	estone/I	Dolom	ite/Chalk	
X		Casing Per	forations:		То	p l	Bottom	l				
					135	54	1383					

The data is furnished by the NMOSE/ISC and is accepted by the recipient with the expressed understanding that the OSE/ISC make no warranties, expressed or implied, concerning the accuracy, completeness, reliability, usability, or suitability for any particular purpose of the data.

8/7/23 3:21 PM

POINT OF DIVERSION SUMMARY



C 0	2216	2	2	4	21	23S	32E	625035	3573261* 🌍	
x Driller License:		Driller	Con	ıpan	ıy:					
Driller Name:	UNKNOWN									
Drill Start Date:		Drill F	inish	Dat	e:		12/31/1912	2 Pl	ug Date:	
Log File Date:		PCW I	Rev I	Date	:			So	ource:	
Pump Type:		Pipe D	ischa	irge	Size:	:		Es	timated Yield:	7 GPM
Casing Size:	6.50	Depth	Well	:		-	585 feet	De	epth Water:	400 feet

*UTM location was derived from PLSS - see Help

The data is furnished by the NMOSE/ISC and is accepted by the recipient with the expressed understanding that the OSE/ISC make no warranties, expressed or implied, concerning the accuracy, completeness, reliability, usability, or suitability for any particular purpose of the data.

8/7/23 3:22 PM

POINT OF DIVERSION SUMMARY

Received 4by QGD: 9/13/2023 7:09:49 AM

USGS Home Contact USGS Search USGS

Science for a changing world

National Water Information System: Web Interface

USGS Water Resources

Data Category:		Geographic Area:		
Groundwater	~	New Mexico	~	GO

Click to hideNews Bulletins

- Explore the NEW USGS National Water Dashboard interactive map to access real-time water data from over 13,500 stations nationwide.
- Full News 🔊

Groundwater levels for New Mexico

Click to hide state-specific text

Important: <u>Next Generation Monitoring Location Page</u>

Search Results -- 1 sites found

Agency code = usgs site_no list =

• 321732103401701

Minimum number of levels = 1

Save file of selected sites to local disk for future upload

USGS 321732103401701 23S.32E.21.223444

Lea County, New Mexico Latitude 32°17'32", Longitude 103°40'17" NAD27 Land-surface elevation 3,682 feet above NAVD88 The depth of the well is 550 feet below land surface. This well is completed in the Other aquifers (N9999OTHER) national aquifer. This well is completed in the Santa Rosa Sandstone (231SNRS) local aquifer. **Output formats**

output formuts							
Table of data							
Tab-separated data							
Graph of data							
Reselect period							

Date	Time	? Water- level date- time accuracy	? Parameter code	Water level, feet below land surface	Water level, feet above specific vertical datum	Referenced vertical datum	? Status	? Method of measurement	? Measuring agency	? Source (measur(
1972-09-21		D	62610		3199.51	NGVD29	Р	Z		
1972-09-21		D	62611		3201.25	NAVD88	Р	Z		
1972-09-21		D	72019	480.75			Р	Z		
1976-12-07		D	62610		3201.79	NGVD29	1	Z		
1976-12-07		D	62611		3203.53	NAVD88	1	Z		
1976-12-07		D	72019	478.47			1	Z		

Explanation							
Section		Description					
Water-level date-time accuracy	D	Date is accurate to the Day					
Parameter code	62610	Groundwater level above NGVD 1929, feet					
Parameter code	62611	Groundwater level above NAVD 1988, feet					
Parameter code 72		Depth to water level, feet below land surface					

Rottins Units Wategdata una gov (122/1) wis and provide ste_no=321732103401701&agency_cd=USGS&format=html

Reseized4b26 QGD: 9/13/2023 7:09:49 AM

USGS Groundwater for New Mexico: Water Levels -- 1 sites

Page 31 of 52

Section	Code	Description
Referenced vertical datum	NAVD88	North American Vertical Datum of 1988
Referenced vertical datum	NGVD29	National Geodetic Vertical Datum of 1929
Status	1	Static
Status	Р	Pumping
Method of measurement	Z	Other.
Measuring agency		Not determined
Source of measurement		Not determined
Water-level approval status	А	Approved for publication Processing and review completed.

Questions or Comments Automated retrievals Help Data Tips Explanation of terms Subscribe for system changes News

Accessibility FOIA Privacy Policies and Notices

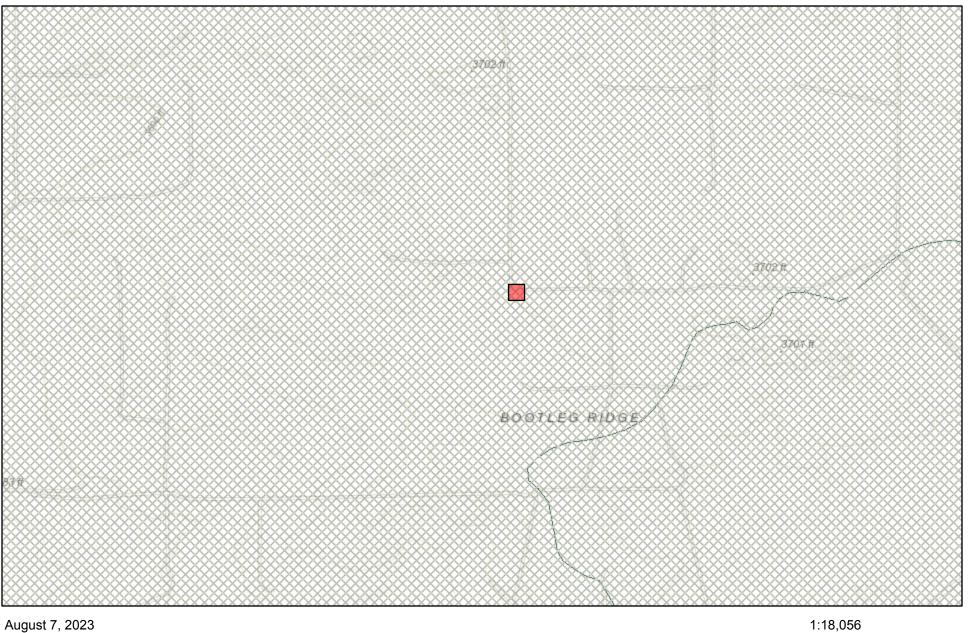
U.S. Department of the Interior | U.S. Geological Survey Title: Groundwater for New Mexico: Water Levels URL: https://nwis.waterdata.usgs.gov/nm/nwis/gwlevels?


Page Contact Information: <u>New Mexico Water Data Maintainer</u> Page Last Modified: 2023-08-07 17:26:18 EDT 0.3 0.26 nadww01



.

New Mexico NFHL Data





FEMA, Sources: Esri, HERE, Garmin, Intermap, increment P Corp., GEBCO, USGS, FAO, NPS, NRCAN, GeoBase, IGN, Kadaster NL, Ordnance Survey,

nmflood.org is made possible through a collaboration with NMDHSEM,

This is a non-regulatory product for informational use only. Please consult your local floodplain administrator for further information.

APPENDIX E





August 30, 2023

ASHTON THIELKE CARMONA RESOURCES 310 W WALL ST SUITE 415 MIDLAND, TX 79701

RE: JAMES 29 FEDERAL COM SWD ROW

Enclosed are the results of analyses for samples received by the laboratory on 08/29/23 14:10.

Cardinal Laboratories is accredited through Texas NELAP under certificate number T104704398-22-15. Accreditation applies to drinking water, non-potable water and solid and chemical materials. All accredited analytes are denoted by an asterisk (*). For a complete list of accredited analytes and matrices visit the TCEQ website at www.tceq.texas.gov/field/qa/lab_accred_certif.html.

Cardinal Laboratories is accreditated through the State of Colorado Department of Public Health and Environment for:

Method EPA 552.2	Haloacetic Acids (HAA-5)
Method EPA 524.2	Total Trihalomethanes (TTHM)
Method EPA 524.4	Regulated VOCs (V1, V2, V3)

Accreditation applies to public drinking water matrices.

This report meets NELAP requirements and is made up of a cover page, analytical results, and a copy of the original chain-of-custody. If you have any questions concerning this report, please feel free to contact me.

Sincerely,

Celey D. Keine

Celey D. Keene Lab Director/Quality Manager



Analytical Results For:

CARMONA RESOURCES ASHTON THIELKE 310 W WALL ST SUITE 415 MIDLAND TX, 79701 Fax To:

Received:	08/29/2023	Sampling Date:	08/29/2023
Reported:	08/30/2023	Sampling Type:	Soil
Project Name:	JAMES 29 FEDERAL COM SWD ROW	Sampling Condition:	Cool & Intact
Project Number:	2113	Sample Received By:	Tamara Oldaker
Project Location:	LEA COUNTY, NEW MEXICO		

Sample ID: CS - 1 (3.5') (H234693-01)

BTEX 8021B	mg/kg		Analyze	Analyzed By: MS					
Analyte	Result	Reporting Limit	Analyzed	Method Blank	BS	% Recovery	True Value QC	RPD	Qualifier
Benzene*	<0.050	0.050	08/29/2023	ND	2.00	100	2.00	0.943	
Toluene*	<0.050	0.050	08/29/2023	ND	1.92	96.2	2.00	0.326	
Ethylbenzene*	<0.050	0.050	08/29/2023	ND	2.01	101	2.00	0.470	
Total Xylenes*	<0.150	0.150	08/29/2023	ND	6.03	101	6.00	0.324	
Total BTEX	<0.300	0.300	08/29/2023	ND					
Surrogate: 4-Bromofluorobenzene (PID	103	% 71.5-13	4						
Chloride, SM4500Cl-B	mg/kg		Analyzed By: AC						
Analyte	Result	Reporting Limit	Analyzed	Method Blank	BS	% Recovery	True Value QC	RPD	Qualifier
Chloride	32.0	16.0	08/30/2023	ND	416	104	400	3.77	
TPH 8015M	mg/kg		Analyzed By: MS						
Analyte	Result	Reporting Limit	Analyzed	Method Blank	BS	% Recovery	True Value QC	RPD	Qualifier
GRO C6-C10*	<10.0	10.0	08/30/2023	ND	208	104	200	0.0144	
DRO >C10-C28*	<10.0	10.0	08/30/2023	ND	229	115	200	0.283	
EXT DRO >C28-C36	<10.0	10.0	08/30/2023	ND					
Surrogate: 1-Chlorooctane	94.1	% 48.2-13	4						
Surrogate: 1-Chlorooctadecane	107	% 49.1-14	8						

Cardinal Laboratories

*=Accredited Analyte

PLEASE NOTE: Liability and Damages. Cardinal's liability and client's exclusive remedy for any claim arising, whether based in contract or tort, shall be limited to the amount paid by client for analyses. All claims, including those for negligence and any other cause whatsoever shall be deemed waived unless made in writing and received by Cardinal within thirty (30) days after completion of the applicable service. In no event shall Cardinal be liable for incidental or consequential damages, including, without limitation, business interruptions, loss of use, or loss of profits incurred by client, its subsidiaries, affiliates or successors arising out of or related to the performance of the services hereunder by Cardinal, regardless of whether such claim is based upon any of the above stated reasons or otherwise. Results relate only to the sample identified above. This report shall not be reproduced except in full with written approval of Cardinal Laboratories.

Celez D. Keine

Celey D. Keene, Lab Director/Quality Manager



Analytical Results For:

CARMONA RESOURCES ASHTON THIELKE 310 W WALL ST SUITE 415 MIDLAND TX, 79701 Fax To:

Received:	08/29/2023	Sampling Date:	08/29/2023
Reported:	08/30/2023	Sampling Type:	Soil
Project Name:	JAMES 29 FEDERAL COM SWD ROW	Sampling Condition:	Cool & Intact
Project Number:	2113	Sample Received By:	Tamara Oldaker
Project Location:	LEA COUNTY, NEW MEXICO		

Sample ID: CS - 2 (4.5') (H234693-02)

BTEX 8021B	mg/kg		Analyzed By: MS						
Analyte	Result	Reporting Limit	Analyzed	Method Blank	BS	% Recovery	True Value QC	RPD	Qualifier
Benzene*	<0.050	0.050	08/29/2023	ND	2.00	100	2.00	0.943	
Toluene*	<0.050	0.050	08/29/2023	ND	1.92	96.2	2.00	0.326	
Ethylbenzene*	<0.050	0.050	08/29/2023	ND	2.01	101	2.00	0.470	
Total Xylenes*	<0.150	0.150	08/29/2023	ND	6.03	101	6.00	0.324	
Total BTEX	<0.300	0.300	08/29/2023	ND					
Surrogate: 4-Bromofluorobenzene (PID	104	% 71.5-13	4						
Chloride, SM4500Cl-B	mg/kg		Analyzed By: AC						
Analyte	Result	Reporting Limit	Analyzed	Method Blank	BS	% Recovery	True Value QC	RPD	Qualifier
Chloride	6160	16.0	08/30/2023	ND	416	104	400	3.77	
TPH 8015M	mg,	/kg	Analyze	d By: MS					
Analyte	Result	Reporting Limit	Analyzed	Method Blank	BS	% Recovery	True Value QC	RPD	Qualifier
GRO C6-C10*	<10.0	10.0	08/30/2023	ND	208	104	200	0.0144	
DRO >C10-C28*	<10.0	10.0	08/30/2023	ND	229	115	200	0.283	
EXT DRO >C28-C36	<10.0	10.0	08/30/2023	ND					
Surrogate: 1-Chlorooctane	95.1	% 48.2-13	4						
Surrogate: 1-Chlorooctadecane	110 9	% 49.1-14	8						

Cardinal Laboratories

*=Accredited Analyte

PLEASE NOTE: Liability and Damages. Cardinal's liability and client's exclusive remedy for any claim arising, whether based in contract or tort, shall be limited to the amount paid by client for analyses. All claims, including those for negligence and any other cause whatsoever shall be deemed waived unless made in writing and received by Cardinal within thirty (30) days after completion of the applicable service. In no event shall Cardinal be liable for incidental or consequential damages, including, without limitation, business interruptions, loss of use, or loss of profits incurred by client, its subsidiaries, affiliates or successors arising out of or related to the performance of the services hereunder by Cardinal, regardless of whether such claim is based upon any of the above stated reasons or otherwise. Results relate only to the sample identified above. This report shall not be reproduced except in full with written approval of Cardinal Laboratories.

Celez D. Keine

Celey D. Keene, Lab Director/Quality Manager



CARMONA RESOURCES ASHTON THIELKE 310 W WALL ST SUITE 415 MIDLAND TX, 79701 Fax To:

Received:	08/29/2023	Sampling Date:	08/29/2023
Reported:	08/30/2023	Sampling Type:	Soil
Project Name:	JAMES 29 FEDERAL COM SWD ROW	Sampling Condition:	Cool & Intact
Project Number:	2113	Sample Received By:	Tamara Oldaker
Project Location:	LEA COUNTY, NEW MEXICO		

Sample ID: CS - 3 (4.5') (H234693-03)

BTEX 8021B	mg,	/kg	Analyze	d By: MS					
Analyte	Result	Reporting Limit	Analyzed	Method Blank	BS	% Recovery	True Value QC	RPD	Qualifier
Benzene*	<0.050	0.050	08/29/2023	ND	2.00	100	2.00	0.943	
Toluene*	<0.050	0.050	08/29/2023	ND	1.92	96.2	2.00	0.326	
Ethylbenzene*	<0.050	0.050	08/29/2023	ND	2.01	101	2.00	0.470	
Total Xylenes*	<0.150	0.150	08/29/2023	ND	6.03	101	6.00	0.324	
Total BTEX	<0.300	0.300	08/29/2023	ND					
Surrogate: 4-Bromofluorobenzene (PID	104	% 71.5-13	4						
Chloride, SM4500Cl-B	mg,	/kg	Analyze	d By: AC					
Analyte	Result	Reporting Limit	Analyzed	Method Blank	BS	% Recovery	True Value QC	RPD	Qualifier
Chloride	32.0	16.0	08/30/2023	ND	416	104	400	3.77	
TPH 8015M	mg,	/kg	Analyze	d By: MS					
Analyte	Result	Reporting Limit	Analyzed	Method Blank	BS	% Recovery	True Value QC	RPD	Qualifier
GRO C6-C10*	<10.0	10.0	08/30/2023	ND	208	104	200	0.0144	
DRO >C10-C28*	<10.0	10.0	08/30/2023	ND	229	115	200	0.283	
EXT DRO >C28-C36	<10.0	10.0	08/30/2023	ND					
Surrogate: 1-Chlorooctane	97.2	% 48.2-13	4						
Surrogate: 1-Chlorooctadecane	111 9	% 49.1-14	8						

Cardinal Laboratories

*=Accredited Analyte

Celez D. Keine

Celey D. Keene, Lab Director/Quality Manager



CARMONA RESOURCES ASHTON THIELKE 310 W WALL ST SUITE 415 MIDLAND TX, 79701 Fax To:

Received:	08/29/2023	Sampling Date:	08/29/2023
Reported:	08/30/2023	Sampling Type:	Soil
Project Name:	JAMES 29 FEDERAL COM SWD ROW	Sampling Condition:	Cool & Intact
Project Number:	2113	Sample Received By:	Tamara Oldaker
Project Location:	LEA COUNTY, NEW MEXICO		

Sample ID: CS - 4 (4.5') (H234693-04)

BTEX 8021B	mg,	/kg	Analyze	d By: MS					
Analyte	Result	Reporting Limit	Analyzed	Method Blank	BS	% Recovery	True Value QC	RPD	Qualifier
Benzene*	<0.050	0.050	08/29/2023	ND	2.00	100	2.00	0.943	
Toluene*	<0.050	0.050	08/29/2023	ND	1.92	96.2	2.00	0.326	
Ethylbenzene*	<0.050	0.050	08/29/2023	ND	2.01	101	2.00	0.470	
Total Xylenes*	<0.150	0.150	08/29/2023	ND	6.03	101	6.00	0.324	
Total BTEX	<0.300	0.300	08/29/2023	ND					
Surrogate: 4-Bromofluorobenzene (PID	103	% 71.5-13	4						
Chloride, SM4500Cl-B	mg,	/kg	Analyze	d By: AC					
Analyte	Result	Reporting Limit	Analyzed	Method Blank	BS	% Recovery	True Value QC	RPD	Qualifier
Chloride	80.0	16.0	08/30/2023	ND	416	104	400	3.77	
TPH 8015M	mg,	/kg	Analyze	d By: MS					
Analyte	Result	Reporting Limit	Analyzed	Method Blank	BS	% Recovery	True Value QC	RPD	Qualifier
GRO C6-C10*	<10.0	10.0	08/30/2023	ND	208	104	200	0.0144	
DRO >C10-C28*	<10.0	10.0	08/30/2023	ND	229	115	200	0.283	
EXT DRO >C28-C36	<10.0	10.0	08/30/2023	ND					
Surrogate: 1-Chlorooctane	93.9	% 48.2-13	4						
Surrogate: 1-Chlorooctadecane	109	% 49.1-14	8						

Cardinal Laboratories

*=Accredited Analyte

Celez D. Keine

Celey D. Keene, Lab Director/Quality Manager



CARMONA RESOURCES ASHTON THIELKE 310 W WALL ST SUITE 415 MIDLAND TX, 79701 Fax To:

Received:	08/29/2023	Sampling Date:	08/29/2023
Reported:	08/30/2023	Sampling Type:	Soil
Project Name:	JAMES 29 FEDERAL COM SWD ROW	Sampling Condition:	Cool & Intact
Project Number:	2113	Sample Received By:	Tamara Oldaker
Project Location:	LEA COUNTY, NEW MEXICO		

Sample ID: CS - 5 (4.5') (H234693-05)

BTEX 8021B	mg/	′kg	Analyze	d By: MS					
Analyte	Result	Reporting Limit	Analyzed	Method Blank	BS	% Recovery	True Value QC	RPD	Qualifier
Benzene*	<0.050	0.050	08/30/2023	ND	2.00	100	2.00	0.943	
Toluene*	<0.050	0.050	08/30/2023	ND	1.92	96.2	2.00	0.326	
Ethylbenzene*	<0.050	0.050	08/30/2023	ND	2.01	101	2.00	0.470	
Total Xylenes*	<0.150	0.150	08/30/2023	ND	6.03	101	6.00	0.324	
Total BTEX	<0.300	0.300	08/30/2023	ND					
Surrogate: 4-Bromofluorobenzene (PID	104 9	% 71.5-13	4						
Chloride, SM4500Cl-B	mg/	′kg	Analyze	d By: AC					
Analyte	Result	Reporting Limit	Analyzed	Method Blank	BS	% Recovery	True Value QC	RPD	Qualifier
Chloride	2960	16.0	08/30/2023	ND	432	108	400	3.77	
TPH 8015M	mg/	′kg	Analyze	d By: MS					
Analyte	Result	Reporting Limit	Analyzed	Method Blank	BS	% Recovery	True Value QC	RPD	Qualifier
GRO C6-C10*	<10.0	10.0	08/30/2023	ND	208	104	200	0.0144	
DRO >C10-C28*	<10.0	10.0	08/30/2023	ND	229	115	200	0.283	
EXT DRO >C28-C36	<10.0	10.0	08/30/2023	ND					
Surrogate: 1-Chlorooctane	97.6	% 48.2-13	4						
Surrogate: 1-Chlorooctadecane	113 9	49.1-14	8						

Cardinal Laboratories

*=Accredited Analyte

Celez D. Keine

Celey D. Keene, Lab Director/Quality Manager



CARMONA RESOURCES ASHTON THIELKE 310 W WALL ST SUITE 415 MIDLAND TX, 79701 Fax To:

Received:	08/29/2023	Sampling Date:	08/29/2023
Reported:	08/30/2023	Sampling Type:	Soil
Project Name:	JAMES 29 FEDERAL COM SWD ROW	Sampling Condition:	Cool & Intact
Project Number:	2113	Sample Received By:	Tamara Oldaker
Project Location:	LEA COUNTY, NEW MEXICO		

Sample ID: SW - 1 (3.5') (H234693-06)

BTEX 8021B	mg/	′kg	Analyze	d By: MS					
Analyte	Result	Reporting Limit	Analyzed	Method Blank	BS	% Recovery	True Value QC	RPD	Qualifier
Benzene*	<0.050	0.050	08/30/2023	ND	2.00	100	2.00	0.943	
Toluene*	<0.050	0.050	08/30/2023	ND	1.92	96.2	2.00	0.326	
Ethylbenzene*	<0.050	0.050	08/30/2023	ND	2.01	101	2.00	0.470	
Total Xylenes*	<0.150	0.150	08/30/2023	ND	6.03	101	6.00	0.324	
Total BTEX	<0.300	0.300	08/30/2023	ND					
Surrogate: 4-Bromofluorobenzene (PID	103 9	% 71.5-13	4						
Chloride, SM4500Cl-B	mg/	′kg	Analyze	d By: AC					
Analyte	Result	Reporting Limit	Analyzed	Method Blank	BS	% Recovery	True Value QC	RPD	Qualifier
Chloride	144	16.0	08/30/2023	ND	432	108	400	3.77	
TPH 8015M	mg/	′kg	Analyze	d By: MS					
Analyte	Result	Reporting Limit	Analyzed	Method Blank	BS	% Recovery	True Value QC	RPD	Qualifier
GRO C6-C10*	<10.0	10.0	08/30/2023	ND	208	104	200	0.0144	
DRO >C10-C28*	<10.0	10.0	08/30/2023	ND	229	115	200	0.283	
EXT DRO >C28-C36	<10.0	10.0	08/30/2023	ND					
Surrogate: 1-Chlorooctane	95.3	% 48.2-13	4						
Surrogate: 1-Chlorooctadecane	109 9	% 49.1-14	8						

Cardinal Laboratories

*=Accredited Analyte

Celez D. Keine

Celey D. Keene, Lab Director/Quality Manager



CARMONA RESOURCES ASHTON THIELKE 310 W WALL ST SUITE 415 MIDLAND TX, 79701 Fax To:

Received:	08/29/2023	Sampling Date:	08/29/2023
Reported:	08/30/2023	Sampling Type:	Soil
Project Name:	JAMES 29 FEDERAL COM SWD ROW	Sampling Condition:	Cool & Intact
Project Number:	2113	Sample Received By:	Tamara Oldaker
Project Location:	LEA COUNTY, NEW MEXICO		

Sample ID: SW - 2 (3.5') (H234693-07)

BTEX 8021B	mg/	′kg	Analyze	d By: MS					
Analyte	Result	Reporting Limit	Analyzed	Method Blank	BS	% Recovery	True Value QC	RPD	Qualifier
Benzene*	<0.050	0.050	08/30/2023	ND	2.00	100	2.00	0.943	
Toluene*	<0.050	0.050	08/30/2023	ND	1.92	96.2	2.00	0.326	
Ethylbenzene*	<0.050	0.050	08/30/2023	ND	2.01	101	2.00	0.470	
Total Xylenes*	<0.150	0.150	08/30/2023	ND	6.03	101	6.00	0.324	
Total BTEX	<0.300	0.300	08/30/2023	ND					
Surrogate: 4-Bromofluorobenzene (PID	104 9	% 71.5-13	4						
Chloride, SM4500Cl-B	mg/	′kg	Analyze	d By: AC					
Analyte	Result	Reporting Limit	Analyzed	Method Blank	BS	% Recovery	True Value QC	RPD	Qualifier
Chloride	16.0	16.0	08/30/2023	ND	432	108	400	3.77	
TPH 8015M	mg/	′kg	Analyze	d By: MS					
Analyte	Result	Reporting Limit	Analyzed	Method Blank	BS	% Recovery	True Value QC	RPD	Qualifier
GRO C6-C10*	<10.0	10.0	08/30/2023	ND	208	104	200	0.0144	
DRO >C10-C28*	<10.0	10.0	08/30/2023	ND	229	115	200	0.283	
EXT DRO >C28-C36	<10.0	10.0	08/30/2023	ND					
Surrogate: 1-Chlorooctane	89.7	% 48.2-13	4						
Surrogate: 1-Chlorooctadecane	102 9	% 49.1-14	8						

Cardinal Laboratories

*=Accredited Analyte

Celez D. Keine

Celey D. Keene, Lab Director/Quality Manager



CARMONA RESOURCES ASHTON THIELKE 310 W WALL ST SUITE 415 MIDLAND TX, 79701 Fax To:

Received:	08/29/2023	Sampling Date:	08/29/2023
Reported:	08/30/2023	Sampling Type:	Soil
Project Name:	JAMES 29 FEDERAL COM SWD ROW	Sampling Condition:	Cool & Intact
Project Number:	2113	Sample Received By:	Tamara Oldaker
Project Location:	LEA COUNTY, NEW MEXICO		

Sample ID: SW - 3 (3.5') (H234693-08)

BTEX 8021B	mg/	′kg	Analyze	d By: MS					
Analyte	Result	Reporting Limit	Analyzed	Method Blank	BS	% Recovery	True Value QC	RPD	Qualifier
Benzene*	<0.050	0.050	08/30/2023	ND	2.00	100	2.00	0.943	
Toluene*	<0.050	0.050	08/30/2023	ND	1.92	96.2	2.00	0.326	
Ethylbenzene*	<0.050	0.050	08/30/2023	ND	2.01	101	2.00	0.470	
Total Xylenes*	<0.150	0.150	08/30/2023	ND	6.03	101	6.00	0.324	
Total BTEX	<0.300	0.300	08/30/2023	ND					
Surrogate: 4-Bromofluorobenzene (PID	103 9	% 71.5-13	4						
Chloride, SM4500Cl-B	mg/	′kg	Analyze	d By: AC					
Analyte	Result	Reporting Limit	Analyzed	Method Blank	BS	% Recovery	True Value QC	RPD	Qualifier
Chloride	<16.0	16.0	08/30/2023	ND	432	108	400	3.77	
TPH 8015M	mg/	′kg	Analyze	d By: MS					
Analyte	Result	Reporting Limit	Analyzed	Method Blank	BS	% Recovery	True Value QC	RPD	Qualifier
GRO C6-C10*	<10.0	10.0	08/30/2023	ND	208	104	200	0.0144	
DRO >C10-C28*	<10.0	10.0	08/30/2023	ND	229	115	200	0.283	
EXT DRO >C28-C36	<10.0	10.0	08/30/2023	ND					
Surrogate: 1-Chlorooctane	89.7	% 48.2-13	4						
Surrogate: 1-Chlorooctadecane	106 9	% 49.1-14	8						

Cardinal Laboratories

*=Accredited Analyte

Celez D. Keine

Celey D. Keene, Lab Director/Quality Manager



CARMONA RESOURCES ASHTON THIELKE 310 W WALL ST SUITE 415 MIDLAND TX, 79701 Fax To:

Received:	08/29/2023	Sampling Date:	08/29/2023
Reported:	08/30/2023	Sampling Type:	Soil
Project Name:	JAMES 29 FEDERAL COM SWD ROW	Sampling Condition:	Cool & Intact
Project Number:	2113	Sample Received By:	Tamara Oldaker
Project Location:	LEA COUNTY, NEW MEXICO		

Sample ID: SW - 4 (1.0') (H234693-09)

BTEX 8021B	mg/	′kg	Analyze	d By: MS					
Analyte	Result	Reporting Limit	Analyzed	Method Blank	BS	% Recovery	True Value QC	RPD	Qualifier
Benzene*	<0.050	0.050	08/30/2023	ND	2.00	100	2.00	0.943	
Toluene*	<0.050	0.050	08/30/2023	ND	1.92	96.2	2.00	0.326	
Ethylbenzene*	<0.050	0.050	08/30/2023	ND	2.01	101	2.00	0.470	
Total Xylenes*	<0.150	0.150	08/30/2023	ND	6.03	101	6.00	0.324	
Total BTEX	<0.300	0.300	08/30/2023	ND					
Surrogate: 4-Bromofluorobenzene (PID	104 9	% 71.5-13	4						
Chloride, SM4500Cl-B	mg/	′kg	Analyze	d By: AC					
Analyte	Result	Reporting Limit	Analyzed	Method Blank	BS	% Recovery	True Value QC	RPD	Qualifier
Chloride	64.0	16.0	08/30/2023	ND	432	108	400	3.77	
TPH 8015M	mg/	′kg	Analyze	d By: MS					
Analyte	Result	Reporting Limit	Analyzed	Method Blank	BS	% Recovery	True Value QC	RPD	Qualifier
GRO C6-C10*	<10.0	10.0	08/30/2023	ND	208	104	200	0.0144	
DRO >C10-C28*	<10.0	10.0	08/30/2023	ND	229	115	200	0.283	
EXT DRO >C28-C36	<10.0	10.0	08/30/2023	ND					
Surrogate: 1-Chlorooctane	93.3	% 48.2-13	4						
Surrogate: 1-Chlorooctadecane	109 9	% 49.1-14	8						

Cardinal Laboratories

*=Accredited Analyte

Celez D. Keine

Celey D. Keene, Lab Director/Quality Manager



CARMONA RESOURCES ASHTON THIELKE 310 W WALL ST SUITE 415 MIDLAND TX, 79701 Fax To:

Received:	08/29/2023	Sampling Date:	08/29/2023
Reported:	08/30/2023	Sampling Type:	Soil
Project Name:	JAMES 29 FEDERAL COM SWD ROW	Sampling Condition:	Cool & Intact
Project Number:	2113	Sample Received By:	Tamara Oldaker
Project Location:	LEA COUNTY, NEW MEXICO		

Sample ID: SW - 5 (4.5') (H234693-10)

BTEX 8021B	mg/	′kg	Analyze	d By: MS					
Analyte	Result	Reporting Limit	Analyzed	Method Blank	BS	% Recovery	True Value QC	RPD	Qualifier
Benzene*	<0.050	0.050	08/30/2023	ND	2.00	100	2.00	0.943	
Toluene*	<0.050	0.050	08/30/2023	ND	1.92	96.2	2.00	0.326	
Ethylbenzene*	<0.050	0.050	08/30/2023	ND	2.01	101	2.00	0.470	
Total Xylenes*	<0.150	0.150	08/30/2023	ND	6.03	101	6.00	0.324	
Total BTEX	<0.300	0.300	08/30/2023	ND					
Surrogate: 4-Bromofluorobenzene (PID	103 9	% 71.5-13	4						
Chloride, SM4500Cl-B	mg/	′kg	Analyze	d By: AC					
Analyte	Result	Reporting Limit	Analyzed	Method Blank	BS	% Recovery	True Value QC	RPD	Qualifier
Chloride	48.0	16.0	08/30/2023	ND	432	108	400	3.77	
TPH 8015M	mg/	′kg	Analyze	d By: MS					
Analyte	Result	Reporting Limit	Analyzed	Method Blank	BS	% Recovery	True Value QC	RPD	Qualifier
GRO C6-C10*	<10.0	10.0	08/30/2023	ND	208	104	200	0.0144	
DRO >C10-C28*	<10.0	10.0	08/30/2023	ND	229	115	200	0.283	
EXT DRO >C28-C36	<10.0	10.0	08/30/2023	ND					
Surrogate: 1-Chlorooctane	90.9	% 48.2-13	4						
Surrogate: 1-Chlorooctadecane	105 9	% 49.1-14	8						

Cardinal Laboratories

*=Accredited Analyte

Celeg D. Keine

Celey D. Keene, Lab Director/Quality Manager



CARMONA RESOURCES ASHTON THIELKE 310 W WALL ST SUITE 415 MIDLAND TX, 79701 Fax To:

Received:	08/29/2023	Sampling Date:	08/29/2023
Reported:	08/30/2023	Sampling Type:	Soil
Project Name:	JAMES 29 FEDERAL COM SWD ROW	Sampling Condition:	Cool & Intact
Project Number:	2113	Sample Received By:	Tamara Oldaker
Project Location:	LEA COUNTY, NEW MEXICO		

Sample ID: SW - 6 (4.5') (H234693-11)

BTEX 8021B	mg/	kg	Analyze	d By: MS					
Analyte	Result	Reporting Limit	Analyzed	Method Blank	BS	% Recovery	True Value QC	RPD	Qualifier
Benzene*	<0.050	0.050	08/30/2023	ND	2.00	100	2.00	0.943	
Toluene*	<0.050	0.050	08/30/2023	ND	1.92	96.2	2.00	0.326	
Ethylbenzene*	<0.050	0.050	08/30/2023	ND	2.01	101	2.00	0.470	
Total Xylenes*	<0.150	0.150	08/30/2023	ND	6.03	101	6.00	0.324	
Total BTEX	<0.300	0.300	08/30/2023	ND					
Surrogate: 4-Bromofluorobenzene (PID	103 9	% 71.5-13	4						
Chloride, SM4500Cl-B	mg/	kg	Analyze	d By: AC					
Analyte	Result	Reporting Limit	Analyzed	Method Blank	BS	% Recovery	True Value QC	RPD	Qualifier
Chloride	48.0	16.0	08/30/2023	ND	432	108	400	3.77	
TPH 8015M	mg/	kg	Analyze	d By: MS					
Analyte	Result	Reporting Limit	Analyzed	Method Blank	BS	% Recovery	True Value QC	RPD	Qualifier
GRO C6-C10*	<10.0	10.0	08/30/2023	ND	208	104	200	0.0144	
DRO >C10-C28*	<10.0	10.0	08/30/2023	ND	229	115	200	0.283	
EXT DRO >C28-C36	<10.0	10.0	08/30/2023	ND					
Surrogate: 1-Chlorooctane	93.1	% 48.2-13	4						
Surrogate: 1-Chlorooctadecane	108 9	% 49.1-14	8						

Cardinal Laboratories

*=Accredited Analyte

Celez D. Keine

Celey D. Keene, Lab Director/Quality Manager



CARMONA RESOURCES ASHTON THIELKE 310 W WALL ST SUITE 415 MIDLAND TX, 79701 Fax To:

Received:	08/29/2023	Sampling Date:	08/29/2023
Reported:	08/30/2023	Sampling Type:	Soil
Project Name:	JAMES 29 FEDERAL COM SWD ROW	Sampling Condition:	Cool & Intact
Project Number:	2113	Sample Received By:	Tamara Oldaker
Project Location:	LEA COUNTY, NEW MEXICO		

Sample ID: SW - 7 (4.5') (H234693-12)

BTEX 8021B	mg/	′kg	Analyze	d By: MS					
Analyte	Result	Reporting Limit	Analyzed	Method Blank	BS	% Recovery	True Value QC	RPD	Qualifier
Benzene*	<0.050	0.050	08/30/2023	ND	2.00	100	2.00	0.943	
Toluene*	<0.050	0.050	08/30/2023	ND	1.92	96.2	2.00	0.326	
Ethylbenzene*	<0.050	0.050	08/30/2023	ND	2.01	101	2.00	0.470	
Total Xylenes*	<0.150	0.150	08/30/2023	ND	6.03	101	6.00	0.324	
Total BTEX	<0.300	0.300	08/30/2023	ND					
Surrogate: 4-Bromofluorobenzene (PID	101 9	% 71.5-13	4						
Chloride, SM4500Cl-B	mg/	′kg	Analyze	d By: AC					
Analyte	Result	Reporting Limit	Analyzed	Method Blank	BS	% Recovery	True Value QC	RPD	Qualifier
Chloride	<16.0	16.0	08/30/2023	ND	432	108	400	3.77	
TPH 8015M	mg/	′kg	Analyze	d By: MS					
Analyte	Result	Reporting Limit	Analyzed	Method Blank	BS	% Recovery	True Value QC	RPD	Qualifier
GRO C6-C10*	<10.0	10.0	08/30/2023	ND	208	104	200	0.0144	
DRO >C10-C28*	<10.0	10.0	08/30/2023	ND	229	115	200	0.283	
EXT DRO >C28-C36	<10.0	10.0	08/30/2023	ND					
Surrogate: 1-Chlorooctane	93.3	% 48.2-13	4						
Surrogate: 1-Chlorooctadecane	107 9	% 49.1-14	8						

Cardinal Laboratories

*=Accredited Analyte

Celez D. Keine

Celey D. Keene, Lab Director/Quality Manager



CARMONA RESOURCES ASHTON THIELKE 310 W WALL ST SUITE 415 MIDLAND TX, 79701 Fax To:

Received:	08/29/2023	Sampling Date:	08/29/2023
Reported:	08/30/2023	Sampling Type:	Soil
Project Name:	JAMES 29 FEDERAL COM SWD ROW	Sampling Condition:	Cool & Intact
Project Number:	2113	Sample Received By:	Tamara Oldaker
Project Location:	LEA COUNTY, NEW MEXICO		

Sample ID: SW - 8 (4.5') (H234693-13)

BTEX 8021B	mg/	′kg	Analyze	d By: MS					
Analyte	Result	Reporting Limit	Analyzed	Method Blank	BS	% Recovery	True Value QC	RPD	Qualifier
Benzene*	<0.050	0.050	08/30/2023	ND	1.87	93.7	2.00	1.21	
Toluene*	<0.050	0.050	08/30/2023	ND	1.89	94.5	2.00	1.89	
Ethylbenzene*	<0.050	0.050	08/30/2023	ND	1.96	98.0	2.00	0.556	
Total Xylenes*	<0.150	0.150	08/30/2023	ND	5.86	97.6	6.00	1.56	
Total BTEX	<0.300	0.300	08/30/2023	ND					
Surrogate: 4-Bromofluorobenzene (PID	103 9	% 71.5-13	4						
Chloride, SM4500Cl-B	mg/	′kg	Analyze	d By: AC					
Analyte	Result	Reporting Limit	Analyzed	Method Blank	BS	% Recovery	True Value QC	RPD	Qualifier
Chloride	<16.0	16.0	08/30/2023	ND	432	108	400	3.77	
TPH 8015M	mg/	′kg	Analyze	d By: MS					
Analyte	Result	Reporting Limit	Analyzed	Method Blank	BS	% Recovery	True Value QC	RPD	Qualifier
GRO C6-C10*	<10.0	10.0	08/29/2023	ND	202	101	200	0.817	
DRO >C10-C28*	<10.0	10.0	08/29/2023	ND	228	114	200	2.58	
EXT DRO >C28-C36	<10.0	10.0	08/29/2023	ND					
Surrogate: 1-Chlorooctane	118 9	48.2-13	4						
Surrogate: 1-Chlorooctadecane	139 9	% 49.1-14	8						

Cardinal Laboratories

*=Accredited Analyte

Celez D. Keine

Celey D. Keene, Lab Director/Quality Manager



CARMONA RESOURCES ASHTON THIELKE 310 W WALL ST SUITE 415 MIDLAND TX, 79701 Fax To:

Received:	08/29/2023	Sampling Date:	08/29/2023
Reported:	08/30/2023	Sampling Type:	Soil
Project Name:	JAMES 29 FEDERAL COM SWD ROW	Sampling Condition:	Cool & Intact
Project Number:	2113	Sample Received By:	Tamara Oldaker
Project Location:	LEA COUNTY, NEW MEXICO		

Sample ID: SW - 9 (4.5') (H234693-14)

BTEX 8021B	mg/	′kg	Analyze	d By: MS					
Analyte	Result	Reporting Limit	Analyzed	Method Blank	BS	% Recovery	True Value QC	RPD	Qualifier
Benzene*	<0.050	0.050	08/30/2023	ND	1.87	93.7	2.00	1.21	
Toluene*	<0.050	0.050	08/30/2023	ND	1.89	94.5	2.00	1.89	
Ethylbenzene*	<0.050	0.050	08/30/2023	ND	1.96	98.0	2.00	0.556	
Total Xylenes*	<0.150	0.150	08/30/2023	ND	5.86	97.6	6.00	1.56	
Total BTEX	<0.300	0.300	08/30/2023	ND					
Surrogate: 4-Bromofluorobenzene (PID	103 9	% 71.5-13	4						
Chloride, SM4500Cl-B	mg/	′kg	Analyze	d By: AC					
Analyte	Result	Reporting Limit	Analyzed	Method Blank	BS	% Recovery	True Value QC	RPD	Qualifier
Chloride	<16.0	16.0	08/30/2023	ND	432	108	400	3.77	
TPH 8015M	mg/	′kg	Analyze	d By: MS					
Analyte	Result	Reporting Limit	Analyzed	Method Blank	BS	% Recovery	True Value QC	RPD	Qualifier
GRO C6-C10*	<10.0	10.0	08/30/2023	ND	202	101	200	0.817	
DRO >C10-C28*	<10.0	10.0	08/30/2023	ND	228	114	200	2.58	
EXT DRO >C28-C36	<10.0	10.0	08/30/2023	ND					
Surrogate: 1-Chlorooctane	104 9	% 48.2-13	4						
Surrogate: 1-Chlorooctadecane	122 9	% 49.1-14	8						

Cardinal Laboratories

*=Accredited Analyte

Celez D. Keine

Celey D. Keene, Lab Director/Quality Manager



Notes and Definitions

ND	Analyte NOT DETECTED at or above the reporting limit
RPD	Relative Percent Difference
**	Samples not received at proper temperature of 6°C or below.
***	Insufficient time to reach temperature.
-	Chloride by SM4500Cl-B does not require samples be received at or below 6°C

Samples reported on an as received basis (wet) unless otherwise noted on report

Cardinal Laboratories

*=Accredited Analyte

Celeg D. Keine

Celey D. Keene, Lab Director/Quality Manager

Chain of Custody

Page 17 of 18 169

				Bill to: (if different)			Laci Luig							-	Work Order Comments									
ddress.						Company Name:		Cimarex Energy					_	Program: UST/PST PRP					rov	nfields	RC	perfui		
			Address:	Address: City, State ZIP:			600 N Marienfield St, Suite 600 Midland, TX 79701							State of Project:										
			City, Stat											Reporting:Level II Level III ST/L							RRP	evel I		
hone:	432-813-8988	2-813-8988			laci.luig	a.com as	ashton.thielke@coterra.com							Deliverables: EDD ADaP					РТ 🗆	T Other:				
Project Name:	James 29 Federal Com SWD ROW			Turi	Around			ANALYSIS RE					REQ	UEST						Pre	Preservative Code			
Project Number:		2113		Routine	🗹 Rush		Pres. Code															None: NO)	DI Wate
Project Location	Lea	County, New N	Aexico	Due Date:	24	hr																Cool: Coo	bl	MeOH:
ampler's Name:		GPJ							IRO)													HCL: HC		HNO3:
°O #:							SI		¥ +													H ₂ S0 ₄ : H	2	NaOH:
SAMPLE RECEI	PT Te	mp Blank:	Yes No	Wet Ice:		NO	Parameter	18	DRC	500												H ₃ PO ₄ : H		
Received Intact:	Yes No		Thermometer ID	D:	140		arar	802	÷ og	ide 4										1	PIOH	NaHSO ₄ :		
Sample Custody Seals: Yes No N/A		Correction Factor: Temperature Reading: Corrected Temperature:		2.82			BTEX 8021B	TPH 8015M (GRO + DRO + MRO)	Chloride 4500								·			. <i>*</i>	14420203			
							-						Y.								Zn Aceta NaOH+A			
																					NaOH+A	SCOIDIC A	nciu. SA	
Sample Iden	tification	Date	Time	Soil	Water	Grab/ Comp	# of Cont		F													Sai	mple Co	ommer
CS-1 (3	3.5')	8/29/2023		Х		С	1	Х	X	Х														
CS-2 (4	4.5')	8/29/2023		Х		C	1	Х	Х	х														
CS-3 (4	4.5')	8/29/2023		Х		С	1	Х	Х	Х														
CS-4 (4	4.5')	8/29/2023		X.		C	1	Х	Х	Х						·								
CS-5 (4	4.5')	8/29/2023		Х		C	1	Х	Х	Х														
SW-1 (3.5')	8/29/2023		Х		С	1	X	X	Х													8	
SW-2 (3.5')	8/29/2023		Х		C	1	X	Х	Х														
SW-3 (3.5')	8/29/2023		Х		С	1	Х	Х	Х														
SW-4 (1.0')	8/29/2023		Х		С	1	Х	Х	Х														
SW-5 (4.5')	8/29/2023		Х		С	1	X	X	Х									L_					

Chain of Custody

Work Order No: <u>#234693</u>

Page 2 of 2 Work Order Comments Bill to: (if different) Laci Luig Project Manager: Ashton Thielke Program: UST/PST PRP rownfields RC perfund Company Name: Cimarex Energy Carmona Resources Company Name: State of Project: 600 N Marienfield St. Suite 600 310 W Wall St Ste 500 Address: Address: Reporting:Level II Level III ST/UST RRP City, State ZIP: Midland, TX 79701 City, State ZIP: Midland, TX 79701 Deliverables: EDD ADaPT Other: Email: laci.luig@coterra.com ashton.thielke@coterra.com 432-813-8988 Phone: ANALYSIS REQUEST **Preservative Codes** James 29 Federal Com SWD ROW **Turn Around** Project Name: Pres. DI Water: H₂O D Routine Rush None: NO Project Number: 2113 Code MeOH: Me Cool: Cool Due Date: 24 hr Project Location Lea County, New Mexico 8015M (GRO + DRO + MRO) HCL: HC HNO3: HN GPJ Sampler's Name: H₂SO₄: H₂ NaOH: Na PO #: Parameters H₃PO₄: HP 4500 SAMPLE RECEIPT Temp Blank: Yes No Wet Ice: Yes No BTEX 8021B NaHSO4: NABIS 140 Hold Received Intact: Yes No Thermometer ID: Chloride Na2S2O3: NaSO3 Yes No NA Correction Factor: Cooler Custody Seals: Zn Acetate+NaOH: Zn 2.8° Sample Custody Seals: Yes No MA Temperature Reading: NaOH+Ascorbic Acid: SAPC Corrected Temperature: Total Containers: TPH Grab/ # of **Sample Comments** Water Sample Identification Date Time Soil Cont Comp Х Х Х С 1 Х SW-6 (4.5') 8/29/2023 С х Х х X 1 SW-7 (4.5') 8/29/2023 С Х Х SW-8 (4.5') 8/29/2023 Х 1 х Х С Х Х ٠χ SW-9 (4.5') 1 8/29/2023 ___ comments: ۰. . Date/Time Date/Time Received by (Signature) Relinguished by: (Signature) 8-29-23 1410 ~

7:09:49 AM

9/13/2023

Received by OCD:

18

Page 18 of

District I 1625 N. French Dr., Hobbs, NM 88240 Phone:(575) 393-6161 Fax:(575) 393-0720 District II

811 S. First St., Artesia, NM 88210 Phone:(575) 748-1283 Fax:(575) 748-9720

District III

1000 Rio Brazos Rd., Aztec, NM 87410 Phone:(505) 334-6178 Fax:(505) 334-6170

District IV 1220 S. St Francis Dr., Santa Fe, NM 87505 Phone: (505) 476-3470 Fax: (505) 476-3462

State of New Mexico Energy, Minerals and Natural Resources Oil Conservation Division 1220 S. St Francis Dr. Santa Fe, NM 87505

CONDITIONS

Operator:	OGRID:
CIMAREX ENERGY CO.	215099
6001 Deauville Blvd	Action Number:
Midland, TX 79706	264686
	Action Type:
	[C-141] Release Corrective Action (C-141)
CONDITIONS	

Created Condition Condition By Date 1/10/2024 nvelez None

CONDITIONS

Page 52 of 52

Action 264686