

Closure Report

Bobby Watts Federal SWD #1 Eddy County, New Mexico API ID # 30-015-48885 Incident # NAPP2132738630

Prepared For:

Matador Resources 5347 N. 26th Street 2nd Floor Artesia, NM 88210

Prepared By:

Talon/LPE 408 W. Texas Avenue Artesia, New Mexico 88210

September 19, 2023

Closure

Based on this site characterization, remedial actions completed, and analytical results, we request that no further actions be required and that closure with regard to this incident be granted.

Should you have any questions or if further information is required, please do not hesitate to contact our office at 575-746-8768.

Respectfully submitted,

Talon/LPE

Ched Harob

Chad Hensley Environmental Project Manager

Attachments:Appendix ISite PlansAppendix IIPhoto DocumentationAppendix IIILiner Integrity Certification FormAppendix IVC-141 and Correspondence



Appendix I

Site Maps

Received by OCD: 9/26/2023 8:37:09 AM MIATAGOT RESOURCES

Bobby Bulls Federal SVVD #001 Eddy County, NM Location Map

Lakewood

Seven Rivers

Bobby Bulls Federal SWD #001

Google Earth Released to Imaging: 1/17/2024 3:47:56 PM Image Landisat / Copernicus

62

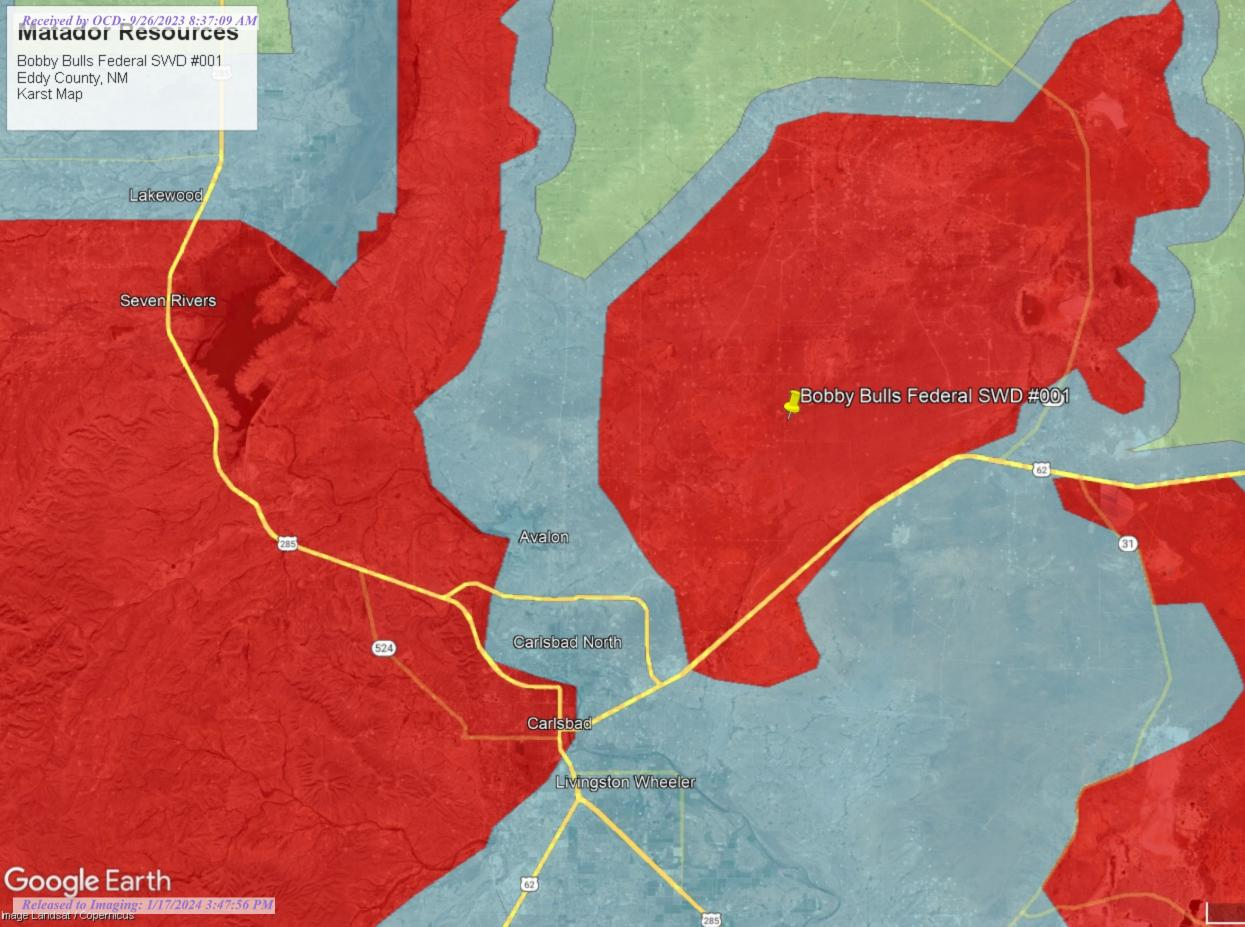
matter Barbar

Carlsbad North

Carlsbad

Livingston Wheeler





Legend





🯉 High

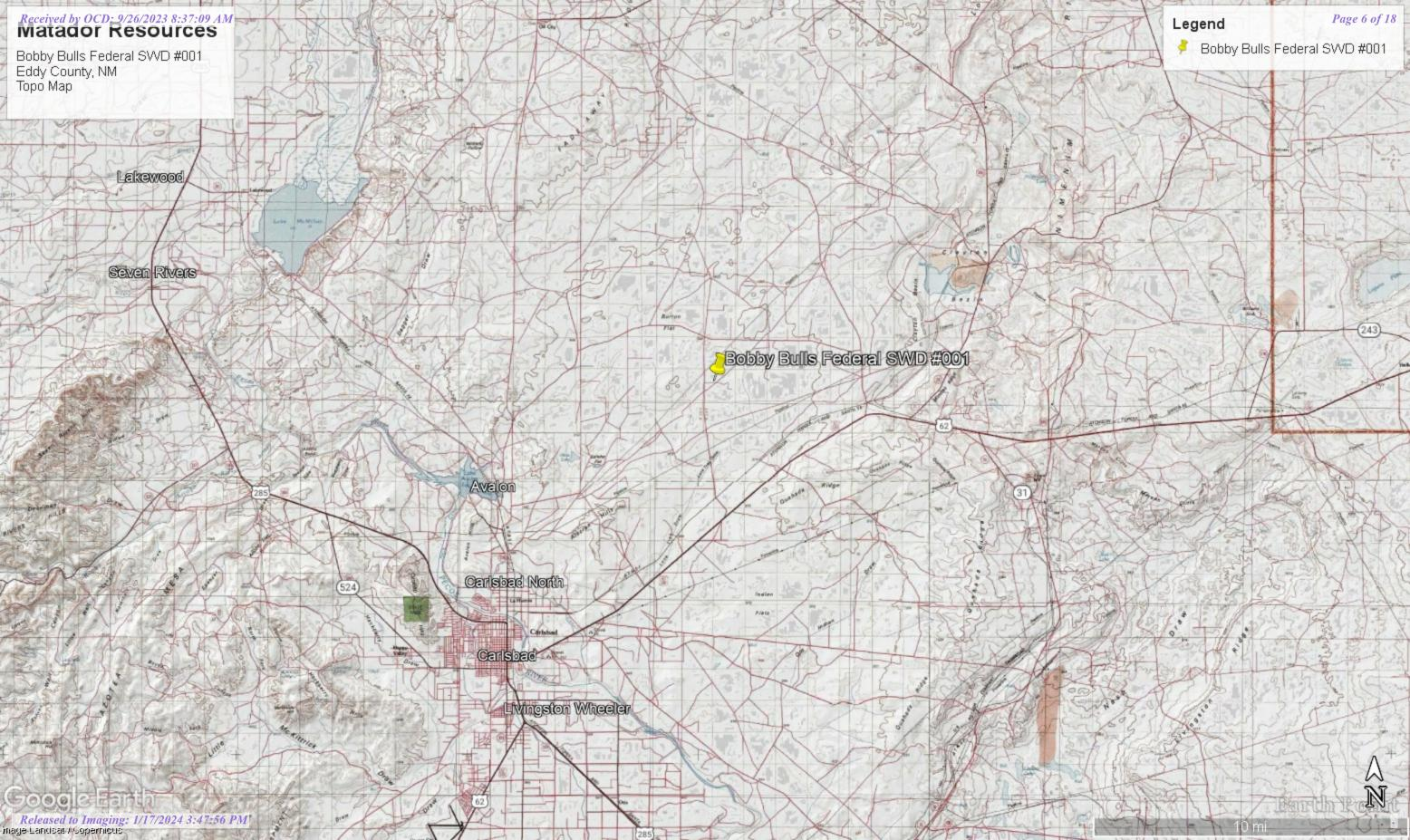


🥖 Medium

63









Appendix II


Photographic Documentation

Received by OCD: 9/26/2023 8:37:09 AM





Bobby Watts Federal SWD # 1 I Liner inspection


Lea County, NM



Assessment










Lea County, NM





Appendix III

Liner Integrity Certification Form

Liner Integrity Certification

The following serves to verify that the affected liner has been inspected and found to be in serviceable condition in accordance with 19.15.29.11 A.(5)(a)(i-ii) of the New Mexico Administrative Code.

Facility ID: NA <u>Date:</u> 7/17/2023 Incident ID(s): NAPP2132738630

- Responsible Party has visually inspected the liner.
- \checkmark Liner remains intact and was able to contain the leak in question.
- At least two business days' notice was given to the appropriate division district office before conducting the liner inspection.
- \checkmark Photographs illustrating liner integrity are included.

Notes:

Nathaniel Rose



Page 12 of 18

Appendix III

C-141 Forms NMOCD Correspondence District I 1625 N. French Dr., Hobbs, NM 88240 District II 811 S. First St., Artesia, NM 88210 District III 1000 Rio Brazos Road, Aztec, NM 87410 District IV 1220 S. St. Francis Dr., Santa Fe, NM 87505 State of New Mexico Energy Minerals and Natural Resources Department

Oil Conservation Division 1220 South St. Francis Dr. Santa Fe, NM 87505 Form C-141 Revised August 24, 2018 Submit to appropriate OCD District office

)

Page 13 of 18

Incident IDNAPP2132738630District RPFacility IDApplication ID

Release Notification

Responsible Party

Responsible Party	Matador Resources	OGRID 228937
Contact Name	Clinton Talley	Contact Telephone 337-319-8398
Contact email clinton.talley@matadorresources.com		Incident # (assigned by OCD)
Contact mailing address 5347 N. 26th Street 2nd Floor, Artesia, NM 88210		

Location of Release Source

Latitude 32.54620833

Longitude -104.1169389

(NAD 83 in decimal degrees to 5 decimal places)

Site Name BOBBY WATTS FEDERAL SWD #001	Site Type SWD
Date Release Discovered	API# (if applicable) 30-015-48885

Unit Letter	Section	Township	Range	County
E	30	20S	29E	Eddy

Surface Owner: State Federal Tribal Private (Name: _

Nature and Volume of Release

Material(s) Released (Select all that apply and attach calculations or specific justification for the volumes provided below)

Crude Oil	Volume Released (bbls) 100bbl	Volume Recovered (bbls) 100 bbl
Produced Water	Volume Released (bbls)	Volume Recovered (bbls)
	Is the concentration of dissolved chloride in the produced water >10,000 mg/l?	Yes No
Condensate	Volume Released (bbls)	Volume Recovered (bbls)
Natural Gas	Volume Released (Mcf)	Volume Recovered (Mcf)
Other (describe)	Volume/Weight Released (provide units)	Volume/Weight Recovered (provide units)
Cause of Release	-	

Overflow of tank

Page	2
1 ugo	-

Oil Conservation Division

Incident ID	NAPP2132738630
District RP	
Facility ID	
Application ID	

Was this a major release as defined by 19.15.29.7(A) NMAC?	If YES, for what reason(s) does the responsible party consider this a major release?		
🛛 Yes 💽 No			
If YES, was immediate notice given to the OCD? By whom? To whom? When and by what means (phone, email, etc)?			
NOR submitted			

Initial Response

The responsible party must undertake the following actions immediately unless they could create a safety hazard that would result in injury

 \checkmark The source of the release has been stopped.

I The impacted area has been secured to protect human health and the environment.

Released materials have been contained via the use of berms or dikes, absorbent pads, or other containment devices.

All free liquids and recoverable materials have been removed and managed appropriately.

If all the actions described above have not been undertaken, explain why:

Per 19.15.29.8 B. (4) NMAC the responsible party may commence remediation immediately after discovery of a release. If remediation has begun, please attach a narrative of actions to date. If remedial efforts have been successfully completed or if the release occurred within a lined containment area (see 19.15.29.11(A)(5)(a) NMAC), please attach all information needed for closure evaluation.

I hereby certify that the information given above is true and complete to the best of my knowledge and understand that pursuant to OCD rules and regulations all operators are required to report and/or file certain release notifications and perform corrective actions for releases which may endanger public health or the environment. The acceptance of a C-141 report by the OCD does not relieve the operator of liability should their operations have failed to adequately investigate and remediate contamination that pose a threat to groundwater, surface water, human health or the environment. In addition, OCD acceptance of a C-141 report does not relieve the operator of responsibility for compliance with any other federal, state, or local laws and/or regulations.

Page 6

Oil Conservation Division

Incident ID	NAPP2132738630
District RP	
Facility ID	
Application ID	

Page 15 of 18

Closure

The responsible party must attach information demonstrating they have complied with all applicable closure requirements and any conditions or directives of the OCD. This demonstration should be in the form of a comprehensive report (electronic submittals in .pdf format are preferred) including a scaled site map, sampling diagrams, relevant field notes, photographs of any excavation prior to backfilling, laboratory data including chain of custody documents of final sampling, and a narrative of the remedial activities. Refer to 19.15.29.12 NMAC.

<u>Closure Report Attachment Checklist</u>: Each of the following	items must be included in the closure report.		
A scaled site and sampling diagram as described in 19.15.29.11 NMAC			
Photographs of the remediated site prior to backfill or photos of the liner integrity if applicable (Note: appropriate OCD District office must be notified 2 days prior to liner inspection)			
Laboratory analyses of final sampling (Note: appropriate OD	OC District office must be notified 2 days prior to final sampling)		
Description of remediation activities			
I hereby certify that the information given above is true and complete to the best of my knowledge and understand that pursuant to OCD rules and regulations all operators are required to report and/or file certain release notifications and perform corrective actions for releases which may endanger public health or the environment. The acceptance of a C-141 report by the OCD does not relieve the operator of liability should their operations have failed to adequately investigate and remediate contamination that pose a threat to groundwater, surface water, human health or the environment. In addition, OCD acceptance of a C-141 report does not relieve the operator of responsibility for compliance with any other federal, state, or local laws and/or regulations. The responsible party acknowledges they must substantially restore, reclaim, and re-vegetate the impacted surface area to the conditions that existed prior to the release or their final land use in accordance with 19.15.29.13 NMAC including notification to the OCD when reclamation and re-vegetation are complete.			
Printed Name: Clinton Talley	Title: EHS		
Signature: <u>Clint Talley</u>	Date: 9/26/2023		
Signature: <u>Clint Talley</u> email: <u>clinton.talley@matadorresources.com</u>	Telephone: 337-319-8398		
OCD Only			
Received by:	Date:		
Closure approval by the OCD does not relieve the responsible party of liability should their operations have failed to adequately investigate and remediate contamination that poses a threat to groundwater, surface water, human health, or the environment nor does not relieve the responsible party of compliance with any other federal, state, or local laws and/or regulations.			
Closure Approved by: <u>Scott Rodgers</u>	Date:01/17/2024		
Closure Approved by: <u>Scott Rodgers</u> Printed Name: <u>Scott Rodgers</u>	Title: Environmental Specialist Adv.		

From:	Nathaniel Rose		
То:	Chad Hensley		
Subject:	Fwd: [EXTERNAL] RE: Liner Inspections		
Date:	Monday, July 17, 2023 11:38:02 AM		
Attachments:	image004.png		
	image005.png		

Get Outlook for iOS

From: Enviro, OCD, EMNRD <OCD.Enviro@emnrd.nm.gov> Sent: Thursday, July 13, 2023 8:14:53 AM **To:** Nathaniel Rose <nrose@talonlpe.com> Cc: Bratcher, Michael, EMNRD < mike.bratcher@emnrd.nm.gov>; Hamlet, Robert, EMNRD <Robert.Hamlet@emnrd.nm.gov> Subject: RE: [EXTERNAL] RE: Liner Inspections

This message originated from an **External Source**. Please use proper judgment and caution when opening attachments, clicking links, or responding to this email.

Nathaniel,

The OCD has received your notification. Include a copy of this and all notifications in the remedial and/or closure reports to ensure the notifications are documented in the project file.

JΗ

Jocelyn Harimon • Environmental Specialist Environmental Bureau **EMNRD - Oil Conservation Division** 1220 South St. Francis Drive | Santa Fe, NM 87505 (505)469-2821 | Jocelyn.Harimon@emnrd.nm.gov http:// www.emnrd.nm.gov



From: Nathaniel Rose <nrose@talonlpe.com> Sent: Wednesday, July 12, 2023 4:24 PM To: Enviro, OCD, EMNRD < OCD.Enviro@emnrd.nm.gov> Cc: Chad Hensley <chensley@talonlpe.com> Subject: [EXTERNAL] RE: Liner Inspections

CAUTION: This email originated outside of our organization. Exercise caution prior to clicking on links or opening attachments.

Talon on behalf of Matador with be conducting a liner inspection on 7/17/2023 at 1pm

Name: Bobby Watts Also on 7/17/2023 at 1pm Long and Lat: **32.54620833,-104.1169389**

API: nAPP2319223832

Nathaniel Rose Enviromental Technician I Office: 575.746.8768 x Cell: Fax: 575.746.8905 Emergency: 866.742.0742 Web: www.talonlpe.com



At Talon/LPE, we are quality in all things, including communication. Have a question? Need a quote? Send an email to <u>clientrelations@talonlpe.com</u>.

District I 1625 N. French Dr., Hobbs, NM 88240 Phone:(575) 393-6161 Fax:(575) 393-0720 District II

811 S. First St., Artesia, NM 88210 Phone:(575) 748-1283 Fax:(575) 748-9720

District III

1000 Rio Brazos Rd., Aztec, NM 87410 Phone:(505) 334-6178 Fax:(505) 334-6170

District IV

1220 S. St Francis Dr., Santa Fe, NM 87505 Phone: (505) 476-3470 Fax: (505) 476-3462

State of New Mexico Energy, Minerals and Natural Resources Oil Conservation Division 1220 S. St Francis Dr. Santa Fe, NM 87505

CONDITIONS

Operator:	OGRID:
MATADOR PRODUCTION COMPANY	228937
One Lincoln Centre	Action Number:
Dallas, TX 75240	269004
	Action Type:
	[C-141] Release Corrective Action (C-141)

CONDITIONS

Created By		Condition Date
scott.rodgers	None	1/17/2024

Page 18 of 18

Action 269004