

October 5, 2023

New Mexico Oil Conservation Division New Mexico Energy, Minerals, and Natural Resources Department 1220 South St. Francis Drive Santa Fe, New Mexico 87505

Re: Closure Request Rojo 7811 Fee Com 10-13 Compressor Incident Number NAB1907837006 Lea County, New Mexico

To Whom It May Concern:

Ensolum, LLC (Ensolum), on behalf of BTA Oil Producers, LLC (BTA), has prepared this *Closure Request* to document assessment, delineation, and soil sampling activities performed at the Rojo 7811 Fee Com 10-13 Compressor (Site). The purpose of the Site assessment, delineation, and soil sampling activities was to assess for the presence or absence of impacts to soil resulting from a historical fire and associated release at the Site. Based on field observations, field screening activities, and soil sample laboratory analytical results, BTA is submitting this *Closure Request*, describing Site assessment and delineation activities that have occurred and requesting closure for Incident Number NAB1907837006.

SITE DESCRIPTION AND RELEASE SUMMARY

The Site is located in Unit A, Section 27, Township 25 South, Range 33 East, in Lea County, New Mexico (32.10820°, -103.55580°) and is associated with oil and gas exploration and production operations on private land.

On March 7, 2019, a fire was fueled by a mix of fluids in the collection tank of the compressor's drip pan. The fire burned the contents of the collection tank and a drum of motor oil, and caused a drum of antifreeze to explode. All fluids released in the incident were consumed by the fire and contained inside the containment area around the compressor. BTA reported the release to the New Mexico Oil Conservation Division (NMOCD) on a Release Notification Form C-141 (Form C-141) on March 12, 2019. The release was assigned Incident Number NAB1907837006.

SITE CHARACTERIZATION AND CLOSURE CRITERIA

The Site was characterized to assess the applicability of Table I, Closure Criteria for Soils Impacted by a Release, of Title 19, Chapter 15, Part 29 (19.15.29) of the New Mexico Administrative Code (NMAC). Results from the characterization desktop review are presented on page 3 of the Form C-141, Site Assessment/Characterization. Potential Site receptors are identified on Figure 1.

Depth to groundwater at the Site is between 51 and 100 feet below ground surface (bgs) based on the nearest groundwater well data. The closest permitted groundwater well with depth to groundwater data is New Mexico Office of the State Engineer (NMOSE) well C-04698, located approximately 2,200 ft west of the Site. The groundwater well was drilled during January 2018 to a total depth of 80 feet bgs, and no

BTA Oil Producers, LLC Closure Request Rojo 7811 27 Fee Com 10-13 Compressor

groundwater was encountered. All wells used for depth to groundwater determination are presented on Figure 1. The associated well records are included in Appendix A.

The closest continuously flowing or significant watercourse to the Site is a freshwater emergent wetland, located approximately 4,328 feet southeast of the Site. The Site is greater than 200 feet from a lakebed, sinkhole, or playa lake and greater than 300 feet from an occupied residence, school, hospital, institution, church, or wetland. The Site is greater than 1,000 feet to a freshwater well or spring and is not within a 100-year floodplain or overlying a subsurface mine. The Site is not underlain by unstable geology (low potential karst designation area). Site receptors are identified on Figure 1.

Based on the results of the Site Characterization, the following NMOCD Table I Closure Criteria (Closure Criteria) apply:

- Benzene: 10 milligrams per kilogram (mg/kg)
- Benzene, toluene, ethylbenzene, and total xylenes (BTEX): 50 mg/kg
- Total petroleum hydrocarbons (TPH)-gasoline range organics (GRO) and TPH-diesel range organics (DRO): 1,000 mg/kg
- TPH: 2,500 mg/kg
- Chloride: 10,000 mg/kg

SITE ASSESSMENT ACTIVITIES AND LABORATORY ANALYTICAL RESULTS

On August 31, 2023, Ensolum personnel were at the Site to evaluate the historical release based on information provided on the Form C-141 and visual observations. No visible indications of the historical release were observed during the Site visit. The compressor area had been reconfigured and several additional compressors were installed since the time of the release. Seven assessment soil samples (SS01 through SS07) were collected within and around the inferred release area, at a depth of approximately 0.5 feet bgs, to assess for the presence or absence of impacted soil resulting from the historical fire and release. The soil samples were field screened for volatile organic compounds (VOCs) utilizing a calibrated photoionization detector (PID) and chloride using Hach[®] chloride QuanTab[®] test strips. The soil sample locations were mapped utilizing a handheld Global Positioning System (GPS) unit and are depicted on Figure 2. Photographic documentation was completed during the Site visit and a photographic log is included as Appendix B.

The soil samples were placed directly into pre-cleaned glass jars, labeled with the location, date, time, sampler name, method of analysis, and immediately placed on ice. The soil samples were transported under strict chain-of-custody procedures to Cardinal Laboratories (Cardinal) in Hobbs, New Mexico, for analysis of the following chemicals of concern (COCs): BTEX following United States Environmental Protection Agency (EPA) Method 8021B; TPH- GRO, TPH- DRO, and TPH-oil range organics (ORO) following EPA Method 8015M/D; and chloride following EPA Method SM4500.

Laboratory analytical results for assessment soil samples SS01 and SS03, collected within the inferred release area, indicated all COC concentrations were compliant with the Site Closure Criteria. Laboratory analytical results for assessment samples SS04 through SS07, collected around the inferred release area, were compliant with the most stringent Table I Closure Criteria and successfully defined the lateral extent of the release. Vertical delineation activities were warranted to further confirm the absence of impacted soil within the historical release area.



BTA Oil Producers, LLC Closure Request Rojo 7811 27 Fee Com 10-13 Compressor

DELINEATION ACTIVITIES AND LABORATORY ANALYTICAL RESULTS

On September 13, 2023, Ensolum personnel returned to the Site to complete vertical delineation activities to confirm the absence of impacted soil within the historical release area. Boreholes were advanced via hand auger at the location of assessment samples SS01, SS02, and SS03. The boreholes were advanced to depths ranging from 1-foot to 1.5 feet bgs. Soil from the boreholes was field screened for VOCs and chloride. Field screening results and observations were logged on lithologic/soil sampling logs, which are included in Appendix C. Based on field screening results, discrete delineation soil samples SS01A, SS02A, and SS03A were collected from the boreholes at depths ranging from 1-foot to 1.5 feet bgs. The delineation soil samples were collected, handled, and analyzed following the same procedures previously described. The delineation soil sample locations were mapped utilizing a handheld GPS unit and are depicted on Figure 2. Photographic documentation was completed during the Site visit and a photographic log is included in Appendix B.

Laboratory analytical results for delineation soil samples SS01A, SS02A, and SS03A indicated all COC concentrations were compliant with the Site Closure Criteria and provided vertical delineation to below the most stringent Table I Closure Criteria. Laboratory analytical results are summarized in Table 1 and the complete analytical reports are included as Appendix D.

CLOSURE REQUEST

Site assessment activities were conducted at the Site to assess for the presence or absence of impacted soil resulting from the March 7, 2019, fire and release. Laboratory analytical results for the assessment soil samples indicated all COC concentrations were compliant with the Site Closure Criteria and provided lateral and vertical delineation to the most stringent Table I Closure Criteria. Based on the laboratory analytical results, no impacted soil was identified, and no further remediation is required.

All released fluids were documented to have been consumed by the fire and no visible indications of the historical release were observed. Depth to groundwater was determined to be greater than 51 feet bgs within 0.5 miles of the Site and no other sensitive receptors were identified near the release extent. BTA believes the remedial actions completed are protective of human health, the environment, and groundwater. As such, BTA respectfully requests closure for Incident Number NAB1907837006. NMOCD Notifications are included in Appendix E and the final Form C-141 is included in Appendix F.

If you have any questions or comments, please contact Ms. Hadlie Green at <u>hgreen@ensolum.com</u> or (432) 557-8895.

Sincerely, Ensolum, LLC

Ronni Hayes Assistant Geologist

cc: Kelton Beaird, BTA Nathan Sirgo, BTA

mé Cole

Aimee Cole Senior Managing Scientist



BTA Oil Producers, LLC Closure Request Rojo 7811 27 Fee Com 10-13 Compressor

Appendices:

Figure 1	Site Receptor Map
Figure 2	Assessment Soil Sample Locations
Table 1	Soil Sample Analytical Results
Appendix A	Referenced Well Records
Appendix B	Photographic Log
Appendix C	Lithologic/Soil Sampling Logs
Appendix D	Laboratory Analytical Reports & Chain-of-Custody Documentation
Appendix E	NMOCD Notifications

Appendix F Final Form C-141

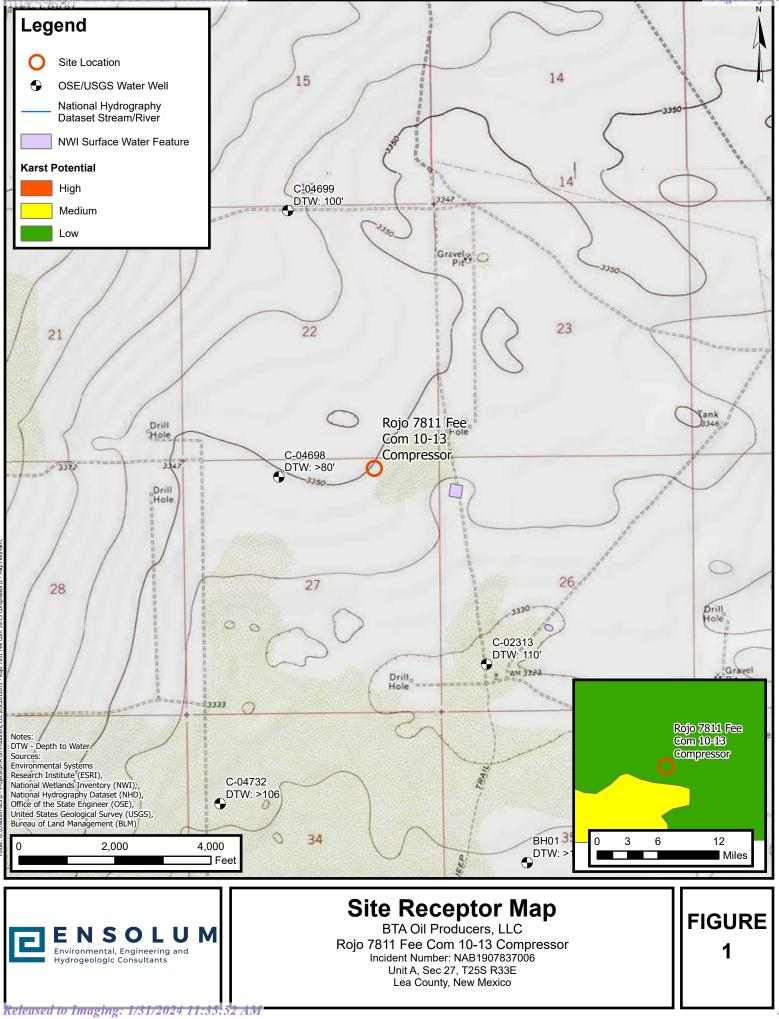





FIGURES

Received by OCD: 10/11/2023 8:08:45 AM

Page 6 of 49





Released to Imaging: 1/31/2024 11:35:52 AM



TABLES

.

ENSOLUM

	TABLE 1 SOIL SAMPLE ANALYTICAL RESULTS Rojo 7811 Fee Com 10-13 Compressor BTA Oil Producers, LLC Lea County, New Mexico										
Sample I.D.	Sample Date	Sample Depth (feet bgs)	Benzene (mg/kg)	Total BTEX (mg/kg)	TPH GRO (mg/kg)	TPH DRO (mg/kg)	TPH ORO (mg/kg)	GRO+DRO (mg/kg)	Total TPH (mg/kg)	Chloride (mg/kg)	
NMOCD Table 1 C	losure Criteria (NMAC 19.15.29)	10	50	NE	NE	NE	1,000	2,500	10,000	
Assessment Soil Samples											
SS01	08/31/2023	0.5	<0.050	<0.300	<10.0	<10.0	<10.0	<10.0	<10.0	32	
SS01A	09/13/2023	1	<0.050	<0.300	<10.0	<10.0	<10.0	<10.0	<10.0	48	
SS02	08/31/2023	0.5	<0.050	<0.300	<10.0	<10.0	15.9	<10.0	15.9	480	
SS02A	09/13/2023	1.5	<0.050	<0.300	<10.0	<10.0	<10.0	<10.0	<10.0	32	
SS03	08/31/2023	0.5	<0.050	<0.300	<10.0	40.5	114	40.5	154.5	64	
SS03A	09/13/2023	1.5	<0.050	<0.300	<10.0	<10.0	<10.0	<10.0	<10.0	128	
SS04	08/31/2023	0.5	<0.050	<0.300	<10.0	<10.0	<10.0	<10.0	<10.0	64	
SS05	08/31/2023	0.5	<0.050	<0.300	<10.0	<10.0	<10.0	<10.0	<10.0	16	
SS06	08/31/2023	0.5	<0.050	<0.300	<10.0	<10.0	<10.0	<10.0	<10.0	32	
SS07	08/31/2023	0.5	<0.050	<0.300	<10.0	<10.0	<10.0	<10.0	<10.0	32	

Notes:

bgs: below ground surface

mg/kg: milligrams per kilogram

NMOCD: New Mexico Oil Conservation Division

BTEX: Benzene, Toluene, Ethylbenzene, and Xylenes

Concentrations in bold exceed the NMOCD Table 1 Closure Criteria or reclamation standard where applicable.

GRO: Gasoline Range Organics DRO: Diesel Range Organics ORO: Oil Range Organics TPH: Total Petroleum Hydrocarbon

.



APPENDIX A

Referenced Well Records



WELL RECORD & LOG

OFFICE OF THE STATE ENGINEER

www.ose.state.nm.us

	OSE POD NO.	(WELL NO	.)		WELL TA	G ID NO.			OSE FILE NO(S).			
NO	C-4698-POI	D 1							C-4698				
OCATI	WELL OWNER BTA OIL P								PHONE (OPTIC 432-682-375				
VELL L	WELL OWNER 104 S PECC								city MIDLAND		STATE TX	79701	ZIP
GENERAL AND WELL LOCATION	WELL LOCATION (FROM GPS	Lat	TITUDE	GREES 32	MINU7 6	TES	SECONI 28.0	N		REQUIRED: ONE TENT	TH OF A	SECOND	
NER		LOI	NGITUDE	-103	33		44.(
1. GE	DESCRIPTION ROJO B 784		IG WELL LOCATION TO 001H	STREET ADD	RESS AND C	COMMON L	ANDMA.	RKS – PLS	S (SECTION, TO	WNSHJIP, RANGE) WH	ERE AVA	AILABLE	
	LICENSE NO. WD-1		NAME OF LICENSED		ELL SOU	THERLA	AND			NAME OF WELL DRI WEST TEXAS			RVICE
	DRILLING ST		DRILLING ENDED 1/18/2023	DEPTH OF CO	MPLETED	WELL (FT)		BORE HO	LE DEPTH (FT)	DEPTH WATER FIRS	ST ENCO	UNTERED (FT)	
7	COMPLETED	WELL IS:	ARTESIAN	✓ DRY HOI	LE	SHALLOW	(UNCON	FINED)		STATIC WATER LEV	TEL IN CO N/A		LL (FT)
IOII	DRILLING FL	UID:	✓ AIR	MUD		ADDITIVES	S – SPECI	FY:					
RMA	DRILLING ME	ETHOD:	✓ ROTARY	HAMME	R 🗌	CABLE TOO	OL	OTHE	R - SPECIFY:				
NFOI	DEPTH (feet bgl)	BORE HOLE	CASING	MATERL	AL AND/O	OR	0	ASING	CASING	CAS	NG WALL	SLOT
2. DRILLING & CASING INFORMATION	FROM	то	DIAM (inches)		GRADI each casin sections of	g string, ar	nd	CON	NECTION TYPE ling diameter)	INSIDE DIAM. (inches)	TH	ICKNESS inches)	SIZE (inches)
NG & C				NOC	CASING I	N HOLE							
ILLI													
DR.													
	DEPTH (feet bgl)	BORE HOLE		ST ANNU	JLAR SEA	AL MAT	ERIAL	AND	AMOUNT		METHO	D OF
IAL	FROM	то	DIAM. (inches)		VEL PAC					(cubic feet)		PLACEN	
TER													
MA						N/.	A						
ILAF													
ANNULAR MATERIAL													
3. A													
										ner m. m	N 194	2023 pm1 · 9	
	$\frac{\text{OSE INTERN}}{\text{E NO.}}$					POD NO.	(WR-2	NO. 74077	& LOG	(Version 04/3	0/19)
	CATION 7	046	18 F. 7.7. 210	٢	·		(WELL TAG I		0	PAGE	1 OF 2

WELL TAG ID NO.

LOCATION 255. 33E. 27. 214


								Contraction of the second	10000000		A 11	the same second second second second
	DEPTH (feet bgl) TO	THICKNESS (feet)	INCLUDE	OR AND TYPE OF N WATER-BEARING ch supplemental sho	CAVITIES O	R FRAC	TURE ZONES	5	WAT BEAR (YES	ING?	ESTIMATED YIELD FOR WATER- BEARING
				(ZONES (gpm)
2	0	1				CHIE PAD				Y	✓ N	
	1	8				SAND				Y	✓ N	
	8	20				LICHIE				Y	✓ N	
	20	30				LICHIE				Y	✓ N	
12.2	30	40				N SAND				Y	✓ N	
TT	40	60				SAND				Y	✓ N	
WE										Y	N	
4. HYDROGEOLOGIC LOG OF WELL										Y	N	
TO										Y	N	
GIC										Y	N	
OLO										Y	N	
GE										Y	N	
DRC										Y	N	
HY.										Y	N	
4										Y	N	
										Y	N	
										Y	N	
										Y	N	
										Y	N	
										Y	N	
	e									Y	N	
	METHOD U	JSED TO ES	STIMATE YIELD	OF WATER-BE	ARING STRATA:					AL ESTIN		
	PUM	P 🔲 A	IR LIFT	BAILER	✓ OTHER – SPEC	IFY: DRY HO	DLE		WEL	L YIELD	(gpm):	0.00
NOIS	WELL TES	T TEST	RESULTS - ATT T TIME, END TI	ACH A COPY O ME, AND A TAE	F DATA COLLECT BLE SHOWING DIS	ED DURING CHARGE AN	WELL T ID DRAV	ESTING, INC WDOWN OVE	CLUDII ER THI	NG DISC E TESTIN	HARGE I IG PERIC	METHOD,)D.
ISIA	MISCELLA	NEOUS INI	FORMATION:									i den al contra della manda e
TEST; RIG SUPERVI												
RIG												
EST;	DDINT NAM	AE(S) OF D	DILL DIG SUPER	VISOR(S) THA	F PROVIDED ONSI	TE SUPERVI	SION	F WELL CON	STRUC	TIONO	THER TH	IAN LICENSEE
5. TI	RUSSELL								21100			
	RUSSELL	SOUTHER										
URE	RECORDO	F THE ABC	VE DESCRIBED	WELL I ALSO	EST OF MY KNOW CERTIFY THAT THE MIT HOLDER WIT	HE WELL TA	G. IF RE	EOUIRED, HA	S BEE	N INSTA	LLED A	ND THAT THIS
6. SIGNATURE	Kuss	ul.	Sourt	ku	SSELL SOUTHE	RLAND		1	15E Q	II JAI	/2023	23 pm1:53
9		SIGNAT	URE OF DRILLE	ER / PRINT SIG	GNEE NAME		_				DATE	
EO	OSE DITER	NAL LICE						WR_20 WE		CORD &		rsion 04/30/2019)
	$\frac{\text{R OSE INTER}}{\text{E NO.}}$	0469	4		POD NO.	1		TRN NO.		07-		151011 04/30/2017)
			3E. 27.	214		t	WELL	TAG ID NO.			<u> </u>	PAGE 2 OF 2
	<u> </u>			- 1								



APPENDIX B

Photographic Log

Released to Imaging: 1/31/2024 11:35:52 AM





APPENDIX C

Lithologic Soil Sampling Logs

					Sample Name: SS01	Date: 9/13/23
					Site Name: Rojo 7811 Fee Com 1	
		SOL			Incident Number: NAB19078370	
					Job Number: 03C2012073	
LITI	HOLOGIC	C / SOIL SAMPLING	LOG		Logged By: Ronni Hayes	Method: Hand Auger
Coordinates: 32.108					Hole Diameter: ~4"	Total Depth: 1 ft bg
		nducted with HACH Ch ctor of soil to distilled			PID for chloride and vapor, respect factor included.	tively. Chloride test
Moisture Content Chloride (ppm) Vapor	(ppm) Staining	C Sample Depth S (ft bgs)	Depth (ft bgs)	USCS/Rock Symbol	Lithologic De	scriptions
			0			
	.2 N .3 N	SS01 0.5 SS01A 1	0.5 1		CALICHE, no staining, no oo graded, poorly sorted, abu SAA	
			-		TD at 1 ft bg	

ENSOLUM Bit Name: Rojo 7811 Fee Com 10-13 Compressor Incident Number: NA8190783706 OD Number: 0322003 Understand Method: Hand Auger Coordinate: 32.10780, 103.555027 Method: Hand Auger Coordinate: 32.10780, 103.55027 Method: Hand Auger Depth Operation of the Conducted with HACH Chloride test Strips and PD for chloride and vapor, respectively. Chloride test performed with 1:4 dilution factor of soil to distilled water. 40% correction factor included. Miteo of Conducted with HACH Chloride test Strips and PD for chloride and vapor, respectively. Chloride test performed with 1:4 dilution factor of soil to distilled water. 40% correction factor included. Miteo of Conducted with HACH Chloride test performed with 1:4 dilution factor of soil to distilled water. 40% correction factor included. Miteo of Conducted with 1:4 dilution factor of soil to distilled water. 40% correction factor included. Miteo of Conducted with MACH Chloride test performed with 1:4 dilution factor of soil to distilled water. 40% correction factor included. Miteo of Conducted with									Sample Name: SS02	Date: 9/13/23
Job Number: 03C2012073 LITHOLOGIC / SOIL SAMPLING LOG Logged By: Ronni Hayes Method: Hand Auger Coordinates: 32.107963, -103.555027 Hole Diameter: ~4" Total Depth: 1.5 ft bgs Coordinates: 32.107963, -103.555027 Hole Diameter: ~4" Total Depth: 1.5 ft bgs Comments: Field screening conducted with HACH Chloride Test Strips and PID for chloride and vapor, respectively. Chloride test performed with 1:4 dilution factor of soil to distilled water. 40% correction factor included. until tight of tight of the distilled water. 40% Depth (ft bgs) Total Depth: 1.5 ft bgs until tight of tight test strips and PID for chloride and vapor, respectively. Chloride test performed with 1:4 dilution factor of soil to distilled water. 40% correction factor included. until tight of tight test strips of tight test strips of tight test strips of tight test strips of tight test strips of tight of tight test strips of tight of tight of tight test strips					C					
Job Number: 03C2012073 LITHOLOGIC / SOIL SAMPLING LOG Logged By: Ronni Hayes Method: Hand Auger Coordinates: 32.107963, -103.555027 Hole Diameter: ~4" Total Depth: 1.5 ft bgs Coordinates: 32.107963, -103.555027 Hole Diameter: ~4" Total Depth: 1.5 ft bgs Comments: Field screening conducted with HACH Chloride Test Strips and PID for chloride and vapor, respectively. Chloride test performed with 1:4 dilution factor of soil to distilled water. 40% correction factor included. and training of training of training training for the set of training for training for the set of training for the set of train					3				-	
Coordinates: 32.107963, -103.555027 Hole Diameter: ~4" Total Depth: 1.5 ft bgs Comments: Field screening conducted with HACH Chloride Test Strips and PID for chloride and vapor, respectively. Chloride test performed with 1:4 dilution factor of soil to distilled water. 40% correction factor included. and tight performed with 1:4 dilution factor of soil to distilled water. 40% correction factor included. Depth (ft bgs) Depth (f										
Coordinates: 32.107963, -103.555027 Hole Diameter: ~4" Total Depth: 1.5 ft bgs Comments: Field screening conducted with HACH Chloride Test Strips and PID for chloride and vapor, respectively. Chloride test performed with 1:4 dilution factor of soil to distilled water. 40% correction factor included. ant to prove the performed with 1:4 dilution factor of soil to distilled water. 40% correction factor included. and to prove the performed with 1:4 dilution factor of soil to distilled water. 40% correction factor included. Lithologic Descriptions and to prove the performed with 1:4 dilution factor of soil to distilled water. 40% correction factor included. Lithologic Descriptions and to prove the performed with 1:4 dilution factor of soil to distilled water. 40% correction factor included. Lithologic Descriptions and to prove the performed with 1:4 dilution factor of soil to distilled water. 40% correction factor included. Lithologic Descriptions and to prove the performed with 1:4 dilution factor of soil to distilled water. 40% correction factor included. Lithologic Descriptions and to prove the performed with 1:4 dilution factor of soil to distilled water. Depth (ft bgs)			LITHOL	OGIO	C / SOIL S	AMPLING	LOG		Logged By: Ronni Hayes	Method: Hand Auger
performed with 1:4 dilution factor of soil to distilled water. 40% correction factor included. and to be the second secon	Coord	inates: 32	.107963,	-103	.555027				Hole Diameter: ~4"	Total Depth: 1.5 ft bgs
Dry 498.4 0.2 N SS02 0.5 0.5 CCHE CALICHE, no staining, no odor, light tan, poorly graded, poorly sorted, abundant limestone gravel Dry ND 0.3 N 1 SAA SAA, some odor Dry ND 0.1 N SS02A 1.5 1.5 SP SAND, poorly sorted, no staining no odor, reddish, poorly graded, some limestone gravel										ectively. Chloride test
Dry498.40.2NSS020.5CCHECALICHE, no staining, no odor, light tan, poorly graded, poorly sorted, abundant limestone gravelDryND0.3N1SAASAA, some odorDryND0.1NSS02A1.51.5SPSAND, poorly sorted, no staining no odor, reddish, poorly graded, some limestone gravel	Moisture Content	Chloride (ppm)	Vapor (ppm)	Staining	Sample ID	Depth	(ft bgs)	USCS/Rock Symbol	Lithologic D	Descriptions
DryND0.3NISAAgraded, poorly sorted, abundant limestone gravelDryND0.1NSS02A1.51.5SPSAND, poorly sorted, no staining no odor, reddish, poorly graded, some limestone gravel						I	0			
poorly graded, some limestone gravel					SS02	0.5			graded, poorly sorted, ab	
TD at 1.5 ft bgs	Dry	ND	0.1	N	SS02A	1.5	1.5	SP		-
							┢		TD at 1.5 ft bes	

LITHOL(Coordinates: 32.107977, Comments: Field screeni	ening conducted with HACH Chloride Te lution factor of soil to distilled water. 40	Job Number: 03C2012073 Logged By: Ronni Hayes Hole Diameter: ~4" est Strips and PID for chloride and vapor, re 0% correction factor included.	37006 Method: Hand Auger Total Depth: 1.5 ft bgs espectively. Chloride test Descriptions
LITHOLO Coordinates: 32.107977, Comments: Field screeni performed with 1:4 dilut Ury CUP Dry ND 1.0 Dry ND 0.2	DLOGIC / SOIL SAMPLING LOG 77, -103.554910 27, -103.554910 ening conducted with HACH Chloride Tellution factor of soil to distilled water. 40 1 0 0 0 0 0 0 0 0 0 0 0.5 0 0.5	Job Number: 03C2012073 Logged By: Ronni Hayes Hole Diameter: ~4" est Strips and PID for chloride and vapor, re 0% correction factor included.	37006 Method: Hand Auger Total Depth: 1.5 ft bgs espectively. Chloride test Descriptions
LITHOLO Coordinates: 32.107977, Comments: Field screeni performed with 1:4 dilut Ury CUP Dry ND 1.0 Dry ND 0.2	DLOGIC / SOIL SAMPLING LOG 77, -103.554910 27, -103.554910 ening conducted with HACH Chloride Tellution factor of soil to distilled water. 40 1 0 0 0 0 0 0 0 0 0 0 0.5 0 0.5	Job Number: 03C2012073 Logged By: Ronni Hayes Hole Diameter: ~4" est Strips and PID for chloride and vapor, re 0% correction factor included.	Method: Hand Auger Total Depth: 1.5 ft bgs espectively. Chloride test Descriptions
Coordinates: 32.107977,Comments: Field screeniperformed with 1:4 dilutMoising CulourideWoising CulourideMoising CulourideDry Culouride CulourideDryND1.0DryND0.2	27, -103.554910 ening conducted with HACH Chloride Tellution factor of soil to distilled water. 40 1 0 1 0 1 0 1 0 1 0 1 0 1 0 1 0 1 0 1 0 1 0 1 0	Logged By: Ronni Hayes Hole Diameter: ~4" est Strips and PID for chloride and vapor, re 0% correction factor included. 0%	Total Depth: 1.5 ft bgs espectively. Chloride test Descriptions
Coordinates: 32.107977,Comments: Field screeniperformed with 1:4 dilutMoising CulourideWoising CulourideMoising CulourideDry Culouride CulourideDryND1.0DryND0.2	27, -103.554910 ening conducted with HACH Chloride Tellution factor of soil to distilled water. 40 1 0 1 0 1 0 1 0 1 0 1 0 1 0 1 0 1 0 1 0 1 0 1 0	Hole Diameter: ~4" est Strips and PID for chloride and vapor, re 0% correction factor included. 1 3 3 3 4 5 5 5 5 5 5 5 5 5 5 5 5 5	Total Depth: 1.5 ft bgs espectively. Chloride test Descriptions
performed with 1:4 dilut Moisture Chloride Dry ND 1.0 Dry ND 0.2	Initial lution factor of soil to distilled water. 40 Init	0% correction factor included. 1 1 1 1 2 1 3 1 3 1 3 1 3 1 3 1 3 1 3 1 3 1 3 1 3 1 3 1 3 1 3 1 3 1 4 1 5 1 5 1 5 1 5 1 5 1 5 1 5 1 5 1 5 1 5 1 5 1 5 1 5 1 5 1 5 1 5 1 5 1 5 1 5 1	Descriptions
Dry ND 1.0 Dry ND 0.2	N SS03 0.5 0.5	CCHE CALICHE, no staining, no	
Dry ND 0.2	N SS03 0.5 0.5		
Dry ND 0		SAA SAA, some odor	bundant limestone gravel
	N SS03A 1.5 1.5	SP SAND, poorly sorted, no poorly graded, some lim	staining no odor, reddish, nestone gravel
		TD at 1.5 ft bgs	



APPENDIX D

Laboratory Analytical Reports & Chain of Custody Documentation



September 05, 2023

AIMEE COLE ENSOLUM 3122 NATIONAL PARKS HWY CARLSBAD, NM 88220

RE: ROJO 7811 27 FEE COM 10-13 COMPRESSOR

Enclosed are the results of analyses for samples received by the laboratory on 08/31/23 14:31.

Cardinal Laboratories is accredited through Texas NELAP under certificate number T104704398-22-15. Accreditation applies to drinking water, non-potable water and solid and chemical materials. All accredited analytes are denoted by an asterisk (*). For a complete list of accredited analytes and matrices visit the TCEQ website at www.tceq.texas.gov/field/qa/lab_accred_certif.html.

Cardinal Laboratories is accreditated through the State of Colorado Department of Public Health and Environment for:

Method EPA 552.2	Haloacetic Acids (HAA-5)
Method EPA 524.2	Total Trihalomethanes (TTHM)
Method EPA 524.4	Regulated VOCs (V1, V2, V3)

Accreditation applies to public drinking water matrices.

This report meets NELAP requirements and is made up of a cover page, analytical results, and a copy of the original chain-of-custody. If you have any questions concerning this report, please feel free to contact me.

Sincerely,

Celey D. Keine

Celey D. Keene Lab Director/Quality Manager



ENSOLUM AIMEE COLE 3122 NATIONAL PARKS HWY CARLSBAD NM, 88220 Fax To:

Received:	08/31/2023	Sampling Date:	08/31/2023
Reported:	09/05/2023	Sampling Type:	Soil
Project Name:	ROJO 7811 27 FEE COM 10-13 COMPRE	Sampling Condition:	Cool & Intact
Project Number:	03C2012073	Sample Received By:	Dionica Hinojos
Project Location:	BTA (32.10821-103.55581)		

Sample ID: SS 01 (H234740-01)

BTEX 8021B	mg/	′kg	Analyze	d By: JH					
Analyte	Result	Reporting Limit	Analyzed	Method Blank	BS	% Recovery	True Value QC	RPD	Qualifier
Benzene*	<0.050	0.050	09/01/2023	ND	1.79	89.5	2.00	0.827	
Toluene*	<0.050	0.050	09/01/2023	ND	2.10	105	2.00	3.63	
Ethylbenzene*	<0.050	0.050	09/01/2023	ND	2.18	109	2.00	3.17	
Total Xylenes*	<0.150	0.150	09/01/2023	ND	6.56	109	6.00	1.60	
Total BTEX	<0.300	0.300	09/01/2023	ND					
Surrogate: 4-Bromofluorobenzene (PID	102 9	% 71.5-13	4						
Chloride, SM4500Cl-B	, SM4500Cl-B mg/kg			d By: AC					
Analyte	Result	Reporting Limit	Analyzed	Method Blank	BS	% Recovery	True Value QC	RPD	Qualifier
Chloride	32.0	16.0	09/01/2023	ND	400	100	400	7.69	
TPH 8015M	mg/kg		Analyzed By: MS						
Analyte	Result	Reporting Limit	Analyzed	Method Blank	BS	% Recovery	True Value QC	RPD	Qualifier
GRO C6-C10*	<10.0	10.0	09/01/2023	ND	174	87.0	200	4.02	
DRO >C10-C28*	<10.0	10.0	09/01/2023	ND	179	89.3	200	4.59	
EXT DRO >C28-C36	<10.0	10.0	09/01/2023	ND					
Surrogate: 1-Chlorooctane	117 9	48.2-13	4						
Surrogate: 1-Chlorooctadecane	132 9	% 49.1-14	8						

Cardinal Laboratories

*=Accredited Analyte

Celez D. Keine

Celey D. Keene, Lab Director/Quality Manager



ENSOLUM AIMEE COLE 3122 NATIONAL PARKS HWY CARLSBAD NM, 88220 Fax To:

Received:	08/31/2023	Sampling Date:	08/31/2023
Reported:	09/05/2023	Sampling Type:	Soil
Project Name:	ROJO 7811 27 FEE COM 10-13 COMPRE	Sampling Condition:	Cool & Intact
Project Number:	03C2012073	Sample Received By:	Dionica Hinojos
Project Location:	BTA (32.10821-103.55581)		

Sample ID: SS 02 (H234740-02)

BTEX 8021B	mg/	/kg	Analyze	d By: JH					
Analyte	Result	Reporting Limit	Analyzed	Method Blank	BS	% Recovery	True Value QC	RPD	Qualifier
Benzene*	<0.050	0.050	09/01/2023	ND	1.79	89.5	2.00	0.827	
Toluene*	<0.050	0.050	09/01/2023	ND	2.10	105	2.00	3.63	
Ethylbenzene*	<0.050	0.050	09/01/2023	ND	2.18	109	2.00	3.17	
Total Xylenes*	<0.150	0.150	09/01/2023	ND	6.56	109	6.00	1.60	
Total BTEX	<0.300	0.300	09/01/2023	ND					
Surrogate: 4-Bromofluorobenzene (PID	92.5	% 71.5-13	4						
Chloride, SM4500Cl-B	mg/	/kg	Analyze	d By: AC					
Analyte	Result	Reporting Limit	Analyzed	Method Blank	BS	% Recovery	True Value QC	RPD	Qualifier
Chloride	480	16.0	09/01/2023	ND	400	100	400	7.69	
TPH 8015M	mg/	/kg	Analyze	d By: MS					
Analyte	Result	Reporting Limit	Analyzed	Method Blank	BS	% Recovery	True Value QC	RPD	Qualifier
GRO C6-C10*	<10.0	10.0	09/01/2023	ND	174	87.0	200	4.02	
DRO >C10-C28*	<10.0	10.0	09/01/2023	ND	179	89.3	200	4.59	
EXT DRO >C28-C36	15.9	10.0	09/01/2023	ND					
Surrogate: 1-Chlorooctane	114 9	% 48.2-13	4						
Surrogate: 1-Chlorooctadecane	137 9	% 49.1-14	8						

Cardinal Laboratories

*=Accredited Analyte

Celez D. Keine

Celey D. Keene, Lab Director/Quality Manager



ENSOLUM AIMEE COLE 3122 NATIONAL PARKS HWY CARLSBAD NM, 88220 Fax To:

Received:	08/31/2023	Sampling Date:	08/31/2023
Reported:	09/05/2023	Sampling Type:	Soil
Project Name:	ROJO 7811 27 FEE COM 10-13 COMPRE	Sampling Condition:	Cool & Intact
Project Number:	03C2012073	Sample Received By:	Dionica Hinojos
Project Location:	BTA (32.10821-103.55581)		

Sample ID: SS 03 (H234740-03)

BTEX 8021B	mg/	′kg	Analyze	d By: JH					
Analyte	Result	Reporting Limit	Analyzed	Method Blank	BS	% Recovery	True Value QC	RPD	Qualifier
Benzene*	<0.050	0.050	09/01/2023	ND	1.79	89.5	2.00	0.827	
Toluene*	<0.050	0.050	09/01/2023	ND	2.10	105	2.00	3.63	
Ethylbenzene*	<0.050	0.050	09/01/2023	ND	2.18	109	2.00	3.17	
Total Xylenes*	<0.150	0.150	09/01/2023	ND	6.56	109	6.00	1.60	
Total BTEX	<0.300	0.300	09/01/2023	ND					
Surrogate: 4-Bromofluorobenzene (PID	94.0	% 71.5-13	4						
Chloride, SM4500Cl-B	I-B mg/kg		Analyze						
Analyte	Result	Reporting Limit	Analyzed	Method Blank	BS	% Recovery	True Value QC	RPD	Qualifier
Chloride	64.0	16.0	09/01/2023	ND	400	100	400	7.69	
TPH 8015M	mg/	′kg	Analyze	d By: MS					
Analyte	Result	Reporting Limit	Analyzed	Method Blank	BS	% Recovery	True Value QC	RPD	Qualifier
GRO C6-C10*	<10.0	10.0	09/01/2023	ND	174	87.0	200	4.02	
DRO >C10-C28*	40.5	10.0	09/01/2023	ND	179	89.3	200	4.59	
EXT DRO >C28-C36	114	10.0	09/01/2023	ND					
Surrogate: 1-Chlorooctane	103 9	% 48.2-13	4						
Surrogate: 1-Chlorooctadecane	123 9	% 49.1-14	8						

Cardinal Laboratories

*=Accredited Analyte

Celez D. Keine

Celey D. Keene, Lab Director/Quality Manager



ENSOLUM AIMEE COLE 3122 NATIONAL PARKS HWY CARLSBAD NM, 88220 Fax To:

Received:	08/31/2023	Sampling Date:	08/31/2023
Reported:	09/05/2023	Sampling Type:	Soil
Project Name:	ROJO 7811 27 FEE COM 10-13 COMPRE	Sampling Condition:	Cool & Intact
Project Number:	03C2012073	Sample Received By:	Dionica Hinojos
Project Location:	BTA (32.10821-103.55581)		

Sample ID: SS 04 (H234740-04)

BTEX 8021B	mg/	′kg	Analyze	d By: JH					
Analyte	Result	Reporting Limit	Analyzed	Method Blank	BS	% Recovery	True Value QC	RPD	Qualifier
Benzene*	<0.050	0.050	09/01/2023	ND	1.79	89.5	2.00	0.827	
Toluene*	<0.050	0.050	09/01/2023	ND	2.10	105	2.00	3.63	
Ethylbenzene*	<0.050	0.050	09/01/2023	ND	2.18	109	2.00	3.17	
Total Xylenes*	<0.150	0.150	09/01/2023	ND	6.56	109	6.00	1.60	
Total BTEX	<0.300	0.300	09/01/2023	ND					
Surrogate: 4-Bromofluorobenzene (PID	93.5	% 71.5-13	4						
Chloride, SM4500Cl-B	mg/	′kg	Analyze						
Analyte	Result	Reporting Limit	Analyzed	Method Blank	BS	% Recovery	True Value QC	RPD	Qualifier
Chloride	64.0	16.0	09/01/2023	ND	400	100	400	7.69	
TPH 8015M	mg/	′kg	Analyze	d By: MS					
Analyte	Result	Reporting Limit	Analyzed	Method Blank	BS	% Recovery	True Value QC	RPD	Qualifier
GRO C6-C10*	<10.0	10.0	09/01/2023	ND	174	87.0	200	4.02	
DRO >C10-C28*	<10.0	10.0	09/01/2023	ND	179	89.3	200	4.59	
EXT DRO >C28-C36	<10.0	10.0	09/01/2023	ND					
Surrogate: 1-Chlorooctane	107 9	48.2-13	4						
Surrogate: 1-Chlorooctadecane	128 9	% 49.1-14	8						

Cardinal Laboratories

*=Accredited Analyte

Celez D. Keine

Celey D. Keene, Lab Director/Quality Manager



ENSOLUM AIMEE COLE 3122 NATIONAL PARKS HWY CARLSBAD NM, 88220 Fax To:

Received:	08/31/2023	Sampling Date:	08/31/2023
Reported:	09/05/2023	Sampling Type:	Soil
Project Name:	ROJO 7811 27 FEE COM 10-13 COMPRE	Sampling Condition:	Cool & Intact
Project Number:	03C2012073	Sample Received By:	Dionica Hinojos
Project Location:	BTA (32.10821-103.55581)		

Sample ID: SS 05 (H234740-05)

BTEX 8021B	mg/	/kg	Analyze	d By: JH					
Analyte	Result	Reporting Limit	Analyzed	Method Blank	BS	% Recovery	True Value QC	RPD	Qualifier
Benzene*	<0.050	0.050	09/01/2023	ND	1.79	89.5	2.00	0.827	
Toluene*	<0.050	0.050	09/01/2023	ND	2.10	105	2.00	3.63	
Ethylbenzene*	<0.050	0.050	09/01/2023	ND	2.18	109	2.00	3.17	
Total Xylenes*	<0.150	0.150	09/01/2023	ND	6.56	109	6.00	1.60	
Total BTEX	<0.300	0.300	09/01/2023	ND					
Surrogate: 4-Bromofluorobenzene (PID	93.1	% 71.5-13	4						
Chloride, SM4500Cl-B	mg/	/kg	Analyzed By: AC						
Analyte	Result	Reporting Limit	Analyzed	Method Blank	BS	% Recovery	True Value QC	RPD	Qualifier
Chloride	16.0	16.0	09/01/2023	ND	400	100	400	7.69	
TPH 8015M	mg/	/kg	Analyze	d By: MS					
Analyte	Result	Reporting Limit	Analyzed	Method Blank	BS	% Recovery	True Value QC	RPD	Qualifier
GRO C6-C10*	<10.0	10.0	09/01/2023	ND	174	87.0	200	4.02	
DRO >C10-C28*	<10.0	10.0	09/01/2023	ND	179	89.3	200	4.59	
EXT DRO >C28-C36	<10.0	10.0	09/01/2023	ND					
Surrogate: 1-Chlorooctane	110 9	% 48.2-13	4						
Surrogate: 1-Chlorooctadecane	127 9	% 49.1-14	8						

Cardinal Laboratories

*=Accredited Analyte

Celez D. Keine

Celey D. Keene, Lab Director/Quality Manager



ENSOLUM AIMEE COLE 3122 NATIONAL PARKS HWY CARLSBAD NM, 88220 Fax To:

Received:	08/31/2023	Sampling Date:	08/31/2023
Reported:	09/05/2023	Sampling Type:	Soil
Project Name:	ROJO 7811 27 FEE COM 10-13 COMPRE	Sampling Condition:	Cool & Intact
Project Number:	03C2012073	Sample Received By:	Dionica Hinojos
Project Location:	BTA (32.10821-103.55581)		

Sample ID: SS 06 (H234740-06)

BTEX 8021B	mg/	kg	Analyze	d By: JH					
Analyte	Result	Reporting Limit	Analyzed	Method Blank	BS	% Recovery	True Value QC	RPD	Qualifier
Benzene*	<0.050	0.050	09/01/2023	ND	1.79	89.5	2.00	0.827	
Toluene*	<0.050	0.050	09/01/2023	ND	2.10	105	2.00	3.63	
Ethylbenzene*	<0.050	0.050	09/01/2023	ND	2.18	109	2.00	3.17	
Total Xylenes*	<0.150	0.150	09/01/2023	ND	6.56	109	6.00	1.60	
Total BTEX	<0.300	0.300	09/01/2023	ND					
Surrogate: 4-Bromofluorobenzene (PID	106 9	% 71.5-13	4						
Chloride, SM4500Cl-B	mg/kg		Analyze	d By: AC					
Analyte	Result	Reporting Limit	Analyzed	Method Blank	BS	% Recovery	True Value QC	RPD	Qualifier
Chloride	32.0	16.0	09/01/2023	ND	400	100	400	7.69	
TPH 8015M	mg/	kg	Analyze	d By: MS					
Analyte	Result	Reporting Limit	Analyzed	Method Blank	BS	% Recovery	True Value QC	RPD	Qualifier
GRO C6-C10*	<10.0	10.0	09/01/2023	ND	174	87.0	200	4.02	
DRO >C10-C28*	<10.0	10.0	09/01/2023	ND	179	89.3	200	4.59	
EXT DRO >C28-C36	<10.0	10.0	09/01/2023	ND					
Surrogate: 1-Chlorooctane	112 9	48.2-13	4						
Surrogate: 1-Chlorooctadecane	133 9	% 49.1-14	8						

Cardinal Laboratories

*=Accredited Analyte

Celez D. Keine

Celey D. Keene, Lab Director/Quality Manager



ENSOLUM AIMEE COLE 3122 NATIONAL PARKS HWY CARLSBAD NM, 88220 Fax To:

Received:	08/31/2023	Sampling Date:	08/31/2023
Reported:	09/05/2023	Sampling Type:	Soil
Project Name:	ROJO 7811 27 FEE COM 10-13 COMPRE	Sampling Condition:	Cool & Intact
Project Number:	03C2012073	Sample Received By:	Dionica Hinojos
Project Location:	BTA (32.10821-103.55581)		

Sample ID: SS 07 (H234740-07)

BTEX 8021B	mg/	kg	Analyze	d By: JH					
Analyte	Result	Reporting Limit	Analyzed	Method Blank	BS	% Recovery	True Value QC	RPD	Qualifier
Benzene*	<0.050	0.050	09/01/2023	ND	1.79	89.5	2.00	0.827	
Toluene*	<0.050	0.050	09/01/2023	ND	2.10	105	2.00	3.63	
Ethylbenzene*	<0.050	0.050	09/01/2023	ND	2.18	109	2.00	3.17	
Total Xylenes*	<0.150	0.150	09/01/2023	ND	6.56	109	6.00	1.60	
Total BTEX	<0.300	0.300	09/01/2023	ND					
Surrogate: 4-Bromofluorobenzene (PID	93.5	% 71.5-13	4						
Chloride, SM4500Cl-B	mg/	kg	Analyze	d By: AC					
Analyte	Result	Reporting Limit	Analyzed	Method Blank	BS	% Recovery	True Value QC	RPD	Qualifier
Chloride	32.0	16.0	09/01/2023	ND	400	100	400	7.69	
TPH 8015M	mg/	kg	Analyze	d By: MS					S-04
Analyte	Result	Reporting Limit	Analyzed	Method Blank	BS	% Recovery	True Value QC	RPD	Qualifier
GRO C6-C10*	<10.0	10.0	09/05/2023	ND	174	87.0	200	4.02	
DRO >C10-C28*	<10.0	10.0	09/05/2023	ND	179	89.3	200	4.59	
EXT DRO >C28-C36	<10.0	10.0	09/05/2023	ND					
Surrogate: 1-Chlorooctane	131 9	48.2-13	4						
Surrogate: 1-Chlorooctadecane	149 9	% 49.1-14	8						

Cardinal Laboratories

*=Accredited Analyte

Celez D. Keine

Celey D. Keene, Lab Director/Quality Manager



Notes and Definitions

S-04	The surrogate recovery for this sample is outside of established control limits due to a sample matrix effect.
QM-07	The spike recovery was outside acceptance limits for the MS and/or MSD. The batch was accepted based on acceptable LCS recovery.
ND	Analyte NOT DETECTED at or above the reporting limit
RPD	Relative Percent Difference
**	Samples not received at proper temperature of 6°C or below.
***	Insufficient time to reach temperature.
-	Chloride by SM4500Cl-B does not require samples be received at or below 6°C
	Samples reported on an as received basis (wet) unless otherwise noted on report

Cardinal Laboratories

*=Accredited Analyte

Celez D. Keine

Celey D. Keene, Lab Director/Quality Manager



CHAIN-OF CUSTODY AND ANALYSIS REQUEST

Page 10 of 11

101 East Marland, Hobbs, NM 88240 (575) 393-2326 FAX (575) 393-2476

Drojost Manual							L	B	ILL TO)			1	AN	ALYS	S RE	QUES	T		
and the second se	Ine #: 720-384 - 7365 Fax #: Ine #: 720-384 - 7365 Fax #: Ine #: 720-384 - 7365 Fax #: Ine #: 630201 Z073 Project Owner: BTA 0:1 Inct Name: Rojo 7611 27 Fee Gom 10-13 Completissor Inct Location: 72.16821, -103 55581 Inter Name: Rommi Huges ABUSE ONLY S47.40 Inter Name: Rommi Huges Inter Name: Rommi Huges </th <th></th> <th>P</th> <th>.0. #:</th> <th></th> <th></th> <th></th> <th></th> <th></th> <th></th> <th></th> <th>T</th> <th>T</th> <th></th> <th>T</th> <th>-</th>						P	.0. #:								T	T		T	-
Address: 312	2 National 7	Parts Hing		2		-	c	ompany:	BTA	Dil	1									
City: Carlsbu	Carlsbuld State: NM zip: 8873 ne #: 720-384 - 7365 Fax #: act #: 63C201 Z673 Project Owner: BTA O; act Mame: Rojo 7611 27 Fee Com 10-13 Complexity act Location: 72.16821 - 103 55581 pler Name: RomitHys AB USE ONLY Sample I.D. 3 S502 3 S503 4 S503 5 Y 5 Y 1 S503 2 Y 2 S503 3 S503			172t	>		ttn: Kel													
Phone #: 7 20	-384-736	SFax #:						ddress: 1				2								
Project #: 63C	2012073	Project Owne	er: F	3TA	01			ity: Mic	and the second s			1			-					
Project Name: R	0,0 7811 27	Fee Com 10-	13 4	moto	essor			tate: $\uparrow X$	Contraction of the second s	776)		-	1000							
Project Location:	32.16861,-4	03 55581		1				hone #:	<u> </u>	• /0/										
Sampler Name:	Ronnitures	The second se					Fa	ax #:		15/5	-									
FOR LAB USE ONLY	0		TT	T	MA	TRIX		PRESERV	SAM	PLING	1									
Lab I.D.		I.D. ·	(G)RAB OR (C)OM	# CONTAINERS GROUNDWATER	WASTEWATER	OIL ·	OTHER ;	ACID/BASE: ICE / COOL OTHER :	DATE	TIME	BTEX	TPH	C' '		•					
	5501		G	1	X			X	8/31/23	156	X	X	X							-
. 2	5502			}				1		1153	1).				100				
	3003		V	V _	V	·	-	V	V	1155	¥	V	4							
			++	-																
							-		4					_						
									1											
1 A . S																				1
							+								-					
ASE NOTE: Liability and Dar									New York	1.1.1.1				t	1					
yses. All claims including thos	te for negligence and any other	ents exclusive remedy for an cause whatsoever shall be d	ny claim ari	ising whe aived unle	other based ess made in	in contract writing an	t or tort, nd receiv	shall be limited to ved by Cardinal wi	the amount pa thin 30 days after	d by the client for or completion of th	the applicable	e	(C		-					-
	be liable for incidental or conse of or related to the performance	of services herounder . C	willout in	ardless o	of whether a					client, its subsidiar asons or otherwis	ries, xe.									
A lu		BI3123	Rece	ived	BA:			ales and a		Verbal Res All Results	sult: are em	Ves		Add'l	Phone #					_
mm		11me: 14:31	1	A	Dr	ner	-	~			~		n. Con	1	reen(e . [
elinguished By:		Date:	Rece	ived I	By:	1				REMARKS		10100		1	icond	Son	Dolun	1. COV	n .	
		Time:							a sea											
elivered By: (Circle ampler - UPS - Bus FORM-000 R 3:4	- Other: Co		37°C #140		ample (cool li Yes	ntact Ves	5	CHECKE (Initia	ils)	Turnaround Thermomete Correction F	r ID #14	F	Standard Rush		Bacteri Cool I Yes	ntact Ves		Conditi erved Te	on mp. °C	



Received by OCD: 10/11/2023 8:08:45 AM

CHAIN-OF CUSTODY AND ANALYSIS REQUEST

Ia	(575) 393-2326	FAX (575) 393-	2476																			
Company Name	B: Ensolum LI Himee G	ĻC					T		B	LL TO		T	-			AN	ALYS	IS RE	OUE	TZ		
Project Manage	r: Minee G	de l					P	.0. #:				1	T	T	T	T	T		T		1 1	
Address: 317	22 Notional	Parks Huy					c	ompa	ny:	BTAC);/	1									-	
City: Caols	bad	State: NM	Zip	: 88	3220		Attn: Kelton Beard															
Phone #: /2	5-1011-771 C						A	ddress	: 10	45Peeo	152											
Project #: 63	(20)2073	Project Owne	er:	3TA	16		c	ity:	Mid	land	U 37.											
Project Name:	CZO) Z073 Rob 7811 27	Fee Com 10	-13	Ca	more	ssor	SI	tate: 7	X	Zip: 70	1701											
roject Location	1. JC. 100 CI	10'3, 3558	1		1			none #		<u> </u>	1.101	1.00										
Sampler Name:	Ronni Ho	nyes						ax #:														
FOR LAB USE ONLY	· · · · · · · · · · · · · · · · · · ·	5		Π	M	ATRIX		PRES	ERV.	SAM	PLING	1										
portes			(C)OMP	SS	WASTEWATER Soli																	
Lab I.D.	Sample	e I.D.	OR (# CONTAINERS	VATE	1		Ш.				BTEX	Hd	1								
a de la composition			(G)RAB OR	TNC/	STEV	OIL ·	ER :	ACID/BASE: ICE / COOL	ER			8	12	0								
			(G)F	# CC	WAS	OIL	OTH	ACID CE /	OTHER	DATE	TIME											
U	5564		G	1	X			X		8/31/23	1201	X	X	X	-	-	+	+				
5	5565		1	1				1		1	1203	1	1	1					-		-	
. 6	5506	1. 1. 1. 1. 1. 1. 1. 1. 1. 1. 1. 1. 1. 1		1		·					1205		1									
	5507		V	1	1	1		1		V	1210	V	V	V								
			\square	-											1							
			\square	+																		
																	1	1.5				
				+									Contra Co	- m		1						
	Contraction of the			+							-					1			-			
EASE NOTE: Liability and C alyses. All claims including t	Damages. Cardinal's liability and those for negligence and any oth	client's exclusive remedy for an	y claim a	arising wh	hether based	d in contract	or tort,	shall be lir	nited to	the amount paid	by the client for th	he										
vice. In no event shall Card	inal be liable for incidental or con	sequental damages including		the state	noos made i	in which y and	Tecelv	ed by Card	linal with	in 30 days after	completion of the	applicable	•									
telinguished By:	out of or related to the performan	Date: 8/3/23	Tomat, Te	eived	s of whether	such claim	s base	d upon any	of the a	bove stated reas	verbal Resi		Yes	-	No	Add'I	Phone #					
Kik	1	Time: 11:21	T	AK	-					1	All Results a	are ema	ailed. I	Please	provid	e Email	addres	s:				
elinguished By:	<u> </u>	Date:	Rece	1D	Burg	m	-				acole	Ger	isdu	M. 6	m,	har	eene	Dens	Jun	n · Goy	h	
		Time:			-1.0						REMARKS:				-	0						
Delivered By: (Circ	le One)		- P					1.11														
ampler - UPS - Bu	is - Other: C	Observed Temp. °C		1	Sample Cool 1 Yes	ntact Yes	on		CKEI	s)	urnaround hermometer	ID #14	0	Standa Rush	ard		Cool I	ntact	Obs	e Condit erved To		
FORM-000 R	3.4 07/11/23	† Cardinal c		-		No No		Y	91	C	orrection Fac	ctor 0°C	;				I No	Yes No	Con	rected T	emp. °C	

Page 11 of 11



September 19, 2023

AIMEE COLE

ENSOLUM

3122 NATIONAL PARKS HWY

CARLSBAD, NM 88220

RE: ROJO 7811 27 FEE COM 10-13 COMPRESSOR

Enclosed are the results of analyses for samples received by the laboratory on 09/13/23 11:51.

Cardinal Laboratories is accredited through Texas NELAP under certificate number T104704398-22-15. Accreditation applies to drinking water, non-potable water and solid and chemical materials. All accredited analytes are denoted by an asterisk (*). For a complete list of accredited analytes and matrices visit the TCEQ website at www.tceq.texas.gov/field/qa/lab accred certif.html.

Cardinal Laboratories is accreditated through the State of Colorado Department of Public Health and Environment for:

Method EPA 552.2	Total Haloacetic Acids (HAA-5)
Method EPA 524.2	Total Trihalomethanes (TTHM
Method EPA 524.4	Regulated VOCs (V1, V2, V3)

Cardinal Laboratories is accredited through the State of New Mexico Environment Department for:

Method SM 9223-B	Total Coliform and E. coli (Colilert MMO-MUG)
Method EPA 524.2	Regulated VOCs and Total Trihalomethanes (TTHM)
Method EPA 552.2	Total Haloacetic Acids (HAA-5)

Accreditation applies to public drinking water matrices for State of Colorado and New Mexico.

This report meets NELAP requirements and is made up of a cover page, analytical results, and a copy of the original chain-of-custody. If you have any questions concerning this report, please feel free to contact me.

Sincerely,

Celey D. Keine

Celey D. Keene Lab Director/Quality Manager



ENSOLUM 3122 NATIONAL PARKS HWY CARLSBAD NM, 88220	Project: F Project Number: C Project Manager: A Fax To:			Reported: 19-Sep-23 10:04
Sample ID	Laboratory ID	Matrix	Date Sampled	Date Received
SS 01 A @ 1'	H234940-01	Soil	13-Sep-23 08:50	13-Sep-23 11:51
SS 02 A @ 1.5'	H234940-02	Soil	13-Sep-23 09:10	13-Sep-23 11:51
SS 03 A @ 1.5'	H234940-03	Soil	13-Sep-23 09:15	13-Sep-23 11:51

09/19/23 - Client added sample depths to sample IDs (see COC). This is the revised report and will replace the one sent on 09/18/23.

Cardinal Laboratories

*=Accredited Analyte

Celey D. Keine

Celey D. Keene, Lab Director/Quality Manager

٦



Analytical Results For:

ENSOLUM 3122 NATIONAL PARKS HWY CARLSBAD NM, 88220			Project Num Project Mana	ber: 03C		7 FEE COM	10-13 CO	1	Reported: 9-Sep-23 10:	04
)1 A@1 940-01 (Se						
Analyte	Result	MDL	Reporting Limit	Units	Dilution	Batch	Analyst	Analyzed	Method	Notes
			Cardina	l Laborat	tories					
<u>Inorganic Compounds</u> Chloride	48.0		16.0	mg/kg	4	3091418	AC	14-Sep-23	4500-Cl-B	
Volatile Organic Compounds by 1	EPA Method	8021								
Benzene*	< 0.050		0.050	mg/kg	50	3091331	MS	15-Sep-23	8021B	
Toluene*	< 0.050		0.050	mg/kg	50	3091331	MS	15-Sep-23	8021B	
Ethylbenzene*	< 0.050		0.050	mg/kg	50	3091331	MS	15-Sep-23	8021B	
Total Xylenes*	< 0.150		0.150	mg/kg	50	3091331	MS	15-Sep-23	8021B	
Total BTEX	< 0.300		0.300	mg/kg	50	3091331	MS	15-Sep-23	8021B	
Surrogate: 4-Bromofluorobenzene (PID)			117 %	71.5	-134	3091331	MS	15-Sep-23	8021B	
Petroleum Hydrocarbons by GC	FID									
GRO C6-C10*	<10.0		10.0	mg/kg	1	3091329	MS	14-Sep-23	8015B	
DRO >C10-C28*	<10.0		10.0	mg/kg	1	3091329	MS	14-Sep-23	8015B	
EXT DRO >C28-C36	<10.0		10.0	mg/kg	1	3091329	MS	14-Sep-23	8015B	
Surrogate: 1-Chlorooctane			99.6 %	48.2	-134	3091329	MS	14-Sep-23	8015B	
Surrogate: 1-Chlorooctadecane			121 %	49.1	-148	3091329	MS	14-Sep-23	8015B	

Cardinal Laboratories

*=Accredited Analyte

Celeg D. Keine

Celey D. Keene, Lab Director/Quality Manager

PHONE (575) 393-2326 ° 101 E. MARLAND ° HOBBS, NM 88240

Analytical Results For:

ENSOLUM 3122 NATIONAL PARKS HWY CARLSBAD NM, 88220			Project Num Project Mana	ber: 03C		7 FEE COM	10-13 CO	1	Reported: 9-Sep-23 10:	04
				2 A@1. 940-02 (Se						
Analyte	Result	MDL	Reporting Limit	Units	Dilution	Batch	Analyst	Analyzed	Method	Notes
			Cardina	l Laborat	tories					
<u>Inorganic Compounds</u> Chloride	32.0		16.0	mg/kg	4	3091418	AC	14-Sep-23	4500-Cl-B	
Volatile Organic Compounds by I	EPA Method	8021								
Benzene*	< 0.050		0.050	mg/kg	50	3091331	MS	15-Sep-23	8021B	
Toluene*	< 0.050		0.050	mg/kg	50	3091331	MS	15-Sep-23	8021B	
Ethylbenzene*	< 0.050		0.050	mg/kg	50	3091331	MS	15-Sep-23	8021B	
Total Xylenes*	< 0.150		0.150	mg/kg	50	3091331	MS	15-Sep-23	8021B	
Total BTEX	< 0.300		0.300	mg/kg	50	3091331	MS	15-Sep-23	8021B	
Surrogate: 4-Bromofluorobenzene (PID)			114 %	71.5	-134	3091331	MS	15-Sep-23	8021B	
Petroleum Hydrocarbons by GC	FID									
GRO C6-C10*	<10.0		10.0	mg/kg	1	3091329	MS	14-Sep-23	8015B	
DRO >C10-C28*	<10.0		10.0	mg/kg	1	3091329	MS	14-Sep-23	8015B	
EXT DRO >C28-C36	<10.0		10.0	mg/kg	1	3091329	MS	14-Sep-23	8015B	
Surrogate: 1-Chlorooctane			98.1 %	48.2	-134	3091329	MS	14-Sep-23	8015B	
Surrogate: 1-Chlorooctadecane			116 %	49.1	-148	3091329	MS	14-Sep-23	8015B	

Cardinal Laboratories

*=Accredited Analyte

Celeg D. Keine

Celey D. Keene, Lab Director/Quality Manager

PHONE (575) 393-2326 ° 101 E. MARLAND ° HOBBS, NM 88240

Analytical Results For:

ENSOLUM 3122 NATIONAL PARKS HWY CARLSBAD NM, 88220	Project: ROJO 7811 27 FEE COM 10-13 CO Project Number: 03C2012073 Project Manager: AIMEE COLE Fax To:							1	Reported: 19-Sep-23 10:04		
				3 A@1. 040-03 (Se							
Analyte	Result	MDL	Reporting Limit	Units	Dilution	Batch	Analyst	Analyzed	Method	Notes	
			Cardina	l Laborat	tories						
<u>Inorganic Compounds</u> Chloride	128		16.0	mg/kg	4	3091418	AC	14-Sep-23	4500-Cl-B		
Volatile Organic Compounds by l	EPA Method	8021									
Benzene*	< 0.050		0.050	mg/kg	50	3091331	MS	15-Sep-23	8021B		
Toluene*	< 0.050		0.050	mg/kg	50	3091331	MS	15-Sep-23	8021B		
Ethylbenzene*	< 0.050		0.050	mg/kg	50	3091331	MS	15-Sep-23	8021B		
Total Xylenes*	< 0.150		0.150	mg/kg	50	3091331	MS	15-Sep-23	8021B		
Total BTEX	< 0.300		0.300	mg/kg	50	3091331	MS	15-Sep-23	8021B		
Surrogate: 4-Bromofluorobenzene (PID)			114 %	71.5	-134	3091331	MS	15-Sep-23	8021B		
Petroleum Hydrocarbons by GC	FID										
GRO C6-C10*	<10.0		10.0	mg/kg	1	3091329	MS	14-Sep-23	8015B		
DRO >C10-C28*	<10.0		10.0	mg/kg	1	3091329	MS	14-Sep-23	8015B		
EXT DRO >C28-C36	<10.0		10.0	mg/kg	1	3091329	MS	14-Sep-23	8015B		
Surrogate: 1-Chlorooctane			95.0 %	48.2	-134	3091329	MS	14-Sep-23	8015B		
Surrogate: 1-Chlorooctadecane			113 %	49.1	-148	3091329	MS	14-Sep-23	8015B		

Cardinal Laboratories

*=Accredited Analyte

Celeg D. Keine

Celey D. Keene, Lab Director/Quality Manager



ENSOLUM 3122 NATIONAL PARKS HWY CARLSBAD NM, 88220	Project: RC Project Number: 03 Project Manager: AII Fax To:		Reported: 19-Sep-23 10:04
--	--	--	------------------------------

Inorganic Compounds - Quality Control

	Cardinal Laboratories											
Analyte	Result	Reporting Limit	Units	Spike Level	Source Result	%REC	%REC Limits	RPD	RPD Limit	Notes		
Batch 3091418 - 1:4 DI Water												
Blank (3091418-BLK1)				Prepared &	analyzed:	14-Sep-23						
Chloride	ND	16.0	mg/kg									
LCS (3091418-BS1)				Prepared 8	k Analyzed:	14-Sep-23						
Chloride	400	16.0	mg/kg	400		100	80-120					
LCS Dup (3091418-BSD1)				Prepared &	z Analyzed:	14-Sep-23						
Chloride	416	16.0	mg/kg	400		104	80-120	3.92	20			

Cardinal Laboratories

*=Accredited Analyte

Celeg D. Keine

Celey D. Keene, Lab Director/Quality Manager



Analytical Results For:

ENSOLUMProject:ROJO 7811 27 FEE COM 10-13 COReported:3122 NATIONAL PARKS HWYProject Number:03C201207319-Sep-23 10:04CARLSBAD NM, 88220Project Manager:AIMEE COLEFax To:

Volatile Organic Compounds by EPA Method 8021 - Quality Control

Cardinal	Laboratories
----------	--------------

	D	Reporting	TT '4	Spike	Source	0/DEC	%REC	DDD	RPD	NT (
Analyte	Result	Limit	Units	Level	Result	%REC	Limits	RPD	Limit	Notes
Batch 3091331 - Volatiles										
Blank (3091331-BLK1)				Prepared: 1	13-Sep-23 A	analyzed: 1	5-Sep-23			
Benzene	ND	0.050	mg/kg							
Toluene	ND	0.050	mg/kg							
Ethylbenzene	ND	0.050	mg/kg							
Total Xylenes	ND	0.150	mg/kg							
Total BTEX	ND	0.300	mg/kg							
Surrogate: 4-Bromofluorobenzene (PID)	0.0563		mg/kg	0.0500		113	71.5-134			
LCS (3091331-BS1)				Prepared: 1	13-Sep-23 A	analyzed: 1	5-Sep-23			
Benzene	1.81	0.050	mg/kg	2.00		90.6	82.8-130			
Toluene	1.89	0.050	mg/kg	2.00		94.7	86-128			
Ethylbenzene	1.95	0.050	mg/kg	2.00		97.3	85.9-128			
m,p-Xylene	3.69	0.100	mg/kg	4.00		92.3	89-129			
o-Xylene	1.80	0.050	mg/kg	2.00		90.0	86.1-125			
Total Xylenes	5.49	0.150	mg/kg	6.00		91.5	88.2-128			
Surrogate: 4-Bromofluorobenzene (PID)	0.0506		mg/kg	0.0500		101	71.5-134			
LCS Dup (3091331-BSD1)				Prepared: 1	13-Sep-23 A	analyzed: 1	5-Sep-23			
Benzene	1.86	0.050	mg/kg	2.00		93.2	82.8-130	2.77	15.8	
Toluene	1.95	0.050	mg/kg	2.00		97.3	86-128	2.71	15.9	
Ethylbenzene	1.98	0.050	mg/kg	2.00		99.2	85.9-128	1.97	16	
m,p-Xylene	3.81	0.100	mg/kg	4.00		95.1	89-129	3.02	16.2	
o-Xylene	1.87	0.050	mg/kg	2.00		93.3	86.1-125	3.57	16.7	
Total Xylenes	5.67	0.150	mg/kg	6.00		94.5	88.2-128	3.20	16.3	
Surrogate: 4-Bromofluorobenzene (PID)	0.0498		mg/kg	0.0500		99.5	71.5-134			

Cardinal Laboratories

*=Accredited Analyte

PLEASE NOTE: Liability and Damages. Cardinal's liability and client's exclusive remedy for any claim arising, whether based in contract or tort, shall be limited to the amount paid by client for analyses. All claims, including those for negligence ar any other cause whitstoewer shall be deemed waived unless made in writing and received by Cardinal within thirty (30) days after completion of the applicable service. In no event shall Cardinal be liable for incidental or consequential damage including, without limitation, business interruptions, loss of use, or loss of profits incurred by client, its subsidiaries, affiliates or successors arising out of or related to the performance of the services hereunder by Cardinal, regardless of whether su claim is based loop any of the above stated reasons or otherwise. Results relate only to the samples identified above. This report shall not be reproduced except in full with written approval of Cardinal Looparatories.

Celey D. Keine

Celey D. Keene, Lab Director/Quality Manager



Analytical Results For:

ENSOLUM 3122 NATIONAL PARKS HWY CARLSBAD NM, 88220	Project: ROJO 7811 27 FEE COM 10-13 CO Project Number: 03C2012073 Project Manager: AIMEE COLE Fax To:	Reported: 19-Sep-23 10:04
--	--	------------------------------

Petroleum Hydrocarbons by GC FID - Quality Control

Cardinal	Laboratories
----------	--------------

Analyte	Result	Reporting Limit	Units	Spike Level	Source Result	%REC	%REC Limits	RPD	RPD Limit	Notes
Batch 3091329 - General Prep - Organics										
Blank (3091329-BLK1)				Prepared: 1	13-Sep-23 A	analyzed: 1	4-Sep-23			
GRO C6-C10	ND	10.0	mg/kg							
DRO >C10-C28	ND	10.0	mg/kg							
EXT DRO >C28-C36	ND	10.0	mg/kg							
Surrogate: 1-Chlorooctane	51.7		mg/kg	50.0		103	48.2-134			
Surrogate: 1-Chlorooctadecane	61.9		mg/kg	50.0		124	49.1-148			
LCS (3091329-BS1)				Prepared: 1	13-Sep-23 A	analyzed: 1	4-Sep-23			
GRO C6-C10	189	10.0	mg/kg	200		94.7	66.4-123			
DRO >C10-C28	218	10.0	mg/kg	200		109	66.5-118			
Total TPH C6-C28	407	10.0	mg/kg	400		102	77.6-123			
Surrogate: 1-Chlorooctane	53.4		mg/kg	50.0		107	48.2-134			
Surrogate: 1-Chlorooctadecane	61.6		mg/kg	50.0		123	49.1-148			
LCS Dup (3091329-BSD1)				Prepared: 1	13-Sep-23 A	Analyzed: 1	4-Sep-23			
GRO C6-C10	192	10.0	mg/kg	200		96.1	66.4-123	1.48	17.7	
DRO >C10-C28	224	10.0	mg/kg	200		112	66.5-118	2.65	21	
Total TPH C6-C28	416	10.0	mg/kg	400		104	77.6-123	2.10	18.5	
Surrogate: 1-Chlorooctane	55.9		mg/kg	50.0		112	48.2-134			
Surrogate: 1-Chlorooctadecane	65.0		mg/kg	50.0		130	49.1-148			

Cardinal Laboratories

*=Accredited Analyte

PLEASE NOTE: Liability and Damages. Cardinal's liability and client's exclusive remedy for any claim arising, whether based in contract or tort, shall be limited to the amount paid by client for analyses. All claims, including those for negligence ar any other cause whitstoewer shall be deemed waived unless made in writing and received by Cardinal within thirty (30) days after completion of the applicable service. In no event shall Cardinal be liable for incidental or consequential damage including, without limitation, business interruptions, loss of use, or loss of profits incurred by client, its subsidiaries, affiliates or successors arising out of or related to the performance of the services hereunder by Cardinal, regardless of whether su claim is based upon any of the above stated reasons or otherwise. Results relate only to the samples identified above. This report shall not be reproduced except in full with written approval of Cardinal Laboratories.

Celey D. Keine

Celey D. Keene, Lab Director/Quality Manager



Notes and Definitions

ND	Analyte NOT DETECTED at or above the reporting limit
RPD	Relative Percent Difference
**	Samples not received at proper temperature of 6°C or below.
***	Insufficient time to reach temperature.
-	Chloride by SM4500Cl-B does not require samples be received at or below 6°C

Samples reported on an as received basis (wet) unless otherwise noted on report

Cardinal Laboratories

*=Accredited Analyte

PLEASE NOTE: Liability and Damages. Cardinal's liability and client's exclusive remedy for any daim arising, whether based in contract or tort, shall be limited to the amount paid by client for analyses. All claims, including those for negligence ar any other cause whitstoewer shall be deemed waived unless made in writing and received by Cardinal within thirty (30) days after completion of the applicable service. In no event shall Cardinal be liable for incidental or consequential damage including, without limitation, business interruptions, loss of use, or loss of profits incurred by client, its subsidiaries, affiliates or successors arising out of or related to the performance of the services hereunder by Cardinal, regardless of whether su claim is based to prove stated reasons or otherwise. Results relate only to the samples identified above. This report shall not be reproduced except in full with written approval of Cardinal Laboratories.

Celeg D. Keine

Celey D. Keene, Lab Director/Quality Manager

70	CA	R	D	N	A	L
	Lat					

Page 40 of 49

Received by OCD: 10/11/2023 8:08:45 AM

CHAIN-OF CUSTODY AND ANALYSIS REQUEST

Page 10 of 10

101 East Marland, Hobbs, NM 88240

Company Name:	(575) 393-2326 1 Ensolum 1	1 (Т		BI	LLT	0					ANALYSIS REQUEST
roject Manager:	Amee C	Te		1			F	2.0. #								
ddress: 3/3	22 Nationa	state: NV	lwy Zip	:89	828	20	4	Attn:	any: Ke	BTA	Be	il aird	-			
Phone #: 720	- 384-73	SFax #:					1	Addre	ess: l	045	P	ecos St				
mone #: 100	-201207:	3 Project Own	er:	BT	AI	071	0	City:	M;	dland	5					
Project #: 030	201 201.77	Fre Gas 10	12	Con	nate	8500		State	TX	Zip:	79	70)				
Project Name:	32.1071	Ta UN S	5551	144	T			Phon								
Project Location:	Ronni Huye	19, -103	551	00		1		Fax #	:							
FOR LAB USE ONLY	120MM	3	T	П		MATRI	X	PF	RESERV	S	AMP	LING				
			dy		_											
1234940			(C)OMP.	RS	ER								X	3	T	
Lab I.D.	Sample	I.D.	R	AN	GROUNDWATER		111	SE	JOL				TEX	5	Hd	
		1	AB	LINC	STEV	SOIL	DGE	OTHER : ACID/BASE	ICE / COOL OTHER :				00	0	+	
		*	(G)RAB	00 #	GRC	Soll	SLU	ACI	ICE OTI			TIME			X	
1	55011	fe1'	C			X	V3		×	9/13	23	0850	X	X	1	
2	55621	A@1.5'	. 1	1	2	1			1	1		6910	11		V	
. 3	5503	A@1.5'	V	VV		J.		1	V	V		0915	1x	V	V	
										-		-	-			
													-			
							-	-		-			-			
										-						
							-						-			
										-		7.00				
	Damages. Cardinal's liability at	ad client's avaluative remedy	for any cl	laim arisi	ng wheth	er based in	contract	or tort, s	hall be limite	ed to the am	ount pa	id by the client fo	or the	his		
analyses. All claims including	mose for negagence and any i	Sulei Gause Hildssoulei ene			then been	-Inner interr	antione	lose of u	se or loss of	f profits incu	rred by	client, its subsidi	aries,	aDio		
affiliates or successors arising	out of or related to the perform	Date:	L	inal, rega	10.000 01	the second s	ch claim	is based	upon any of	f the above s	stated n	Vorbal R	ocult	DYe	s L	No Add'I Phone #:
Relinquished By:		9113	33	N		e						All Result	s are e	mailed	Piezs	e provide Email address:
July		Time:	51	1) 2	2H	the	No	ie:				REMARK	1909	ense	Jun	i com tige construction
Relinquished By	:	Date:	F	Recei	ved E	By:	1					V.C	100	La	net	requisted Depths adde
		Time:	- Andrews									1+	OC.	Fur		9/18/23
Delivered By: (Cir	rcle One)	Observed Temp.	°CO	00	S	ample C	ondit	ion		CKED B	Y:	Turnarou	nd Tim	e:	Stan	b Cool Intact Observed Temp. °C
Sampler - UPS - E		Corrected Temp.	-	vi	C	ves	Ye	s	2/1	nitials)	16	Thermome	eter ID	#140		Yes Yes No No Corrected Temp. °C
Sampler - UPS - E	ous - Other.	someoted remp.	~			No	N	-	,119			Correction	Factor	0.0	1	



APPENDIX E

NMOCD Notifications

Released to Imaging: 1/31/2024 11:35:52 AM

From:	Hadlie Green
То:	OCD.Enviro@state.nm.us
Cc:	Kelton Beaird; Peter Van Patten
Subject:	BTA - Sampling Notification - Week of 08/28/2023
Date:	Thursday, August 24, 2023 3:26:00 PM
Attachments:	image001.png image002.png image003.png image004.png

All,

BTA anticipates collecting confirmation samples at the following locations the week of August 28, 2023.

- Rojo 7811 Fee Com 10-13 Compressor / NAB1907837006
 - Sampling Date: 8/31/2023 @ 9:00 AM MST

Thank you,



Hadlie Green Project Geologist 432-557-8895 hgreen@ensolum.com Ensolum, LLC



APPENDIX E

Final Form C-141

District I 1625 N. French Dr., Hobbs, NM 88240 District II 811 S. First St., Artesia, NM 88210 District III 1000 Rio Brazos Road, Aztec, NM 87410 District IV 1220 S. St. Francis Dr., Santa Fe, NM 87505

State of New Mexico Energy Minerals and Natural Resources Department

Oil Conservation Division 1220 South St. Francis Dr. Santa Fe, NM 87505 Page 44 of 49

Form C-141 Revised August 24, 2018 Submit to appropriate OCD District office

Incident ID	NAB1907837006
District RP	1RP-5398
Facility ID	
Application ID	pAB1907835855

Release Notification

Responsible Party

Responsible Party: BTA Oil Producers, LLC	OGRID: 260297
Contact Name: Bob Hall	Contact Telephone: 432-682-3753
Contact email: bhall@btaoil.com	Incident # (assigned by OCD) NAB1907837006
Contact mailing address: 104 S. Pecos St., Midland, TX 79701	•

Location of Release Source

Latitude: 32.10820° Longitude: -103.55580°

(NAD 83 in decimal degrees to 5 decimal places)

Site Name: Rojo 7811 Fee Com 10-13 Compressor	Site Type: Compressor Pad
Date Release Discovered: 3/7/2019	API# (if applicable) Nearest well: Rojo 7811 Fee Com #11H
	API #30-025-44459

Unit Letter	Section	Township	Range	County
А	27	255	33E	Lea

Surface Owner: State Federal Tribal Private (Name: CAML Ltd, PO Box 3157, San Angelo, TX 76902)

Nature and Volume of Release

Material(s) Released (Select all that apply and attach calculations or specific justification for the volumes provided below)

Crude Oil	Volume Released (bbls)	Volume Recovered (bbls)
Produced Water	Volume Released (bbls)	Volume Recovered (bbls)
	Is the concentration of dissolved chloride in the produced water >10,000 mg/l?	Yes No
Condensate	Volume Released (bbls)	Volume Recovered (bbls)
Natural Gas	Volume Released (Mcf)	Volume Recovered (Mcf)
Other (describe)	Volume/Weight Released (provide units) Negligible – Consumed by fire	Volume/Weight Recovered (provide units) None

Cause of Release

Fire fueled by mix of fluids in the collection tank for the compressor's drip pan burned up the contents of the plastic tank, a drum of motor oil for the compressor, and caused a drum of antifreeze to explode. Total release is minor – all fluids consumed in fire. Release was contained inside of lined containment area. Some scorched soil.

Received by OCD: 10/11/2023 8:08:45 AM Form C-141 State of New Mexico

Oil Conservation Division

1RP-5398

Incident ID

District RP

			Facility ID		
			Application ID	pAB1907835855	
Was this a major	If YES, for what reason(s) does the responsible p	party consider	this a major release?		
release as defined by		,,			
19.15.29.7(A) NMAC?	The NMOCD Rules define a "major release" as an unauthorized release of a volume that				
🛛 Yes 🗌 No	results in a fire or is the result of a fire.				
If YES, was immediate no	otice given to the OCD? By whom? To whom?	When and by	what means (phone, e	mail, etc)?	
	ilson contacted Paul Kautz at the District				
2019. (A voice mail e	earlier on March 7, 2019 was left for Jim G	Friswold by	Bob Hall, but did	not specifically	
describe the location	of the incident.)				
	Initial Respon	nse			
The responsible	party must undertake the following actions immediately unless	they could create	e a safety hazard that would	t result in injury	
\square The source of the rele	ease has been stopped.				
The impacted area ha	s been secured to protect human health and the env	vironment.			
Released materials ha	ave been contained via the use of berms or dikes, a	bsorbent pads	, or other containmen	t devices.	
All free liquids and re	ecoverable materials have been removed and mana	iged appropria	ately.		
	d above have <u>not</u> been undertaken, explain why:				
	on: The fire was on the compressor pad.	This area is	within lined seco	ndary containment.	
Per 19.15.29.8 B. (4) NM	IAC the responsible party may commence remedia	tion immedia	tely after discovery o	f a release. If remediation	
has begun, please attach	a narrative of actions to date. If remedial efforts at area (see $19.15.29.11(A)(5)(a)$ NMAC), please a	have been su	ccessfully completed	or if the release occurred	
I hereby certify that the info	rmation given above is true and complete to the best of a required to report and/or file certain release notification	my knowledge	and understand that pur	suant to OCD rules and eases which may endanger	
public health or the environm	ment. The acceptance of a C-141 report by the OCD do	es not relieve th	ne operator of liability sl	hould their operations have	
failed to adequately investig	ate and remediate contamination that pose a threat to gro f a C-141 report does not relieve the operator of respons	oundwater, surf	face water, human health	1 or the environment. In	
and/or regulations.	Ta C-141 report does not reneve the operator of respons	sonny tor com	phance with any other is	derai, state, or local laws	
Printed Name: Bob Hal	Printed Name: Bob Hall Title: Environmental Manager				
RAN	100	2/42/204	0		
Signature: Dall-	tay Dat	te: 3/12/201	.9		
	Talasharan 400 600 0750				
email: bhall@btaoil.co	om Telephone: 432-682-3753				
OCD Only	\bigcirc				
Received by:	Date: Date:	3/19/201	9		
	Antonio				

Received by OCD: 10/11/2023 8:08:45 AM Form C-141 State of New Mexico

Page 3

Oil Conservation Division

Incident ID	NAB1907837006
District RP	1RP-5398
Facility ID	
Application ID	pAB1907835855

Page 46 of 49

Site Assessment/Characterization

This information must be provided to the appropriate district office no later than 90 days after the release discovery date.

What is the shallowest depth to groundwater beneath the area affected by the release?	<u>51-100</u> (ft bgs)
Did this release impact groundwater or surface water?	🗌 Yes 🛛 No
Are the lateral extents of the release within 300 feet of a continuously flowing watercourse or any other significant watercourse?	🗌 Yes 🛛 No
Are the lateral extents of the release within 200 feet of any lakebed, sinkhole, or playa lake (measured from the ordinary high-water mark)?	🗌 Yes 🛛 No
Are the lateral extents of the release within 300 feet of an occupied permanent residence, school, hospital, institution, or church?	🗌 Yes 🛛 No
Are the lateral extents of the release within 500 horizontal feet of a spring or a private domestic fresh water well used by less than five households for domestic or stock watering purposes?	🗌 Yes 🛛 No
Are the lateral extents of the release within 1000 feet of any other fresh water well or spring?	🗌 Yes 🛛 No
Are the lateral extents of the release within incorporated municipal boundaries or within a defined municipal fresh water well field?	🗌 Yes 🛛 No
Are the lateral extents of the release within 300 feet of a wetland?	🗌 Yes 🛛 No
Are the lateral extents of the release overlying a subsurface mine?	🗌 Yes 🛛 No
Are the lateral extents of the release overlying an unstable area such as karst geology?	🗌 Yes 🛛 No
Are the lateral extents of the release within a 100-year floodplain?	🗌 Yes 🛛 No
Did the release impact areas not on an exploration, development, production, or storage site?	🗌 Yes 🔀 No

Attach a comprehensive report (electronic submittals in .pdf format are preferred) demonstrating the lateral and vertical extents of soil contamination associated with the release have been determined. Refer to 19.15.29.11 NMAC for specifics.

Characterization Report Checklist: Each of the following items must be included in the report.

- Scaled site map showing impacted area, surface features, subsurface features, delineation points, and monitoring wells.
- Field data
- Data table of soil contaminant concentration data
- Depth to water determination
- Determination of water sources and significant watercourses within ¹/₂-mile of the lateral extents of the release
- Boring or excavation logs
- Photographs including date and GIS information
- Topographic/Aerial maps
- Laboratory data including chain of custody

If the site characterization report does not include completed efforts at remediation of the release, the report must include a proposed remediation plan. That plan must include the estimated volume of material to be remediated, the proposed remediation technique, proposed sampling plan and methods, anticipated timelines for beginning and completing the remediation. The closure criteria for a release are contained in Table 1 of 19.15.29.12 NMAC, however, use of the table is modified by site- and release-specific parameters.

Received by OCD: 10/11/2023 & Form C-141	8:08:45 AM State of New Mexico		Incident ID	Page 47 of 49 NAB1907837006
Page 4	Oil Conservation Division	District RP Facility ID	1RP-5398	
regulations all operators are requi public health or the environment. failed to adequately investigate ar	on given above is true and complete to the red to report and/or file certain release not The acceptance of a C-141 report by the ad remediate contamination that pose a thr 141 report does not relieve the operator of	ifications and perfe OCD does not relic eat to groundwater f responsibility for Title:	orm corrective actions for rele eve the operator of liability sh , surface water, human health	eases which may endanger ould their operations have or the environment. In deral, state, or local laws
email: <u>KBeaird@btaoil</u>		Telephone:	432-312-2203	
OCD Only Received by: <u>Shelly Wells</u>		Date: 1	0/11/2023	

Received by OCD: 10/11/2023 8:08:45 4MForm C-141State of New MexicoPage 6Oil Conservation Division

	Page 48 of 49
Incident ID	NAB1907837006
District RP	1RP-5398
Facility ID	
Application ID	pAB1907835855

Closure

The responsible party must attach information demonstrating they have complied with all applicable closure requirements and any conditions or directives of the OCD. This demonstration should be in the form of a comprehensive report (electronic submittals in .pdf format are preferred) including a scaled site map, sampling diagrams, relevant field notes, photographs of any excavation prior to backfilling, laboratory data including chain of custody documents of final sampling, and a narrative of the remedial activities. Refer to 19.15.29.12 NMAC.

<u>Closure Report Attachment Checklist</u>: Each of the following ite	ems must be included in the closure report.		
A scaled site and sampling diagram as described in 19.15.29.11	I NMAC		
Photographs of the remediated site prior to backfill or photos of the liner integrity if applicable (Note: appropriate OCD District office must be notified 2 days prior to liner inspection)			
Laboratory analyses of final sampling (Note: appropriate ODC	District office must be notified 2 days prior to final sampling)		
Description of remediation activities			
and regulations all operators are required to report and/or file certain may endanger public health or the environment. The acceptance of a	ediate contamination that pose a threat to groundwater, surface water, C-141 report does not relieve the operator of responsibility for ions. The responsible party acknowledges they must substantially ditions that existed prior to the release or their final land use in		
	452 512 2205		
OCD Only			
Received by: <u>Shelly Wells</u>	Date: <u>10/11/2023</u>		
Closure approval by the OCD does not relieve the responsible party of liability should their operations have failed to adequately investigate and remediate contamination that poses a threat to groundwater, surface water, human health, or the environment nor does not relieve the responsible party of compliance with any other federal, state, or local laws and/or regulations.			
Closure Approved by: Nelson Velez	Date:01/31/2024		
Closure Approved by: <u>Nelson Velez</u> Printed Name: <u>Nelson Velez</u>	Title: Environmental Specialist – Adv		

District I 1625 N. French Dr., Hobbs, NM 88240 Phone:(575) 393-6161 Fax:(575) 393-0720 District II

811 S. First St., Artesia, NM 88210 Phone:(575) 748-1283 Fax:(575) 748-9720

District III

1000 Rio Brazos Rd., Aztec, NM 87410 Phone:(505) 334-6178 Fax:(505) 334-6170

District IV 1220 S. St Francis Dr., Santa Fe, NM 87505 Phone: (505) 476-3470 Fax: (505) 476-3462

State of New Mexico Energy, Minerals and Natural Resources Oil Conservation Division 1220 S. St Francis Dr. Santa Fe, NM 87505

CONDITIONS

Operator:	OGRID:
BTA OIL PRODUCERS, LLC	260297
104 S Pecos	Action Number:
Midland, TX 79701	274448
	Action Type:
	[C-141] Release Corrective Action (C-141)

CONDITIONS

Created By		Condition Date
nvelez	None	1/31/2024

Page 49 of 49

.

Action 274448