District I
1625 N. French Dr., Hobbs, NM 88240
District II
811 S. First St., Artesia, NM 88210
District III
1000 Rio Brazos Road, Aztec, NM 87410
District IV
1220 S. St. Francis Dr., Santa Fe, NM 87505

State of New Mexico Energy Minerals and Natural Resources Department

Oil Conservation Division 1220 South St. Francis Dr. Santa Fe, NM 87505 Form C-141 Revised August 24, 2018 Submit to appropriate OCD District office

Incident ID	NAPP2320227959
District RP	
Facility ID	
Application ID	

## **Release Notification**

## **Responsible Party**

			Resp	onsibic i ai t	y	
Responsible	Party: <b>Ente</b>	rprise Field Ser	vices, LLC	OGRID: 2	241602	
Contact Nam	ne: <b>Thomas</b>	Long		Contact T	elephone: 505-5	599-2286
Contact emai	Contact email:tjlong@eprod.com Incident # (assigned by OCD) nAPP2320227959		nAPP2320227959			
Contact mail <b>87401</b>	ing address:	614 Reilly Ave,	Farmington, NM	И		
			Location	of Release S	ource	
Latitude <b>36.3</b>	88721		Longitude	-107.451505	(NAL	983 in decimal degrees to 5 decimal places)
Site Name Salazar #12 PC Site Type Natural Gas Gathering Pipeline		athering Pipeline				
Date Release	telease Discovered: 07/20/2023 Serial Number (if applicable): N/A		: N/A			
Unit Letter	Section	Township	Range	Cour	ıty	]
G	22	25N	6W	Rio A	rriba	
Surface Owner	r: State	∑ Federal	ibal Private (A	Jame <u>:</u> <b>BLM</b>		)
			Nature and	Volume of	Release	
	Materia	l(s) Released (Select al	l that apply and attach	calculations or specific	justification for the	volumes provided below)
Crude Oil		Volume Release	d (bbls)		Volume Recovered (bbls)	
Produced Water Volume Released (bbls)		Volume Recovered (bbls)				
Is the concentration of dissolved chloride produced water >10,000 mg/l?		nloride in the	☐ Yes ☐ No			
☐ Condensate Volume Released (bbls): Estimated 10-15 BBLs		Volume Reco	vered (bbls): None			
□ Natural Gas		-	Volume Recovered (Mcf): None			
Other (describe) Volume/Weight Released (provide units):		units):	Volume/Weig	Volume/Weight Recovered (provide units)		
Cause of Rel	lease On Jul	y 10, 2023, Enterpr	rise had a release o	of natural gas and	natural gas liquio	ds from the Salazar #12 PC pipeline. The

pipeline was isolated, depressurized, locked and tagged out. No fire nor injuries occurred. No liquids were observed on the ground surface. Repairs and remediation began on July 20, 2023, at which time Enterprise determined the release reportable per NMOCC regulation due the volume of impacted subsurface soil. The final excavation dimensions measured approximately 80 feet long by 31 feet wide by 16 feet deep. A total of 728 cubic yards of hydrocarbon impacted soil was excavated and transported to a New Mexico Oil Conservation Division

(NMOCD) approved land farm. A third party closure report is included with this "Final" C-141.

Released to Imaging: 2/2/2024 1:30:30 PM

Incident ID NAPP2320227959
District RP
Facility ID
Application ID

## Closure

The responsible party must attach information demonstrating they have complied with all applicable closure requirements and any conditions or directives of the OCD. This demonstration should be in the form of a comprehensive report (electronic submittals in .pdf format are preferred) including a scaled site map, sampling diagrams, relevant field notes, photographs of any excavation prior to backfilling, laboratory data including chain of custody documents of final sampling, and a narrative of the remedial activities. Refer to 19.15.29.12 NMAC.

Closure Report Attachment Checklist: Each of the following items must be included in the closure report.

A scaled site and sampling diagram as described in 19.15.29.11 NMAC			
Photographs of the remediated site prior to backfill or photos of the liner integrity if applicable (Note: appropriate OCD District office must be notified 2 days prior to liner inspection)			
☐ Laboratory analyses of final sampling (Note: appro	priate ODC District office must be notified 2 days prior to final sampling)		
☐ Description of remediation activities			
I hereby certify that the information given above is true and complete to the best of my knowledge and understand that pursuant to OCD rules and regulations all operators are required to report and/or file certain release notifications and perform corrective actions for releases which may endanger public health or the environment. The acceptance of a C-141 report by the OCD does not relieve the operator of liability should their operations have failed to adequately investigate and remediate contamination that pose a threat to groundwater, surface water, human health or the environment. In addition, OCD acceptance of a C-141 report does not relieve the operator of responsibility for compliance with any other federal, state, or local laws and/or regulations. The responsible party acknowledges they must substantially restore, reclaim, and re-vegetate the impacted surface area to the conditions that existed prior to the release or their final land use in accordance with 19.15.29.13 NMAC including notification to the OCD when reclamation and re-vegetation are complete.			
Printed Name: Thomas Long	Title: Senior Environmental Scientist		
Signature:	Date: <u>10-16-2023</u>		
email: tjlong@eprod.com	Telephone: (505) 599-2286		
OCD Only			
Received by: Shelly Wells	Date: <u>10/16/2023</u>		
Closure approval by the OCD does not relieve the responsible party of liability should their operations have failed to adequately investigate and remediate contamination that poses a threat to groundwater, surface water, human health, or the environment nor does not relieve the responsible party of compliance with any other federal, state, or local laws and/or regulations.			
Closure Approved by: Nelson Velez	Date: 02/02/2024		
Printed Name: Nelson Velez	Title: Environmental Specialist - Adv		



## **CLOSURE REPORT**

Property:

Salazar #12 PC (07/20/23) Unit Letter G, S22 T25N R6W Rio Arriba County, New Mexico

New Mexico EMNRD OCD Incident ID No. NAPP2320227959

October 10, 2023

Ensolum Project No. 05A1226251

Prepared for:

**Enterprise Field Services, LLC** 

614 Reilly Avenue Farmington, NM 87401 Attn: Mr. Thomas Long

Prepared by:

Ranee Deechilly Project Manager Kyle Summers Senior Managing Geologist

## **TABLE OF CONTENTS**

ndix G –	Laboratory Data Sheets & Chain of Custody Documentation		
ndix F –	Table 1 - Soil Analytical Summary		
ndix E –	Regulatory Correspondence		
ndix D –	Photographic Documentation		
ndix C –	Executed C-138 Solid Waste Acceptance Forms		
ndix B –	Figure 2: Site Vicinity Map Figure 3: Site Map with Soil Analytical Results		
ndix A –			
9.1 Star 9.2 Lim	ndard of Caret itations	5 6	
		-	
	SAMPLING PROGRAM		
1.1 Site		1	
	1.1 Site 1.2 Proj CLOSUF SOIL RE SOIL SA SOIL LA SOIL DA RECLAN FINDING STANDA 9.1 Stai 9.2 Lim 9.3 Reli  andix A —  andix B —  andix B —  andix C —  andix E —  andix F —	1.1 Site Description & Background	



#### 1.0 INTRODUCTION

Salazar #12 PC (07/20/23)

## 1.1 Site Description & Background

Operator: Enterprise Field Services, LLC / Enterprise Products Operation (Enterprise)	
Site Name:	Salazar #12 PC (07/20/23) (Site)
NM EMNRD OCD Incident ID No. NAPP2320227959	
Location:	36.388721° North, 107.451505° West Unit Letter G, Section 22, Township 25 North, Range 6 West Rio Arriba County, New Mexico
Property:	United States Bureau of Land Management (BLM)
Regulatory:	New Mexico (NM) Energy, Minerals and Natural Resources Department (EMNRD) Oil Conservation Division (OCD)

On July 10, 2023, a release of natural gas from the Salazar #12 PC pipeline was identified by a third party. Enterprise verified a release and subsequently isolated and locked the pipeline out of service. On July 20, 2023, Enterprise initiated activities to repair the pipeline and remediate petroleum hydrocarbon impact. In addition, Enterprise determined the release was "reportable" due to the estimated volume of impacted soil. The NM EMNRD OCD was subsequently notified.

A Topographic Map depicting the location of the Site is included as Figure 1, and a Site Vicinity Map is included as Figure 2 in Appendix A.

## 1.2 Project Objective

The primary objective of the closure activities was to reduce constituent of concern (COC) concentrations in the on-site soils to below the applicable NM EMNRD OCD closure criteria.

## 2.0 CLOSURE CRITERIA

The Site is subject to regulatory oversight by the NM EMNRD OCD. Ensolum, LLC (Ensolum) referenced New Mexico Administrative Code (NMAC) 19.15.29 *Releases*, which establishes investigation and abatement action requirements for oil and gas release sites that are subject to reporting and/or corrective action, during the evaluation and remediation of the Site. The appropriate closure criteria for sites are determined using the siting requirements outlined in Paragraph (4) of Subsection C of 19.15.29.12 NMAC. Ensolum utilized the general site characteristics and information available from NM state agency databases and federal agency geospatial databases to determine the appropriate closure criteria for the Site. Supporting figures and documentation associated with the following Siting bullets are provided in **Appendix B**.

• The NM Office of the State Engineer (OSE) tracks the usage and assignment of water rights and water well installations and records this information in the Water Rights Reporting System (WRRS) database. Water wells and other points of diversion (PODs) are each assigned POD numbers in the database (which is searchable and includes an interactive map). No PODs were identified in the same Public Land Survey System (PLSS) section as the Site. One POD (SJ-00681) with a recorded depth to water was identified in an adjacent section. The depth to water for this POD is list listed as 80 feet below grade surface (bgs). This POD is approximately 1.1 miles southwest of the Site and approximately 32 feet lower in elevation than the Site (Figure A, Appendix B).



Salazar #12 PC (07/20/23)

• Three cathodic protection wells (CPWs) were identified in the NM EMNRD OCD imaging database in the adjacent PLSS sections. These CPWs are depicted on Figure B (Appendix B). Documentation for the cathodic protection well located near the Canyon Largo #409 well locations indicate a depth to water at 150 feet bgs and 400 feet bgs. This cathodic protection well is located approximately 1.1 miles north of the Site and is approximately 300 feet higher in elevation than the Site. Documentation for the cathodic protection well located near the Canyon Largo Unit #229 well location indicates a depth to water of approximately 125 feet bgs. This cathodic protection well is located approximately 1.2 miles northeast of the Site and is approximately 166 feet higher in elevation than the Site. Documentation for the cathodic protection well located near the Canyon Largo Units #279 and #13 well locations indicate a depth to water of approximately 100 feet bgs. This cathodic protection well is located approximately 1.6 miles northeast of the Site and is approximately 298 feet higher in elevation than the Site.

- The Site is not located within 300 feet of a NM EMNRD OCD-defined continuously flowing watercourse or significant watercourse (Figure C, Appendix B).
- The Site is not located within 200 feet of a lakebed, sinkhole, or playa lake.
- The Site is not located within 300 feet of a permanent residence, school, hospital, institution, or church (**Figure D**, **Appendix B**).
- No springs, or private domestic freshwater wells used by less than five households for domestic or stock watering purposes were identified within 500 feet of the Site (Figure E, Appendix B).
- No freshwater wells or springs were identified within 1,000 feet of the Site (Figure E, Appendix B).
- The Site is not located within incorporated municipal boundaries or within a defined municipal fresh water well field covered under a municipal ordinance adopted pursuant to New Mexico Statutes Annotated (NMSA) 1978, Section 3-27-3.
- Based on information identified in the U.S. Fish & Wildlife Service National Wetlands Inventory Wetlands Mapper, the Site is not within 300 feet of a wetland (Figure F, Appendix B).
- Based on information identified in the NM Mining and Minerals Division's Geographic Information System (GIS) Maps and Mine Data database, the Site is not within an area overlying a subsurface mine (Figure G, Appendix B).
- The Site is not located within an unstable area per Paragraph (6) of Subsection U of 19.15.2.7 NMAC.
- Based on information provided by the Federal Emergency Management Agency (FEMA)
   National Flood Hazard Layer (NFHL) geospatial database, the Site is not within a 100-year
   floodplain (Figure H, Appendix B).

Based on available information and due to the elevation and proximity of the Gonzalez Canyon Wash, the applicable closure criteria for soils remaining in place at the Site include:



Tier I Closure Criteria for Soils Impacted by a Release			
Constituent <sup>1</sup>	Method	Limit	
Chloride	EPA 300.0 or SM4500 CI B	600 mg/kg	
TPH (GRO+DRO+MRO) <sup>2</sup>	EPA SW-846 Method 8015	100 mg/kg	
BTEX <sup>3</sup>	EPA SW-846 Method 8021 or 8260	50 mg/kg	
Benzene	EPA SW-846 Method 8021 or 8260	10 mg/kg	

<sup>1 –</sup> Constituent concentrations are in milligrams per kilogram (mg/kg).

## 3.0 SOIL REMEDIATION ACTIVITIES

On July 20, 2023, Enterprise initiated activities to repair the pipeline and remediate petroleum hydrocarbon impact resulting from the release. During the remediation and corrective action activities, West States Energy Contractors Inc, (WSEC), provided heavy equipment and labor support, while Ensolum provided environmental consulting support.

The final excavation measured approximately 80 feet long and 38 feet wide at the maximum extent. The maximum depth of the excavation measured approximately 16 feet bgs. The lithology encountered during the completion of remediation activities consisted primarily of silty clay and silty sand.

Approximately 748 cubic yards (yd³) of petroleum hydrocarbon-affected soil and 25 barrels (bbls) of hydro-excavation soil cuttings and water were transported to the Envirotech, Inc., (Envirotech) landfarm in San Juan County, NM for disposal/remediation. The executed C-138 solid waste acceptance forms are provided in **Appendix C**. The excavation was backfilled with imported fill and then contoured to the surrounding topography.

**Figure 3** is a map that identifies approximate soil sample locations and depicts the approximate dimensions of the excavation with respect to the pipeline (**Appendix A**). Photographic documentation of the field activities is included in **Appendix D**.

#### 4.0 SOIL SAMPLING PROGRAM

Ensolum field screened the soil samples from the excavation utilizing a calibrated Dexsil PetroFLAG® hydrocarbon analyzer system and a photoionization detector (PID) fitted with a 10.6 eV lamp to guide excavation extents.

Ensolum's soil sampling program included the collection of 31 composite soil samples (S-1 through S-31) from the excavation for laboratory analysis. In addition, three composite soil samples (SP-1 through SP-3) were collected from segregated, apparently unaffected stockpiled overburden soils to determine if the material was suitable to use as backfill. The composite samples were comprised of five aliquots each and represent an estimated 200 square foot (ft²) or less sample area per guidelines outlined in Section D of 19.15.29.12 NMAC. Hand tools or the excavator bucket were utilized to obtain fresh aliquots from each area of the excavation. Regulatory correspondence is provided in **Appendix E**.

#### First Sampling Event

On July 24, 2023, sampling was performed at the Site. The NM EMNRD OCD was notified of the sampling event although no representative was present during sampling activities. Composite soil samples S-1 (7'), S-2 (7'), S-3 (7'), and S-4 (7') were collected from the floor of the excavation.



<sup>&</sup>lt;sup>2</sup> – Total Petroleum Hydrocarbons (TPH). Gasoline Range Organics (GRO). Diesel Range Organics (DRO). Motor Oil/Lube Oil Range Organics (MRO).

<sup>&</sup>lt;sup>3</sup> – Benzene, Toluene, Ethylbenzene, and Total Xylenes (BTEX).

Closure Report Enterprise Field Services, LLC Salazar #12 PC (07/20/23)

Composite soil samples S-5 (0' to 7'), S-6 (0' to 7'), S-7 (0' to 7'), S-8 (0' to 7'), S-9 (0' to 7'), S-10 (0' to 7'), S-11 (0' to 7'), S-12 (0' to 7'), S-13 (0' to 7'), and S-14 (0' to 7') were collected from the walls of the excavation. Composite soil samples SP-1 through SP-3 were collected from the segregated stockpiled soils to verify that the soil did not exhibit COC impact and that it was suitable for use as backfill. Subsequent soil analytical results identified total BTEX, TPH, and chloride concentrations that exceeded the NM EMNRD OCD closure criteria for composite soil samples S-2, S-8, and S-12.

## **Second Sampling Event**

In response to the exceedances of composite samples S-2, S-8, and S-12 during the first sampling event, the impacted soils were removed by excavation and transported to the landfarm for disposal/remediation. On August 3, 2023, sampling was again performed at the Site. The NM EMNRD OCD was notified of the sampling event although no representative was present during sampling activities. Composite soil samples S-15 (16'), S-16 (14'), S-17 (14'), S-18 (16'), S-19 (14'), and S-20 (14') were collected from the floor of the excavation. Composite soil samples S-21 (0' to 16'), S-22 (0' to 16'), S-23 (0' to 14'), S-24 (0' to 14'), S-25 (0' to 14'), S-26 (0' to 14'), S-27 (0' to 14'), S-28 (0' to 14'), S-29 (0' to 14'), S-30 (0' to 16'), and S-31 (0' to 16') were collected from the walls of the excavation.

All soil samples were collected and placed in laboratory-prepared glassware. The containers were labeled and sealed using the laboratory-supplied labels and custody seals and were stored on ice in a cooler. The samples were relinquished to the courier for Hall Environmental Analysis Laboratory of Albuquerque, NM, under proper chain-of-custody procedures.

## 5.0 SOIL LABORATORY ANALYTICAL METHODS

The composite soil samples were analyzed for BTEX using Environmental Protection Agency (EPA) SW-846 Method 8021; TPH GRO/DRO/MRO using EPA SW-846 Method 8015; and chlorides using EPA Method 300.0.

The laboratory analytical results are summarized in **Table 1** (**Appendix F**). The laboratory data sheets and executed chain-of-custody forms are provided in **Appendix G**.

## 6.0 SOIL DATA EVALUATION

Ensolum compared the benzene, BTEX, TPH, and chloride laboratory analytical results or laboratory practical quantitation limits (PQLs) / reporting limits (RLs) associated with the composite soil samples (S-1, S-3 through S-7, S-9 through S-11, S-13 through S-31, and SP-1 through SP-3) to the applicable NM EMNRD OCD closure criteria. The soils associated with composite soil samples S-2, S-8, and S-12 were removed from the Site, and therefore, are not included in the following discussion. The laboratory analytical results are summarized in **Table 1** (**Appendix F**).

- The laboratory analytical results for composite soil samples S-15 and S-26 indicate benzene
  concentrations of 0.033 mg/kg and 0.050 mg/kg, respectively, which are less than the NM
  EMNRD OCD closure criteria of 10 mg/kg. The laboratory analytical results for all other
  composite soil samples associated with soil remaining at the Site indicate total benzene is not
  present at concentrations greater than the laboratory PQLs/RLs, which are less than the NM
  EMNRD OCD closure criteria of 10 mg/kg.
- The laboratory analytical results for composite soil samples S-3, S-15, S-22, and S-26 indicate total BTEX concentrations of 0.29 mg/kg, 0.033 mg/kg, 0.047 mg/kg, and 0.050 mg/kg,



respectively, which are less than the New Mexico EMNRD OCD closure criteria of 50 mg/kg. The laboratory analytical results for all other composite soil samples associated with soil remaining at the Site indicate total BTEX is not present at concentrations greater than the laboratory PQLs/RLs, which are less than the NM EMNRD OCD closure criteria of 50 mg/kg.

- The laboratory analytical results for composite soil samples S-3, S-4, S-13, S-14, SP-1, and SP-3 indicate total combined TPH GRO/DRO/MRO concentrations ranging from 10 mg/kg (S-4 and S-14) to 60 mg/kg (S-3), which are less than the New Mexico EMNRD OCD closure criteria of 100 mg/kg. The laboratory analytical results for all other composite soil samples associated with soil remaining at the Site indicate total combined TPH GRO/DRO/MRO is not present at concentrations greater than the laboratory PQLs/RLs, which are less than the New Mexico EMNRD OCD closure criteria of 100 mg/kg.
- The laboratory analytical results for composite soil samples S-3, S-9, S-13 through S-15, S-21 through S-24, and S-27 through S-29 indicate chloride concentrations ranging from 69 mg/kg (S-15) to 280 mg/kg (S-3), which are less than the NM EMNRD OCD closure criteria of 600 mg/kg. The laboratory analytical results for all other composite soil samples associated with soil remaining at the Site indicate chloride is not present at concentrations greater than the laboratory PQLs/RLs, which are less than the NM EMNRD OCD closure criteria of 600 mg/kg.

#### 7.0 RECLAMATION AND REVEGETATION

The excavation was backfilled with imported fill and then contoured to the surrounding topography.

## 8.0 FINDINGS AND RECOMMENDATION

- Thirty-four composite soil samples were collected from the Site. Based on laboratory analytical results, no benzene, BTEX, chloride, or total combined TPH GRO/DRO/MRO exceedances were identified in the soils remaining at the Site.
- Approximately 748 yd<sup>3</sup> of petroleum hydrocarbon-affected soil and 25 bbls of hydroexcavation soil cuttings and water were transported to the Envirotech landfarm for disposal/remediation. The excavation was backfilled with imported fill and then contoured to the surrounding topography.

Based on field observations and laboratory analytical results, no additional investigation or corrective action appears warranted at this time.

## 9.0 STANDARDS OF CARE, LIMITATIONS, AND RELIANCE

#### 9.1 Standard of Care

Ensolum's services were performed in accordance with standards customarily provided by a firm rendering the same or similar services in the area during the same time period. Ensolum makes no warranties, express or implied, as to the services performed hereunder. Additionally, Ensolum does not warrant the work of third parties supplying information used in the report (e.g., laboratories, regulatory agencies, or other third parties).



Page 6

#### 9.2 Limitations

Findings, conclusions, and recommendations resulting from these services are based upon information derived from the on-Site activities and other services performed under this scope of work, and it should be noted that this information is subject to change over time. Certain indicators of the presence of hazardous substances, petroleum products, or other constituents may have been latent, inaccessible, unobservable, or not present during these services, and Ensolum cannot represent that the Site contains no hazardous substances, toxic materials, petroleum products, or other latent conditions beyond those identified during the investigation. Environmental conditions at other areas or portions of the Site may vary from those encountered at actual sample locations. Ensolum's findings and recommendation are based solely upon data available to Ensolum at the time of these services.

#### 9.3 Reliance

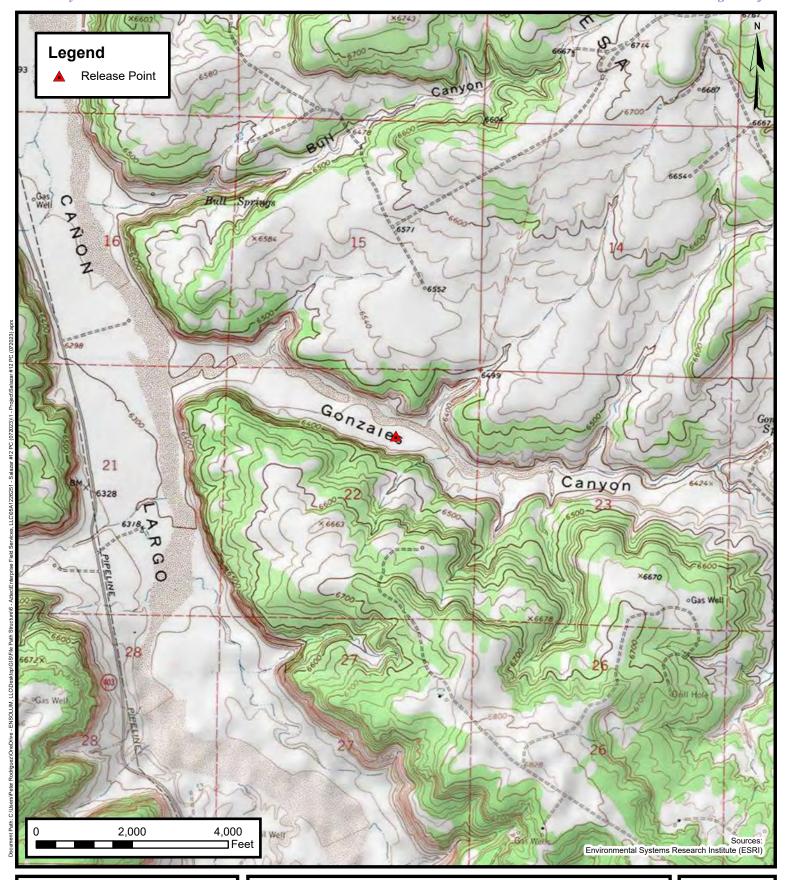
This report has been prepared for the exclusive use of Enterprise, and any authorization for use or reliance by any other party (except a governmental entity having jurisdiction over the Site) is prohibited without the express written authorization of Enterprise and Ensolum. Any unauthorized distribution or reuse is at the client's sole risk. Notwithstanding the foregoing, reliance by authorized parties will be subject to the terms, conditions, and limitations stated in the Closure Report and Ensolum's Master Services Agreement. The limitation of liability defined in the agreement is the aggregate limit of Ensolum's liability to the client.





**APPENDIX A** 

**Figures** 





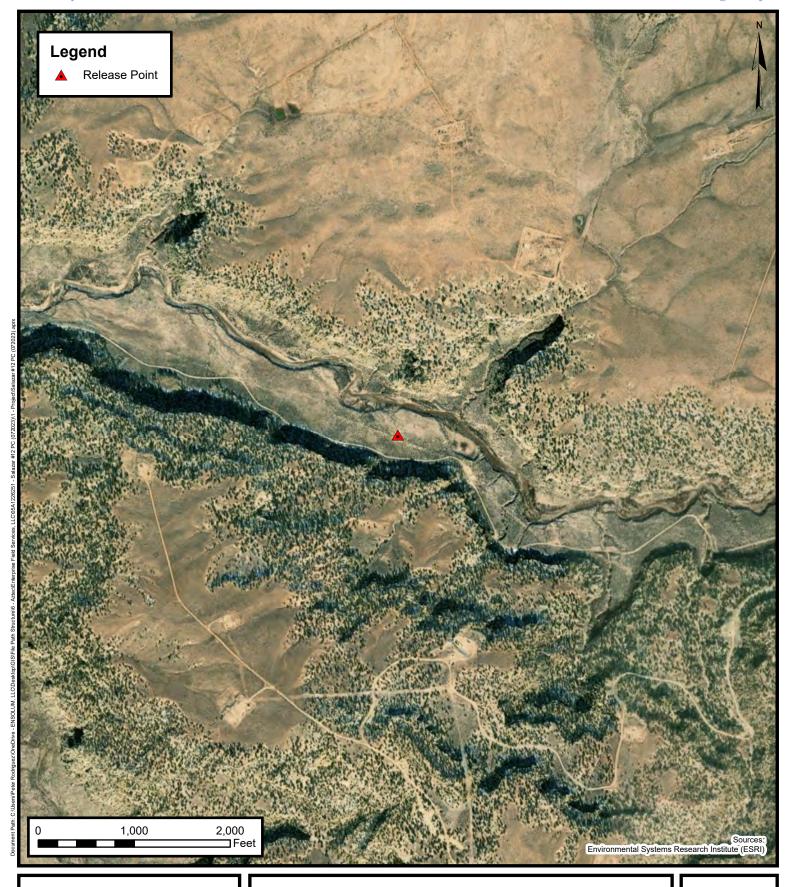
## **Topographic Map**

Enterprise Field Services, LLC Salazar #12 PC (07/20/23) Project Number: 05A1226251

Unit Letter G, S22 T25N R6W, Rio Arriba County, New Mexico 36.388721, -107.451505

FIGURE

1





## **Site Vicinity Map**

Enterprise Field Services, LLC Salazar #12 PC (07/20/23) Project Number: 05A1226251

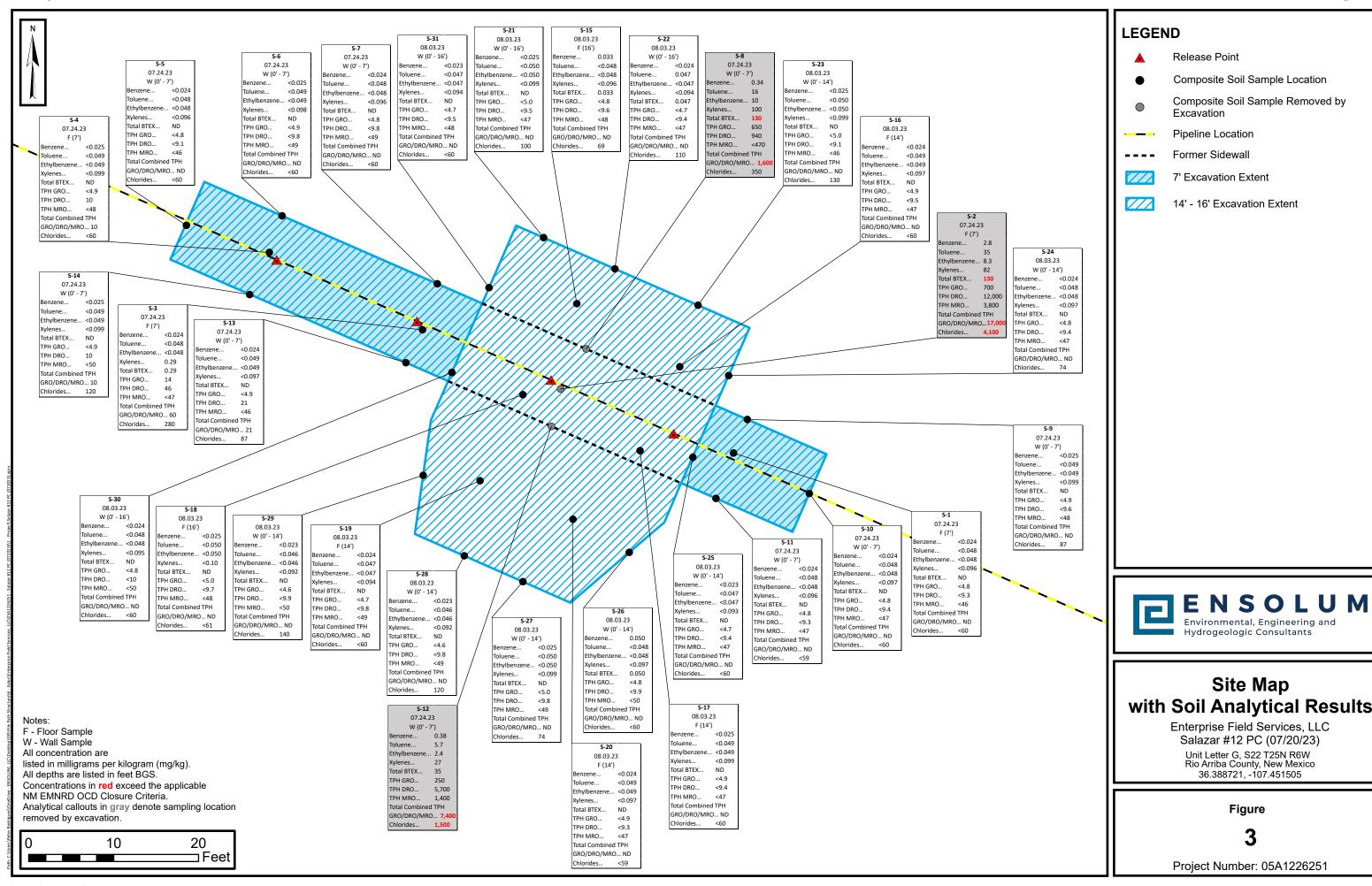
Unit Letter G, S22 T25N R6W, Rio Arriba County, New Mexico 36.388721, -107.451505

FIGURE

2

Received by OCD: 10/16/2023 9:45:15 AM

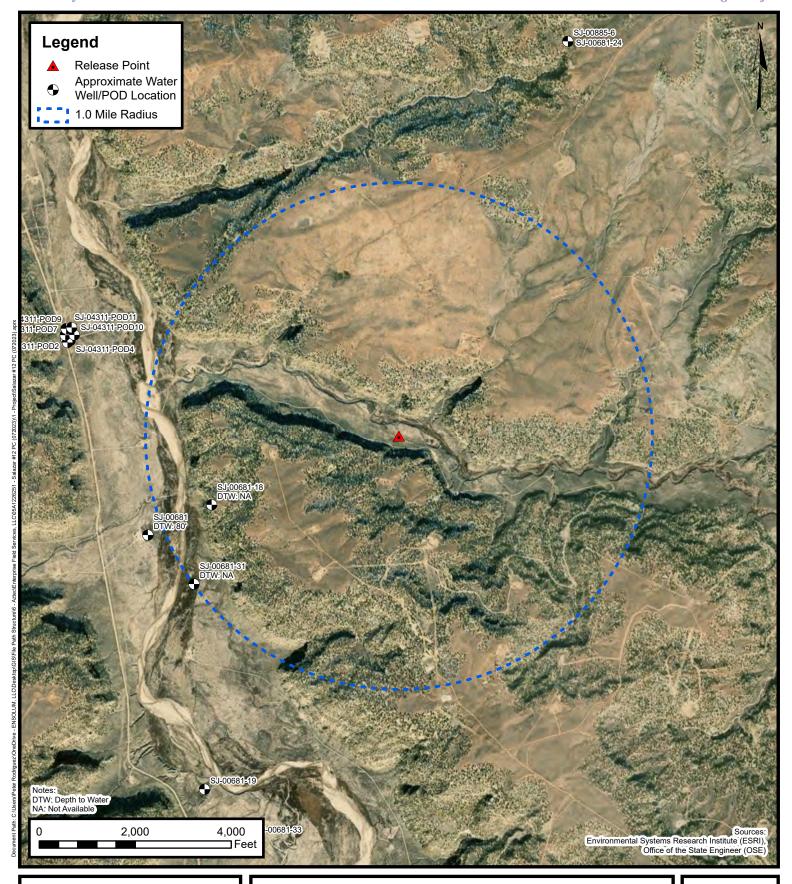
Page 14 of 100





# **APPENDIX B**

Siting Figures and Documentation



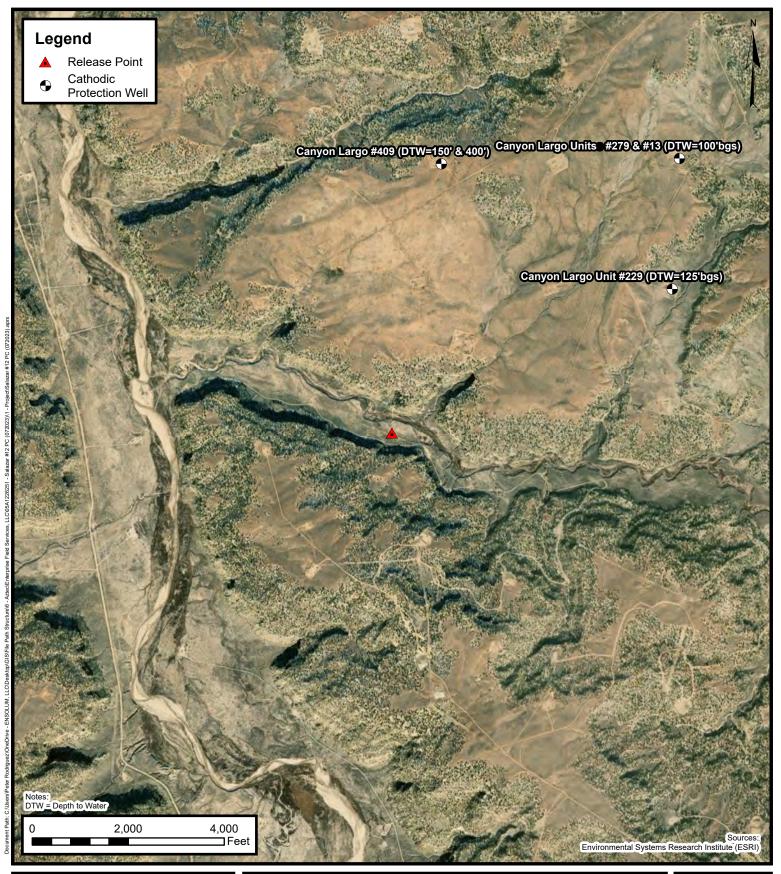


## 1.0 Mile Radius Water Well/POD Location Map

Enterprise Field Services, LLC Salazar #12 PC (07/20/23) Project Number: 05A1226251

Unit Letter G, S22 T25N R6W, Rio Arriba County, New Mexico 36.388721, -107.451505

FIGURE





# Cathodic Protection Well Recorded Depth to Water

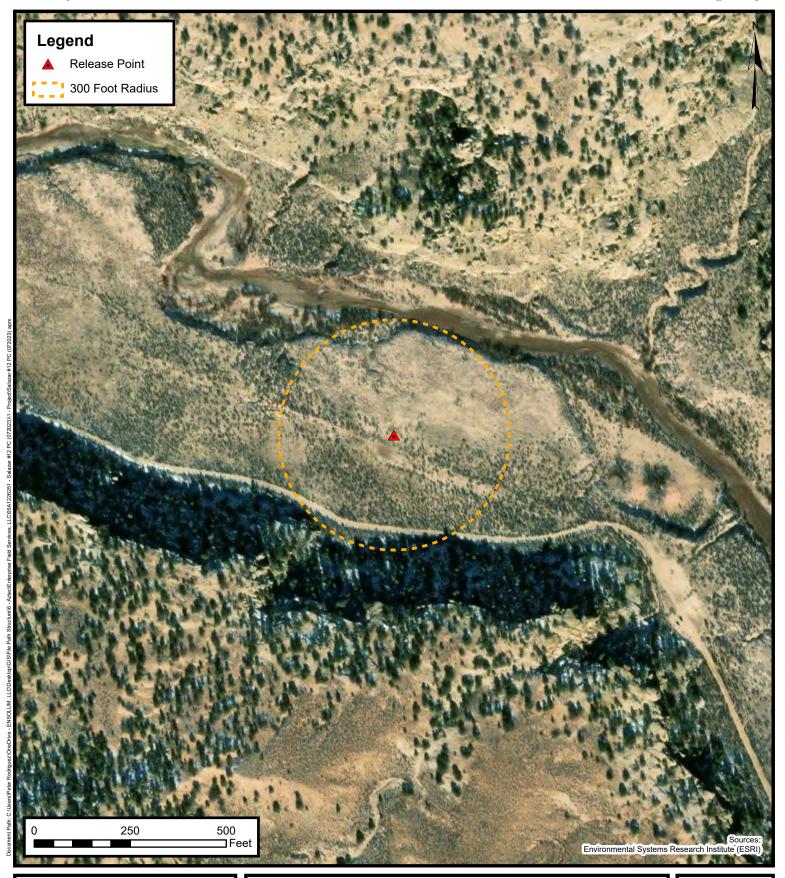
Enterprise Field Services, LLC Salazar #12 PC (07/20/23)

Project Number: 05A1226251

Unit Letter G, S22 T25N R6W, Rio Arriba County, New Mexico 36.388721, -107.451505

**FIGURE** 

В





# 300 Foot Radius Occupied Structure Identification

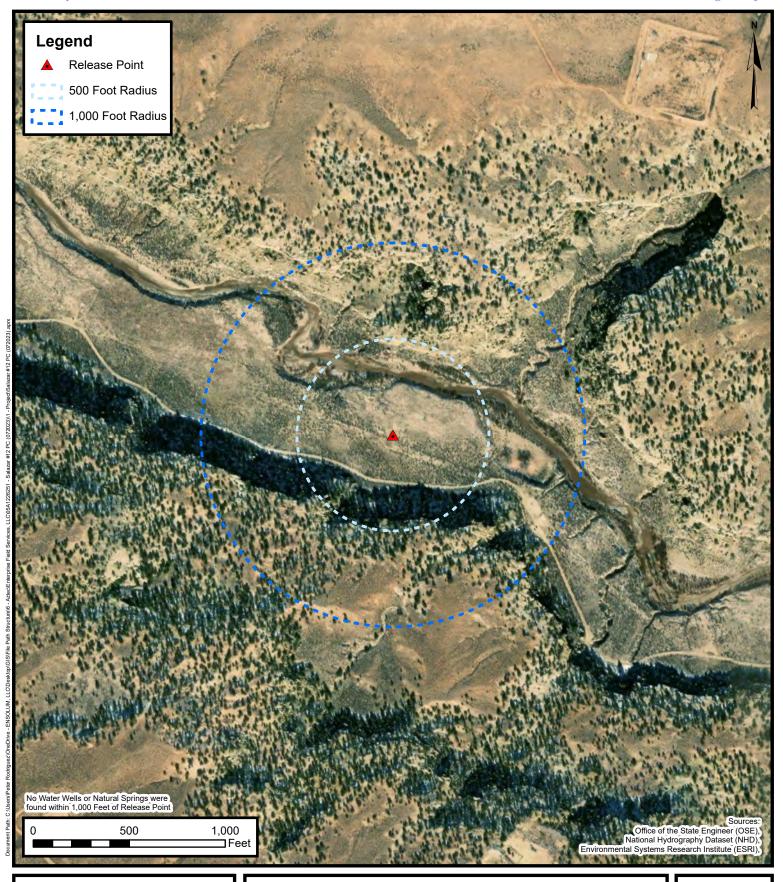
Enterprise Field Services, LLC Salazar #12 PC (07/20/23) Project Number: 05A1226251

Unit Letter G, S22 T25N R6W, Rio Arriba County, New Mexico 36.388721, -107.451505

D

**FIGURE** 

Released to Imaging: 2/2/2024 1:30:30 PM





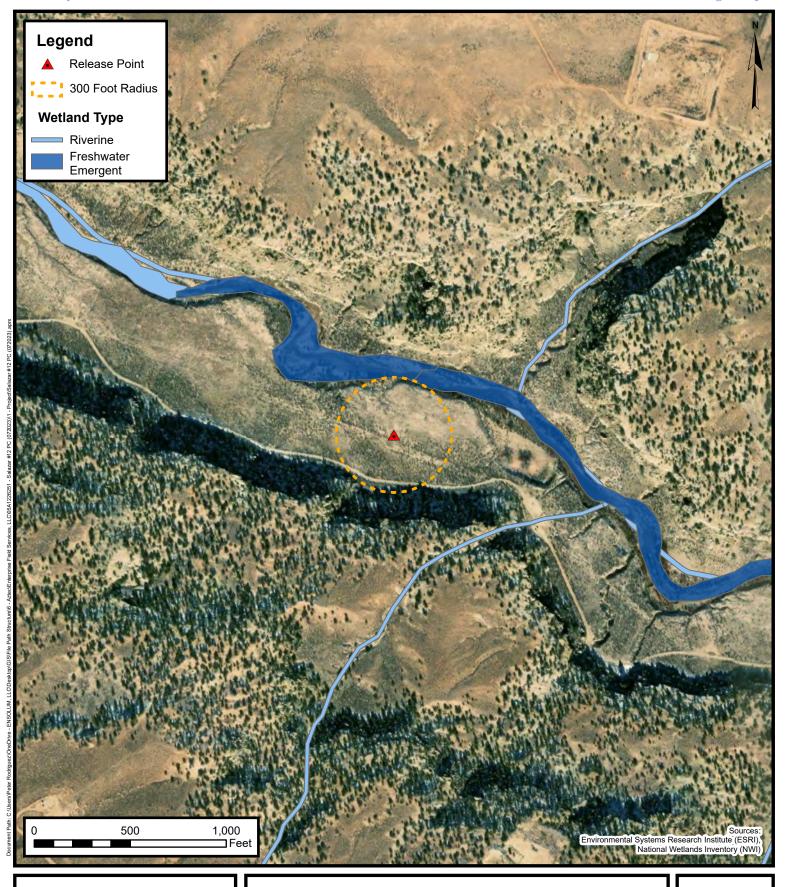
# Water Well and Natural Spring Location

Enterprise Field Services, LLC Salazar #12 PC (07/20/23) Project Number: 05A1226251

Unit Letter G, S22 T25N R6W, Rio Arriba County, New Mexico 36.388721, -107.451505

FIGURE

Ε





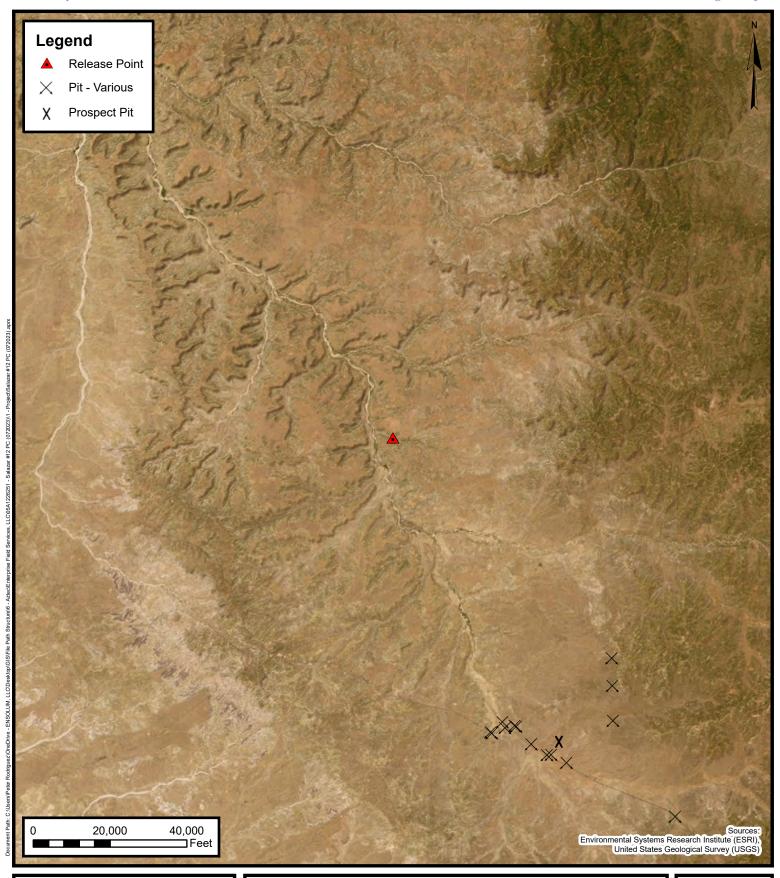
## Wetlands

Enterprise Field Services, LLC Salazar #12 PC (07/20/23) Project Number: 05A1226251

Unit Letter G, S22 T25N R6W, Rio Arriba County, New Mexico 36.388721, -107.451505

FIGURE

F



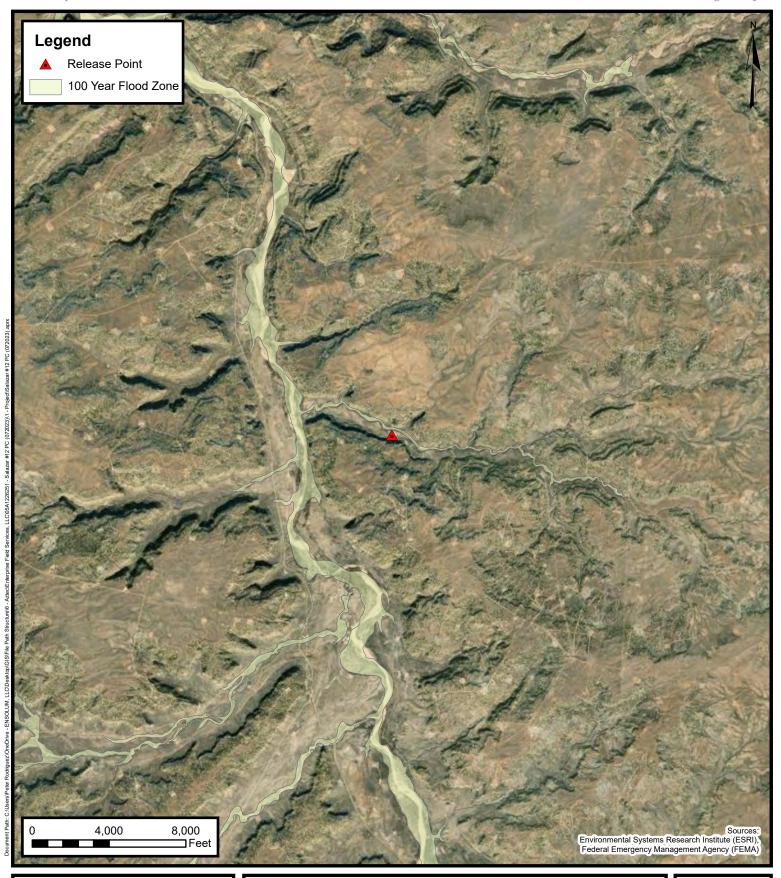


## Mines, Mills, and Quarries

Enterprise Field Services, LLC Salazar #12 PC (07/20/23) Project Number: 05A1226251

Unit Letter G, S22 T25N R6W, Rio Arriba County, New Mexico 36.388721, -107.451505

FIGURE **G** 





## 100-Year Flood Plain Map

Enterprise Field Services, LLC Salazar #12 PC (07/20/23) Project Number: 05A1226251

Unit Letter G, S22 T25N R6W, Rio Arriba County, New Mexico 36.388721, -107.451505

FIGURE

H



SJ 00681

# New Mexico Office of the State Engineer Water Column/Average Depth to Water

(A CLW##### in the POD suffix indicates the POD has been replaced & no longer serves a water right file.) (R=POD has been replaced, O=orphaned,

C=the file is closed)

(quarters are 1=NW 2=NE 3=SW 4=SE)

(quarters are smallest to largest) (NAD83 UTM in meters)

(In feet)

POD

Sub- Q Q Q Q Code basin County 64 16 4 Sec Tws Rng

X Y

Depth Depth Water Well Water Column

POD Number Code bas

SJ RA 4 1 4 21 25N 06W

278527 4029227\*

Average Depth to Water: 80 feet

Minimum Depth: 80 feet

Maximum Depth: 80 feet

**Record Count: 1** 

**PLSS Search:** 

**Section(s):** 22, 14, 15, 16, **Town** 

Township: 25N Range: 06W

21, 23, 26, 27, 28

\*UTM location was derived from PLSS - see Help

The data is furnished by the NMOSE/ISC and is accepted by the recipient with the expressed understanding that the OSE/ISC make no warranties, expressed or implied, concerning the accuracy, completeness, reliability, usability, or suitability for any particular purpose of the data.

# DATA SHEET FOR DEEP GROUND BED CATHODIC. PROTECTION WELLS NORTHWESTERN NEW MEXICO

Operator Meridian Oil INC Location: Unit A Sec	15 Two 25 Rng 06			
Name of Well/Wells.or Pipeline Serviced	٠٠.			
CANYON LAIGO # 409				
Elevation 666 Completion Date 6-1-95 Total Depth 428				
Casing Strings, Sizes, Types & Depths 3/3/ Set 99 068	B'PUC CASING.			
NO GAS, WATER OF BOULders Were ENCOUNTERED ]	During CASING.			
If Casing Strings are cemented, show amounts & types used Cemented				
If Cement or Bentonite Plugs have been placed, show dept	hs & amounts used			
No plags				
Depths & thickness of water zones with description of wa	ter: Fresh. Clear.			
Salty, Sulphur, Etc. 150 ond 400 and was clear.				
Depths gas encountered: No gas				
Ground bed depth with type & amount of coke breeze used:	1498 with			
137 (5016 sacks) of Asbury 518R				
Depths anodes placed: #/15 at 475 3 415 15 at	-345			
Depths vent pipes placed: BoHom to Sustace				
Vent pipe perforations: 8pto 188'	DECEIVEN			
Remarks:	M JAN 1 1 1996 凹			
	DIST, B			

If any of the above data is unavailable, please indicate so. Copies of all logs, including Drillers Log, Water Analyses & Well Bore Schematics should be submitted when available. Unplugged abandoned wells are to be included.

Land Type may be shown: F-Federal: I-Indian: S-State: P-Fee. If Federal or Indian, add Lease Number.

Received by OCD; 19/16/2023 9:45-15/17 0888 13= 30-039-06044

3636

# DATA SHEET FOR DEEP GROUND BED CATHODIC. PROTECTION WELLS NORTHWESTERN NEW MEXICO

Operator Metidian Oil INC. Location: Unit A Sec. 14 Twp 25 Rng 06			
Name of Well/Wells or Pipeline Serviced			
CANYON LATGO UNITS #279, AND #13			
Elevation 6659 Completion Date 7/27/93 Total Depth 337 Land Type F			
Casing Strings, Sizes, Types & Depths 6/17 Set 59 of 8" PVC CASING.			
NO GAS, WATER, OF Boulders Were ENCOUNTERED DURING CASING.			
If Casing Strings are cemented, show amounts & types used Cemented			
WITH 11 SACKS.			
If Cement or Bentonite Plugs have been placed, show depths & amounts used			
None			
Depths & thickness of water zones with description of water: Fresh, Clear,			
Salty, Sulphur, Etc. HIT WATER AT 100, And More A 240'.			
WATER WAS FresH, AND A WATER SAMPLE WAS TAKEN.			
Depths gas encountered: None			
Ground bed depth with type & amount of coke breeze used: Depth 337,			
Used 90 SACKS OF ASbury 218R (4500#)			
Depths anodes placed: 3/0,304,299,293,205,198,156 149, 144, 139, 133, 127, 121, 116, +110			
Depths vent pipes placed: Surfaco To 337.			
Vent pipe perforations: Bottom 230.			
Remarks: JAN 31 1994			
OIL CON. DIV.			
N N N N N N N N N N N N N N N N N N N			

If any of the above data is unavailable, please indicate so. Copies of all logs, including Drillers Log, Water Analyses & Well Bore Schematics should be submitted when available. Unplugged abandoned wells are to be included.

Land Type may be shown: F-Federal; I-Indian; S-State; P-Fee. If Federal or Indian, add Lease Number.

## #229 30-039-20791

# DATA SHEET FOR DEEP GROUND BED CATHODIC. PROTECTION WELLS NORTHWESTERN NEW MEXICO

Operator Meridian Oil INC. Location: Unit I Sec. 14 Twp 25 Rng 06				
Name of Well/Wells.or Pipeline Serviced				
CANYON LATGO UNIT #229				
Elevation 6527 Completion Date 7/28/93 Total Depth 467 Land Type F				
Casing Strings, Sizes, Types & Depths 6/19 Set 59 of 8"Puc Casing.				
NO GAS, WATER, OF Boulders Wete ENCOUNTERED DUTING CASING.				
If Casing Strings are cemented, show amounts & types used <u>Cemented</u>				
WITH 12 SACKS.				
If Cement or Bentonite Plugs have been placed, show depths & amounts used				
Nove				
Depths & thickness of water zones with description of water: Fresh, Clear,				
Salty, Sulphur, Etc. HIT Fresh WATER AT 125, And More AT 220'.				
WATER SAMPLE WAS TAKEN.				
Depths gas encountered: None				
Ground bed depth with type & amount of coke breeze used: 467 DepTH.				
Used 134 SACKS of Asbuty 218R (6700#).				
Depths anodes placed: 435, 429, 426, 413, 407, 401, 395, 387, 365, 291, 285, 279, 157, 151, + 145				
Depths vent pipes placed: Sufface To 467.				
Vent pipe perforations: Bollom 360'.				
Remarks: JAN 31 1994				
OIL CON. DIV.				

If any of the above data is unavailable, please indicate so. Copies of all logs, including Drillers Log, Water Analyses & Well Bore Schematics should be submitted when available. Unplugged abandoned wells are to be included.

Land Type may be shown: F-Federal; I-Indian; S-State; P-Fee. If Federal or Indian, add Lease Number.



# **APPENDIX C**

Executed C-138 Solid Waste Acceptance Forms

District II
1301 W. Grand Avenue, Artesia, NM 88210
District III
1301 W. Grand Avenue, Artesia, NM 88210
District III
1000 Rio Brazos Road, Aztec, NM 87410
District IV
1220 S. St. Francis Dr., Santa Fe, NM 87505

State of New Mexico
Energy Minerals and Natural Resources
Oil Conservation Division
1220 South St. Francis Dr.
Santa Fe, NM 87505

Page 28 of 100 Form C-138 Revised 08/01/11

\*Surface Waste Management Facility Operator and Generator shall maintain and make this documentation available for Division inspection.

## REQUEST FOR APPROVAL TO ACCEPT SOLID WASTE

1. 0	Generator Name and Address:	The state of the s		
Enterprise Field Services, LLC, 614 Reilly Ave, Farmington NM 87401		PayKey:AM14058		
		PM: Dwayne Dixon AFE: N66835		
2. (	Originating Site:	AFE. 1100033		
	Salazar #12 PC	July 2023		
	Location of Material (Street Address, City, State or ULSTR): UL G Section 22 T25N R6W; 36.388721, -107.451505			
4. 5	Source and Description of Waste:			
	rce: Remediation activities associated with a natural gas pipeline leak.			
Desc	ription: Hydrocarbon/Condensate impacted soil associated natural gas pipeline r	release.		
Estin	nated Volume 50 yd3/bbls Known Volume (to be entered by the operator at	at the end of the haul) yd³ (bbls)		
5.	GENERATOR CERTIFICATION STATEMENT	OF WASTE STATUS		
	I, Thomas Long  , representative or authorized agent for Enterprise Products Operating do hereby  Generator Signature  certify that according to the Resource Conservation and Recovery Act (RCRA) and the US Environmental Protection Agency's July 1988			
	latory determination, the above described waste is: (Check the appropriate classif			
	RCRA Exempt: Oil field wastes generated from oil and gas exploration and exempt waste.  **Operator Use Only: Waste Acceptance Frequency   Month	(1) 나이 어느님이 있는데, 이번 그렇게 되었습니다. (1) 아니는 사람이 되었습니다. (1) 아니는 사람이 아니는 사람이 아니는 사람이 되었습니다. (1) 아니는 사람이 되었습니다. (1) 아니는		
RCRA Non-Exempt: Oil field waste which is non-hazardous that does not exceed the minimum standards for waste hazardous by characteristics established in RCRA regulations, 40 CFR 261.21-261.24, or listed hazardous waste as defined in 40 CFR, part 261, subpart D, as amended. The following documentation is attached to demonstrate the above-described waste is non-hazardous. (Check the appropriate items)				
$\square$ N	MSDS Information   RCRA Hazardous Waste Analysis   Process Knowle	rledge		
	GENERATOR 19.15.36.15 WASTE TESTING CERTIFICATION ST	STATEMENT FOR LANDFARMS		
I, Thomas Long 7-20-2023, representative for Enterprise Products Operating authorizes Envirotech, Inc. to complete Generator Signature the required testing/sign the Generator Waste Testing Certification.				
1 /	Greg Crabbre, representative forEnvirotech, Inc.	do hereby certify that		
representative samples of the oil field waste have been subjected to the paint filter test and tested for chloride content and that the samples have been found to conform to the specific requirements applicable to landfarms pursuant to Section 15 of 19.15.36 NMAC. The results of the representative samples are attached to demonstrate the above-described waste conform to the requirements of Section 15 of 19.15.36 NMAC.				
5. Transporter: Riley Industrial or Enterprise subcontractors.				
OCD	Permitted Surface Waste Management Facility			
Name and Facility Permit #: Envirotech Inc. Soil Remediation Facility * Permit #: NM 01-0011  Address of Facility: Hilltop, NM  Method of Treatment and/or Disposal:  Evaporation Injection Treating Plant Landfarm Landfill Other				
Waste Acceptance Status:				
	☐ APPROVED ☐ DI	DENIED (Must Be Maintained As Permanent Record)		
PRIN	NT NAME: Ging Crabture TITLE: Envito	o Managen DATE: 7/20/23		
	NATURE: TELEPHONE NO.: Surface Waste Management Facility Authorized Agent			

District 1
1625 N. French Dr., Hobbs, NM 88240
District II
1301 W. Grand Avenue, Artesia, NM 88210
District III
1000 Rio Brazos Road, Aztec, NM 87410
District IV
1220 S. St. Francis Dr., Santa Fe, NM 87505

State of New Mexico Energy Minerals and Natural Resources Oil Conservation Division 1220 South St. Francis Dr.

Form C-138 Revised 08/01/11

\*Surface Waste Management Facility Operator and Generator shall maintain and make this documentation available for Division inspection.

# Fe, NM 87505 Santa Fe, NM 87505 REQUEST FOR APPROVAL TO ACCEPT SOLID WASTE

1 0 1	MEQUEST FOR HITHOTHE TO MCCELL	SOLID WINDIL
	ame and Address: Services, LLC, 614 Reilly Ave, Farmington NM 87401	PayKey:AM14058 PM: Dwayne Dixon AFE: N66835
2. Originating S Salazar #12 l		
	Material (Street Address, City, State or ULSTR): n 22 T25N R6W; 36.388721, -107.451505	Aug - Sept. 2023
Source: Remedia Description: Hyd	Description of Waste:  ation activities associated with a natural gas pipeline leak.  brocarbon/Condensate impacted soil associated natural gas pipeline releas  c _50 yd³ / bbls Known Volume (to be entered by the operator at the e	е.
5.	GENERATOR CERTIFICATION STATEMENT OF W	VASTE STATUS
Generator S certify that accord	, representative or authorized agent for Enterprise Products Operations to the Resource Conservation and Recovery Act (RCRA) and the US ination, the above described waste is: (Check the appropriate classification)	Environmental Protection Agency's July 1988
□ RCRA Exempt waste	xempt: Oil field wastes generated from oil and gas exploration and product.  **Operator Use Only: Waste Acceptance Frequency \[ \sum Monthly \]	
characteristics	on-Exempt: Oil field waste which is non-hazardous that does not exceed sestablished in RCRA regulations, 40 CFR 261.21-261.24, or listed haza amended. The following documentation is attached to demonstrate the atteitems)	rdous waste as defined in 40 CFR, part 261,
☐ MSDS Informa	ation RCRA Hazardous Waste Analysis Process Knowledge	☐ Other (Provide description in Box 4)
GENI	ERATOR 19.15.36.15 WASTE TESTING CERTIFICATION STATE	EMENT FOR LANDFARMS
Generator Si	Thorn Lay 8-28-2023, representative for Enterprise Products Operating au ignature g/sign the Generator Waste Testing Certification.	thorizes Envirotech, Inc. to complete
have been found to of the representati 19.15.36 NMAC.	, representative for Envirotech, Inc	o Section 15 of 19.15.36 NMAC. The results
	Riley Industrial or Enterprise subcontractors.	
OCD Permitted S	Surface Waste Management Facility	
Address of Fac Method of Trea	lity Permit #: Envirotech Inc. Soil Remediation Facility * Permit #: I fility: Hilltop, NM atment and/or Disposal: Evaporation	NM 01-0011  Landfill  Other
Waste Acceptance		
PRINT NAME: SIGNATURE: S	Greg Craspice TITLE: Enviro M TELEPHONE NO.:	D (Must Be Maintained As Permanent Record)  An Agev DATE: 8/28/23  -632-0615



# APPENDIX D

Photographic Documentation

Closure Report Enterprise Field Services, LLC Salazar #12 PC (07/20/23) Ensolum Project No. 05A1226251



## Photograph 1

Photograph Description: View of the inprocess excavation activities.



## Photograph 2

Photograph Description: View of excavation (first sampling event).



## Photograph 3

Photograph Description: View of the inprocess excavation activities.



## SITE PHOTOGRAPHS

Closure Report Enterprise Field Services, LLC Salazar #12 PC (07/20/23) Ensolum Project No. 05A1226251



## Photograph 4

Photograph Description: View of the inprocess excavation activities.



## Photograph 5

Photograph Description: View of the final excavation (second sampling event).



## Photograph 6

Photograph Description: View of the site after initial restoration.



## **SITE PHOTOGRAPHS**

Closure Report Enterprise Field Services, LLC Salazar #12 PC (07/20/23) Ensolum Project No. 05A1226251



## Photograph 7

Photograph Description: View of the site after initial restoration.





# **APPENDIX E**

Regulatory Correspondence

From: <u>Kyle Summers</u>
To: <u>Ranee Deechilly</u>

Subject: FW: [EXTERNAL] Salazar #12 PC - UL G Section 22 T25N R6A; 36.388721, -107.451505; NMOCD Incident #

nAPP2320227959

Date: Wednesday, August 2, 2023 2:56:15 PM

Attachments: Outlook-a3pml0a5.png

image003.png image004.png image005.png



# Kyle Summers Principal

903-821-5603

**Ensolum, LLC** 

From: Velez, Nelson, EMNRD < Nelson. Velez@emnrd.nm.gov>

Sent: Wednesday, August 2, 2023 2:06 PM

**Subject:** Re: [EXTERNAL] Salazar #12 PC - UL G Section 22 T25N R6A; 36.388721, -107.451505;

NMOCD Incident # nAPP2320227959

## [ \*\*EXTERNAL EMAIL\*\*]

Tom,

Thank you for the notice. Your variance request specifically addressing 19.15.29.12D (1a) NMAC is approved.

If an OCD representative is not on-site on the date &/or time given, please sample per 19.15.29 NMAC or from an OCD pre-approved sampling plan. For whatever reason, if the sampling timeframe is altered, please notify the OCD as soon as possible so we may adjust our schedule(s). Failure to notify the OCD of this change may result in the closure sample(s) not being accepted.

Please keep a copy of this communication for inclusion within the appropriate report submittal.

Regards,

Nelson Velez • Environmental Specialist - Adv

Environmental Bureau | EMNRD - Oil Conservation Division

1000 Rio Brazos Road | Aztec, NM 87410

(505) 469-6146 | <u>nelson.velez@emnrd.nm.gov</u>

http://www.emnrd.state.nm.us/OCD/



From: Long, Thomas < tilong@eprod.com > Sent: Wednesday, August 2, 2023 1:17 PM

**To:** Velez, Nelson, EMNRD < <u>Nelson.Velez@emnrd.nm.gov</u>>; 'aadeloye@blm.gov'

<aadeloye@blm.gov>

**Cc:** Stone, Brian < bmstone@eprod.com>; Kyle Summers < ksummers@ensolum.com>

**Subject:** FW: [EXTERNAL] Salazar #12 PC - UL G Section 22 T25N R6A; 36.388721, -107.451505;

NMOCD Incident # nAPP2320227959

Nelson/Emanuel,

This email is a notification and a variance request. Enterprise is requesting a variance for required 48 hour notification per 19.15.29.12D (1a) NMAC. Enterprise would like to collect soil samples for laboratory analysis today August 3, 2023 at :00 a.m. at the Salazar #12 PC excavation. Please acknowledge acceptance of this variance request. If you have any questions, please call or email.

Thomas J. Long
Senior Environmental Scientist
Enterprise Products Company
614 Reilly Ave.
Farmington, New Mexico 87401
505-599-2286 (office)
505-215-4727 (Cell)
tilong@eprod.com



From: Velez, Nelson, EMNRD < Nelson. Velez@emnrd.nm.gov>

**Sent:** Monday, July 24, 2023 8:13 AM **To:** Long, Thomas < tilong@eprod.com>

**Cc:** Stone, Brian < bmstone@eprod.com >; Kyle Summers < ksummers@ensolum.com >;

'aadeloye@blm.gov' <<u>aadeloye@blm.gov</u>>

**Subject:** Re: [EXTERNAL] Salazar #12 PC - UL G Section 22 T25N R6A; 36.388721, -107.451505;

NMOCD Incident # nAPP2320227959

#### [Use caution with links/attachments]

Tom,

Thank you for the notice. Your variance request specifically addressing 19.15.29.12D (1a) NMAC is approved.

If an OCD representative is not on-site on the date &/or time given, please sample per 19.15.29 NMAC or from an OCD pre-approved sampling plan. For whatever reason, if the sampling timeframe is altered, please notify the OCD as soon as possible so we may adjust our schedule(s). Failure to notify the OCD of this change may result in the closure sample(s) not being accepted.

Please keep a copy of this communication for inclusion within the appropriate report submittal.

The OCD requires a copy of all correspondence relative to remedial activities be included in all proposals and/or final closure reports. Correspondence required to be included in reports may include, but not limited to, notifications for liner inspections, sample events, spill/release/fire, and request for time extensions or variances.

Regards,

**Nelson Velez** • Environmental Specialist - Adv

Environmental Bureau | EMNRD - Oil Conservation Division

1000 Rio Brazos Road | Aztec, NM 87410

(505) 469-6146 | <u>nelson.velez@emnrd.nm.gov</u>

http://www.emnrd.state.nm.us/OCD/



From: Long, Thomas <tilong@eprod.com>
Sent: Monday, July 24, 2023 8:11 AM

**To:** Velez, Nelson, EMNRD < <u>Nelson.Velez@emnrd.nm.gov</u>>

**Cc:** Stone, Brian <a href="mailto:stone@eprod.com">bmstone@eprod.com</a>; Kyle Summers <a href="mailto:stone@eprod.com">stone@eprod.com</a>; Kyle Summers <a href="mailto

'aadeloye@blm.gov' <<u>aadeloye@blm.gov</u>>

Subject: [EXTERNAL] Salazar #12 PC - UL G Section 22 T25N R6A; 36.388721, -107.451505; NMOCD

Incident # nAPP2320227959

CAUTION: This email originated outside of our organization. Exercise caution prior to clicking on links or opening attachments.

Nelson/Emanuel,

This email is a notification and a variance request. Enterprise is requesting a variance for required 48 hour notification per 19.15.29.12D (1a) NMAC. Enterprise would like to collect soil samples for laboratory analysis today July 24, 2023 at 12:00 p.m. at the Salazar #12 PC excavation. We will also be sampling several stockpiles of soil to determine if they are suitable for backfill material. Please acknowledge acceptance of this variance request. If you have any questions, please call or email.

Thomas J. Long
Senior Environmental Scientist
Enterprise Products Company
614 Reilly Ave.
Farmington, New Mexico 87401
505-599-2286 (office)
505-215-4727 (Cell)
tilong@eprod.com



This message (including any attachments) is confidential and intended for a specific individual and purpose. If you are not the intended recipient, please notify the sender immediately and delete this message.



# **APPENDIX F**

Table 1 – Soil Analytical Summary

# **ENSOLUM**

													O L O M
							TABLE 1 r #12 PC (07/2 IALYTICAL SU						
Sample I.D.	Date	Sample Type  C- Composite	Sample Depth (feet)	Benzene (mg/kg)	Toluene (mg/kg)	Ethylbenzene (mg/kg)	Xylenes (mg/kg)	Total BTEX <sup>1</sup> (mg/kg)	TPH GRO (mg/kg)	TPH DRO (mg/kg)	TPH MRO (mg/kg)	Total Combined TPH (GRO/DRO/MRO) <sup>1</sup> (mg/kg)	Chloride (mg/kg)
		G - Grab	(1001)	(9,9)	(9,9)	(9,9)	(9,9)	(9,9)	(9,9)	(93)	(9/1.9/	(99)	(55)
	Depa onservation Div	neral & Natural F artment vision Closure C ier I)		10	NE	NE	NE	50	NE	NE	NE	100	600
	Composite Soil Samples Removed by Excavation and Transported to the Landfarm for Disposal/Remediation												
S-2	07.24.23	С	7	2.8	35	8.3	82	130	700	12,000	3,800	17,000	4,100
S-8	07.24.23	С	0 to 7	0.34	16	10	100	130	650	940	<470	1,600	350
S-12	07.24.23	С	0 to 7	0.38	5.7	2.4	27	35	250	5,700	1,400	7,400	1,500
		_			Comp	osite Soil Samp	les Collected f	rom Stockpiled	Soils				
SP-1	07.24.23	С	Stockpile	<0.024	<0.048	<0.048	<0.096	ND	<4.8	18	<49	18	<60
SP-2	07.24.23	С	Stockpile	<0.024	<0.048	<0.048	<0.095	ND	<4.8	<9.5	<48	ND	<59
SP-3	07.24.23	С	Stockpile	<0.024	<0.049	<0.049	<0.098	ND	<4.9	11	<46	11	<60
	<u> </u>					Excavation	Composite So	il Samples					
S-1	07.24.23	С	7	<0.024	<0.048	<0.048	<0.096	ND	<4.8	<9.3	<46	ND	<60
S-3	07.24.23	С	7	<0.024	<0.048	<0.048	0.29	0.29	14	46	<47	60	280
S-4	07.24.23	С	7	<0.025	<0.049	<0.049	<0.099	ND	<4.9	10	<48	10	<60
S-5	07.24.23	С	0 to 7	<0.024	<0.048	<0.048	<0.096	ND	<4.8	<9.1	<46	ND	<60
S-6	07.24.23	С	0 to 7	<0.025	<0.049	<0.049	<0.098	ND	<4.9	<9.8	<49	ND	<60
S-7	07.24.23	С	0 to 7	<0.024	<0.048	<0.048	<0.096	ND	<4.8	<9.8	<49	ND	<60
S-9	07.24.23	С	0 to 7	<0.025	<0.049	<0.049	<0.099	ND	<4.9	<9.6	<48	ND	87
S-10	07.24.23	С	0 to 7	<0.024	<0.048	<0.048	<0.097	ND	<4.8	<9.4	<47	ND	<60
S-11	07.24.23	С	0 to 7	<0.024	<0.048	<0.048	<0.096	ND	<4.8	<9.3	<47	ND	<59
S-13	07.24.23	С	0 to 7	<0.024	<0.049	<0.049	<0.097	ND	<4.9	21	<46	21	87
S-14	07.24.23	С	0 to 7	<0.025	<0.049	<0.049	<0.099	ND	<4.9	10	<50	10	120
S-15	08.03.23	С	16	0.033	<0.048	<0.048	<0.096	0.033	<4.8	<9.6	<48	ND	69
S-16	08.03.23	С	14	<0.024	<0.049	<0.049	<0.097	ND	<4.9	<9.5	<47	ND	<60
S-17	08.03.23	С	14	<0.025	<0.049	<0.049	<0.099	ND	<4.9	<9.4	<47	ND	<60
S-18	08.03.23	С	16	<0.025	<0.050	<0.050	<0.10	ND	<5.0	<9.7	<48	ND	<61
S-19	08.03.23	С	14	<0.024	<0.047	<0.047	<0.094	ND	<4.7	<9.8	<49	ND	<60

### **ENSOLUM**

	TABLE 1 Salazar #12 PC (07/20/23) SOIL ANALYTICAL SUMMARY												
Sample I.D.	Date	Sample Type  C- Composite G - Grab	Sample Depth (feet)	Benzene (mg/kg)	Toluene (mg/kg)	Ethylbenzene (mg/kg)	Xylenes (mg/kg)	Total BTEX <sup>1</sup> (mg/kg)	TPH GRO (mg/kg)	TPH DRO (mg/kg)	TPH MRO (mg/kg)	Total Combined TPH (GRO/DRO/MRO) <sup>1</sup> (mg/kg)	Chloride (mg/kg)
New Mexico Energy, Mineral & Natural Resources Department Oil Conservation Division Closure Criteria (Tier I)				10	NE	NE	NE	50	NE	NE	NE	100	600
S-20	08.03.23	С	14	<0.024	<0.049	<0.049	<0.097	ND	<4.9	<9.3	<47	ND	<59
S-21	08.03.23	С	0 to 16	<0.025	<0.050	<0.050	<0.099	ND	<5.0	<9.5	<47	ND	100
S-22	08.03.23	С	0 to 16	<0.024	0.047	<0.047	<0.094	0.047	<4.7	<9.4	<47	ND	110
S-23	08.03.23	С	0 to 14	<0.025	<0.050	<0.050	<0.099	ND	<5.0	<9.1	<46	ND	130
S-24	08.03.23	С	0 to 14	<0.024	<0.048	<0.048	<0.097	ND	<4.8	<9.4	<47	ND	74
S-25	08.03.23	С	0 to 14	<0.023	<0.047	<0.047	<0.093	ND	<4.7	<9.4	<47	ND	<60
S-26	08.03.23	С	0 to 14	0.050	<0.048	<0.048	<0.097	0.050	<4.8	<9.9	<50	ND	<60
S-27	08.03.23	С	0 to 14	<0.025	<0.050	<0.050	<0.099	ND	<5.0	<9.8	<49	ND	74
S-28	08.03.23	С	0 to 14	<0.023	<0.046	<0.046	<0.092	ND	<4.6	<9.8	<49	ND	120
S-29	08.03.23	С	0 to 14	<0.023	<0.046	<0.046	<0.092	ND	<4.6	<9.9	<50	ND	140
S-30	08.03.23	С	0 to 16	<0.024	<0.048	<0.048	<0.095	ND	<4.8	<10	<50	ND	<60
S-31	08.03.23	С	0 to 16	<0.023	<0.047	<0.047	<0.094	ND	<4.7	<9.5	<48	ND	<60

Note: Concentrations in bold and yellow exceed the applicable NM EMNRD Closure Criteria

ND = Not Detected above the Practical Quantitation Limits (PQLs) or Reporting Limits (RLs)

NA = Not Analyzed

NE = Not established

mg/kg = milligrams per kilogram

BTEX = Benzene, Toluene, Ethylbenzene, and Xylenes

TPH = Total Petroleum Hydrocarbons

 $GRO = Gasoline \ Range \ Organics$ 

DRO = Diesel Range Organics

MRO = Motor Oil/Lube Oil Range Organics

<sup>1 =</sup> Total combined concentrations are rounded to two (2) significant figures to match the laboratory resolution of the individual constituents.



# **APPENDIX G**

Laboratory Data Sheets & Chain of Custody Documentation



Hall Environmental Analysis Laboratory 4901 Hawkins NE Albuquerque, NM 87109 TEL: 505-345-3975 FAX: 505-345-4107 Website: www.hallenvironmental.com

August 01, 2023

**Kyle Summers** 

**ENSOLUM** 

606 S. Rio Grande Suite A

Aztec, NM 87410

TEL: (903) 821-5603

FAX:

RE: Salazar 12 PC July 2023 OrderNo.: 2307B14

#### Dear Kyle Summers:

Hall Environmental Analysis Laboratory received 14 sample(s) on 7/25/2023 for the analyses presented in the following report.

These were analyzed according to EPA procedures or equivalent. To access our accredited tests please go to www.hallenvironmental.com or the state specific web sites. In order to properly interpret your results, it is imperative that you review this report in its entirety. See the sample checklist and/or the Chain of Custody for information regarding the sample receipt temperature and preservation. Data qualifiers or a narrative will be provided if the sample analysis or analytical quality control parameters require a flag. When necessary, data qualifiers are provided on both the sample analysis report and the QC summary report, both sections should be reviewed. All samples are reported, as received, unless otherwise indicated. Lab measurement of analytes considered field parameters that require analysis within 15 minutes of sampling such as pH and residual chlorine are qualified as being analyzed outside of the recommended holding time.

Please don't hesitate to contact HEAL for any additional information or clarifications.

ADHS Cert #AZ0682 -- NMED-DWB Cert #NM9425 -- NMED-Micro Cert #NM0901

Sincerely,

Andy Freeman

Laboratory Manager

andyl

4901 Hawkins NE

Albuquerque, NM 87109

Date Reported: 8/1/2023

# Hall Environmental Analysis Laboratory, Inc.

CLIENT: ENSOLUM Client Sample ID: S-1

 Project:
 Salazar 12 PC July 2023
 Collection Date: 7/24/2023 12:15:00 PM

 Lab ID:
 2307B14-001
 Matrix: SOIL
 Received Date: 7/25/2023 6:20:00 AM

Analyses	Result	RL	Qual Units	DF	Date Analyzed	Batch
EPA METHOD 300.0: ANIONS					Analyst	: RBC
Chloride	ND	60	mg/Kg	20	7/26/2023 3:28:58 PM	76477
EPA METHOD 8015M/D: DIESEL RANGE OR	GANICS				Analyst	:: PRD
Diesel Range Organics (DRO)	ND	9.3	mg/Kg	1	7/26/2023 2:35:22 AM	76444
Motor Oil Range Organics (MRO)	ND	46	mg/Kg	1	7/26/2023 2:35:22 AM	76444
Surr: DNOP	110	69-147	%Rec	1	7/26/2023 2:35:22 AM	76444
EPA METHOD 8015D: GASOLINE RANGE					Analyst	:: JJP
Gasoline Range Organics (GRO)	ND	4.8	mg/Kg	1	7/26/2023 2:16:44 PM	76436
Surr: BFB	104	15-244	%Rec	1	7/26/2023 2:16:44 PM	76436
EPA METHOD 8021B: VOLATILES					Analyst	:: JJP
Benzene	ND	0.024	mg/Kg	1	7/26/2023 2:16:44 PM	76436
Toluene	ND	0.048	mg/Kg	1	7/26/2023 2:16:44 PM	76436
Ethylbenzene	ND	0.048	mg/Kg	1	7/26/2023 2:16:44 PM	76436
Xylenes, Total	ND	0.096	mg/Kg	1	7/26/2023 2:16:44 PM	76436
Surr: 4-Bromofluorobenzene	122	39.1-146	%Rec	1	7/26/2023 2:16:44 PM	76436

Refer to the QC Summary report and sample login checklist for flagged QC data and preservation information.

Qualifiers:

- \* Value exceeds Maximum Contaminant Level.
- D Sample Diluted Due to Matrix
- H Holding times for preparation or analysis exceeded
- ND Not Detected at the Reporting Limit
- PQL Practical Quantitative Limit
- S % Recovery outside of standard limits. If undiluted results may be estimated.
- B Analyte detected in the associated Method Blank
- E Above Quantitation Range/Estimated Value
- J Analyte detected below quantitation limits
- P Sample pH Not In Range
- RL Reporting Limit

Page 1 of 18

Date Reported: 8/1/2023

# Hall Environmental Analysis Laboratory, Inc.

**CLIENT: ENSOLUM** Client Sample ID: S-2

**Project:** Salazar 12 PC July 2023 Collection Date: 7/24/2023 12:20:00 PM 2307B14-002 Lab ID: Matrix: SOIL Received Date: 7/25/2023 6:20:00 AM

Analyses	Result	RL	Qual	Units	DF	Date Analyzed	Batch
EPA METHOD 300.0: ANIONS						Analyst	: RBC
Chloride	4100	150		mg/Kg	50	7/27/2023 10:22:21 AM	76477
EPA METHOD 8015M/D: DIESEL RANGE OR	GANICS					Analyst	:: PRD
Diesel Range Organics (DRO)	12000	200		mg/Kg	20	7/26/2023 11:08:51 AM	76444
Motor Oil Range Organics (MRO)	3800	980		mg/Kg	20	7/26/2023 11:08:51 AM	76444
Surr: DNOP	0	69-147	S	%Rec	20	7/26/2023 11:08:51 AM	76444
EPA METHOD 8015D: GASOLINE RANGE						Analyst	:: JJP
Gasoline Range Organics (GRO)	700	24		mg/Kg	5	7/26/2023 1:29:20 PM	76436
Surr: BFB	564	15-244	S	%Rec	5	7/26/2023 1:29:20 PM	76436
EPA METHOD 8021B: VOLATILES						Analyst	:: JJP
Benzene	2.8	0.12		mg/Kg	5	7/26/2023 1:29:20 PM	76436
Toluene	35	0.48		mg/Kg	10	7/26/2023 10:12:38 PM	76436
Ethylbenzene	8.3	0.24		mg/Kg	5	7/26/2023 1:29:20 PM	76436
Xylenes, Total	82	0.96		mg/Kg	10	7/26/2023 10:12:38 PM	76436
Surr: 4-Bromofluorobenzene	168	39.1-146	S	%Rec	5	7/26/2023 1:29:20 PM	76436

Refer to the QC Summary report and sample login checklist for flagged QC data and preservation information.

Qualifiers:

- Value exceeds Maximum Contaminant Level.
- D Sample Diluted Due to Matrix
- H Holding times for preparation or analysis exceeded
- ND Not Detected at the Reporting Limit
- PQL Practical Quanitative Limit
- % Recovery outside of standard limits. If undiluted results may be estimated.
- Analyte detected in the associated Method Blank
- Е Above Quantitation Range/Estimated Value
- Analyte detected below quantitation limits Sample pH Not In Range
- RL Reporting Limit

Page 2 of 18

Date Reported: 8/1/2023

# Hall Environmental Analysis Laboratory, Inc.

CLIENT: ENSOLUM Client Sample ID: S-3

 Project:
 Salazar 12 PC July 2023
 Collection Date: 7/24/2023 12:25:00 PM

 Lab ID:
 2307B14-003
 Matrix: SOIL
 Received Date: 7/25/2023 6:20:00 AM

Analyses	Result	RL	Qual Units	DF	Date Analyzed	Batch
EPA METHOD 300.0: ANIONS					Analyst	: RBC
Chloride	280	60	mg/Kg	20	7/26/2023 3:53:47 PM	76477
EPA METHOD 8015M/D: DIESEL RANGE OR	GANICS				Analyst	:: PRD
Diesel Range Organics (DRO)	46	9.3	mg/Kg	1	7/26/2023 2:57:05 AM	76444
Motor Oil Range Organics (MRO)	ND	47	mg/Kg	1	7/26/2023 2:57:05 AM	76444
Surr: DNOP	108	69-147	%Rec	1	7/26/2023 2:57:05 AM	76444
EPA METHOD 8015D: GASOLINE RANGE					Analyst	:: JJP
Gasoline Range Organics (GRO)	14	4.8	mg/Kg	1	7/26/2023 2:40:32 PM	76436
Surr: BFB	202	15-244	%Rec	1	7/26/2023 2:40:32 PM	76436
EPA METHOD 8021B: VOLATILES					Analyst	:: JJP
Benzene	ND	0.024	mg/Kg	1	7/26/2023 2:40:32 PM	76436
Toluene	ND	0.048	mg/Kg	1	7/26/2023 2:40:32 PM	76436
Ethylbenzene	ND	0.048	mg/Kg	1	7/26/2023 2:40:32 PM	76436
Xylenes, Total	0.29	0.096	mg/Kg	1	7/26/2023 2:40:32 PM	76436
Surr: 4-Bromofluorobenzene	126	39.1-146	%Rec	1	7/26/2023 2:40:32 PM	76436

Refer to the QC Summary report and sample login checklist for flagged QC data and preservation information.

Qualifiers:

- \* Value exceeds Maximum Contaminant Level.
- D Sample Diluted Due to Matrix
- H Holding times for preparation or analysis exceeded
- ND Not Detected at the Reporting Limit
- PQL Practical Quanitative Limit
- S % Recovery outside of standard limits. If undiluted results may be estimated.
- B Analyte detected in the associated Method Blank
- E Above Quantitation Range/Estimated Value
- J Analyte detected below quantitation limits
- P Sample pH Not In Range
- RL Reporting Limit

Page 3 of 18

Date Reported: 8/1/2023

# Hall Environmental Analysis Laboratory, Inc.

**CLIENT: ENSOLUM** Client Sample ID: S-4

**Project:** Salazar 12 PC July 2023 Collection Date: 7/24/2023 12:30:00 PM 2307B14-004 Lab ID: Matrix: SOIL Received Date: 7/25/2023 6:20:00 AM

Analyses	Result	RL	Qual Units	DF	Date Analyzed	Batch
EPA METHOD 300.0: ANIONS					Analysi	: RBC
Chloride	ND	60	mg/Kg	20	7/26/2023 4:06:11 PM	76477
EPA METHOD 8015M/D: DIESEL RANGE OR	GANICS				Analyst	:: PRD
Diesel Range Organics (DRO)	10	9.7	mg/Kg	1	7/26/2023 3:07:55 AM	76444
Motor Oil Range Organics (MRO)	ND	48	mg/Kg	1	7/26/2023 3:07:55 AM	76444
Surr: DNOP	113	69-147	%Rec	1	7/26/2023 3:07:55 AM	76444
EPA METHOD 8015D: GASOLINE RANGE					Analyst	:: JJP
Gasoline Range Organics (GRO)	ND	4.9	mg/Kg	1	7/26/2023 3:04:22 PM	76436
Surr: BFB	105	15-244	%Rec	1	7/26/2023 3:04:22 PM	76436
EPA METHOD 8021B: VOLATILES					Analyst	:: JJP
Benzene	ND	0.025	mg/Kg	1	7/26/2023 3:04:22 PM	76436
Toluene	ND	0.049	mg/Kg	1	7/26/2023 3:04:22 PM	76436
Ethylbenzene	ND	0.049	mg/Kg	1	7/26/2023 3:04:22 PM	76436
Xylenes, Total	ND	0.099	mg/Kg	1	7/26/2023 3:04:22 PM	76436
Surr: 4-Bromofluorobenzene	119	39.1-146	%Rec	1	7/26/2023 3:04:22 PM	76436

Refer to the QC Summary report and sample login checklist for flagged QC data and preservation information.

Qualifiers:

- Value exceeds Maximum Contaminant Level.
- D Sample Diluted Due to Matrix
- H Holding times for preparation or analysis exceeded
- ND Not Detected at the Reporting Limit
- PQL Practical Quanitative Limit
- % Recovery outside of standard limits. If undiluted results may be estimated.
- Analyte detected in the associated Method Blank
- Е Above Quantitation Range/Estimated Value
- Analyte detected below quantitation limits
- Sample pH Not In Range
- RL Reporting Limit

Page 4 of 18

Date Reported: 8/1/2023

# Hall Environmental Analysis Laboratory, Inc.

**CLIENT: ENSOLUM** Client Sample ID: S-5

**Project:** Salazar 12 PC July 2023 Collection Date: 7/24/2023 12:35:00 PM 2307B14-005 Lab ID: Matrix: SOIL Received Date: 7/25/2023 6:20:00 AM

Analyses	Result	RL	Qual Units	DF	Date Analyzed	Batch
EPA METHOD 300.0: ANIONS					Analyst	: RBC
Chloride	ND	60	mg/Kg	20	7/26/2023 4:18:36 PM	76477
EPA METHOD 8015M/D: DIESEL RANGE OR	GANICS				Analyst	:: PRD
Diesel Range Organics (DRO)	ND	9.1	mg/Kg	1	7/26/2023 3:18:42 AM	76444
Motor Oil Range Organics (MRO)	ND	46	mg/Kg	1	7/26/2023 3:18:42 AM	76444
Surr: DNOP	113	69-147	%Rec	1	7/26/2023 3:18:42 AM	76444
EPA METHOD 8015D: GASOLINE RANGE					Analyst	:: JJP
Gasoline Range Organics (GRO)	ND	4.8	mg/Kg	1	7/26/2023 3:28:17 PM	76436
Surr: BFB	101	15-244	%Rec	1	7/26/2023 3:28:17 PM	76436
EPA METHOD 8021B: VOLATILES					Analyst	:: JJP
Benzene	ND	0.024	mg/Kg	1	7/26/2023 3:28:17 PM	76436
Toluene	ND	0.048	mg/Kg	1	7/26/2023 3:28:17 PM	76436
Ethylbenzene	ND	0.048	mg/Kg	1	7/26/2023 3:28:17 PM	76436
Xylenes, Total	ND	0.096	mg/Kg	1	7/26/2023 3:28:17 PM	76436
Surr: 4-Bromofluorobenzene	120	39.1-146	%Rec	1	7/26/2023 3:28:17 PM	76436

Refer to the QC Summary report and sample login checklist for flagged QC data and preservation information.

Qualifiers:

- Value exceeds Maximum Contaminant Level.
- D Sample Diluted Due to Matrix
- H Holding times for preparation or analysis exceeded
- ND Not Detected at the Reporting Limit
- PQL Practical Quanitative Limit
- % Recovery outside of standard limits. If undiluted results may be estimated.
- Analyte detected in the associated Method Blank
- Е Above Quantitation Range/Estimated Value
- Analyte detected below quantitation limits
- Sample pH Not In Range
- RL Reporting Limit

Page 5 of 18

Date Reported: 8/1/2023

# Hall Environmental Analysis Laboratory, Inc.

**CLIENT: ENSOLUM Client Sample ID:** S-6

Salazar 12 PC July 2023 **Project:** Collection Date: 7/24/2023 12:40:00 PM 2307B14-006 Lab ID: Matrix: SOIL Received Date: 7/25/2023 6:20:00 AM

Analyses	Result	RL	Qual Units	DF	Date Analyzed	Batch
EPA METHOD 300.0: ANIONS					Analys	: RBC
Chloride	ND	60	mg/Kg	20	7/26/2023 4:31:00 PM	76477
EPA METHOD 8015M/D: DIESEL RANGE ORG	SANICS				Analys	t: PRD
Diesel Range Organics (DRO)	ND	9.8	mg/Kg	1	7/26/2023 3:29:36 AM	76444
Motor Oil Range Organics (MRO)	ND	49	mg/Kg	1	7/26/2023 3:29:36 AM	76444
Surr: DNOP	117	69-147	%Rec	1	7/26/2023 3:29:36 AM	76444
EPA METHOD 8015D: GASOLINE RANGE					Analys	t: JJP
Gasoline Range Organics (GRO)	ND	4.9	mg/Kg	1	7/26/2023 3:52:10 PM	76436
Surr: BFB	104	15-244	%Rec	1	7/26/2023 3:52:10 PM	76436
<b>EPA METHOD 8021B: VOLATILES</b>					Analys	t: JJP
Benzene	ND	0.025	mg/Kg	1	7/26/2023 3:52:10 PM	76436
Toluene	ND	0.049	mg/Kg	1	7/26/2023 3:52:10 PM	76436
Ethylbenzene	ND	0.049	mg/Kg	1	7/26/2023 3:52:10 PM	76436
Xylenes, Total	ND	0.098	mg/Kg	1	7/26/2023 3:52:10 PM	76436
Surr: 4-Bromofluorobenzene	126	39.1-146	%Rec	1	7/26/2023 3:52:10 PM	76436

Refer to the QC Summary report and sample login checklist for flagged QC data and preservation information.

Qualifiers:

- Value exceeds Maximum Contaminant Level.
- D Sample Diluted Due to Matrix
- H Holding times for preparation or analysis exceeded
- ND Not Detected at the Reporting Limit
- PQL Practical Quanitative Limit
- % Recovery outside of standard limits. If undiluted results may be estimated.
- Analyte detected in the associated Method Blank
- Е Above Quantitation Range/Estimated Value
- Analyte detected below quantitation limits
- Sample pH Not In Range
- RL Reporting Limit

Page 6 of 18

Date Reported: 8/1/2023

# Hall Environmental Analysis Laboratory, Inc.

CLIENT: ENSOLUM Client Sample ID: S-7

 Project:
 Salazar 12 PC July 2023
 Collection Date: 7/24/2023 12:45:00 PM

 Lab ID:
 2307B14-007
 Matrix: SOIL
 Received Date: 7/25/2023 6:20:00 AM

Analyses	Result	RL	Qual Units	DF	Date Analyzed	Batch
EPA METHOD 300.0: ANIONS					Analysi	: RBC
Chloride	ND	60	mg/Kg	20	7/26/2023 4:43:25 PM	76477
EPA METHOD 8015M/D: DIESEL RANGE ORG	SANICS				Analyst	:: PRD
Diesel Range Organics (DRO)	ND	9.8	mg/Kg	1	7/26/2023 3:40:27 AM	76444
Motor Oil Range Organics (MRO)	ND	49	mg/Kg	1	7/26/2023 3:40:27 AM	76444
Surr: DNOP	116	69-147	%Rec	1	7/26/2023 3:40:27 AM	76444
EPA METHOD 8015D: GASOLINE RANGE					Analyst	:: JJP
Gasoline Range Organics (GRO)	ND	4.8	mg/Kg	1	7/26/2023 4:16:07 PM	76436
Surr: BFB	106	15-244	%Rec	1	7/26/2023 4:16:07 PM	76436
<b>EPA METHOD 8021B: VOLATILES</b>					Analyst	:: JJP
Benzene	ND	0.024	mg/Kg	1	7/26/2023 4:16:07 PM	76436
Toluene	ND	0.048	mg/Kg	1	7/26/2023 4:16:07 PM	76436
Ethylbenzene	ND	0.048	mg/Kg	1	7/26/2023 4:16:07 PM	76436
Xylenes, Total	ND	0.096	mg/Kg	1	7/26/2023 4:16:07 PM	76436
Surr: 4-Bromofluorobenzene	123	39.1-146	%Rec	1	7/26/2023 4:16:07 PM	76436

Refer to the QC Summary report and sample login checklist for flagged QC data and preservation information.

Qualifiers:

- \* Value exceeds Maximum Contaminant Level.
- D Sample Diluted Due to Matrix
- H Holding times for preparation or analysis exceeded
- ND Not Detected at the Reporting Limit
- PQL Practical Quanitative Limit
- S % Recovery outside of standard limits. If undiluted results may be estimated.
- B Analyte detected in the associated Method Blank
- E Above Quantitation Range/Estimated Value
- J Analyte detected below quantitation limits
- P Sample pH Not In Range
- RL Reporting Limit

Page 7 of 18

Date Reported: 8/1/2023

# Hall Environmental Analysis Laboratory, Inc.

CLIENT: ENSOLUM Client Sample ID: S-8

 Project:
 Salazar 12 PC July 2023
 Collection Date: 7/24/2023 12:50:00 PM

 Lab ID:
 2307B14-008
 Matrix: SOIL
 Received Date: 7/25/2023 6:20:00 AM

Analyses	Result	RL	Qual	Units	DF	Date Analyzed	Batch
EPA METHOD 300.0: ANIONS						Analys	: RBC
Chloride	350	60		mg/Kg	20	7/26/2023 5:20:39 PM	76477
EPA METHOD 8015M/D: DIESEL RANGE OR	GANICS					Analys	:: PRD
Diesel Range Organics (DRO)	940	93		mg/Kg	10	7/26/2023 11:48:55 AM	76444
Motor Oil Range Organics (MRO)	ND	470	D	mg/Kg	10	7/26/2023 11:48:55 AM	76444
Surr: DNOP	0	69-147	S	%Rec	10	7/26/2023 11:48:55 AM	76444
EPA METHOD 8015D: GASOLINE RANGE						Analys	:: JJP
Gasoline Range Organics (GRO)	650	48		mg/Kg	10	7/26/2023 1:05:39 PM	76436
Surr: BFB	423	15-244	S	%Rec	10	7/26/2023 1:05:39 PM	76436
EPA METHOD 8021B: VOLATILES						Analys	:: JJP
Benzene	0.34	0.24		mg/Kg	10	7/26/2023 1:05:39 PM	76436
Toluene	16	0.48		mg/Kg	10	7/26/2023 1:05:39 PM	76436
Ethylbenzene	10	0.48		mg/Kg	10	7/26/2023 1:05:39 PM	76436
Xylenes, Total	100	0.95		mg/Kg	10	7/26/2023 1:05:39 PM	76436
Surr: 4-Bromofluorobenzene	162	39.1-146	S	%Rec	10	7/26/2023 1:05:39 PM	76436

Refer to the QC Summary report and sample login checklist for flagged QC data and preservation information.

Qualifiers:

- \* Value exceeds Maximum Contaminant Level.
- D Sample Diluted Due to Matrix
- H Holding times for preparation or analysis exceeded
- ND Not Detected at the Reporting Limit
- PQL Practical Quanitative Limit
- S % Recovery outside of standard limits. If undiluted results may be estimated.
- B Analyte detected in the associated Method Blank
- E Above Quantitation Range/Estimated Value
- J Analyte detected below quantitation limits
- P Sample pH Not In Range
- RL Reporting Limit

Page 8 of 18

Date Reported: 8/1/2023

### Hall Environmental Analysis Laboratory, Inc.

CLIENT: ENSOLUM Client Sample ID: S-9

 Project:
 Salazar 12 PC July 2023
 Collection Date: 7/24/2023 12:55:00 PM

 Lab ID:
 2307B14-009
 Matrix: SOIL
 Received Date: 7/25/2023 6:20:00 AM

Result **RL Qual Units DF** Date Analyzed Batch Analyses **EPA METHOD 300.0: ANIONS** Analyst: RBC Chloride 87 60 mg/Kg 20 7/26/2023 5:33:04 PM 76477 **EPA METHOD 8015M/D: DIESEL RANGE ORGANICS** Analyst: PRD Diesel Range Organics (DRO) 9.6 mg/Kg 7/26/2023 4:02:09 AM 76444 Motor Oil Range Organics (MRO) ND 48 mg/Kg 1 7/26/2023 4:02:09 AM 76444 Surr: DNOP 113 69-147 %Rec 1 7/26/2023 4:02:09 AM 76444 **EPA METHOD 8015D: GASOLINE RANGE** Analyst: JJP ND Gasoline Range Organics (GRO) 7/26/2023 5:04:12 PM 76436 4.9 mg/Kg 1 Surr: BFB 102 %Rec 7/26/2023 5:04:12 PM 76436 15-244 **EPA METHOD 8021B: VOLATILES** Analyst: JJP ND 0.025 7/26/2023 5:04:12 PM Benzene mg/Kg 76436 Toluene ND 0.049 mg/Kg 1 7/26/2023 5:04:12 PM 76436 Ethylbenzene ND 0.049 mg/Kg 1 7/26/2023 5:04:12 PM 76436 Xylenes, Total ND 0.099 mg/Kg 7/26/2023 5:04:12 PM 76436 Surr: 4-Bromofluorobenzene 120 39.1-146 %Rec 7/26/2023 5:04:12 PM 76436

Refer to the QC Summary report and sample login checklist for flagged QC data and preservation information.

Qualifiers:

- Value exceeds Maximum Contaminant Level.
- D Sample Diluted Due to Matrix
- H Holding times for preparation or analysis exceeded
- ND Not Detected at the Reporting Limit
- PQL Practical Quanitative Limit
- S % Recovery outside of standard limits. If undiluted results may be estimated.
- B Analyte detected in the associated Method Blank
- E Above Quantitation Range/Estimated Value
- J Analyte detected below quantitation limits
- P Sample pH Not In Range
- RL Reporting Limit

Page 9 of 18

Date Reported: 8/1/2023

# Hall Environmental Analysis Laboratory, Inc.

CLIENT: ENSOLUM Client Sample ID: S-10

**Project:** Salazar 12 PC July 2023 **Collection Date:** 7/24/2023 1:00:00 PM

**Lab ID:** 2307B14-010 **Matrix:** SOIL **Received Date:** 7/25/2023 6:20:00 AM

Analyses	Result	RL	Qual Units	DF	Date Analyzed	Batch
EPA METHOD 300.0: ANIONS					Analysi	: RBC
Chloride	ND	60	mg/Kg	20	7/26/2023 5:45:29 PM	76477
EPA METHOD 8015M/D: DIESEL RANGE ORG	ANICS				Analyst	:: PRD
Diesel Range Organics (DRO)	ND	9.4	mg/Kg	1	7/26/2023 4:23:39 AM	76444
Motor Oil Range Organics (MRO)	ND	47	mg/Kg	1	7/26/2023 4:23:39 AM	76444
Surr: DNOP	146	69-147	%Rec	1	7/26/2023 4:23:39 AM	76444
EPA METHOD 8015D: GASOLINE RANGE					Analyst	:: JJP
Gasoline Range Organics (GRO)	ND	4.8	mg/Kg	1	7/26/2023 5:28:09 PM	76436
Surr: BFB	104	15-244	%Rec	1	7/26/2023 5:28:09 PM	76436
EPA METHOD 8021B: VOLATILES					Analyst	:: JJP
Benzene	ND	0.024	mg/Kg	1	7/26/2023 5:28:09 PM	76436
Toluene	ND	0.048	mg/Kg	1	7/26/2023 5:28:09 PM	76436
Ethylbenzene	ND	0.048	mg/Kg	1	7/26/2023 5:28:09 PM	76436
Xylenes, Total	ND	0.097	mg/Kg	1	7/26/2023 5:28:09 PM	76436
Surr: 4-Bromofluorobenzene	125	39.1-146	%Rec	1	7/26/2023 5:28:09 PM	76436

Refer to the QC Summary report and sample login checklist for flagged QC data and preservation information.

Qualifiers:

- \* Value exceeds Maximum Contaminant Level.
- D Sample Diluted Due to Matrix
- H Holding times for preparation or analysis exceeded
- ND Not Detected at the Reporting Limit
- PQL Practical Quantitative Limit
- S % Recovery outside of standard limits. If undiluted results may be estimated.
- B Analyte detected in the associated Method Blank
- E Above Quantitation Range/Estimated Value
- J Analyte detected below quantitation limits
- P Sample pH Not In Range
- RL Reporting Limit

Page 10 of 18

Date Reported: 8/1/2023

# Hall Environmental Analysis Laboratory, Inc.

**CLIENT: ENSOLUM** Client Sample ID: S-11

**Project:** Salazar 12 PC July 2023 Collection Date: 7/24/2023 1:05:00 PM 2307B14-011 Lab ID: Matrix: SOIL Received Date: 7/25/2023 6:20:00 AM

Analyses	Result	RL	Qual Units	DF	Date Analyzed	Batch
EPA METHOD 300.0: ANIONS					Analys	t: RBC
Chloride	ND	59	mg/Kg	20	7/26/2023 5:57:54 PM	76477
EPA METHOD 8015M/D: DIESEL RANGE OR	GANICS				Analys	t: <b>PRD</b>
Diesel Range Organics (DRO)	ND	9.3	mg/Kg	1	7/26/2023 4:34:26 AM	76444
Motor Oil Range Organics (MRO)	ND	47	mg/Kg	1	7/26/2023 4:34:26 AM	76444
Surr: DNOP	117	69-147	%Rec	1	7/26/2023 4:34:26 AM	76444
EPA METHOD 8015D: GASOLINE RANGE					Analys	t: <b>JJP</b>
Gasoline Range Organics (GRO)	ND	4.8	mg/Kg	1	7/26/2023 5:52:07 PM	76436
Surr: BFB	104	15-244	%Rec	1	7/26/2023 5:52:07 PM	76436
EPA METHOD 8021B: VOLATILES					Analys	t: <b>JJP</b>
Benzene	ND	0.024	mg/Kg	1	7/26/2023 5:52:07 PM	76436
Toluene	ND	0.048	mg/Kg	1	7/26/2023 5:52:07 PM	76436
Ethylbenzene	ND	0.048	mg/Kg	1	7/26/2023 5:52:07 PM	76436
Xylenes, Total	ND	0.096	mg/Kg	1	7/26/2023 5:52:07 PM	76436
Surr: 4-Bromofluorobenzene	125	39.1-146	%Rec	1	7/26/2023 5:52:07 PM	76436

Refer to the QC Summary report and sample login checklist for flagged QC data and preservation information.

Qualifiers:

- Value exceeds Maximum Contaminant Level.
- D Sample Diluted Due to Matrix
- H Holding times for preparation or analysis exceeded
- ND Not Detected at the Reporting Limit
- PQL Practical Quanitative Limit
- % Recovery outside of standard limits. If undiluted results may be estimated.
- Analyte detected in the associated Method Blank
- Е Above Quantitation Range/Estimated Value
- Analyte detected below quantitation limits
- Sample pH Not In Range
- RL Reporting Limit

Page 11 of 18

Date Reported: 8/1/2023

## Hall Environmental Analysis Laboratory, Inc.

CLIENT: ENSOLUM Client Sample ID: S-12

 Project:
 Salazar 12 PC July 2023
 Collection Date: 7/24/2023 1:10:00 PM

 Lab ID:
 2307B14-012
 Matrix: SOIL
 Received Date: 7/25/2023 6:20:00 AM

Result **RL Qual Units DF** Date Analyzed Batch Analyses **EPA METHOD 300.0: ANIONS** Analyst: RBC Chloride 1500 60 mg/Kg 20 7/26/2023 6:35:08 PM 76484 **EPA METHOD 8015M/D: DIESEL RANGE ORGANICS** Analyst: PRD Diesel Range Organics (DRO) 5700 94 mg/Kg 10 7/26/2023 4:45:13 AM 76444 Motor Oil Range Organics (MRO) 1400 470 mg/Kg 10 7/26/2023 4:45:13 AM 76444 Surr: DNOP 0 69-147 S %Rec 7/26/2023 4:45:13 AM 76444 **EPA METHOD 8015D: GASOLINE RANGE** Analyst: JJP Gasoline Range Organics (GRO) 250 5 7/26/2023 1:52:59 PM 76436 25 mg/Kg Surr: BFB 293 15-244 S %Rec 7/26/2023 1:52:59 PM 76436 **EPA METHOD 8021B: VOLATILES** Analyst: JJP 0.38 7/26/2023 1:52:59 PM Benzene 0.12 mg/Kg 5 76436 Toluene 5.7 0.25 mg/Kg 7/26/2023 1:52:59 PM 76436 Ethylbenzene 2.4 0.25 mg/Kg 5 7/26/2023 1:52:59 PM 76436 Xylenes, Total 27 0.50 mg/Kg 5 7/26/2023 1:52:59 PM 76436 Surr: 4-Bromofluorobenzene 143 39.1-146 %Rec 7/26/2023 1:52:59 PM 76436

Refer to the QC Summary report and sample login checklist for flagged QC data and preservation information.

Qualifiers:

- Value exceeds Maximum Contaminant Level.
- D Sample Diluted Due to Matrix
- H Holding times for preparation or analysis exceeded
- ND Not Detected at the Reporting Limit
- PQL Practical Quanitative Limit
- S % Recovery outside of standard limits. If undiluted results may be estimated.
- B Analyte detected in the associated Method Blank
- E Above Quantitation Range/Estimated Value
- J Analyte detected below quantitation limits
- P Sample pH Not In Range
- RL Reporting Limit

Page 12 of 18

Date Reported: 8/1/2023

# Hall Environmental Analysis Laboratory, Inc.

**CLIENT: ENSOLUM** Client Sample ID: S-13

**Project:** Salazar 12 PC July 2023 **Collection Date:** 7/24/2023 1:15:00 PM 2307B14-013 Lab ID: Matrix: SOIL Received Date: 7/25/2023 6:20:00 AM

Analyses	Result	RL	Qual Units	DF	<b>Date Analyzed</b>	Batch
EPA METHOD 300.0: ANIONS					Analys	: RBC
Chloride	87	60	mg/Kg	20	7/26/2023 6:47:33 PM	76484
EPA METHOD 8015M/D: DIESEL RANGE ORG	ANICS				Analys	t: SB
Diesel Range Organics (DRO)	21	9.2	mg/Kg	1	7/28/2023 1:54:55 PM	76444
Motor Oil Range Organics (MRO)	ND	46	mg/Kg	1	7/28/2023 1:54:55 PM	76444
Surr: DNOP	103	69-147	%Rec	1	7/28/2023 1:54:55 PM	76444
EPA METHOD 8015D: GASOLINE RANGE					Analys	t: JJP
Gasoline Range Organics (GRO)	ND	4.9	mg/Kg	1	7/26/2023 6:16:01 PM	76436
Surr: BFB	107	15-244	%Rec	1	7/26/2023 6:16:01 PM	76436
EPA METHOD 8021B: VOLATILES					Analys	t: JJP
Benzene	ND	0.024	mg/Kg	1	7/26/2023 6:16:01 PM	76436
Toluene	ND	0.049	mg/Kg	1	7/26/2023 6:16:01 PM	76436
Ethylbenzene	ND	0.049	mg/Kg	1	7/26/2023 6:16:01 PM	76436
Xylenes, Total	ND	0.097	mg/Kg	1	7/26/2023 6:16:01 PM	76436
Surr: 4-Bromofluorobenzene	123	39.1-146	%Rec	1	7/26/2023 6:16:01 PM	76436

Refer to the QC Summary report and sample login checklist for flagged QC data and preservation information.

Qualifiers:

- Value exceeds Maximum Contaminant Level.
- D Sample Diluted Due to Matrix
- H Holding times for preparation or analysis exceeded
- ND Not Detected at the Reporting Limit
- PQL Practical Quanitative Limit
- % Recovery outside of standard limits. If undiluted results may be estimated.
- Analyte detected in the associated Method Blank
- Е Above Quantitation Range/Estimated Value
- Analyte detected below quantitation limits
- Sample pH Not In Range
- RL Reporting Limit

Page 13 of 18

Date Reported: 8/1/2023

### Hall Environmental Analysis Laboratory, Inc.

**CLIENT: ENSOLUM** Client Sample ID: S-14

**Project:** Salazar 12 PC July 2023 Collection Date: 7/24/2023 1:20:00 PM Lab ID: 2307B14-014 Matrix: SOIL Received Date: 7/25/2023 6:20:00 AM

Result **RL Qual Units DF** Date Analyzed Batch Analyses **EPA METHOD 300.0: ANIONS** Analyst: RBC Chloride 120 59 mg/Kg 20 7/26/2023 6:59:58 PM 76484 **EPA METHOD 8015M/D: DIESEL RANGE ORGANICS** Analyst: SB Diesel Range Organics (DRO) 10 9.9 mg/Kg 7/28/2023 2:18:50 PM 76444 Motor Oil Range Organics (MRO) ND mg/Kg 1 7/28/2023 2:18:50 PM 76444 50 Surr: DNOP 107 69-147 %Rec 1 7/28/2023 2:18:50 PM 76444 **EPA METHOD 8015D: GASOLINE RANGE** Analyst: JJP ND 7/26/2023 6:39:50 PM Gasoline Range Organics (GRO) 76436 4.9 mg/Kg 1 Surr: BFB 102 %Rec 7/26/2023 6:39:50 PM 76436 15-244 **EPA METHOD 8021B: VOLATILES** Analyst: JJP ND 0.025 7/26/2023 6:39:50 PM Benzene mg/Kg 76436 Toluene ND 0.049 mg/Kg 1 7/26/2023 6:39:50 PM 76436 Ethylbenzene ND 0.049 mg/Kg 1 7/26/2023 6:39:50 PM 76436 Xylenes, Total ND 0.099 mg/Kg 7/26/2023 6:39:50 PM 76436 Surr: 4-Bromofluorobenzene 123 39.1-146 %Rec 7/26/2023 6:39:50 PM 76436

Refer to the QC Summary report and sample login checklist for flagged QC data and preservation information.

Qualifiers:

- Value exceeds Maximum Contaminant Level.
- D Sample Diluted Due to Matrix
- Н Holding times for preparation or analysis exceeded
- ND Not Detected at the Reporting Limit
- Practical Quanitative Limit
- % Recovery outside of standard limits. If undiluted results may be estimated.
- Analyte detected in the associated Method Blank
- Е Above Quantitation Range/Estimated Value
- Analyte detected below quantitation limits
- Sample pH Not In Range
- Reporting Limit

Page 14 of 18

#### Hall Environmental Analysis Laboratory, Inc.

WO#: **2307B14** *01-Aug-23* 

**Client:** ENSOLUM

**Project:** Salazar 12 PC July 2023

Sample ID: MB-76477 SampType: MBLK TestCode: EPA Method 300.0: Anions

Client ID: PBS Batch ID: 76477 RunNo: 98503

Prep Date: 7/26/2023 Analysis Date: 7/26/2023 SeqNo: 3587770 Units: mq/Kq

Analyte Result PQL SPK value SPK Ref Val %REC LowLimit HighLimit %RPD RPDLimit Qual

Chloride ND 1.5

Sample ID: LCS-76477 SampType: LCS TestCode: EPA Method 300.0: Anions

Client ID: LCSS Batch ID: 76477 RunNo: 98503

Prep Date: 7/26/2023 Analysis Date: 7/26/2023 SeqNo: 3587771 Units: mg/Kg

Analyte Result PQL SPK value SPK Ref Val %REC LowLimit HighLimit %RPD RPDLimit Qual

Chloride 14 1.5 15.00 0 92.9 90 110

Sample ID: MB-76484 SampType: MBLK TestCode: EPA Method 300.0: Anions

Client ID: PBS Batch ID: 76484 RunNo: 98503

Prep Date: 7/26/2023 Analysis Date: 7/26/2023 SeqNo: 3587802 Units: mg/Kg

Analyte Result PQL SPK value SPK Ref Val %REC LowLimit HighLimit %RPD RPDLimit Qual

Chloride ND 1.5

Sample ID: LCS-76484 SampType: LCS TestCode: EPA Method 300.0: Anions

Client ID: LCSS Batch ID: 76484 RunNo: 98503

Prep Date: 7/26/2023 Analysis Date: 7/26/2023 SeqNo: 3587803 Units: mg/Kg

Analyte Result PQL SPK value SPK Ref Val %REC LowLimit HighLimit %RPD RPDLimit Qual

Chloride 14 1.5 15.00 0 94.3 90 110

#### Qualifiers:

- Value exceeds Maximum Contaminant Level
- D Sample Diluted Due to Matrix
- H Holding times for preparation or analysis exceeded
- ND Not Detected at the Reporting Limit
- PQL Practical Quanitative Limit
- S % Recovery outside of standard limits. If undiluted results may be estimated.
- B Analyte detected in the associated Method Blank
- E Above Quantitation Range/Estimated Value
- J Analyte detected below quantitation limits
- P Sample pH Not In Range
- RL Reporting Limit

Page 15 of 18

# Hall Environmental Analysis Laboratory, Inc.

WO#: **2307B14** *01-Aug-23* 

Client: ENSOLUM

**Project:** Salazar 12 PC July 2023

Sample ID: LCS-76444	SampType: LCS	SampType: LCS TestCode: EPA Method 8015M/D: Diesel Range Organics					
Client ID: LCSS	Batch ID: 76444	RunNo: 98469					
Prep Date: 7/25/2023	Analysis Date: 7/25/2023	SeqNo: <b>3586102</b>	Units: mg/Kg				
Analyte	Result PQL SPK value	SPK Ref Val %REC LowLimit	HighLimit %RPD RPDLimit Qual				
Diesel Range Organics (DRO)	41 10 50.00	0 82.6 61.9	130				
Surr: DNOP	3.5 5.000	69.9 69	147				
Sample ID: MB-76444	SampType: MBLK TestCode: EPA Method 8015M/D: Diesel Range Organics						
Client ID: PBS	Batch ID: 76444	RunNo: 98469					
Prep Date: 7/25/2023	Analysis Date: 7/25/2023	SeqNo: <b>3586106</b>	Units: mg/Kg				
Analyte	Result PQL SPK value	SPK Ref Val %REC LowLimit	HighLimit %RPD RPDLimit Qual				
Diesel Range Organics (DRO)	ND 10						
Motor Oil Range Organics (MRO)	ND 50						
Surr: DNOP	9.2 10.00	92.2 69	147				
Sample ID: LCS-76440	SampType: <b>LCS</b>	TestCode: EPA Method	8015M/D: Diesel Range Organics				
Client ID: LCSS	Batch ID: 76440	RunNo: 98496					
Prep Date: 7/25/2023	Analysis Date: 7/26/2023	SeqNo: <b>3587221</b>	Units: %Rec				
Analyte	Result PQL SPK value	SPK Ref Val %REC LowLimit	HighLimit %RPD RPDLimit Qual				
Surr: DNOP	5.1 5.000	103 69	147				

Sample ID: MB-76440	SampType: <b>MBLK</b>	TestCode: EPA Method 8015M/D: Diesel Range Organics
Client ID: PBS	Batch ID: <b>76440</b>	RunNo: 98496
Prep Date: 7/25/2023	Analysis Date: 7/26/2023	SeqNo: <b>3587224</b> Units: <b>%Rec</b>
Analyte	Result PQL SPK value	SPK Ref Val %REC LowLimit HighLimit %RPD RPDLimit Qual
Surr: DNOP	11 10.00	108 69 147

#### Qualifiers:

- Value exceeds Maximum Contaminant Level.
- D Sample Diluted Due to Matrix
- H Holding times for preparation or analysis exceeded
- ND Not Detected at the Reporting Limit
- PQL Practical Quanitative Limit
- B Analyte detected in the associated Method Blank
- E Above Quantitation Range/Estimated Value
- J Analyte detected below quantitation limits
- P Sample pH Not In Range
- RL Reporting Limit

Page 16 of 18

### Hall Environmental Analysis Laboratory, Inc.

2307B14 01-Aug-23

WO#:

**Client:** ENSOLUM

**Project:** Salazar 12 PC July 2023

Sample ID: Ics-76436	SampType: LCS			Tes	TestCode: EPA Method 8015D: Gasoline Range						
Client ID: LCSS	Batcl	n ID: <b>76</b> 4	136	RunNo: 98498							
Prep Date: 7/25/2023	Analysis [	Date: 7/2	26/2023	SeqNo: <b>3586238</b>			Units: mg/Kg				
Analyte	Result	PQL	SPK value	SPK Ref Val	%REC	LowLimit	HighLimit	%RPD	RPDLimit	Qual	
Gasoline Range Organics (GRO)	22	5.0	25.00	0	89.5	70	130				
Surr: BFB	1900		1000		194	15	244				
Sample ID: mb-76436	Samp	уре: МВ	BLK	TestCode: EPA Method 80°			8015D: Gaso	015D: Gasoline Range			

Client ID: PBS Batch ID: 76436 RunNo: 98498 Prep Date: 7/25/2023 Analysis Date: 7/26/2023 SeqNo: 3586262 Units: mg/Kg Analyte Result PQL SPK value SPK Ref Val %REC LowLimit HighLimit %RPD **RPDLimit** Qual Gasoline Range Organics (GRO) ND 5.0 Surr: BFB 950 1000 95 1 15 244

Sample ID: 2307B14-001AMS SampType: MS TestCode: EPA Method 8015D: Gasoline Range Client ID: Batch ID: 76436 RunNo: 98498 Prep Date: 7/25/2023 Analysis Date: 7/26/2023 SeqNo: 3587262 Units: mg/Kg SPK value %RPD SPK Ref Val %REC **RPDLimit** Analyte Result **PQL** LowLimit HighLimit Qual Gasoline Range Organics (GRO) 25 4.8 23.85 0 103 70 130 Surr: BFB 954.2 2000 214 15 244

Sample ID: 2307B14-001AMSD SampType: MSD TestCode: EPA Method 8015D: Gasoline Range Client ID: Batch ID: 76436 RunNo: 98498 S-1 Prep Date: 7/25/2023 Analysis Date: 7/26/2023 SeqNo: 3587263 Units: mg/Kg Result **PQL** SPK value SPK Ref Val %REC LowLimit HighLimit %RPD **RPDLimit** Qual Gasoline Range Organics (GRO) 22 4.8 23.85 91.5 70 130 11.8 20 Surr: BFB 1900 954.2 198 15 244 0 0

#### Qualifiers:

- Value exceeds Maximum Contaminant Level
- D Sample Diluted Due to Matrix
- H Holding times for preparation or analysis exceeded
- ND Not Detected at the Reporting Limit
- PQL Practical Quantitative Limit
- B Analyte detected in the associated Method Blank
- E Above Quantitation Range/Estimated Value
- J Analyte detected below quantitation limits
- P Sample pH Not In Range
- RL Reporting Limit

Page 17 of 18

# Hall Environmental Analysis Laboratory, Inc.

WO#: **2307B14** 

01-Aug-23

Client: ENSOLUM

**Project:** Salazar 12 PC July 2023

Sample ID: LCS-76436	SampType: LCS			Tes	TestCode: EPA Method 8021B: Volatiles					
Client ID: LCSS	Batch ID: 76436			F	RunNo: 98					
Prep Date: <b>7/25/2023</b>	Analysis [	Date: 7/2	26/2023	5	SeqNo: 3	586239	Units: mg/K	g		
Analyte	Result	PQL	SPK value	SPK Ref Val	%REC	LowLimit	HighLimit	%RPD	RPDLimit	Qual
Benzene	1.1	0.025	1.000	0	105	70	130			
Toluene	1.1	0.050	1.000	0	106	70	130			
Ethylbenzene	1.1	0.050	1.000	0	107	70	130			
Xylenes, Total	3.3	0.10	3.000	0	109	70	130			
Surr: 4-Bromofluorobenzene	1.2		1.000		117	39.1	146			

Sample ID: <b>mb-76436</b>	SampT	ype: <b>ME</b>	BLK	TestCode: EPA Method 8			8021B: Volati	les		
Client ID: PBS	Batch	1D: <b>76</b> 4	136	6 RunNo: <b>98498</b>						
Prep Date: 7/25/2023	Analysis D	ate: <b>7/</b> 2	26/2023	9	SeqNo: 3	86264	Units: mg/K	g		
Analyte	Result	PQL	SPK value	SPK Ref Val	%REC	LowLimit	HighLimit	%RPD	RPDLimit	Qual
Benzene	ND	0.025		_						
Toluene	ND	0.050								
Ethylbenzene	ND	0.050								
Xylenes, Total	ND	0.10								
Surr: 4-Bromofluorobenzene	1.2		1.000		117	39.1	146			

Sample ID: 2307B14-002AMS	Samp <sup>¬</sup>	SampType: MS TestCode: EPA Method 80					8021B: Volati	les		
Client ID: S-2	Batc	h ID: <b>76</b> 4	136	F	8498					
Prep Date: 7/25/2023	Analysis [	Date: <b>7/</b> 2	26/2023	5	SeqNo: 3	587333	Units: mg/K	g		
Analyte	Result	PQL	SPK value	SPK Ref Val	%REC	LowLimit	HighLimit	%RPD	RPDLimit	Qual
Benzene	4.1	0.12	0.9662	2.792	134	70	130			S
Toluene	35	0.24	0.9662	31.30	365	70	130			ES
Ethylbenzene	10	0.24	0.9662	8.320	201	70	130			S
Xylenes, Total	81	0.48	2.899	71.73	304	70	130			ES
Surr: 4-Bromofluorobenzene	8.2		4.831		170	39.1	146			S

Sample ID: 2307B14-002AMSD	SampT	ype: MS	SD.	Tes	TestCode: EPA Method 8021B: Volatiles					
Client ID: S-2	Batch	n ID: <b>76</b> 4	136	RunNo: 98498						
Prep Date: 7/25/2023	Analysis D	analysis Date: <b>7/26/2023</b> SeqNo:				587334	Units: mg/K			
Analyte	Result	PQL	SPK value	SPK Ref Val	%REC	LowLimit	HighLimit	%RPD	RPDLimit	Qual
Benzene	3.6	0.12	0.9606	2.792	86.3	70	130	12.0	20	
Toluene	33	0.24	0.9606	31.30	128	70	130	6.83	20	Е
Ethylbenzene	9.7	0.24	0.9606	8.320	141	70	130	5.93	20	S
Xylenes, Total	77	0.48	2.882	71.73	180	70	130	4.61	20	ES
Surr: 4-Bromofluorobenzene	8.1		4.803		169	39.1	146	0	0	S

#### Qualifiers:

- Value exceeds Maximum Contaminant Level.
- D Sample Diluted Due to Matrix
- H Holding times for preparation or analysis exceeded
- ND Not Detected at the Reporting Limit
- PQL Practical Quanitative Limit
- S % Recovery outside of standard limits. If undiluted results may be estimated.
- B Analyte detected in the associated Method Blank
- E Above Quantitation Range/Estimated Value
- J Analyte detected below quantitation limits
- P Sample pH Not In Range
- RL Reporting Limit

Page 18 of 18

Hall Environmental Analysis Laboratory 4901 Hawkins NE Albuquerque. NM 87109

TEL: 505-345-3975 FAX: 505-345-4107 Website: www.hallenvironmental.com

# Sample Log-In Check List

Client Name: EN	NSOLUM	Work Order Number	2307B14		RcptNo: 1
0					
	racy Casarrubias	7/25/2023 6:20:00 AM			
	racy Casarrubias	7/25/2023 7:08:06 AM			
Reviewed By: 7	N7/25/23				
Chain of Custoo	<u>dy</u>				
1. Is Chain of Custo	ody complete?		Yes 🗌	No 🗸	Not Present
2. How was the san	nple delivered?		Courier		
<u>Log In</u>					
3. Was an attempt r	made to cool the sample	es?	Yes 🔽	No 🗌	NA 🗌
4. Were all samples	received at a temperatu	ure of >0° C to 6.0°C	Yes 🔽	No 🗌	na 🗆
5. Sample(s) in prop	per container(s)?		Yes 🗹	No 🗌	
6. Sufficient sample	volume for indicated tes	st(s)?	Yes 🗹	No 🗌	
7. Are samples (exc	ept VOA and ONG) prop	perly preserved?	Yes 🗹	No 🗌	
8. Was preservative	added to bottles?		Yes 🗌	No 🗹	NA 🗆
9. Received at least	1 vial with headspace <	1/4" for AQ VOA?	Yes 🗌	No 🗌	NA 🗹
10. Were any sample	e containers received bro	oken?	Yes	No 🗹	# of preserved
11. Does paperwork			Yes 🗹	No 🗌	bottles checked for pH:
	ies on chain of custody) ectly identified on Chain	of Custody?	Yes 🗸	No 🗌	√ (<2 or >12 unless noted) Adjuşted?
	alyses were requested?		Yes 🗹	No 🗌	
14. Were all holding t	times able to be met?		Yes 🗹	No 🗌	Checked by CM 01135
Special Handling					
15. Was client notifie	ed of all discrepancies wi	ith this order?	Yes 🗌	No 🗌	NA 🗹
Person Not	tified:	Date:			
By Whom: Regarding:		Via: [	eMail [] I	Phone  Fax	☐ In Person
Client Instr		r is missing on COC- TMC 7	//25/23		
16. Additional remar					
17. Cooler Informa	tion				
	Temp °C Condition	Seal Intact Seal No S	Seal Date	Signed By	
1 1.	.8 Good	Yes Yogi			
Page 1 of 1					
- 1150 1 01 1					

_	
-	
7	
- 4	
-	
10	
74.	
-	
-10	
74.6	
7	
4	
0	
-	
- (1)	
C	
$\sim$	
6	
_	
-	
-	
-	
9	
9	
10	
9	
9	
. 10	
10	
): 10	
D: 10	
): 10	
D: 10	
D: 10	
CD: 10	
CD: 10	
D: 10	
CD: 10	
CD: 10	
CD: 10	
v OCD: 10	
v OCD: 10	
v OCD: 10	
by OCD: 10	
by OCD: 10	
d by OCD: 10	
d by OCD: 10	
ed by OCD: 10	
ved by OCD: 10	
ved by OCD: 10	
ved by OCD: 10	
ved by OCD: 10	
ved by OCD: 10	
eived by OCD: 10	
eived by OCD: 10	
ceived by OCD: 10	
ceived by OCD: 10	
eceived by OCD: 10	
eceived by OCD: 10	
ceived by OCD: 10	

Phge 63/0f 100

**ANALYSIS LABORATORY** HALL ENVIRONMENTAL pm-Tom Long (EPROD) NINSAPE- N66835 4901 Hawkins NE - Albuquerque, NM 87109 Paykel- AB21200 Fax 505-345-4107 www.hallenvironmental.com **Analysis Request** Total Coliform (Present/Absent) (AOV-ima2) 07S8 (AOV) 09S8 NO2, PO4, SO4 Br, NO31 Cl' E' Tel. 505-345-3975 RCRA 8 Metals PAHs by 8310 or SZY0SIMS EDB (Method 504.1) 8081 Pesticides/8082 PCB's Remarks: IED(GRO / DRO / MRO) >WIBE / IMB's (8021) BTEX / (၁ (၃) 20 Salazar #12PC (July 2023 Time HEAL No. 2007 2307814 3 124/27 email or Fax#: 25 umynes @ ensulum, com | Project Manager: 25 cmmms 3-0-x 2 Cooler Temp(Including CF): 1.8 - 8 -200 700 200 9 8 010 9 20 ecolilly Preservative Type Rush Project #: See nate 2001 COOL 000 COS COOL 200 3 000 (00) Cac Cod 200 Turn-Around Time: Project Name: □ Standard 11 462 Jar 11 YOZ Jar 11 Yourson 11 YOZ Jar 11 162 70 11 402 Jen 11 462 Jay Réceived by: 11 YOZ TOC # of Coolers: U1402 Tar 11 402 TON ころろん Type and # eceived by: Container Sampler: On Ice: □ Level 4 (Full Validation) Chain-of-Custody Record Mailing Address (OOLOS), RIV Corcude Suite Sample Name 5-6 01-5 25-25 5-5 4 8-5 5-11 2,0 5-3 5-9 5 □ Az Compliance Relinquished by: Relinquished by Artec, NW 87410 Client: Ensolwm, LLC □ Other Matrix 1335 □ NELAC
□ EDD (Type) 1220 72/12/12/12/10 245 1250 1310 QA/QC Package: 1200 1330 1235 1305 Time Accreditation: Time: □ Standard Phone #: H24/23 मोआय 14 W 123 7/24/23 22 22 HOND \*H24/13 7/21/23 7/24/22 7227 Date

If necessary, sambles submitted to Hall Environmentativate by be subcontracted to other accredited laboratories. This serves as notice of this possibility. Any sub-contracted data will be clearly notated on the analytical report.

-
1
~
5
-
1.7
5
4
0
- 1
00
11.3
C
-
0
< T
1
0
-
~
0
7
1
_
-
$\sim$
_
- 5
0
Property lies
2
0
-5
67
ರ
67
Se

Page 64 of 100 **ANALYSIS LABORATORY** HALL ENVIRONMENTAL pm-Tom Long (EPROD) Non AFE-NG6835 Pay Key - RBalaou 4901 Hawkins NE - Albuquerque, NM 87109 Fax 505-345-4107 www.hallenvironmental.com Analysis Request Total Coliform (Present/Absent) (AOV-ime2) 07S8 (AOV) 09S8 Cl' E' Bt' NO3, NO2, PO4, SO4 Tel. 505-345-3975 RCRA 8 Metals PAHs by 8310 or 8270SIMS EDB (Method 504.1) 8081 Pesticides/8082 PCB's Remarks: PH:8015D(GRO / DRO / MRO) X BTEX / MTBE / TMB's (8021) ပ္ပ 2:0 Salazar #12PC (July 2023 124/23 1451 HEAL NO. SOAL email or Fax#: KSummere ensolventen | Project Manager: KSummer Date 013 TO Deechilly Rush Project #: See nexes Preservative | Cooler Temp(Including CF): 2001 2001 Yes Turn-Around Time: Type Via: Project Name: □ Standard # of Coolers: U) 402 Ter 170 CX Type and # Sampler: Container Received by: Repaired by: On Ice: Mailing Address: 606 5 Rio Grande Suite A ☐ Level 4 (Full Validation) Chain-of-Custody Record Sample Name 2071 8-14 ☐ Az Compliance AZTECINM 87410 Client: Ensslam, LLC Relinquished by Relinquished by □ Other Matrix QA/QC Package: ☐ EDD (Type) 13.20 Accreditation: Time 7/24/23 B15 □ Standard Time: ≘ E □ NELAC Phone #: 7/24/22 3/24/23 2 2 Date

If necessary, samples submitted to Hall Environmental-may be subcontracted to other accredited laboratories. This serves as notice of this possibility. Any sub-contracted data will be clearly notated on the analytical report.



Hall Environmental Analysis Laboratory 4901 Hawkins NE Albuquerque, NM 87109 TEL: 505-345-3975 FAX: 505-345-4107 Website: www.hallenvironmental.com

July 31, 2023

Kyle Summers ENSOLUM 606 S. Rio Grande Suite A Aztec, NM 87410

TEL: (903) 821-5603

FAX:

RE: Salazar 12 PC July 2023 OrderNo.: 2307B15

#### Dear Kyle Summers:

Hall Environmental Analysis Laboratory received 3 sample(s) on 7/25/2023 for the analyses presented in the following report.

These were analyzed according to EPA procedures or equivalent. To access our accredited tests please go to www.hallenvironmental.com or the state specific web sites. In order to properly interpret your results, it is imperative that you review this report in its entirety. See the sample checklist and/or the Chain of Custody for information regarding the sample receipt temperature and preservation. Data qualifiers or a narrative will be provided if the sample analysis or analytical quality control parameters require a flag. When necessary, data qualifiers are provided on both the sample analysis report and the QC summary report, both sections should be reviewed. All samples are reported, as received, unless otherwise indicated. Lab measurement of analytes considered field parameters that require analysis within 15 minutes of sampling such as pH and residual chlorine are qualified as being analyzed outside of the recommended holding time.

Please don't hesitate to contact HEAL for any additional information or clarifications.

ADHS Cert #AZ0682 -- NMED-DWB Cert #NM9425 -- NMED-Micro Cert #NM0901

Sincerely,

Andy Freeman

Laboratory Manager

Indest

4901 Hawkins NE

Albuquerque, NM 87109

Date Reported: 7/31/2023

## Hall Environmental Analysis Laboratory, Inc.

CLIENT: ENSOLUM Client Sample ID: SP-1

 Project:
 Salazar 12 PC July 2023
 Collection Date: 7/24/2023 1:25:00 PM

 Lab ID:
 2307B15-001
 Matrix: SOIL
 Received Date: 7/25/2023 6:20:00 AM

Analyses	Result	RL	Qual Units	DF	Date Analyzed	Batch
EPA METHOD 300.0: ANIONS					Analyst	: RBC
Chloride	ND	60	mg/Kg	20	7/26/2023 7:12:22 PM	76484
EPA METHOD 8015M/D: DIESEL RANGE ORG	GANICS				Analyst	:: PRD
Diesel Range Organics (DRO)	18	9.8	mg/Kg	1	7/26/2023 5:39:06 AM	76444
Motor Oil Range Organics (MRO)	ND	49	mg/Kg	1	7/26/2023 5:39:06 AM	76444
Surr: DNOP	126	69-147	%Rec	1	7/26/2023 5:39:06 AM	76444
EPA METHOD 8015D: GASOLINE RANGE					Analyst	:: JJP
Gasoline Range Organics (GRO)	ND	4.8	mg/Kg	1	7/26/2023 7:03:37 PM	76436
Surr: BFB	104	15-244	%Rec	1	7/26/2023 7:03:37 PM	76436
EPA METHOD 8021B: VOLATILES					Analyst	:: JJP
Benzene	ND	0.024	mg/Kg	1	7/26/2023 7:03:37 PM	76436
Toluene	ND	0.048	mg/Kg	1	7/26/2023 7:03:37 PM	76436
Ethylbenzene	ND	0.048	mg/Kg	1	7/26/2023 7:03:37 PM	76436
Xylenes, Total	ND	0.096	mg/Kg	1	7/26/2023 7:03:37 PM	76436
Surr: 4-Bromofluorobenzene	122	39.1-146	%Rec	1	7/26/2023 7:03:37 PM	76436

Refer to the QC Summary report and sample login checklist for flagged QC data and preservation information.

Qualifiers:

Value exceeds Maximum Contaminant Level.

D Sample Diluted Due to Matrix

H Holding times for preparation or analysis exceeded

ND Not Detected at the Reporting Limit

QL Practical Quanitative Limit

S % Recovery outside of standard limits. If undiluted results may be estimated.

B Analyte detected in the associated Method Blank

E Above Quantitation Range/Estimated Value

J Analyte detected below quantitation limits

P Sample pH Not In Range

RL Reporting Limit

Page 1 of 7

Date Reported: 7/31/2023

## Hall Environmental Analysis Laboratory, Inc.

CLIENT: ENSOLUM Client Sample ID: SP-2

 Project:
 Salazar 12 PC July 2023
 Collection Date: 7/24/2023 1:30:00 PM

 Lab ID:
 2307B15-002
 Matrix: SOIL
 Received Date: 7/25/2023 6:20:00 AM

Analyses	Result	RL	Qual	Units	DF	Date Analyzed	Batch
EPA METHOD 300.0: ANIONS						Analyst	RBC
Chloride	ND	59		mg/Kg	20	7/26/2023 8:14:24 PM	76484
EPA METHOD 8015M/D: DIESEL RANGE ORG	ANICS					Analyst	:: PRD
Diesel Range Organics (DRO)	ND	9.5		mg/Kg	1	7/26/2023 5:49:56 AM	76444
Motor Oil Range Organics (MRO)	ND	48		mg/Kg	1	7/26/2023 5:49:56 AM	76444
Surr: DNOP	157	69-147	S	%Rec	1	7/26/2023 5:49:56 AM	76444
EPA METHOD 8015D: GASOLINE RANGE						Analyst	:: JJP
Gasoline Range Organics (GRO)	ND	4.8		mg/Kg	1	7/26/2023 7:27:24 PM	76436
Surr: BFB	98.7	15-244		%Rec	1	7/26/2023 7:27:24 PM	76436
EPA METHOD 8021B: VOLATILES						Analyst	:: JJP
Benzene	ND	0.024		mg/Kg	1	7/26/2023 7:27:24 PM	76436
Toluene	ND	0.048		mg/Kg	1	7/26/2023 7:27:24 PM	76436
Ethylbenzene	ND	0.048		mg/Kg	1	7/26/2023 7:27:24 PM	76436
Xylenes, Total	ND	0.095		mg/Kg	1	7/26/2023 7:27:24 PM	76436
Surr: 4-Bromofluorobenzene	120	39.1-146		%Rec	1	7/26/2023 7:27:24 PM	76436

Refer to the QC Summary report and sample login checklist for flagged QC data and preservation information.

Qualifiers:

Value exceeds Maximum Contaminant Level.

D Sample Diluted Due to Matrix

H Holding times for preparation or analysis exceeded

ND Not Detected at the Reporting Limit

PQL Practical Quanitative Limit

8 % Recovery outside of standard limits. If undiluted results may be estimated.

B Analyte detected in the associated Method Blank

E Above Quantitation Range/Estimated Value

J Analyte detected below quantitation limits

P Sample pH Not In Range

RL Reporting Limit

Page 2 of 7

2307B15-003

Lab ID:

Analytical Report
Lab Order 2307B15

Received Date: 7/25/2023 6:20:00 AM

Date Reported: 7/31/2023

### Hall Environmental Analysis Laboratory, Inc.

CLIENT: ENSOLUM Client Sample ID: SP-3

**Project:** Salazar 12 PC July 2023 **Collection Date:** 7/24/2023 1:35:00 PM

Matrix: SOIL

**Analyses** Result **RL Qual Units DF** Date Analyzed **Batch EPA METHOD 300.0: ANIONS** Analyst: RBC ND mg/Kg 7/26/2023 8:26:49 PM Chloride 60 76484 **EPA METHOD 8015M/D: DIESEL RANGE ORGANICS** Analyst: PRD Diesel Range Organics (DRO) 11 9.2 mg/Kg 7/26/2023 6:00:45 AM 76444 Motor Oil Range Organics (MRO) ND 46 mg/Kg 1 7/26/2023 6:00:45 AM 76444 Surr: DNOP 127 69-147 %Rec 7/26/2023 6:00:45 AM 76444 **EPA METHOD 8015D: GASOLINE RANGE** Analyst: JJP Gasoline Range Organics (GRO) ND 4.9 mg/Kg 7/26/2023 7:51:04 PM 76436 1 Surr: BFB 107 15-244 %Rec 1 7/26/2023 7:51:04 PM 76436 **EPA METHOD 8021B: VOLATILES** Analyst: JJP Benzene ND 0.024 mg/Kg 7/26/2023 7:51:04 PM 76436 Toluene ND 0.049 mg/Kg 1 7/26/2023 7:51:04 PM 76436 Ethylbenzene ND 0.049 7/26/2023 7:51:04 PM mg/Kg 1 76436 Xylenes, Total ND 0.098 mg/Kg 1 7/26/2023 7:51:04 PM 76436 Surr: 4-Bromofluorobenzene 120 39.1-146 %Rec 7/26/2023 7:51:04 PM 76436

Refer to the QC Summary report and sample login checklist for flagged QC data and preservation information.

Qualifiers:

Value exceeds Maximum Contaminant Level.

D Sample Diluted Due to Matrix

H Holding times for preparation or analysis exceeded

ND Not Detected at the Reporting Limit

QL Practical Quanitative Limit

S % Recovery outside of standard limits. If undiluted results may be estimated.

B Analyte detected in the associated Method Blank

E Above Quantitation Range/Estimated Value

J Analyte detected below quantitation limits

P Sample pH Not In Range

RL Reporting Limit

Page 3 of 7

### Hall Environmental Analysis Laboratory, Inc.

WO#: **2307B15** 

31-Jul-23

**Client:** ENSOLUM

**Project:** Salazar 12 PC July 2023

Sample ID: MB-76484 SampType: MBLK TestCode: EPA Method 300.0: Anions

Client ID: PBS Batch ID: 76484 RunNo: 98503

Prep Date: 7/26/2023 Analysis Date: 7/26/2023 SeqNo: 3587802 Units: mg/Kg

Analyte Result PQL SPK value SPK Ref Val %REC LowLimit HighLimit %RPD RPDLimit Qual

Chloride ND 1.5

Sample ID: LCS-76484 SampType: LCS TestCode: EPA Method 300.0: Anions

Client ID: LCSS Batch ID: 76484 RunNo: 98503

Prep Date: 7/26/2023 Analysis Date: 7/26/2023 SeqNo: 3587803 Units: mg/Kg

Analyte Result PQL SPK value SPK Ref Val %REC LowLimit HighLimit %RPD RPDLimit Qual

Chloride 14 1.5 15.00 0 94.3 90 110

#### Qualifiers:

- Value exceeds Maximum Contaminant Level.
- D Sample Diluted Due to Matrix
- H Holding times for preparation or analysis exceeded
- ND Not Detected at the Reporting Limit
- PQL Practical Quanitative Limit
- S % Recovery outside of standard limits. If undiluted results may be estimated.
- B Analyte detected in the associated Method Blank
- E Above Quantitation Range/Estimated Value
- J Analyte detected below quantitation limits
- P Sample pH Not In Range
- RL Reporting Limit

Page 4 of 7

### Hall Environmental Analysis Laboratory, Inc.

WO#: **2307B15 31-Jul-23** 

**Client:** ENSOLUM

**Project:** Salazar 12 PC July 2023

Sample ID: LCS-76444 SampType: LCS TestCode: EPA Method 8015M/D: Diesel Range Organics Client ID: LCSS Batch ID: 76444 RunNo: 98469 Prep Date: 7/25/2023 Analysis Date: 7/25/2023 SeqNo: 3586102 Units: mq/Kq Analyte **PQL** SPK value SPK Ref Val %REC LowLimit HighLimit %RPD **RPDLimit** Qual 10 41 50.00 n 82.6 61.9 130

 Diesel Range Organics (DRO)
 41
 10
 50.00
 0
 82.6
 61.9
 130

 Surr: DNOP
 3.5
 5.000
 69.9
 69
 147

Sample ID: MB-76444 SampType: MBLK TestCode: EPA Method 8015M/D: Diesel Range Organics

Client ID: PBS Batch ID: 76444 RunNo: 98469

Prep Date: **7/25/2023** Analysis Date: **7/25/2023** SeqNo: **3586106** Units: **mg/Kg** 

Analyte Result PQL SPK value SPK Ref Val %REC LowLimit HighLimit %RPD RPDLimit Qual
Diesel Range Organics (DRO) ND 10

Motor Oil Range Organics (MRO)

ND

50

Surr: DNOP 9.2 10.00 92.2 69 147

Sample ID: LCS-76440 SampType: LCS TestCode: EPA Method 8015M/D: Diesel Range Organics

Client ID: LCSS Batch ID: 76440 RunNo: 98496

Prep Date: 7/25/2023 Analysis Date: 7/26/2023 SeqNo: 3587221 Units: %Rec

SPK value SPK Ref Val %RPD Result **PQL** %REC **RPDLimit** Analyte LowLimit HighLimit Qual Surr: DNOP 5.1 5.000 103 69 147

Sample ID: MB-76440 SampType: MBLK TestCode: EPA Method 8015M/D: Diesel Range Organics

Client ID: PBS Batch ID: 76440 RunNo: 98496

Prep Date: 7/25/2023 Analysis Date: 7/26/2023 SeqNo: 3587224 Units: %Rec

%REC SPK value SPK Ref Val %RPD **RPDLimit** Analyte Result **PQL** LowLimit HighLimit Qual Surr: DNOP 11 10.00 108 69 147

#### Qualifiers:

- Value exceeds Maximum Contaminant Level.
- D Sample Diluted Due to Matrix
- H Holding times for preparation or analysis exceeded
- ND Not Detected at the Reporting Limit
- PQL Practical Quanitative Limit
- S % Recovery outside of standard limits. If undiluted results may be estimated.
- B Analyte detected in the associated Method Blank
- E Above Quantitation Range/Estimated Value
- J Analyte detected below quantitation limits
- P Sample pH Not In Range
- RL Reporting Limit

Page 5 of 7

# Hall Environmental Analysis Laboratory, Inc.

WO#: **2307B15** 

31-Jul-23

Client: ENSOLUM

**Project:** Salazar 12 PC July 2023

Sample ID: Ics-76436 SampType: LCS TestCode: EPA Method 8015D: Gasoline Range

Client ID: LCSS Batch ID: 76436 RunNo: 98498

Prep Date: 7/25/2023 Analysis Date: 7/26/2023 SeqNo: 3586238 Units: mg/Kg

%RPD Analyte Result **PQL** SPK value SPK Ref Val %REC LowLimit HighLimit **RPDLimit** Qual 25.00 0 70 Gasoline Range Organics (GRO) 22 5.0 89.5 130 Surr: BFB 1900 1000 194 15 244

Sample ID: mb-76436 SampType: MBLK TestCode: EPA Method 8015D: Gasoline Range

Client ID: PBS Batch ID: 76436 RunNo: 98498

Prep Date: 7/25/2023 Analysis Date: 7/26/2023 SeqNo: 3586262 Units: mg/Kg

Analyte Result PQL SPK value SPK Ref Val %REC LowLimit HighLimit %RPD RPDLimit Qual

Gasoline Range Organics (GRO) ND 5.0

Surr: BFB 950 1000 95.1 15 244

#### Qualifiers:

Value exceeds Maximum Contaminant Level.

D Sample Diluted Due to Matrix

H Holding times for preparation or analysis exceeded

ND Not Detected at the Reporting Limit

PQL Practical Quanitative Limit

S % Recovery outside of standard limits. If undiluted results may be estimated.

B Analyte detected in the associated Method Blank

E Above Quantitation Range/Estimated Value

J Analyte detected below quantitation limits

P Sample pH Not In Range

RL Reporting Limit

Page 6 of 7

# Hall Environmental Analysis Laboratory, Inc.

WO#: **2307B15 31-Jul-23** 

Client: ENSOLUM

**Project:** Salazar 12 PC July 2023

Sample ID: LCS-76436 Client ID: LCSS Prep Date: 7/25/2023	SampType: LCS  Batch ID: 76436  Analysis Date: 7/26/2023			F	stCode: <b>EF</b> RunNo: <b>98</b> SeqNo: <b>38</b>	3498	8021B: Volati Units: mg/K			
Analyte	Result	PQL	SPK value	SPK Ref Val	%REC	LowLimit	HighLimit	%RPD	RPDLimit	Qual
Benzene	1.1	0.025	1.000	0	105	70	130			
Toluene	1.1	0.050	1.000	0	106	70	130			
Ethylbenzene	1.1	0.050	1.000	0	107	70	130			
Xylenes, Total	3.3	0.10	3.000	0	109	70	130			
Surr: 4-Bromofluorobenzene	1.2		1.000		117	39.1	146			

Sample ID: mb-76436 SampType: MBLK				TestCode: EPA Method 8021B: Volatiles						
Client ID: PBS Batch ID: 76436			RunNo: 98498							
Prep Date: 7/25/2023	Analysis Date: 7/26/2023			SeqNo: <b>3586264</b>			Units: mg/K	g		
Analyte	Result	PQL	SPK value	SPK Ref Val	%REC	LowLimit	HighLimit	%RPD	RPDLimit	Qual
Benzene	ND	0.025								
Toluene	ND	0.050								
Ethylbenzene	ND	0.050								
Xylenes, Total	ND	0.10								
Surr: 4-Bromofluorobenzene	1.2		1.000		117	39.1	146			

#### Qualifiers:

- Value exceeds Maximum Contaminant Level.
- D Sample Diluted Due to Matrix
- H Holding times for preparation or analysis exceeded
- ND Not Detected at the Reporting Limit
- PQL Practical Quanitative Limit
- S % Recovery outside of standard limits. If undiluted results may be estimated.
- B Analyte detected in the associated Method Blank
- E Above Quantitation Range/Estimated Value
- J Analyte detected below quantitation limits
- P Sample pH Not In Range
- RL Reporting Limit

Page 7 of 7

Hall Environmental Analysis Laboratory 4901 Hawkins NE Albuquerque. NM 87109

TEL: 505-345-3975 FAX: 505-345-4107 Website: www.hallenvironmental.com

## Sample Log-In Check List

1. Is Chain of Custody complete? 2. How was the sample delivered? 2. How was the sample delivered? 3. Was an attempt made to cool the samples? 4. Were all samples received at a temperature of >0° C to 6.0°C  4. Were all samples received at a temperature of >0° C to 6.0°C  5. Sample(s) in proper container(s)? 6. Sufficient sample volume for indicated test(s)? 7. Are samples (except VOA and ONG) properly preserved? 8. Was preservative added to bottles? 9. Received at least 1 vial with headspace <1/4" for AQ VOA? 10. Were any sample containers received broken? 11. Does paperwork match bottle labels? (Note discrepancies on chain of custody) 12. Are matrices correctly identified on Chain of Custody? 13. Is it clear what analyses were requested? 14. Were all holding times able to be met? (If no, notify customer for authorization.)  Special Handling (if applicable)  15. Was client notified of all discrepancies with this order?  Yes No	Completed By: Tracy Casarrubias		1			
Chain of Custody  1. Is Chain of Custody complete? 2. How was the sample delivered?  Courier  Log In 3. Was an attempt made to cool the samples? 4. Were all samples received at a temperature of >0° C to 6.0°C  Sample(s) in proper container(s)? 7. Are samples (except VOA and ONG) properly preserved? 8. Was preservative added to bottles? 9. Received at least 1 vial with headspace <1/4" for AQ VOA? 10. Were any sample containers received broken? 11. Does paperwork match bottle labels? (Note discrepancies on chain of custody) 12. Are matrices correctly identified on Chain of Custody? 13. Is it clear what analyses were requested? 14. Were all holding times able to be met? (If no, notify customer for authorization.)  Special Handling (if applicable) 15. Was client notified of all discrepancies with this order?  Person Notified:  By Whom:  Regarding: Client Instructions: Phone number is missing on COC-TMC 7/25/23	•	7/05/0000 7.04 47.43				
Chain of Custody  1. Is Chain of Custody complete?  2. How was the sample delivered?  Courier  Log In  3. Was an attempt made to cool the samples?  4. Were all samples received at a temperature of >0" C to 6.0"C  4. Were all samples received at a temperature of >0" C to 6.0"C  5. Sample(s) in proper container(s)?  6. Sufficient sample volume for indicated test(s)?  7. Are samples (except VOA and ONG) properly preserved?  8. Was preservative added to bottles?  9. Received at least 1 vial with headspace <1/4" for AQ VOA?  10. Were any sample containers received broken?  11. Does paperwork match bottle labels?  (Note discrepancies on chain of custody)  12. Are matrices correctly identified on Chain of Custody?  13. Is it clear what analyses were requested?  14. Were all hotting times able to be met?  (If no, notify customer for authorization.)  Special Handling (if applicable)  15. Was client notified of all discrepancies with this order?  Ves	Reviewed By: 7n 7/25/23	7/25/2023 7:21:47 AN	1			
1. Is Chain of Custody complete? 2. How was the sample delivered? 2. How was the sample delivered? 3. Was an attempt made to cool the samples? 4. Were all samples received at a temperature of >0° C to 6.0°C  4. Were all samples received at a temperature of >0° C to 6.0°C  5. Sample(s) in proper container(s)?  6. Sufficient sample volume for indicated test(s)?  7. Are samples (except VOA and ONG) properly preserved?  8. Was preservative added to bottles?  9. Received at least 1 vial with headspace <1/4" for AQ VOA?  10. Were any sample containers received broken?  11. Does paperwork match bottle labels?  (Note discrepancies on chain of custody)  12. Are matrices correctly identified on Chain of Custody?  13. Is it clear what analyses were requested?  14. Were all holding times able to be met?  (If no, notify customer for authorization.)  5. Person Notified:  By Whom:  Person Notified:  Date:  By Whom:  Via:    eMail   Phone   Fax   In Person   Regarding:   Cilent Instructions:   Phone number is missing on COC-TMC 7/25/23						
2. How was the sample delivered?  Log In 3. Was an attempt made to cool the samples?  4. Were all samples received at a temperature of >0°C to 6.0°C  4. Were all samples received at a temperature of >0°C to 6.0°C  5. Sample(s) in proper container(s)?  6. Sufficient sample volume for indicated test(s)?  7. Are samples (except VOA and ONG) properly preserved?  8. Was preservative added to bottles?  9. Received at least 1 vial with headspace <1/4" for AQ VOA?  10. Were any sample containers received broken?  11. Does paperwork match bottle labels?  (Note discrepancies on chain of custody)  12. Are matrices correctly identified on Chain of Custody?  13. Is it clear what analyses were requested?  14. Were all holding times able to be met?  (If no, notify customer for authorization.)  Special Handling (if applicable)  15. Was client notified of all discrepancies with this order?  Yes   No   NA   NA   NA   NA   NA   NA   NA	Chain of Custody			_		
3. Was an attempt made to cool the samples?  Yes V No No NA   4. Were all samples received at a temperature of >0° C to 6.0°C Yes No No NA   5. Sample(s) in proper container(s)?  Yes No No NA   6. Sufficient sample volume for indicated test(s)?  7. Are samples (except VOA and ONG) properly preserved?  8. Was preservative added to bottles?  9. Received at least 1 vial with headspace <1/4" for AQ VOA?  10. Were any sample containers received broken?  11. Does paperwork match bottle labels?  (Note discrepancies on chain of custody)  12. Are matrices correctly identified on Chain of Custody?  13. Is it clear what analyses were requested?  14. Were all holding times able to be met?  (If no, notify customer for authorization.)  Special Handling (if applicable)  15. Was client notified of all discrepancies with this order?  Yes No	1. Is Chain of Custody complete?		Yes 🗌	No 🗹	Not Present 🗔	
3. Was an attempt made to cool the samples?  4. Were all samples received at a temperature of >0° C to 6.0°C  Yes	2. How was the sample delivered?		Courier			
4. Were all samples received at a temperature of >0" C to 6.0"C  Yes  No  No  NA					_	
5. Sample(s) in proper container(s)?  Yes No    A sufficient sample volume for indicated test(s)?  Are samples (except VOA and ONG) properly preserved?  No    No	3. Was an attempt made to cool the samples?		Yes 🗹	No 📙	NA L	
6. Sufficient sample volume for indicated test(s)? 7. Are samples (except VOA and ONG) properly preserved? 8. Was preservative added to bottles? 9. Received at least 1 vial with headspace <1/4" for AQ VOA? 10. Were any sample containers received broken? 11. Does paperwork match bottle labels? (Note discrepancies on chain of custody) 12. Are matrices correctly identified on Chain of Custody? 13. Is it clear what analyses were requested? 14. Were all holding times able to be met? (If no, notify customer for authorization.)  Special Handling (if applicable) 15. Was client notified of all discrepancies with this order?  Person Notified:  By Whom:  Regarding: Client Instructions: Phone number is missing on COC- TMC 7/25/23	4. Were all samples received at a temperature	of >0° C to 6.0°C	Yes 🗹	No 🗌	NA $\square$	
7. Are samples (except VOA and ONG) properly preserved?  8. Was preservative added to bottles?  9. Received at least 1 vial with headspace <1/4" for AQ VOA?  10. Were any sample containers received broken?  11. Does paperwork match bottle labels? (Note discrepancies on chain of custody)  12. Are matrices correctly identified on Chain of Custody?  13. Is it clear what analyses were requested?  14. Were all holding times able to be met? (If no, notify customer for authorization.)  Sepecial Handling (if applicable)  15. Was client notified of all discrepancies with this order?  Person Notified:  By Whom:  Regarding: Client Instructions:  Phone number is missing on COC-TMC 7/25/23	5. Sample(s) in proper container(s)?		Yes 🗹	No 🗌		
8. Was preservative added to bottles?  Yes No No NA   9. Received at least 1 vial with headspace <1/4" for AQ VOA? Yes No No NA   10. Were any sample containers received broken?  Yes No Mo Was preserved bottles checked for pH:  (Note discrepancies on chain of custody)  12. Are matrices correctly identified on Chain of Custody? Yes No Adjusted?  13. Is it clear what analyses were requested? Yes No Checked by:  (If no, notify customer for authorization.)  Special Handling (if applicable)  15. Was client notified of all discrepancies with this order? Yes No	6. Sufficient sample volume for indicated test(s)	?	Yes 🗹	No 🗌		
9. Received at least 1 vial with headspace <1/4" for AQ VOA? Yes	7. Are samples (except VOA and ONG) properly	y preserved?	Yes 🗹	No 🗌		
10. Were any sample containers received broken?  Yes No  # of preserved bottles checked for pH:  (Note discrepancies on chain of custody)  12. Are matrices correctly identified on Chain of Custody?  13. Is it clear what analyses were requested?  14. Were all holding times able to be met? (If no, notify customer for authorization.)  Special Handling (if applicable)  15. Was client notified of all discrepancies with this order?  Person Notified:  By Whom:  Regarding:  Client Instructions:  Phone number is missing on COC- TMC 7/25/23	8. Was preservative added to bottles?		Yes $\square$	No 🗹	NA 🗀	
# of preserved bottles checked for pH:  (Note discrepancies on chain of custody)  12. Are matrices correctly identified on Chain of Custody?  13. Is it clear what analyses were requested?  14. Were all holding times able to be met? (If no, notify customer for authorization.)  Special Handling (if applicable)  15. Was client notified of all discrepancies with this order?  Person Notified:  By Whom:  Regarding: Client Instructions:  Phone number is missing on COC- TMC 7/25/23	9. Received at least 1 vial with headspace <1/4	for AQ VOA?	Yes 🗌	No 🗌	NA 🗹	
11. Does paperwork match bottle labels? (Note discrepancies on chain of custody)  12. Are matrices correctly identified on Chain of Custody?  13. Is it clear what analyses were requested?  14. Were all holding times able to be met? (If no, notify customer for authorization.)  Special Handling (if applicable)  15. Was client notified of all discrepancies with this order?  Person Notified:  By Whom:  Via:eMailPhoneFaxIn Person  Regarding: Client Instructions:Phone number is missing on COC- TMC 7/25/23	10. Were any sample containers received broke	n?	Yes $\square$	No 🗹	# of preserved	
12. Are matrices correctly identified on Chain of Custody?  13. Is it clear what analyses were requested?  14. Were all holding times able to be met? (If no, notify customer for authorization.)  Special Handling (if applicable)  15. Was client notified of all discrepancies with this order?  Person Notified:  By Whom:  Regarding: Client Instructions:  Phone number is missing on COC- TMC 7/25/23			Yes 🗸	No 🗆	bottles checked for pH:	
14. Were all holding times able to be met? (If no, notify customer for authorization.)  Special Handling (if applicable)  15. Was client notified of all discrepancies with this order?  Person Notified:  By Whom:  Regarding:  Client Instructions: Phone number is missing on COC- TMC 7/25/23		Custody?	Yes 🗹	No 🗌	Adjusted?	1
(If no, notify customer for authorization.)  Special Handling (if applicable)  15. Was client notified of all discrepancies with this order?  Person Notified:  By Whom:  Via: eMail Phone Fax In Person  Regarding:  Client Instructions: Phone number is missing on COC- TMC 7/25/23	13. Is it clear what analyses were requested?			No 🗌	1 0000 07/20	2/7
15. Was client notified of all discrepancies with this order?  Person Notified:  By Whom:  Regarding:  Client Instructions:  Phone number is missing on COC- TMC 7/25/23	S .		Yes 🗹	No 🗌	Checked by: 5, (1) 0 1 (0)	)   #
Person Notified:  By Whom:  Via: eMail Phone Fax In Person  Regarding:  Client Instructions: Phone number is missing on COC- TMC 7/25/23	Special Handling (if applicable)					
By Whom: Via: _ eMail _ Phone _ Fax _ In Person  Regarding: Client Instructions: Phone number is missing on COC- TMC 7/25/23	15. Was client notified of all discrepancies with t	his order?	Yes 🗌	No 🗌	NA 🗹	
Regarding:  Client Instructions: Phone number is missing on COC- TMC 7/25/23	,	Date:				
Client Instructions: Phone number is missing on COC- TMC 7/25/23		Via:	eMail	Phone Fax	In Person	
		missing on COC- TMC	7/25/23			
IO. Additional remarks:	16. Additional remarks:	This sing on Goo Time	1723720			(
17. Cooler Information						
Cooler No Temp °C Condition Seal Intact Seal No Seal Date Signed By	Cooler No Temp °C Condition Se		Seal Date	Signed By		
1 1.8 Good Yes Yogi	1 1.8 Good Yes	s Yogi				



Hall Environmental Analysis Laboratory 4901 Hawkins NE Albuquerque, NM 87109 TEL: 505-345-3975 FAX: 505-345-4107 Website: www.hallenvironmental.com

August 14, 2023

Kyle Summers ENSOLUM 606 S. Rio Grande Suite A

Aztec, NM 87410 TEL: (903) 821-5603

FAX:

RE: Salazar 12pc July 2023 OrderNo.: 2308289

#### Dear Kyle Summers:

Hall Environmental Analysis Laboratory received 17 sample(s) on 8/4/2023 for the analyses presented in the following report.

These were analyzed according to EPA procedures or equivalent. To access our accredited tests please go to www.hallenvironmental.com or the state specific web sites. In order to properly interpret your results, it is imperative that you review this report in its entirety. See the sample checklist and/or the Chain of Custody for information regarding the sample receipt temperature and preservation. Data qualifiers or a narrative will be provided if the sample analysis or analytical quality control parameters require a flag. When necessary, data qualifiers are provided on both the sample analysis report and the QC summary report, both sections should be reviewed. All samples are reported, as received, unless otherwise indicated. Lab measurement of analytes considered field parameters that require analysis within 15 minutes of sampling such as pH and residual chlorine are qualified as being analyzed outside of the recommended holding time.

Please don't hesitate to contact HEAL for any additional information or clarifications.

ADHS Cert #AZ0682 -- NMED-DWB Cert #NM9425 -- NMED-Micro Cert #NM0901

Sincerely,

Andy Freeman

Laboratory Manager

andyl

4901 Hawkins NE

Albuquerque, NM 87109

Date Reported: 8/14/2023

### Hall Environmental Analysis Laboratory, Inc.

**CLIENT: ENSOLUM** Client Sample ID: S-15

**Project:** Salazar 12pc July 2023 **Collection Date:** 8/3/2023 9:30:00 AM

2308289-001 Lab ID: Matrix: SOIL Received Date: 8/4/2023 6:50:00 AM

Analyses	Result	RL (	Qual Units	DF	Date Analyzed	Batch
EPA METHOD 300.0: ANIONS					Analyst	RBC
Chloride	69	60	mg/Kg	20	8/8/2023 8:18:44 PM	76728
EPA METHOD 8015M/D: DIESEL RANGE ORG	ANICS				Analyst	mb
Diesel Range Organics (DRO)	ND	9.6	mg/Kg	1	8/8/2023 8:50:23 AM	76693
Motor Oil Range Organics (MRO)	ND	48	mg/Kg	1	8/8/2023 8:50:23 AM	76693
Surr: DNOP	101	69-147	%Rec	1	8/8/2023 8:50:23 AM	76693
EPA METHOD 8015D: GASOLINE RANGE					Analyst	: JJP
Gasoline Range Organics (GRO)	ND	4.8	mg/Kg	1	8/7/2023 11:09:39 AM	76684
Surr: BFB	99.4	15-244	%Rec	1	8/7/2023 11:09:39 AM	76684
EPA METHOD 8021B: VOLATILES					Analyst	: JJP
Benzene	0.033	0.024	mg/Kg	1	8/7/2023 11:09:39 AM	76684
Toluene	ND	0.048	mg/Kg	1	8/7/2023 11:09:39 AM	76684
Ethylbenzene	ND	0.048	mg/Kg	1	8/7/2023 11:09:39 AM	76684
Xylenes, Total	ND	0.096	mg/Kg	1	8/7/2023 11:09:39 AM	76684
Surr: 4-Bromofluorobenzene	115	39.1-146	%Rec	1	8/7/2023 11:09:39 AM	76684

Refer to the QC Summary report and sample login checklist for flagged QC data and preservation information.

Qualifiers:

- Value exceeds Maximum Contaminant Level.
- D Sample Diluted Due to Matrix
- Н Holding times for preparation or analysis exceeded
- ND Not Detected at the Reporting Limit
- PQL Practical Quanitative Limit
- % Recovery outside of standard limits. If undiluted results may be estimated.
- Analyte detected in the associated Method Blank
- Е Above Quantitation Range/Estimated Value
- Analyte detected below quantitation limits
- Sample pH Not In Range
- RL Reporting Limit

Page 1 of 21

Date Reported: 8/14/2023

### Hall Environmental Analysis Laboratory, Inc.

CLIENT: ENSOLUM Client Sample ID: S-16

**Project:** Salazar 12pc July 2023 Collection Date: 8/3/2023 9:35:00 AM

**Lab ID:** 2308289-002 **Matrix:** SOIL **Received Date:** 8/4/2023 6:50:00 AM

Analyses	Result	RL	Qual Units	DF	Date Analyzed	Batch
EPA METHOD 300.0: ANIONS					Analys	: RBC
Chloride	ND	60	mg/Kg	20	8/8/2023 8:31:08 PM	76728
EPA METHOD 8015M/D: DIESEL RANGE ORG	ANICS				Analys	:: mb
Diesel Range Organics (DRO)	ND	9.5	mg/Kg	1	8/8/2023 9:21:55 AM	76693
Motor Oil Range Organics (MRO)	ND	47	mg/Kg	1	8/8/2023 9:21:55 AM	76693
Surr: DNOP	108	69-147	%Rec	1	8/8/2023 9:21:55 AM	76693
EPA METHOD 8015D: GASOLINE RANGE					Analys	:: JJP
Gasoline Range Organics (GRO)	ND	4.9	mg/Kg	1	8/7/2023 11:33:06 AM	76684
Surr: BFB	95.6	15-244	%Rec	1	8/7/2023 11:33:06 AM	76684
EPA METHOD 8021B: VOLATILES					Analys	:: JJP
Benzene	ND	0.024	mg/Kg	1	8/7/2023 11:33:06 AM	76684
Toluene	ND	0.049	mg/Kg	1	8/7/2023 11:33:06 AM	76684
Ethylbenzene	ND	0.049	mg/Kg	1	8/7/2023 11:33:06 AM	76684
Xylenes, Total	ND	0.097	mg/Kg	1	8/7/2023 11:33:06 AM	76684
Surr: 4-Bromofluorobenzene	110	39.1-146	%Rec	1	8/7/2023 11:33:06 AM	76684

Refer to the QC Summary report and sample login checklist for flagged QC data and preservation information.

Qualifiers:

- \* Value exceeds Maximum Contaminant Level.
- D Sample Diluted Due to Matrix
- H Holding times for preparation or analysis exceeded
- ND Not Detected at the Reporting Limit
- PQL Practical Quantitative Limit
- S % Recovery outside of standard limits. If undiluted results may be estimated.
- B Analyte detected in the associated Method Blank
- E Above Quantitation Range/Estimated Value
- J Analyte detected below quantitation limits
- P Sample pH Not In Range
- RL Reporting Limit

Page 2 of 21

# Analytical Report Lab Order 2308289

Date Reported: 8/14/2023

### Hall Environmental Analysis Laboratory, Inc.

Client Sample ID: S-17

**Project:** Salazar 12pc July 2023 Collection Date: 8/3/2023 9:40:00 AM

**Lab ID:** 2308289-003 **Matrix:** SOIL **Received Date:** 8/4/2023 6:50:00 AM

Analyses	Result	RL	Qual Units	DF	Date Analyzed	Batch
EPA METHOD 300.0: ANIONS					Analys	: RBC
Chloride	ND	60	mg/Kg	20	8/8/2023 9:08:21 PM	76728
EPA METHOD 8015M/D: DIESEL RANGE ORG	ANICS				Analys	t: <b>mb</b>
Diesel Range Organics (DRO)	ND	9.4	mg/Kg	1	8/8/2023 9:32:29 AM	76693
Motor Oil Range Organics (MRO)	ND	47	mg/Kg	1	8/8/2023 9:32:29 AM	76693
Surr: DNOP	103	69-147	%Rec	1	8/8/2023 9:32:29 AM	76693
EPA METHOD 8015D: GASOLINE RANGE					Analys	t: JJP
Gasoline Range Organics (GRO)	ND	4.9	mg/Kg	1	8/8/2023 10:43:55 AM	76684
Surr: BFB	100	15-244	%Rec	1	8/8/2023 10:43:55 AM	76684
EPA METHOD 8021B: VOLATILES					Analys	t: JJP
Benzene	ND	0.025	mg/Kg	1	8/8/2023 10:43:55 AM	76684
Toluene	ND	0.049	mg/Kg	1	8/8/2023 10:43:55 AM	76684
Ethylbenzene	ND	0.049	mg/Kg	1	8/8/2023 10:43:55 AM	76684
Xylenes, Total	ND	0.099	mg/Kg	1	8/8/2023 10:43:55 AM	76684
Surr: 4-Bromofluorobenzene	113	39.1-146	%Rec	1	8/8/2023 10:43:55 AM	76684

Refer to the QC Summary report and sample login checklist for flagged QC data and preservation information.

Qualifiers:

- \* Value exceeds Maximum Contaminant Level.
- D Sample Diluted Due to Matrix
- H Holding times for preparation or analysis exceeded
- ND Not Detected at the Reporting Limit
- PQL Practical Quantitative Limit
- S % Recovery outside of standard limits. If undiluted results may be estimated.
- B Analyte detected in the associated Method Blank
- E Above Quantitation Range/Estimated Value
- J Analyte detected below quantitation limits
- P Sample pH Not In Range
- RL Reporting Limit

Page 3 of 21

### **Analytical Report**

Lab Order **2308289**Date Reported: **8/14/2023** 

### Hall Environmental Analysis Laboratory, Inc.

CLIENT: ENSOLUM Client Sample ID: S-18

**Project:** Salazar 12pc July 2023 Collection Date: 8/3/2023 9:45:00 AM

**Lab ID:** 2308289-004 **Matrix:** SOIL **Received Date:** 8/4/2023 6:50:00 AM

Analyses	Result	RL	Qual Units	DF	Date Analyzed	Batch
EPA METHOD 300.0: ANIONS					Analys	t: <b>RBC</b>
Chloride	ND	61	mg/Kg	20	8/8/2023 9:20:45 PM	76728
EPA METHOD 8015M/D: DIESEL RANGE ORG	ANICS				Analys	t: mb
Diesel Range Organics (DRO)	ND	9.7	mg/Kg	1	8/8/2023 9:43:04 AM	76693
Motor Oil Range Organics (MRO)	ND	48	mg/Kg	1	8/8/2023 9:43:04 AM	76693
Surr: DNOP	130	69-147	%Rec	1	8/8/2023 9:43:04 AM	76693
EPA METHOD 8015D: GASOLINE RANGE					Analys	t: <b>JJP</b>
Gasoline Range Organics (GRO)	ND	5.0	mg/Kg	1	8/7/2023 1:10:03 PM	76684
Surr: BFB	94.5	15-244	%Rec	1	8/7/2023 1:10:03 PM	76684
EPA METHOD 8021B: VOLATILES					Analys	t: <b>JJP</b>
Benzene	ND	0.025	mg/Kg	1	8/7/2023 1:10:03 PM	76684
Toluene	ND	0.050	mg/Kg	1	8/7/2023 1:10:03 PM	76684
Ethylbenzene	ND	0.050	mg/Kg	1	8/7/2023 1:10:03 PM	76684
Xylenes, Total	ND	0.10	mg/Kg	1	8/7/2023 1:10:03 PM	76684
Surr: 4-Bromofluorobenzene	111	39.1-146	%Rec	1	8/7/2023 1:10:03 PM	76684

Refer to the QC Summary report and sample login checklist for flagged QC data and preservation information.

Qualifiers:

- \* Value exceeds Maximum Contaminant Level.
- D Sample Diluted Due to Matrix
- H Holding times for preparation or analysis exceeded
- ND Not Detected at the Reporting Limit
- PQL Practical Quantitative Limit
- S % Recovery outside of standard limits. If undiluted results may be estimated.
- B Analyte detected in the associated Method Blank
- E Above Quantitation Range/Estimated Value
- J Analyte detected below quantitation limits
- P Sample pH Not In Range
- RL Reporting Limit

Page 4 of 21

Date Reported: 8/14/2023

#### Hall Environmental Analysis Laboratory, Inc.

CLIENT: ENSOLUM Client Sample ID: S-19

 Project:
 Salazar 12pc July 2023
 Collection Date: 8/3/2023 9:50:00 AM

 Lab ID:
 2308289-005
 Matrix: SOIL
 Received Date: 8/4/2023 6:50:00 AM

Result **RL Qual Units DF** Date Analyzed Batch Analyses Analyst: RBC **EPA METHOD 300.0: ANIONS** Chloride ND 60 mg/Kg 20 8/8/2023 9:33:09 PM 76728 **EPA METHOD 8015M/D: DIESEL RANGE ORGANICS** Analyst: **mb** Diesel Range Organics (DRO) 9.8 mg/Kg 8/8/2023 9:53:39 AM 76693 Motor Oil Range Organics (MRO) ND 49 mg/Kg 1 8/8/2023 9:53:39 AM 76693 Surr: DNOP 103 76693 69-147 %Rec 8/8/2023 9:53:39 AM **EPA METHOD 8015D: GASOLINE RANGE** Analyst: JJP ND Gasoline Range Organics (GRO) 8/7/2023 1:33:30 PM 76684 4.7 mg/Kg Surr: BFB 99.0 %Rec 8/7/2023 1:33:30 PM 76684 15-244 **EPA METHOD 8021B: VOLATILES** Analyst: JJP ND 0.024 8/7/2023 1:33:30 PM 76684 Benzene mg/Kg Toluene ND 0.047 mg/Kg 8/7/2023 1:33:30 PM 76684 Ethylbenzene ND 0.047 mg/Kg 1 8/7/2023 1:33:30 PM 76684 Xylenes, Total ND 0.094 mg/Kg 8/7/2023 1:33:30 PM 76684 Surr: 4-Bromofluorobenzene 76684 114 39.1-146 %Rec 8/7/2023 1:33:30 PM

Refer to the QC Summary report and sample login checklist for flagged QC data and preservation information.

Qualifiers:

- \* Value exceeds Maximum Contaminant Level.
- D Sample Diluted Due to Matrix
- H Holding times for preparation or analysis exceeded
- ND Not Detected at the Reporting Limit
- PQL Practical Quanitative Limit
- S % Recovery outside of standard limits. If undiluted results may be estimated.
- B Analyte detected in the associated Method Blank
- E Above Quantitation Range/Estimated Value
- J Analyte detected below quantitation limits
- P Sample pH Not In Range
- RL Reporting Limit

Page 5 of 21

Date Reported: 8/14/2023

### Hall Environmental Analysis Laboratory, Inc.

CLIENT: ENSOLUM Client Sample ID: S-20

**Project:** Salazar 12pc July 2023 Collection Date: 8/3/2023 9:55:00 AM

**Lab ID:** 2308289-006 **Matrix:** SOIL **Received Date:** 8/4/2023 6:50:00 AM

Analyses	Result	RL	Qual Units	DF	Date Analyzed	Batch
EPA METHOD 300.0: ANIONS					Analysi	: RBC
Chloride	ND	59	mg/Kg	20	8/8/2023 9:45:34 PM	76728
EPA METHOD 8015M/D: DIESEL RANGE ORG	GANICS				Analyst	:: mb
Diesel Range Organics (DRO)	ND	9.3	mg/Kg	1	8/8/2023 10:04:17 AM	76693
Motor Oil Range Organics (MRO)	ND	47	mg/Kg	1	8/8/2023 10:04:17 AM	76693
Surr: DNOP	98.3	69-147	%Rec	1	8/8/2023 10:04:17 AM	76693
EPA METHOD 8015D: GASOLINE RANGE					Analyst	:: JJP
Gasoline Range Organics (GRO)	ND	4.9	mg/Kg	1	8/7/2023 1:57:03 PM	76684
Surr: BFB	98.1	15-244	%Rec	1	8/7/2023 1:57:03 PM	76684
EPA METHOD 8021B: VOLATILES					Analyst	:: JJP
Benzene	ND	0.024	mg/Kg	1	8/7/2023 1:57:03 PM	76684
Toluene	ND	0.049	mg/Kg	1	8/7/2023 1:57:03 PM	76684
Ethylbenzene	ND	0.049	mg/Kg	1	8/7/2023 1:57:03 PM	76684
Xylenes, Total	ND	0.097	mg/Kg	1	8/7/2023 1:57:03 PM	76684
Surr: 4-Bromofluorobenzene	113	39.1-146	%Rec	1	8/7/2023 1:57:03 PM	76684

Refer to the QC Summary report and sample login checklist for flagged QC data and preservation information.

Qualifiers:

- \* Value exceeds Maximum Contaminant Level.
- D Sample Diluted Due to Matrix
- H Holding times for preparation or analysis exceeded
- ND Not Detected at the Reporting Limit
- PQL Practical Quanitative Limit
- S % Recovery outside of standard limits. If undiluted results may be estimated.
- B Analyte detected in the associated Method Blank
- E Above Quantitation Range/Estimated Value
- J Analyte detected below quantitation limits
- P Sample pH Not In Range
- RL Reporting Limit

Page 6 of 21

# Analytical Report Lab Order 2308289

Date Reported: 8/14/2023

### Hall Environmental Analysis Laboratory, Inc.

Client Sample ID: S-21

 Project:
 Salazar 12pc July 2023
 Collection Date: 8/3/2023 10:00:00 AM

 Lab ID:
 2308289-007
 Matrix: SOIL
 Received Date: 8/4/2023 6:50:00 AM

Analyses	Result	RL	Qual Units	DF	<b>Date Analyzed</b>	Batch
EPA METHOD 300.0: ANIONS					Analys	t: RBC
Chloride	100	60	mg/Kg	20	8/8/2023 9:57:58 PM	76728
EPA METHOD 8015M/D: DIESEL RANGE ORG	ANICS				Analys	t: <b>mb</b>
Diesel Range Organics (DRO)	ND	9.5	mg/Kg	1	8/8/2023 10:14:55 AM	76693
Motor Oil Range Organics (MRO)	ND	47	mg/Kg	1	8/8/2023 10:14:55 AM	76693
Surr: DNOP	99.0	69-147	%Rec	1	8/8/2023 10:14:55 AM	76693
EPA METHOD 8015D: GASOLINE RANGE					Analys	t: JJP
Gasoline Range Organics (GRO)	ND	5.0	mg/Kg	1	8/8/2023 11:07:21 AM	76684
Surr: BFB	96.8	15-244	%Rec	1	8/8/2023 11:07:21 AM	76684
EPA METHOD 8021B: VOLATILES					Analys	t: JJP
Benzene	ND	0.025	mg/Kg	1	8/8/2023 11:07:21 AM	76684
Toluene	ND	0.050	mg/Kg	1	8/8/2023 11:07:21 AM	76684
Ethylbenzene	ND	0.050	mg/Kg	1	8/8/2023 11:07:21 AM	76684
Xylenes, Total	ND	0.099	mg/Kg	1	8/8/2023 11:07:21 AM	76684
Surr: 4-Bromofluorobenzene	110	39.1-146	%Rec	1	8/8/2023 11:07:21 AM	76684

Refer to the QC Summary report and sample login checklist for flagged QC data and preservation information.

Qualifiers:

- \* Value exceeds Maximum Contaminant Level.
- D Sample Diluted Due to Matrix
- H Holding times for preparation or analysis exceeded
- ND Not Detected at the Reporting Limit
- PQL Practical Quanitative Limit
- S % Recovery outside of standard limits. If undiluted results may be estimated.
- B Analyte detected in the associated Method Blank
- E Above Quantitation Range/Estimated Value
- J Analyte detected below quantitation limits
- P Sample pH Not In Range
- RL Reporting Limit

Page 7 of 21

Date Reported: 8/14/2023

#### Hall Environmental Analysis Laboratory, Inc.

CLIENT: ENSOLUM Client Sample ID: S-22

 Project:
 Salazar 12pc July 2023
 Collection Date: 8/3/2023 10:05:00 AM

 Lab ID:
 2308289-008
 Matrix: SOIL
 Received Date: 8/4/2023 6:50:00 AM

Result **RL Qual Units DF** Date Analyzed Batch Analyses **EPA METHOD 300.0: ANIONS** Analyst: RBC Chloride 110 60 mg/Kg 20 8/8/2023 10:35:11 PM 76728 **EPA METHOD 8015M/D: DIESEL RANGE ORGANICS** Analyst: **mb** Diesel Range Organics (DRO) 9.4 mg/Kg 8/8/2023 10:25:35 AM 76693 Motor Oil Range Organics (MRO) ND mg/Kg 1 8/8/2023 10:25:35 AM 76693 47 Surr: DNOP 97.8 76693 69-147 %Rec 8/8/2023 10:25:35 AM **EPA METHOD 8015D: GASOLINE RANGE** Analyst: JJP Gasoline Range Organics (GRO) ND 8/8/2023 11:30:52 AM 76684 4.7 mg/Kg 1 Surr: BFB 101 %Rec 8/8/2023 11:30:52 AM 76684 15-244 **EPA METHOD 8021B: VOLATILES** Analyst: JJP ND 0.024 8/8/2023 11:30:52 AM Benzene mg/Kg 76684 Toluene 0.047 0.047 mg/Kg 1 8/8/2023 11:30:52 AM 76684 Ethylbenzene ND 0.047 mg/Kg 1 8/8/2023 11:30:52 AM 76684 Xylenes, Total ND 0.094 mg/Kg 8/8/2023 11:30:52 AM 76684 Surr: 4-Bromofluorobenzene 114 39.1-146 %Rec 8/8/2023 11:30:52 AM 76684

Refer to the QC Summary report and sample login checklist for flagged QC data and preservation information.

Qualifiers:

- \* Value exceeds Maximum Contaminant Level.
- D Sample Diluted Due to Matrix
- H Holding times for preparation or analysis exceeded
- ND Not Detected at the Reporting Limit
- PQL Practical Quanitative Limit
- S % Recovery outside of standard limits. If undiluted results may be estimated.
- B Analyte detected in the associated Method Blank
- E Above Quantitation Range/Estimated Value
- J Analyte detected below quantitation limits
- P Sample pH Not In Range
- RL Reporting Limit

orting Limit Page 8 of 21

Date Reported: 8/14/2023

#### Hall Environmental Analysis Laboratory, Inc.

CLIENT: ENSOLUM Client Sample ID: S-23

 Project:
 Salazar 12pc July 2023
 Collection Date: 8/3/2023 10:10:00 AM

 Lab ID:
 2308289-009
 Matrix: SOIL
 Received Date: 8/4/2023 6:50:00 AM

Result **RL Qual Units DF** Date Analyzed Batch Analyses **EPA METHOD 300.0: ANIONS** Analyst: RBC Chloride 130 60 mg/Kg 20 8/8/2023 10:47:36 PM 76728 **EPA METHOD 8015M/D: DIESEL RANGE ORGANICS** Analyst: **mb** Diesel Range Organics (DRO) 9.1 mg/Kg 8/8/2023 10:36:18 AM 76693 Motor Oil Range Organics (MRO) ND 46 mg/Kg 1 8/8/2023 10:36:18 AM 76693 Surr: DNOP 97.1 76693 69-147 %Rec 8/8/2023 10:36:18 AM **EPA METHOD 8015D: GASOLINE RANGE** Analyst: JJP Gasoline Range Organics (GRO) ND 8/8/2023 11:54:24 AM 76684 5.0 mg/Kg 1 Surr: BFB 98.3 %Rec 8/8/2023 11:54:24 AM 76684 15-244 **EPA METHOD 8021B: VOLATILES** Analyst: JJP ND 0.025 8/8/2023 11:54:24 AM Benzene mg/Kg 76684 Toluene ND 0.050 mg/Kg 1 8/8/2023 11:54:24 AM 76684 Ethylbenzene ND 0.050 mg/Kg 1 8/8/2023 11:54:24 AM 76684 Xylenes, Total ND 0.099 mg/Kg 8/8/2023 11:54:24 AM 76684 Surr: 4-Bromofluorobenzene 112 39.1-146 %Rec 8/8/2023 11:54:24 AM 76684

Refer to the QC Summary report and sample login checklist for flagged QC data and preservation information.

Qualifiers:

- \* Value exceeds Maximum Contaminant Level.
- D Sample Diluted Due to Matrix
- H Holding times for preparation or analysis exceeded
- ND Not Detected at the Reporting Limit
- PQL Practical Quanitative Limit
- S % Recovery outside of standard limits. If undiluted results may be estimated.
- B Analyte detected in the associated Method Blank
- E Above Quantitation Range/Estimated Value
- J Analyte detected below quantitation limits
- P Sample pH Not In Range
- RL Reporting Limit

Page 9 of 21

Date Reported: 8/14/2023

### Hall Environmental Analysis Laboratory, Inc.

CLIENT: ENSOLUM Client Sample ID: S-24

 Project:
 Salazar 12pc July 2023
 Collection Date: 8/3/2023 10:15:00 AM

 Lab ID:
 2308289-010
 Matrix: SOIL
 Received Date: 8/4/2023 6:50:00 AM

Analyses	Result	RL	Qual Units	DF	Date Analyzed	Batch
EPA METHOD 300.0: ANIONS					Analyst	: RBC
Chloride	74	60	mg/Kg	20	8/8/2023 11:00:00 PM	76728
EPA METHOD 8015M/D: DIESEL RANGE ORG	SANICS				Analyst	:: mb
Diesel Range Organics (DRO)	ND	9.4	mg/Kg	1	8/8/2023 10:47:02 AM	76693
Motor Oil Range Organics (MRO)	ND	47	mg/Kg	1	8/8/2023 10:47:02 AM	76693
Surr: DNOP	94.6	69-147	%Rec	1	8/8/2023 10:47:02 AM	76693
EPA METHOD 8015D: GASOLINE RANGE					Analyst	:: JJP
Gasoline Range Organics (GRO)	ND	4.8	mg/Kg	1	8/7/2023 3:31:08 PM	76684
Surr: BFB	99.0	15-244	%Rec	1	8/7/2023 3:31:08 PM	76684
EPA METHOD 8021B: VOLATILES					Analyst	:: JJP
Benzene	ND	0.024	mg/Kg	1	8/7/2023 3:31:08 PM	76684
Toluene	ND	0.048	mg/Kg	1	8/7/2023 3:31:08 PM	76684
Ethylbenzene	ND	0.048	mg/Kg	1	8/7/2023 3:31:08 PM	76684
Xylenes, Total	ND	0.097	mg/Kg	1	8/7/2023 3:31:08 PM	76684
Surr: 4-Bromofluorobenzene	113	39.1-146	%Rec	1	8/7/2023 3:31:08 PM	76684

Refer to the QC Summary report and sample login checklist for flagged QC data and preservation information.

Qualifiers:

- Value exceeds Maximum Contaminant Level.
- D Sample Diluted Due to Matrix
- H Holding times for preparation or analysis exceeded
- ND Not Detected at the Reporting Limit
- PQL Practical Quanitative Limit
- S % Recovery outside of standard limits. If undiluted results may be estimated.
- B Analyte detected in the associated Method Blank
- E Above Quantitation Range/Estimated Value
- J Analyte detected below quantitation limits
- P Sample pH Not In Range
- RL Reporting Limit

Page 10 of 21

2308289-011

Gasoline Range Organics (GRO)

Lab ID:

# Analytical Report Lab Order 2308289

Received Date: 8/4/2023 6:50:00 AM

Date Reported: 8/14/2023

8/8/2023 12:18:01 PM

76684

#### Hall Environmental Analysis Laboratory, Inc.

CLIENT: ENSOLUM Client Sample ID: S-25

Project: Salazar 12pc July 2023 Collection Date: 8/3/2023 10:20:00 AM

Matrix: SOIL

Result **RL Qual Units DF** Date Analyzed Batch Analyses Analyst: RBC **EPA METHOD 300.0: ANIONS** Chloride ND 60 mg/Kg 20 8/8/2023 11:12:24 PM 76728 **EPA METHOD 8015M/D: DIESEL RANGE ORGANICS** Analyst: **mb** Diesel Range Organics (DRO) 9.4 mg/Kg 8/8/2023 10:57:49 AM 76693 Motor Oil Range Organics (MRO) ND mg/Kg 1 8/8/2023 10:57:49 AM 76693 47 Surr: DNOP 103 76693 69-147 %Rec 8/8/2023 10:57:49 AM **EPA METHOD 8015D: GASOLINE RANGE** Analyst: JJP

Surr: BFB 99.1 %Rec 8/8/2023 12:18:01 PM 76684 15-244 **EPA METHOD 8021B: VOLATILES** Analyst: JJP ND 0.023 8/8/2023 12:18:01 PM 76684 Benzene mg/Kg Toluene ND 0.047 mg/Kg 8/8/2023 12:18:01 PM 76684 Ethylbenzene ND 0.047 mg/Kg 1 8/8/2023 12:18:01 PM 76684 Xylenes, Total ND 0.093 mg/Kg 8/8/2023 12:18:01 PM 76684 Surr: 4-Bromofluorobenzene 8/8/2023 12:18:01 PM 76684 113 39.1-146 %Rec

4.7

mg/Kg

1

ND

Refer to the QC Summary report and sample login checklist for flagged QC data and preservation information.

Qualifiers:

- \* Value exceeds Maximum Contaminant Level.
- D Sample Diluted Due to Matrix
- H Holding times for preparation or analysis exceeded
- ND Not Detected at the Reporting Limit
- PQL Practical Quanitative Limit
- S % Recovery outside of standard limits. If undiluted results may be estimated.
- B Analyte detected in the associated Method Blank
- E Above Quantitation Range/Estimated Value
- J Analyte detected below quantitation limits
- P Sample pH Not In Range
- RL Reporting Limit

Page 11 of 21

### **Analytical Report**

Lab Order 2308289 Date Reported: 8/14/2023

### Hall Environmental Analysis Laboratory, Inc.

Client Sample ID: S-26

**Project:** Salazar 12pc July 2023 Collection Date: 8/3/2023 10:25:00 AM

2308289-012 Lab ID: Matrix: SOIL **Received Date:** 8/4/2023 6:50:00 AM

Analyses	Result	RL	Qual Units	DF	Date Analyzed	Batch
EPA METHOD 300.0: ANIONS					Analys	: RBC
Chloride	ND	60	mg/Kg	20	8/8/2023 11:24:49 PM	76728
EPA METHOD 8015M/D: DIESEL RANGE ORG	ANICS				Analys	t: <b>mb</b>
Diesel Range Organics (DRO)	ND	9.9	mg/Kg	1	8/8/2023 11:19:36 AM	76693
Motor Oil Range Organics (MRO)	ND	50	mg/Kg	1	8/8/2023 11:19:36 AM	76693
Surr: DNOP	98.9	69-147	%Rec	1	8/8/2023 11:19:36 AM	76693
EPA METHOD 8015D: GASOLINE RANGE					Analys	t: JJP
Gasoline Range Organics (GRO)	ND	4.8	mg/Kg	1	8/7/2023 5:05:16 PM	76684
Surr: BFB	99.0	15-244	%Rec	1	8/7/2023 5:05:16 PM	76684
EPA METHOD 8021B: VOLATILES					Analys	t: JJP
Benzene	0.050	0.024	mg/Kg	1	8/7/2023 5:05:16 PM	76684
Toluene	ND	0.048	mg/Kg	1	8/7/2023 5:05:16 PM	76684
Ethylbenzene	ND	0.048	mg/Kg	1	8/7/2023 5:05:16 PM	76684
Xylenes, Total	ND	0.097	mg/Kg	1	8/7/2023 5:05:16 PM	76684
Surr: 4-Bromofluorobenzene	114	39.1-146	%Rec	1	8/7/2023 5:05:16 PM	76684

Refer to the QC Summary report and sample login checklist for flagged QC data and preservation information.

Qualifiers:

- Value exceeds Maximum Contaminant Level.
- D Sample Diluted Due to Matrix
- H Holding times for preparation or analysis exceeded
- ND Not Detected at the Reporting Limit
- PQL Practical Quanitative Limit
- % Recovery outside of standard limits. If undiluted results may be estimated.
- Analyte detected in the associated Method Blank
- Е Above Quantitation Range/Estimated Value
- Analyte detected below quantitation limits
- Sample pH Not In Range
- RL Reporting Limit

Page 12 of 21

### **Analytical Report**

Lab Order **2308289**Date Reported: **8/14/2023** 

### Hall Environmental Analysis Laboratory, Inc.

Client Sample ID: S-27

**Project:** Salazar 12pc July 2023 **Collection Date:** 8/3/2023 10:30:00 AM

**Lab ID:** 2308289-013 **Matrix:** SOIL **Received Date:** 8/4/2023 6:50:00 AM

Analyses	Result	RL	Qual Units	DF	Date Analyzed	Batch
EPA METHOD 300.0: ANIONS					Analys	: RBC
Chloride	74	60	mg/Kg	20	8/8/2023 11:37:13 PM	76728
EPA METHOD 8015M/D: DIESEL RANGE ORG	ANICS				Analys	t: <b>mb</b>
Diesel Range Organics (DRO)	ND	9.8	mg/Kg	1	8/8/2023 11:30:25 AM	76693
Motor Oil Range Organics (MRO)	ND	49	mg/Kg	1	8/8/2023 11:30:25 AM	76693
Surr: DNOP	93.4	69-147	%Rec	1	8/8/2023 11:30:25 AM	76693
EPA METHOD 8015D: GASOLINE RANGE					Analys	t: JJP
Gasoline Range Organics (GRO)	ND	5.0	mg/Kg	1	8/7/2023 5:28:46 PM	76684
Surr: BFB	102	15-244	%Rec	1	8/7/2023 5:28:46 PM	76684
EPA METHOD 8021B: VOLATILES					Analys	t: JJP
Benzene	ND	0.025	mg/Kg	1	8/7/2023 5:28:46 PM	76684
Toluene	ND	0.050	mg/Kg	1	8/7/2023 5:28:46 PM	76684
Ethylbenzene	ND	0.050	mg/Kg	1	8/7/2023 5:28:46 PM	76684
Xylenes, Total	ND	0.099	mg/Kg	1	8/7/2023 5:28:46 PM	76684
Surr: 4-Bromofluorobenzene	116	39.1-146	%Rec	1	8/7/2023 5:28:46 PM	76684

Refer to the QC Summary report and sample login checklist for flagged QC data and preservation information.

Qualifiers:

- Value exceeds Maximum Contaminant Level.
- D Sample Diluted Due to Matrix
- H Holding times for preparation or analysis exceeded
- ND Not Detected at the Reporting Limit
- PQL Practical Quanitative Limit
- S % Recovery outside of standard limits. If undiluted results may be estimated.
- B Analyte detected in the associated Method Blank
- E Above Quantitation Range/Estimated Value
- J Analyte detected below quantitation limits
- P Sample pH Not In Range
- RL Reporting Limit

Page 13 of 21

### **Analytical Report**

Lab Order **2308289**Date Reported: **8/14/2023** 

### Hall Environmental Analysis Laboratory, Inc.

Client Sample ID: S-28

Project: Salazar 12pc July 2023 Collection Date: 8/3/2023 10:35:00 AM

**Lab ID:** 2308289-014 **Matrix:** SOIL **Received Date:** 8/4/2023 6:50:00 AM

Analyses	Result	RL	Qual Units	DF	Date Analyzed	Batch
EPA METHOD 300.0: ANIONS					Analysi	: RBC
Chloride	120	60	mg/Kg	20	8/8/2023 11:49:37 PM	76728
EPA METHOD 8015M/D: DIESEL RANGE OR	GANICS				Analyst	:: mb
Diesel Range Organics (DRO)	ND	9.8	mg/Kg	1	8/8/2023 11:52:14 AM	76693
Motor Oil Range Organics (MRO)	ND	49	mg/Kg	1	8/8/2023 11:52:14 AM	76693
Surr: DNOP	97.4	69-147	%Rec	1	8/8/2023 11:52:14 AM	76693
EPA METHOD 8015D: GASOLINE RANGE					Analyst	:: JJP
Gasoline Range Organics (GRO)	ND	4.6	mg/Kg	1	8/7/2023 5:52:11 PM	76684
Surr: BFB	100	15-244	%Rec	1	8/7/2023 5:52:11 PM	76684
EPA METHOD 8021B: VOLATILES					Analyst	:: JJP
Benzene	ND	0.023	mg/Kg	1	8/7/2023 5:52:11 PM	76684
Toluene	ND	0.046	mg/Kg	1	8/7/2023 5:52:11 PM	76684
Ethylbenzene	ND	0.046	mg/Kg	1	8/7/2023 5:52:11 PM	76684
Xylenes, Total	ND	0.092	mg/Kg	1	8/7/2023 5:52:11 PM	76684
Surr: 4-Bromofluorobenzene	114	39.1-146	%Rec	1	8/7/2023 5:52:11 PM	76684

Refer to the QC Summary report and sample login checklist for flagged QC data and preservation information.

Qualifiers:

- \* Value exceeds Maximum Contaminant Level.
- D Sample Diluted Due to Matrix
- H Holding times for preparation or analysis exceeded
- ND Not Detected at the Reporting Limit
- PQL Practical Quanitative Limit
- S % Recovery outside of standard limits. If undiluted results may be estimated.
- B Analyte detected in the associated Method Blank
- E Above Quantitation Range/Estimated Value
- J Analyte detected below quantitation limits
- P Sample pH Not In Range
- RL Reporting Limit

Page 14 of 21

2308289-015

Lab ID:

# Analytical Report Lab Order 2308289

Received Date: 8/4/2023 6:50:00 AM

Date Reported: 8/14/2023

#### Hall Environmental Analysis Laboratory, Inc.

CLIENT: ENSOLUM Client Sample ID: S-29

Project: Salazar 12pc July 2023 Collection Date: 8/3/2023 10:40:00 AM

Matrix: SOIL

Result **RL Qual Units DF** Date Analyzed Batch Analyses **EPA METHOD 300.0: ANIONS** Analyst: RBC Chloride 140 60 mg/Kg 20 8/9/2023 12:02:02 AM 76728 **EPA METHOD 8015M/D: DIESEL RANGE ORGANICS** Analyst: **mb** Diesel Range Organics (DRO) 9.9 mg/Kg 8/8/2023 12:03:14 PM 76693 Motor Oil Range Organics (MRO) ND mg/Kg 1 8/8/2023 12:03:14 PM 76693 50 Surr: DNOP 8/8/2023 12:03:14 PM 76693 94.3 69-147 %Rec

**EPA METHOD 8015D: GASOLINE RANGE** Analyst: JJP ND Gasoline Range Organics (GRO) 8/7/2023 6:15:35 PM 76684 4.6 mg/Kg 1 Surr: BFB 99.3 %Rec 8/7/2023 6:15:35 PM 76684 15-244 **EPA METHOD 8021B: VOLATILES** Analyst: JJP ND 0.023 8/7/2023 6:15:35 PM 76684 Benzene mg/Kg Toluene ND 0.046 mg/Kg 8/7/2023 6:15:35 PM 76684 Ethylbenzene ND 0.046 mg/Kg 1 8/7/2023 6:15:35 PM 76684 Xylenes, Total ND 0.092 mg/Kg 8/7/2023 6:15:35 PM 76684 Surr: 4-Bromofluorobenzene 76684 112 39.1-146 %Rec 8/7/2023 6:15:35 PM

Refer to the QC Summary report and sample login checklist for flagged QC data and preservation information.

Qualifiers:

- Value exceeds Maximum Contaminant Level.
- D Sample Diluted Due to Matrix
- H Holding times for preparation or analysis exceeded
- ND Not Detected at the Reporting Limit
- PQL Practical Quanitative Limit
- S % Recovery outside of standard limits. If undiluted results may be estimated.
- B Analyte detected in the associated Method Blank
- E Above Quantitation Range/Estimated Value
- J Analyte detected below quantitation limits
- P Sample pH Not In Range
- RL Reporting Limit

Page 15 of 21

Date Reported: 8/14/2023

#### Hall Environmental Analysis Laboratory, Inc.

**CLIENT: ENSOLUM** Client Sample ID: S-30

**Project:** Salazar 12pc July 2023 Collection Date: 8/3/2023 10:45:00 AM Lab ID: 2308289-016 Matrix: SOIL Received Date: 8/4/2023 6:50:00 AM

Result **RL Qual Units DF** Date Analyzed Batch Analyses **EPA METHOD 300.0: ANIONS** Analyst: JMT Chloride ND 60 mg/Kg 20 8/8/2023 5:29:52 PM 76733 **EPA METHOD 8015M/D: DIESEL RANGE ORGANICS** Analyst: **mb** Diesel Range Organics (DRO) 10 mg/Kg 8/8/2023 12:14:13 PM 76693 Motor Oil Range Organics (MRO) ND 50 mg/Kg 1 8/8/2023 12:14:13 PM 76693 Surr: DNOP 99.7 69-147 %Rec 8/8/2023 12:14:13 PM 76693 **EPA METHOD 8015D: GASOLINE RANGE** Analyst: JJP ND Gasoline Range Organics (GRO) 8/8/2023 12:41:42 PM 76684 4.8 mg/Kg 1 Surr: BFB 100 %Rec 8/8/2023 12:41:42 PM 76684 15-244 **EPA METHOD 8021B: VOLATILES** Analyst: JJP ND 0.024 8/8/2023 12:41:42 PM 76684 Benzene mg/Kg Toluene ND 0.048 mg/Kg 1 8/8/2023 12:41:42 PM 76684 Ethylbenzene ND 0.048 mg/Kg 1 8/8/2023 12:41:42 PM 76684 Xylenes, Total ND 0.095 mg/Kg 8/8/2023 12:41:42 PM 76684 Surr: 4-Bromofluorobenzene 113 39.1-146 %Rec 8/8/2023 12:41:42 PM 76684

Refer to the QC Summary report and sample login checklist for flagged QC data and preservation information.

Qualifiers:

- Value exceeds Maximum Contaminant Level.
- D Sample Diluted Due to Matrix
- Η Holding times for preparation or analysis exceeded
- ND Not Detected at the Reporting Limit
- Practical Quanitative Limit
- % Recovery outside of standard limits. If undiluted results may be estimated.
- Analyte detected in the associated Method Blank
- Е Above Quantitation Range/Estimated Value
- Analyte detected below quantitation limits
- Sample pH Not In Range
- Reporting Limit

Page 16 of 21

2308289-017

Lab ID:

Toluene

Ethylbenzene

Xylenes, Total

Surr: 4-Bromofluorobenzene

#### **Analytical Report** Lab Order 2308289

Received Date: 8/4/2023 6:50:00 AM

Date Reported: 8/14/2023

#### Hall Environmental Analysis Laboratory, Inc.

**CLIENT: ENSOLUM** Client Sample ID: S-31

**Project:** Salazar 12pc July 2023 Collection Date: 8/3/2023 10:50:00 AM

Matrix: SOIL

Result **RL Qual Units DF** Date Analyzed Batch Analyses **EPA METHOD 300.0: ANIONS** Analyst: JMT Chloride ND 60 mg/Kg 20 8/8/2023 5:42:13 PM 76733 **EPA METHOD 8015M/D: DIESEL RANGE ORGANICS** Analyst: **mb** Diesel Range Organics (DRO) 9.5 mg/Kg 8/8/2023 12:25:13 PM 76693 Motor Oil Range Organics (MRO) ND 48 mg/Kg 1 8/8/2023 12:25:13 PM 76693 Surr: DNOP 101 69-147 %Rec 8/8/2023 12:25:13 PM 76693 **EPA METHOD 8015D: GASOLINE RANGE** Analyst: JJP ND Gasoline Range Organics (GRO) 8/8/2023 1:05:21 PM 76684 4.7 mg/Kg 1 Surr: BFB 103 %Rec 8/8/2023 1:05:21 PM 76684 15-244 **EPA METHOD 8021B: VOLATILES** Analyst: JJP ND 0.023 8/8/2023 1:05:21 PM 76684 Benzene mg/Kg

ND

ND

ND

114

0.047

0.047

0.094

39.1-146

mg/Kg

mg/Kg

mg/Kg

%Rec

1

1

8/8/2023 1:05:21 PM

8/8/2023 1:05:21 PM

8/8/2023 1:05:21 PM

8/8/2023 1:05:21 PM

76684

76684

76684

76684

Refer to the QC Summary report and sample login checklist for flagged QC data and preservation information.

Qualifiers:

- Value exceeds Maximum Contaminant Level.
- D Sample Diluted Due to Matrix
- Η Holding times for preparation or analysis exceeded
- ND Not Detected at the Reporting Limit
- Practical Quanitative Limit
- % Recovery outside of standard limits. If undiluted results may be estimated.
- Analyte detected in the associated Method Blank
- Е Above Quantitation Range/Estimated Value
- Analyte detected below quantitation limits
- Sample pH Not In Range
- Reporting Limit

Page 17 of 21

#### Hall Environmental Analysis Laboratory, Inc.

WO#: **2308289** 

14-Aug-23

Client: ENSOLUM

**Project:** Salazar 12pc July 2023

Sample ID: MB-76728 SampType: MBLK TestCode: EPA Method 300.0: Anions

Client ID: PBS Batch ID: 76728 RunNo: 98812

Prep Date: 8/8/2023 Analysis Date: 8/8/2023 SeqNo: 3599983 Units: mg/Kg

Analyte Result PQL SPK value SPK Ref Val %REC LowLimit HighLimit %RPD RPDLimit Qual

Chloride ND 1.5

Sample ID: LCS-76728 SampType: LCS TestCode: EPA Method 300.0: Anions

Client ID: **LCSS** Batch ID: **76728** RunNo: **98812** 

Prep Date: 8/8/2023 Analysis Date: 8/8/2023 SeqNo: 3599984 Units: mg/Kg

Analyte Result PQL SPK value SPK Ref Val %REC LowLimit HighLimit %RPD RPDLimit Qual

Chloride 14 1.5 15.00 0 96.3 90 110

Sample ID: MB-76733 SampType: mblk TestCode: EPA Method 300.0: Anions

Client ID: PBS Batch ID: 76733 RunNo: 98815

Prep Date: 8/8/2023 Analysis Date: 8/8/2023 SeqNo: 3600091 Units: mg/Kg

Analyte Result PQL SPK value SPK Ref Val %REC LowLimit HighLimit %RPD RPDLimit Qual

Chloride ND 1.5

Sample ID: LCS-76733 SampType: Ics TestCode: EPA Method 300.0: Anions

Client ID: LCSS Batch ID: 76733 RunNo: 98815

Prep Date: 8/8/2023 Analysis Date: 8/8/2023 SeqNo: 3600092 Units: mg/Kg

Analyte Result PQL SPK value SPK Ref Val %REC LowLimit HighLimit %RPD RPDLimit Qual

Chloride 14 1.5 15.00 0 94.3 90 110

#### Qualifiers:

- Value exceeds Maximum Contaminant Level
- D Sample Diluted Due to Matrix
- H Holding times for preparation or analysis exceeded
- ND Not Detected at the Reporting Limit
- PQL Practical Quanitative Limit
- B Analyte detected in the associated Method Blank
- E Above Quantitation Range/Estimated Value
- J Analyte detected below quantitation limits
- P Sample pH Not In Range
- RL Reporting Limit

Page 18 of 21

### Hall Environmental Analysis Laboratory, Inc.

WO#: **2308289** 

14-Aug-23

Client: ENSOLUM

**Project:** Salazar 12pc July 2023

Sample ID: 2308289-001AM	<b>S</b> SampT	уре: <b>м</b> S	3	Tes	tCode: EF	PA Method	8015M/D: Die	sel Range	Organics	
Client ID: S-15	Batch	ID: <b>76</b> 6	693	F	RunNo: <b>98</b>	8807				
Prep Date: 8/7/2023	Analysis D	ate: 8/	8/2023	5	SeqNo: 3	599634	Units: mg/K	(g		
Analyte	Result	PQL	SPK value	SPK Ref Val	%REC	LowLimit	HighLimit	%RPD	RPDLimit	Qual
Diesel Range Organics (DRO)	53	9.4	46.95	0	112	54.2	135			
Surr: DNOP	4.9		4.695		104	69	147			
Sample ID: 2308289-001AM	SD SampT	уре: МS	SD	Tes	tCode: EF	PA Method	8015M/D: Die	sel Range	Organics	
Client ID: S-15	Batch	ID: <b>76</b> 6	693	F	RunNo: <b>9</b> 8	8807				
Prep Date: 8/7/2023	Analysis D	ate: <b>8/</b> 8	8/2023	S	SeqNo: 3	599635	Units: mg/K	(g		
Analyte	Result	PQL	SPK value	SPK Ref Val	%REC	LowLimit	HighLimit	%RPD	RPDLimit	Qual
Diesel Range Organics (DRO)	50	9.3	46.38	0	108	54.2	135	4.52	29.2	
Surr: DNOP	4.6		4.638		99.2	69	147	0	0	
Sample ID: LCS-76693	SampT	ype: <b>LC</b>	S	Tes	tCode: EF	PA Method	8015M/D: Die	sel Range	Organics	
Sample ID: LCS-76693 Client ID: LCSS		ype: <b>LC</b> ID: <b>76</b> 6			tCode: <b>EF</b> RunNo: <b>98</b>		8015M/D: Die	esel Range	Organics	
·		ID: <b>76</b> 6	693	F		8807	<b>8015M/D: Die</b> Units: <b>mg/K</b>	_	Organics	
Client ID: LCSS	Batch	ID: <b>76</b> 6	693	F	RunNo: 98	8807		_	<b>Organics</b> RPDLimit	Qual
Client ID: LCSS Prep Date: 8/7/2023 Analyte	Batch Analysis D	n ID: <b>76</b> 6 vate: <b>8/</b> 8	693 8/2023	F	RunNo: 98 SeqNo: 38	8807 599656	Units: mg/K	(g		Qual
Client ID: LCSS Prep Date: 8/7/2023 Analyte	Batch Analysis D Result	n ID: <b>766</b> Pate: <b>8/</b> 8	<b>693</b> <b>8/2023</b> SPK value	SPK Ref Val	RunNo: 98 SeqNo: 38 %REC	8807 599656 LowLimit	Units: <b>mg/K</b> HighLimit	(g		Qual
Client ID: LCSS Prep Date: 8/7/2023  Analyte Diesel Range Organics (DRO)	Batch Analysis D Result 51 4.8	n ID: <b>766</b> Pate: <b>8/</b> 8	593 8/2023 SPK value 50.00 5.000	SPK Ref Val	RunNo: 98 SeqNo: 38 %REC 102 96.3	599656 LowLimit 61.9 69	Units: mg/K HighLimit	K <b>g</b> %RPD	RPDLimit	Qual
Client ID: LCSS Prep Date: 8/7/2023  Analyte Diesel Range Organics (DRO) Surr: DNOP	Batch Analysis D Result 51 4.8 SampT	PQL 10: <b>766</b> 10: <b>8/</b> 3	593 8/2023 SPK value 50.00 5.000	SPK Ref Val 0	RunNo: 98 SeqNo: 38 %REC 102 96.3	599656 LowLimit 61.9 69 PA Method	Units: mg/K HighLimit 130 147	K <b>g</b> %RPD	RPDLimit	Qual
Client ID: LCSS Prep Date: 8/7/2023  Analyte Diesel Range Organics (DRO) Surr: DNOP  Sample ID: MB-76693	Batch Analysis D Result 51 4.8 SampT	PQL 10  Type: ME	593 8/2023 SPK value 50.00 5.000	SPK Ref Val 0	RunNo: 98 SeqNo: 38  %REC 102 96.3  tCode: EF	8807 599656 LowLimit 61.9 69 PA Method 8807	Units: mg/K HighLimit 130 147	%RPD	RPDLimit	Qual
Client ID: LCSS Prep Date: 8/7/2023  Analyte Diesel Range Organics (DRO) Surr: DNOP  Sample ID: MB-76693  Client ID: PBS	Batch Analysis D Result 51 4.8 SampT Batch	PQL 10  Type: ME	593 8/2023 SPK value 50.00 5.000 3LK 593 8/2023	SPK Ref Val 0	RunNo: 98 SeqNo: 35  %REC  102  96.3  tCode: EF RunNo: 98 SeqNo: 35	8807 599656 LowLimit 61.9 69 PA Method 8807	Units: mg/K HighLimit 130 147 8015M/D: Die	%RPD	RPDLimit	Qual
Client ID: LCSS Prep Date: 8/7/2023  Analyte Diesel Range Organics (DRO) Surr: DNOP  Sample ID: MB-76693 Client ID: PBS Prep Date: 8/7/2023	Batch Analysis D Result 51 4.8 SampT Batch Analysis D	PQL 10  10: 766  PQL 10  10: 766  10: 766  10: 766  10: 766  10: 766  10: 766	593 8/2023 SPK value 50.00 5.000 3LK 593 8/2023	SPK Ref Val 0 Tes	RunNo: 98 SeqNo: 35  %REC  102  96.3  tCode: EF RunNo: 98 SeqNo: 35	8807 599656 LowLimit 61.9 69 PA Method 8807 599657	Units: mg/K HighLimit 130 147 8015M/D: Die	Kg %RPD esel Range	RPDLimit  Organics	
Client ID: LCSS Prep Date: 8/7/2023  Analyte Diesel Range Organics (DRO) Surr: DNOP  Sample ID: MB-76693  Client ID: PBS Prep Date: 8/7/2023  Analyte	Batch Analysis D Result 51 4.8 SampT Batch Analysis D Result	PQL 10: 766  PQL 10: 766  A ID: 766  PQL PQL PQL	593 8/2023 SPK value 50.00 5.000 3LK 593 8/2023	SPK Ref Val 0 Tes	RunNo: 98 SeqNo: 35  %REC  102  96.3  tCode: EF RunNo: 98 SeqNo: 35	8807 599656 LowLimit 61.9 69 PA Method 8807 599657	Units: mg/K HighLimit 130 147 8015M/D: Die	Kg %RPD esel Range	RPDLimit  Organics	

#### Qualifiers:

- Value exceeds Maximum Contaminant Level.
- D Sample Diluted Due to Matrix
- H Holding times for preparation or analysis exceeded
- ND Not Detected at the Reporting Limit
- PQL Practical Quanitative Limit
- B Analyte detected in the associated Method Blank
- E Above Quantitation Range/Estimated Value
- J Analyte detected below quantitation limits
- P Sample pH Not In Range
- RL Reporting Limit

Page 19 of 21

#### Hall Environmental Analysis Laboratory, Inc.

Result

21

1900

PQL

WO#: **2308289** *14-Aug-23* 

**Client:** ENSOLUM

**Project:** Salazar 12pc July 2023

Sample ID: Ics-76684	SampType:	LCS	TestC	ode: EPA Method	8015D: Gasoline Rang	je	
Client ID: LCSS	Batch ID:	76684	Rur	No: <b>98762</b>			
Prep Date: 8/4/2023	Analysis Date:	8/6/2023	Sec	No: <b>3597519</b>	Units: mg/Kg		
Analyte	Result PC	L SPK value	SPK Ref Val %	REC LowLimit	HighLimit %RPD	RPDLimit (	Qual
Gasoline Range Organics (GRO)	22 5	5.0 25.00	0	89.4 70	130		
Surr: BFB	2000	1000		201 15	244		
Sample ID: mb-76684	SampType:	MBLK	TestCo	ode: EPA Method	8015D: Gasoline Rang	je	
Client ID: PBS	Batch ID:	76684	Rur	No: <b>98762</b>			
Prep Date: 8/4/2023	Analysis Date:	8/6/2023	Sec	No: <b>3597520</b>	Units: mg/Kg		
Analyte	Result PC	L SPK value	SPK Ref Val %	REC LowLimit	HighLimit %RPD	RPDLimit (	Qual
Gasoline Range Organics (GRO)	ND 5	5.0					
Surr: BFB	990	1000		98.7 15	244		
Sample ID: 2308289-001ams	SampType:	MS	TestCo	ode: EPA Method	8015D: Gasoline Rang	je	•
Client ID: S-15	Batch ID:	76684	Rur	No: <b>98768</b>			
Prep Date: 8/4/2023	Analysis Date:	8/7/2023	Sec	No: <b>3598727</b>	Units: mg/Kg		

Sample ID: 2308289-001ar	<b>nsd</b> SampT	ype: MS	SD	Tes	tCode: <b>EF</b>	PA Method	8015D: Gaso	line Range	!	
Client ID: S-15	Batch	n ID: <b>76</b> 6	684	F	RunNo: 98	3768				
Prep Date: 8/4/2023	Analysis D	ate: <b>8/</b>	7/2023	5	SeqNo: 3	598728	Units: mg/K	g		
Analyte	Result	PQL	SPK value	SPK Ref Val	%REC	LowLimit	HighLimit	%RPD	RPDLimit	Qual
Gasoline Range Organics (GRO)	21	4.7	23.72	0	86.8	70	130	0.826	20	
Surr: BFB	1900		948.8		200	15	244	0	0	

%REC

87.5

204

LowLimit

70

15

HighLimit

130

244

SPK value SPK Ref Val

23.72

948.8

#### Qualifiers:

Analyte

Surr: BFB

Gasoline Range Organics (GRO)

- Value exceeds Maximum Contaminant Level.
- D Sample Diluted Due to Matrix
- H Holding times for preparation or analysis exceeded
- ND Not Detected at the Reporting Limit
- PQL Practical Quanitative Limit
- B Analyte detected in the associated Method Blank
- E Above Quantitation Range/Estimated Value
- J Analyte detected below quantitation limits
- P Sample pH Not In Range
- RL Reporting Limit

Page 20 of 21

%RPD

**RPDLimit** 

Qual

### Hall Environmental Analysis Laboratory, Inc.

WO#: **2308289** 

14-Aug-23

Client: ENSOLUM

**Project:** Salazar 12pc July 2023

Sample ID: LCS-76684	SampT	ype: <b>LC</b> :	s	Tes	tCode: EF	PA Method	8021B: Volati	iles		
Client ID: LCSS	Batch	n ID: <b>766</b>	84	F	RunNo: 98	3762				
Prep Date: 8/4/2023	Analysis D	ate: <b>8/6</b>	6/2023	5	SeqNo: 3	597523	Units: mg/K	(g		
Analyte	Result	PQL	SPK value	SPK Ref Val	%REC	LowLimit	HighLimit	%RPD	RPDLimit	Qual
Benzene	1.0	0.025	1.000	0	103	70	130			
Toluene	1.0	0.050	1.000	0	102	70	130			
Ethylbenzene	1.0	0.050	1.000	0	104	70	130			
Xylenes, Total	3.2	0.10	3.000	0	106	70	130			
Surr: 4-Bromofluorobenzene	1.1		1.000		114	39.1	146			

Sample ID: mb-76684	SampT	уре: МЕ	BLK	Tes	tCode: EF	PA Method	8021B: Volati	les		
Client ID: PBS	Batch	n ID: <b>766</b>	684	F	RunNo: <b>98</b>	3762				
Prep Date: 8/4/2023	Analysis D	ate: <b>8/</b> 0	6/2023	9	SeqNo: 3	597524	Units: mg/K	g		
Analyte	Result	PQL	SPK value	SPK Ref Val	%REC	LowLimit	HighLimit	%RPD	RPDLimit	Qual
Benzene	ND	0.025								
Toluene	ND	0.050								
Ethylbenzene	ND	0.050								
Xylenes, Total	ND	0.10								
Surr: 4-Bromofluorobenzene	1.1		1.000		115	39.1	146			

Sample ID: 2308289-002ams	Samp <sup>-</sup>	Type: MS	<b>;</b>	Tes	tCode: El	PA Method	8021B: Volati	les		
Client ID: S-16	Batc	h ID: <b>76</b> 6	684	F	RunNo: 9	3768				
Prep Date: 8/4/2023	Analysis I	Date: <b>8/</b>	7/2023	5	SeqNo: 3	598750	Units: mg/K	g		
Analyte	Result	PQL	SPK value	SPK Ref Val	%REC	LowLimit	HighLimit	%RPD	RPDLimit	Qual
Benzene	1.0	0.024	0.9747	0	105	70	130			
Toluene	1.0	0.049	0.9747	0.01681	105	70	130			
Ethylbenzene	1.1	0.049	0.9747	0.01127	108	70	130			
Xylenes, Total	3.2	0.097	2.924	0.05063	109	70	130			
Surr: 4-Bromofluorobenzene	1.1		0.9747		115	39.1	146			

Sample ID: 2308289-002amsd	SampT	уре: МЅ	D	Tes	tCode: EF	PA Method	8021B: Volati	les		
Client ID: S-16	Batch	n ID: <b>766</b>	84	F	RunNo: 98	3768				
Prep Date: 8/4/2023	Analysis D	Date: 8/7	7/2023	5	SeqNo: 3	598751	Units: mg/K	g		
Analyte	Result	PQL	SPK value	SPK Ref Val	%REC	LowLimit	HighLimit	%RPD	RPDLimit	Qual
Benzene	0.98	0.024	0.9662	0	102	70	130	4.01	20	
Toluene	1.0	0.048	0.9662	0.01681	102	70	130	3.96	20	
Ethylbenzene	1.0	0.048	0.9662	0.01127	104	70	130	4.21	20	
Xylenes, Total	3.1	0.097	2.899	0.05063	105	70	130	4.90	20	
Surr: 4-Bromofluorobenzene	1.1		0.9662		111	39.1	146	0	0	

#### Qualifiers:

- Value exceeds Maximum Contaminant Level.
- D Sample Diluted Due to Matrix
- H Holding times for preparation or analysis exceeded
- ND Not Detected at the Reporting Limit
- PQL Practical Quanitative Limit
- B Analyte detected in the associated Method Blank
- E Above Quantitation Range/Estimated Value
- J Analyte detected below quantitation limits
- P Sample pH Not In Range
- RL Reporting Limit

Page 21 of 21



Hall Environmental Analysis Laboratory 4901 Hawkins NE Albuquerque, NM 87109

TEL: 505-345-3975 FAX: 505-345-4107 Website: www.hallenvironmental.com

## Sample Log-In Check List

Client Name: ENSOLU	М	Work Order Number:	2308289		RcptNo	c <b>1</b>
Received By: Tracy C	asarrubias	8/4/2023 6:50:00 AM				
Completed By: Tracy C	asarrubias	8/4/2023 7:08:44 AM				
Reviewed By: # 8	-4-23					
Chain of Custody						
1. Is Chain of Custody cor	mplete?		Yes 🗌	No 🗹	Not Present	
2. How was the sample de	elivered?		Courier			
<u>Log In</u>						
3. Was an attempt made t	o cool the samples?		Yes 🗹	No 🗌	NA 🗌	
4. Were all samples receive	red at a temperature o	f >0° C to 6.0°C	Yes 🗹	No 🗌	na 🗆	
5. Sample(s) in proper cor	ntainer(s)?		Yes 🗹	No 🗌		
6. Sufficient sample volum	e for indicated test(s)?	>	Yes 🗹	No 🗌		
7. Are samples (except VC	A and ONG) properly	preserved?	Yes 🗹	No 🗌		
8. Was preservative added	to bottles?		Yes	No 🗹	NA 🗆	
9. Received at least 1 vial	with headspace <1/4"	for AQ VOA?	Yes 🗌	No 🗌	NA 🗹	
10. Were any sample conta	iners received broken	?	Yes	No 🗹	# of preserved	
11 Dans assessed weeks	hadda labala O		v	No 🗆	bottles checked for pH:	
11. Does paperwork match (Note discrepancies on			Yes 🗹	INO L		or >12 unless noted)
12. Are matrices correctly ic	• •	ustody?	Yes 🔽	No 🗌	Adjusted?	
13. Is it clear what analyses	were requested?		Yes 🗹	No 🗌		.1.100
14. Were all holding times a			Yes 🗹	No 🗌	Checked by:	Jr84412
Special Handling (if a	pplicable)					
15. Was client notified of al	I discrepancies with the	nis order?	Yes 🗌	No 🗌	NA 🗹	
Person Notified:		Date:	10.07076.4108.510			
By Whom:	1	Via:	_ eMail [	Phone Fax	☐ In Person	
Regarding:						
Client Instructions	Phone number is r	missing on COC- TMC 8	/4/23		The same of the sa	
16. Additional remarks:						
17. Cooler Information						
Cooler No Temp 1 3.1	°C Condition Se Good Yes	al Intact Seal No S Yogi	Seal Date	Signed By		

_
1
~
10
- A
-
4.7
4
~
0
- 1
00
Ci.
<b>~</b>
O
2.4
1
0
-
9
7
: 1
]: [
D:I
]: [
D:I
D:I
CD: 1
CD: 1
CD: 1
D:I
OCD: 1
v OCD: 1
v OCD: 1
v OCD: 1
by OCD: 1
by OCD: 1
by OCD: 1
d by OCD: 1
d by OCD: 1
ed by OCD: I
ed by OCD: I
ved by OCD: I
ived by OCD: I
ived by OCD: I
eived by OCD: I
eived by OCD: I
ceived by OCD: I
ceived by OCD: 1
eceived by OCD: I
eceived by OCD: I
ceived by OCD: 1
eceived by OCD: I
eceived by OCD: I

Olienti	hain-	of-Cu	Chain-of-Custody Record	Time	HALL	LL ENVIRONMENTAL	FAL
	Th Solum, 1	J ws	7	□ Standard 🖟 Rush	A	ANALYSIS LABORALORY	OKY
		-		Project Name:	www	www.hallenvironmental.com	
Mailing,	Address	Mailing Address: (000 5) (20	Corrande Suite A	Salazar #12PC (Tuly 2023)	4901 Hawkins NE	NE - Albuquerque, NM 87109	
Ast	PC.NV	Aztecinim Stulo		Project #: See notes	Tel. 505-345-3975	975 Fax 505-345-4107	
Phone #:	Ę.					sis Requ	
email or	Fax#: Ҡ	SUMM	email or Fax#: KSUMMEG CENSOLUM.COM	Project Manager: KSJUNNUES	RO)	⁵os	
QA/QC Package:	ackage:				S.BC	ԠO	
□ Standard	dard		☐ Level 4 (Full Validation)		OA 2 P(	٦ 's	
Accreditation:	ation:	□ Az Coi	mpliance	- RDeechilly	0 / 0	NO	
□ NELAC	<del>۷</del> ۵	□ Other		On Ice: V Yes CANO	1 20  62\	sle ,2C	
□ EDD (Type)	(Type)_				D)(G bioi	Stelf N (A /-im	
				Cooler Temp(Including CF): 3.1-8:31 (10)	1510 Jest	8 <i>I</i> /VO/V	
				Container Preservative HEAL No.	EX / 9H:80 981 F 9B (N	, F, , Go ) 099 ) 079 ) 079	
Date	Time	Matrix	Sample Name	#	7T 08 13	85 85 CI K(	
8/3/23	930	>	5-15	1×400 COUI	X	*	
8/2/02	928	8	5-16	1 x Yuz Jer (00)	× ×	×	
X 2 2 2 2	940	V	ナーン		×	×	
8/202	920	\ \	81-5	(00)	X	*	
28.00 28.00 20.00		<b>V</b>	51-5	_	×	×	
8/2/23		0	\\\\\\\\\\\\\\\\\\\\\\\\\\\\\\\\\\\\\\	COS	X	<b>X</b>	
813173	_	\cdot	5-21	,	×	×	
8/3/03		\	5-22	1x Yester coul ods	× ×	× ×	
813/12	1010	S	5-23	1x402 Du coul dog	×	×	
8373		S	5-24	1xyaz Der coal 010	X	×	
8 372		S	5-25	1 x Yes Jan Cas 011	X	× '	
83,92		\cdot	Sac	m (00) 012	メメ	<u> </u>	
Date:	<del>-</del>	Relinquished by:	1	Via: Date	Remarks:		6
8/3/33	1505	7	78X	VC 432		Pay key - RB21200	
Date:	Time:	Relinquished by:	led by:	Received by: Via: co. Date Time		North N66835	
2/2/2	1751	2	And while	8/4/23 6:30			
	f necessary	us selames	bmitted to Hall Environmental pagy be sub	samples submitted to Hall Environmental pag be subcontracted to other accredited laboratories. This serves as notice of this possibility. Any sub-contracted data will be clearly notated on the analytical report.	s possibility. Any sub-contract	ed data will be clearly notated on the analytical repr	oort.

Chain-of-Custody Record	Turn-Around Time: 3-044	HALL ENVIRONMENTAL
Client: Ensolum, LLC	□ Standard <b>×Rush</b>	ANALYSIS LABORATORY
_	Project Name:	www.hallenvironmental.com
Mailing Address: (006 S.Rio Grande Suite A		4901 Hawki
Afer, NM 87410	Project #: See notes	Tel. 505-345-3975 Fax 505-345-4107
Phone #:		Anal
email or Fax#: KSUM mes @en sulum. cam	Project Manager: FSUMMS	*O\$
QA/QC Package:		s'8: SMS
☐ Standard ☐ Level 4 (Full Validation)	) [	08     PC
Accreditation:	chil	\ DE \ (1.1) \ (1.1)
□ NELAC □ Other	Q	OF 504 504 3, 1
□ EDD (Type)		o(GF)
	Cooler Temp(Including CF): 3.1 - 8:3.1 (	15D estideth y 83 y, 83 1, 18 AOM
	Container Preservative HEAL No.	H:80 (A) (EX /
Date Time Matrix Sample Name	# Type 23c	TP 828 828 828 828 828 828 828 828 828 82
813/23 1030 5 3-27	1x40270 COSI 613	XX
8/3/23 1035 5 5-28		
8/3/23 1040 5 5-29	1x yes Ter (00) 015	XX
	1 x 402 Ju 6001 016	X X
\$ 0501		
	V 1 1 1 1 1 1 1 1 1 1 1 1 1 1 1 1 1 1 1	
	Q	
Date: Time: Relinguished by:	Received by: Via: 8 353 154	Remarks: PM-TDm L
Time: Relinquish	Date T	Now AFF - NICKSON
8/3/22 ITSI / EU + LO	0.36	
is a second to the submitted to Holl Environmental may be supported to the second	credited laboratories This serves	s notice of this possibility. Any sub-contracted data will be clearly notated on the analytical report.

District I
1625 N. French Dr., Hobbs, NM 88240
Phone: (575) 393-6161 Fax: (575) 393-0720 District II

811 S. First St., Artesia, NM 88210 Phone:(575) 748-1283 Fax:(575) 748-9720 District III

1000 Rio Brazos Rd., Aztec, NM 87410 Phone:(505) 334-6178 Fax:(505) 334-6170

1220 S. St Francis Dr., Santa Fe, NM 87505 Phone:(505) 476-3470 Fax:(505) 476-3462

**State of New Mexico Energy, Minerals and Natural Resources Oil Conservation Division** 1220 S. St Francis Dr. **Santa Fe, NM 87505** 

CONDITIONS

Action 275900

#### **CONDITIONS**

Operator:	OGRID:
Enterprise Field Services, LLC	241602
PO Box 4324	Action Number:
Houston, TX 77210	275900
	Action Type:
	[C-141] Release Corrective Action (C-141)

#### CONDITIONS

Created By		Condition Date
nvelez	None	2/2/2024