

October 31, 2023

#### **New Mexico Oil Conservation Division**

New Mexico Energy, Minerals, and Natural Resources Department 1220 South St. Francis Drive Santa Fe. New Mexico 87505

Re: Remediation Work Plan

Rojo 10H-13H, 34H-37H

Incident Number nAPP2313055442

Lea County, New Mexico

### To Whom It May Concern:

Ensolum, LLC (Ensolum), on behalf of BTA Oil Producers, LLC (BTA), has prepared the following *Remediation Work Plan* (*Work Plan*) to document assessment, delineation, and soil sampling activities completed to date and propose remedial actions to address the impacted soil identified at the Rojo 10H-13H, 34H-37H (Site). The following *Work Plan* proposes additional delineation activities and excavation of impacted soil.

### SITE DESCRIPTION AND RELEASE SUMMARY

The Site is located in Unit A, Section 27, Township 25 South, Range 33 East, in Lea County, New Mexico (32.108028°, -103.553151°) and is associated with oil and gas exploration and production operations on private land owned by CAML, LTD.

On April 27, 2023, failure of a fused seam on a 6-inch poly line resulted in the release of approximately 650 barrels (bbls) of produced water onto the surface of well pad and into the surrounding pasture west of the pad. A vacuum truck was dispatched to the Site to recover free-standing fluids; approximately 130 bbls of produced water were recovered. BTA reported the release immediately to the New Mexico Oil Conservation Division (NMOCD) via email and submitted a Release Notification Form C-141 (Form C-141) on May 16, 2023. The release was assigned Incident Number nAPP2313055442.

### SITE CHARACTERIZATION AND CLOSURE CRITERIA

The Site was characterized to assess the applicability of Table I, Closure Criteria for Soils Impacted by a Release, of Title 19, Chapter 15, Part 29, Section 12 (19.15.29.12) of the New Mexico Administrative Code (NMAC). Results from the characterization desktop review are presented on the Form C-141, Site Assessment/Characterization. Potential Site receptors are identified on Figure 1.

Depth to groundwater at the Site is estimated to be between 51 feet to 100 feet below ground surface (bgs) based on the closest groundwater well data. The closest groundwater well with depth to groundwater data is New Mexico Office of the State Engineer (NMOSE) soil boring C-04698, located approximately 0.4 miles west of the Site. The soil boring was drilled to a total depth of 60 feet bgs and no groundwater was encountered. The soil boring was subsequently plugged following approved

Ensolum, LLC | Environmental, Engineering & Hydrogeologic Consultants 3122 National Parks Highway | Carlsbad, NM 88220 | ensolum.com

BTA Oil Producers, LLC Remediation Work Plan Rojo 10H-13H, 34H-37H

NMOSE methods. All wells used for depth to groundwater determination are depicted on Figure 1 and the referenced well records are included in Appendix A.

The closest continuously flowing or significant watercourse to the Site is an emergent wetland, located approximately 4,246 feet southeast of the Site. The Site is greater than 200 feet from a lakebed, sinkhole, or playa lake and greater than 300 feet from an occupied residence, school, hospital, institution, church, or wetland. The Site is greater than 1,000 feet to a freshwater well or spring and is not within a 100-year floodplain or overlying a subsurface mine. The Site is not underlain by unstable geology (low potential karst designation area). Site receptors are identified on Figure 1.

Based on the results of the Site Characterization, the following NMOCD Table I Closure Criteria (Closure Criteria) apply for the following chemicals of concern (COCs):

- Benzene: 10 milligrams per kilogram (mg/kg)
- Benzene, toluene, ethylbenzene, and total xylenes (BTEX): 50 mg/kg
- Total Petroleum Hydrocarbons (TPH)-gasoline range organics (GRO) and TPH-diesel range organics (DRO): 1,000 mg/kg
- TPH: 2,500 mg/kg
- Chloride: 10,000 mg/kg

A reclamation requirement of 600 mg/kg chloride and 100 mg/kg TPH was applied to the top 4 feet of the pasture area that was impacted by the release, per 19.15.29.13.D (1) NMAC for the top 4 feet of areas that will be reclaimed following remediation.

### SITE ASSESSMENT ACTIVITIES AND LABORATORY ANALYTICAL RESULTS

On May 19, 2023, Ensolum personnel were at the Site to evaluate the release extent based on information provided on the Form C-141 and visual observations. Assessment soil samples SS01 through SS08 were collected within the release extent at a depth of 0.5 feet bgs to assess the surficial soil within the release. Assessment soil samples SS09 through SS16 were collected at a depth of 0.5 feet bgs around release extent to confirm the lateral extent of the release. The soil samples were field screened for volatile organic compounds (VOCs) utilizing a calibrated photoionization detector (PID) and chloride Hach® chloride QuanTab® test strips. The release extent and soil sample locations were mapped utilizing a handheld Global Positioning System (GPS) unit and are depicted on Figure 2. Photographic documentation was completed during the Site visit and a photographic log is included in Appendix B.

The assessment soil samples were placed directly into pre-cleaned glass jars, labeled with the location, date, time, sampler name, method of analysis, and immediately placed on ice. The soil samples were transported under strict chain-of-custody procedures to Cardinal Laboratories (Cardinal) in Hobbs, New Mexico, for analysis of the following constituents of concern (COCs): BTEX following United States Environmental Protection Agency (EPA) Method 8021B; TPH-GRO, TPH-DRO, and TPH-oil range organics (ORO) following EPA Method 8015M/D; and chloride following Standard Method SM4500.

Laboratory analytical results for assessment samples SS01 through SS08, collected within the release extent, indicated TPH and/or chloride concentrations exceeded the Site Closure Criteria or reclamation requirements, where applicable. Laboratory analytical results for assessment soil samples SS09 through SS16, collected around the release extent, indicated all COC concentrations were compliant with the most stringent Table I Closure Criteria and confirmed the lateral extent of the release. Based on the laboratory analytical results, additional assessment activities were warranted to delineate the vertical extent of impacted soil within the release extent.



BTA Oil Producers, LLC Remediation Work Plan Rojo 10H-13H, 34H-37H

### **DELINEATION ACTIVITIES AND LABORATORY ANALYTICAL RESULTS**

On June 15, 2023 and June 16, 2023, Ensolum personnel returned to the Site to assess the vertical extent of impacted soil within the pasture release extent. Boreholes BH01 through BH06 were advanced via hand auger or backhoe at the location of assessment samples SS03 through SS08. Soil from the boreholes was field screened at 1-foot intervals for VOCs and chloride. Final depth of the boreholes was determined by field screening results indicating compliance with the most stringent Table I Closure Criteria. Field screening results and observations for the boreholes were logged on lithologic/soil sampling logs, which are included in Appendix C. The boreholes were advanced to depths ranging from 4 feet to 6 feet bgs. Discrete delineation samples were collected from the boreholes at depths ranging from 1-foot to 6 feet bgs. The soil samples were collected, handled and analyzed following the same procedures previously described. The delineation soil sample locations were mapped utilizing a handheld GPS unit and are depicted on Figure 3. Photographic documentation was completed during the Site visit and a photographic log is included in Appendix B.

Laboratory analytical results for the delineation soil samples collected from boreholes BH01, BH05, and BH06 indicated all COC concentrations were compliant with the Site Closure Criteria and reclamation requirements, where applicable. Laboratory analytical results and/or field screening results for the delineation soil samples collected from boreholes BH02, BH03, and BH04 indicated chloride concentrations exceeded the reclamation requirements in the top four feet of the pasture release. The final depth delineation samples, collected at depths ranging from 4 feet to 6 feet bgs, were compliant with the most stringent Table I Closure Criteria and defined the vertical extent of the pasture release. The laboratory analytical results are summarized in Table 1 and the complete laboratory analytical reports are included in Appendix D.

Based on visible staining in the release area, elevated field screening results, and laboratory analytical results for the assessment and delineation soil samples, additional remediation activities were warranted.

### PROPOSED REMEDIATION WORK PLAN

Laboratory analytical results for assessment samples SS01 through SS08 and delineation samples from boreholes BH02 through BH04 indicate soil containing elevated chloride concentrations is present across the 23,300 square foot release area to depths ranging from 1-foot to 4 feet bgs. As such, BTA proposes to complete the following remediation activities:

- Vertical delineation to below the Site Closure Criteria will be completed at three locations within the on-pad release extent. Proposed delineation locations BH07 through BH09 are shown on Figure 3. The delineation soil samples will be submitted for laboratory analysis of BTEX, TPH, and chloride.
- Impacted soil will be excavated from the release area based on laboratory analytical results for the assessment and delineation soil samples.
  - Excavation will proceed laterally until sidewall samples are compliant with the Site Closure Criteria in the on-pad release area and the reclamation requirements in the top four feet of the pasture release area.
  - Excavation will proceed vertically until floor samples are compliant with the Site Closure Criteria in the on-pad release area and the reclamation requirements in the top four feet of the pasture release area. If the excavation depth exceeds four feet bgs in the pasture, the Site Closure Criteria will be applied.



BTA Oil Producers, LLC Remediation Work Plan Rojo 10H-13H, 34H-37H

- Due to the estimated size of the excavation, BTA requests a variance for the frequency of excavation confirmation samples. BTA proposes to collect five-point composite samples at a sampling frequency of every 400 square feet from the floor of the excavation. The proposed sampling frequency would reduce the total number of floor samples from 117 samples to approximately 58 samples. Sidewall samples will be collected at a frequency of at least every 200 square feet.
  - The 5-point composite samples will be collected by placing five equivalent aliquots of soil into a 1-gallon, resealable plastic bag and homogenizing the samples by thoroughly mixing. The excavation samples will be submitted for laboratory analysis of BTEX, TPH, and chloride.
- The impacted soil will be transferred to a New Mexico approved landfill facility for disposal. The
  excavation will be backfilled and recontoured to match pre-existing conditions. The disturbed
  pasture area will be re-seeded with a landowner approved seed mixture.
- Following the delineation and excavation activities, BTA will provide NMOCD with a final report detailing the remediation activities and requesting closure.

BTA will complete the delineation and excavation activities within 90 days of the date of approval of this *Work Plan* by the NMOCD. BTA believes the scope of work described above meets the requirements set forth in 19.15.29 NMAC and is protective of human health, the environment, and groundwater. As such, BTA respectfully requests approval of this *Work Plan* from NMOCD. NMOCD Notifications are included in Appendix E and the Form C-141 is included in Appendix F.

If you have any questions or comments, please contact Ms. Tacoma Morrissey at (337) 257-8307 or tmorrissey@ensolum.com.

Sincerely, **Ensolum, LLC** 

Hadlie Green Project Geologist Aimee Cole

Senior Managing Scientist

cc: Kelton Beaird, BTA

CAML, LTD

## Appendices:

Figure 1 Site Receptor Map

Figure 2 Assessment Soil Sample Locations
Figure 3 Delineation Soil Sample Locations
Table 1 Soil Sample Analytical Results
Appendix A Referenced Well Records

Appendix B Photographic Log

Appendix C Lithologic / Soil Sampling Logs

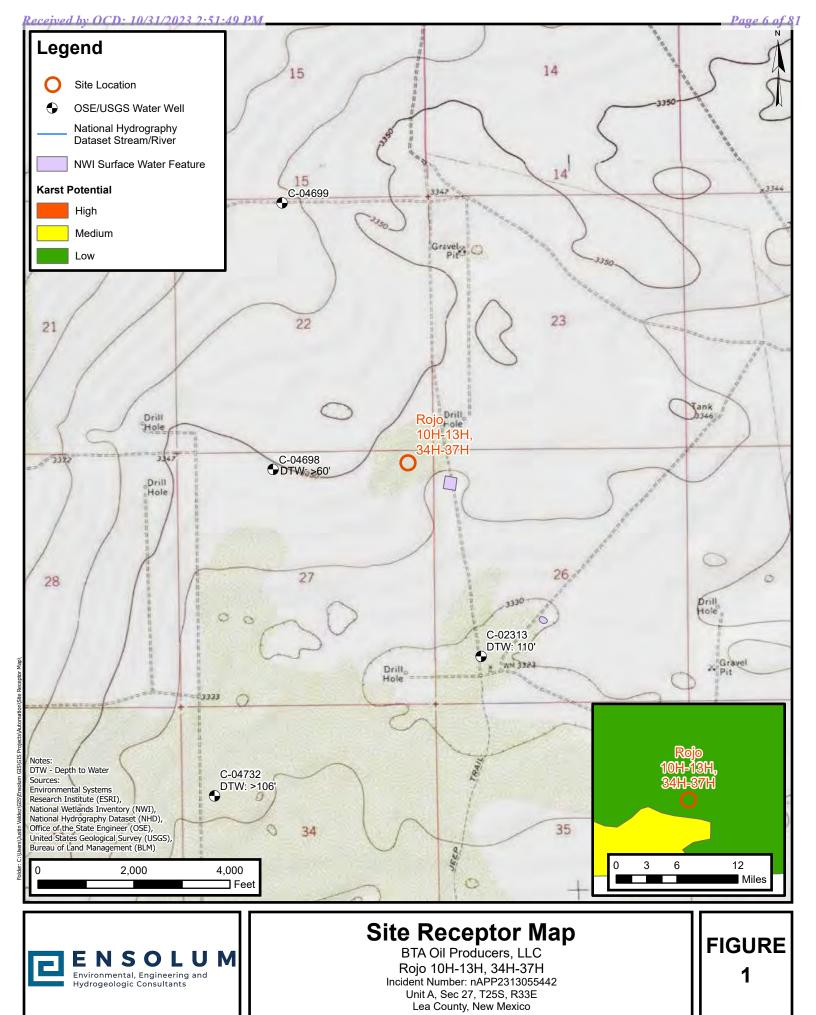
Appendix D Laboratory Analytical Reports & Chain-of-Custody Documentation

Appendix E Final C-141

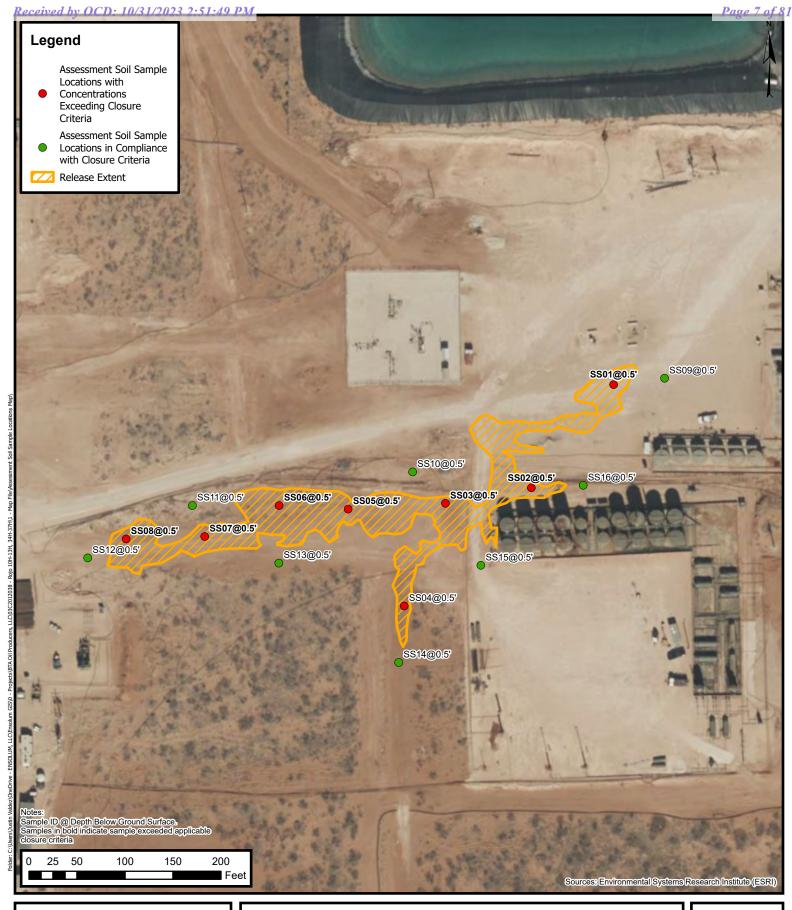




**FIGURES** 



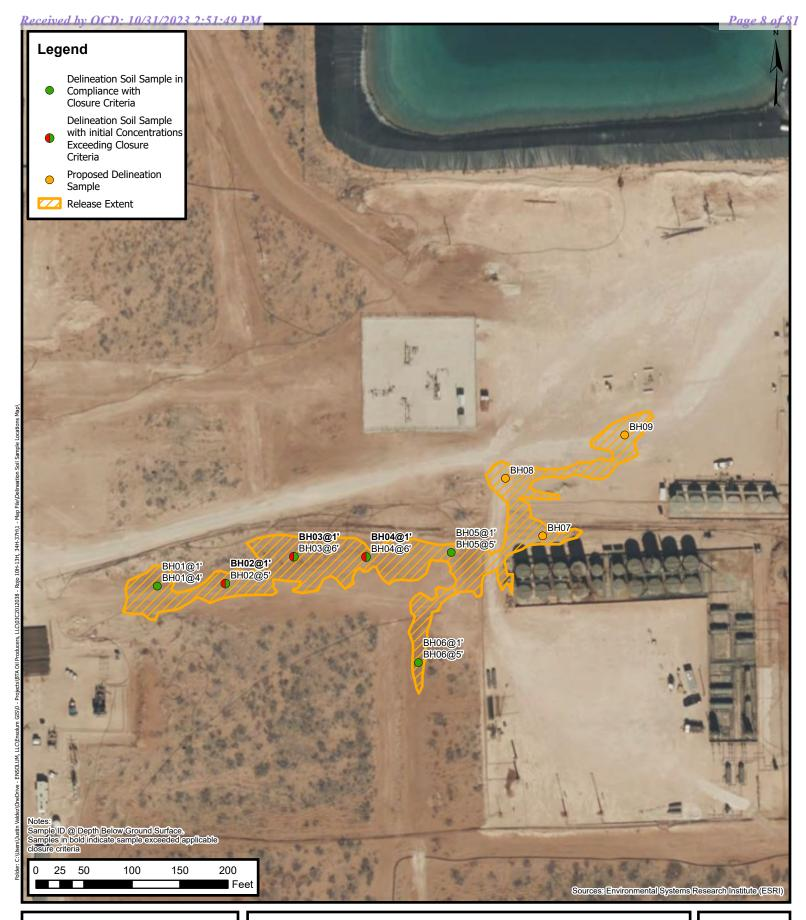
Released to Imaging: 2/16/2024 1:48:08 PM





# Assessment Soil Sample Locations BTA Oil Producers, LLC

BTA Oil Producers, LLC Rojo 10H-13H, 34H-37H Incident Number: nAPP2313055442 Unit A, Sec 27, T25S, R33E Lea County, New Mexico FIGURE 2



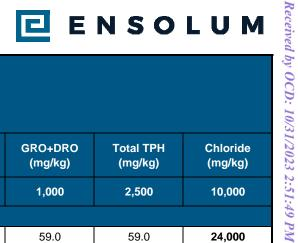


# **Delineation Soil Sample Locations**

BTA Oil Producers, LLC Rojo 10H-13H, 34H-37H Incident Number: nAPP2313055442 Unit A, Sec 27, T25S, R33E Lea County, New Mexico FIGURE 3



**TABLES** 



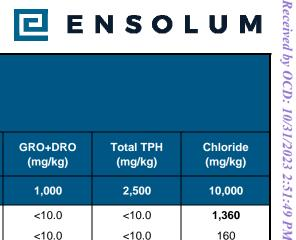
# TABLE 1

# **SOIL SAMPLE ANALYTICAL RESULTS**

Rojo 10H-13H, 34H-37H BTA Oil Produers, LLC

Lea County, New Mexico

Sample Designation	Date	Depth (feet bgs)	Benzene (mg/kg)	Total BTEX (mg/kg)	TPH GRO (mg/kg)	TPH DRO (mg/kg)	TPH ORO (mg/kg)	GRO+DRO (mg/kg)	Total TPH (mg/kg)	Chloride (mg/kg)
NMOCD Table I	Closure Criteria	(NMAC 19.15.29)	10	50	NE	NE	NE	1,000	2,500	10,000
Assessment Soil Samples										
SS01	05/19/2023	0.5	<0.050	<0.300	<10.0	58.7	<10.0	59.0	59.0	24,000
SS02	05/19/2023	0.5	<0.050	<0.300	<10.0	834	243	834	1,077	10,800
SS03*	05/19/2023	0.5	<0.050	<0.300	<10.0	85.9	49.2	86.0	134	18,800
SS04*	05/19/2023	0.5	<0.050	<0.300	<10.0	49.4	26.6	49.0	76.0	14,000
SS05*	05/19/2023	0.5	<0.050	<0.300	<10.0	416	102	416	518	9,460
SS06*	05/19/2023	0.5	<0.050	<0.300	<10.0	21.5	20.2	22.0	42.0	22,000
SS07*	05/19/2023	0.5	<0.050	<0.300	<10.0	14.8	<10.0	15.0	15.0	20,400
SS08*	05/19/2023	0.5	<0.050	<0.300	<10.0	18.0	<10.0	18.0	18.0	15,200
SS09	05/19/2023	0.5	<0.050	<0.300	<10.0	<10.0	<10.0	<10.0	<10.0	240
SS10*	05/19/2023	0.5	<0.050	<0.300	<10.0	<10.0	<10.0	<10.0	<10.0	32.0
SS11*	05/19/2023	0.5	<0.050	<0.300	<10.0	<10.0	<10.0	<10.0	<10.0	16.0
SS12*	05/19/2023	0.5	<0.050	<0.300	<10.0	<10.0	<10.0	<10.0	<10.0	<16.0
SS13*	05/19/2023	0.5	<0.050	<0.300	<10.0	<10.0	<10.0	<10.0	<10.0	16.0
SS14*	05/19/2023	0.5	<0.050	<0.300	<10.0	<10.0	<10.0	<10.0	<10.0	48.0
SS15	05/19/2023	0.5	<0.050	<0.300	<10.0	<10.0	<10.0	<10.0	<10.0	224
SS16	05/19/2023	0.5	<0.050	<0.300	<10.0	<10.0	<10.0	<10.0	<10.0	48.0
				Deli	neation Soil Sam	ples				
BH01*	06/16/2023	1	< 0.050	<0.300	<10.0	<10.0	<10.0	<10.0	<10.0	64.0
BH01A	06/16/2023	4	< 0.050	<0.300	<10.0	<10.0	<10.0	<10.0	<10.0	496
BH02*	06/15/2023	1	<0.050	<0.300	<10.0	<10.0	<10.0	<10.0	<10.0	1,940
BH02A	06/16/2023	5	< 0.050	<0.300	<10.0	<10.0	<10.0	<10.0	<10.0	32.0
BH03*	06/15/2023	1	<0.050	<0.300	<10.0	<10.0	<10.0	<10.0	<10.0	3,320
BH03A	06/16/2023	6	<0.050	<0.300	<10.0	<10.0	<10.0	<10.0	<10.0	32.0



# TABLE 1

## SOIL SAMPLE ANALYTICAL RESULTS

Rojo 10H-13H, 34H-37H

BTA Oil Produers, LLC

Lea County, New Mexico

	= <b>-</b> ;									
Sample Designation	Date	Depth (feet bgs)	Benzene (mg/kg)	Total BTEX (mg/kg)	TPH GRO (mg/kg)	TPH DRO (mg/kg)	TPH ORO (mg/kg)	GRO+DRO (mg/kg)	Total TPH (mg/kg)	Chloride (mg/kg)
NMOCD Table I Closure Criteria (NMAC 19.15.29)			10	50	NE	NE	NE	1,000	2,500	10,000
BH04*	06/15/2023	1	<0.050	<0.300	<10.0	<10.0	<10.0	<10.0	<10.0	1,360
BH04A	06/16/2023	6	<0.050	<0.300	<10.0	<10.0	<10.0	<10.0	<10.0	160
BH05*	06/15/2023	1	<0.050	<0.300	<10.0	<10.0	<10.0	<10.0	<10.0	224
BH05A	06/15/2023	5	<0.050	<0.300	<10.0	<10.0	<10.0	<10.0	<10.0	336
BH06*	06/15/2023	1	<0.050	<0.300	<10.0	<10.0	<10.0	<10.0	<10.0	592
BH06A	06/16/2023	5	<0.050	<0.300	<10.0	<10.0	<10.0	<10.0	<10.0	48.0

#### Notes:

bgs: below ground surface mg/kg: milligrams per kilogram

NMOCD: New Mexico Oil Conservation Division

NMAC: New Mexico Administrative Code

BTEX: Benzene, Toluene, Ethylbenzene, and Xylenes

TPH: Total Petroleum Hydrocarbon

GRO: Gasoline Range Organics DRO: Diesel Range Organics ORO: Oil Range Organics

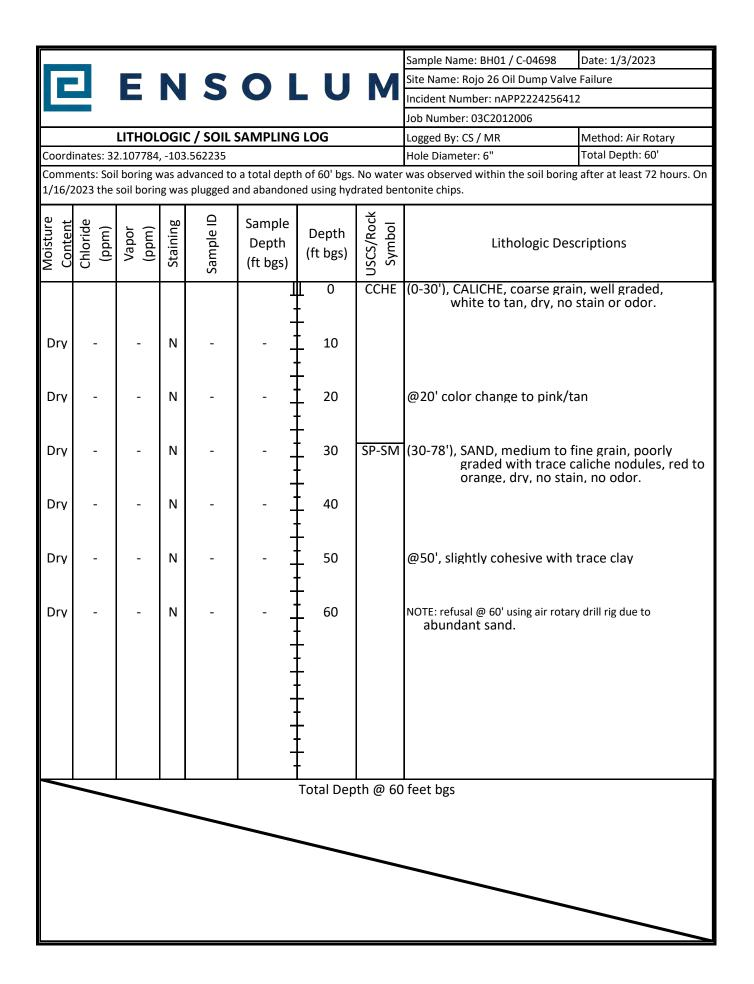
Concentrations in **bold** exceed the NMOCD Table I Closure Criteria or reclamation standard where applicable.

\* indicates sample was collected in area to be reclaimed after remediation is complete; reclamation standard in the top 4 feet is 600 mg/kg for chloride and 100 mg/kg for TPH.



**APPENDIX A** 

Referenced Well Records





# WELL PLUGGING PLAN OF OPERATIONS



Version: July 31, 2019 Page 1 of 5

NOTE: A Well Plugging Plan of Operations shall be filed with and accepted by the Office of the State Engineer prior to plugging. This form may be used to plug a single well, or if you are plugging multiple monitoring wells on the same site using the same plugging methodology.

Alert! Your well may be eligible to participate in the Aquifer Mapping Program (AMP)-NM Bureau of Geology geoinfo.nmt.edu/resources/water/cgmn/if within an area of interest and meets the minimum construction requirements, such as there is still water in your well, and the well construction reflected in a well record and log is not compromised, contact AMP at 575-835-5038 or -6951, or by email nmbg-waterlevels@nmt.edu, prior to completing this prior form. Showing proof to the OSE that your well was accepted in this program, may delay the plugging of your well until a later date.

L FII	LING FEE: There is no fil	ing fee for this form.					
	ENERAL / WELL OWN	JACO KALL I	k here if proposing o				
Existi Name	ing Office of the State En	gineer POD Number Producers, LLC	r (Well Number)	for well to be	plugged: BH	01 C-1	4698-
	ng address: 104 S. Pecos			Co	ounty:		
	Midland		State:	TX		Zip code?	9701
Phone	number: 432-682-3753		E-mai	: bhall@btaoil.	com		
	VELL DRILLER INFOR						
Well I	Driller contracted to provid	e plugging services:	West Texas Dril	ling Services			
	Mexico Well Driller Licens			Expir	ration Date: 1	0/31/2023	
1)	GPS Well Location:  Reason(s) for plugging	Latitude:3 Longitude:3 well(s):	deg,deg,deg,				
3)	Was well used for any t what hydrogeologic pa water, authorization fro	rameters were moni	tored. If the w	ell was used to	monitor cont	aminated or p	m to detail
4)	Does the well tap brack including analytical res			water? NA	If yes,	provide additi	onal detail,
5)	Static water level:	>100 feet belo	w land surface /	feet above land	surface (circ	le one) 7 2023	PMG150
6)	Depth of the well:	110feet				WD-08 Well P	

7)	Inside diameter of innermost casing:inches.
8)	Casing material: Temporary PVC SCF 40
9)	The well was constructed with:  an open-hole production interval, state the open interval:  a well screen or perforated pipe, state the screened interval(s):  NA
10)	What annular interval surrounding the artesian casing of this well is cement-grouted?
11)	Was the well built with surface casing? No If yes, is the annulus surrounding the surface casing grouted or otherwise sealed? If yes, please describe:
12)	Has all pumping equipment and associated piping been removed from the well?If not, describe remaining equipment and intentions to remove prior to plugging in Section VII of this form.
v D	ESCRIPTION OF PLANNED WELL PLUGGING: If plugging method differs between multiple wells on same site, a separate form must be completed for each method.
Also, it	Describe the method by which cement grout shall be placed in the well, or describe requested plugging methodology proposed for the well:  The temporary 2" we;; material will be removed. If no water is encountered, drill cuttings will be used to ten feet below ground surface (bgs) and plugged using hydrated bentonite. If groundwater is encountered the boring will be plugged, tremie from bottom to a slurry of Portland Type I/II Neat cement in lifts.
2)	Will well head be cut-off below land surface after plugging? NA
VI. I	PLUGGING AND SEALING MATERIALS:
Note:	The plugging of a well that taps poor quality water may require the use of a specialty cement or specialty sealant. Attach a copy of the batch mix rec he cement company and/or product description for specialty cement mixes or any sealant that deviates from the list of OSE approved sealants.
1)	For plugging intervals that employ cement grout, complete and attach Table A.
2)	For plugging intervals that will employ approved non-cement based sealant(s), complete and attach Table B.
3)	Theoretical volume of grout required to plug the well to land surface: 287
4)	Type of Cement proposed: Type I/II
5)	Proposed cement grout mix: <6.0gallons of water per 94 pound sack of Portland cement.
6)	Will the grout be:batch-mixed and delivered to the site  Xmixed on site

WD-08 Well Plugging Plan Version: July 31, 2019 Page 2 of 5

7)	Grout additives requested, and percent l	by dry weight relative to cement:	
	NA		
8)	Additional notes and calculations:		
,	NA		
			1
VII.	ADDITIONAL INFORMATION: List a	additional information below, or on separate sheet	(s):
NA			
	CICNATURE.		
	SIGNATURE: BOB HALL		W-II Diversion Dien of
Opera		say that I have carefully read the foregoing thereof; that I am familiar with the rules and regu	lations of the State
Engin	eer pertaining to the plugging of wells and	will comply with them, and that each and all of the	ne statements in the Well
Plugg	ing Plan of Operations and attachments are	e true to the best of my knowledge and belief.	
		Be Hall	01/09/2023
		Signature of Applicant	Date
IX. A	CTION OF THE STATE ENGINEER:		
This \	Well Plugging Plan of Operations is:		
	Approved subject to the attacl		M JAN 17 2023 MG 50
	Not approved for the reasons	the lands of the lates	
		th _	0
	Witness my hand and official seal this	20 day of January	, 2023
		Mike A. Narnhap. E., New M	exico State Engineer
	THE STATE	By: K. Parekh	
	18 00 M (3)	KASHYAP (	AREKH
			M.I
	3 2	w . K	WD-08 Well Plugging Plan
			Version: July 31, 2019 Page 3 of 5

TABLE A - For plugging intervals that employ cement grout. Start with deepest interval.

	Interval 1 – deepest	Interval 2	Interval 3 - most shallow
			Note: if the well is non-artesian and breaches only one aquifer, use only this column.
Top of proposed interval of grout placement (ft bgl)	NA	NA	0
Bottom of proposed interval of grout placement (ft bgl)	NA	NA	100
Theoretical volume of grout required per interval (gallons)	NA	NA	287
Proposed cement grout mix gallons of water per 94-lb. sack of Portland cement	NA	NA	<6.0
Mixed on-site or batch- mixed and delivered?	NA	NA	onsite
Grout additive 1 requested	NA	NA	NA
Additive 1 percent by dry weight relative to cement	NA	NA	NA
Grout additive 2 requested	NA	NA O	<b>NA</b> SE DII JAN 17 2023 №3:50
Additive 2 percent by dry weight relative to cement	NA	NA	NA

WD-08 Well Plugging Plan Version: July 31, 2019 Page 4 of 5

TABLE B - For plugging intervals that will employ approved non-cement based sealant(s). Start with deepest interval.

	Interval 1 – deepest	Interval 2	Interval 3 – most shallow
			Note: if the well is non-artesian and breaches only one aquifer, use only this column.
Top of proposed interval of sealant placement (ft bgl)	NA	NA	0
Bottom of proposed sealant of grout placement (ft bgl)	NA	NA	10
Theoretical volume of sealant required per interval (gallons)	NA	NA	26
Proposed abandonment sealant (manufacturer and trade name)	NA	NA	Bariod Hole Plug

OSE DIT JAN 17 2023 MS:51.

WD-08 Well Plugging Plan Version: July 31, 2019 Page 5 of 5



# STATE OF NEW MEXICO OFFICE OF THE STATE ENGINEER ROSWELL

1900 West Second St. Roswell, New Mexico 88201

Phone: (575) 622-6521 Fax: (575) 623- 8559

Applicant has identified wells, listed below, to be plugged. West Texas Drilling Services (WD-1184) will perform the plugging.

Permittee: BTA Oil Producers, LLC NMOSE Permit Number: C-4698-POD1

NMOSE File	Casing diameter (inches)	Well depth (feet bgl)	Approximate static water level (feet bgl)	Latitude	Longitude
C-4698-POD1	2.0 (Soil Boring)	110	100	32° 6' 28.0224"	103° 33' 44.046''

# Specific Plugging Conditions of Approval for Well located in Lea County, New Mexico.

- 1. Water well drilling and well drilling activities, including well plugging, are regulated under 19.27.4 NMAC, which requires any person engaged in the business of well drilling within New Mexico to obtain a Well Driller License issued by the New Mexico Office of the State Engineer (NMOSE). Therefore, the firm of a New Mexico licensed Well Driller shall perform the well plugging.
- **2. Ground Water encountered:** The total Theoretical volume of sealant required for abandonment of soil boring well is approximately 17.94 gallons. Total minimum volume of necessary sealant shall be calculated upon sounding the actual pluggable depth of well, which is estimated at 110 feet.
- 3. Dry Hole: The total Theoretical volume of sealant required for abandonment of soil boring well is approximately 1.63 gallons. Total minimum volume of necessary sealant shall be calculated upon sounding the actual pluggable depth of well, which is estimated at 10 feet.
- **4. Ground Water encountered:** Type I/II Portland cement mixed with 5.2 to 6.0 gallons of fresh water per 94-lb sack of cement is approved for the plugging the well.
- 5. Dry Hole: (a) Drill cuttings up to ten feet of land surface. (b) 10 feet to 0 feet Hydrated bentonite. The bentonite shall be hydrated separately with its required increments of water prior to being mixed into the cement slurry.

- 6. Sealant shall be placed by pumping through a tremie pipe extended to near well bottom and kept below top of the slurry column as the well is plugged from bottom-upwards in a manner that displaces the standing water column upwards from below. Tremie pipe may be pulled as necessary to retain minimal submergence in the advancing column of sealant.
- 7. Should cement "shrinks-back" occur in the well, use of a tremie for topping off is required for cement placement deeper than 20 feet below land surface or if water is present in the casing. The approved sealant for topping off is identified in condition 3. and 4. of these Specific Conditions of Approval.
- 8. Any open annulus encountered surrounding the casing shall also be sealed by the placement of the approved sealant. When plugging shallow wells with no construction or environmental concerns, and if the well record on a well to be plugged shows a proper 20-foot annular seal, a plugging plan can propose the use of clean fill material to a nominal 30 feet bgs, then placing an OSE approved sealant to surface. Lacking that information, we would require an excavation of at least 2-feet which shall then be filled in its entirety with sealant to surface.
- 9. Should the NMED, or another regulatory agency sharing jurisdiction of the project authorize, or by regulation require a more stringent well plugging procedure than herein acknowledged, the more-stringent procedure should be followed. This, in part, includes provisions regarding pre-authorization to proceed, contaminant remediation, inspection, pulling/perforating of casing, or prohibition of free discharge of any fluid from the borehole during or related to the plugging process.
- 10. NMOSE witnessing of the plugging of the soil boring will not be required.
- 11. Any deviation from this plan must obtain an approved variance from this office prior to implementation.
- 12. A Well Plugging Record itemizing actual abandonment process and materials used shall be filed with the State Engineer within 30 days after completion of well plugging. For the plugging record, please resurvey coordinate location for well and note coordinate system for GPS unit. Please attach a copy of these plugging conditions.

The NMOSE Well Plugging Plan of Operations is hereby approved with the aforesaid conditions applied.

Witness my hand and seal this 20th day of January 2023

Mike A. Hamman, P.E. State Engineer

K. Parek

By:

Kashyap Parekh Water Resources Manager I





Mike A. Hamman, P.E.

State Engineer

DISTRICT II

1900 West Second St. Roswell, New Mexico 88201 Phone: (575) 622-6521 Fax: (575) 623-8559

January 20, 2023

BTA Oil Producers, LLC 104 S. Pecos Street Midland, TX 79701

RE: Well Plugging Plan of Operations for well no. C-4698-POD1

# Greetings:

Enclosed is your copy of the Well Plugging Plan of Operations for the above referenced well subject to the attached Conditions of Approval. The proposed method of operation is found to be acceptable and in accordance with the Rules and Regulations Governing Well Driller Licensing; Construction, Repair and Plugging of Wells 19.27.4 NMAC adopted June 30, 2017 by the State Engineer. subject to the attached Conditions of Approval.

Well Plugging Plan of Operations form (WD-08) has been updated. Current form can be found on the OSE website at the following link <a href="https://www.ose.state.nm.us/Statewide/wdForms.php">https://www.ose.state.nm.us/Statewide/wdForms.php</a>.

Within 30 days after the well is plugged, the well driller is required to file a complete plugging record with the OSE and the permit holder.

Sincerely,

Kashyap Parekh

Water Resources Manager I



**APPENDIX B** 

Photographic Log



## **Photographic Log**

BTA Oil Producers, LLC Rojo 10H-13H, 34H-37H nAPP2313055442





Date: 5/17/2023 Photograph: 1

Description: Point of release

View: Northwest

Photograph: 2 Date: 5/17/2023

Description: Soil staining in release footprint

View: West



Photograph: 3

Description: Delineation activities

View: East



Photograph: 4 Date: 6/16/2023

Description: Delineation activities

View: South



APPENDIX C

Lithologic Soil Sampling Logs

								Sample Name: BH01	Date: 6/16/2023	
7							B.4	Site Name: Roio 10H-13H 34H-3	7H	
		E	N	5	OI	_ U	M	Site Name: Rojo 10H-13H, 34H-3 Incident Number: nAPP23130554	142	
-								Job Number: 03C2012038		
<b>l</b>		LITHO	OGI	C / SOIL S	SAMPLING	LOG		Logged By: Ronni Hayes	Method: Excavator	
Coord				03.5546914				Hole Diameter: 3'	Total Depth:	
						hloride Tes	t Strips an		pectively. Chloride test performed with	
						rection fact	or include		·	
Moisture	Chloride (ppm)	Vapor (ppm)	Staining	Sample ID	Sample Depth (ft bgs)	Depth (ft bgs)	USCS/Rock Symbol	Lithologi	ic Descriptions	
M M	<173.8  212  <173,8	1.8	St Z Z Z Z Z Z St	BH01A BH01B BH01C	(ft bgs)  I	0 - 1 - 2 - 3 - 4	SP-SM SAA SP-GP	SAND, poorly sorted, low peness, reddish brown  SAA  SAND, poorly sorted sand velow cohesiveness, light brown  SAA  Refusal at 4ft bgs TD at 4 ft bgs	with abundant limestone	
					- - - - - - - - - - - - - - - - - - -					

_									1	
-					_			Sample Name: BH02	Date: 6/16/23	
		F	N	S		U	M	Site Name: Rojo 10H-13H, 34H-37		
						Incident Number: nAPP2313055442				
								Job Number: 03C2012038		
					AMPLING	LOG		Logged By: Ronni Hayes	Method: Excavator	
				03.554510				Hole Diameter: 3'	Total Depth:	
			_			-	I PID for chloride and vapor, respect on factor included.	ctively. Chloride test		
Moisture Content	Chloride (ppm)	Vapor (ppm)	Staining	Sample ID	Sample Depth (ft bgs)	Depth (ft bgs)	USCS/Rock Symbol	Lithologic Des	criptions	
					Щ	0				
М	2783	11.2	Ν	BH02	1 _	- - - _ 1 -	SP-SM	SAND, poorly sorted, low pla ness, reddish brown	asticity, low cohesive-	
М	2548	11.7	N	BH02A	2	_ 2	SAA	SAA		
Μ	2604	6.2	Ν	вно2в	3 _	- - - 3 -	SP-GP	SAND, poorly sorted sand will low cohesiveness, light brow		
М	952	3.4	N	BH02C	4	4	SAA	SAA		
M	<173.8		<b>N</b>	BH02D	5			CALICHE, abundant limestor ness, low plasticity, pale tan Refusal at 5 ft bgs	•	

	Sample Name: BH03 Date: 6/16/23		
ENSOLUM	Site Name: Rojo 10H-13H, 34H-37H		
E I 3 O L O M	Incident Number: nAPP2313055442		
	Job Number: 03C2012038		
LITHOLOGIC / SOIL SAMPLING LOG	Logged By: Ronni Hayes	Method: Excavator	
Coordinates: 32.1084193, -103.5542732	Hole Diameter: 3' Total Depth:		

Comments: Field screening conducted with HACH Chloride Test Strips and PID for chloride and vapor, respectively. Chloride test performed with 1:4 dilution factor of soil to distilled water. 40% correction factor included.

with 1	:4 dilution fact	tor of soil	to di	stilled wat	er. 40% corr	ection factor	rincluded	•
Moisture Content	Chloride (ppm)	Vapor (ppm)	Staining	Sample ID	Sample Depth (ft bgs)	Depth (ft bgs)	USCS/Rock Symbol	Lithologic Descriptions
M	1,215.2	2.8	N	вноз	1 - 1	0	SP-SM	SAND, poorly sorted, low plasticity, low cohesiveness, reddish brown
М	3,432.8	6.4	N	вноза	2	2		SAA
М	1,741.60	2.4	N	внозв	3 - -	3		SAND, poorly sorted sand with abundant limestone low cohesiveness, light brown
М	1,864.80	1.7	N	внозс	4 _	4 - 4	SAA	SAA
М	2,548	1.3	N	BH03D	5 - -	- 5 -	SAA	SAA
M	448	1	Z	BH03E	6 -	6		CALICHE, abundant limestone gravel, low cohesiveness, low plasticity, pale tan  Refusal at 6 ft bgs  TD at 6 ft bgs

								Sample Name: BH04	Date: 6/16/23			
	7							Site Name: Rojo 10H-13H, 34H-3				
	<b>-</b>		V	5	O L	. U	M	· ·				
			_					Incident Number: nAPP2313055442 Job Number: 03C2012038				
	1.1	TUOLO	CIC	/ COIL CA	MPLING	100						
CI					AIVIPLING	Logged By: Ronni Hayes						
Coordinates: 32.1084139, -103.5540414  Comments: Field screening conducted with HACH Chloride Test Strips and PI								Hole Diameter: 3'	Total Depth:			
		_					•	actor included.	vely. Chioride test			
Moisture Content	Chloride (ppm)	Vapor (ppm)	Staining	Sample ID	Sample Depth (ft bgs)	Depth (ft bgs)	USCS/Rock Symbol	Lithologic De:	scriptions			
M	1,864.0	8.2	N	BH04	1 1 -	1	SP-SM	SAND, poorly sorted, low p ness, reddish brown	lasticity, low cohesive-			
М	1,741.0	6.2	N	BH04A	2 -	2	SAA	SAA				
М	3,432.00	2.9	N	BH04B	3 _	3	SP-GP	SAND, poorly sorted sand v low cohesiveness, light bro	vith abundant limestone wn			
М	1,310.40	1.8	N	BH04C	4 _	4	SAA	SAA				
М	661	1.4	N	BH04D	5 <u> </u>	5 -	SAA	SAA				
М	319.2	1.1	N	вно4Е	6	6	CCHE	CALICHE, abundant limesto ness, low plasticity, pale tai				
						8 - 8 - 9 - 10 - 11		Refusal at 6 ft bgs TD at 6 ft bgs				

Sample   Depth   Cit bgs   D									Sample Name: BH05	Date: 6/16/23			
LITHOLOGIC / SOIL SAMPLING LOG   Logged By: Ronni Hayes   Method: Excavator			_			•							
LITHOLOGIC / SOIL SAMPLING LOG   Logged By: Ronni Hayes   Method: Excavator		<b>.</b>	= [	V	5	O L	. U	M	·				
LITHOLOGIC / SOIL SAMPLING LOG  Coordinates: 32.1084317, -103.5537033  Hole Diameter: 3' Total Depth:  Comments: Field screening conducted with HACH Chloride Test Strips and PID for chloride and vapor, respectively. Chloride test performed with 1.4 dilution factor of soil to distilled water. 40% correction factor included.  By 14 9				_						12			
Coordinates: 32.1084317, -103.5537033  Hole Diameter: 3' Total Depth: Comments: Field screening conducted with HACH Chloride Test Strips and PID for chloride and vapor, respectively. Chloride test performed with 1:4 dilution factor of soil to distilled water. 40% correction factor included.    Part   P		- 11	THOLO	CIC	/ SOIL SA	MDLING	06			Mathadi Evasyatar			
Comments: Field screening conducted with HACH Chloride Test Strips and PID for chloride and vapor, respectively. Chloride test performed with 1:4 dilution factor of soil to distilled water. 40% correction factor included.    Part   P	Coord					NIVIPLING L	.00						
with 1:4 dilution factor of soil to distilled water. 40% correction factor included.    Part   Part										· ·			
M 604.8 3.0 N BH05 1 1 1 SP-SM SAND, poorly sorted, low plasticity, low cohesiveness, reddish brown  M <173.8 1.7 N BH05A 2 2 SP-GP SAND, poorly sorted sand with abundant limestone low cohesiveness, light brown  M <173.8 3.1 N BH05B 3 3 3 SAA SAA  M 604.8 0.3 N BH05C 4 4 5 AA SAA  M 498 2.4 N BH05D 5 5 CCHE CALICHE, abundant limestone gravel, low cohesiveness, low plasticity, pale tan Refusal at 5 ft bgs			_				• • •	y. emonde test performed					
M 604.8 3.0 N BH05 1 1 SP-SM SAND, poorly sorted, low plasticity, low cohesiveness, reddish brown  M <173.8 1.7 N BH05A 2 2 SP-GP SAND, poorly sorted sand with abundant limestone low cohesiveness, light brown  M <173.8 3.1 N BH05B 3 3 3 SAA SAA  M 604.8 0.3 N BH05C 4 4 SAA SAA  M 498 2.4 N BH05D 5 5 CCHE CALICHE, abundant limestone gravel, low cohesiveness, low plasticity, pale tan Refusal at 5 ft bgs	Moisture Content	Chloride (ppm)	Vapor (ppm)	Staining	Sample ID	Depth	(ft bgs)	USCS/Rock Symbol	Lithologic Descriptions				
7	M M	<173.8 <173.8 604.8	1.7 3.1 0.3	Z Z Z	BH05A BH05B BH05C	2	1	SP-SM SP-GP SAA SAA	ness, reddish brown  SAND, poorly sorted sand w low cohesiveness, light brov  SAA  SAA  CALICHE, abundant limestor ness, low plasticity, pale tan  Refusal at 5 ft bgs	ith abundant limestone vn ne gravel, low cohesive-			

								Sample Name: BH06	Date: 6/16/23					
		= N		6	O L	M	Site Name: Rojo 10H-13H, 34H-37H							
				9	O L			Site Name: Rojo 10H-13H, 34H-37H Incident Number: nAPP2313055442						
								Job Number: 03C2012038						
	LI	THOLO	GIC	/ SOIL SA	MPLING I	.OG		Logged By: Ronni Hayes Method: Excavator						
Coordi	inates: 32.10	81156, -1	L03.5	538520				Hole Diameter: 3' Total Depth:						
Comments: Field screening conducted with HACH Chloride Test Strips and PID with 1:4 dilution factor of soil to distilled water. 40% correction factor included									vely. Chloride test performed					
Moisture Content	Chloride (ppm)	Vapor (ppm)	Staining	Sample ID	Sample Depth (ft bgs)	Depth (ft bgs)	USCS/Rock Symbol	Lithologic I	Descriptions					
M	1,310.0	5.6	N	вн06	1 - 1 _	0	SP-SM	SAND, poorly sorted, low	olasticity, low cohesive-					
М	1,192.00	3.8	N	вно6А	2 <u>-</u>	- - _ 2	SAA	ness, reddish brown SAA						
М	448	2.7	N	вно6в	3 -	- - 3 -	SP-GP	SAND, poorly sorted sand low cohesiveness, light bro	sorted sand with abundant limestone less, light brown					
М	<173.8	2.3	N	вно6С	4 _	- - 4	SAA	SAA						
М	<173.8	1.3	N	BH06D	5 <u> </u>	5 5	ССНЕ	CALICHE, abundant limestone gravel, low cohesive ness, low plasticity, pale tan						
					- -	- - -		Refusal at 5 ft bgs TD at 5 ft bgs						



APPENDIX D

Laboratory Analytical Reports & Chain of Custody Documentation



May 24, 2023

HADLIE GREEN
ENSOLUM
3122 NATIONAL PARKS HWY
CARLSBAD, NM 88220

RE: ROJO 10H - 13H, 34H - 37H

Enclosed are the results of analyses for samples received by the laboratory on 05/19/23 9:30.

Cardinal Laboratories is accredited through Texas NELAP under certificate number T104704398-22-15. Accreditation applies to drinking water, non-potable water and solid and chemical materials. All accredited analytes are denoted by an asterisk (\*). For a complete list of accredited analytes and matrices visit the TCEQ website at <a href="https://www.tceq.texas.gov/field/ga/lab\_accred\_certif.html">www.tceq.texas.gov/field/ga/lab\_accred\_certif.html</a>.

Cardinal Laboratories is accreditated through the State of Colorado Department of Public Health and Environment for:

Method EPA 552.2 Haloacetic Acids (HAA-5)
Method EPA 524.2 Total Trihalomethanes (TTHM)
Method EPA 524.4 Regulated VOCs (V1, V2, V3)

Accreditation applies to public drinking water matrices.

Celey D. Keine

This report meets NELAP requirements and is made up of a cover page, analytical results, and a copy of the original chain-of-custody. If you have any questions concerning this report, please feel free to contact me.

Sincerely,

Celey D. Keene

Lab Director/Quality Manager



### Analytical Results For:

ENSOLUM HADLIE GREEN 3122 NATIONAL PARKS HWY CARLSBAD NM, 88220 Fax To:

Received: 05/19/2023 Reported: 05/24/2023

Project Name: ROJO 10H - 13H, 34H - 37H

Project Number: 03C2012038

Project Location: BTA - (32.108028-103.553151) LEA CO

Sampling Date: 05/17/2023

Sampling Type: Soil

Sampling Condition: Cool & Intact
Sample Received By: Tamara Oldaker

### Sample ID: SS 01 0.5' (H232550-01)

BTEX 8021B	mg/kg		Analyzed By: JH/						
Analyte	Result	Reporting Limit	Analyzed	Method Blank	BS	% Recovery	True Value QC	RPD	Qualifier
Benzene*	<0.050	0.050	05/21/2023	ND	2.06	103	2.00	5.34	
Toluene*	<0.050	0.050	05/21/2023	ND	2.10	105	2.00	6.29	
Ethylbenzene*	<0.050	0.050	05/21/2023	ND	2.03	101	2.00	6.49	
Total Xylenes*	<0.150	0.150	05/21/2023	ND	6.30	105	6.00	6.11	
Total BTEX	<0.300	0.300	05/21/2023	ND					
Surrogate: 4-Bromofluorobenzene (PID	104	% 71.5-13	4						
Chloride, SM4500CI-B	mg,	/kg	Analyze	d By: AC					
Analyte	Result	Reporting Limit	Analyzed	Method Blank	BS	% Recovery	True Value QC	RPD	Qualifier
Chloride	24000	16.0	05/22/2023	ND	400	100	400	3.92	
TPH 8015M	mg,	/kg	Analyze	d By: MS					
Analyte	Result	Reporting Limit	Analyzed	Method Blank	BS	% Recovery	True Value QC	RPD	Qualifier
GRO C6-C10*	<10.0	10.0	05/19/2023	ND	208	104	200	25.2	
DRO >C10-C28*	58.7	10.0	05/19/2023	ND	212	106	200	21.4	
EXT DRO >C28-C36	<10.0	10.0	05/19/2023	ND					
Surrogate: 1-Chlorooctane	112	% 48.2-13	4						
Surrogate: 1-Chlorooctadecane	112	% 49.1-14	8						

A ... - I. ... - d D. ... 311 /

Cardinal Laboratories \*=Accredited Analyte

PLEASE NOTE: Liability and Damages. Cardinal's liability and client's exclusive remedy for any claim arising, whether based in contract or tort, shall be limited to the amount paid by client for analyses. All claims, including those for negligence and any other cause whistoever shall be deemed waived unless made in writing and received by Cardinal within thirty (30) days after completion of the applicable service. In no event shall Cardinal be liable for incidental or consequential damages, including, without limitation, business interruptions, loss of use, or loss of profits incurred by client, its subsidiaries, affiliates or successors arising out of or related to the performance of the services hereunder by Cardinal, regardless of whether such claim is based upon any of the above stated reasons or otherwise. Results relate only to the samples identified above. This report shall not be reproduced except in full with written approval of Cardinal Laboratories.

Celey D. Keene



05/17/2023

Cool & Intact

Tamara Oldaker

Soil

### Analytical Results For:

**ENSOLUM** HADLIE GREEN 3122 NATIONAL PARKS HWY CARLSBAD NM, 88220 Fax To:

Received: 05/19/2023 Reported:

Sampling Date: 05/24/2023 Sampling Type:

Sampling Condition:

Sample Received By:

Project Name: ROJO 10H - 13H, 34H - 37H Project Number: 03C2012038

Project Location: BTA - (32.108028-103.553151) LEA CO

### Sample ID: SS 02 0.5' (H232550-02)

BTEX 8021B	mg,	'kg	Analyze	d By: JH/					
Analyte	Result	Reporting Limit	Analyzed	Method Blank	BS	% Recovery	True Value QC	RPD	Qualifier
Benzene*	<0.050	0.050	05/21/2023	ND	2.06	103	2.00	5.34	
Toluene*	< 0.050	0.050	05/21/2023	ND	2.10	105	2.00	6.29	
Ethylbenzene*	< 0.050	0.050	05/21/2023	ND	2.03	101	2.00	6.49	
Total Xylenes*	<0.150	0.150	05/21/2023	ND	6.30	105	6.00	6.11	
Total BTEX	<0.300	0.300	05/21/2023	ND					
Surrogate: 4-Bromofluorobenzene (PID	102	% 71.5-13	4						
Chloride, SM4500Cl-B	mg/kg		Analyzed By: AC						
Analyte	Result	Reporting Limit	Analyzed	Method Blank	BS	% Recovery	True Value QC	RPD	Qualifier
Chloride	10800	16.0	05/22/2023	ND	400	100	400	3.92	
TPH 8015M	mg,	/kg	Analyze	d By: MS					
Analyte	Result	Reporting Limit	Analyzed	Method Blank	BS	% Recovery	True Value QC	RPD	Qualifier
GRO C6-C10*	<10.0	10.0	05/19/2023	ND	208	104	200	25.2	
DRO >C10-C28*	834	10.0	05/19/2023	ND	212	106	200	21.4	
EXT DRO >C28-C36	243	10.0	05/19/2023	ND					
Surrogate: 1-Chlorooctane	119 9	% 48.2-13	4						
Surrogate: 1-Chlorooctadecane	147	% 49.1-14	'8						

Cardinal Laboratories

\*=Accredited Analyte

PLEASE NOTE: Liability and Damages. Cardinal's liability and client's exclusive remedy for any claim arising, whether based in contract or tort, shall be limited to the amount paid by client for analyses. All claims, including those for negligence and any other cause whatsoever shall be deemed waived unless made in writing and received by Cardinal within thirty (30) days after completion of the applicable service. In no event shall Cardinal be liable for incidental or consequential damages, including, without limitation, business interruptions, loss of use, or loss of profits incurred by client, its subsidiaries, affiliates or successors arising out of or related to the performance of the services hereunder by Cardinal, regardless of whether such claim is based upon any of the above stated reasons or otherwise. Results relate only to the samples identified above. This report shall not be reproduced except in full with written approval of Cardinal Laboratories.

Celey D. Keene



05/17/2023

### Analytical Results For:

ENSOLUM HADLIE GREEN 3122 NATIONAL PARKS HWY CARLSBAD NM, 88220 Fax To:

Received: 05/19/2023 Sampling Date:

Reported: 05/24/2023 Sampling Type: Soil

Project Name: ROJO 10H - 13H, 34H - 37H Sampling Condition: Cool & Intact
Project Number: 03C2012038 Sample Received By: Tamara Oldaker

Applyzod By: 1H /

Project Location: BTA - (32.108028-103.553151) LEA CO

ma/ka

### Sample ID: SS 03 0.5' (H232550-03)

RTFY 8021R

BIEX 8021B	тд/кд		Analyzed By: JH/						
Analyte	Result	Reporting Limit	Analyzed	Method Blank	BS	% Recovery	True Value QC	RPD	Qualifier
Benzene*	<0.050	0.050	05/21/2023	ND	2.06	103	2.00	5.34	
Toluene*	<0.050	0.050	05/21/2023	ND	2.10	105	2.00	6.29	
Ethylbenzene*	<0.050	0.050	05/21/2023	ND	2.03	101	2.00	6.49	
Total Xylenes*	<0.150	0.150	05/21/2023	ND	6.30	105	6.00	6.11	
Total BTEX	<0.300	0.300	05/21/2023	ND					
Surrogate: 4-Bromofluorobenzene (PID	106	% 71.5-13	4						
Chloride, SM4500Cl-B	mg,	/kg	Analyzed By: AC						
Analyte	Result	Reporting Limit	Analyzed	Method Blank	BS	% Recovery	True Value QC	RPD	Qualifier
Chloride	18800	16.0	05/22/2023	ND	400	100	400	3.92	
TPH 8015M	mg,	/kg	Analyze	d By: MS					
Analyte	Result	Reporting Limit	Analyzed	Method Blank	BS	% Recovery	True Value QC	RPD	Qualifier
GRO C6-C10*	<10.0	10.0	05/19/2023	ND	208	104	200	25.2	
DRO >C10-C28*	85.9	10.0	05/19/2023	ND	212	106	200	21.4	
EXT DRO >C28-C36	49.2	10.0	05/19/2023	ND					
Surrogate: 1-Chlorooctane	122	% 48.2-13	4						
Surrogate: 1-Chlorooctadecane	123	% 49.1-14	8						

### Cardinal Laboratories \*=Accredited Analyte

PLEASE NOTE: Liability and Damages. Cardinal's liability and client's exclusive remedy for any claim arising, whether based in contract or tort, shall be limited to the amount paid by client for analyses. All claims, including those for negligence and any other cause whistoever shall be deemed waived unless made in writing and received by Cardinal within thirty (30) days after completion of the applicable service. In no event shall Cardinal be liable for incidental or consequential damages, including, without limitation, business interruptions, loss of use, or loss of profits incurred by client, its subsidiaries, affiliates or successors arising out of or related to the performance of the services hereunder by Cardinal, regardless of whether such claim is based upon any of the above stated reasons or otherwise. Results related only to the samples identified above. This report shall not be reproduced except in full with written approval of Cardinal Laboratories.

Celey D. Keine



### Analytical Results For:

ENSOLUM HADLIE GREEN 3122 NATIONAL PARKS HWY CARLSBAD NM, 88220 Fax To:

Received: 05/19/2023 Reported: 05/24/2023

ROJO 10H - 13H, 34H - 37H

Project Name: ROJO 10H - : Project Number: 03C2012038

Project Location: BTA - (32.108028-103.553151) LEA CO

Sampling Date: 05/17/2023

Sampling Type: Soil

Sampling Condition: Cool & Intact
Sample Received By: Tamara Oldaker

### Sample ID: SS 04 0.5' (H232550-04)

BTEX 8021B	mg/kg		Analyzed By: JH/						
Analyte	Result	Reporting Limit	Analyzed	Method Blank	BS	% Recovery	True Value QC	RPD	Qualifier
Benzene*	<0.050	0.050	05/21/2023	ND	2.06	103	2.00	5.34	
Toluene*	<0.050	0.050	05/21/2023	ND	2.10	105	2.00	6.29	
Ethylbenzene*	<0.050	0.050	05/21/2023	ND	2.03	101	2.00	6.49	
Total Xylenes*	<0.150	0.150	05/21/2023	ND	6.30	105	6.00	6.11	
Total BTEX	<0.300	0.300	05/21/2023	ND					
Surrogate: 4-Bromofluorobenzene (PID	105	% 71.5-13	4						
Chloride, SM4500CI-B	mg,	/kg	Analyze	d By: AC				6.29 6.49 6.11 RPD Qua 3.92	
Analyte	Result	Reporting Limit	Analyzed	Method Blank	BS	% Recovery	True Value QC	RPD	Qualifier
Chloride	14000	16.0	05/22/2023	ND	400	100	400	3.92	
TPH 8015M	mg,	/kg	Analyze	d By: MS					
Analyte	Result	Reporting Limit	Analyzed	Method Blank	BS	% Recovery	True Value QC	RPD	Qualifier
GRO C6-C10*	<10.0	10.0	05/19/2023	ND	208	104	200	25.2	
DRO >C10-C28*	49.4	10.0	05/19/2023	ND	212	106	200	21.4	
EXT DRO >C28-C36	26.6	10.0	05/19/2023	ND					
Surrogate: 1-Chlorooctane	95.5	% 48.2-13	4						
Surrogate: 1-Chlorooctadecane	97.7	% 49.1-14	8						

\*=Accredited Analyte

PLEASE NOTE: Liability and Damages. Cardinal's liability and client's exclusive remedy for any claim arising, whether based in contract or tort, shall be limited to the amount paid by client for analyses. All claims, including those for negligence and any other cause whistoever shall be deemed waived unless made in writing and received by Cardinal within thirty (30) days after completion of the applicable service. In no event shall Cardinal be liable for incidental or consequential damages, including, without limitation, business interruptions, loss of use, or loss of profits incurred by client, its subsidiaries, affiliates or successors arising out of or related to the performance of the services hereunder by Cardinal, regardless of whether such claim is based upon any of the above stated reasons or otherwise. Results related only to the samples identified above. This report shall not be reproduced except in full with written approval of Cardinal Laboratories.

Celeg D. Freene

Cardinal Laboratories



### Analytical Results For:

**ENSOLUM** HADLIE GREEN 3122 NATIONAL PARKS HWY CARLSBAD NM, 88220 Fax To:

Received: 05/19/2023 Reported:

05/24/2023 ROJO 10H - 13H, 34H - 37H

Project Name: Project Number: 03C2012038

Project Location: BTA - (32.108028-103.553151) LEA CO Sampling Date: 05/17/2023

Sampling Type: Soil

Sampling Condition: Cool & Intact Sample Received By: Tamara Oldaker

### Sample ID: SS 05 0.5' (H232550-05)

BTEX 8021B	mg/	kg	Analyze	d By: JH/					
Analyte	Result	Reporting Limit	Analyzed	Method Blank	BS	% Recovery	True Value QC	RPD	Qualifier
Benzene*	<0.050	0.050	05/21/2023	ND	2.06	103	2.00	5.34	
Toluene*	<0.050	0.050	05/21/2023	ND	2.10	105	2.00	6.29	
Ethylbenzene*	<0.050	0.050	05/21/2023	ND	2.03	101	2.00	6.49	
Total Xylenes*	<0.150	0.150	05/21/2023	ND	6.30	105	6.00	6.11	
Total BTEX	<0.300	0.300	05/21/2023	ND					
Surrogate: 4-Bromofluorobenzene (PID	104 9	71.5-13	4						
Chloride, SM4500CI-B	mg/	kg	Analyzed By: AC						
Analyte	Result	Reporting Limit	Analyzed	Method Blank	BS	% Recovery	True Value QC	RPD	Qualifier
Chloride	9460	16.0	05/22/2023	ND	400	100	400	3.92	
TPH 8015M	mg/	kg	Analyze	d By: MS					
Analyte	Result	Reporting Limit	Analyzed	Method Blank	BS	% Recovery	True Value QC	RPD	Qualifier
GRO C6-C10*	<10.0	10.0	05/19/2023	ND	208	104	200	25.2	
DRO >C10-C28*	416	10.0	05/19/2023	ND	212	106	200	21.4	
EXT DRO >C28-C36	102	10.0	05/19/2023	ND					
Surrogate: 1-Chlorooctane	118 9	6 48.2-13	4						
Surrogate: 1-Chlorooctadecane	126 9	% 49.1-14	8						

Cardinal Laboratories \*=Accredited Analyte

PLEASE NOTE: Liability and Damages. Cardinal's liability and client's exclusive remedy for any claim arising, whether based in contract or tort, shall be limited to the amount paid by client for analyses. All claims, including those for negligence and any other cause whatsoever shall be deemed waived unless made in writing and received by Cardinal within thirty (30) days after completion of the applicable service. In no event shall Cardinal be liable for incidental or consequential damages, including, without limitation, business interruptions, loss of use, or loss of profits incurred by client, its subsidiaries, affiliates or successors arising out of or related to the performance of the services hereunder by Cardinal, regardless of whether such claim is based upon any of the above stated reasons or otherwise. Results relate only to the samples identified above. This report shall not be reproduced except in full with written approval of Cardinal Laboratories.

Celey D. Keene



### Analytical Results For:

**ENSOLUM** HADLIE GREEN 3122 NATIONAL PARKS HWY CARLSBAD NM, 88220 Fax To:

Received: 05/19/2023 Reported: 05/24/2023

ROJO 10H - 13H, 34H - 37H

Project Name: Project Number: 03C2012038

Project Location: BTA - (32.108028-103.553151) LEA CO Sampling Date: 05/17/2023

Sampling Type: Soil

Sampling Condition: Cool & Intact Tamara Oldaker Sample Received By:

### Sample ID: SS 06 0.5' (H232550-06)

BTEX 8021B	mg/	kg	Analyze	d By: JH					
Analyte	Result	Reporting Limit	Analyzed	Method Blank	BS	% Recovery	True Value QC	RPD	Qualifier
Benzene*	<0.050	0.050	05/21/2023	ND	2.20	110	2.00	1.52	
Toluene*	<0.050	0.050	05/21/2023	ND	2.17	109	2.00	2.31	
Ethylbenzene*	<0.050	0.050	05/21/2023	ND	2.08	104	2.00	4.23	
Total Xylenes*	<0.150	0.150	05/21/2023	ND	6.31	105	6.00	5.32	
Total BTEX	<0.300	0.300	05/21/2023	ND					
Surrogate: 4-Bromofluorobenzene (PID	101 9	% 71.5-13	4						
Chloride, SM4500CI-B	mg/	kg	Analyze	d By: AC					
Analyte	Result	Reporting Limit	Analyzed	Method Blank	BS	% Recovery	True Value QC	RPD	Qualifier
Chloride	22000	16.0	05/22/2023	ND	400	100	400	3.92	
TPH 8015M	mg/	kg	Analyze	d By: MS					
Analyte	Result	Reporting Limit	Analyzed	Method Blank	BS	% Recovery	True Value QC	RPD	Qualifier
GRO C6-C10*	<10.0	10.0	05/19/2023	ND	208	104	200	25.2	
DRO >C10-C28*	21.5	10.0	05/19/2023	ND	212	106	200	21.4	
EXT DRO >C28-C36	20.2	10.0	05/19/2023	ND					
Surrogate: 1-Chlorooctane	98.8	% 48.2-13	4						
Surrogate: 1-Chlorooctadecane	94.7	% 49.1-14	8						

Cardinal Laboratories \*=Accredited Analyte

PLEASE NOTE: Liability and Damages. Cardinal's liability and client's exclusive remedy for any claim arising, whether based in contract or tort, shall be limited to the amount paid by client for analyses. All claims, including those for negligence and any other cause whatsoever shall be deemed waived unless made in writing and received by Cardinal within thirty (30) days after completion of the applicable service. In no event shall Cardinal be liable for incidental or consequential damages, including, without limitation, business interruptions, loss of use, or loss of profits incurred by client, its subsidiaries, affiliates or successors arising out of or related to the performance of the services hereunder by Cardinal, regardless of whether such claim is based upon any of the above stated reasons or otherwise. Results relate only to the samples identified above. This report shall not be reproduced except in full with written approval of Cardinal Laboratories.

Celey D. Keene



### Analytical Results For:

ENSOLUM HADLIE GREEN 3122 NATIONAL PARKS HWY CARLSBAD NM, 88220 Fax To:

Received: 05/19/2023 Reported: 05/24/2023

Project Name: ROJO 10H - 13H, 34H - 37H

Project Number: 03C2012038

Project Location: BTA - (32.108028-103.553151) LEA CO

Sampling Date: 05/17/2023

Sampling Type: Soil
Sampling Condition: Cool

Sampling Condition: Cool & Intact
Sample Received By: Tamara Oldaker

### Sample ID: SS 07 0.5' (H232550-07)

BTEX 8021B	mg	/kg	Analyze	ed By: JH					
Analyte	Result	Reporting Limit	Analyzed	Method Blank	BS	% Recovery	True Value QC	RPD	Qualifier
Benzene*	<0.050	0.050	05/21/2023	ND	2.20	110	2.00	1.52	
Toluene*	<0.050	0.050	05/21/2023	ND	2.17	109	2.00	2.31	
Ethylbenzene*	<0.050	0.050	05/21/2023	ND	2.08	104	2.00	4.23	
Total Xylenes*	<0.150	0.150	05/21/2023	ND	6.31	105	6.00	5.32	
Total BTEX	<0.300	0.300	05/21/2023	ND					
Surrogate: 4-Bromofluorobenzene (PID	100	% 71.5-13	4						
Chloride, SM4500CI-B	mg,	/kg	Analyzed By: AC						
Analyte	Result	Reporting Limit	Analyzed	Method Blank	BS	% Recovery	True Value QC	RPD	Qualifier
Chloride	20400	16.0	05/22/2023	ND	400	100	400	3.92	
TPH 8015M	mg	/kg	Analyze	ed By: MS					
Analyte	Result	Reporting Limit	Analyzed	Method Blank	BS	% Recovery	True Value QC	RPD	Qualifier
GRO C6-C10*	<10.0	10.0	05/19/2023	ND	208	104	200	25.2	
DRO >C10-C28*	14.8	10.0	05/19/2023	ND	212	106	200	21.4	
EXT DRO >C28-C36	<10.0	10.0	05/19/2023	ND					
Surrogate: 1-Chlorooctane	126	% 48.2-13	4						
Surrogate: 1-Chlorooctadecane	121	% 49.1-14	18						

### Cardinal Laboratories

\*=Accredited Analyte

PLEASE NOTE: Liability and Damages. Cardinal's liability and client's exclusive remedy for any claim arising, whether based in contract or tort, shall be limited to the amount paid by client for analyses. All claims, including those for negligence and any other cause whistoever shall be deemed waived unless made in writing and received by Cardinal within thirty (30) days after completion of the applicable service. In no event shall Cardinal be liable for incidental or consequential damages, including, without limitation, business interruptions, loss of use, or loss of profits incurred by client, its subsidiaries, affiliates or successors arising out of or related to the performance of the services hereunder by Cardinal, regardless of whether such claim is based upon any of the above stated reasons or otherwise. Results related only to the samples identified above. This report shall not be reproduced except in full with written approval of Cardinal Laboratories.

Celey D. Kreine



### Analytical Results For:

ENSOLUM HADLIE GREEN 3122 NATIONAL PARKS HWY CARLSBAD NM, 88220 Fax To:

Received: 05/19/2023 Reported: 05/24/2023

Project Name: ROJO 10H - 13H, 34H - 37H

Project Number: 03C2012038

Project Location: BTA - (32.108028-103.553151) LEA CO

ma/ka

Sampling Date: 05/17/2023

Sampling Type: Soil

Sampling Condition: Cool & Intact
Sample Received By: Tamara Oldaker

### Sample ID: SS 08 0.5' (H232550-08)

RTFY 8021R

BIEX 8021B	mg	/кд	Anaiyze	a By: JH					
Analyte	Result	Reporting Limit	Analyzed	Method Blank	BS	% Recovery	True Value QC	RPD	Qualifier
Benzene*	<0.050	0.050	05/21/2023	ND	2.20	110	2.00	1.52	
Toluene*	<0.050	0.050	05/21/2023	ND	2.17	109	2.00	2.31	
Ethylbenzene*	<0.050	0.050	05/21/2023	ND	2.08	104	2.00	4.23	
Total Xylenes*	<0.150	0.150	05/21/2023	ND	6.31	105	6.00	5.32	
Total BTEX	<0.300	0.300	05/21/2023	ND					
Surrogate: 4-Bromofluorobenzene (PID	100	% 71.5-13	4						
Chloride, SM4500CI-B	mg,	/kg	Analyze	d By: AC					
Analyte	Result	Reporting Limit	Analyzed	Method Blank	BS	% Recovery	True Value QC	RPD	Qualifier
Chloride	15200	16.0	05/22/2023	ND	400	100	400	3.92	
TPH 8015M	mg,	/kg	Analyze	d By: MS					
Analyte	Result	Reporting Limit	Analyzed	Method Blank	BS	% Recovery	True Value QC	RPD	Qualifier
GRO C6-C10*	<10.0	10.0	05/19/2023	ND	208	104	200	25.2	
DRO >C10-C28*	18.0	10.0	05/19/2023	ND	212	106	200	21.4	
EXT DRO >C28-C36	<10.0	10.0	05/19/2023	ND					
Surrogate: 1-Chlorooctane	121	% 48.2-13	4						
Surrogate: 1-Chlorooctadecane	118	% 49.1-14	8						

Analyzed By: 14

Cardinal Laboratories \*=Accredited Analyte

PLEASE NOTE: Liability and Damages. Cardinal's liability and client's exclusive remedy for any claim arising, whether based in contract or tort, shall be limited to the amount paid by client for analyses. All claims, including those for negligence and any other cause whistoever shall be deemed waived unless made in writing and received by Cardinal within thirty (30) days after completion of the applicable service. In no event shall Cardinal be liable for incidental or consequential damages, including, without limitation, business interruptions, loss of use, or loss of profits incurred by client, its subsidiaries, affiliates or successors arising out of or related to the performance of the services hereunder by Cardinal, regardless of whether such claim is based upon any of the above stated reasons or otherwise. Results related only to the samples identified above. This report shall not be reproduced except in full with written approval of Cardinal Laboratories.

Celey D. Keine



### Analytical Results For:

**ENSOLUM** HADLIE GREEN 3122 NATIONAL PARKS HWY CARLSBAD NM, 88220 Fax To:

Received: 05/19/2023 Reported:

05/24/2023

ma/ka

Project Name: ROJO 10H - 13H, 34H - 37H Project Number: 03C2012038

Project Location: BTA - (32.108028-103.553151) LEA CO Sampling Date: 05/17/2023

Sampling Type: Soil

Sampling Condition: Cool & Intact Sample Received By: Tamara Oldaker

### Sample ID: SS 09 0.5' (H232550-09)

RTFY 8021R

BIEX 8021B	mg	/кд	Anaiyze	a By: JH					
Analyte	Result	Reporting Limit	Analyzed	Method Blank	BS	% Recovery	True Value QC	RPD	Qualifier
Benzene*	<0.050	0.050	05/21/2023	ND	2.20	110	2.00	1.52	
Toluene*	<0.050	0.050	05/21/2023	ND	2.17	109	2.00	2.31	
Ethylbenzene*	<0.050	0.050	05/21/2023	ND	2.08	104	2.00	4.23	
Total Xylenes*	<0.150	0.150	05/21/2023	ND	6.31	105	6.00	5.32	
Total BTEX	<0.300	0.300	05/21/2023	ND					
Surrogate: 4-Bromofluorobenzene (PID	101	% 71.5-13	4						
Chloride, SM4500CI-B	mg,	/kg	Analyzed By: AC						
Analyte	Result	Reporting Limit	Analyzed	Method Blank	BS	% Recovery	True Value QC	RPD	Qualifier
Chloride	240	16.0	05/22/2023	ND	400	100	400	3.92	
TPH 8015M	mg	/kg	Analyze	d By: MS					
Analyte	Result	Reporting Limit	Analyzed	Method Blank	BS	% Recovery	True Value QC	RPD	Qualifier
GRO C6-C10*	<10.0	10.0	05/19/2023	ND	208	104	200	25.2	
DRO >C10-C28*	<10.0	10.0	05/19/2023	ND	212	106	200	21.4	
EXT DRO >C28-C36	<10.0	10.0	05/19/2023	ND					
Surrogate: 1-Chlorooctane	83.7	% 48.2-13	4						
Surrogate: 1-Chlorooctadecane	77.0	% 49.1-14	8						

Applyzod By: 14

Cardinal Laboratories \*=Accredited Analyte

PLEASE NOTE: Liability and Damages. Cardinal's liability and client's exclusive remedy for any claim arising, whether based in contract or tort, shall be limited to the amount paid by client for analyses. All claims, including those for negligence and any other cause whatsoever shall be deemed waived unless made in writing and received by Cardinal within thirty (30) days after completion of the applicable service. In no event shall Cardinal be liable for incidental or consequential damages, including, without limitation, business interruptions, loss of use, or loss of profits incurred by client, its subsidiaries, affiliates or successors arising out of or related to the performance of the services hereunder by Cardinal, regardless of whether such claim is based upon any of the above stated reasons or otherwise. Results relate only to the samples identified above. This report shall not be reproduced except in full with written approval of Cardinal Laboratories.

Celey D. Keene



### Analytical Results For:

**ENSOLUM** HADLIE GREEN 3122 NATIONAL PARKS HWY CARLSBAD NM, 88220 Fax To:

Received: 05/19/2023 Reported:

05/24/2023 ROJO 10H - 13H, 34H - 37H

Project Name: Project Number: 03C2012038

Project Location: BTA - (32.108028-103.553151) LEA CO Sampling Date: 05/17/2023

Sampling Type: Soil

Sampling Condition: Cool & Intact Sample Received By: Tamara Oldaker

### Sample ID: SS 10 0.5' (H232550-10)

BTEX 8021B	mg/	kg	Analyze	d By: JH					
Analyte	Result	Reporting Limit	Analyzed	Method Blank	BS	% Recovery	True Value QC	RPD	Qualifier
Benzene*	<0.050	0.050	05/21/2023	ND	2.20	110	2.00	1.52	
Toluene*	<0.050	0.050	05/21/2023	ND	2.17	109	2.00	2.31	
Ethylbenzene*	<0.050	0.050	05/21/2023	ND	2.08	104	2.00	4.23	
Total Xylenes*	<0.150	0.150	05/21/2023	ND	6.31	105	6.00	5.32	
Total BTEX	<0.300	0.300	05/21/2023	ND					
Surrogate: 4-Bromofluorobenzene (PID	98.6	% 71.5-13	4						
Chloride, SM4500CI-B	mg/	kg	Analyze	d By: AC					
Analyte	Result	Reporting Limit	Analyzed	Method Blank	BS	% Recovery	True Value QC	RPD	Qualifier
Chloride	32.0	16.0	05/22/2023	ND	400	100	400	3.92	
TPH 8015M	mg/	kg	Analyze	d By: MS					
Analyte	Result	Reporting Limit	Analyzed	Method Blank	BS	% Recovery	True Value QC	RPD	Qualifier
GRO C6-C10*	<10.0	10.0	05/19/2023	ND	208	104	200	25.2	
DRO >C10-C28*	<10.0	10.0	05/19/2023	ND	212	106	200	21.4	
EXT DRO >C28-C36	<10.0	10.0	05/19/2023	ND					
Surrogate: 1-Chlorooctane	110 9	6 48.2-13	4						
Surrogate: 1-Chlorooctadecane	103 9	6 49.1-14	8						

Cardinal Laboratories \*=Accredited Analyte

PLEASE NOTE: Liability and Damages. Cardinal's liability and client's exclusive remedy for any claim arising, whether based in contract or tort, shall be limited to the amount paid by client for analyses. All claims, including those for negligence and any other cause whatsoever shall be deemed waived unless made in writing and received by Cardinal within thirty (30) days after completion of the applicable service. In no event shall Cardinal be liable for incidental or consequential damages, including, without limitation, business interruptions, loss of use, or loss of profits incurred by client, its subsidiaries, affiliates or successors arising out of or related to the performance of the services hereunder by Cardinal, regardless of whether such claim is based upon any of the above stated reasons or otherwise. Results relate only to the samples identified above. This report shall not be reproduced except in full with written approval of Cardinal Laboratories.

Celey D. Keene



### Analytical Results For:

ENSOLUM HADLIE GREEN 3122 NATIONAL PARKS HWY CARLSBAD NM, 88220 Fax To:

Received: 05/19/2023 Reported: 05/24/2023

ROJO 10H - 13H, 34H - 37H

Project Name: ROJO 10H - : Project Number: 03C2012038

Project Location: BTA - (32.108028-103.553151) LEA CO

ma/ka

Sampling Date: 05/17/2023

Sampling Type: Soil

Sampling Condition: Cool & Intact
Sample Received By: Tamara Oldaker

### Sample ID: SS 11 0.5' (H232550-11)

RTFY 8021R

B1EX 8021B	mg	/кд	Anaiyze	a By: JH					
Analyte	Result	Reporting Limit	Analyzed	Method Blank	BS	% Recovery	True Value QC	RPD	Qualifier
Benzene*	<0.050	0.050	05/21/2023	ND	2.20	110	2.00	1.52	
Toluene*	<0.050	0.050	05/21/2023	ND	2.17	109	2.00	2.31	
Ethylbenzene*	<0.050	0.050	05/21/2023	ND	2.08	104	2.00	4.23	
Total Xylenes*	<0.150	0.150	05/21/2023	ND	6.31	105	6.00	5.32	
Total BTEX	<0.300	0.300	05/21/2023	ND					
Surrogate: 4-Bromofluorobenzene (PID	102	% 71.5-13	4						
Chloride, SM4500Cl-B	mg	/kg	Analyzed By: AC						
Analyte	Result	Reporting Limit	Analyzed	Method Blank	BS	% Recovery	True Value QC	RPD	Qualifier
Chloride	16.0	16.0	05/22/2023	ND	400	100	400	3.92	
TPH 8015M	mg,	/kg	Analyze	d By: MS					
Analyte	Result	Reporting Limit	Analyzed	Method Blank	BS	% Recovery	True Value QC	RPD	Qualifier
GRO C6-C10*	<10.0	10.0	05/19/2023	ND	208	104	200	25.2	
DRO >C10-C28*	<10.0	10.0	05/19/2023	ND	212	106	200	21.4	
EXT DRO >C28-C36	<10.0	10.0	05/19/2023	ND					
Surrogate: 1-Chlorooctane	123	% 48.2-13	4						
Surrogate: 1-Chlorooctadecane	119	% 49.1-14	8						

Applyzod By: 14

### Cardinal Laboratories \*=Accredited Analyte

PLEASE NOTE: Liability and Damages. Cardinal's liability and client's exclusive remedy for any claim arising, whether based in contract or tort, shall be limited to the amount paid by client for analyses. All claims, including those for negligence and any other cause whistoever shall be deemed waived unless made in writing and received by Cardinal within thirty (30) days after completion of the applicable service. In no event shall Cardinal be liable for incidental or consequential damages, including, without limitation, business interruptions, loss of use, or loss of profits incurred by client, its subsidiaries, affiliates or successors arising out of or related to the performance of the services hereunder by Cardinal, regardless of whether such claim is based upon any of the above stated reasons or otherwise. Results related only to the samples identified above. This report shall not be reproduced except in full with written approval of Cardinal Laboratories.

Celey D. Keine



### Analytical Results For:

ENSOLUM HADLIE GREEN 3122 NATIONAL PARKS HWY CARLSBAD NM, 88220 Fax To:

Received: 05/19/2023 Reported: 05/24/2023

05/24/2023 ROJO 10H - 13H, 34H - 37H

Project Name: ROJO 10H - : Project Number: 03C2012038

Project Location: BTA - (32.108028-103.553151) LEA CO

ma/ka

Sampling Date: 05/17/2023

Sampling Type: Soil

Sampling Condition: Cool & Intact
Sample Received By: Tamara Oldaker

### Sample ID: SS 12 0.5' (H232550-12)

RTFY 8021R

BIEX 8021B	mg	/ <b>kg</b>	Anaiyze	а ву: ЈН					
Analyte	Result	Reporting Limit	Analyzed	Method Blank	BS	% Recovery	True Value QC	RPD	Qualifier
Benzene*	<0.050	0.050	05/21/2023	ND	2.20	110	2.00	1.52	
Toluene*	<0.050	0.050	05/21/2023	ND	2.17	109	2.00	2.31	
Ethylbenzene*	<0.050	0.050	05/21/2023	ND	2.08	104	2.00	4.23	
Total Xylenes*	<0.150	0.150	05/21/2023	ND	6.31	105	6.00	5.32	
Total BTEX	<0.300	0.300	05/21/2023	ND					
Surrogate: 4-Bromofluorobenzene (PID	100	% 71.5-13	4						
Chloride, SM4500CI-B	mg,	/kg	Analyzed By: AC						
Analyte	Result	Reporting Limit	Analyzed	Method Blank	BS	% Recovery	True Value QC	RPD	Qualifier
Chloride	<16.0	16.0	05/22/2023	ND	400	100	400	3.92	
TPH 8015M	mg,	/kg	Analyze	ed By: MS					
Analyte	Result	Reporting Limit	Analyzed	Method Blank	BS	% Recovery	True Value QC	RPD	Qualifier
GRO C6-C10*	<10.0	10.0	05/19/2023	ND	208	104	200	25.2	
DRO >C10-C28*	<10.0	10.0	05/19/2023	ND	212	106	200	21.4	
EXT DRO >C28-C36	<10.0	10.0	05/19/2023	ND					
Surrogate: 1-Chlorooctane	114	% 48.2-13	4						
Surrogate: 1-Chlorooctadecane	107	% 49.1-14	8						

Applyzod By: 14

### Cardinal Laboratories \*=Accredited Analyte

PLEASE NOTE: Liability and Damages. Cardinal's liability and client's exclusive remedy for any claim arising, whether based in contract or tort, shall be limited to the amount paid by client for analyses. All claims, including those for negligence and any other cause whistoever shall be deemed waived unless made in writing and received by Cardinal within thirty (30) days after completion of the applicable service. In no event shall Cardinal be liable for incidental or consequential damages, including, without limitation, business interruptions, loss of use, or loss of profits incurred by client, its subsidiaries, affiliates or successors arising out of or related to the performance of the services hereunder by Cardinal, regardless of whether such claim is based upon any of the above stated reasons or otherwise. Results relate only to the samples identified above. This report shall not be reproduced except in full with written approval of Cardinal Laboratories.

Celey D. Keene



### Analytical Results For:

**ENSOLUM** HADLIE GREEN 3122 NATIONAL PARKS HWY CARLSBAD NM, 88220 Fax To:

Received: 05/19/2023 Reported:

05/24/2023 ROJO 10H - 13H, 34H - 37H

Project Name: Project Number: 03C2012038

Project Location: BTA - (32.108028-103.553151) LEA CO Sampling Date: 05/17/2023

Sampling Type: Soil

Sampling Condition: Cool & Intact Sample Received By: Tamara Oldaker

### Sample ID: SS 13 0.5' (H232550-13)

BTEX 8021B	mg	/kg	Analyze	ed By: JH					
Analyte	Result	Reporting Limit	Analyzed	Method Blank	BS	% Recovery	True Value QC	RPD	Qualifier
Benzene*	<0.050	0.050	05/21/2023	ND	2.20	110	2.00	1.52	
Toluene*	<0.050	0.050	05/21/2023	ND	2.17	109	2.00	2.31	
Ethylbenzene*	< 0.050	0.050	05/21/2023	ND	2.08	104	2.00	4.23	
Total Xylenes*	<0.150	0.150	05/21/2023	ND	6.31	105	6.00	5.32	
Total BTEX	<0.300	0.300	05/21/2023	ND					
Surrogate: 4-Bromofluorobenzene (PID	103	% 71.5-13	4						
Chloride, SM4500CI-B	mg,	/kg	Analyze	ed By: AC					
Analyte	Result	Reporting Limit	Analyzed	Method Blank	BS	% Recovery	True Value QC	RPD	Qualifier
Chloride	16.0	16.0	05/22/2023	ND	400	100	400	3.92	
TPH 8015M	mg,	/kg	Analyze	ed By: MS					
Analyte	Result	Reporting Limit	Analyzed	Method Blank	BS	% Recovery	True Value QC	RPD	Qualifier
GRO C6-C10*	<10.0	10.0	05/19/2023	ND	208	104	200	25.2	
DRO >C10-C28*	<10.0	10.0	05/19/2023	ND	212	106	200	21.4	
EXT DRO >C28-C36	<10.0	10.0	05/19/2023	ND					
Surrogate: 1-Chlorooctane	95.7	% 48.2-13	4						
Surrogate: 1-Chlorooctadecane	95.8	% 49.1-14	8						

### Cardinal Laboratories \*=Accredited Analyte

PLEASE NOTE: Liability and Damages. Cardinal's liability and client's exclusive remedy for any claim arising, whether based in contract or tort, shall be limited to the amount paid by client for analyses. All claims, including those for negligence and any other cause whatsoever shall be deemed waived unless made in writing and received by Cardinal within thirty (30) days after completion of the applicable service. In no event shall Cardinal be liable for incidental or consequential damages, including, without limitation, business interruptions, loss of use, or loss of profits incurred by client, its subsidiaries, affiliates or successors arising out of or related to the performance of the services hereunder by Cardinal, regardless of whether such claim is based upon any of the above stated reasons or otherwise. Results relate only to the samples identified above. This report shall not be reproduced except in full with written approval of Cardinal Laboratories.

Celey D. Keene



### Analytical Results For:

**ENSOLUM** HADLIE GREEN 3122 NATIONAL PARKS HWY CARLSBAD NM, 88220 Fax To:

Received: 05/19/2023 Reported:

05/24/2023 ROJO 10H - 13H, 34H - 37H

Project Name: Project Number: 03C2012038

Project Location: BTA - (32.108028-103.553151) LEA CO Sampling Date: 05/17/2023

Sampling Type: Soil

Sampling Condition: Cool & Intact Sample Received By: Tamara Oldaker

Sample ID: SS 14 0.5' (H232550-14)

BTEX 8021B	mg/	/kg	Analyze	d By: JH					
Analyte	Result	Reporting Limit	Analyzed	Method Blank	BS	% Recovery	True Value QC	RPD	Qualifier
Benzene*	<0.050	0.050	05/21/2023	ND	2.20	110	2.00	1.52	
Toluene*	<0.050	0.050	05/21/2023	ND	2.17	109	2.00	2.31	
Ethylbenzene*	<0.050	0.050	05/21/2023	ND	2.08	104	2.00	4.23	
Total Xylenes*	<0.150	0.150	05/21/2023	ND	6.31	105	6.00	5.32	
Total BTEX	<0.300	0.300	05/21/2023	ND					
Surrogate: 4-Bromofluorobenzene (PID	100 9	% 71.5-13	4						
Chloride, SM4500Cl-B	mg/	/kg	Analyzed By: AC						
Analyte	Result	Reporting Limit	Analyzed	Method Blank	BS	% Recovery	True Value QC	RPD	Qualifier
Chloride	48.0	16.0	05/22/2023	ND	432	108	400	3.77	
TPH 8015M	mg/	/kg	Analyze	d By: MS					
Analyte	Result	Reporting Limit	Analyzed	Method Blank	BS	% Recovery	True Value QC	RPD	Qualifier
GRO C6-C10*	<10.0	10.0	05/19/2023	ND	208	104	200	25.2	
DRO >C10-C28*	<10.0	10.0	05/19/2023	ND	212	106	200	21.4	
EXT DRO >C28-C36	<10.0	10.0	05/19/2023	ND					
Surrogate: 1-Chlorooctane	81.3	% 48.2-13	4						
Surrogate: 1-Chlorooctadecane	77.3	% 49.1-14	8						

Cardinal Laboratories \*=Accredited Analyte

PLEASE NOTE: Liability and Damages. Cardinal's liability and client's exclusive remedy for any claim arising, whether based in contract or tort, shall be limited to the amount paid by client for analyses. All claims, including those for negligence and any other cause whatsoever shall be deemed waived unless made in writing and received by Cardinal within thirty (30) days after completion of the applicable service. In no event shall Cardinal be liable for incidental or consequential damages, including, without limitation, business interruptions, loss of use, or loss of profits incurred by client, its subsidiaries, affiliates or successors arising out of or related to the performance of the services hereunder by Cardinal, regardless of whether such claim is based upon any of the above stated reasons or otherwise. Results relate only to the samples identified above. This report shall not be reproduced except in full with written approval of Cardinal Laboratories.

Celey D. Keene



### Analytical Results For:

ENSOLUM HADLIE GREEN 3122 NATIONAL PARKS HWY CARLSBAD NM, 88220 Fax To:

Received: 05/19/2023 Reported: 05/24/2023

05/24/2023 ROJO 10H - 13H, 34H - 37H

ma/ka

Project Name: ROJO 10H - 13 Project Number: 03C2012038

Project Location: BTA - (32.108028-103.553151) LEA CO

Sampling Date: 05/17/2023

Sampling Type: Soil

Sampling Condition: Cool & Intact
Sample Received By: Tamara Oldaker

### Sample ID: SS 15 0.5' (H232550-15)

RTFY 8021R

BIEX 8021B	mg	/кд	Anaiyze	a By: JH					
Analyte	Result	Reporting Limit	Analyzed	Method Blank	BS	% Recovery	True Value QC	RPD	Qualifier
Benzene*	<0.050	0.050	05/21/2023	ND	2.42	121	2.00	1.10	
Toluene*	<0.050	0.050	05/21/2023	ND	2.37	119	2.00	1.10	
Ethylbenzene*	<0.050	0.050	05/21/2023	ND	2.32	116	2.00	1.95	
Total Xylenes*	<0.150	0.150	05/21/2023	ND	7.09	118	6.00	1.54	
Total BTEX	<0.300	0.300	05/21/2023	ND					
Surrogate: 4-Bromofluorobenzene (PID	101	% 71.5-13	4						
Chloride, SM4500CI-B	mg,	/kg	Analyzed By: AC						
Analyte	Result	Reporting Limit	Analyzed	Method Blank	BS	% Recovery	True Value QC	RPD	Qualifier
Chloride	224	16.0	05/22/2023	ND	432	108	400	3.77	
TPH 8015M	mg,	/kg	Analyze	d By: MS					
Analyte	Result	Reporting Limit	Analyzed	Method Blank	BS	% Recovery	True Value QC	RPD	Qualifier
GRO C6-C10*	<10.0	10.0	05/19/2023	ND	208	104	200	25.2	
DRO >C10-C28*	<10.0	10.0	05/19/2023	ND	212	106	200	21.4	
EXT DRO >C28-C36	<10.0	10.0	05/19/2023	ND					
Surrogate: 1-Chlorooctane	104	% 48.2-13	4						
Surrogate: 1-Chlorooctadecane	97.8	% 49.1-14	8						

Applyzod By: 14

### Cardinal Laboratories \*=Accredited Analyte

PLEASE NOTE: Liability and Damages. Cardinal's liability and client's exclusive remedy for any claim arising, whether based in contract or tort, shall be limited to the amount paid by client for analyses. All claims, including those for negligence and any other cause whistoever shall be deemed waived unless made in writing and received by Cardinal within thirty (30) days after completion of the applicable service. In no event shall Cardinal be liable for incidental or consequential damages, including, without limitation, business interruptions, loss of use, or loss of profits incurred by client, its subsidiaries, affiliates or successors arising out of or related to the performance of the services hereunder by Cardinal, regardless of whether such claim is based upon any of the above stated reasons or otherwise. Results related only to the samples identified above. This report shall not be reproduced except in full with written approval of Cardinal Laboratories.

Celey D. Keene



### Analytical Results For:

**ENSOLUM** HADLIE GREEN 3122 NATIONAL PARKS HWY CARLSBAD NM, 88220 Fax To:

Received: 05/19/2023 Reported: 05/24/2023

ROJO 10H - 13H, 34H - 37H

Project Name: Project Number: 03C2012038

Project Location: BTA - (32.108028-103.553151) LEA CO Sampling Date: 05/17/2023

Sampling Type: Soil

Sampling Condition: Cool & Intact Sample Received By: Tamara Oldaker

### Sample ID: SS 16 0.5' (H232550-16)

BTEX 8021B	mg/	kg	Analyze	d By: JH					
Analyte	Result	Reporting Limit	Analyzed	Method Blank	BS	% Recovery	True Value QC	RPD	Qualifier
Benzene*	<0.050	0.050	05/21/2023	ND	2.42	121	2.00	1.10	
Toluene*	<0.050	0.050	05/21/2023	ND	2.37	119	2.00	1.10	
Ethylbenzene*	<0.050	0.050	05/21/2023	ND	2.32	116	2.00	1.95	
Total Xylenes*	<0.150	0.150	05/21/2023	ND	7.09	118	6.00	1.54	
Total BTEX	<0.300	0.300	05/21/2023	ND					
Surrogate: 4-Bromofluorobenzene (PID	99.5	% 71.5-13	4						
Chloride, SM4500CI-B	mg/	kg	Analyzed By: AC						
Analyte	Result	Reporting Limit	Analyzed	Method Blank	BS	% Recovery	True Value QC	RPD	Qualifier
Chloride	48.0	16.0	05/22/2023	ND	432	108	400	3.77	
TPH 8015M	mg/	kg	Analyze	d By: MS					
Analyte	Result	Reporting Limit	Analyzed	Method Blank	BS	% Recovery	True Value QC	RPD	Qualifier
GRO C6-C10*	<10.0	10.0	05/19/2023	ND	208	104	200	25.2	
DRO >C10-C28*	<10.0	10.0	05/19/2023	ND	212	106	200	21.4	
EXT DRO >C28-C36	<10.0	10.0	05/19/2023	ND					
Surrogate: 1-Chlorooctane	111 %	6 48.2-13	4						
Surrogate: 1-Chlorooctadecane	103 9	6 49.1-14	8						

### Cardinal Laboratories \*=Accredited Analyte

PLEASE NOTE: Liability and Damages. Cardinal's liability and client's exclusive remedy for any claim arising, whether based in contract or tort, shall be limited to the amount paid by client for analyses. All claims, including those for negligence and any other cause whatsoever shall be deemed waived unless made in writing and received by Cardinal within thirty (30) days after completion of the applicable service. In no event shall Cardinal be liable for incidental or consequential damages, including, without limitation, business interruptions, loss of use, or loss of profits incurred by client, its subsidiaries, affiliates or successors arising out of or related to the performance of the services hereunder by Cardinal, regardless of whether such claim is based upon any of the above stated reasons or otherwise. Results relate only to the samples identified above. This report shall not be reproduced except in full with written approval of Cardinal Laboratories.

Celey D. Keene



### **Notes and Definitions**

QR-04 The RPD for the BS/BSD was outside of historical limits.

BS-3 Blank spike recovery outside of lab established statistical limits, but still within method limits. Data is not adversely affected.

ND Analyte NOT DETECTED at or above the reporting limit

RPD Relative Percent Difference

\*\* Samples not received at proper temperature of 6°C or below.

\*\*\* Insufficient time to reach temperature.

- Chloride by SM4500Cl-B does not require samples be received at or below 6°C

Samples reported on an as received basis (wet) unless otherwise noted on report

Cardinal Laboratories \*=Accredited Analyte

PLEASE NOTE: Liability and Damages. Cardinal's liability and client's exclusive remedy for any claim arising, whether based in contract or tort, shall be limited to the amount paid by client for analyses. All claims, including those for negligence and any other cause whistoever shall be deemed waived unless made in writing and received by Cardinal within thirty (30) days after completion of the applicable service. In no event shall Cardinal be liable for incidental or consequential damages, including, without limitation, business interruptions, loss of use, or loss of profits incurred by client, its subsidiaries of successors arising out of or related to the performance of the services hereunder by Cardinal, regardless of whether such claim is based upon any of the above stated reasons or otherwise. Results relate only to the samples identified above. This report shall not be reproduced except in full with written approval of Cardinal Laboratories.

Celeg D. Keene

### **CARDINAL** Laboratories 101 East Marland, Hobbs, NM 88240

(575) 393-2326 FAX (575) 393-2476

# CHAIN-OF-CUSTODY AND ANALYSIS REQUEST

Rs 1052

Company Name:	e: Ensolum, LLC			BILL TO	9	A	ANALYSIS REO	RECHEST
Project Manager:								000
Address: 60	601 N. Marienfeld St. STE 400	E 400		Company: BTA Oil				
City: Midland		State: TX	Zip: 79701					
Phone #: 432-	432-557-8895	Fax#:		Address: 104 S Pecos Si	os St			
Project #: 03C	03C2012038	Project Owner:						The state of the s
Project Name:	Project Name: Rojo 10H-13H, 34H-37H			TX Zip:	79701			
Project Location:	n: 32.108028, -103.553151	553151		432-312	203			
Sampler Name:	Kase Parker		ST. ST. ST. ST. ST.					N. S.
EOB   AD   Jee Oall V	Lydod L divel			rax #:	2			
CON DISPOSE ONLY				PRESERV. SA	SAMPLING			
Lab I.D.	Sample I.D.	Sample Depth (feet)	AB OR (C)OM INTAINERS UNDWATER ITEWATER	/BASE: COOL	not s	TPH		
H233550			# CC GRO	-	TIME			
3 -	5507	0.5'	6 / X	-	3 9:00 X	8		
21	2000				9:05			
U	3303				9:10			
1	5505				9:15			
C	0000				9:20			
6	5506				9:25			
7	SS07	37			9:30			
8	8088				9:35			
9	8809				9:40	5		
EASE NOTE: I SHIPLE OF	SS10	V	V V	4	9:45 V	V V		
nalyses. All claims including rivice. In no event shall Car filiates or successors arainy	including those for negligence and any other cause whatesever princy for any shall be dead with the cause whatesever shall be dead shall be dead of the incidental or consequented damages, including with a making out of or related to the performance of services hereunder by Carr	er cause whatsoever shall be deen sequental damages, including with the of services harraunder by Cardin	arm arraing whether best ned waiwed unless made out limitation, business in ul, regardless of whether	imited to the amount rdinal within 30 days as of profits incurred in	e amount paid by the client for the 30 days after completion of the applicable incurred by client, its subsidiaries,			
cellinguished By	, .	Pate: 9-73	Received By	101	Verbal Result:	□ Yes □ No Add	Add'l Phone #:	
ofhigh	1		hamaka	Malaka	en en	Please	provide Email address: hgreen@ensolum.com	
telinquished By:			Received By:	Comme	REMARKS:			
Delivered By: (Circle One)		Observed Temp. "C A: Q	Sample Condition	CHECKED BY.	1			
sampler - UPS - Bus - Other:		erroused Tomp. "CS3			Thermometer ID #113		S	ample Condition Observed Temp. °C
TOKWI-DUD K	121/0/01 2.5	† Cardinal can	Cardinal cannot accept verbal changes. Please email changes to celey keene@cardinallabsnm.com	ges. Please email cha	nges to celey keen	e@cardinallabsnm.	No. I No	Corrected Temp, °C
			mor accept seriou cildili	ges. riedse email cha	nges to celey.keen	e@cardinallabsnm.	com	

### ARDINAL boratories

# CHAIN-OF-CUSTODY AND ANALYSIS REQUEST

Ps 2 of 2

101 East Marland, Hobbs, NM 88240 (575) 393-2326 FAX (575) 393-2476

Company Name: Ensolum, LLC			BILL TO	0.				AN	ANALYSIS	_	REQUEST
0		0	P.O. #:								
es			Company: BTA Oil							1	
1 2	State: IA Zip:	/9/01 A	Attn: Kevin Jones					10			
THORE #: 432-357-8895	Fax #:	A	Address: 104 S Pecos	cos St							70
Project #: 03C2012038	Project Owner:	C	City: Midland								
Project Name: Rojo 10H-13H, 34H-37H	7H	S	ip:	79701							
Project Location: 32.108028, -103.553151	53151	P	432-312	2203			T.				
Sampler Name: Kase Parker		F						-			
٦	-	L									
TOTAL DESIGNATION OF THE PERSON OF THE PERSO	MP.	MATRIX	PRESERV. S	SAMPLING			ŧ5				
Lab I.D. Sample I.D.	Sample Depth (feet) (G)RAB OR (C)OMP	GROUNDWATER WASTEWATER SOIL DIL SLUDGE DTHER:	ACID/BASE: CE / COOL DTHER :	TIME MAIN	BTED	TPH	TPH			BASS	
// SS11	_	G W S S S	0	23 9:50	1	5	4	+	1		1
/2 SS12					2	2	×		-		
				8.55	+	+	-	-			
				10:00	-			+			
+				10:05	-						
% SS16	*	4		10:10		1	5				
/	7			10.10	-	1	-				
	E.M.										
	1	/									
-c. Associated in the control of the	liabily and client's exclusive remedy for any claim arising whether based in contract or tort, shall be limited to the amount paid by the client for the and any other cause whatsower shall be deemed waived unless made in witting and received by Cardinal within 30 days after completion of the agreement and consequential damages, including without limitation, business interruptions, loss of use, or loss of profits incurred by client, its subsidiaries, a preference of a consequential damages, including without limitation, business interruptions, loss of use, or loss of profits incurred by client, its subsidiaries, a profit of the profit of t	ing whether based in contract or tort, ed unless made in writing and receiv ston, business interruptions, loss of t	ntract or tort, shall be limited to the amounting and received by Cardinal within 30 days tons, loss of use, or loss of profils incurred	ount paid by the client for the tays after completion of the a red by client, its subsidiaries.	pplicable			1			
Relinquished By:  Relinquished By:  Relinquished By:	Sate:19-23 Received By Time:0930	Muska N	Mildet	All Results are emailed. Ple BJennings@ensolum.com	re ema @enso	led. F	ase	Add'i vide En een@er	No   Add'l Phone #: provide Email address: hgreen@ensolum.com	#: ress: .com	
			(	KEMAKKS							
0,	Observed Tomp. C 5.9		CHECKED BY:	Turnaround Time:	ime:	co	Standard		Bacte	ria (only)	Sample
Sampler - UPS - Bus - Other: Co.	Tractical Tump. °C 5.3	Yes Yes	(Initials)	Thermometer ID #113 Rush Correction Factor -0.5°C Sday TAT	0 #11	n z	ush L. 14	Q	Cool Yes	ool Intact  ☐Yes ☐ Yes	Cool Intact Observed Temp. °C



June 23, 2023

HADLIE GREEN
ENSOLUM
3122 NATIONAL PARKS HWY
CARLSBAD, NM 88220

RE: ROJO 10H - 13H, 34H - 37H

Enclosed are the results of analyses for samples received by the laboratory on 06/19/23 14:30.

Cardinal Laboratories is accredited through Texas NELAP under certificate number T104704398-22-15. Accreditation applies to drinking water, non-potable water and solid and chemical materials. All accredited analytes are denoted by an asterisk (\*). For a complete list of accredited analytes and matrices visit the TCEQ website at <a href="https://www.tceq.texas.gov/field/ga/lab\_accred\_certif.html">www.tceq.texas.gov/field/ga/lab\_accred\_certif.html</a>.

Cardinal Laboratories is accreditated through the State of Colorado Department of Public Health and Environment for:

Method EPA 552.2 Haloacetic Acids (HAA-5)
Method EPA 524.2 Total Trihalomethanes (TTHM)
Method EPA 524.4 Regulated VOCs (V1, V2, V3)

Celey D. Keine

Accreditation applies to public drinking water matrices.

This report meets NELAP requirements and is made up of a cover page, analytical results, and a copy of the original chain-of-custody. If you have any questions concerning this report, please feel free to contact me.

Sincerely,

Celey D. Keene

Lab Director/Quality Manager



### Analytical Results For:

ENSOLUM HADLIE GREEN 3122 NATIONAL PARKS HWY CARLSBAD NM, 88220 Fax To:

Received: 06/19/2023 Sampling Date: 06/16/2023

Reported: 06/23/2023 Sampling Type: Soil

Project Name: ROJO 10H - 13H, 34H - 37H Sampling Condition: Cool & Intact
Project Number: 03C2012038 (32.108028-103.553151) Sample Received By: Tamara Oldaker

Project Location: BTA - LEA CO

### Sample ID: BH 01 1' (H233151-01)

BTEX 8021B	mg,	/kg	Analyze	d By: MS					
Analyte	Result	Reporting Limit	Analyzed	Method Blank	BS	% Recovery	True Value QC	RPD	Qualifier
Benzene*	<0.050	0.050	06/21/2023	ND	1.85	92.5	2.00	2.76	
Toluene*	<0.050	0.050	06/21/2023	ND	1.85	92.6	2.00	2.49	
Ethylbenzene*	<0.050	0.050	06/21/2023	ND	1.90	94.8	2.00	2.68	
Total Xylenes*	<0.150	0.150	06/21/2023	ND	5.79	96.5	6.00	1.73	
Total BTEX	<0.300	0.300	06/21/2023	ND					
Surrogate: 4-Bromofluorobenzene (PID	107	% 71.5-13	4						
Chloride, SM4500CI-B	mg,	/kg	Analyze	d By: AC					
Analyte	Result	Reporting Limit	Analyzed	Method Blank	BS	% Recovery	True Value QC	RPD	Qualifier
Chloride	64.0	16.0	06/21/2023	ND	416	104	400	0.00	
TPH 8015M	mg,	/kg	Analyze	d By: MS					
Analyte	Result	Reporting Limit	Analyzed	Method Blank	BS	% Recovery	True Value QC	RPD	Qualifier
GRO C6-C10*	<10.0	10.0	06/21/2023	ND	159	79.7	200	1.93	
DRO >C10-C28*	<10.0	10.0	06/21/2023	ND	158	79.1	200	2.15	
EXT DRO >C28-C36	<10.0	10.0	06/21/2023	ND					
Surrogate: 1-Chlorooctane	128	% 48.2-13	4						
Surrogate: 1-Chlorooctadecane	134	% 49.1-14	8						

Cardinal Laboratories \*=Accredited Analyte

PLEASE NOTE: Liability and Damages. Cardinal's liability and client's exclusive remedy for any claim arising, whether based in contract or tort, shall be limited to the amount paid by client for analyses. All claims, including those for negligence and any other cause whistoever shall be deemed waived unless made in writing and received by Cardinal within thirty (30) days after completion of the applicable service. In no event shall Cardinal be liable for incidental or consequential damages, including, without limitation, business interruptions, loss of use, or loss of profits incurred by client, its subsidiaries, affiliates or successors arising out of or related to the performance of the services hereunder by Cardinal, regardless of whether such claim is based upon any of the above stated reasons or otherwise. Results relate only to the samples identified above. This report shall not be reproduced except in full with written approval of Cardinal Laboratories.

Celey & Keene



### Analytical Results For:

ENSOLUM HADLIE GREEN 3122 NATIONAL PARKS HWY CARLSBAD NM, 88220 Fax To:

Received: 06/19/2023 Sampling Date: 06/16/2023

Reported: 06/23/2023 Sampling Type: Soil

Project Name: ROJO 10H - 13H, 34H - 37H Sampling Condition: Cool & Intact
Project Number: 03C2012038 (32.108028-103.553151) Sample Received By: Tamara Oldaker

Analyzed By: MS

Project Location: BTA - LEA CO

mg/kg

### Sample ID: BH 01 C 4' (H233151-02)

BTEX 8021B

				<u> </u>					
Analyte	Result	Reporting Limit	Analyzed	Method Blank	BS	% Recovery	True Value QC	RPD	Qualifier
Benzene*	<0.050	0.050	06/21/2023	ND	2.38	119	2.00	5.79	QM-07
Toluene*	<0.050	0.050	06/21/2023	ND	2.16	108	2.00	4.22	
Ethylbenzene*	<0.050	0.050	06/21/2023	ND	2.16	108	2.00	4.70	
Total Xylenes*	<0.150	0.150	06/21/2023	ND	6.48	108	6.00	5.04	
Total BTEX	<0.300	0.300	06/21/2023	ND					
Surrogate: 4-Bromofluorobenzene (PID	97.7	% 71.5-13	4						
Chloride, SM4500CI-B	mg	/kg	Analyze	d By: AC					
Analyte	Result	Reporting Limit	Analyzed	Method Blank	BS	% Recovery	True Value QC	RPD	Qualifier
Chloride	496	16.0	06/21/2023	ND	416	104	400	0.00	
TPH 8015M	mg	/kg	Analyze	d By: MS					
Analyte	Result	Reporting Limit	Analyzed	Method Blank	BS	% Recovery	True Value QC	RPD	Qualifier
GRO C6-C10*	<10.0	10.0	06/21/2023	ND	159	79.7	200	1.93	
DRO >C10-C28*	<10.0	10.0	06/21/2023	ND	158	79.1	200	2.15	
EXT DRO >C28-C36	<10.0	10.0	06/21/2023	ND					
Surrogate: 1-Chlorooctane	93.0	% 48.2-13	4						
Surrogate: 1-Chlorooctadecane	94.4	% 49.1-14	8						

Cardinal Laboratories \*=Accredited Analyte

PLEASE NOTE: Liability and Damages. Cardinal's liability and client's exclusive remedy for any claim arising, whether based in contract or tort, shall be limited to the amount paid by client for analyses. All claims, including those for negligence and any other cause whistoever shall be deemed waived unless made in writing and received by Cardinal within thirty (30) days after completion of the applicable service. In no event shall Cardinal be liable for incidental or consequential damages, including, without limitation, business interruptions, loss of use, or loss of profits incurred by client, its subsidiaries, affiliates or successors arising out of or related to the performance of the services hereunder by Cardinal, regardless of whether such claim is based upon any of the above stated reasons or otherwise. Results related only to the samples identified above. This report shall not be reproduced except in full with written approval of Cardinal Laboratories.

Celey D. Keene



### Analytical Results For:

ENSOLUM HADLIE GREEN 3122 NATIONAL PARKS HWY CARLSBAD NM, 88220 Fax To:

Received: 06/19/2023 Sampling Date: 06/15/2023

Reported: 06/23/2023 Sampling Type: Soil

Project Name: ROJO 10H - 13H, 34H - 37H Sampling Condition: Cool & Intact
Project Number: 03C2012038 (32.108028-103.553151) Sample Received By: Tamara Oldaker

Analyzed By: MS

Project Location: BTA - LEA CO

mg/kg

### Sample ID: BH 02 1' (H233151-03)

BTEX 8021B

DILX GOZID	ıııg,	Ng .	Allulyzo	u by. 1-15					
Analyte	Result	Reporting Limit	Analyzed	Method Blank	BS	% Recovery	True Value QC	RPD	Qualifier
Benzene*	<0.050	0.050	06/21/2023	ND	2.38	119	2.00	5.79	
Toluene*	<0.050	0.050	06/21/2023	ND	2.16	108	2.00	4.22	
Ethylbenzene*	<0.050	0.050	06/21/2023	ND	2.16	108	2.00	4.70	
Total Xylenes*	<0.150	0.150	06/21/2023	ND	6.48	108	6.00	5.04	
Total BTEX	<0.300	0.300	06/21/2023	ND					
Surrogate: 4-Bromofluorobenzene (PID	97.8	% 71.5-13	4						
Chloride, SM4500Cl-B	mg/	kg	Analyze	d By: AC					
Analyte	Result	Reporting Limit	Analyzed	Method Blank	BS	% Recovery	True Value QC	RPD	Qualifier
Chloride	1940	16.0	06/21/2023	ND	416	104	400	0.00	
TPH 8015M	mg/	kg	Analyze	d By: MS					
Analyte	Result	Reporting Limit	Analyzed	Method Blank	BS	% Recovery	True Value QC	RPD	Qualifier
GRO C6-C10*	<10.0	10.0	06/21/2023	ND	159	79.7	200	1.93	
DRO >C10-C28*	<10.0	10.0	06/21/2023	ND	158	79.1	200	2.15	
EXT DRO >C28-C36	<10.0	10.0	06/21/2023	ND					
Surrogate: 1-Chlorooctane	92.0	% 48.2-13	4						
Surrogate: 1-Chlorooctadecane	99.4	% 49.1-14	8						

### Cardinal Laboratories \*=Accredited Analyte

PLEASE NOTE: Liability and Damages. Cardinal's liability and client's exclusive remedy for any claim arising, whether based in contract or tort, shall be limited to the amount paid by client for analyses. All claims, including those for negligence and any other cause whistoever shall be deemed waived unless made in writing and received by Cardinal within thirty (30) days after completion of the applicable service. In no event shall Cardinal be liable for incidental or consequential damages, including, without limitation, business interruptions, loss of use, or loss of profits incurred by client, its subsidiaries, affiliates or successors arising out of or related to the performance of the services hereunder by Cardinal, regardless of whether such claim is based upon any of the above stated reasons or otherwise. Results related only to the samples identified above. This report shall not be reproduced except in full with written approval of Cardinal Laboratories.

Celeg D. Freene



### Analytical Results For:

ENSOLUM HADLIE GREEN 3122 NATIONAL PARKS HWY CARLSBAD NM, 88220 Fax To:

Received: 06/19/2023 Sampling Date: 06/16/2023

Reported: 06/23/2023 Sampling Type: Soil

Project Name: ROJO 10H - 13H, 34H - 37H Sampling Condition: Cool & Intact
Project Number: 03C2012038 (32.108028-103.553151) Sample Received By: Tamara Oldaker

Analyzed By: MS

Project Location: BTA - LEA CO

mg/kg

### Sample ID: BH 02 D 5' (H233151-04)

BTEX 8021B

	<u> </u>								
Analyte	Result	Reporting Limit	Analyzed	Method Blank	BS	% Recovery	True Value QC	RPD	Qualifier
Benzene*	<0.050	0.050	06/21/2023	ND	2.38	119	2.00	5.79	
Toluene*	<0.050	0.050	06/21/2023	ND	2.16	108	2.00	4.22	
Ethylbenzene*	<0.050	0.050	06/21/2023	ND	2.16	108	2.00	4.70	
Total Xylenes*	<0.150	0.150	06/21/2023	ND	6.48	108	6.00	5.04	
Total BTEX	<0.300	0.300	06/21/2023	ND					
Surrogate: 4-Bromofluorobenzene (PID	99.5	% 71.5-13	4						
Chloride, SM4500Cl-B	mg,	/kg	Analyze	d By: AC					
Analyte	Result	Reporting Limit	Analyzed	Method Blank	BS	% Recovery	True Value QC	RPD	Qualifier
Chloride	32.0	16.0	06/21/2023	ND	416	104	400	0.00	
TPH 8015M	mg,	/kg	Analyze	d By: MS					
Analyte	Result	Reporting Limit	Analyzed	Method Blank	BS	% Recovery	True Value QC	RPD	Qualifier
GRO C6-C10*	<10.0	10.0	06/21/2023	ND	159	79.7	200	1.93	
DRO >C10-C28*	<10.0	10.0	06/21/2023	ND	158	79.1	200	2.15	
EXT DRO >C28-C36	<10.0	10.0	06/21/2023	ND					
Surrogate: 1-Chlorooctane	110	% 48.2-13	4						
Surrogate: 1-Chlorooctadecane	117	% 49.1-14	8						

Cardinal Laboratories \*=Accredited Analyte

PLEASE NOTE: Liability and Damages. Cardinal's liability and client's exclusive remedy for any claim arising, whether based in contract or tort, shall be limited to the amount paid by client for analyses. All claims, including those for negligence and any other cause whistoever shall be deemed waived unless made in writing and received by Cardinal within thirty (30) days after completion of the applicable service. In no event shall Cardinal be liable for incidental or consequential damages, including, without limitation, business interruptions, loss of use, or loss of profits incurred by client, its subsidiaries, affiliates or successors arising out of or related to the performance of the services hereunder by Cardinal, regardless of whether such claim is based upon any of the above stated reasons or otherwise. Results related only to the samples identified above. This report shall not be reproduced except in full with written approval of Cardinal Laboratories.

Celey D. Kreine



### Analytical Results For:

**ENSOLUM** HADLIE GREEN 3122 NATIONAL PARKS HWY CARLSBAD NM, 88220 Fax To:

Received: 06/19/2023 Sampling Date: 06/15/2023

Reported: 06/23/2023 Sampling Type: Soil

Project Name: ROJO 10H - 13H, 34H - 37H Sampling Condition: Cool & Intact Sample Received By: Project Number: 03C2012038 ( 32.108028-103.553151 ) Tamara Oldaker

Project Location: BTA - LEA CO

### Sample ID: BH 03 1' (H233151-05)

BTEX 8021B	mg/	'kg	Analyze	d By: MS					
Analyte	Result	Reporting Limit	Analyzed	Method Blank	BS	% Recovery	True Value QC	RPD	Qualifier
Benzene*	<0.050	0.050	06/21/2023	ND	2.38	119	2.00	5.79	
Toluene*	<0.050	0.050	06/21/2023	ND	2.16	108	2.00	4.22	
Ethylbenzene*	<0.050	0.050	06/21/2023	ND	2.16	108	2.00	4.70	
Total Xylenes*	<0.150	0.150	06/21/2023	ND	6.48	108	6.00	5.04	
Total BTEX	<0.300	0.300	06/21/2023	ND					
Surrogate: 4-Bromofluorobenzene (PID	101 9	% 71.5-13	4						
Chloride, SM4500CI-B	mg/	/kg	Analyze	d By: AC					
Analyte	Result	Reporting Limit	Analyzed	Method Blank	BS	% Recovery	True Value QC	RPD	Qualifier
Chloride	3320	16.0	06/21/2023	ND	416	104	400	0.00	
TPH 8015M	mg/	/kg	Analyze	d By: MS					
Analyte	Result	Reporting Limit	Analyzed	Method Blank	BS	% Recovery	True Value QC	RPD	Qualifier
GRO C6-C10*	<10.0	10.0	06/21/2023	ND	226	113	200	7.71	
DRO >C10-C28*	<10.0	10.0	06/21/2023	ND	223	111	200	12.3	
EXT DRO >C28-C36	<10.0	10.0	06/21/2023	ND					
Surrogate: 1-Chlorooctane	110 9	% 48.2-13	4						
Surrogate: 1-Chlorooctadecane	104 9	% 49.1-14	8						

Cardinal Laboratories \*=Accredited Analyte

PLEASE NOTE: Liability and Damages. Cardinal's liability and client's exclusive remedy for any claim arising, whether based in contract or tort, shall be limited to the amount paid by client for analyses. All claims, including those for negligence and any other cause whatsoever shall be deemed waived unless made in writing and received by Cardinal within thirty (30) days after completion of the applicable service. In no event shall Cardinal be liable for incidental or consequential damages, including, without limitation, business interruptions, loss of use, or loss of profits incurred by client, its subsidiaries, affiliates or successors arising out of or related to the performance of the services hereunder by Cardinal, regardless of whether such claim is based upon any of the above stated reasons or otherwise. Results relate only to the samples identified above. This report shall not be reproduced except in full with written approval of Cardinal Laboratories.

Celey D. Keene



### Analytical Results For:

ENSOLUM HADLIE GREEN 3122 NATIONAL PARKS HWY CARLSBAD NM, 88220 Fax To:

Received: 06/19/2023 Sampling Date: 06/16/2023

Reported: 06/23/2023 Sampling Type: Soil

Project Name: ROJO 10H - 13H, 34H - 37H Sampling Condition: Cool & Intact
Project Number: 03C2012038 (32.108028-103.553151) Sample Received By: Tamara Oldaker

Analyzed By: MS

Project Location: BTA - LEA CO

mg/kg

### Sample ID: BH 03 E 6' (H233151-06)

BTEX 8021B

	<u> </u>								
Analyte	Result	Reporting Limit	Analyzed	Method Blank	BS	% Recovery	True Value QC	RPD	Qualifier
Benzene*	<0.050	0.050	06/21/2023	ND	2.38	119	2.00	5.79	
Toluene*	<0.050	0.050	06/21/2023	ND	2.16	108	2.00	4.22	
Ethylbenzene*	<0.050	0.050	06/21/2023	ND	2.16	108	2.00	4.70	
Total Xylenes*	<0.150	0.150	06/21/2023	ND	6.48	108	6.00	5.04	
Total BTEX	<0.300	0.300	06/21/2023	ND					
Surrogate: 4-Bromofluorobenzene (PID	97.4	% 71.5-13	4						
Chloride, SM4500Cl-B	mg,	/kg	Analyze	d By: AC					
Analyte	Result	Reporting Limit	Analyzed	Method Blank	BS	% Recovery	True Value QC	RPD	Qualifier
Chloride	32.0	16.0	06/21/2023	ND	416	104	400	0.00	
TPH 8015M	mg,	/kg	Analyze	d By: MS					
Analyte	Result	Reporting Limit	Analyzed	Method Blank	BS	% Recovery	True Value QC	RPD	Qualifier
GRO C6-C10*	<10.0	10.0	06/21/2023	ND	226	113	200	7.71	
DRO >C10-C28*	<10.0	10.0	06/21/2023	ND	223	111	200	12.3	
EXT DRO >C28-C36	<10.0	10.0	06/21/2023	ND					
Surrogate: 1-Chlorooctane	66.3	% 48.2-13	4						
Surrogate: 1-Chlorooctadecane	64.5	% 49.1-14	8						

Cardinal Laboratories \*=Accredited Analyte

PLEASE NOTE: Liability and Damages. Cardinal's liability and client's exclusive remedy for any claim arising, whether based in contract or tort, shall be limited to the amount paid by client for analyses. All claims, including those for negligence and any other cause whistoever shall be deemed waived unless made in writing and received by Cardinal within thirty (30) days after completion of the applicable service. In no event shall Cardinal be liable for incidental or consequential damages, including, without limitation, business interruptions, loss of use, or loss of profits incurred by client, its subsidiaries, affiliates or successors arising out of or related to the performance of the services hereunder by Cardinal, regardless of whether such claim is based upon any of the above stated reasons or otherwise. Results related only to the samples identified above. This report shall not be reproduced except in full with written approval of Cardinal Laboratories.

Celey D. Kreine



### Analytical Results For:

ENSOLUM HADLIE GREEN 3122 NATIONAL PARKS HWY CARLSBAD NM, 88220 Fax To:

Received: 06/19/2023 Sampling Date: 06/15/2023

Reported: 06/23/2023 Sampling Type: Soil

Project Name: ROJO 10H - 13H, 34H - 37H Sampling Condition: Cool & Intact
Project Number: 03C2012038 (32.108028-103.553151) Sample Received By: Tamara Oldaker

Analyzed By: MS

Project Location: BTA - LEA CO

mg/kg

### Sample ID: BH 04 1' (H233151-07)

BTEX 8021B

	9,	9	7	7: : : :					
Analyte	Result	Reporting Limit	Analyzed	Method Blank	BS	% Recovery	True Value QC	RPD	Qualifier
Benzene*	<0.050	0.050	06/21/2023	ND	2.38	119	2.00	5.79	
Toluene*	<0.050	0.050	06/21/2023	ND	2.16	108	2.00	4.22	
Ethylbenzene*	<0.050	0.050	06/21/2023	ND	2.16	108	2.00	4.70	
Total Xylenes*	<0.150	0.150	06/21/2023	ND	6.48	108	6.00	5.04	
Total BTEX	<0.300	0.300	06/21/2023	ND					
Surrogate: 4-Bromofluorobenzene (PID	100	% 71.5-13	4						
Chloride, SM4500CI-B	mg,	/kg	Analyze	ed By: AC					
Analyte	Result	Reporting Limit	Analyzed	Method Blank	BS	% Recovery	True Value QC	RPD	Qualifier
Chloride	1360	16.0	06/21/2023	ND	416	104	400	0.00	
TPH 8015M	mg,	/kg	Analyze	ed By: MS					
Analyte	Result	Reporting Limit	Analyzed	Method Blank	BS	% Recovery	True Value QC	RPD	Qualifier
GRO C6-C10*	<10.0	10.0	06/21/2023	ND	226	113	200	7.71	
DRO >C10-C28*	<10.0	10.0	06/21/2023	ND	223	111	200	12.3	
EXT DRO >C28-C36	<10.0	10.0	06/21/2023	ND					
Surrogate: 1-Chlorooctane	99.2	% 48.2-13	4						
Surrogate: 1-Chlorooctadecane	96.1	% 49.1-14	8						

Cardinal Laboratories \*=Accredited Analyte

PLEASE NOTE: Liability and Damages. Cardinal's liability and client's exclusive remedy for any claim arising, whether based in contract or tort, shall be limited to the amount paid by client for analyses. All claims, including those for negligence and any other cause whistoever shall be deemed waived unless made in writing and received by Cardinal within thirty (30) days after completion of the applicable service. In no event shall Cardinal be liable for incidental or consequential damages, including, without limitation, business interruptions, loss of use, or loss of profits incurred by client, its subsidiaries, affiliates or successors arising out of or related to the performance of the services hereunder by Cardinal, regardless of whether such claim is based upon any of the above stated reasons or otherwise. Results related only to the samples identified above. This report shall not be reproduced except in full with written approval of Cardinal Laboratories.

Celey D. Keine



### Analytical Results For:

ENSOLUM HADLIE GREEN 3122 NATIONAL PARKS HWY CARLSBAD NM, 88220 Fax To:

Received: 06/19/2023 Sampling Date: 06/16/2023

Reported: 06/23/2023 Sampling Type: Soil

Project Name: ROJO 10H - 13H, 34H - 37H Sampling Condition: Cool & Intact
Project Number: 03C2012038 (32.108028-103.553151) Sample Received By: Tamara Oldaker

Analyzed By: MS

Project Location: BTA - LEA CO

mg/kg

### Sample ID: BH 04 E 6' (H233151-08)

BTEX 8021B

DILX GOZID	ıııg,	, kg	Andryzo	u by. 1-15					
Analyte	Result	Reporting Limit	Analyzed	Method Blank	BS	% Recovery	True Value QC	RPD	Qualifier
Benzene*	<0.050	0.050	06/21/2023	ND	2.38	119	2.00	5.79	
Toluene*	<0.050	0.050	06/21/2023	ND	2.16	108	2.00	4.22	
Ethylbenzene*	<0.050	0.050	06/21/2023	ND	2.16	108	2.00	4.70	
Total Xylenes*	<0.150	0.150	06/21/2023	ND	6.48	108	6.00	5.04	
Total BTEX	<0.300	0.300	06/21/2023	ND					
Surrogate: 4-Bromofluorobenzene (PID	97.5	% 71.5-13	4						
Chloride, SM4500Cl-B	mg,	/kg	Analyze	d By: AC					
Analyte	Result	Reporting Limit	Analyzed	Method Blank	BS	% Recovery	True Value QC	RPD	Qualifier
Chloride	160	16.0	06/21/2023	ND	416	104	400	0.00	
TPH 8015M	mg	/kg	Analyze	d By: MS					
Analyte	Result	Reporting Limit	Analyzed	Method Blank	BS	% Recovery	True Value QC	RPD	Qualifier
GRO C6-C10*	<10.0	10.0	06/21/2023	ND	226	113	200	7.71	
DRO >C10-C28*	<10.0	10.0	06/21/2023	ND	223	111	200	12.3	
EXT DRO >C28-C36	<10.0	10.0	06/21/2023	ND					
Surrogate: 1-Chlorooctane	90.5	% 48.2-13	4						
Surrogate: 1-Chlorooctadecane	84.2	% 49.1-14	8						

Cardinal Laboratories \*=Accredited Analyte

PLEASE NOTE: Liability and Damages. Cardinal's liability and client's exclusive remedy for any claim arising, whether based in contract or tort, shall be limited to the amount paid by client for analyses. All claims, including those for negligence and any other cause whistoever shall be deemed waived unless made in writing and received by Cardinal within thirty (30) days after completion of the applicable service. In no event shall Cardinal be liable for incidental or consequential damages, including, without limitation, business interruptions, loss of use, or loss of profits incurred by client, its subsidiaries, affiliates or successors arising out of or related to the performance of the services hereunder by Cardinal, regardless of whether such claim is based upon any of the above stated reasons or otherwise. Results relate only to the samples identified above. This report shall not be reproduced except in full with written approval of Cardinal Laboratories.

Celey D. Keene



### Analytical Results For:

ENSOLUM HADLIE GREEN 3122 NATIONAL PARKS HWY CARLSBAD NM, 88220 Fax To:

Received: 06/19/2023 Sampling Date: 06/15/2023

Reported: 06/23/2023 Sampling Type: Soil

Project Name: ROJO 10H - 13H, 34H - 37H Sampling Condition: Cool & Intact
Project Number: 03C2012038 (32.108028-103.553151) Sample Received By: Tamara Oldaker

Analyzed By: MS

Project Location: BTA - LEA CO

mg/kg

### Sample ID: BH 05 1' (H233151-09)

BTEX 8021B

DILX GOZID	ıııg,	, kg	Allulyzo	a by. 1-15					
Analyte	Result	Reporting Limit	Analyzed	Method Blank	BS	% Recovery	True Value QC	RPD	Qualifier
Benzene*	<0.050	0.050	06/21/2023	ND	2.38	119	2.00	5.79	
Toluene*	<0.050	0.050	06/21/2023	ND	2.16	108	2.00	4.22	
Ethylbenzene*	<0.050	0.050	06/21/2023	ND	2.16	108	2.00	4.70	
Total Xylenes*	<0.150	0.150	06/21/2023	ND	6.48	108	6.00	5.04	
Total BTEX	<0.300	0.300	06/21/2023	ND					
Surrogate: 4-Bromofluorobenzene (PID	102	% 71.5-13	4						
Chloride, SM4500CI-B	mg,	/kg	Analyze	ed By: AC					
Analyte	Result	Reporting Limit	Analyzed	Method Blank	BS	% Recovery	True Value QC	RPD	Qualifier
Chloride	224	16.0	06/21/2023	ND	416	104	400	0.00	
TPH 8015M	mg,	/kg	Analyze	ed By: MS					
Analyte	Result	Reporting Limit	Analyzed	Method Blank	BS	% Recovery	True Value QC	RPD	Qualifier
GRO C6-C10*	<10.0	10.0	06/21/2023	ND	226	113	200	7.71	
DRO >C10-C28*	<10.0	10.0	06/21/2023	ND	223	111	200	12.3	
EXT DRO >C28-C36	<10.0	10.0	06/21/2023	ND					
Surrogate: 1-Chlorooctane	97.1	% 48.2-13	4						
Surrogate: 1-Chlorooctadecane	93.6	% 49.1-14	8						

Cardinal Laboratories \*=Accredited Analyte

PLEASE NOTE: Liability and Damages. Cardinal's liability and client's exclusive remedy for any claim arising, whether based in contract or tort, shall be limited to the amount paid by client for analyses. All claims, including those for negligence and any other cause whistoever shall be deemed waived unless made in writing and received by Cardinal within thirty (30) days after completion of the applicable service. In no event shall Cardinal be liable for incidental or consequential damages, including, without limitation, business interruptions, loss of use, or loss of profits incurred by client, its subsidiaries, affiliates or successors arising out of or related to the performance of the services hereunder by Cardinal, regardless of whether such claim is based upon any of the above stated reasons or otherwise. Results relate only to the samples identified above. This report shall not be reproduced except in full with written approval of Cardinal Laboratories.

Celey D. Keene



### Analytical Results For:

**ENSOLUM** HADLIE GREEN 3122 NATIONAL PARKS HWY CARLSBAD NM, 88220 Fax To:

Received: 06/19/2023 Sampling Date: 06/15/2023

Reported: 06/23/2023 Sampling Type: Soil

Project Name: ROJO 10H - 13H, 34H - 37H Sampling Condition: Cool & Intact Sample Received By: Project Number: 03C2012038 ( 32.108028-103.553151 ) Tamara Oldaker

Project Location: BTA - LEA CO

### Sample ID: BH 05 D 5' (H233151-10)

BTEX 8021B	mg/	/kg	Analyze	d By: MS					
Analyte	Result	Reporting Limit	Analyzed	Method Blank	BS	% Recovery	True Value QC	RPD	Qualifier
Benzene*	<0.050	0.050	06/21/2023	ND	2.38	119	2.00	5.79	
Toluene*	<0.050	0.050	06/21/2023	ND	2.16	108	2.00	4.22	
Ethylbenzene*	<0.050	0.050	06/21/2023	ND	2.16	108	2.00	4.70	
Total Xylenes*	<0.150	0.150	06/21/2023	ND	6.48	108	6.00	5.04	
Total BTEX	<0.300	0.300	06/21/2023	ND					
Surrogate: 4-Bromofluorobenzene (PID	99.2	% 71.5-13	4						
Chloride, SM4500Cl-B	mg/	'kg	Analyze	d By: AC					
Analyte	Result	Reporting Limit	Analyzed	Method Blank	BS	% Recovery	True Value QC	RPD	Qualifier
Chloride	336	16.0	06/21/2023	ND	416	104	400	0.00	
TPH 8015M	mg/	'kg	Analyze	d By: MS					
Analyte	Result	Reporting Limit	Analyzed	Method Blank	BS	% Recovery	True Value QC	RPD	Qualifier
GRO C6-C10*	<10.0	10.0	06/21/2023	ND	226	113	200	7.71	
DRO >C10-C28*	<10.0	10.0	06/21/2023	ND	223	111	200	12.3	
EXT DRO >C28-C36	<10.0	10.0	06/21/2023	ND					
Surrogate: 1-Chlorooctane	58.2	% 48.2-13	4						
Surrogate: 1-Chlorooctadecane	52.7	% 49.1-14	8						

### Cardinal Laboratories \*=Accredited Analyte

PLEASE NOTE: Liability and Damages. Cardinal's liability and client's exclusive remedy for any claim arising, whether based in contract or tort, shall be limited to the amount paid by client for analyses. All claims, including those for negligence and any other cause whatsoever shall be deemed waived unless made in writing and received by Cardinal within thirty (30) days after completion of the applicable service. In no event shall Cardinal be liable for incidental or consequential damages, including, without limitation, business interruptions, loss of use, or loss of profits incurred by client, its subsidiaries, affiliates or successors arising out of or related to the performance of the services hereunder by Cardinal, regardless of whether such claim is based upon any of the above stated reasons or otherwise. Results relate only to the samples identified above. This report shall not be reproduced except in full with written approval of Cardinal Laboratories.

Celey D. Keene



### Analytical Results For:

ENSOLUM HADLIE GREEN 3122 NATIONAL PARKS HWY CARLSBAD NM, 88220 Fax To:

Received: 06/19/2023 Sampling Date: 06/15/2023

Reported: 06/23/2023 Sampling Type: Soil

Project Name: ROJO 10H - 13H, 34H - 37H Sampling Condition: Cool & Intact
Project Number: 03C2012038 (32.108028-103.553151) Sample Received By: Tamara Oldaker

Analyzed By: MS

Project Location: BTA - LEA CO

mg/kg

### Sample ID: BH 06 1' (H233151-11)

BTEX 8021B

	9/	9	7111411720						
Analyte	Result	Reporting Limit	Analyzed	Method Blank	BS	% Recovery	True Value QC	RPD	Qualifier
Benzene*	<0.050	0.050	06/21/2023	ND	2.38	119	2.00	5.79	
Toluene*	<0.050	0.050	06/21/2023	ND	2.16	108	2.00	4.22	
Ethylbenzene*	<0.050	0.050	06/21/2023	ND	2.16	108	2.00	4.70	
Total Xylenes*	<0.150	0.150	06/21/2023	ND	6.48	108	6.00	5.04	
Total BTEX	<0.300	0.300	06/21/2023	ND					
Surrogate: 4-Bromofluorobenzene (PID	102	% 71.5-13	4						
Chloride, SM4500CI-B	mg,	/kg	Analyze	ed By: AC					
Analyte	Result	Reporting Limit	Analyzed	Method Blank	BS	% Recovery	True Value QC	RPD	Qualifier
Chloride	592	16.0	06/21/2023	ND	416	104	400	0.00	
TPH 8015M	mg,	/kg	Analyze	ed By: MS					
Analyte	Result	Reporting Limit	Analyzed	Method Blank	BS	% Recovery	True Value QC	RPD	Qualifier
GRO C6-C10*	<10.0	10.0	06/21/2023	ND	226	113	200	7.71	
DRO >C10-C28*	<10.0	10.0	06/21/2023	ND	223	111	200	12.3	
EXT DRO >C28-C36	<10.0	10.0	06/21/2023	ND					
Surrogate: 1-Chlorooctane	115	% 48.2-13	4						
Surrogate: 1-Chlorooctadecane	110 9	% 49.1-14	8						

Cardinal Laboratories \*=Accredited Analyte

PLEASE NOTE: Liability and Damages. Cardinal's liability and client's exclusive remedy for any claim arising, whether based in contract or tort, shall be limited to the amount paid by client for analyses. All claims, including those for negligence and any other cause whistoever shall be deemed waived unless made in writing and received by Cardinal within thirty (30) days after completion of the applicable service. In no event shall Cardinal be liable for incidental or consequential damages, including, without limitation, business interruptions, loss of use, or loss of profits incurred by client, its subsidiaries, affiliates or successors arising out of or related to the performance of the services hereunder by Cardinal, regardless of whether such claim is based upon any of the above stated reasons or otherwise. Results related only to the samples identified above. This report shall not be reproduced except in full with written approval of Cardinal Laboratories.

Celey & Keene



### Analytical Results For:

ENSOLUM HADLIE GREEN 3122 NATIONAL PARKS HWY CARLSBAD NM, 88220 Fax To:

Received: 06/19/2023 Sampling Date: 06/16/2023

Reported: 06/23/2023 Sampling Type: Soil

Project Name: ROJO 10H - 13H, 34H - 37H Sampling Condition: Cool & Intact
Project Number: 03C2012038 (32.108028-103.553151) Sample Received By: Tamara Oldaker

Analyzed By: MS

Project Location: BTA - LEA CO

mg/kg

### Sample ID: BH 06 D 5' (H233151-12)

BTEX 8021B

	9,	9	7	7: : : :					
Analyte	Result	Reporting Limit	Analyzed	Method Blank	BS	% Recovery	True Value QC	RPD	Qualifier
Benzene*	<0.050	0.050	06/21/2023	ND	2.38	119	2.00	5.79	
Toluene*	<0.050	0.050	06/21/2023	ND	2.16	108	2.00	4.22	
Ethylbenzene*	<0.050	0.050	06/21/2023	ND	2.16	108	2.00	4.70	
Total Xylenes*	<0.150	0.150	06/21/2023	ND	6.48	108	6.00	5.04	
Total BTEX	<0.300	0.300	06/21/2023	ND					
Surrogate: 4-Bromofluorobenzene (PID	99.7	% 71.5-13	4						
Chloride, SM4500CI-B	mg,	/kg	Analyze	ed By: AC					
Analyte	Result	Reporting Limit	Analyzed	Method Blank	BS	% Recovery	True Value QC	RPD	Qualifier
Chloride	48.0	16.0	06/21/2023	ND	416	104	400	0.00	
TPH 8015M	mg,	/kg	Analyze	ed By: MS					
Analyte	Result	Reporting Limit	Analyzed	Method Blank	BS	% Recovery	True Value QC	RPD	Qualifier
GRO C6-C10*	<10.0	10.0	06/22/2023	ND	226	113	200	7.71	
DRO >C10-C28*	<10.0	10.0	06/22/2023	ND	223	111	200	12.3	
EXT DRO >C28-C36	<10.0	10.0	06/22/2023	ND					
Surrogate: 1-Chlorooctane	78.4	% 48.2-13	4						
Surrogate: 1-Chlorooctadecane	85.0	% 49.1-14	8						

Cardinal Laboratories \*=Accredited Analyte

PLEASE NOTE: Liability and Damages. Cardinal's liability and client's exclusive remedy for any claim arising, whether based in contract or tort, shall be limited to the amount paid by client for analyses. All claims, including those for negligence and any other cause whistoever shall be deemed waived unless made in writing and received by Cardinal within thirty (30) days after completion of the applicable service. In no event shall Cardinal be liable for incidental or consequential damages, including, without limitation, business interruptions, loss of use, or loss of profits incurred by client, its subsidiaries, affiliates or successors arising out of or related to the performance of the services hereunder by Cardinal, regardless of whether such claim is based upon any of the above stated reasons or otherwise. Results related only to the samples identified above. This report shall not be reproduced except in full with written approval of Cardinal Laboratories.

Celey D. Keine



### **Notes and Definitions**

QM-07 The spike recovery was outside acceptance limits for the MS and/or MSD. The batch was accepted based on acceptable LCS recovery.

BS-3 Blank spike recovery outside of lab established statistical limits, but still within method limits. Data is not adversely affected.

biank spike recovery dustice of lab established statistical limits, but suit mitulin metriod limits. Data is not adversely affected

ND Analyte NOT DETECTED at or above the reporting limit

RPD Relative Percent Difference

\*\* Samples not received at proper temperature of 6°C or below.

\*\*\* Insufficient time to reach temperature.

- Chloride by SM4500Cl-B does not require samples be received at or below 6°C

Samples reported on an as received basis (wet) unless otherwise noted on report

Cardinal Laboratories \*=Accredited Analyte

PLEASE NOTE: Liability and Damages. Cardinal's liability and client's exclusive remedy for any claim arising, whether based in contract or tort, shall be limited to the amount paid by client for analyses. All claims, including those for negligence and any other cause whistoever shall be deemed waived unless made in writing and received by Cardinal within thirty (30) days after completion of the applicable service. In no event shall Cardinal be liable for incidental or consequential damages, including, without limitation, business interruptions, loss of use, or loss of profits incurred by client, its subsidiaries of successors arising out of or related to the performance of the services hereunder by Cardinal, regardless of whether such claim is based upon any of the above stated reasons or otherwise. Results relate only to the samples identified above. This report shall not be reproduced except in full with written approval of Cardinal Laboratories.

Celeg D. Freene

# CHAIN-OF-CUSTODY AND ANALYSIS REQUEST

### Laboratorie 101 East Marland, Hobbs, NM 8

101 East Marland, Hobbs, NM 88240 (575) 393-2326 FAX (575) 393-2476

	1010) 000 0000	Total faral was	A. O.			ı						
Company Name: Ensolum, LLC	Ensolum, LLC			BILL TO	,				ANA	ANALYSIS RE	REQUEST	
Project Manager:	Hidlic	Green		P.O. #:		_						
Address: 3/22	National	Payles Hung		company: BTA	0.1	_						
city: Cay stand		State: NM	C72.88 :diz	Attn: Kelton Be	Beaire	_						
Phone #: 4537	Phone #: 4537-557-8895	Fax#:		V /	Pacas St	_	-			1		
Project #: 630	8500 10038	Project Owner:	# BTA 071									
Project Name: R	Project Name: Rojo 10H - 13H, 34H - 37H	H78-H14		TY Zip:	79701		7				1	
Project Location:	. 32.108028	52.168028,-163.553151		Phone #:								
Sampler Name:	-			Fax #:			_					
FOR LAB USE ONLY	c		MATRIX	PRESERV. SA	SAMPLING		_	1				
Lab I.D.	Sample I.D.	Depth (feet)	(G)RAB OR (C)OMP # CONTAINERS GROUNDWATER WASTEWATER SOIL DIL SLUDGE	OTHER: ACID/BASE: ICE / COOL OTHER:	TIME	BTEX	TPH	C1-				
/	10H2	-	- ×	×	52 N B	×	X	^				
2	SHOIC	H		6/16/23	05 NI E			-				
CI	2048	-		6/5/73	ch21 \$							
4	Q 20HB	5		6/16/23	3 1405							
2	ВН03	-		6/15/2	6/15/23 1360							
6	BH03E	6		6/16/23								
20	ВНОЧ	-		6/15/23			-	-				
200	RHO	- (		(6/84/23	2 IN 2			-				
10	BHOSD	2	*	₩ 6/18/23		4	4	*				
PLEASE NOTE: Llability and Dam analyses. All claims including free service. In no event shall Cardinal	EASE NOTE: Liability and Damages, Cardinal's liability and client's e alyees. All claims including Blose for negligence and any other cause vice. In no event shall Cardinal be liable for incidental or consequents	dicent's exclusive remedy for a ther cause whatsnever shall be resequential damages, include	eduate remedy for any claim arising whether based in contract or fort shall be limited to the amount past by the claim for the whatsoewer class the deemed varied unless made in writing and received by Circlinal within 30 days after completion of the appropriate the claim of the completion of the appropriate including without limitation, business interruptions, bas of uses, or bost of profits incurred by claim, its subsidiaries,	and in contract or tort shall be limited to the amount per in writing and received by Cardinal within 30 days a interruptions, toss of use, or loss of profits incurred by	unt paid by the client for the ys after completion of the ay ed by client its subsidiaries,	plicable			- A			
Relinquished By:		Bate: 1927	Received By:	MILL	Verbal Result: ☐ Yes ☐ No Add'l Phone #: All Results are emailed. Please provide Email address:	it: []	Yes led. Pl	☐ No ease prov	Add'l I	Add'l Phone #: de Email address:		
Relinquished By:		Date:	Received By:	Manne de	REMARKS: Presch ensolum , com	gree	6	nsolum	is			
		Time:										
Delivered By: (Circle One)		Observed Temp. °C	2.3 Sample Condition	tion CHECKED BY: (Initials)	Turnaround Time:	Time:		Standard Rush		Bacteria (only) Sample Condition Cool Intact Observed Temp.	y) Sample Condition Observed Temp. °C	ndition Temp. °C
Sampler - UPS - Bus - Other	lus - Other:	Corrected Temp. "C	1.6 Tres Aves	400	Thermometer ID	D #113	ď			□ No □ No		Corrected Temp. °C

† Cardinal cannot accept verbal changes. Please email changes to celey keene@cardinallabsnm.com

Date: Time:

Sampler - UPS - Bus - Other: Delivered By: (Circle One)

Opserved Tamp. °C Corrected Temp. "C

1.6

Sample Condition
Cool Intact
Ares Ares
No No

CHECKED BY: (Initials)

Turnaround Time: Thermometer ID #113

Standard Rush

Bacteria (only) Sample Condition
Cool Intact Observed Temp. '

Yes Yes
No Corrected Temp.

Observed Temp. °C Corrected Temp, °C

# CHAIN-OF-CUSTODY AND ANALYSIS REQUEST

### aboratories

101 East Marland, Hobbs, NM 88240 (575) 393-2326 FAX (575) 393-2476

Company Name	company name: cnsolum, LLC			BILL TO			AN	ANALYSIS REQUEST	
Project Manage	Project Manager: Hadi'c Green			P.O. #:					
Address: 3	Address: 3177 National Parks Husu	asks Husy		company: BTA 0.1	3.7				
city: Carlsbud	oud	State:	NM zip: 88226	-	ind				
Phone #: 43	Phone #: 432-557-8895			Address: 104 5 P	ec65 St				
Project #: 03	Project #: 03076 7638	Project Owner:	n	city: Midland					
Project Name:	Project Name: Ro; ) 184-134, 34 H-37H	34 H-37H			9701				
Project Location:	32108026, -103, 553151	6 -103, 50	315)	*					
Sampler Name:		,		Fax#:					
FOR LAB USE ONLY	d		MATRIX	PRESERV.	SAMPLING				
Lab I.D.	Sample I.D.	Depth (feet)	(G)RAB OR (C)OMP. # CONTAINERS GROUNDWATER WASTEWATER SOIL OIL	SLUDGE OTHER: ACID/BASE: ICE / COOL OTHER: DATE	BTEX	TPH	CI-		
11	BHOG	_	- ×	X	1450 ×	×	×		
2/	BHOLED	S	+	4 6/14/23 1220	1220 %	×	×		
PLEASE NOTE: Liability and analyses, All claims including service, in no event shall Ca affiliates or successors arisin	d Damages. Cardinal's liability and oil githose for negligence and any other rainal be liable on incidental or conso g out of or related to the performance	ent's exclusive remedy for a cause whatsoever shall be equental damages, including of services hereunder by 0	ally and Damages. Cardinal's liability and client's exclusive remedy for any daim arising whether based in contract or fart, shall be including those for negligence and any other cause whatbower shall be deemed valued unless made in writing and received by half cardinal be liable for incidental or consequental damages. Including without limitation, business also reputations, loss of use, or satisfing dut of or related to the performance of services hereunder by Cardinal, reparriess of whether such claim is based upon	PLEASE NOTE: Lability and Damages, Cardinal's liability and clients exclusive remedy for any dairn arising whether based in contract or tort, shall be limited to the amount paid by the client for the analyses. All dalms including those for negligence and any other cause whatboyers ratal be deemed wailed unless made in writing and received by Cardinal within 10 days after competion of the applicable service. In no event shall Cardinal Bable to incidental or consequential damages, including without limitation, business interruptions, loss of use, or loss of profits incurred by client, its subsidiaries, affiliates or successors writing out of or related to the performance of services hereunded by Cardinal, reparrides of whether such claims is based upon, pury of the above stated reasons or oftenwise.	of by the client for the strongletion of the application, its subsidiaries, asons or otherwise.	able			
Relinquished By:	-	Date: 19-23	Received By:		Verbal Result:	☐ Yes emailed.	Verbal Result:   Yes   No Add'l Phone #:  All Results are emailed. Please provide Email address:	Add'I Phone #: ide Email address:	
Relinquished By:		Date:	Received By:	Mund of	REMARKS:	reen	igreeno ensolum. com	COM	

† Cardinal cannot accept verbal changes. Please email changes to celey.keene@cardinallabsnm.com

Page 16 of 16



APPENDIX E

**NMOCD Notifications** 

From: <u>Velez, Nelson, EMNRD</u>

To: <u>Hadlie Green</u>

Cc: <u>Tacoma Morrissey</u>; <u>KBeaird@btaoil.com</u>

Subject: Extension Request - Rojo 10H-13H, 34H-37H (Incident Number nAPP2313055442)

**Date:** Monday, July 24, 2023 6:19:38 AM

Attachments: Outlook-hutosucq.png

### [ \*\*EXTERNAL EMAIL\*\*]

Good morning Hadlie,

Your time extension request is approved. Remediation Due date is updated to October 24, 2023.

Regards,

Nelson Velez • Environmental Specialist - Adv Environmental Bureau | EMNRD - Oil Conservation Division 1000 Rio Brazos Road | Aztec, NM 87410 (505) 469-6146 | nelson.velez@emnrd.nm.gov http://www.emnrd.state.nm.us/OCD/



From: Enviro, OCD, EMNRD

To: Hadlie Green

Cc: Bratcher, Michael, EMNRD; Velez, Nelson, EMNRD

Subject: RE: [EXTERNAL] BTA - Sampling Notification - Week of 06/12/2023

**Date:** Friday, June 9, 2023 7:21:41 AM

Attachments: <u>image005.jpg</u>

image006.png image007.png image008.png image009.png

### [ \*\*EXTERNAL EMAIL\*\*]

Hadlie,

Please be aware that notification requirements are **two business days**, per rule. You may proceed on your schedule. This, and all correspondence, should be included in the closure report to ensure inclusion in the project file.

JH

Jocelyn Harimon • Environmental Specialist

Environmental Bureau
EMNRD - Oil Conservation Division
1220 South St. Francis Drive | Santa Fe, NM 87505
(505)469-2821 | Jocelyn.Harimon@emnrd.nm.gov

http://www.emnrd.nm.gov



From: Hadlie Green <hgreen@ensolum.com>

**Sent:** Thursday, June 8, 2023 9:14 AM

**To:** Enviro, OCD, EMNRD < OCD.Enviro@emnrd.nm.gov>

**Cc:** Tacoma Morrissey <tmorrissey@ensolum.com>; Kelton Beaird <KBeaird@btaoil.com>; Nathan

Sirgo <nsirgo@btaoil.com>; Peter Van Patten <pvanpatten@ensolum.com>

Subject: [EXTERNAL] BTA - Sampling Notification - Week of 06/12/2023

CAUTION: This email originated outside of our organization. Exercise caution prior to clicking on links or opening attachments.

All,

BTA anticipates collecting confirmation samples at the following locations the week of June 12, 2023.

- Chiso 14 State Jet Pump Excavation / nAPP2205837214
  - Sampling Date: 6/12-13/2023 @ 9:00 AM MST
- Chiso 14 State 8711 #003H Wellhead / nAB1917652490
  - Sampling Date: 6/14-15/2023 @ 9:00 AM MST
- Chiso 14 State 8711 Flowline / nRM2034960665
  - Sampling Date: 6/14-15/2023 @ 9:00 AM MST
- Mesa 30 31 Tank Battery / nAPP2106930621
  - Sampling Date: 6/14/2023 @ 9:00 AM MST
- Rojo 10-13/34-37 / nAPP2313055442
  - Sampling Date: 6/15-16/2023 @ 9:00 AM MST

Thank you,



### **Hadlie Green**

Project Geologist 432-557-8895 hgreen@ensolum.com Ensolum, LLC From: <u>Velez, Nelson, EMNRD</u>
To: <u>Tacoma Morrissey</u>

Cc: Kelton Beaird; Hadlie Green; Aimee Cole

Subject: Re: [EXTERNAL] BTA-Variance Request-Rojo 10H-13H, 34H-37H- Incident Number nAPP2313055442

**Date:** Tuesday, October 31, 2023 1:15:41 PM

Attachments: <u>image001.png</u>

image002.png image003.png image004.png Outlook-m1ds4o3p.png

### [ \*\*EXTERNAL EMAIL\*\*]

Good afternoon Tacoma,

Your variance request of a five (5) point composite not to exceed 400 square feet for the floor/excavation bottom and 200 square feet for the sidewall samples are approved.

Please keep a copy of this communication for inclusion within the appropriate report submittal.

The OCD requires a copy of all correspondence relative to remedial activities be included in all proposals and/or final closure reports. Correspondence required to be included in reports may include, but not limited to, notifications for liner inspections, sample events, spill/release/fire, and request for time extensions or variances.

Regards,

Nelson Velez • Environmental Specialist - Adv Environmental Bureau | EMNRD - Oil Conservation Division 1000 Rio Brazos Road | Aztec, NM 87410 (505) 469-6146 | nelson.velez@emnrd.nm.gov http://www.emnrd.state.nm.us/OCD/



**From:** Tacoma Morrissey <tmorrissey@ensolum.com>

Sent: Tuesday, October 31, 2023 11:38 AM

**To:** Velez, Nelson, EMNRD <Nelson.Velez@emnrd.nm.gov>

**Cc:** Kelton Beaird <KBeaird@btaoil.com>; Hadlie Green <hgreen@ensolum.com>; Aimee Cole

<acole@ensolum.com>

Subject: [EXTERNAL] BTA-Variance Request-Rojo 10H-13H, 34H-37H- Incident Number

nAPP2313055442

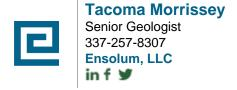
CAUTION: This email originated outside of our organization. Exercise caution prior to clicking on links or opening attachments.

Good Morning Mr. Velez,

I appreciate you taking the time to discuss this Site on the phone with me yesterday. Please see the variance request below.

Due to the estimated size of the excavation, lack of sensitive receptors at the Site, and depth to groundwater estimated to be between 51 and 100 feet bgs, BTA requests a variance for the frequency of excavation confirmation samples. BTA proposes to collect five-point composite samples at a sampling frequency of every 400 square feet from the floor of the excavation. The proposed sampling frequency would reduce the total number of floor samples from 117 samples to approximately 58 samples. Sidewall samples will be collected at a frequency of at least every 200 square feet. The 5-point composite samples will be collected by placing five equivalent aliquots of soil into a 1-gallon, resealable plastic bag and homogenizing the samples by thoroughly mixing. The excavation samples will be submitted for laboratory analysis of BTEX, TPH, and chloride.

Thank you,





APPENDIX F Form C-141 District I
1625 N. French Dr., Hobbs, NM 88240
District II
811 S. First St., Artesia, NM 88210
District III
1000 Rio Brazos Road, Aztec, NM 87410
District IV
1220 S. St. Francis Dr., Santa Fe, NM 87505

Responsible Party:

BTA Oil Producers, LLC

State of New Mexico Energy Minerals and Natural Resources Department

Oil Conservation Division 1220 South St. Francis Dr. Santa Fe, NM 87505 Form C-141 Revised August 24, 2018 Submit to appropriate OCD District office

Incident ID	nAPP2313055442
District RP	
Facility ID	fAPP2130133926
Application ID	

### **Release Notification**

### **Responsible Party**

OGRID: 260297

Contact Nam	e: Nathan	Sirgo			Contact Te	elephone: (432) 682-3753
Contact emai	l: nsirgo(	@btaoil.com			Incident #	(assigned by OCD)
Contact mail		104 South Pecos S Midland, TX 797				
			Location	of Ro	elease So	ource
Latitude	32.10	8028	(NAD 83 in dec	] ecimal deg	Longitude _ rees to 5 decin	-103.553151
Site Name: Ro	ојо 10Н-13Н	Н, 34Н-37Н			Site Type:	Tank Battery
Date Release	Discovered:	4/27/2023			API# (if app	olicable) 30-025-44458
Unit Letter	Section	Township	Range		Coun	ity
A	27	25S	33E		Lea	<u>-</u>
Crude Oil		(s) Released (Select all Volume Released		ı calculatio	ons or specific	justification for the volumes provided below)  Volume Recovered (bbls)
☐ Produced		Volume Release				Volume Recovered (bbls) 130
		produced water		chloride	in the	☐ Yes ☐ No
Condensa		Volume Release				Volume Recovered (bbls)
Natural Gas Volume Released (Mcf)				Volume Recovered (Mcf)		
Other (des	scribe)	Volume/Weight	Released (provide	e units)		Volume/Weight Recovered (provide units)
	s been stopp					owl. The release occurred on and off pad. The source of onse and removal of saturated soil from the release area

Page 76 of 81

Incident ID	nAPP2313055442
District RP	
Facility ID	fAPP2130133926
Application ID	

Was this a major	If YES, for what reason(s) does the respon	sible party consider this a major release?
release as defined by 19.15.29.7(A) NMAC?	Release greater than 25 bbls	
⊠ Yes □ No		
If VEC was immediate a	otics siven to the OCD2 Develope? To ush	om? When and by what many (alone amail ata)?
	tacted NMOCD via email on 4/28/2023.	om? When and by what means (phone, email, etc)?
	Initial Re	esponse
The responsible p	party must undertake the following actions immediately	unless they could create a safety hazard that would result in injury
The source of the rele	ease has been stopped.	
☐ The impacted area ha	s been secured to protect human health and	the environment.
Released materials ha	we been contained via the use of berms or di	ikes, absorbent pads, or other containment devices.
<u> </u>	ecoverable materials have been removed and d above have <u>not</u> been undertaken, explain w	
Don 10 15 29 8 R (4) NM	AC the responsible party may commence to	emediation immediately after discovery of a release. If remediation
has begun, please attach	a narrative of actions to date. If remedial e	efforts have been successfully completed or if the release occurred lease attach all information needed for closure evaluation.
regulations all operators are public health or the environr failed to adequately investig	required to report and/or file certain release notified ment. The acceptance of a C-141 report by the Otate and remediate contamination that pose a threat	pest of my knowledge and understand that pursuant to OCD rules and fications and perform corrective actions for releases which may endanger CD does not relieve the operator of liability should their operations have at to groundwater, surface water, human health or the environment. In responsibility for compliance with any other federal, state, or local laws
Printed Name: Nathan	J. Sirgo	Title: Operations Manager
Signature: Mattur	1.4; I com	Date:5/16/2023
email: nsirgo@btaoi	I.com	Telephone: 432-682-3753
OCD Only		
Received by:		Date:

**Location** Rojo 7811 27 Fed com 10,11,12,13/34,35,36,37

API # 30-025-44458
Spill Date 4/27/2023

Spill Description 6in poly going to owl blew apart the fused seam

ONX APP SQ FT 18440

Spill Dimensions - Inside Containment ENTER - Length of Spill ENTER - Width of Spill ENTER - Saturation Depth of Spill Calculated Volume - In Containment Only	SAND 609 feet feet inches 0 BBL	CALICHE feet feet inches 0 BBL	40%	SAND CAL CALICHE Cal 29504 25816 2950.4 2581.6
Spill Dimensions - Outside Containment ENTER - Length of Spill ENTER - Width of Spill ENTER - Saturation Depth of Spill	2950 feet 10 feet 1 inches	2582 feet 10 feet 1 inches		
ENTER - Porosity Factor (see chart below)  Oil Cut - Well Test / Vessel Throughput or Contents  Oil  Water (if leak on water sytem enter 1)  Calculated Oil Cut	0.2 decimal  0 1 0	0.003 decimal		
Volume Recovered in Truck /100% Recoverable in Containment ENTER - Recovered Oil Outside Containment ENTER - Recovered Water Outside Containment  Calculated Values Release of Oil in Soil - Unrecovered Release of Water in Soil - Unrecovered	0 BBL 130 BBL calculated 0.000 BBL 87.563 BBL	0 BBL 130 BBL  calculated 0.000 BBL 1.150 BBL		
Unrecovered Total Release	87.563 <b>BBL</b> 87.563 <b>BBL</b>	1.150 BBL 1.150 BBL		

Types of Soil	Porosity Factor
Gravel	0.25
Sand	0.20
Clay/silt/sand Mix	0.15
Clay	0.05
Caliche	0.03
Unknown	0.25

**Calculated Values** 

Total Release of Oil

**Total Release** 

Total Release of Water

TOTAL RELEASE 650 BBL

0 **BBL** 

395 BBL

395 **BBL** 

calculated

0 **BBL** 

254 BBL **254** BBL

calculated

Oil Cut (or Water X Cut)

(Length X Width X Depth X 1 ft/12 in) X Porosity 5.615 ft<sup>3</sup> / BBL

	Page 78 of 8
Incident ID	nAPP2313055442
District RP	
Facility ID	
Application ID	

### **Site Assessment/Characterization**

This information must be provided to the appropriate district office no later than 90 days after the release discovery date.

What is the shallowest depth to groundwater beneath the area affected by the release?	<u>51-100</u> (ft bgs)					
Did this release impact groundwater or surface water?	☐ Yes ⊠ No					
Are the lateral extents of the release within 300 feet of a continuously flowing watercourse or any other significant watercourse?	☐ Yes ⊠ No					
Are the lateral extents of the release within 200 feet of any lakebed, sinkhole, or playa lake (measured from the ordinary high-water mark)?	☐ Yes ⊠ No					
Are the lateral extents of the release within 300 feet of an occupied permanent residence, school, hospital, institution, or church?	☐ Yes ⊠ No					
Are the lateral extents of the release within 500 horizontal feet of a spring or a private domestic fresh water well used by less than five households for domestic or stock watering purposes?	☐ Yes ⊠ No					
Are the lateral extents of the release within 1000 feet of any other fresh water well or spring?	☐ Yes ⊠ No					
Are the lateral extents of the release within incorporated municipal boundaries or within a defined municipal fresh water well field?	☐ Yes ⊠ No					
Are the lateral extents of the release within 300 feet of a wetland?	☐ Yes ⊠ No					
Are the lateral extents of the release overlying a subsurface mine?	☐ Yes ⊠ No					
Are the lateral extents of the release overlying an unstable area such as karst geology?	☐ Yes ⊠ No					
Are the lateral extents of the release within a 100-year floodplain?	☐ Yes ⊠ No					
Did the release impact areas <b>not</b> on an exploration, development, production, or storage site?	⊠ Yes □ No					
Attach a comprehensive report (electronic submittals in .pdf format are preferred) demonstrating the lateral and vertical extents of soil contamination associated with the release have been determined. Refer to 19.15.29.11 NMAC for specifics.						
Characterization Report Checklist: Each of the following items must be included in the report.						
<ul> <li>Scaled site map showing impacted area, surface features, subsurface features, delineation points, and monitoring we</li> <li>Field data</li> <li>Data table of soil contaminant concentration data</li> <li>Depth to water determination</li> <li>Determination of water sources and significant watercourses within ½-mile of the lateral extents of the release</li> <li>Boring or excavation logs</li> <li>Photographs including date and GIS information</li> <li>Topographic/Aerial maps</li> </ul>	lls.					

If the site characterization report does not include completed efforts at remediation of the release, the report must include a proposed remediation plan. That plan must include the estimated volume of material to be remediated, the proposed remediation technique, proposed sampling plan and methods, anticipated timelines for beginning and completing the remediation. The closure criteria for a release are contained in Table 1 of 19.15.29.12 NMAC, however, use of the table is modified by site- and release-specific parameters.

□ Laboratory data including chain of custody

Received by OCD: 10/31/2023 2:51:49 PM Form C-141 State of New Mexico Page 4 Oil Conservation Division

	Page 79 of 8.	1
Incident ID	nAPP2313055442	
District RP		
Facility ID		

Application ID

I hereby certify that the information given above is true and complete to the best of my knowledge and understand that pursuant to OCD rules and regulations all operators are required to report and/or file certain release notifications and perform corrective actions for releases which may endanger public health or the environment. The acceptance of a C-141 report by the OCD does not relieve the operator of liability should their operations have failed to adequately investigate and remediate contamination that pose a threat to groundwater, surface water, human health or the environment. In addition, OCD acceptance of a C-141 report does not relieve the operator of responsibility for compliance with any other federal, state, or local laws and/or regulations.				
Printed Name:Kelton Beaird	Title:Environmental Manager			
Signature:	Date:10/31/2023			
email:KBeaird@btaoil.com	Telephone:432-312-2203			
OCD Only				
Received by: Shelly Wells	Date: 10/31/2023			

	Page 80 of 81	l
Incident ID	nAPP2313055442	
District RP		
Facility ID		
Application ID		

### **Remediation Plan**

Remediation Plan Checklist: Each of the following items must be included in the plan.				
<ul> <li>Detailed description of proposed remediation technique</li> <li>Scaled sitemap with GPS coordinates showing delineation point</li> <li>Estimated volume of material to be remediated</li> <li>Closure criteria is to Table 1 specifications subject to 19.15.29.1</li> <li>Proposed schedule for remediation (note if remediation plan times)</li> </ul>	2(C)(4) NMAC			
Deferral Requests Only: Each of the following items must be con	ofirmed as part of any request for deferral of remediation.			
Contamination must be in areas immediately under or around prodeconstruction.	oduction equipment where remediation could cause a major facility			
Extents of contamination must be fully delineated.				
Contamination does not cause an imminent risk to human health, the environment, or groundwater.				
	e and remediate contamination that pose a threat to groundwater, acceptance of a C-141 report does not relieve the operator of			
Printed Name: Kelton Beaird	Title: Environmental Manager			
Signature:	Date:10/31/2023			
email: KBeaird@btaoil.com	Telephone: 432-312-2203			
OCD Only				
Received by: Shelly Wells	Date: 10/31/2023			
Approved	Approval			
Signature:	Date:			

District I
1625 N. French Dr., Hobbs, NM 88240
Phone: (575) 393-6161 Fax: (575) 393-0720

District II 811 S. First St., Artesia, NM 88210 Phone:(575) 748-1283 Fax:(575) 748-9720

District III 1000 Rio Brazos Rd., Aztec, NM 87410 Phone:(505) 334-6178 Fax:(505) 334-6170

1220 S. St Francis Dr., Santa Fe, NM 87505 Phone:(505) 476-3470 Fax:(505) 476-3462

**State of New Mexico Energy, Minerals and Natural Resources Oil Conservation Division** 1220 S. St Francis Dr. **Santa Fe, NM 87505** 

CONDITIONS

Action 281536

### **CONDITIONS**

	0.0015
Operator:	OGRID:
BTA OIL PRODUCERS, LLC	260297
104 S Pecos	Action Number:
Midland, TX 79701	281536
	Action Type:
	[C-141] Release Corrective Action (C-141)

### CONDITIONS

Created By	Condition	Condition Date
scwells	Remediation Plan Approved. Variance request to collect five-point composite samples at a sampling frequency of every 400 square feet from the floor of the excavation is approved. Submit remediation closure report to OCD by May 16, 2024.	