Volume calculator

There was no volume calculator prepared when the spill occurred.



Pima Environmental Services 5614 N. Lovington Highway Hobbs, NM 88240 575-964-7740

October 3, 2024

Bureau of Land Management 620 East Green Street Carlsbad, NM 88220

NMOCD District 2 811 S. First Street Artesia, NM 88210

Re: Remediation Work Plan Jones Federal B #3 API No. 30-015-10394 GPS: Latitude 32.642550 Longitude -103.824556 UL P, Section. 23, T19S, R31E Eddy County, NM NMOCD Ref. No. NMLB1129240104

Pima Environmental Services, LLC. (Pima) has been contracted by Devon Energy Production, LLC. (Devon) to write a remediation work plan for a crude oil release that occurred at the Jones Federal B #3 ("Jones"). The initial C-141 was submitted on October 6, 2011 (Appendix C). This incident was assigned Incident ID NMLB1129240104 by the New Mexico Oil Conservation Division (NMOCD).

Site Characterization

The Jones is located approximately fourteen (14) miles southeast of Loco Hills, NM. This spill site is in Unit P, Section 23, Township 19S, Range 31E, Latitude 32.642550 Longitude -103.824556, Eddy County, NM. Figure 1 references a Location Map.

Per the New Mexico Bureau of Geology and Mineral Resources, the geology is made up deposits of Interlayered eolian sands and piedmont-slope deposits along the eastern flank of the Pecos River valley, primarily between Roswell and Carlsbad. Typically capped by thin eolian deposits. The soil in this area is made up of Berino complex, 0 to 3 percent slopes, eroded according to the United States Department of Agriculture Natural Resources Conservation Service soil survey (Appendix B). The drainage courses in this area are well drained. There is a low potential for karst geology to be present around the Jones (Figure 3).

According to the New Mexico Office of the State Engineer, depth to the nearest groundwater in this area is 102 feet below grade surface (BGS). According to the United States Geological Survey (USGS), the nearest groundwater is 141 feet BGS. The closest waterway is a Salt Playa and is located approximately 3.75 miles to the south of this location. See Appendix A for referenced water surveys.

Table 1 NMAC and Closure Criteria 19.15.29									
Depth to Groundwater		Cons	tituent & Limits						
(Appendix A)	Chlorides	Total TPH	GRO+DRO	BTEX	Benzene				
<50'	600 mg/kg	100 mg/kg	100 mg/kg	50 mg/kg	10 mg/kg				
51-100'	10,000 mg/kg	2,500 mg/kg	1,000 mg/kg	50 mg/kg	10 mg/kg				
>100'	20,000 mg/kg	2,500 mg/kg	1,000 mg/kg	50 mg/kg	10 mg/kg				

Reference Figure 2 for a Topographic Map.

Release Information

<u>NMLB1129240104</u>: On October 1, 2011, the separator went off on a high level and oil was spraying out of a vent line. The lease operator shut the well in immediately so the separator could be repaired. The released fluids were calculated to be approximately 32 barrels (bbls) of crude oil. A vacuum truck was able to recover approximately 24 bbls of standing fluid.

Site Assessment and Soil Sampling Results

On January 8, 2021, Pima mobilized personnel to the site to assess the area. We sampled the impacted area. Laboratory results of this sampling event can be found in the following data table. An Original Site Map can be found in Figure 4.

	1-8-21 Soil Sample Results											
	NMOCD Table 1 Closure Criteria 19.15.29 NMAC (Lack of Data <50')											
	Devon Energy- Jones Federal B #3											
	NM Approved Laboratory Results											
Sample ID												
		0-6"	ND	ND	ND	802	597	1399	480			
S1	1/8/2021	1'	ND	ND	ND	833	599	1432	448			
51	1/0/2021	2'	ND	ND	ND	246	197	443	240			
		3'	ND	ND	ND	43.9	10.8	54.7	272			
		0-6"	ND	ND	ND	3490	1940	5430	768			
S2	1/0/2021	1'	ND	ND	ND	801	499	1300	432			
52	1/8/2021	2'	ND	ND	ND	378	224	602	272			
		3'	ND	ND	ND	116	76.1	192.1	128			
		0-6"	2.86	ND	126	7430	2710	10266	3000			
S3	1/0/2021	1'	3.76	ND	159	4580	1160	5899	2280			
55	1/8/2021	2'	22.6	0.429	1400	15200	3380	19980	1920			
		3'	23.1	0.261	1070	10300	2400	13770	1630			
		0-6"	77.5	ND	802	11300	2640	14742	2600			
64	1/0/2021	1'	25	0.089	225	3230	853	4308	1090			
S4	1/8/2021	2'	ND	ND	ND	ND	ND	ND	720			
		3'	ND	ND	ND	34	ND	34	464			
BG-1		0	ND	ND	ND	ND	ND	ND	32			
BG-2	1/8/2021	0	ND	ND	ND	ND	ND	ND	160			
BG-3		0	ND	ND	ND	ND	ND	ND	32			

ND- Analyte Not Detected

Remediation Activities

On February 26th, 2021, Pima mobilized personnel and equipment to conduct remedial activities. In the vicinity of S-2 we excavated an area approximately 15'x10'x1' BGS. In the vicinity of S-3 we excavate an area approximately 15'x10'x4' BGS. In the vicinity of S-4 we excavated an area approximately 15'x15'x2' BGS. Bottom and sidewall composite samples were obtained to ensure that the horizontal extents of the contamination had been removed. Unfortunately, some of the contamination still existed in S-2 and S-3. Each composite sample was representative of no more than 200 square feet. The laboratory results of this sampling event can be found in the following data table. A Site Map can be found in Figure 5.

	NMOCD Table 1 Closure Criteria 19.15.29 NMAC (Lack of Data <50')													
	DEVON ENERGY - Jones Federal B #3													
Sample 2-26-			NM Approved Laboratory Results											
Sample ID	Depth (BGS)	BTEX mg/kg												
S2-SW	1'	ND	ND	ND	228	96.9	324.9	352						
S2-EW	1'	ND	ND	ND	161	63.9	224.9	640						
S2-WW	1'	ND	ND	ND	86.1	23.2	109.3	208						
S2-NW	1'	666	29.8	3560	11800	1990	17350	928						
S2-CB	1'	0.791	ND	11.7	2280	637	2928.7	832						
S3-SW	1'	ND	ND	ND	1630	447	2077	496						
S3-EW	1'	2.85	ND	156	5970	1290	7416	544						
S3-WW	1'	ND	ND	ND	772	345	1117	224						
S3-NW	1'	1.47	ND	130	3790	743	4663	480						
S3-CB	1'	ND	ND	ND	550	191	741	464						
S4-SW	1'	ND	ND	ND	75.4	22.2	97.6	288						
S4-EW	1'	ND	ND	ND	236	125	361	160						
S4-WW	1'	ND	ND	ND	ND	ND	0	64						
S4-NW	1'	ND	ND	ND	ND	ND	0	48						
S4-CB	1'	ND	ND	ND	374	214	588	80						

2-26-21 Soil Sample Results

ND- Analyte Not Detected

On March 5, 2021, Pima returned to continue remedial activities. In the vicinity of S-2, we extended the north side wall by 1', and removed 1' of soil from the bottom. In the vicinity of S-3, we extended the south, east and north side walls by 1' each. Pima personnel collected confirmation samples to verify all contaminated soil had been removed. The contaminated soil, which was approximately 71 cubic yards, was hauled to an approved, lined disposal facility and clean backfill material was brought in. Laboratory results of this sampling event can be found in the following data table. A Confirmation Sample Map can be found in Figure 6.

	NMOCD		losure Crite		1		Data <50')			
	DEVON ENERGY - JONES FED B #3									
Sample Date 3-5-21 NM Approved Laboratory Results										
Sample ID	Depth (BGS)	BTEX mg/kg	TPH							
CS2-NW	1'	ND	ND	ND	ND	ND	ND	-		
CS2-CB	2'	ND	ND	ND	ND	ND	ND	-		
CS3-SW	1'	ND	ND	ND	ND	ND	ND	-		
CS3-EW	1'	ND	ND ND ND ND ND _							
CS3-NW	1'	ND	ND	ND	ND	ND	ND	-		

3-5-21 Confirmation Sample Results

ND- Analyte Not Detected

Complete laboratory reports can be found in Appendix E.

Countermeasures due to Rejection: (22670)

On January 12, 2023, the NMOCD denied the remediation closure report citing: "The OCD has rejected the submitted Application for administrative approval of a release notification and corrective action (C-141), for incident ID (n#) NMLB1129240104 for the following reasons:

Closure report denied. Depth to groundwater data is inadequate. Additional delineation is required. Submit work plan by 4/14/2023.

The rejected C-141 can be found in the OCD Online: Permitting - Action Status, under the Application ID: 22670. Please review and make the required correction(s) prior to resubmitting. If you have any questions why this application was rejected or believe it was rejected in error, please contact me prior to submitting an additional C-141."

On January 17 & 30, 2023, in response to a rejected closure report, Pima Environmental returned to the Jones to conduct further delineation activities. Pima collected two additional bottom samples around S2 and S3, along with four side wall samples labeled SW1-SW4. The laboratory results of this sampling event can be found in the following data tables. A Delineation Map can be found in Figure 7.

NN	NMOCD Table 1 Closure Criteria 19.15.29 NMAC (Lack of Data <50')										
	DEVON ENERGY - JONES FED B #3										
Sample Date: 1/17/23 NM Approved Laboratory Results											
Sample ID	Depth (BGS)	BTEX mg/kg	Benzene mg/kg	GRO mg/kg	DRO mg/kg	MRO mg/kg	Total TPH mg/kg	Cl mg/kg			
S-2	4'	ND	ND	ND	ND	ND	ND	ND			
S-3	4'	ND ND ND ND ND ND ND ND ND ND ND ND									

1-17-2023 and 1-30-2023 Delineation Soil Sample Results

NN	NMOCD Table 1 Closure Criteria 19.15.29 NMAC (Lack of Data <50')									
	DEVON ENERGY - JONES FED B #3									
Sample Date: 1/30/23 NM Approved Laboratory Results										
Sample ID	Depth (BGS)	BTEX mg/kg	Benzene mg/kg	GRO mg/kg	DRO mg/kg	MRO mg/kg	Total TPH mg/kg	Cl mg/kg		
SW 1	4'	ND	ND	ND	ND	ND	ND	ND		
SW 2	4'	ND	ND	ND	ND	ND	ND	ND		
SW 3	4'	ND	ND	ND	ND	ND	ND	ND		
SW 4	4'	ND	ND	ND	ND	ND	ND	ND		

ND- Analyte Not Detected

On September 22, 2023, after submitting a 48-hour notification (Appendix C) Pima returned to collect confirmation samples at 4' on CS2, CS3 & CS4 and 5-point composite sidewall samples from surface, 1', 2', 3', and 4' on CS 2 W1-W4, CS 3 W1-4, CS4 W1-4, and CS 4 W1-4 to show full delineation was achieved and site was remediated to the most stringent levels listed in Table 1 of 19.15.29 NMAC. Laboratory results of this sampling event can be found in the following data table. A Confirmation Sample Map can be found in Figure 8.

	9-22-2023 Confirmation Sample Results												
	NMOCD Table 1 Closure Criteria 19.15.29 NMAC (Lack of Data <50')												
	DEVON ENERGY - JONES FED B #3												
Sample D 9/22/23	ate:	NM Approved Laboratory Results											
Sample ID	Depth (BGS)	BTEX mg/kg	Benzene mg/kgGRO mg/kgDRO mg/kgMRO mg/kgTotal TPH mg/kgClmg/ mg/kg										
CS 2	4'	ND	ND	ND	ND	ND	ND	20.4					
CS 3	4'	ND	ND	ND	ND	ND	ND	ND					
CS 4	4'	ND	ND	ND	ND	ND	ND	ND					
CS 2 W1	0'-4'	ND	ND	ND	ND	ND	ND	ND					
CS 2 W2	0'-4'	ND	ND	ND	ND	ND	ND	ND					
CS 2 W3	0'-4'	ND	ND	ND	ND	ND	ND	ND					
CS 2 W4	0'-4'	ND	ND	ND	ND	ND	ND	ND					
CS 3 W1	0-4'	ND	ND	ND	ND	ND	ND	ND					
CS 3 W2	0-4'	ND	ND	ND	ND	ND	ND	ND					
CS 3 W3	0'-4'	ND	ND	ND	ND	ND	ND	ND					
CS 3 W4	0'-4'	ND	ND	ND	ND	ND	ND	ND					
CS 4 W1	0'-4'	ND	ND	ND	ND	ND	ND	ND					
CS 4 W2	0'-4'	ND	ND	ND	ND	ND	ND	ND					
CS 4 W3	0'-4'	ND	ND	ND	ND	ND	ND	ND					
CS 4 W4	0'-4'	ND	ND	ND	ND	ND	ND	ND					

9-22-2023 Confirmation Sample Results

ND- Analyte Not Detected

Complete laboratory reports can be found in Appendix E.

Remediation Work Plan due to Rejection: (363668)

On August 8, 2024, the NMOCD denied the remediation closure report citing:

"The OCD has rejected the submitted Application for administrative approval of a release notification and corrective action (C-141), for Incident ID (n#) NMLB1129240104 for the following reason:

• Remediation closure denied. Sample S1 (1/5/2021) exceeds closure criteria and was not address in remedial activities. Table in submitted report indicates release is being closed at the most stringent criteria of <50 feet depth to groundwater. If water data has been updated, update the closure report to include new documentation.

"The rejected C-141 can be found in the OCD Online: Permitting -Action Status, under the Application ID: 363668. Please review and make the required correction(s) prior to resubmitting. If you have any questions why this application was rejected or believe it was rejected in error, please contact me prior to submitting an additional C-141."

Remediation Work Plan

On behalf of Devon Energy, Pima proposes to remediate the area of S1 by the following method:

- 1. Submit a one-call through the NM811 system.
- 2. The estimated volume of soil to be remediated is approximately 23 cubic yards. This is based on a 200 square foot area and An average depth of 3 feet bgs.

- 3. We propose to excavate the entire area by mechanical and hand excavation means and dispose of the contaminated soil at an NMOCD-approved disposal facility. A Proposed Excavation Map can be found in Figure 9.
- 4. After Devon submits a 48-hour notification we will collect 5-point composite samples from the excavated area. These sample points will be base samples from the excavated area, and sidewall samples from the walls of the excavated area representative of no more than 200 square feet.
- 5. Upon final receipt of lab reports showing contamination levels are under the regulatory limits of Table 1 NMAC 19.15.29, clean, like backfill material will be used to backfill the excavation and a closure report will be submitted to the NMOCD portal for review and approval.
- 6. Work will commence within 30 days of approval of this work plan by NMOCD and will be completed within 30 days after the start of construction.

Should you have any questions or need additional information, please feel free to contact DelRae Geller at 806-724-5391 or <u>delrae@pimaoil.com</u>.

Respectfully,

DelRae Geller

DelRae Geller Project Manager Pima Environmental Services, LLC.

Attachments

Figures:

- 1- Location Map
- 2- Topographic Map
- 3- Karst Map
- 4- Original Site Map
- 5- Site Map
- 6- Confirmation Sample Map
- 7- Delineation Map
- 8- Confirmation Sample Map
- 9- Proposed Excavation Map

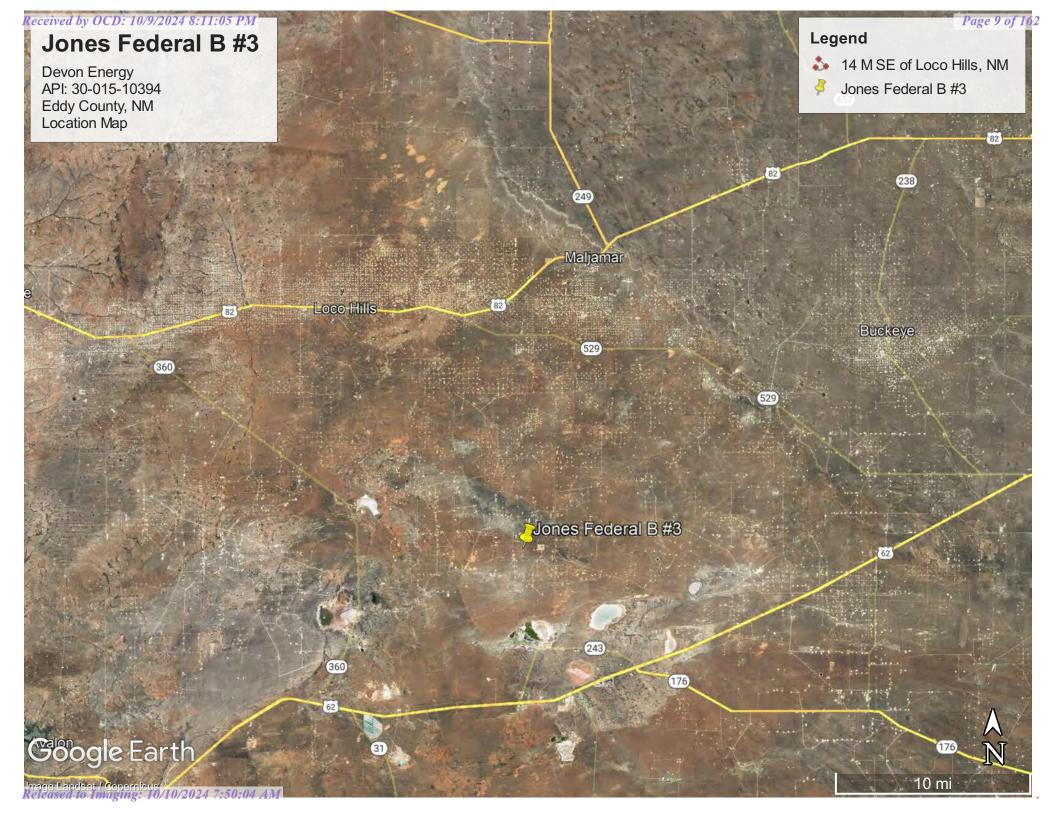
Appendices:

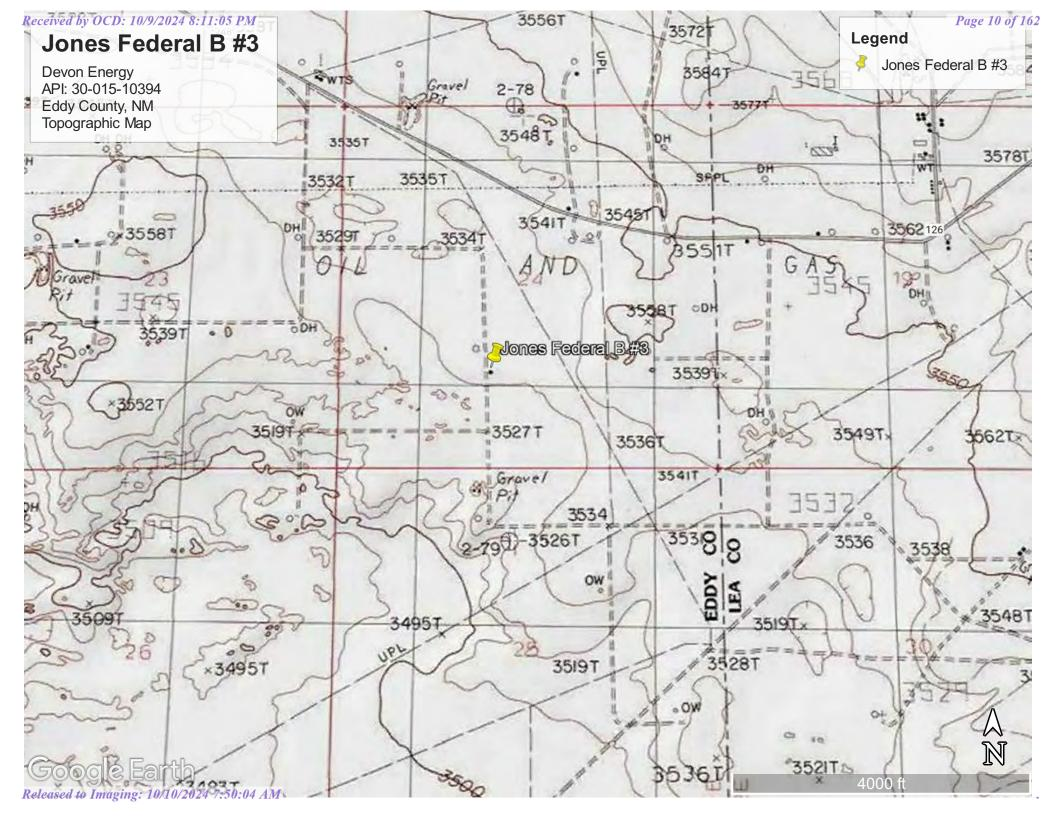
- Appendix A Referenced Water Surveys
- Appendix B Soil Survey and Geological Data
- Appendix C C-141 Form, 48-Hour Notification
- Appendix D Photographic Documentation
- Appendix E Laboratory Reports

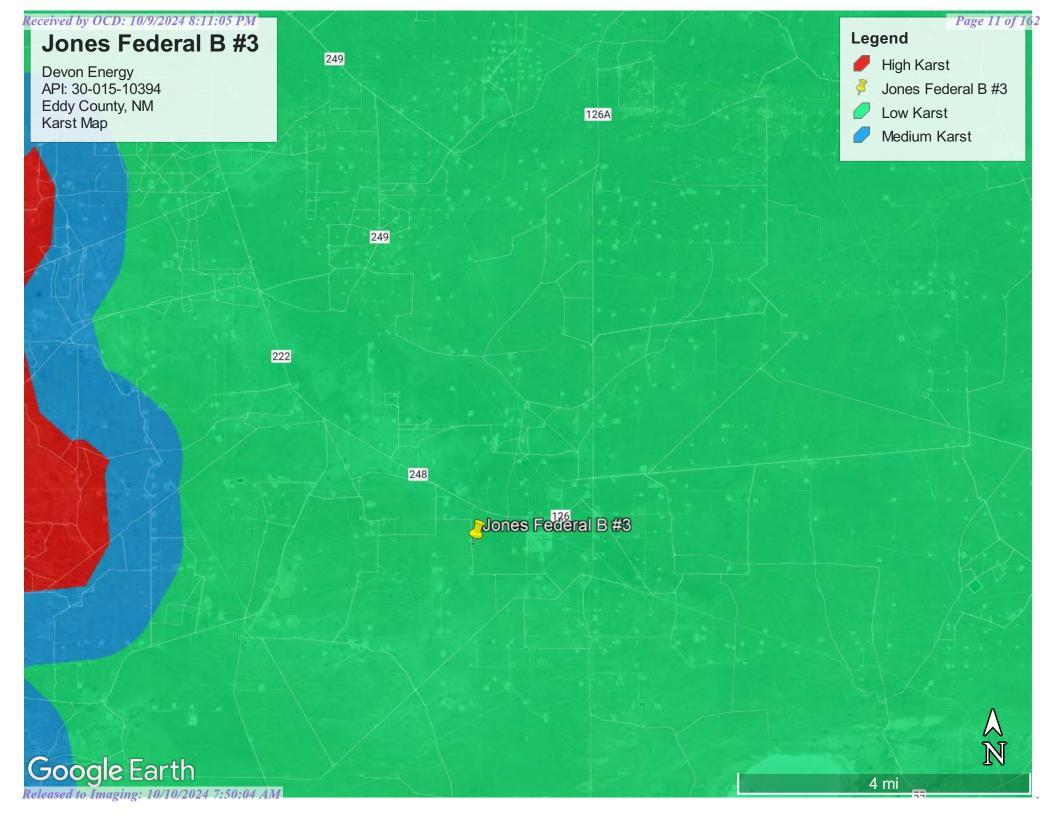


Figures:

- 1-Location Map
- 2-Topographic Map
- 3-Karst Map
- 4-Original Site Map
- 5-Site Map
- 6-Confirmation Sample Map
- 7-Delineation Map
- 8-Confirmation Sample Map
- 9-Proposed Excavation Map







Devon Energy

Jones Fed B 3 AP# 30-015-10394 Eddy County, NM Release occurred at Jones Battery **Original Site Map**



oode

Devon Energy

Jones Fed B #3 API# 30-015-10394 Eddy County, NM Site Map 2-26-21



Google Earth Released to Imaging: 10/10/2024 7:50:04 AM

Devon Energy

Jones Fed B #3 API# 30-015-10394 Eddy County, NM Confirmation Sample Map 3-5-21

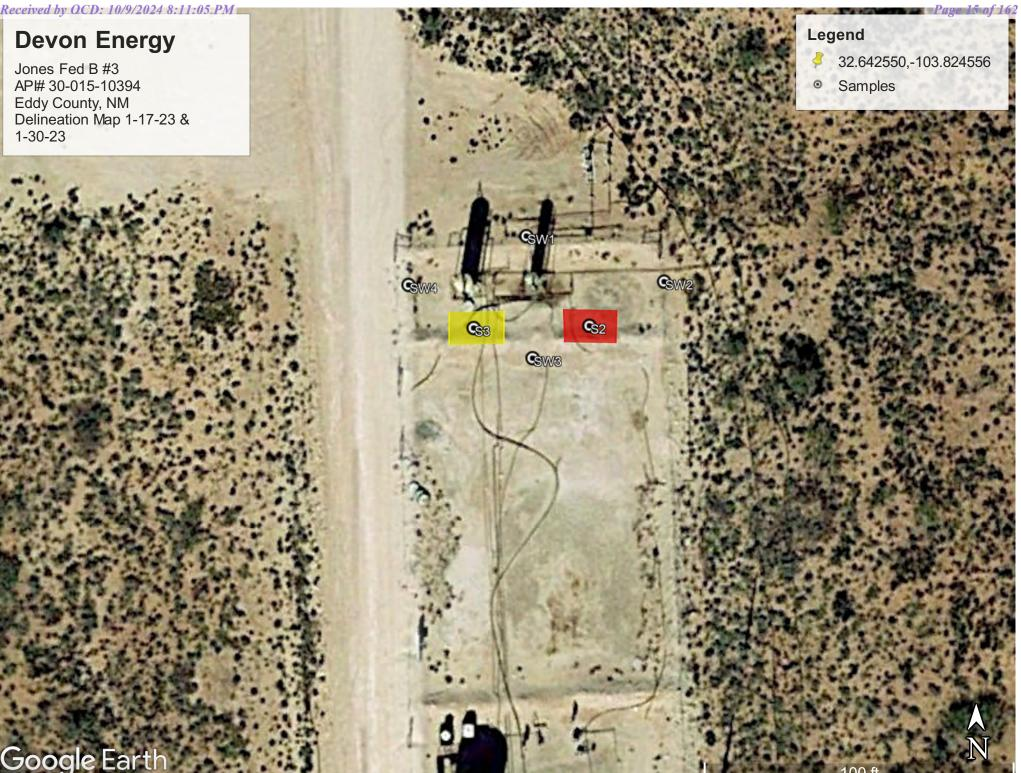


- 32.642550,-103.824556
- Confirmation Samples

CCS2NW **CCS3NW C**S2CB **C**S3EW **C**S3SW **Google Earth** 50 f Released to Imaging: 10/10/2024 7:50:04 AM

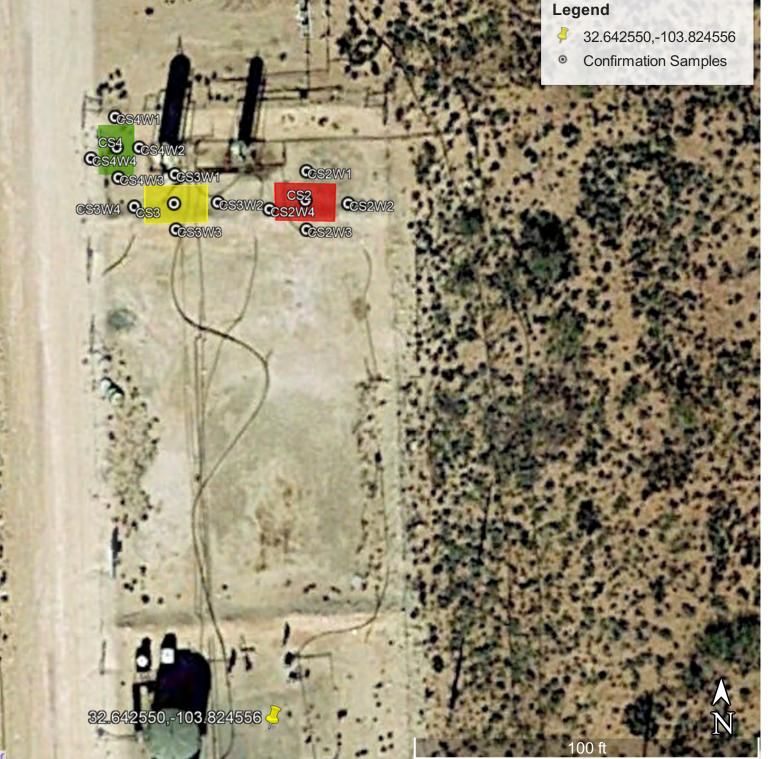
Devon Energy

Jones Fed B #3 AP# 30-015-10394 Eddy County, NM Delineation Map 1-17-23 & 1-30-23



Devon Energy

Jones Fed B #3 API# 30-015-10394 Eddy County, NM Confirmation Sample Map 9-22-23



Page 16 of 162


Jones Federal B #3

Devon Energy API: 30-015-10394 Eddy County, NM Proposed Excavation Map

oogle Earth

Released to Imaging: 10/10/2024 7::

G



Puge 17 of 162



Appendix A

Water Surveys: OSE USGS Surface Water Map



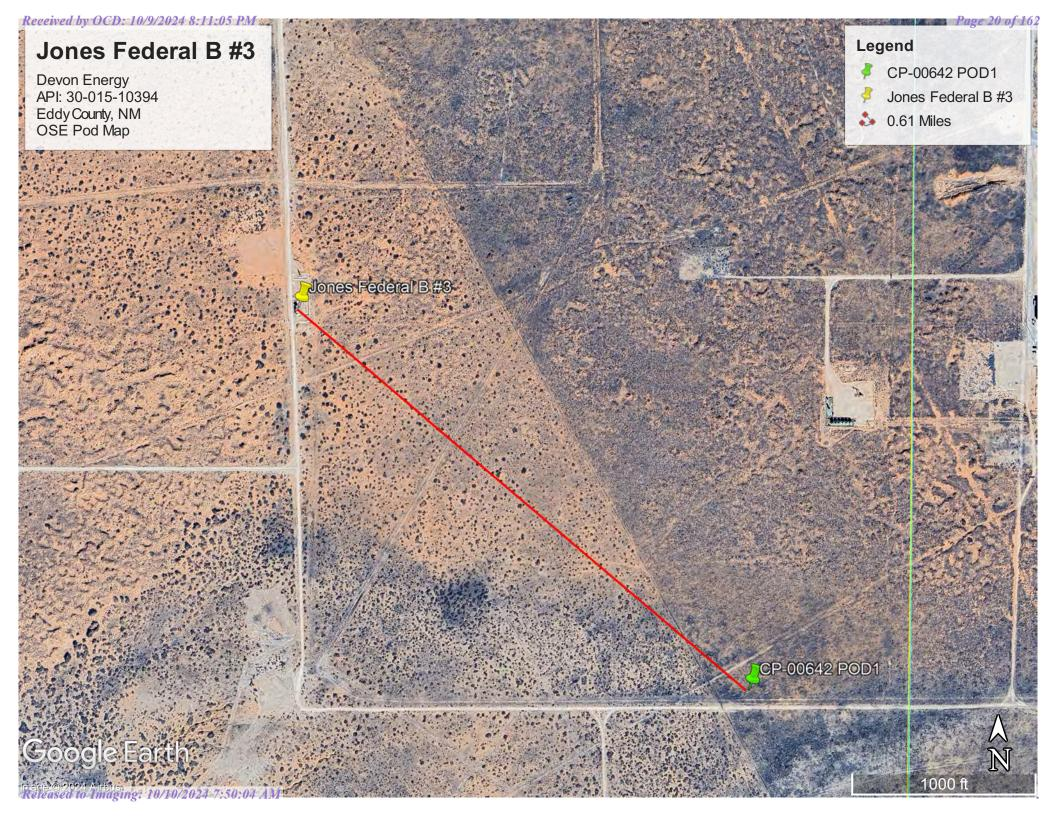
New Mexico Office of the State Engineer Water Column/Average Depth to Water

(A CLW##### in the POD suffix indicates the POD has been replaced & no longer serves a water right file.)	(R=POD replaced, O=orpha C=the fil	ned,	I							3=SW 4=SI	/		a i		
water fight file.)	closed)	DOD		(qua	irtei	rs are	smalle	est to la	rgest) (N	AD83 UTM in n	neters)	(In f	teet)	
		POD Sub-		0	0	Q								v	Vater
POD Number	Code	10 00 10	County	-	-	-		Tws	Rng	Х	Y	DistanceDept	thWellDep		
<u>CP 00642 POD1</u>		СР	ED				25	19S	31E	611025	3611657* 🌍	988	250		
<u>CP 01939 POD1</u>		СР	ED	2	4	2	26	19S	31E	609488	3611347 🌍	1196			
<u>CP 00563 POD1</u>		СР	LE	1	1	2	19	19S	32E	612118	3613376* 🌍	2170	300		
<u>CP 00640 POD1</u>		СР	LE		2	2	19	19S	32E	612621	3613280* 🌍	2577	260	102	158
<u>CP 00641 POD1</u>		СР	ED		4	1	36	19S	31E	610247	3609634* 🌍	2636	300	130	170
<u>CP 00639 POD1</u>		СР	LE		3	1	20	19S	32E	613029	3612880* 🌍	2845	350	345	5
<u>CP 01554 POD2</u>		СР	LE	2	2	1	22	19S	31E	607165	3613322 🌍	3258	400		
<u>CP 01554 POD1</u>		СР	LE	2	2	1	22	19S	31E	607166	3613354 🌍	3269	400		
<u>CP 01656 POD2</u>		СР	LE	3	4	3	17	19S	32E	613364	3613648 🌍	3404	70		
<u>CP 01656 POD3</u>		СР	LE	3	4	3	17	19S	32E	613374	3613633 🌍	3408	30		
<u>CP 01656 POD1</u>		СР	LE	3	4	3	17	19S	32E	613368	3613646 🌍	3408	70		
<u>CP 01864 POD1</u>		СР	ED	4	2	1	34	19S	31E	607068	3609824 🌍	4013	110		
<u>CP 00829 POD1</u>		СР	LE		2	4	16	19S	31E	606165	3614009* 🌍	4439	120		
											Avera	ge Depth to Wate	r:	192 fe	et
												Minimum Dep	oth:	102 fe	et
												Maximum Dep	th:	345 fe	et
Record Count: 13															
UTMNAD83 Radius	<u>s Search (in</u>	<u>meters)</u>	<u>:</u>												
Easting (X): 610	0249.84		North	ning	(Y):	3612	270.6			Radius: 5000				
*UTM location was derived	from PLSS -	see Help													

The data is furnished by the NMOSE/ISC and is accepted by the recipient with the expressed understanding that the OSE/ISC make no warranties, expressed or implied, concerning the accuracy, completeness, reliability, usability, or suitability for any particular purpose of the data.

7/10/23 5:17 PM

WATER COLUMN/ AVERAGE DEPTH TO WATER





USGS Home Contact USGS Search USGS

National Water Information System: Web Interface

LISGS	Water	Resources
0000	a a a c a c a c a c a c a c a c a c a c	ICS001CCS

Data Category:		Geographic Area:		
Groundwater	~	United States	~	GO

Click to hideNews Bulletins

- Explore the NEW <u>USGS National Water Dashboard</u> interactive map to access realtime water data from over 13,500 stations nationwide.
- Full News 🔊

Groundwater levels for the Nation

Important: <u>Next Generation Monitoring Location Page</u>

Search Results -- 1 sites found

site_no list =

• 323807103510601

Minimum number of levels = 1

Save file of selected sites to local disk for future upload

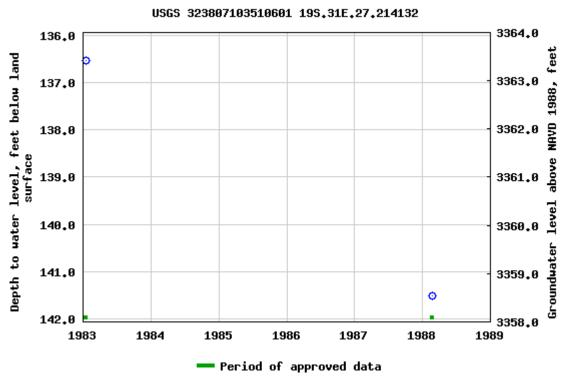
USGS 323807103510601 19S.31E.27.214132

Available data for this site Groundwater: Field measurements V GO

Eddy County, New Mexico Hydrologic Unit Code 13060011 Latitude 32°38'07", Longitude 103°51'06" NAD27 Land-surface elevation 3,500 feet above NAVD88 The depth of the well is 177 feet below land surface. This well is completed in the Other aquifers (N99990THER) national aquifer. This well is completed in the Rustler Formation (312RSLR) local aquifer.

Output formats

Table of data	
Tab-separated data	
Graph of data	
Reselect period	



Breaks in the plot represent a gap of at least one year between field measurements. Download a presentation-quality graph

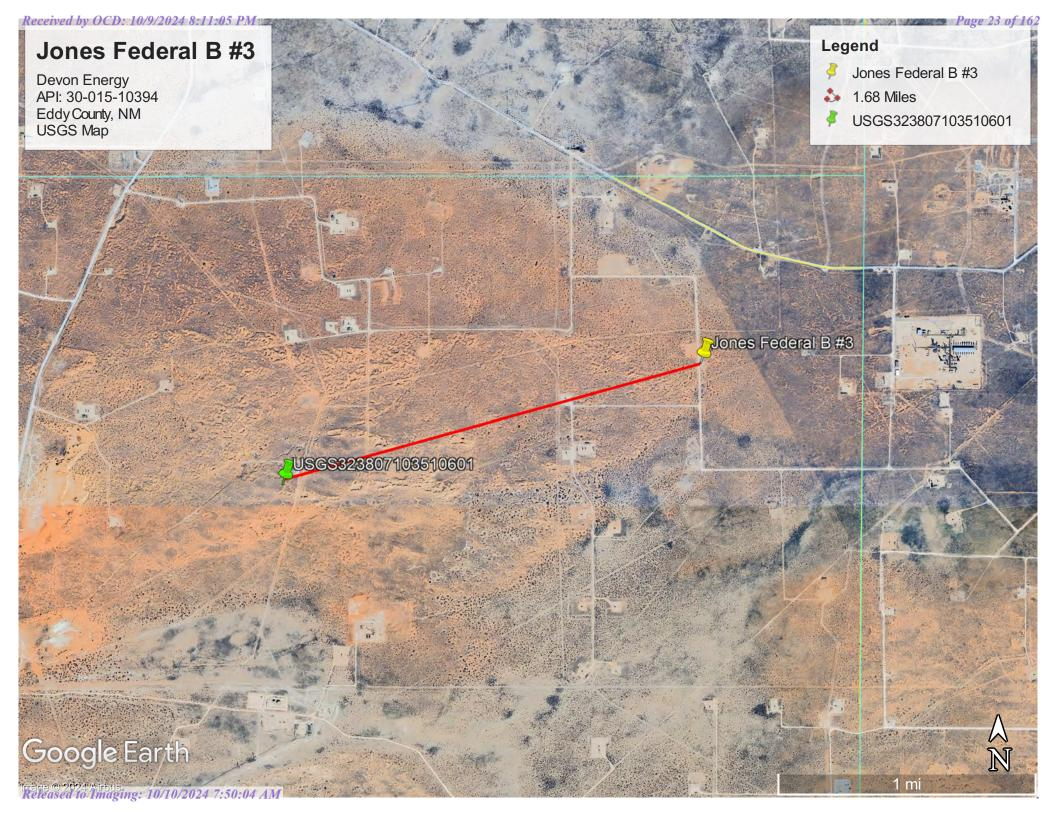
Questions or Comments Automated retrievals Help Data Tips Explanation of terms Subscribe for system changes News

Accessibility FOIA Privacy Policies and Notices

U.S. Department of the Interior | U.S. Geological Survey Title: Groundwater for USA: Water Levels URL: https://nwis.waterdata.usgs.gov/nwis/gwlevels?



Page Contact Information: <u>USGS Water Data Support Team</u> Page Last Modified: 2023-07-10 18:58:25 EDT 0.55 0.48 nadww02







Appendix B

Soil Survey & Geological Data FEMA Flood Map Wetlands Map Map Unit Description: Berino complex, 0 to 3 percent slopes, eroded---Eddy Area, New Mexico

Eddy Area, New Mexico

BB—Berino complex, 0 to 3 percent slopes, eroded

Map Unit Setting

National map unit symbol: 1w43 Elevation: 2,000 to 5,700 feet Mean annual precipitation: 5 to 15 inches Mean annual air temperature: 57 to 70 degrees F Frost-free period: 180 to 260 days Farmland classification: Not prime farmland

Map Unit Composition

Berino and similar soils: 60 percent Pajarito and similar soils: 25 percent Minor components: 15 percent Estimates are based on observations, descriptions, and transects of the mapunit.

Description of Berino

Setting

Landform: Plains, fan piedmonts Landform position (three-dimensional): Riser Down-slope shape: Convex Across-slope shape: Linear Parent material: Mixed alluvium and/or eolian sands

Typical profile

H1 - 0 to 17 inches: fine sand H2 - 17 to 58 inches: sandy clay loam H3 - 58 to 60 inches: loamy sand

Properties and qualities

Slope: 0 to 3 percent
Depth to restrictive feature: More than 80 inches
Drainage class: Well drained
Runoff class: Low
Capacity of the most limiting layer to transmit water (Ksat): Moderately high to high (0.60 to 2.00 in/hr)
Depth to water table: More than 80 inches
Frequency of flooding: None
Frequency of ponding: None
Calcium carbonate, maximum content: 40 percent
Maximum salinity: Very slightly saline to slightly saline (2.0 to 4.0 mmhos/cm)
Sodium adsorption ratio, maximum: 1.0
Available water supply, 0 to 60 inches: Moderate (about 8.0 inches)

Interpretive groups

Land capability classification (irrigated): None specified

Land capability classification (nonirrigated): 7e Hydrologic Soil Group: B Ecological site: R070BD003NM - Loamy Sand Hydric soil rating: No

Description of Pajarito

Setting

Landform: Dunes, plains, interdunes Landform position (three-dimensional): Side slope Down-slope shape: Convex, linear Across-slope shape: Convex, linear Parent material: Mixed alluvium and/or eolian sands

Typical profile

H1 - 0 to 9 inches: loamy fine sand *H2 - 9 to 72 inches:* fine sandy loam

Properties and qualities

Slope: 0 to 3 percent
Depth to restrictive feature: More than 80 inches
Drainage class: Well drained
Runoff class: Very low
Capacity of the most limiting layer to transmit water (Ksat): High (2.00 to 6.00 in/hr)
Depth to water table: More than 80 inches
Frequency of flooding: None
Frequency of ponding: None
Calcium carbonate, maximum content: 40 percent
Maximum salinity: Nonsaline (0.0 to 1.0 mmhos/cm)
Sodium adsorption ratio, maximum: 1.0
Available water supply, 0 to 60 inches: Moderate (about 8.0 inches)

Interpretive groups

Land capability classification (irrigated): 2e Land capability classification (nonirrigated): 7e Hydrologic Soil Group: A Ecological site: R070BD003NM - Loamy Sand Hydric soil rating: No

Minor Components

Pajarito

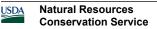
Percent of map unit: 4 percent Ecological site: R070BD003NM - Loamy Sand Hydric soil rating: No

Wink

Percent of map unit: 4 percent Ecological site: R070BD003NM - Loamy Sand Hydric soil rating: No

Cacique

Percent of map unit: 4 percent



Ecological site: R070BD004NM - Sandy *Hydric soil rating:* No

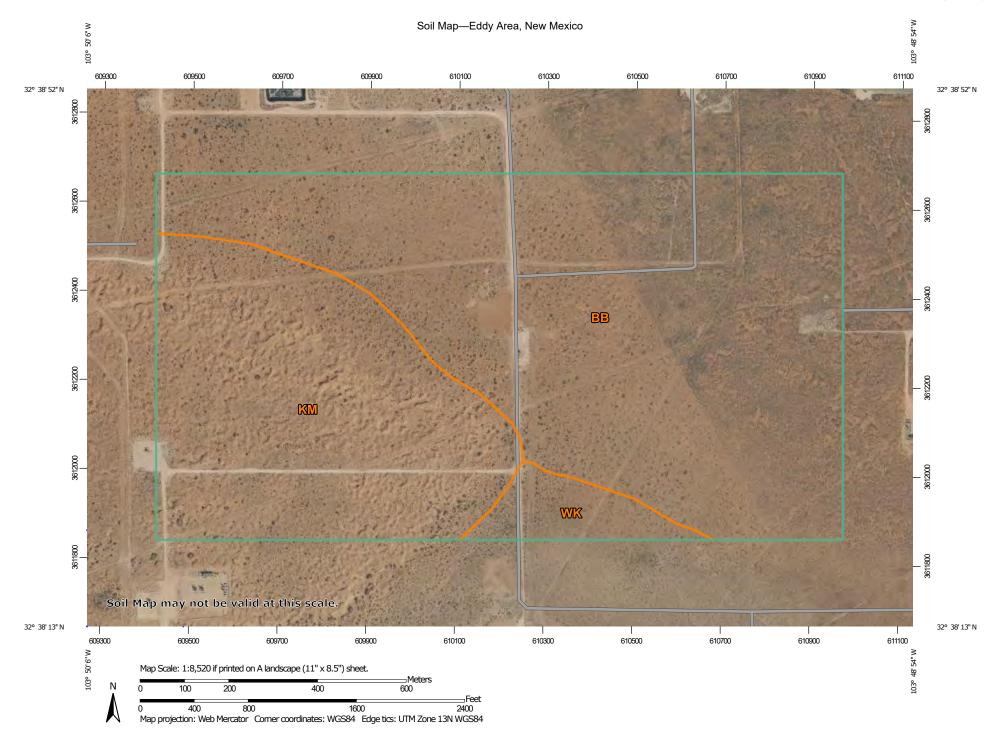
Kermit

Percent of map unit: 3 percent Ecological site: R070BD005NM - Deep Sand Hydric soil rating: No

Data Source Information

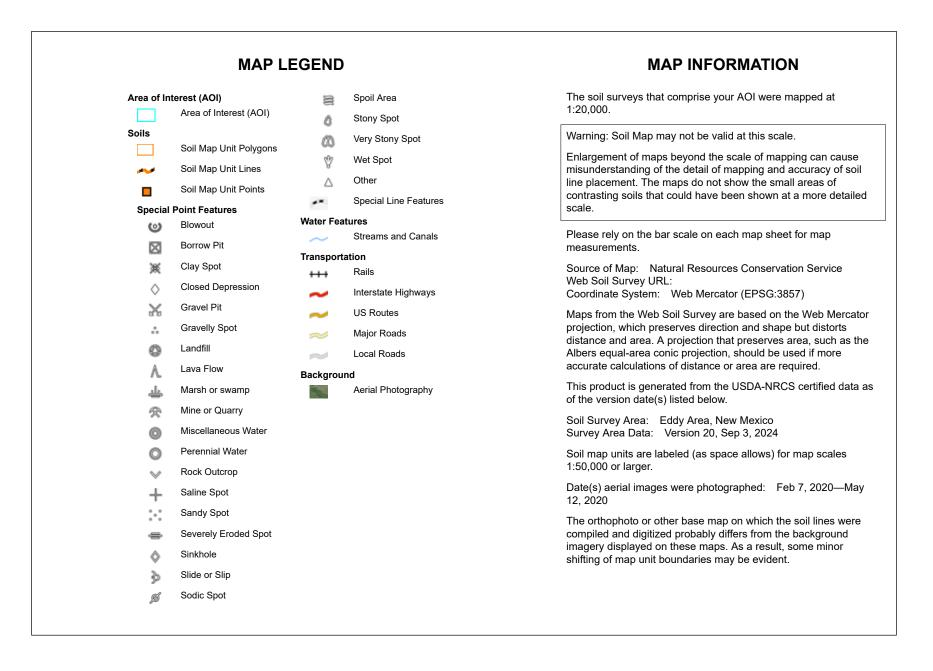
Soil Survey Area: Eddy Area, New Mexico Survey Area Data: Version 18, Sep 8, 2022





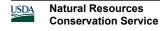
USDA Natural Resources Conservation Service Released to Imaging: 10/10/2024 7:50:04 AM

Web Soil Survey National Cooperative Soil Survey 10/3/2024 Page 1 of 3



Map Unit Legend

Map Unit Symbol	Map Unit Name	Acres in AOI	Percent of AOI		
ВВ	Berino complex, 0 to 3 percent slopes, eroded	195.6	61.9%		
КМ	Kermit-Berino fine sands, 0 to 3 percent slopes	107.5	34.0%		
WK	Wink loamy fine sand, 0 to 3 percent slopes, eroded	13.0	4.1%		
Totals for Area of Interest		316.1	100.0%		




Received by OCD: 10/9/2024 8:11:05 PM National Flood Hazard Layer FIRMette



Legend

Page 32 of 162



Releasea to Imaging: 10/10/202409.50:04 AM 1,500

Basemap: USGS National Map: Orthoimagery: Data refreshed October, 2020

Wetlands Map



July 10, 2023

Wetlands

- Estuarine and Marine Deepwater
- Estuarine and Marine Wetland

- Freshwater Forested/Shrub Wetland

Freshwater Emergent Wetland

Freshwater Pond

Lake Other Riverine

This map is for general reference only. The US Fish and Wildlife Service is not responsible for the accuracy or currentness of the base data shown on this map. All wetlands related data should be used in accordance with the layer metadata found on the Wetlands Mapper web site.

Released to Imaging: 10/10/2024 7:50:04 AM



Appendix C

C-141 Form 48-Hour Notification

Received by	OCD: 10/	9/2024 8:11	:05 PM								Page 35 of 162	
District I 1625 N. French District II				State of New Mexico Energy Minerals and Natural Resources					Form C-141 Revised March 17, 1999			
1301 W Grand Avenue, Artesia, NM 88210 District III				Oil Conservation Division					Submit 2 Copies to appropriate District Office in accordance			
1000 Kio Brazos Koad, Aztec, NM 8/410						St. Franc					e in accordance ile 116 on back	
1220 S St. Francis Dr., Santa Fe, NM 87505 Sat						a Fe, NM 87505					side of form	
30-015-10394 Release Notification and Corrective Action												
nMLB/129240104 OPERATOR Initial Report Final Report												
Name of Company Devon Energy 6/37						Contact Roger Hernandez						
Address						Telephone No. 575748-5238						
Artesia, N												
Facility N	lame Jon	es Federal	B #3			Facility Type Oil Well						
Surface C	Owner			Mineral O	wne	ner			Lease	Lease No.		
				LOCAT	IOI	N OF RE	LEASE					
Unit Letter	Section 23	Township 19S	Range 31E		vorth/ South	South Line	Feet from the 660	East/ East	West Line	County Eddy County		
Type of Rele				NATU	RE	OF REL	EASE Release 32 BO		V-1 T			
Source of Re			· · ·			lour of Occurrence	e	Volume Recovered 24 BO Date and Hour of Discovery 10-1-11				
Separator						10-1-11	12:10 PM		12:10 PM			
Was Immediate Notice Given?						If YES, To Whom? BLM (Justin ?) Carlsbad Area Office d OCD (Randy Dade) Artesia Office						
By Whom?	Merle Lev					Date and Hour BLM (10-3-11 9:30 AM) OCD (10-3-11 9:35 AM)						
Was a Water				_		If YES, Volume Impacting the Watercourse.						
			Yes 🗵	No						·····		
If a Waterco	urse was Im	pacted, Descr	ibe Fully.	k					RE	CEIVED		
N/A										T 06 2011		
										00 2011		
Describe Ca	use of Probl	em and Reme	n Taken.*		N			NMOC	MOCD ARTESIA			
Separator w	ent off on h	igh level and o	oil was spi	aying out a vent line	e. Lea	ase Operator	shut well in and lo	eft it do	wn until sej	parator is repaired		
		and Cleanup		cen.* 0'. Area will be scra	mod	about 2" of f						
-												
I hereby cert	ify that the	information gi	iven above	is true and complete	e to th	ne best of my	knowledge and u	ndersta	nd that purs	suant to NMOCD	rules and	
public health	or the envi	ronment. The	acceptane	nd/or file certain rele e of a C-141 report 1	by the	e NMOCD m	arked as "Final R	eport" o	loes not reli	ieve the operator of	of liability	
should their	operations h	nave failed to a	adequately	investigate and rem	ediate	e contaminati	on that pose a thr	eat to g	round water	r, surface water, h	uman health	
federal, state	, or local la	ws and/or regu	lations.	tance of a C-141 rep	ort d	oes not reliev	e the operator of	respons	ibility for c	ompliance with ar	ly other	
							OIL CON	SERV	ATION	DIVISION	,	
Signature: +	Adrien	nevVerk	lor					1.1				
Signature: Adrienne Verkler						Approved by Signed BSupervision Demonster						
Printed Name	e: Adrienn	e Verkler					ICT 1 9 201					
Title: Field	Tech II					ل Approval Dat		-	Expiration	Date:		
Date: 10-4-1	Phone	(575) 748-0	174							Attached 🗌		
				rv		Conditions of		es &		20.	201	
Attach Additional Sheets If Necessary						Remediation per OCD Rules & idelines. SUBMIT REMEDIATION			6	2RP-	121	
				ſ		POSAL NO	LATER THAN	•		ı		
						11/19	2011	-	elineation	n required for		
				-		, ,		5	· · · , i PH	& <u>Chlorides</u>		
						-						

Released to Imaging: 10/10/2024 7:50:04 AM

1

Received by OCD: 10/9/2024 8:11:05 PM Form C-141 State of New Mexico

Oil Conservation Division

Incident ID

District RP Facility ID Application ID

Site Assessment/Characterization

This information must be provided to the appropriate district office no later than 90 days after the release discovery date.

What is the shallowest depth to groundwater beneath the area affected by the release?						
Did this release impact groundwater or surface water?						
Are the lateral extents of the release within 300 feet of a continuously flowing watercourse or any other significant watercourse?	🗌 Yes 🗶 No					
Are the lateral extents of the release within 200 feet of any lakebed, sinkhole, or playa lake (measured from the ordinary high-water mark)?	🗌 Yes 🔭 No					
Are the lateral extents of the release within 300 feet of an occupied permanent residence, school, hospital, institution, or church?	🗌 Yes 🗴 No					
Are the lateral extents of the release within 500 horizontal feet of a spring or a private domestic fresh water well used by less than five households for domestic or stock watering purposes?	🗌 Yes 📐 No					
Are the lateral extents of the release within 1000 feet of any other fresh water well or spring?	Yes X No					
Are the lateral extents of the release within incorporated municipal boundaries or within a defined municipal fresh water well field?	🗌 Yes 🗶 No					
Are the lateral extents of the release within 300 feet of a wetland?	Yes X No					
Are the lateral extents of the release overlying a subsurface mine?	🗌 Yes д No					
Are the lateral extents of the release overlying an unstable area such as karst geology?	🗌 Yes ᡵ No					
Are the lateral extents of the release within a 100-year floodplain?	🗌 Yes ᡵ No					
Did the release impact areas not on an exploration, development, production, or storage site?	🗌 Yes 🕅 No					

Attach a comprehensive report (electronic submittals in .pdf format are preferred) demonstrating the lateral and vertical extents of soil contamination associated with the release have been determined. Refer to 19.15.29.11 NMAC for specifics.

Characterization Report Checklist: Each of the following items must be included in the report.

- x Scaled site map showing impacted area, surface features, subsurface features, delineation points, and monitoring wells.
- \mathbf{x} Field data
- x Data table of soil contaminant concentration data
- **x** Depth to water determination
- x Determination of water sources and significant watercourses within ½-mile of the lateral extents of the release
- Boring or excavation logs
- **x** Photographs including date and GIS information
- x Topographic/Aerial maps
- Laboratory data including chain of custody

If the site characterization report does not include completed efforts at remediation of the release, the report must include a proposed remediation plan. That plan must include the estimated volume of material to be remediated, the proposed remediation technique, proposed sampling plan and methods, anticipated timelines for beginning and completing the remediation. The closure criteria for a release are contained in Table 1 of 19.15.29.12 NMAC, however, use of the table is modified by site- and release-specific parameters.

Page 3

Received by OCD: 10/	/9/2024 8:11:05 PM State of New Mexico			Page 37 of 162
			Incident ID District RP	NMLB1129240104
Page 4	Oil Conservation Division	ion Division		
			Facility ID	
			Application ID	
regulations all operator public health or the em failed to adequately in addition, OCD accepta and/or regulations. Printed Name:	e information given above is true and complete to the rs are required to report and/or file certain release noti vironment. The acceptance of a C-141 report by the C vestigate and remediate contamination that pose a three ince of a C-141 report does not relieve the operator of Dale Woodall all@dvn.com	fications and perform co OCD does not relieve the at to groundwater, surfa responsibility for comp	orrective actions for rele e operator of liability sho ice water, human health liance with any other feo ntal Professional	ases which may endanger ould their operations have or the environment. In deral, state, or local laws
OCD Only				
Received by:		Date:		

Page 6

Incident ID	NMLB1129240104
District RP	
Facility ID	
Application ID	

Closure

The responsible party must attach information demonstrating they have complied with all applicable closure requirements and any conditions or directives of the OCD. This demonstration should be in the form of a comprehensive report (electronic submittals in .pdf format are preferred) including a scaled site map, sampling diagrams, relevant field notes, photographs of any excavation prior to backfilling, laboratory data including chain of custody documents of final sampling, and a narrative of the remedial activities. Refer to 19.15.29.12 NMAC.

Closure Report Attachment Checklist: Each of the following items must be included in the closure report.

X A scaled site and sampling diagram as described in 19.15.29.11 NMAC

 \mathbf{x} Photographs of the remediated site prior to backfill or photos of the liner integrity if applicable (Note: appropriate OCD District office must be notified 2 days prior to liner inspection)

X Laboratory analyses of final sampling (Note: appropriate ODC District office must be notified 2 days prior to final sampling)

k Description of remediation activities

I hereby certify that the information given above is true and complete to the best of my knowledge and understand that pursuant to OCD rules and regulations all operators are required to report and/or file certain release notifications and perform corrective actions for releases which may endanger public health or the environment. The acceptance of a C-141 report by the OCD does not relieve the operator of liability should their operations have failed to adequately investigate and remediate contamination that pose a threat to groundwater, surface water, human health or the environment. In addition, OCD acceptance of a C-141 report does not relieve the operator of responsibility for compliance with any other federal, state, or local laws and/or regulations. The responsible party acknowledges they must substantially restore, reclaim, and re-vegetate the impacted surface area to the conditions that existed prior to the release or their final land use in accordance with 19.15.29.13 NMAC including notification to the OCD when reclamation and re-vegetation are complete.

Printed Name: Dale Woodall	Title: Environmental Professional
Signature:	Date:
email:dale.woodall@dvn.com	Telephone:575-748-1839
OCD Only	
Received by:	Date:
	of liability should their operations have failed to adequately investigate and water, human health, or the environment nor does not relieve the responsible for regulations.
Closure Approved by:	Date:
Printed Name:	



Gio PimaOil <gio@pimaoil.com>

Confirmation Samples for Jones Federal B #3-NMLB1129240104 (2RP-921).

2 messages

Gio PimaOil <gio@pimaoil.com> To: OCD.Enviro@emnrd.nm.gov, Tom Pima Oil <tom@pimaoil.com> Wed, Sep 20, 2023 at 2:55 PM

Good Afternoon,

Pima Environmental would like to notify you that we will begin collecting confirmation samples at the Jones Federal B #3

for incident NMLB1129240104 (2RP-921). Pima personnel are scheduled to be on site for this sampling event at approximately 3:30 p.m. on Friday, September 22, 2023. If you have any questions or concerns, please let me know. Thank you.

iio Gomex

Project Manager cell-806-782-1151 Office- 575-964-7740 Pima Environmental Services, LLC.

Rodgers, Scott, EMNRD <Scott.Rodgers@emnrd.nm.gov> Wed, Sep 20, 2023 at 3:03 PM To: Gio PimaOil <gio@pimaoil.com>, Tom Pima Oil <tom@pimaoil.com>, "Maxwell, Ashley, EMNRD" <Ashley.Maxwell@emnrd.nm.gov>, "Bratcher, Michael, EMNRD" <mike.bratcher@emnrd.nm.gov>

The OCD has received your notification. Include a copy of this and all notifications in the remedial and/or closure reports to ensure the notifications are documented in the project file.

Scott Rodgers • Environmental Specialist

Environmental Bureau

EMNRD - Oil Conservation Division

8801 Horizon Blvd. NE, Suite 260 | Albuquerque, NM 87113

505.469.1830 | scott.rodgers@emnrd.nm.gov

http://www.emnrd.nm.gov/ocd



From: Gio PimaOil <gio@pimaoil.com> Sent: Wednesday, September 20, 2023 2:56 PM To: Enviro, OCD, EMNRD <OCD.Enviro@emnrd.nm.gov>; Tom Pima Oil <tom@pimaoil.com> Subject: [EXTERNAL] Confirmation Samples for Jones Federal B #3-NMLB1129240104 (2RP-921).

CAUTION: This email originated outside of our organization. Exercise caution prior to clicking on links or opening attachments.

[Quoted text hidden]



Appendix D

Photographic Documentation



PHOTOGRAPHIC DOCUMENTATION

SITE NAME: Jones Federal B #3

Assessment





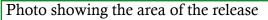
Photo showing the area of the release

Site information sign



Photo showing the area of the release





5614 N Lovington Hwy, Hobbs NM 88240 AM 575-964-7740





Photo showing the area of the release



Photo showing the area of the release



Photo showing the area of the release



Photo showing the area of the release

Received by OCD: 10/9/2024 8:11:05 PM Pima Environmental Services, LLC.



PHOTOGRAPHIC DOCUMENTATION

SITE NAME: Jones Federal B #3

Excavation



Photo showing the depth of the excavation site.




Photo showing the depth of the excavation site.



Photo showing the depth of the excavation site.



Photo showing the depth of the excavation site

5614 N Lovington Hwy, Hobbs NM 88240 AM 575-964-7740





Photo showing the depth of the excavation site.



Photo showing the depth of the excavation site.



Photo showing the depth of the excavation site.



Photo showing the depth of the excavation site.





Photo showing the depth of the excavation site.



Photo showing the depth of the excavation site.



Photo showing the depth of the excavation site.



Photo showing the depth of the excavation site.

Received by OCD: 10/9/2024 8:11:05 PM Pima Environmental Services, LLC.



PHOTOGRAPHIC DOCUMENTATION

SITE NAME: Jones Federal B #3

Backfill



Photo showing the area being completed and backfilled.



Photo showing the area being completed and backfilled.



Photo showing the area being completed and backfilled.



Photo showing the area being completed and backfilled.

5614 N Lovington Hwy, Hobbs NM 88240 AM 575-964-7740





Photo showing the area being completed and backfilled.



Photo showing the area being completed and backfilled.



Photo showing the area being completed and backfilled.



Photo showing the area being completed and backfilled.



Appendix E

Laboratory Reports



January 12, 2021

CHRIS JONES PIMA ENVIROMENTAL 1601 N TURNER STE. 500 HOBBS, NM 88240

RE: JONES FED B3

Enclosed are the results of analyses for samples received by the laboratory on 01/08/21 13:15.

Cardinal Laboratories is accredited through Texas NELAP under certificate number T104704398-20-13. Accreditation applies to drinking water, non-potable water and solid and chemical materials. All accredited analytes are denoted by an asterisk (*). For a complete list of accredited analytes and matrices visit the TCEQ website at www.tceq.texas.gov/field/ga/lab_accred_certif.html.

Cardinal Laboratories is accreditated through the State of Colorado Department of Public Health and Environment for:

Method EPA 552.2	Haloacetic Acids (HAA-5)
Method EPA 524.2	Total Trihalomethanes (TTHM)
Method EPA 524.4	Regulated VOCs (V1, V2, V3)

Accreditation applies to public drinking water matrices.

This report meets NELAP requirements and is made up of a cover page, analytical results, and a copy of the original chain-of-custody. If you have any questions concerning this report, please feel free to contact me.

Sincerely,

Celey D. Keine

Celey D. Keene Lab Director/Quality Manager



Analytical Results For:

		PIMA ENVIROMENTAL CHRIS JONES 1601 N TURNER STE. 500 HOBBS NM, 88240 Fax To:		
Received:	01/08/2021		Sampling Date:	01/08/2021
Reported:	01/12/2021		Sampling Type:	Soil
Project Name:	JONES FED B3		Sampling Condition:	** (See Notes)
Project Number:	#53 JONES BATTER	RΥ.	Sample Received By:	Tamara Oldaker
Project Location:	DEVON ENERGY - ED	DDY CO NM		

Sample ID: S 1 - 0-6" (H210057-01)

BTEX 8021B	mg	/kg	Analyze	d By: MS					
Analyte	Result	Reporting Limit	Analyzed	Method Blank	BS	% Recovery	True Value QC	RPD	Qualifier
Benzene*	<0.050	0.050	01/11/2021	ND	1.99	99.4	2.00	8.19	QR-03
Toluene*	<0.050	0.050	01/11/2021	ND	1.95	97.7	2.00	9.09	
Ethylbenzene*	<0.050	0.050	01/11/2021	ND	1.90	95.0	2.00	9.54	
Total Xylenes*	<0.150	0.150	01/11/2021	ND	5.58	93.0	6.00	9.35	
Total BTEX	<0.300	0.300	01/11/2021	ND					
Surrogate: 4-Bromofluorobenzene (PID	96.6	% 73.3-12	9						
Chloride, SM4500Cl-B	mg,	/kg	Analyzed By: GM						
Analyte	Result	Reporting Limit	Analyzed	Method Blank	BS	% Recovery	True Value QC	RPD	Qualifier
Chloride	480	16.0	01/11/2021	ND	400	100	400	3.92	
TPH 8015M	mg/	/kg	Analyzed By: MS						
Analyte	Result	Reporting Limit	Analyzed	Method Blank	BS	% Recovery	True Value QC	RPD	Qualifier
GRO C6-C10*	<10.0	10.0	01/11/2021	ND	232	116	200	2.72	
DRO >C10-C28*	802	10.0	01/11/2021	ND	235	118	200	1.16	
EXT DRO >C28-C36	597	10.0	01/11/2021	ND					
Surrogate: 1-Chlorooctane	94.3	% 44.3-14	4						
Surrogate: 1-Chlorooctadecane	123	% 42.2-15	6						

Cardinal Laboratories

*=Accredited Analyte

Celez D. Keine

Celey D. Keene, Lab Director/Quality Manager



Analytical Results For:

		PIMA ENVIROMENTAL CHRIS JONES 1601 N TURNER STE. 500 HOBBS NM, 88240 Fax To:		
Received:	01/08/2021		Sampling Date:	01/08/2021
Reported:	01/12/2021		Sampling Type:	Soil
Project Name:	JONES FED B3		Sampling Condition:	** (See Notes)
Project Number: Project Location:	#53 JONES BATTER DEVON ENERGY - EL		Sample Received By:	Tamara Oldaker

Sample ID: S 1 - 1' (H210057-02)

BTEX 8021B	mg	/kg	Analyze	d By: MS					
Analyte	Result	Reporting Limit	Analyzed	Method Blank	BS	% Recovery	True Value QC	RPD	Qualifier
Benzene*	<0.050	0.050	01/11/2021	ND	1.99	99.4	2.00	8.19	
Toluene*	<0.050	0.050	01/11/2021	ND	1.95	97.7	2.00	9.09	
Ethylbenzene*	<0.050	0.050	01/11/2021	ND	1.90	95.0	2.00	9.54	
Total Xylenes*	<0.150	0.150	01/11/2021	ND	5.58	93.0	6.00	9.35	
Total BTEX	<0.300	0.300	01/11/2021	ND					
Surrogate: 4-Bromofluorobenzene (PID	98.3	% 73.3-12	9						
Chloride, SM4500Cl-B	mg	/kg	Analyzed By: GM						
Analyte	Result	Reporting Limit	Analyzed	Method Blank	BS	% Recovery	True Value QC	RPD	Qualifier
Chloride	448	16.0	01/11/2021	ND	400	100	400	3.92	
TPH 8015M	mg	/kg	Analyze	d By: MS					
Analyte	Result	Reporting Limit	Analyzed	Method Blank	BS	% Recovery	True Value QC	RPD	Qualifier
GRO C6-C10*	<10.0	10.0	01/11/2021	ND	232	116	200	2.72	
DRO >C10-C28*	833	10.0	01/11/2021	ND	235	118	200	1.16	
EXT DRO >C28-C36	599	10.0	01/11/2021	ND					
Surrogate: 1-Chlorooctane	96.3	% 44.3-14	4						
Surrogate: 1-Chlorooctadecane	128	% 42.2-15	6						

Cardinal Laboratories

*=Accredited Analyte

Celeg D. Keine

Celey D. Keene, Lab Director/Quality Manager



Analytical Results For:

		PIMA ENVIROMENTAL CHRIS JONES 1601 N TURNER STE. 500 HOBBS NM, 88240 Fax To:		
Received:	01/08/2021		Sampling Date:	01/08/2021
Reported:	01/12/2021		Sampling Type:	Soil
Project Name:	JONES FED B3		Sampling Condition:	** (See Notes)
Project Number: Project Location:	#53 JONES BATTER DEVON ENERGY - EL		Sample Received By:	Tamara Oldaker

Sample ID: S 1 - 2' (H210057-03)

BTEX 8021B	mg/	/kg	Analyze	d By: MS					
Analyte	Result	Reporting Limit	Analyzed	Method Blank	BS	% Recovery	True Value QC	RPD	Qualifier
Benzene*	<0.050	0.050	01/11/2021	ND	1.99	99.4	2.00	8.19	
Toluene*	<0.050	0.050	01/11/2021	ND	1.95	97.7	2.00	9.09	
Ethylbenzene*	<0.050	0.050	01/11/2021	ND	1.90	95.0	2.00	9.54	
Total Xylenes*	<0.150	0.150	01/11/2021	ND	5.58	93.0	6.00	9.35	
Total BTEX	<0.300	0.300	01/11/2021	ND					
Surrogate: 4-Bromofluorobenzene (PID	97.7	% 73.3-12	9						
Chloride, SM4500Cl-B	mg/	/kg	Analyzed By: GM						
Analyte	Result	Reporting Limit	Analyzed	Method Blank	BS	% Recovery	True Value QC	RPD	Qualifier
Chloride	240	16.0	01/11/2021	ND	400	100	400	3.92	
TPH 8015M	mg/	/kg	Analyzed By: MS						
Analyte	Result	Reporting Limit	Analyzed	Method Blank	BS	% Recovery	True Value QC	RPD	Qualifier
GRO C6-C10*	<10.0	10.0	01/11/2021	ND	232	116	200	2.72	
DRO >C10-C28*	246	10.0	01/11/2021	ND	235	118	200	1.16	
EXT DRO >C28-C36	197	10.0	01/11/2021	ND					
Surrogate: 1-Chlorooctane	94.8	% 44.3-14	4						
Surrogate: 1-Chlorooctadecane	114 9	% 42.2-15	6						

Cardinal Laboratories

*=Accredited Analyte

Celeg D. Keine

Celey D. Keene, Lab Director/Quality Manager



Analytical Results For:

		PIMA ENVIROMENTAL CHRIS JONES 1601 N TURNER STE. 500 HOBBS NM, 88240 Fax To:		
Received:	01/08/2021		Sampling Date:	01/08/2021
Reported:	01/12/2021		Sampling Type:	Soil
Project Name:	JONES FED B3		Sampling Condition:	** (See Notes)
Project Number: Project Location:	#53 JONES BATTER DEVON ENERGY - EL		Sample Received By:	Tamara Oldaker

Sample ID: S 1 - 3' (H210057-04)

BTEX 8021B	mg,	/kg	Analyze	d By: MS					
Analyte	Result	Reporting Limit	Analyzed	Method Blank	BS	% Recovery	True Value QC	RPD	Qualifier
Benzene*	<0.050	0.050	01/11/2021	ND	1.99	99.4	2.00	8.19	
Toluene*	<0.050	0.050	01/11/2021	ND	1.95	97.7	2.00	9.09	
Ethylbenzene*	<0.050	0.050	01/11/2021	ND	1.90	95.0	2.00	9.54	
Total Xylenes*	<0.150	0.150	01/11/2021	ND	5.58	93.0	6.00	9.35	
Total BTEX	<0.300	0.300	01/11/2021	ND					
Surrogate: 4-Bromofluorobenzene (PID	99.8	% 73.3-12	9						
Chloride, SM4500Cl-B	mg,	/kg	Analyzed By: GM						
Analyte	Result	Reporting Limit	Analyzed	Method Blank	BS	% Recovery	True Value QC	RPD	Qualifier
Chloride	272	16.0	01/11/2021	ND	400	100	400	3.92	
TPH 8015M	mg,	/kg	Analyze	d By: MS					
Analyte	Result	Reporting Limit	Analyzed	Method Blank	BS	% Recovery	True Value QC	RPD	Qualifier
GRO C6-C10*	<10.0	10.0	01/11/2021	ND	232	116	200	2.72	
DRO >C10-C28*	43.9	10.0	01/11/2021	ND	235	118	200	1.16	
EXT DRO >C28-C36	10.8	10.0	01/11/2021	ND					
Surrogate: 1-Chlorooctane	104	% 44.3-14	4						
Surrogate: 1-Chlorooctadecane	108	% 42.2-15	6						

Cardinal Laboratories

*=Accredited Analyte

Celeg D. Keine

Celey D. Keene, Lab Director/Quality Manager



Analytical Results For:

		PIMA ENVIROMENTAL CHRIS JONES 1601 N TURNER STE. 500 HOBBS NM, 88240 Fax To:		
Received:	01/08/2021		Sampling Date:	01/08/2021
Reported:	01/12/2021		Sampling Type:	Soil
Project Name:	JONES FED B3		Sampling Condition:	** (See Notes)
Project Number: Project Location:	#53 JONES BATTER DEVON ENERGY - EL		Sample Received By:	Tamara Oldaker

Sample ID: S 2 - 0-6" (H210057-05)

BTEX 8021B	mg,	/kg	Analyze	ed By: MS					
Analyte	Result	Reporting Limit	Analyzed	Method Blank	BS	% Recovery	True Value QC	RPD	Qualifier
Benzene*	<0.050	0.050	01/11/2021	ND	1.99	99.4	2.00	8.19	
Toluene*	<0.050	0.050	01/11/2021	ND	1.95	97.7	2.00	9.09	
Ethylbenzene*	<0.050	0.050	01/11/2021	ND	1.90	95.0	2.00	9.54	
Total Xylenes*	<0.150	0.150	01/11/2021	ND	5.58	93.0	6.00	9.35	
Total BTEX	<0.300	0.300	01/11/2021	ND					
Surrogate: 4-Bromofluorobenzene (PID	98.1	% 73.3-12	9						
Chloride, SM4500Cl-B	mg,	/kg	Analyzed By: GM						
Analyte	Result	Reporting Limit	Analyzed	Method Blank	BS	% Recovery	True Value QC	RPD	Qualifier
Chloride	768	16.0	01/11/2021	ND	400	100	400	3.92	
TPH 8015M	mg/	/kg	Analyze	ed By: MS					S-06
Analyte	Result	Reporting Limit	Analyzed	Method Blank	BS	% Recovery	True Value QC	RPD	Qualifier
GRO C6-C10*	<50.0	50.0	01/11/2021	ND	232	116	200	2.72	
DRO >C10-C28*	3490	50.0	01/11/2021	ND	235	118	200	1.16	
EXT DRO >C28-C36	1940	50.0	01/11/2021	ND					
Surrogate: 1-Chlorooctane	83.2	% 44.3-14	4						
Surrogate: 1-Chlorooctadecane	227	% 42.2-15	6						

Cardinal Laboratories

*=Accredited Analyte

Celeg D. Keine

Celey D. Keene, Lab Director/Quality Manager



Analytical Results For:

		PIMA ENVIROMENTAL CHRIS JONES 1601 N TURNER STE. 500 HOBBS NM, 88240 Fax To:		
Received:	01/08/2021		Sampling Date:	01/08/2021
Reported:	01/12/2021		Sampling Type:	Soil
Project Name:	JONES FED B3		Sampling Condition:	** (See Notes)
Project Number: Project Location:	#53 JONES BATTER DEVON ENERGY - EL		Sample Received By:	Tamara Oldaker

Sample ID: S 2 - 1' (H210057-06)

BTEX 8021B	mg	/kg	Analyze	d By: MS					
Analyte	Result	Reporting Limit	Analyzed	Method Blank	BS	% Recovery	True Value QC	RPD	Qualifier
Benzene*	<0.050	0.050	01/11/2021	ND	1.99	99.4	2.00	8.19	
Toluene*	<0.050	0.050	01/11/2021	ND	1.95	97.7	2.00	9.09	
Ethylbenzene*	<0.050	0.050	01/11/2021	ND	1.90	95.0	2.00	9.54	
Total Xylenes*	<0.150	0.150	01/11/2021	ND	5.58	93.0	6.00	9.35	
Total BTEX	<0.300	0.300	01/11/2021	ND					
Surrogate: 4-Bromofluorobenzene (PID	98.9	% 73.3-12	9						
Chloride, SM4500Cl-B	mg	/kg	Analyzed By: GM						
Analyte	Result	Reporting Limit	Analyzed	Method Blank	BS	% Recovery	True Value QC	RPD	Qualifier
Chloride	432	16.0	01/11/2021	ND	400	100	400	3.92	
TPH 8015M	mg	/kg	Analyze	d By: MS					
Analyte	Result	Reporting Limit	Analyzed	Method Blank	BS	% Recovery	True Value QC	RPD	Qualifier
GRO C6-C10*	<10.0	10.0	01/11/2021	ND	232	116	200	2.72	
DRO >C10-C28*	801	10.0	01/11/2021	ND	235	118	200	1.16	
EXT DRO >C28-C36	499	10.0	01/11/2021	ND					
Surrogate: 1-Chlorooctane	103	% 44.3-14	14						
Surrogate: 1-Chlorooctadecane	134	% 42.2-15	6						

Cardinal Laboratories

*=Accredited Analyte

Celeg D. Keine

Celey D. Keene, Lab Director/Quality Manager



Analytical Results For:

		PIMA ENVIROMENTAL CHRIS JONES 1601 N TURNER STE. 500 HOBBS NM, 88240 Fax To:		
Received:	01/08/2021		Sampling Date:	01/08/2021
Reported:	01/12/2021		Sampling Type:	Soil
Project Name:	JONES FED B3		Sampling Condition:	** (See Notes)
Project Number: Project Location:	#53 JONES BATTER DEVON ENERGY - EL		Sample Received By:	Tamara Oldaker

Sample ID: S 2 - 2' (H210057-07)

BTEX 8021B	mg/	kg	Analyze	d By: MS					
Analyte	Result	Reporting Limit	Analyzed	Method Blank	BS	% Recovery	True Value QC	RPD	Qualifier
Benzene*	<0.050	0.050	01/11/2021	ND	1.99	99.4	2.00	8.19	
Toluene*	<0.050	0.050	01/11/2021	ND	1.95	97.7	2.00	9.09	
Ethylbenzene*	<0.050	0.050	01/11/2021	ND	1.90	95.0	2.00	9.54	
Total Xylenes*	<0.150	0.150	01/11/2021	ND	5.58	93.0	6.00	9.35	
Total BTEX	<0.300	0.300	01/11/2021	ND					
Surrogate: 4-Bromofluorobenzene (PID	98.7	% 73.3-12	9						
Chloride, SM4500Cl-B	mg/	'kg	Analyzed By: GM						
Analyte	Result	Reporting Limit	Analyzed	Method Blank	BS	% Recovery	True Value QC	RPD	Qualifier
Chloride	272	16.0	01/11/2021	ND	400	100	400	3.92	
TPH 8015M	mg/	'kg	Analyze	d By: MS					
Analyte	Result	Reporting Limit	Analyzed	Method Blank	BS	% Recovery	True Value QC	RPD	Qualifier
GRO C6-C10*	<10.0	10.0	01/11/2021	ND	232	116	200	2.72	
DRO >C10-C28*	378	10.0	01/11/2021	ND	235	118	200	1.16	
EXT DRO >C28-C36	224	10.0	01/11/2021	ND					
Surrogate: 1-Chlorooctane	92.7	% 44.3-14	4						
Surrogate: 1-Chlorooctadecane	130 9	42.2-15	6						

Cardinal Laboratories

*=Accredited Analyte

Celeg D. Keine

Celey D. Keene, Lab Director/Quality Manager



Analytical Results For:

	C 1 H	PIMA ENVIROMENTAL CHRIS JONES 1601 N TURNER STE. 500 HOBBS NM, 88240 Fax To:		
Received:	01/08/2021		Sampling Date:	01/08/2021
Reported:	01/12/2021		Sampling Type:	Soil
Project Name:	JONES FED B3		Sampling Condition:	** (See Notes)
Project Number: Project Location:	#53 JONES BATTERY DEVON ENERGY - EDD		Sample Received By:	Tamara Oldaker

Sample ID: S 2 - 3' (H210057-08)

BTEX 8021B	mg	/kg	Analyze	d By: MS					
Analyte	Result	Reporting Limit	Analyzed	Method Blank	BS	% Recovery	True Value QC	RPD	Qualifier
Benzene*	<0.050	0.050	01/11/2021	ND	1.99	99.4	2.00	8.19	
Toluene*	<0.050	0.050	01/11/2021	ND	1.95	97.7	2.00	9.09	
Ethylbenzene*	<0.050	0.050	01/11/2021	ND	1.90	95.0	2.00	9.54	
Total Xylenes*	<0.150	0.150	01/11/2021	ND	5.58	93.0	6.00	9.35	
Total BTEX	<0.300	0.300	01/11/2021	ND					
Surrogate: 4-Bromofluorobenzene (PID	98.1	% 73.3-12	9						
Chloride, SM4500Cl-B	mg	/kg	Analyzed By: GM						
Analyte	Result	Reporting Limit	Analyzed	Method Blank	BS	% Recovery	True Value QC	RPD	Qualifier
Chloride	128	16.0	01/11/2021	ND	400	100	400	3.92	
TPH 8015M	mg	/kg	Analyze	d By: MS					
Analyte	Result	Reporting Limit	Analyzed	Method Blank	BS	% Recovery	True Value QC	RPD	Qualifier
GRO C6-C10*	<10.0	10.0	01/11/2021	ND	232	116	200	2.72	
DRO >C10-C28*	116	10.0	01/11/2021	ND	235	118	200	1.16	
EXT DRO >C28-C36	76.1	10.0	01/11/2021	ND					
Surrogate: 1-Chlorooctane	100	% 44.3-14	4						
Surrogate: 1-Chlorooctadecane	103	% 42.2-15	6						

Cardinal Laboratories

*=Accredited Analyte

Celeg D. Keine

Celey D. Keene, Lab Director/Quality Manager



Analytical Results For:

PIMA ENVIROMENTAL CHRIS JONES 1601 N TURNER STE. 500 HOBBS NM, 88240 Fax To:	
Received: 01/08/2021 Sampling Date:	01/08/2021
Reported: 01/12/2021 Sampling Type:	Soil
Project Name: JONES FED B3 Sampling Condition:	** (See Notes)
Project Number:#53 JONES BATTERYSample Received By:Project Location:DEVON ENERGY - EDDY CO NM	Tamara Oldaker

Sample ID: S 3 - 0-6" (H210057-09)

BTEX 8021B	mg,	/kg	Analyze	d By: MS					S-04
Analyte	Result	Reporting Limit	Analyzed	Method Blank	BS	% Recovery	True Value QC	RPD	Qualifier
Benzene*	<0.050	0.050	01/11/2021	ND	1.99	99.4	2.00	8.19	
Toluene*	0.221	0.050	01/11/2021	ND	1.95	97.7	2.00	9.09	GC-NC1
Ethylbenzene*	<0.050	0.050	01/11/2021	ND	1.90	95.0	2.00	9.54	
Total Xylenes*	2.63	0.150	01/11/2021	ND	5.58	93.0	6.00	9.35	GC-NC1
Total BTEX	2.86	0.300	01/11/2021	ND					
Surrogate: 4-Bromofluorobenzene (PID	155	% 73.3-12	9						
Chloride, SM4500Cl-B	mg,	/kg	Analyzed By: GM						
Analyte	Result	Reporting Limit	Analyzed	Method Blank	BS	% Recovery	True Value QC	RPD	Qualifier
Chloride	3000	16.0	01/11/2021	ND	400	100	400	3.92	
TPH 8015M	mg/	/kg	Analyze	d By: MS					S-06
Analyte	Result	Reporting Limit	Analyzed	Method Blank	BS	% Recovery	True Value QC	RPD	Qualifier
GRO C6-C10*	126	50.0	01/11/2021	ND	232	116	200	2.72	
DRO >C10-C28*	7430	50.0	01/11/2021	ND	235	118	200	1.16	
EXT DRO >C28-C36	2710	50.0	01/11/2021	ND					
Surrogate: 1-Chlorooctane	94.5	% 44.3-14	4						
Surrogate: 1-Chlorooctadecane	279	% 42.2-15	6						

Cardinal Laboratories

*=Accredited Analyte

Celez D. Keine

Celey D. Keene, Lab Director/Quality Manager



Analytical Results For:

	CHF 160 HOI	IA ENVIROMENTAL RIS JONES D1 N TURNER STE. 500 BBS NM, 88240 (To:		
Received:	01/08/2021		Sampling Date:	01/08/2021
Reported:	01/12/2021		Sampling Type:	Soil
Project Name:	JONES FED B3		Sampling Condition:	** (See Notes)
Project Number:	#53 JONES BATTERY		Sample Received By:	Tamara Oldaker
Project Location:	DEVON ENERGY - EDDY	CO NM		

Sample ID: S 3 - 1' (H210057-10)

BTEX 8021B	mg,	/kg	Analyze	d By: MS					S-04
Analyte	Result	Reporting Limit	Analyzed	Method Blank	BS	% Recovery	True Value QC	RPD	Qualifier
Benzene*	<0.100	0.100	01/12/2021	ND	1.99	99.4	2.00	8.19	
Toluene*	0.238	0.100	01/12/2021	ND	1.95	97.7	2.00	9.09	GC-NC1
Ethylbenzene*	<0.100	0.100	01/12/2021	ND	1.90	95.0	2.00	9.54	
Total Xylenes*	3.52	0.300	01/12/2021	ND	5.58	93.0	6.00	9.35	GC-NC1
Total BTEX	3.76	0.600	01/12/2021	ND					
Surrogate: 4-Bromofluorobenzene (PID	144	% 73.3-12	9						
Chloride, SM4500Cl-B	mg/	/kg	Analyzed By: GM						
Analyte	Result	Reporting Limit	Analyzed	Method Blank	BS	% Recovery	True Value QC	RPD	Qualifier
Chloride	2280	16.0	01/11/2021	ND	400	100	400	3.92	
TPH 8015M	mg/	/kg	Analyze	d By: MS					S-04
Analyte	Result	Reporting Limit	Analyzed	Method Blank	BS	% Recovery	True Value QC	RPD	Qualifier
GRO C6-C10*	159	10.0	01/11/2021	ND	232	116	200	2.72	
DRO >C10-C28*	4580	10.0	01/11/2021	ND	235	118	200	1.16	
EXT DRO >C28-C36	1160	10.0	01/11/2021	ND					
Surrogate: 1-Chlorooctane	118 9	% 44.3-14	4						
Surrogate: 1-Chlorooctadecane	194	% 42.2-15	6						

Cardinal Laboratories

*=Accredited Analyte

Celeg D. Keine

Celey D. Keene, Lab Director/Quality Manager



Analytical Results For:

PIMA ENVIROMENTAL CHRIS JONES 1601 N TURNER STE. 500 HOBBS NM, 88240 Fax To:	
Received: 01/08/2021 Sampling Date:	01/08/2021
Reported: 01/12/2021 Sampling Type:	Soil
Project Name: JONES FED B3 Sampling Condition:	** (See Notes)
Project Number:#53 JONES BATTERYSample Received By:Project Location:DEVON ENERGY - EDDY CO NM	Tamara Oldaker

Sample ID: S 3 - 2' (H210057-11)

BTEX 8021B	mg	/kg	Analyze	ed By: MS					S-04
Analyte	Result	Reporting Limit	Analyzed	Method Blank	BS	% Recovery	True Value QC	RPD	Qualifier
Benzene*	0.429	0.200	01/11/2021	ND	1.99	99.4	2.00	8.19	
Toluene*	2.67	0.200	01/11/2021	ND	1.95	97.7	2.00	9.09	GC-NC1
Ethylbenzene*	2.67	0.200	01/11/2021	ND	1.90	95.0	2.00	9.54	
Total Xylenes*	16.8	0.600	01/11/2021	ND	5.58	93.0	6.00	9.35	GC-NC1
Total BTEX	22.6	1.20	01/11/2021	ND					
Surrogate: 4-Bromofluorobenzene (PID	178	% 73.3-12	9						
Chloride, SM4500Cl-B	mg,	/kg	Analyzed By: GM						
Analyte	Result	Reporting Limit	Analyzed	Method Blank	BS	% Recovery	True Value QC	RPD	Qualifier
Chloride	1920	16.0	01/11/2021	ND	400	100	400	3.92	
TPH 8015M	mg/	/kg	Analyze	ed By: MS					S-06
Analyte	Result	Reporting Limit	Analyzed	Method Blank	BS	% Recovery	True Value QC	RPD	Qualifier
GRO C6-C10*	1400	50.0	01/12/2021	ND	232	116	200	2.72	
DRO >C10-C28*	15200	50.0	01/12/2021	ND	235	118	200	1.16	
EXT DRO >C28-C36	3380	50.0	01/12/2021	ND					
Surrogate: 1-Chlorooctane	332	% 44.3-14	4						
Surrogate: 1-Chlorooctadecane	474	% 42.2-15	6						

Cardinal Laboratories

*=Accredited Analyte

Celeg D. Keine

Celey D. Keene, Lab Director/Quality Manager



Analytical Results For:

	CHF 160 HOI	IA ENVIROMENTAL RIS JONES D1 N TURNER STE. 500 BBS NM, 88240 (To:		
Received:	01/08/2021		Sampling Date:	01/08/2021
Reported:	01/12/2021		Sampling Type:	Soil
Project Name:	JONES FED B3		Sampling Condition:	** (See Notes)
Project Number:	#53 JONES BATTERY		Sample Received By:	Tamara Oldaker
Project Location:	DEVON ENERGY - EDDY	CO NM		

Sample ID: S 3 - 3' (H210057-12)

BTEX 8021B	mg,	/kg	Analyze	d By: MS					S-04
Analyte	Result	Reporting Limit	Analyzed	Method Blank	BS	% Recovery	True Value QC	RPD	Qualifier
Benzene*	0.261	0.050	01/11/2021	ND	1.99	99.4	2.00	8.19	
Toluene*	1.30	0.050	01/11/2021	ND	1.95	97.7	2.00	9.09	GC-NC1
Ethylbenzene*	2.05	0.050	01/11/2021	ND	1.90	95.0	2.00	9.54	
Total Xylenes*	19.5	0.150	01/11/2021	ND	5.58	93.0	6.00	9.35	GC-NC1
Total BTEX	23.1	0.300	01/11/2021	ND					
Surrogate: 4-Bromofluorobenzene (PID	303	% 73.3-12	9						
Chloride, SM4500Cl-B	mg,	/kg	Analyzed By: GM						
Analyte	Result	Reporting Limit	Analyzed	Method Blank	BS	% Recovery	True Value QC	RPD	Qualifier
Chloride	1630	16.0	01/11/2021	ND	400	100	400	3.92	
TPH 8015M	mg/	/kg	Analyze	d By: MS					S-06
Analyte	Result	Reporting Limit	Analyzed	Method Blank	BS	% Recovery	True Value QC	RPD	Qualifier
GRO C6-C10*	1070	50.0	01/12/2021	ND	232	116	200	2.72	
DRO >C10-C28*	10300	50.0	01/12/2021	ND	235	118	200	1.16	
EXT DRO >C28-C36	2400	50.0	01/12/2021	ND					
Surrogate: 1-Chlorooctane	287	% 44.3-14	4						
Surrogate: 1-Chlorooctadecane	352	% 42.2-15	6						

Cardinal Laboratories

*=Accredited Analyte

Celeg D. Keine

Celey D. Keene, Lab Director/Quality Manager



Analytical Results For:

	(1 	PIMA ENVIROMENTAL CHRIS JONES 1601 N TURNER STE. 500 HOBBS NM, 88240 Fax To:		
Received:	01/08/2021		Sampling Date:	01/08/2021
Reported:	01/12/2021		Sampling Type:	Soil
Project Name:	JONES FED B3		Sampling Condition:	** (See Notes)
Project Number: Project Location:	#53 JONES BATTERY DEVON ENERGY - EDD		Sample Received By:	Tamara Oldaker

Sample ID: S 4 - 0-6" (H210057-13)

BTEX 8021B	mg/	′kg	Analyze	d By: MS					
Analyte	Result	Reporting Limit	Analyzed	Method Blank	BS	% Recovery	True Value QC	RPD	Qualifier
Benzene*	<0.500	0.500	01/11/2021	ND	1.99	99.4	2.00	8.19	
Toluene*	10.4	0.500	01/11/2021	ND	1.95	97.7	2.00	9.09	
Ethylbenzene*	18.2	0.500	01/11/2021	ND	1.90	95.0	2.00	9.54	
Total Xylenes*	48.9	1.50	01/11/2021	ND	5.58	93.0	6.00	9.35	
Total BTEX	77.5	3.00	01/11/2021	ND					
Surrogate: 4-Bromofluorobenzene (PID	126 9	% 73.3-12	9						
Chloride, SM4500Cl-B	mg/	′kg	Analyzed By: GM						
Analyte	Result	Reporting Limit	Analyzed	Method Blank	BS	% Recovery	True Value QC	RPD	Qualifier
Chloride	2600	16.0	01/11/2021	ND	400	100	400	3.92	
TPH 8015M	mg/	′kg	Analyze	d By: MS					S-06
Analyte	Result	Reporting Limit	Analyzed	Method Blank	BS	% Recovery	True Value QC	RPD	Qualifier
GRO C6-C10*	802	50.0	01/12/2021	ND	232	116	200	2.72	
DRO >C10-C28*	11300	50.0	01/12/2021	ND	235	118	200	1.16	
EXT DRO >C28-C36	2640	50.0	01/12/2021	ND					
Surrogate: 1-Chlorooctane	172 9	% 44.3-14	4						
Surrogate: 1-Chlorooctadecane	393 9	% 42.2-15	6						

Cardinal Laboratories

*=Accredited Analyte

Celez D. Keine

Celey D. Keene, Lab Director/Quality Manager



Analytical Results For:

	CHRIS JO	URNER STE. 500	
Received:	01/08/2021	Sampling Date:	01/08/2021
Reported:	01/12/2021	Sampling Type:	Soil
Project Name:	JONES FED B3	Sampling Condition:	** (See Notes)
Project Number: Project Location:	#53 JONES BATTERY DEVON ENERGY - EDDY CO NM	Sample Received By:	Tamara Oldaker

Sample ID: S 4 - 1' (H210057-14)

BTEX 8021B	mg,	/kg	Analyze	d By: MS					S-04
Analyte	Result	Reporting Limit	Analyzed	Method Blank	BS	% Recovery	True Value QC	RPD	Qualifier
Benzene*	0.089	0.050	01/11/2021	ND	1.99	99.4	2.00	8.19	
Toluene*	4.38	0.050	01/11/2021	ND	1.95	97.7	2.00	9.09	
Ethylbenzene*	5.16	0.050	01/11/2021	ND	1.90	95.0	2.00	9.54	
Total Xylenes*	15.4	0.150	01/11/2021	ND	5.58	93.0	6.00	9.35	
Total BTEX	25.0	0.300	01/11/2021	ND					
Surrogate: 4-Bromofluorobenzene (PID	206	% 73.3-12	9						
Chloride, SM4500Cl-B	mg,	/kg	Analyzed By: GM						
Analyte	Result	Reporting Limit	Analyzed	Method Blank	BS	% Recovery	True Value QC	RPD	Qualifier
Chloride	1090	16.0	01/11/2021	ND	400	100	400	3.92	
TPH 8015M	mg	/kg	Analyze	d By: MS					S-04
Analyte	Result	Reporting Limit	Analyzed	Method Blank	BS	% Recovery	True Value QC	RPD	Qualifier
GRO C6-C10*	225	10.0	01/11/2021	ND	232	116	200	2.72	
DRO >C10-C28*	3230	10.0	01/11/2021	ND	235	118	200	1.16	
EXT DRO >C28-C36	853	10.0	01/11/2021	ND					
Surrogate: 1-Chlorooctane	224	% 44.3-14	4						
Surrogate: 1-Chlorooctadecane	271	% 42.2-15	6						

Cardinal Laboratories

*=Accredited Analyte

Celeg D. Keine

Celey D. Keene, Lab Director/Quality Manager



Analytical Results For:

		PIMA ENVIROMENTAL CHRIS JONES 1601 N TURNER STE. 500 HOBBS NM, 88240 Fax To:		
Received:	01/08/2021		Sampling Date:	01/08/2021
Reported:	01/12/2021		Sampling Type:	Soil
Project Name:	JONES FED B3		Sampling Condition:	** (See Notes)
Project Number: Project Location:	#53 JONES BATTER DEVON ENERGY - EL		Sample Received By:	Tamara Oldaker

Sample ID: S 4 - 2' (H210057-15)

BTEX 8021B	mg,	′kg	Analyze	d By: MS					
Analyte	Result	Reporting Limit	Analyzed	Method Blank	BS	% Recovery	True Value QC	RPD	Qualifier
Benzene*	<0.050	0.050	01/11/2021	ND	1.99	99.4	2.00	8.19	
Toluene*	<0.050	0.050	01/11/2021	ND	1.95	97.7	2.00	9.09	
Ethylbenzene*	<0.050	0.050	01/11/2021	ND	1.90	95.0	2.00	9.54	
Total Xylenes*	<0.150	0.150	01/11/2021	ND	5.58	93.0	6.00	9.35	
Total BTEX	<0.300	0.300	01/11/2021	ND					
Surrogate: 4-Bromofluorobenzene (PID	98.8	% 73.3-12	9						
Chloride, SM4500Cl-B	mg,	′kg	Analyzed By: GM						
Analyte	Result	Reporting Limit	Analyzed	Method Blank	BS	% Recovery	True Value QC	RPD	Qualifier
Chloride	720	16.0	01/11/2021	ND	400	100	400	3.92	
TPH 8015M	mg/	′kg	Analyze	d By: MS					
Analyte	Result	Reporting Limit	Analyzed	Method Blank	BS	% Recovery	True Value QC	RPD	Qualifier
GRO C6-C10*	<10.0	10.0	01/12/2021	ND	232	116	200	2.72	
DRO >C10-C28*	<10.0	10.0	01/12/2021	ND	235	118	200	1.16	
EXT DRO >C28-C36	<10.0	10.0	01/12/2021	ND					
Surrogate: 1-Chlorooctane	92.8	% 44.3-14	4						
Surrogate: 1-Chlorooctadecane	88.0	% 42.2-15	6						

Cardinal Laboratories

*=Accredited Analyte

Celez D. Keine

Celey D. Keene, Lab Director/Quality Manager



Analytical Results For:

	C 1 H	PIMA ENVIROMENTAL CHRIS JONES 1601 N TURNER STE. 500 HOBBS NM, 88240 Fax To:		
Received:	01/08/2021		Sampling Date:	01/08/2021
Reported:	01/12/2021		Sampling Type:	Soil
Project Name:	JONES FED B3		Sampling Condition:	** (See Notes)
Project Number: Project Location:	#53 JONES BATTERY DEVON ENERGY - EDD		Sample Received By:	Tamara Oldaker

Sample ID: S 4 - 3' (H210057-16)

BTEX 8021B	mg,	/kg	Analyze	d By: MS					
Analyte	Result	Reporting Limit	Analyzed	Method Blank	BS	% Recovery	True Value QC	RPD	Qualifier
Benzene*	<0.050	0.050	01/11/2021	ND	1.99	99.4	2.00	8.19	
Toluene*	<0.050	0.050	01/11/2021	ND	1.95	97.7	2.00	9.09	
Ethylbenzene*	0.070	0.050	01/11/2021	ND	1.90	95.0	2.00	9.54	
Total Xylenes*	0.220	0.150	01/11/2021	ND	5.58	93.0	6.00	9.35	
Total BTEX	<0.300	0.300	01/11/2021	ND					
Surrogate: 4-Bromofluorobenzene (PID	100	% 73.3-12	9						
Chloride, SM4500Cl-B	mg,	/kg	Analyzed By: GM						
Analyte	Result	Reporting Limit	Analyzed	Method Blank	BS	% Recovery	True Value QC	RPD	Qualifier
Chloride	464	16.0	01/11/2021	ND	400	100	400	0.00	
TPH 8015M	mg,	/kg	Analyze	d By: MS					
Analyte	Result	Reporting Limit	Analyzed	Method Blank	BS	% Recovery	True Value QC	RPD	Qualifier
GRO C6-C10*	<10.0	10.0	01/11/2021	ND	232	116	200	2.72	
DRO >C10-C28*	34.0	10.0	01/11/2021	ND	235	118	200	1.16	
EXT DRO >C28-C36	<10.0	10.0	01/11/2021	ND					
Surrogate: 1-Chlorooctane	94.5	% 44.3-14	4						
Surrogate: 1-Chlorooctadecane	97.9	% 42.2-15	6						

Cardinal Laboratories

*=Accredited Analyte

Celeg D. Keine

Celey D. Keene, Lab Director/Quality Manager



Analytical Results For:

		PIMA ENVIROMENTAL CHRIS JONES 1601 N TURNER STE. 500 HOBBS NM, 88240 Fax To:		
Received:	01/08/2021		Sampling Date:	01/08/2021
Reported:	01/12/2021		Sampling Type:	Soil
Project Name:	JONES FED B3		Sampling Condition:	** (See Notes)
Project Number:	#53 JONES BATTE		Sample Received By:	Tamara Oldaker
Project Location:	DEVON ENERGY - E	DDY CO NM		

Sample ID: BG 1 (H210057-17)

BTEX 8021B	mg/	kg	Analyze	d By: MS					
Analyte	Result	Reporting Limit	Analyzed	Method Blank	BS	% Recovery	True Value QC	RPD	Qualifier
Benzene*	<0.050	0.050	01/11/2021	ND	1.99	99.4	2.00	8.19	
Toluene*	<0.050	0.050	01/11/2021	ND	1.95	97.7	2.00	9.09	
Ethylbenzene*	<0.050	0.050	01/11/2021	ND	1.90	95.0	2.00	9.54	
Total Xylenes*	<0.150	0.150	01/11/2021	ND	5.58	93.0	6.00	9.35	
Total BTEX	<0.300	0.300	01/11/2021	ND					
Surrogate: 4-Bromofluorobenzene (PID	98.9	% 73.3-12	9						
Chloride, SM4500Cl-B	mg/	'kg	Analyze	d By: GM					
Analyte	Result	Reporting Limit	Analyzed	Method Blank	BS	% Recovery	True Value QC	RPD	Qualifier
Chloride	32.0	16.0	01/11/2021	ND	400	100	400	0.00	
TPH 8015M	mg/	'kg	Analyze	d By: MS					
Analyte	Result	Reporting Limit	Analyzed	Method Blank	BS	% Recovery	True Value QC	RPD	Qualifier
GRO C6-C10*	<10.0	10.0	01/11/2021	ND	232	116	200	2.72	
DRO >C10-C28*	<10.0	10.0	01/11/2021	ND	235	118	200	1.16	
EXT DRO >C28-C36	<10.0	10.0	01/11/2021	ND					
Surrogate: 1-Chlorooctane	98.0	% 44.3-14	4						
Surrogate: 1-Chlorooctadecane	98.3	% 42.2-15	6						

Cardinal Laboratories

*=Accredited Analyte

Celez D. Keine

Celey D. Keene, Lab Director/Quality Manager



Analytical Results For:

		PIMA ENVIROMENTAL CHRIS JONES 1601 N TURNER STE. 500 HOBBS NM, 88240 Fax To:		
Received:	01/08/2021		Sampling Date:	01/08/2021
Reported:	01/12/2021		Sampling Type:	Soil
Project Name:	JONES FED B3		Sampling Condition:	** (See Notes)
Project Number:	#53 JONES BATTE		Sample Received By:	Tamara Oldaker
Project Location:	DEVON ENERGY - E	DDY CO NM		

Sample ID: BG 2 (H210057-18)

BTEX 8021B	mg	/kg	Analyze	d By: MS					
Analyte	Result	Reporting Limit	Analyzed	Method Blank	BS	% Recovery	True Value QC	RPD	Qualifier
Benzene*	<0.050	0.050	01/11/2021	ND	1.99	99.4	2.00	8.19	
Toluene*	<0.050	0.050	01/11/2021	ND	1.95	97.7	2.00	9.09	
Ethylbenzene*	<0.050	0.050	01/11/2021	ND	1.90	95.0	2.00	9.54	
Total Xylenes*	<0.150	0.150	01/11/2021	ND	5.58	93.0	6.00	9.35	
Total BTEX	<0.300	0.300	01/11/2021	ND					
Surrogate: 4-Bromofluorobenzene (PID	98.4	% 73.3-12	9						
Chloride, SM4500Cl-B	mg	/kg	Analyze	ed By: GM					
Analyte	Result	Reporting Limit	Analyzed	Method Blank	BS	% Recovery	True Value QC	RPD	Qualifier
Chloride	160	16.0	01/11/2021	ND	400	100	400	0.00	
TPH 8015M	mg	/kg	Analyze	ed By: MS					
Analyte	Result	Reporting Limit	Analyzed	Method Blank	BS	% Recovery	True Value QC	RPD	Qualifier
GRO C6-C10*	<10.0	10.0	01/11/2021	ND	232	116	200	2.72	
DRO >C10-C28*	<10.0	10.0	01/11/2021	ND	235	118	200	1.16	
EXT DRO >C28-C36	<10.0	10.0	01/11/2021	ND					
Surrogate: 1-Chlorooctane	100	% 44.3-14	4						
Surrogate: 1-Chlorooctadecane	101	% 42.2-15	6						

Cardinal Laboratories

*=Accredited Analyte

Celez D. Keine

Celey D. Keene, Lab Director/Quality Manager



Analytical Results For:

		PIMA ENVIROMENTAL CHRIS JONES 1601 N TURNER STE. 500 HOBBS NM, 88240 Fax To:		
Received:	01/08/2021		Sampling Date:	01/08/2021
Reported:	01/12/2021		Sampling Type:	Soil
Project Name:	JONES FED B3		Sampling Condition:	** (See Notes)
Project Number: Project Location:	#53 JONES BATTER DEVON ENERGY - ED		Sample Received By:	Tamara Oldaker

Sample ID: BG 3 (H210057-19)

BTEX 8021B	mg	/kg	Analyze	d By: MS					
Analyte	Result	Reporting Limit	Analyzed	Method Blank	BS	% Recovery	True Value QC	RPD	Qualifier
Benzene*	<0.050	0.050	01/11/2021	ND	2.15	107	2.00	1.92	
Toluene*	<0.050	0.050	01/11/2021	ND	2.13	106	2.00	2.39	
Ethylbenzene*	<0.050	0.050	01/11/2021	ND	2.08	104	2.00	2.01	
Total Xylenes*	<0.150	0.150	01/11/2021	ND	6.04	101	6.00	2.30	
Total BTEX	<0.300	0.300	01/11/2021	ND					
Surrogate: 4-Bromofluorobenzene (PID	99.8	% 73.3-12	9						
Chloride, SM4500Cl-B	mg	/kg	Analyze	d By: GM					
Analyte	Result	Reporting Limit	Analyzed	Method Blank	BS	% Recovery	True Value QC	RPD	Qualifier
Chloride	32.0	16.0	01/11/2021	ND	400	100	400	0.00	
TPH 8015M	mg	/kg	Analyze	d By: MS					
Analyte	Result	Reporting Limit	Analyzed	Method Blank	BS	% Recovery	True Value QC	RPD	Qualifier
GRO C6-C10*	<10.0	10.0	01/11/2021	ND	224	112	200	1.68	QR-03
DRO >C10-C28*	<10.0	10.0	01/11/2021	ND	209	104	200	1.10	
EXT DRO >C28-C36	<10.0	10.0	01/11/2021	ND					
Surrogate: 1-Chlorooctane	100	% 44.3-14	4						
Surrogate: 1-Chlorooctadecane	97.4	% 42.2-15	6						

Cardinal Laboratories

*=Accredited Analyte

Celez D. Keine

Celey D. Keene, Lab Director/Quality Manager



Notes and Definitions

S-06	The recovery of this surrogate is outside control limits due to sample dilution required from high analyte concentration and/or matrix interference's.
S-04	The surrogate recovery for this sample is outside of established control limits due to a sample matrix effect.
QR-03	The RPD value for the sample duplicate or MS/MSD was outside of QC acceptance limits due to matrix interference. QC batch accepted based on LCS and/or LCSD recovery and/or RPD values.
GC-NC1	8260 confirmation analysis was performed; initial GC results were not supported by GC/MS analysis and are biased high with interfering compounds.
ND	Analyte NOT DETECTED at or above the reporting limit
RPD	Relative Percent Difference
**	Samples not received at proper temperature of 6°C or below.
***	Insufficient time to reach temperature.
-	Chloride by SM4500Cl-B does not require samples be received at or below 6°C

Samples reported on an as received basis (wet) unless otherwise noted on report

Cardinal Laboratories

*=Accredited Analyte

Celez D. Keine

Celey D. Keene, Lab Director/Quality Manager

CHAIN-OF-CUSTODY AND ANALYSIS REQUEST

Released to Imaging: 10/10/2024 7:50:04 AM

Received by OCD: 10/9/2024 8:11:05 PM

Sampler - UPS - Bus - Other: FORM-000 R 3.1 00/04/21	Delivered By: (Circle One)	Rélinquished By:	anarayses, val caams including incode tair negagence and any or service. In no event shall Cardinate be liable for incidentatio or affiliates or successors arising out of or related to the performa Relinquished By:	10 S3 billity and Damages	9822	152	6 52-	- 15 /	- 150	151	H210057	Lab I.D.	FOR LAB USE ONLY	Sampler Name: 1/1 M	Project Location: EDDY	Project Name: JONES	Project #: 53	0-525 #a	city: Hobbs	Address: 1601	Project Manager: Ch	Company Name: Pin	101 Ea:	Lab
Correct	Observed Temp. °C	Time: Date: Time:	nsequental damages, nce of services hereu Date:/A	ent's exclusive rem	- 0-6"	, 2' ,	- 1, 0-10.		Ý.	-0-6		Sample I.D.		2	DY County	ves Battery	Project Owner:	31-6977 Fax#:		North Turner	hris Jones		101 East Marland, Hobbs, NM 88240 (575) 393-2326 FAX (575) 393-2476	aboratories
°C	129	Received By:	al damages, including without imation, business interruptions, loss or noises hereunder by Cardinal, regardless of whether such claim is bar latty: $/A/2_1$ Received BY:	m arising whether based							# CO GRO	AB OR (C)OM NTAINERS UNDWATER TEWATER	MP. MATRIX				ner: DEVON		7	- Ste 500		Hal	38240 -2476	ID ID
No T.O.	tion CHECKED BY: (Initials)	Malakye	toos of use, or loss of politis incurred by client. Its subadiaries in a based upon any of the above stated reasons or otherwise. All Results a All Results a	d in contract or tort, shall be limited to the amount paid in writing and received by Cardinal within 30 days after						12/2/1	OTHI ACID ICE / OTH	ER : D/BASE: COOL	PRESERV. SAMPLING	Fax #:	Phone #:	State: Zip:	City:	Address:	Attn: Wes Mathews	Company: U.C.VON	P.O. #: 207544	BILL TO		
ed Temp. °C	Turnaround Time: Standard E	REMARKS: Bill TO DO	Yes No nailed. Please provi	ount paid by the client for the tapplicable	7						-	TPH BTE hlor	Ê	X					News	2	33			
Yes ☐ Yes Nc ☐ No	Bacteria (only) Sample Condition Cool Intact Observed Temp. °C	Devon	Add'I Phone #: de Email address:																			ANALYSIS REQUEST		

Page 71 of 162

Page 22 of 23

Page 72 of 162

Laboratories

CHAIN-OF-CUSTODY AND ANALYSIS REQUEST

Company Name PARA ENL TO ANALYSIS REQUEST Projekt Nanger Chi's Son/es Company. No. Projekt No. Son. Company. Projekt No. Son. Company. No. Projekt No. Son. Company. Projekt No. Son. Company. Projekt No. Son. Company. Projekt No. Projekt No. Son. Company. Projekt No. Son. Company. Projekt No. Proje	Bacteria (only) S Cool Intact Ves Yes Nc No			A No No				
Barry Name Environment Environment BILL TO AMALYSIS RECUEST entimager CAN'S Sones Sone Store Store Sone Store Store Store Sone Store	Bacteria (only) S Cool Intact	tion Factor None		Ves A Yes	Corrected Temp. °C	- UPS - Bus - Other:	Sampler	
Barry Name Environ Environ BILL TO AMALYSIS RECULEST same [GO1 N. T.K. INCE SCR SOU company: Dourse Dourse Dourse Dourse Hobbors state: FG3 state: NMATP; SS (S) (U) Address: Address: Date: Dourse et Hamager CAR's Source State: NMATP; SS (S) (U) Address: Dourse: Dourse: et Hamager State: NMATP; SS (S) (U) Address: Dourse: Dourse: Dourse: et Hama: Source Dourse: Dourse: Dourse: Dourse: Dourse: et Hama: State: FDD Counter: Dourse: Dourse: Dourse: Dourse: et Hama: Torol (C) Bordert Pervery Notes: Dourse: Dourse: Dourse: et Hama: Torol (C) Samplet ID. Samplet ID. Samplet ID. Samplet ID. Dourse: Dourse: Dourse: 10:DS Samplet ID. Samplet ID. Reserver Note: Dourse: Dourse: Dourse: Dourse: 10:DS Samplet ID. Reserver Samplet ID. Reserver Dourse: Dourse: Dourse: Dourse: Dourse: Dourse: Dourse: Dourse: Dourse: <td>10</td> <td>;</td> <td>CHECKED BY: (Initials)</td> <td>A.9 Sample Conditio</td> <td>Observed Temp. °C</td> <td>d By: (Circle One)</td> <td>Delivere</td>	10	;	CHECKED BY: (Initials)	A.9 Sample Conditio	Observed Temp. °C	d By: (Circle One)	Delivere	
Barry Name Find To BILL TO ANALYSIS RECUEST see: [1			Time:	ished by:	Kelinqui	
BILL TO BILL TO ANALYSIS REQUEST ass: [col: N. Turner, Stepson, Mr. Toy, State: N. M.Z.IV: Stat		ARKS:	TUTUL YU REM	Received By:	Inte: 315	yang	1	
BILL TO ANALYSIS REQUEST ass: Icon # Jon #	ase provide Email address:	sults are emailed. Plea	AII RE	Received by:	Date:/8 /21	ished By:	Relinqui	
Bany Name: Hymra: Environment Bill To AMALYSIS REQUEST Base: I-O II. N. Tur river State: Normany: Devron Company: Devron Hybrid State: Normany: Devron Amir: District Marcine Devron Hybrid State: Normany: Devron Amir: District Marcine Devron Hybrid State: Normany: Devron Amir: District Marcine Marcine Bill To State: Normany: Marcine Marcine Marcine Marcine Bill To Sample LD. Sample Reserve Joint Name: Joint Rame: Joint Rame: Solution Fast Reserve X X Joint Sample LD. Sample LD. Sample Reserve Solution Hybrid X X Joint Sample LD. Sample Reserve Solution Hybrid X X X Joint Sample LD. Sample LD. Solution Hybrid Hybrid X X Joint Sample LD. Sample Lance Solution Hybrid Hybrid Hybrid		T Yes	ased upon any of the above stated reasons or o	without limitation, business interruptoris, rosa ardinal, regardless of whether such claim is t	ntal or consequental damages, including performance of services hereunder by Ca	event shall Cardinal be liable for incider poessors arising out of or related to the	affiliates or suc	
BILL TO AMALYSIS REQUEST ANALYSIS REQUEST BILL TO ANALYSIS REQUEST BALTO Company: Devron BILL TO ANALYSIS REQUEST BALTO ANALYSIS REQUEST BILD Andees: Project Owner: $O U O'N BILE TO ANTALYSIS REQUEST BILD Anter To Addees: INTRO BALTO Sample I.D. Sample I.D. Anter Time A Ch To ride A Ch To ride$		ent tor the on of the applicable badianies.	tort, shall be limited to the amount paid by the ci ceived by Cardinal within 30 days after complete the backsone incurrent buckled its st	y claim arising whether based in contract or eemed waived unless made in writing and re	ability and client's exclusive remedy for an nd any other cause whatsoever shall be d	E: Liability and Damages. Cardinal's lia taims including those for negligence an	PLEASE NOTE	
BILL TO AMALY SIS FAX (57) 399-2416 BILL TO AMALY SIS REQUEST BILL TO AMALY SIS REQUEST BILL TO CLAFT (5 Solves) Sample: Only Converted HARDON CLAFT (5 Solves) Same: NM ZIP: SR/H (1) Advances INTER TO CONNET LOUS Sample tome: DEV ON Christ Solves MARKING MARKING Advances INTER TO CONNET LOUS Sample tome: DEV ON CONTAINERS MARKING Advances INTER TO CONNET INTER TO CONNET MARKING Advance MARKING Advance INTER TO CONNET INTER TO CONNET Advance Advance Advance Advance INTER TO CONNET INTER TO CONNET <th colspan<="" td=""><td></td><td></td><td></td><td></td><td></td><td>1. 10010</td><td></td></th>	<td></td> <td></td> <td></td> <td></td> <td></td> <td>1. 10010</td> <td></td>						1. 10010	
BILL TO ANALYSIS REQUEST any Name: $\begin{tabular}{lllllllllllllllllllllllllllllllllll$	1/8/2	TTT				20		
BILL TO BILL TO ANALYSIS REQUEST any Name: $V_1 N_1 \leq C_1 V_1 (covney) + (fr1) = 0 + covrey)$ and the covrey is a conserved of the covrey is covrey. and the covrey is covrey. ass: (GOT) $N = Tacr Ner (covrey) + (fr1) + ($) and 1					Da Da		
BILL TO ANALYSIS FAX (57) 933-24/6 any Name: Fints Son (675) 933-24/6 ass: [6 D1] Hobolos state: Itt: Forset downer: Der Name: Tot (6 // 10	300	777				12210		
$\begin{array}{c c c c c c c c c c c c c c c c c c c $	1	+ + +	~	4		1 1 1 1 1 1 1 1 1 1 1 1 1 1 1 1 1 1 1		
(575) 333-2326 FAX (575) 333-2476 BIL TO ANALYSIS colspan="2">Manager: C.K.(575) 33-2476 BIL TO ANALYSIS colspan="2">C.K.(55) 333-2476 BIL TO ANALYSIS colspan="2">C.K.(575) 333-2476 POLET COLSPANE POLET COLSPANE Ses: I.G.O.I. N. T.W. FOR #: Company: Devenue Holdos State: N.M.ZIP: SRJ4 U. Attn: WS, WIA-HABUS Holdos Projectowner: Devenue MARK: DEVONI City: RETEN: SATHER'S DATHERY Projectowner: Devenue MARK: DEVONI City: Projectowner: Devenue CALTHER'S DATHERY MARK: DEVONI City: Projectowner: Devenue Projectowner: Devenue VANCK: NEWCOMER NATRIX PRESERV SAMPLING Advect with the colspan="2">Solid CINNERS Advect with the colspan="2">Colspan="2">Colspan="2">Colspan="2">Colspan="2">Colspan="2">Colspan="2">Colspan="2">Colspan="2">Colspan= 2" Advect with the colspan="2">Colspan= 2" Colspan="2" <td col<="" td=""><td></td><td></td><td></td><td></td><td>-</td><td>1 1 1 1</td><td></td></td>	<td></td> <td></td> <td></td> <td></td> <td>-</td> <td>1 1 1 1</td> <td></td>					-	1 1 1 1	
BILL TO BILL TO anny Name: \$\Lefty, v_A, so \Environment(\$\frac{1}{3}\$) 393-2376 ANALYSIS ess: [6 01] N. T. T. V. P. (\$\frac{5}{5}\$) 500 \$\sec{1}{5}\$ \$\s					8	1 - 12 21		
$\begin{array}{c c c c c c c c c c c c c c c c c c c $					-	2 2 2 2 2 2 2 2 2 2 2 2 2 2 2 2 2 2 2 2		
BILL TO ANALYSIS BILL TO ANALYSIS ENTINE ENVIRONMENTIAL ENVIRONMENTER BILL TO ANALYSIS ENVIRONMENTIAL ENVIRONMENTIAL ENVIRONMENTIAL ENVIRONMENTIAL ENVIRONMENTIAL ENVIRONMENTIAL ENVIRONMENTIAL ENVIRONMENTIAL ENVIRONMENTIAL ENVIRONMENT ENVIRONMENTER ANALYSIS BILL TO ANALYSIS ENVIRONMENTIAL ENVIRONMENTIAL ENVIRONMENTIAL ENVIRONMENTIAL ENVIRONMENTIAL ENVIRONMENTER ANALYSIS ANALYSIS BILL TO CONTROL CONTROL ENVIRONMENTIAL ENVIRONMENTIAL ENVIRONMENTIAL ENVIRONMENT ANALYSIS			-			2 22 2		
BILL TO ANALYSIS BILL TO ANALYSIS Christ State: Nuit router step SOU Company: Devenu Hold S State: Nuit router step SOU Company: Devenu Hold S State: Nuit router step SOU Company: Devenu Hold S State: Nuit router step: SSUU Attm: US Muthews Hold S State: Nuit router step: SSUU Attm: US Muthews Hold S State: Nuit router step: SSUU Company: Devenu Hold S State: Nuit router step: SSUU Attm: US Muthews Autrice Sou Address: Project Owner: Devenu State: Zip: Project Owner: Devenu State: Zip: Project Owner: Devenu State: Zip: Project Owner: Devenu Fax #: Address: Zip: Project Owner: Devenu State: Zip: Project Owner: Devenu Fax #: Address: Autritude Address: Autritude <td></td> <td></td> <td>1 1/8/21</td> <td>1</td> <td></td> <td>1 22 2</td> <td>LUNA</td>			1 1/8/21	1		1 22 2	LUNA	
BILL TO ANALYSIS BILL TO ANALYSIS Chiris Sones Project owner Project owner Project owner OUNT Clip: Alber Sol Company: Deven Hobors State: NIMIZIP: SSLU Address: Project owner: Deven Address: Et Name: John SSLU Company: Deven Project owner: Deven Address: Project owner: Deven Address: Et Name: John SSATHER Address: Project owner: Deven State: Zip: Phone #: EL Cocin Hy Eler Name: Deven Address: Address: Zip: Address: Zip: DITEMATER Address: Address: Address: <t< td=""><td></td><td></td><td></td><td># CC GRC WAS SOIL OIL SLU</td><td></td><td>121</td><td>HJ/V</td></t<>				# CC GRC WAS SOIL OIL SLU		121	HJ/V	
BILL TO BILL TO ANALYSIS pany Name: Pinna Environnen/H1 Planager: BILL TO ANALYSIS ct Manager: Chiris Jonnen/H1 Planager: Chiris Jonnen/H1 Planager: Planager: ess: [GD1 N. Turner State: NM zip: State: Planager: Company: Deven Hoblos state: NM zip: State: NM zip: State: NM zip: State: NM Heurs Hoblos state: NM zip: State: NM zip: State: NM Heurs NM Heurs Hoblos state: NM zip: State: NM Heurs Address: Address: NM Heurs et #: S3 Project Owner: DE VONI City: State: Zip: et #: S3 Project Owner: DE VONI State: Zip: et #: S3 Project Owner: DE VONI State: Zip: et #: S3 DE VONI State: Zip: State: Zip: et #: S3 DE VONI State: Zip: Zip: Zip: et #: S3 DE VONI State: Zip: Zip: Zip: et #:		TBC	D/B/	DNT DUN STEV L				
BILL TO ANALYSIS pany Name: \$\vee Nviconnevtfil \$P.0.#; \$\vee STS + STS		<u> </u>	ASE: DOL		ple I.D.		Lab	
BILL TO BILL TO ANALYSIS pany Name: Analysis Analysis Analysis ct Manager: Chiris Sones Poles: Pole: Pole:<		_		RS TER				
(575) 393-2326 FAX (575) 393-2476 BILL TO ANALYSIS pany Name: Pinna Environment 41 P.0.#: Jorn 54(33) ANALYSIS ct Manager: Chiris Jones Sones P.0.#: Jorn 54(33) ess: 1601 N. Turner 54e 500 Company: Devon Hoblos state: N. Turner 54e 500 Company: Devon Hoblos state: N. Turner 54e 500 Address: e#: 575-631 - 6977 Fax#: Address: et #: 53 Project Owner: Devon ct#: Sante: N. Turner vet Name: Jonetherry State: vet Name: Fax#: T							FOR LAB US	
(575) 393-2326 FAX (575) 393-2476 BILL TO ANALYSIS pany Name: \$I'WAG ENVIronnen/H91 P.O. #: 20754433 ANALYSIS ct Manager: Chifris Jones P.O. #: 20754433 P.O. #: 20754433 ess: 1601 N. Turner Ste SOU Company: Devon ess: 1601 N. Turner Ste SOU Company: Devon Hoblos state: N. Turner Ste SOU Attn: WS Muethews Hoblos state: N. Turner Ste SUU Attn: WS Muethews et #: 575-631 - (e977 Fax #: Address: Address: et #: 53 Project Owner: DE VONI City: et #: 53 Project Owner: DE VONI City: et Hone #: Torkes Mathews Mathews		-		F	Newcomb		Sampler	
(575) 393-2326 FAX (575) 393-2476 BILL TO ANALYSIS Dany Name: り, M.A. E. N. VI converted 1 P.O. #: 20754(33) ct Manager: C. Lifits Jones P.O. #: 20754(433) ct Manager: C. Lifits Jones P.O. #: 20754(433) Chifits Jones ANALYSIS ess: 1601 N. TULINET SHE SOU Company: Deven HobloS State: N M Zip: 8824 U Attn: Was Mathews HabloS State: N M Zip: 8824 U Attn: Was Mathews e#: 575-631 - (e977 Fax #: Address: Project Owner: DE VONI City: State: Torles BAttery			hone #:	P	COUNTY	1	Project L	
(575) 393-2326 FAX (575) 393-2476BILL TOANALYSISpany Name: $p_1'_{MA} \in Nvi rowenter (Nvi rowenter)P.O. #: p_0 #: p_0 S d 4 3 3ct Manager: Chiris 50 OnesCompany: p_0 #: p_0 S d 4 3 3ess: GO1 N. Turner Ste SOUp_0 #: p_0 S d 4 3 3HoblesState: N IN Zip: Sf d 0Attn: p_0 S M a 4 h e u SHoblesProject Owner: b C UONCity:$		_		S	BAttery		Project N	
$\begin{array}{c ccccccccccccccccccccccccccccccccccc$			ity:		Project Owner:	: 53	Project #:	
(575) 393-2326 FAX (575) 393-2476 Dany Name: Pime ENVICOMENTAL BILL TO ANALYSIS ct Manager: Chifis JONES ess: 1601 N. TURNER STE SOU Company: Devon HOBIOS State: NMZID: 8824 U Attn: WRS Muetheus			dress:			1	Phone #:	
(575) 393-2326 FAX (575) 393-2476 PIMA ENVIROMENTAL BILL TO ANALYSIS Chris JONES P.O. #: JOTS4433 Chris JONES Company: Deven Chris Jones Company: Deven						Salgo	City: 1	
(575) 393-2326 FAX (575) 393-2476 PIMA ENVIRONMENTAL BILL TO ANALYSIS Chiris JONES P.O. #: 20754433			+		1	1001	Address:	
(575) 393-2326 FAX (575) 393-2476 BILL TO ANALYSIS BILL TO ANALYSIS			# JOJSHUS			Chiris	Project M	
ANAI YSIS			BILL IO		NVICOMENTA	Pinno	Company	
				o	26 FAX (5/5) 393-241	(575) 393-23		

Page 23 of 23

Received by OCD: 10/9/2024 8:11:05 PM



March 04, 2021

TOM BYNUM PIMA ENVIROMENTAL 1601 N TURNER STE. 500 HOBBS, NM 88240

RE: JONES FED B #3

Enclosed are the results of analyses for samples received by the laboratory on 03/02/21 16:15.

Cardinal Laboratories is accredited through Texas NELAP under certificate number T104704398-20-13. Accreditation applies to drinking water, non-potable water and solid and chemical materials. All accredited analytes are denoted by an asterisk (*). For a complete list of accredited analytes and matrices visit the TCEQ website at www.tceq.texas.gov/field/ga/lab_accred_certif.html.

Cardinal Laboratories is accreditated through the State of Colorado Department of Public Health and Environment for:

Method EPA 552.2	Haloacetic Acids (HAA-5)
Method EPA 524.2	Total Trihalomethanes (TTHM)
Method EPA 524.4	Regulated VOCs (V1, V2, V3)

Accreditation applies to public drinking water matrices.

This report meets NELAP requirements and is made up of a cover page, analytical results, and a copy of the original chain-of-custody. If you have any questions concerning this report, please feel free to contact me.

Sincerely,

Celey D. Keine

Celey D. Keene Lab Director/Quality Manager



		PIMA ENVIROMENTAL TOM BYNUM 1601 N TURNER STE. 500 HOBBS NM, 88240 Fax To:		
Received:	03/02/2021		Sampling Date:	02/26/2021
Reported:	03/04/2021		Sampling Type:	Soil
Project Name:	JONES FED B #3		Sampling Condition:	Cool & Intact
Project Number:	NONE GIVEN		Sample Received By:	Tamara Oldaker
Project Location:	DEVON ENERGY - E	DDY CO NM		

Sample ID: S / 2 - WALL SOUTH (H210505-01)

BTEX 8021B	mg/	/kg	Analyze	d By: ms					
Analyte	Result	Reporting Limit	Analyzed	Method Blank	BS	% Recovery	True Value QC	RPD	Qualifier
Benzene*	<0.050	0.050	03/03/2021	ND	1.98	98.8	2.00	0.807	
Toluene*	0.062	0.050	03/03/2021	ND	2.07	104	2.00	0.106	
Ethylbenzene*	<0.050	0.050	03/03/2021	ND	2.08	104	2.00	0.727	
Total Xylenes*	<0.150	0.150	03/03/2021	ND	6.42	107	6.00	0.968	
Total BTEX	<0.300	0.300	03/03/2021	ND					
Surrogate: 4-Bromofluorobenzene (PID	108	% 73.3-12	9						
Chloride, SM4500Cl-B	mg,	/kg	Analyzed By: GM						
Analyte	Result	Reporting Limit	Analyzed	Method Blank	BS	% Recovery	True Value QC	RPD	Qualifier
Chloride	352	16.0	03/04/2021	ND	416	104	400	3.92	
TPH 8015M	mg/	/kg	Analyze	d By: MS					
Analyte	Result	Reporting Limit	Analyzed	Method Blank	BS	% Recovery	True Value QC	RPD	Qualifier
GRO C6-C10*	<10.0	10.0	03/04/2021	ND	202	101	200	6.12	
DRO >C10-C28*	228	10.0	03/04/2021	ND	213	107	200	3.91	
EXT DRO >C28-C36	96.9	10.0	03/04/2021	ND					
Surrogate: 1-Chlorooctane	81.7	% 44.3-14	4						
Surrogate: 1-Chlorooctadecane	99.6	% 42.2-15	6						

Cardinal Laboratories

*=Accredited Analyte

Celez D. Keine

Celey D. Keene, Lab Director/Quality Manager



		PIMA ENVIROMENTAL TOM BYNUM 1601 N TURNER STE. 500 HOBBS NM, 88240 Fax To:		
Received:	03/02/2021		Sampling Date:	02/26/2021
Reported:	03/04/2021		Sampling Type:	Soil
Project Name:	JONES FED B #3		Sampling Condition:	Cool & Intact
Project Number:	NONE GIVEN		Sample Received By:	Tamara Oldaker
Project Location:	DEVON ENERGY - E	DDY CO NM		

Sample ID: S / 2 - CENTER BOTTOM (H210505-02)

BTEX 8021B	mg/	'kg	Analyze	d By: ms					
Analyte	Result	Reporting Limit	Analyzed	Method Blank	BS	% Recovery	True Value QC	RPD	Qualifier
Benzene*	<0.050	0.050	03/03/2021	ND	1.98	98.8	2.00	0.807	
Toluene*	0.283	0.050	03/03/2021	ND	2.07	104	2.00	0.106	
Ethylbenzene*	0.147	0.050	03/03/2021	ND	2.08	104	2.00	0.727	
Total Xylenes*	0.361	0.150	03/03/2021	ND	6.42	107	6.00	0.968	
Total BTEX	0.791	0.300	03/03/2021	ND					
Surrogate: 4-Bromofluorobenzene (PID	122 9	% 73.3-12	9						
Chloride, SM4500Cl-B	mg/	'kg	Analyzed By: GM						
Analyte	Result	Reporting Limit	Analyzed	Method Blank	BS	% Recovery	True Value QC	RPD	Qualifier
Chloride	832	16.0	03/04/2021	ND	416	104	400	3.92	
TPH 8015M	mg/	'kg	Analyze	d By: MS					S-04
Analyte	Result	Reporting Limit	Analyzed	Method Blank	BS	% Recovery	True Value QC	RPD	Qualifier
GRO C6-C10*	11.7	10.0	03/04/2021	ND	202	101	200	6.12	
DRO >C10-C28*	2280	10.0	03/04/2021	ND	213	107	200	3.91	
EXT DRO >C28-C36	637	10.0	03/04/2021	ND					
Surrogate: 1-Chlorooctane	78.3	% 44.3-14	4						
Surrogate: 1-Chlorooctadecane	244 9	% 42.2-15	6						

Cardinal Laboratories

*=Accredited Analyte

Celeg D. Keine

Celey D. Keene, Lab Director/Quality Manager



		PIMA ENVIROMENTAL TOM BYNUM 1601 N TURNER STE. 500 HOBBS NM, 88240 Fax To:		
Received:	03/02/2021		Sampling Date:	02/26/2021
Reported:	03/04/2021		Sampling Type:	Soil
Project Name:	JONES FED B #3		Sampling Condition:	Cool & Intact
Project Number:	NONE GIVEN		Sample Received By:	Tamara Oldaker
Project Location:	DEVON ENERGY - E	DDY CO NM		

Sample ID: S / 2 - EAST WALL (H210505-03)

BTEX 8021B	mg/	kg	Analyze	d By: ms					
Analyte	Result	Reporting Limit	Analyzed	Method Blank	BS	% Recovery	True Value QC	RPD	Qualifier
Benzene*	<0.050	0.050	03/03/2021	ND	1.98	98.8	2.00	0.807	
Toluene*	<0.050	0.050	03/03/2021	ND	2.07	104	2.00	0.106	
Ethylbenzene*	<0.050	0.050	03/03/2021	ND	2.08	104	2.00	0.727	
Total Xylenes*	<0.150	0.150	03/03/2021	ND	6.42	107	6.00	0.968	
Total BTEX	<0.300	0.300	03/03/2021	ND					
Surrogate: 4-Bromofluorobenzene (PID	108 9	73.3-12	9						
Chloride, SM4500Cl-B	mg/	'kg	Analyzed By: GM						
Analyte	Result	Reporting Limit	Analyzed	Method Blank	BS	% Recovery	True Value QC	RPD	Qualifier
Chloride	640	16.0	03/04/2021	ND	416	104	400	3.92	
TPH 8015M	mg/	'kg	Analyze	d By: MS					
Analyte	Result	Reporting Limit	Analyzed	Method Blank	BS	% Recovery	True Value QC	RPD	Qualifier
GRO C6-C10*	<10.0	10.0	03/04/2021	ND	202	101	200	6.12	
DRO >C10-C28*	161	10.0	03/04/2021	ND	213	107	200	3.91	
EXT DRO >C28-C36	63.9	10.0	03/04/2021	ND					
Surrogate: 1-Chlorooctane	72.7	% 44.3-14	4						
Surrogate: 1-Chlorooctadecane	80.0	% 42.2-15	6						

Cardinal Laboratories

*=Accredited Analyte

Celeg D. Keine

Celey D. Keene, Lab Director/Quality Manager



		PIMA ENVIROMENTAL TOM BYNUM 1601 N TURNER STE. 500 HOBBS NM, 88240 Fax To:		
Received:	03/02/2021		Sampling Date:	02/26/2021
Reported:	03/04/2021		Sampling Type:	Soil
Project Name:	JONES FED B #3		Sampling Condition:	Cool & Intact
Project Number:	NONE GIVEN		Sample Received By:	Tamara Oldaker
Project Location:	DEVON ENERGY - E	DDY CO NM		

Sample ID: S / 2 - WEST WALL (H210505-04)

BTEX 8021B	mg/	kg	Analyze	d By: ms					
Analyte	Result	Reporting Limit	Analyzed	Method Blank	BS	% Recovery	True Value QC	RPD	Qualifier
Benzene*	<0.050	0.050	03/03/2021	ND	1.98	98.8	2.00	0.807	
Toluene*	<0.050	0.050	03/03/2021	ND	2.07	104	2.00	0.106	
Ethylbenzene*	<0.050	0.050	03/03/2021	ND	2.08	104	2.00	0.727	
Total Xylenes*	<0.150	0.150	03/03/2021	ND	6.42	107	6.00	0.968	
Total BTEX	<0.300	0.300	03/03/2021	ND					
Surrogate: 4-Bromofluorobenzene (PID	108 9	73.3-12	9						
Chloride, SM4500CI-B	mg/	kg	Analyzed By: GM						
Analyte	Result	Reporting Limit	Analyzed	Method Blank	BS	% Recovery	True Value QC	RPD	Qualifier
Chloride	208	16.0	03/04/2021	ND	416	104	400	3.92	
TPH 8015M	mg/	kg	Analyze	d By: MS					
Analyte	Result	Reporting Limit	Analyzed	Method Blank	BS	% Recovery	True Value QC	RPD	Qualifier
GRO C6-C10*	<10.0	10.0	03/03/2021	ND	202	101	200	6.12	
DRO >C10-C28*	86.1	10.0	03/03/2021	ND	213	107	200	3.91	
EXT DRO >C28-C36	23.2	10.0	03/03/2021	ND					
Surrogate: 1-Chlorooctane	82.2	% 44.3-14	4						
Surrogate: 1-Chlorooctadecane	86.8	% 42.2-15	6						

Cardinal Laboratories

*=Accredited Analyte

Celeg D. Keine

Celey D. Keene, Lab Director/Quality Manager



		PIMA ENVIROMENTAL TOM BYNUM 1601 N TURNER STE. 500 HOBBS NM, 88240 Fax To:		
Received:	03/02/2021		Sampling Date:	02/26/2021
Reported:	03/04/2021		Sampling Type:	Soil
Project Name:	JONES FED B #3		Sampling Condition:	Cool & Intact
Project Number:	NONE GIVEN		Sample Received By:	Tamara Oldaker
Project Location:	DEVON ENERGY - E	DDY CO NM		

Sample ID: S / 2 - NORTH WALL (H210505-05)

BTEX 8021B	mg	/kg	Analyze	d By: ms					
Analyte	Result	Reporting Limit	Analyzed	Method Blank	BS	% Recovery	True Value QC	RPD	Qualifier
Benzene*	29.8	5.00	03/04/2021	ND	1.98	98.8	2.00	0.807	
Toluene*	291	5.00	03/04/2021	ND	2.07	104	2.00	0.106	
Ethylbenzene*	112	5.00	03/04/2021	ND	2.08	104	2.00	0.727	
Total Xylenes*	232	15.0	03/04/2021	ND	6.42	107	6.00	0.968	
Total BTEX	666	30.0	03/04/2021	ND					
Surrogate: 4-Bromofluorobenzene (PID	126	% 73.3-12	9						
Chloride, SM4500Cl-B	mg	/kg	Analyzed By: GM						
Analyte	Result	Reporting Limit	Analyzed	Method Blank	BS	% Recovery	True Value QC	RPD	Qualifier
Chloride	928	16.0	03/04/2021	ND	416	104	400	8.00	
TPH 8015M	mg	/kg	Analyze	d By: MS					S-06
Analyte	Result	Reporting Limit	Analyzed	Method Blank	BS	% Recovery	True Value QC	RPD	Qualifier
GRO C6-C10*	3560	50.0	03/04/2021	ND	202	101	200	6.12	
DRO >C10-C28*	11800	50.0	03/04/2021	ND	213	107	200	3.91	
EXT DRO >C28-C36	1990	50.0	03/04/2021	ND					
Surrogate: 1-Chlorooctane	468	% 44.3-14	4						
Surrogate: 1-Chlorooctadecane	501	% 42.2-15	6						

Cardinal Laboratories

*=Accredited Analyte

Celeg D. Keine

Celey D. Keene, Lab Director/Quality Manager



		PIMA ENVIROMENTAL TOM BYNUM 1601 N TURNER STE. 500 HOBBS NM, 88240 Fax To:		
Received:	03/02/2021		Sampling Date:	02/26/2021
Reported:	03/04/2021		Sampling Type:	Soil
Project Name:	JONES FED B #3		Sampling Condition:	Cool & Intact
Project Number:	NONE GIVEN		Sample Received By:	Tamara Oldaker
Project Location:	DEVON ENERGY - E	DDY CO NM		

Sample ID: S / 3 - SOUTH WALL (H210505-06)

BTEX 8021B	mg/	kg	Analyze	d By: ms					
Analyte	Result	Reporting Limit	Analyzed	Method Blank	BS	% Recovery	True Value QC	RPD	Qualifier
Benzene*	<0.050	0.050	03/03/2021	ND	1.98	98.8	2.00	0.807	
Toluene*	0.108	0.050	03/03/2021	ND	2.07	104	2.00	0.106	
Ethylbenzene*	0.055	0.050	03/03/2021	ND	2.08	104	2.00	0.727	
Total Xylenes*	<0.150	0.150	03/03/2021	ND	6.42	107	6.00	0.968	
Total BTEX	<0.300	0.300	03/03/2021	ND					
Surrogate: 4-Bromofluorobenzene (PID	108 9	73.3-12	9						
Chloride, SM4500Cl-B	mg/kg		Analyzed By: GM						
Analyte	Result	Reporting Limit	Analyzed	Method Blank	BS	% Recovery	True Value QC	RPD	Qualifier
Chloride	496	16.0	03/04/2021	ND	416	104	400	8.00	
TPH 8015M	mg/	kg	Analyze	d By: MS	\$			S-04	
Analyte	Result	Reporting Limit	Analyzed	Method Blank	BS	% Recovery	True Value QC	RPD	Qualifier
GRO C6-C10*	<10.0	10.0	03/04/2021	ND	202	101	200	6.12	
DRO >C10-C28*	1630	10.0	03/04/2021	ND	213	107	200	3.91	
EXT DRO >C28-C36	447	10.0	03/04/2021	ND					
Surrogate: 1-Chlorooctane	80.7	% 44.3-14	4						

Cardinal Laboratories

*=Accredited Analyte

Celeg D. Keine

Celey D. Keene, Lab Director/Quality Manager



		PIMA ENVIROMENTAL TOM BYNUM 1601 N TURNER STE. 500 HOBBS NM, 88240 Fax To:		
Received:	03/02/2021		Sampling Date:	02/26/2021
Reported:	03/04/2021		Sampling Type:	Soil
Project Name:	JONES FED B #3		Sampling Condition:	Cool & Intact
Project Number:	NONE GIVEN		Sample Received By:	Tamara Oldaker
Project Location:	DEVON ENERGY - E	DDY CO NM		

Sample ID: S / 3 - EAST WALL (H210505-07)

BTEX 8021B	mg	/kg	Analyze	d By: ms					S-04
Analyte	Result	Reporting Limit	Analyzed	Method Blank	BS	% Recovery	True Value QC	RPD	Qualifier
Benzene*	<0.050	0.050	03/03/2021	ND	1.98	98.8	2.00	0.807	
Toluene*	0.550	0.050	03/03/2021	ND	2.07	104	2.00	0.106	
Ethylbenzene*	0.358	0.050	03/03/2021	ND	2.08	104	2.00	0.727	
Total Xylenes*	1.94	0.150	03/03/2021	ND	6.42	107	6.00	0.968	
Total BTEX	2.85	0.300	03/03/2021	ND					
Surrogate: 4-Bromofluorobenzene (PID	198	% 73.3-12	9						
Chloride, SM4500Cl-B	mg	/kg	Analyzed By: GM						
Analyte	Result	Reporting Limit	Analyzed	Method Blank	BS	% Recovery	True Value QC	RPD	Qualifier
Chloride	544	16.0	03/04/2021	ND	416	104	400	8.00	
TPH 8015M	mg	/kg	Analyze	d By: MS	15			S-04	
Analyte	Result	Reporting Limit	Analyzed	Method Blank	BS	% Recovery	True Value QC	RPD	Qualifier
GRO C6-C10*	156	10.0	03/04/2021	ND	202	101	200	6.12	
DRO >C10-C28*	5970	10.0	03/04/2021	ND	213	107	200	3.91	
EXT DRO >C28-C36	1290	10.0	03/04/2021	ND					
Surrogate: 1-Chlorooctane	110	% 44.3-14	4						
Surrogate: 1-Chlorooctadecane	275	% 42.2-15	6						

Cardinal Laboratories

*=Accredited Analyte

Celeg D. Keine

Celey D. Keene, Lab Director/Quality Manager



		PIMA ENVIROMENTAL TOM BYNUM 1601 N TURNER STE. 500 HOBBS NM, 88240 Fax To:		
Received:	03/02/2021		Sampling Date:	02/26/2021
Reported:	03/04/2021		Sampling Type:	Soil
Project Name:	JONES FED B #3		Sampling Condition:	Cool & Intact
Project Number:	NONE GIVEN		Sample Received By:	Tamara Oldaker
Project Location:	DEVON ENERGY - E	DDY CO NM		

Sample ID: S / 3 - WEST WALL (H210505-08)

BTEX 8021B	mg,	/kg	Analyze	d By: ms					
Analyte	Result	Reporting Limit	Analyzed	Method Blank	BS	% Recovery	True Value QC	RPD	Qualifier
Benzene*	<0.050	0.050	03/03/2021	ND	1.98	98.8	2.00	0.807	
Toluene*	0.092	0.050	03/03/2021	ND	2.07	104	2.00	0.106	
Ethylbenzene*	<0.050	0.050	03/03/2021	ND	2.08	104	2.00	0.727	
Total Xylenes*	<0.150	0.150	03/03/2021	ND	6.42	107	6.00	0.968	
Total BTEX	<0.300	0.300	03/03/2021	ND					
Surrogate: 4-Bromofluorobenzene (PID	109	% 73.3-12	9						
Chloride, SM4500Cl-B	mg/kg		Analyzed By: GM						
Analyte	Result	Reporting Limit	Analyzed	Method Blank	BS	% Recovery	True Value QC	RPD	Qualifier
Chloride	224	16.0	03/04/2021	ND	416	104	400	8.00	
TPH 8015M	mg,	/kg	Analyze	d By: MS					
Analyte	Result	Reporting Limit	Analyzed	Method Blank	BS	% Recovery	True Value QC	RPD	Qualifier
GRO C6-C10*	<10.0	10.0	03/04/2021	ND	202	101	200	6.12	
DRO >C10-C28*	772	10.0	03/04/2021	ND	213	107	200	3.91	
EXT DRO >C28-C36	345	10.0	03/04/2021	ND					
Surrogate: 1-Chlorooctane	74.8	% 44.3-14	4						
Surrogate: 1-Chlorooctadecane	149	% 42.2-15	6						

Cardinal Laboratories

*=Accredited Analyte

Celeg D. Keine

Celey D. Keene, Lab Director/Quality Manager



		PIMA ENVIROMENTAL TOM BYNUM 1601 N TURNER STE. 500 HOBBS NM, 88240 Fax To:		
Received:	03/02/2021		Sampling Date:	02/26/2021
Reported:	03/04/2021		Sampling Type:	Soil
Project Name:	JONES FED B #3		Sampling Condition:	Cool & Intact
Project Number:	NONE GIVEN		Sample Received By:	Tamara Oldaker
Project Location:	DEVON ENERGY - E	DDY CO NM		

Sample ID: S / 3 - NORTH WALL (H210505-09)

BTEX 8021B	mg	/kg	Analyze	d By: ms					S-04
Analyte	Result	Reporting Limit	Analyzed	Method Blank	BS	% Recovery	True Value QC	RPD	Qualifier
Benzene*	<0.050	0.050	03/03/2021	ND	1.98	98.8	2.00	0.807	
Toluene*	0.071	0.050	03/03/2021	ND	2.07	104	2.00	0.106	
Ethylbenzene*	0.244	0.050	03/03/2021	ND	2.08	104	2.00	0.727	
Total Xylenes*	1.15	0.150	03/03/2021	ND	6.42	107	6.00	0.968	
Total BTEX	1.47	0.300	03/03/2021	ND					
Surrogate: 4-Bromofluorobenzene (PID	189	% 73.3-12	9						
Chloride, SM4500Cl-B	mg/kg		Analyzed By: GM						
Analyte	Result	Reporting Limit	Analyzed	Method Blank	BS	% Recovery	True Value QC	RPD	Qualifier
Chloride	480	16.0	03/04/2021	ND	416	104	400	8.00	
TPH 8015M	mg/	/kg	Analyze	d By: MS				S-04	
Analyte	Result	Reporting Limit	Analyzed	Method Blank	BS	% Recovery	True Value QC	RPD	Qualifier
GRO C6-C10*	130	10.0	03/04/2021	ND	202	101	200	6.12	
DRO >C10-C28*	3790	10.0	03/04/2021	ND	213	107	200	3.91	
EXT DRO >C28-C36	743	10.0	03/04/2021	ND					
Surrogate: 1-Chlorooctane	120	% 44.3-14	4						
Surrogate: 1-Chlorooctadecane	239	% 42.2-15	6						

Cardinal Laboratories

*=Accredited Analyte

Celeg D. Keine

Celey D. Keene, Lab Director/Quality Manager



		PIMA ENVIROMENTAL TOM BYNUM 1601 N TURNER STE. 500 HOBBS NM, 88240 Fax To:		
Received:	03/02/2021		Sampling Date:	02/26/2021
Reported:	03/04/2021		Sampling Type:	Soil
Project Name:	JONES FED B #3		Sampling Condition:	Cool & Intact
Project Number:	NONE GIVEN		Sample Received By:	Tamara Oldaker
Project Location:	DEVON ENERGY - E	DDY CO NM		

Sample ID: S / 3 - CENTER BOTTOM (H210505-10)

BTEX 8021B	mg/	kg	Analyze	d By: ms					
Analyte	Result	Reporting Limit	Analyzed	Method Blank	BS	% Recovery	True Value QC	RPD	Qualifier
Benzene*	<0.050	0.050	03/03/2021	ND	1.98	98.8	2.00	0.807	
Toluene*	<0.050	0.050	03/03/2021	ND	2.07	104	2.00	0.106	
Ethylbenzene*	<0.050	0.050	03/03/2021	ND	2.08	104	2.00	0.727	
Total Xylenes*	<0.150	0.150	03/03/2021	ND	6.42	107	6.00	0.968	
Total BTEX	<0.300	0.300	03/03/2021	ND					
Surrogate: 4-Bromofluorobenzene (PID	108 9	6 73.3-12	9						
Chloride, SM4500Cl-B	mg/	mg/kg Analyzed By: GM		d By: GM					
Analyte	Result	Reporting Limit	Analyzed	Method Blank	BS	% Recovery	True Value QC	RPD	Qualifier
Chloride	464	16.0	03/04/2021	ND	416	104	400	8.00	
TPH 8015M	mg/	kg	Analyze	d By: MS					
Analyte	Result	Reporting Limit	Analyzed	Method Blank	BS	% Recovery	True Value QC	RPD	Qualifier
GRO C6-C10*	<10.0	10.0	03/04/2021	ND	202	101	200	6.12	
DRO >C10-C28*	550	10.0	03/04/2021	ND	213	107	200	3.91	
EXT DRO >C28-C36	191	10.0	03/04/2021	ND					
Surrogate: 1-Chlorooctane	80.6	% 44.3-14	4						
Surrogate: 1-Chlorooctadecane	128 9	6 42.2-15	6						

Cardinal Laboratories

*=Accredited Analyte

Celeg D. Keine

Celey D. Keene, Lab Director/Quality Manager



		PIMA ENVIROMENTAL TOM BYNUM 1601 N TURNER STE. 500 HOBBS NM, 88240 Fax To:		
Received:	03/02/2021		Sampling Date:	02/26/2021
Reported:	03/04/2021		Sampling Type:	Soil
Project Name:	JONES FED B #3		Sampling Condition:	Cool & Intact
Project Number:	NONE GIVEN		Sample Received By:	Tamara Oldaker
Project Location:	DEVON ENERGY - E	DDY CO NM		

Sample ID: S / 4 - SOUTH WALL (H210505-11)

BTEX 8021B	mg/	/kg	Analyze	d By: ms					
Analyte	Result	Reporting Limit	Analyzed	Method Blank	BS	% Recovery	True Value QC	RPD	Qualifier
Benzene*	<0.050	0.050	03/03/2021	ND	1.98	98.8	2.00	0.807	
Toluene*	0.064	0.050	03/03/2021	ND	2.07	104	2.00	0.106	
Ethylbenzene*	<0.050	0.050	03/03/2021	ND	2.08	104	2.00	0.727	
Total Xylenes*	<0.150	0.150	03/03/2021	ND	6.42	107	6.00	0.968	
Total BTEX	<0.300	0.300	03/03/2021	ND					
Surrogate: 4-Bromofluorobenzene (PID	106 % 73.3-12		9						
Chloride, SM4500Cl-B	mg/kg		Analyzed By: GM						
Analyte	Result	Reporting Limit	Analyzed	Method Blank	BS	% Recovery	True Value QC	RPD	Qualifier
Chloride	288	16.0	03/04/2021	ND	416	104	400	8.00	
TPH 8015M	mg/	/kg	Analyze	d By: MS					
Analyte	Result	Reporting Limit	Analyzed	Method Blank	BS	% Recovery	True Value QC	RPD	Qualifier
GRO C6-C10*	<10.0	10.0	03/03/2021	ND	202	101	200	6.12	
DRO >C10-C28*	75.4	10.0	03/03/2021	ND	213	107	200	3.91	
EXT DRO >C28-C36	22.2	10.0	03/03/2021	ND					
Surrogate: 1-Chlorooctane	75.6	% 44.3-14	4						
Surrogate: 1-Chlorooctadecane	79.8	% 42.2-15	6						

Cardinal Laboratories

*=Accredited Analyte

Celeg D. Keine

Celey D. Keene, Lab Director/Quality Manager



		PIMA ENVIROMENTAL TOM BYNUM 1601 N TURNER STE. 500 HOBBS NM, 88240 Fax To:		
Received:	03/02/2021		Sampling Date:	02/26/2021
Reported:	03/04/2021		Sampling Type:	Soil
Project Name:	JONES FED B #3		Sampling Condition:	Cool & Intact
Project Number:	NONE GIVEN		Sample Received By:	Tamara Oldaker
Project Location:	DEVON ENERGY - E	DDY CO NM		

Sample ID: S / 4 - EAST WALL (H210505-12)

BTEX 8021B	mg/	/kg	Analyze	d By: ms					
Analyte	Result	Reporting Limit	Analyzed	Method Blank	BS	% Recovery	True Value QC	RPD	Qualifier
Benzene*	<0.050	0.050	03/03/2021	ND	1.98	98.8	2.00	0.807	
Toluene*	0.055	0.050	03/03/2021	ND	2.07	104	2.00	0.106	
Ethylbenzene*	<0.050	0.050	03/03/2021	ND	2.08	104	2.00	0.727	
Total Xylenes*	<0.150	0.150	03/03/2021	ND	6.42	107	6.00	0.968	
Total BTEX	<0.300	0.300	03/03/2021	ND					
Surrogate: 4-Bromofluorobenzene (PID	109 9	% 73.3-12	9						
Chloride, SM4500Cl-B	mg/kg		Analyze	d By: GM					
Analyte	Result	Reporting Limit	Analyzed	Method Blank	BS	% Recovery	True Value QC	RPD	Qualifier
Chloride	160	16.0	03/04/2021	ND	416	104	400	8.00	
TPH 8015M	mg/	/kg	Analyze	d By: MS					
Analyte	Result	Reporting Limit	Analyzed	Method Blank	BS	% Recovery	True Value QC	RPD	Qualifier
GRO C6-C10*	<10.0	10.0	03/04/2021	ND	202	101	200	6.12	
DRO >C10-C28*	236	10.0	03/04/2021	ND	213	107	200	3.91	
EXT DRO >C28-C36	125	10.0	03/04/2021	ND					
Surrogate: 1-Chlorooctane	79.6	% 44.3-14	4						
Surrogate: 1-Chlorooctadecane	106 9	% 42.2-15	6						

Cardinal Laboratories

*=Accredited Analyte

Celeg D. Keine

Celey D. Keene, Lab Director/Quality Manager



		PIMA ENVIROMENTAL TOM BYNUM 1601 N TURNER STE. 500 HOBBS NM, 88240 Fax To:		
Received:	03/02/2021		Sampling Date:	02/26/2021
Reported:	03/04/2021		Sampling Type:	Soil
Project Name:	JONES FED B #3		Sampling Condition:	Cool & Intact
Project Number: Project Location:	None given Devon Energy - Ei	DDY CO NM	Sample Received By:	Tamara Oldaker

Sample ID: S / 4 - WEST WALL (H210505-13)

BTEX 8021B	mg/	kg	Analyze	d By: MS					
Analyte	Result	Reporting Limit	Analyzed	Method Blank	BS	% Recovery	True Value QC	RPD	Qualifier
Benzene*	<0.050	0.050	03/03/2021	ND	2.22	111	2.00	1.17	
Toluene*	<0.050	0.050	03/03/2021	ND	2.24	112	2.00	1.07	
Ethylbenzene*	<0.050	0.050	03/03/2021	ND	2.17	108	2.00	0.561	
Total Xylenes*	<0.150	0.150	03/03/2021	ND	6.29	105	6.00	0.504	
Total BTEX	<0.300	0.300	03/03/2021	ND					
Surrogate: 4-Bromofluorobenzene (PID	99.6	% 73.3-12	9						
Chloride, SM4500Cl-B	mg/kg		Analyzed By: GM						
Analyte	Result	Reporting Limit	Analyzed	Method Blank	BS	% Recovery	True Value QC	RPD	Qualifier
Chloride	64.0	16.0	03/04/2021	ND	416	104	400	8.00	
TPH 8015M	mg/	'kg	Analyze	d By: MS					
Analyte	Result	Reporting Limit	Analyzed	Method Blank	BS	% Recovery	True Value QC	RPD	Qualifier
GRO C6-C10*	<10.0	10.0	03/03/2021	ND	211	105	200	0.535	QR-03
DRO >C10-C28*	<10.0	10.0	03/03/2021	ND	213	107	200	1.49	
EXT DRO >C28-C36	<10.0	10.0	03/03/2021	ND					
Surrogate: 1-Chlorooctane	80.8	% 44.3-14	4						
Surrogate: 1-Chlorooctadecane	79.7	% 42.2-15	6						

Cardinal Laboratories

*=Accredited Analyte

Celeg D. Keine

Celey D. Keene, Lab Director/Quality Manager



		PIMA ENVIROMENTAL TOM BYNUM 1601 N TURNER STE. 500 HOBBS NM, 88240 Fax To:		
Received:	03/02/2021		Sampling Date:	02/26/2021
Reported:	03/04/2021		Sampling Type:	Soil
Project Name:	JONES FED B #3		Sampling Condition:	Cool & Intact
Project Number:	NONE GIVEN		Sample Received By:	Tamara Oldaker
Project Location:	DEVON ENERGY - E	DDY CO NM		

Sample ID: S / 4 - NORTH WALL (H210505-14)

BTEX 8021B	mg/	'kg	Analyze	d By: MS					
Analyte	Result	Reporting Limit	Analyzed	Method Blank	BS	% Recovery	True Value QC	RPD	Qualifier
Benzene*	<0.050	0.050	03/03/2021	ND	2.22	111	2.00	1.17	
Toluene*	<0.050	0.050	03/03/2021	ND	2.24	112	2.00	1.07	
Ethylbenzene*	<0.050	0.050	03/03/2021	ND	2.17	108	2.00	0.561	
Total Xylenes*	<0.150	0.150	03/03/2021	ND	6.29	105	6.00	0.504	
Total BTEX	<0.300	0.300	03/03/2021	ND					
Surrogate: 4-Bromofluorobenzene (PID	99.9	% 73.3-12	9						
Chloride, SM4500Cl-B	mg/kg		Analyzed By: GM						
Analyte	Result	Reporting Limit	Analyzed	Method Blank	BS	% Recovery	True Value QC	RPD	Qualifier
Chloride	48.0	16.0	03/04/2021	ND	416	104	400	8.00	
TPH 8015M	mg/	kg	Analyze	d By: MS					
Analyte	Result	Reporting Limit	Analyzed	Method Blank	BS	% Recovery	True Value QC	RPD	Qualifier
GRO C6-C10*	<10.0	10.0	03/03/2021	ND	211	105	200	0.535	
DRO >C10-C28*	<10.0	10.0	03/03/2021	ND	213	107	200	1.49	
EXT DRO >C28-C36	<10.0	10.0	03/03/2021	ND					
Surrogate: 1-Chlorooctane	78.2	% 44.3-14	4						
Surrogate: 1-Chlorooctadecane	77.4	% 42.2-15	6						

Cardinal Laboratories

*=Accredited Analyte

Celeg D. Keine

Celey D. Keene, Lab Director/Quality Manager



		PIMA ENVIROMENTAL TOM BYNUM 1601 N TURNER STE. 500 HOBBS NM, 88240 Fax To:		
Received:	03/02/2021		Sampling Date:	02/26/2021
Reported:	03/04/2021		Sampling Type:	Soil
Project Name:	JONES FED B #3		Sampling Condition:	Cool & Intact
Project Number:	NONE GIVEN		Sample Received By:	Tamara Oldaker
Project Location:	DEVON ENERGY - E	DDY CO NM		

Sample ID: S / 4 - CENTER BOTTOM (H210505-15)

BTEX 8021B	mg/	′kg	Analyze	d By: MS					
Analyte	Result	Reporting Limit	Analyzed	Method Blank	BS	% Recovery	True Value QC	RPD	Qualifier
Benzene*	<0.050	0.050	03/03/2021	ND	2.22	111	2.00	1.17	
Toluene*	0.058	0.050	03/03/2021	ND	2.24	112	2.00	1.07	
Ethylbenzene*	<0.050	0.050	03/03/2021	ND	2.17	108	2.00	0.561	
Total Xylenes*	<0.150	0.150	03/03/2021	ND	6.29	105	6.00	0.504	
Total BTEX	<0.300	0.300	03/03/2021	ND					
Surrogate: 4-Bromofluorobenzene (PID	101 9	% 73.3-12	9						
Chloride, SM4500Cl-B	mg/kg		Analyze	d By: GM					
Analyte	Result	Reporting Limit	Analyzed	Method Blank	BS	% Recovery	True Value QC	RPD	Qualifier
Chloride	80.0	16.0	03/04/2021	ND	416	104	400	8.00	
TPH 8015M	mg/	′kg	Analyze	d By: MS					
Analyte	Result	Reporting Limit	Analyzed	Method Blank	BS	% Recovery	True Value QC	RPD	Qualifier
GRO C6-C10*	<10.0	10.0	03/03/2021	ND	211	105	200	0.535	
DRO >C10-C28*	374	10.0	03/03/2021	ND	213	107	200	1.49	
EXT DRO >C28-C36	214	10.0	03/03/2021	ND					
Surrogate: 1-Chlorooctane	79.2	% 44.3-14	4						
Surrogate: 1-Chlorooctadecane	114 9	42.2-15	6						

Cardinal Laboratories

*=Accredited Analyte

Celeg D. Keine

Celey D. Keene, Lab Director/Quality Manager



Notes and Definitions

S-06	The recovery of this surrogate is outside control limits due to sample dilution required from high analyte concentration and/or matrix interference's.
S-04	The surrogate recovery for this sample is outside of established control limits due to a sample matrix effect.
QR-03	The RPD value for the sample duplicate or MS/MSD was outside of QC acceptance limits due to matrix interference. QC batch accepted based on LCS and/or LCSD recovery and/or RPD values.
ND	Analyte NOT DETECTED at or above the reporting limit
RPD	Relative Percent Difference
**	Samples not received at proper temperature of 6°C or below.
***	Insufficient time to reach temperature.
-	Chloride by SM4500Cl-B does not require samples be received at or below 6°C
	Samples reported on an as received basis (wet) unless otherwise noted on report

Cardinal Laboratories

*=Accredited Analyte

PLEASE NOTE: Liability and Damages. Cardinal's liability and client's exclusive remedy for any claim arising, whether based in contract or tort, shall be limited to the amount paid by client for analyses. All claims, including those for negligence and any other cause whatscever shall be deemed waived unless made in writing and received by Cardinal within thirty (30) days after completion of the applicable service. In no event shall Cardinal be liable for incidental or consequential damages, including whose shall be deemed waived unless made in writing and received by Cardinal within thirty (30) days after completion of the applicable service. In no event shall Cardinal be liable for incidental or consequential damages, including whose share there applied by the services arise of the services hereunder by Cardinal, regardless of whether such claim is based upon any of the above stated reasons or otherwise. Results relate only to the samples identified above. This report shall not be reproduced except in full with written approval of Cardinal Laboratories.

Celeg D. Keine

Celey D. Keene, Lab Director/Quality Manager

101 East Marland, Hobbs, NM 88240 aboratories (575) 393-2326 FAX (575) 393-2476

ARDINA

Phone #: City:

Address:

Company Name:

Ľ

Environmeter

BILL

10

ANALYSIS

REQUEST

Project #:

CHAIN-OF-CUSTODY AND ANALYSIS REQUEST

			ability an ind any o ental or c perform	2014	Usal	pros	East	South	Warth	West	East	(84
Observed Temp. °C _ Z, & Corrected Temp. °C	Dáte: Time:	Time: 15	d client's exclusive remedy for ar ther cause whatsoever shall be d insequental damages, including ince of services hereunder by Ca	be Botten	Wall .	+ wall .	+ Wall -	in word	h Wall	+ Wall .	t wall.	Ever Bottim
8	Received By:	Receiv	y claim arisin eemed waive without limital ardinal, regard	A								-
Sample Condition Cool Jatact	ed By:	ed By:	andly and clent's exclusive remedy for any claim arking whether based in contract or fort, hall be birnied to the amount paid by the client for the and any other cause whatsoever shall be deemed waived unless made in writing and received by Cardinal within 30 days after completion of the applicable entail or consequential damages, including without limitation, business interruptions, loss of use, or loss of profils incurred by client. Its subsidiaries, performance of sankces hereunder by Cardinal, regardless of whether such claim is based upon any of the above stated reasons or otherwise.	reader Bothin & 1 1 1 1 11:30								
CHECKED BY: (Initials)	J	Jak Sol	ihall be limited to the amount of by Cardinal within 30 days a se, or loss of profits incurred b upon any of the above stated	TIT								-
Turnaround Time: Thermometer ID #113	REMARKS:	Verbal Result: Yes No Add'I Phone #: All Results are emailed. Please provide Email address:	aid by the client for the fter completion of the applicable y client, its subsidiaries, reasons or otherwise.	11:20	11:20	01:11	06741	1.50	\$h:21	10:30	al: 11	1110
Standard Rush		d. Please pro										
_04		Add'l				1	1					
Bacteria (only) Cool Intact	N	Add'l Phone #: de Email address:										
Bacteria (only) Sample Condition Cool Intact Observed Temp. ° Ves Yes												
° °												

Sampler Name: Project Location: Project Manager: Project Name: Halosos FOR LAB USE ONLY Lab I.D. - 085 (U) N 2 bb 1601 Somes ۴ 748-1613 Edd U 10m Sample I.D. Tumer My c Bynun -001 Fax #: Zout Project Owner: Levan State: 542 B 2ª 500 MM Zip: (G)RAB OR (C)OMP **# CONTAINERS** GROUNDWATER 88344 WASTEWATER MATRIX SOIL OIL SLUDGE State: City: OTHER Fax #: Phone #: Attn: Wes Address: Company: P.O. #: ACID/BASE PRESERV ICE / COOL S OTHER 1Pion Mathews Zip + R DATE 136/21 88945 G SAMPLING 10-00 TIME BITEX

Received by OCD: 10/9/2024 8:11:05 PM

Relinquished By:

Sampler - UPS - Bus - Other:

N J. 1 00/04/20

Delivered By: (Circle One)

Relinquished B

ervice. In no event shall Cardinal be liable for inc

related to the perfor

LEASE NOTE:

6

200 2

ſ ۱

5

6

All cla

ding those for neglige

and

Page 18 of 19

Laboratories

CHAIN-OF-CUSTODY AND ANALYSIS REQUEST

101 East Marland, Hobbs, NM 88240 (575) 393-2326 FAX (575) 393-2476

Delivered By: (Circle One) Observed Temp. °C Sampler - UPS - Bus - Other: Corrected Temp. °C	Man Marine: Ult	service. In no event shall Cardinal be liable for incidental or consequential damages, inclu affiliates or successors arising out of or related to the performance of services hereunder Relinquished By: Date: \mathcal{D}/g	PLEASE NOTE: Liability and Damages. Cardinal's liability and client's exclusive remedy analyses. All claims including those for nogligence and any other cause whatsoever sha		15 Ju - Cantor Bother	S/4 - Math -	12 Su - Last Wall	11 Sly - South Wat	Halosos	Lab I.D. Sample I.D.	FOR LAB USE ONLY	Sampler Name: 500	Project Location: Eddy	Project Name: Jones Fed & 43	Project #: Project Owner:	Phone #: 580 - 748 - 1613 Fax #:	City: 46665 State: N/M	2	Project Manager: TOM BUNUM	Company Name: And Chridanne
Sample Condition CHECKED BY: Cool Intact (Initials)	Janara Melatyc	service. In no event shall Cardinal be liable for incidental or consequential damages, including without limitation, business interruptions, loss of use, or loss of profits incurred by client, its subsidiaries affiliates or successors arising out of or related to the performance of services hereunder by Cardinal, regardless of whether such claim is based upon any of the above stated reasons or otherwise. Relinquished By: Date: 2/3/2/2 Received By: Verbal Results of the service of the service stated reasons or otherwise.	PLEASE NOTE: Liability and Damages. Cardinal's liability and client's exclusive remedy for any claim arising whether based in contract or tort, shall be limited to the amount paid by the client for the analyses. All claims including those for negligence and any other cause whatsoever shall be deemed waived unless made in writing and received by Cardinal within 30 days after completion of the acclicable		+			10/10/ X X 3	# CON GROU	R : BASE: COOL	P. MATRIX PRESERV. SAMPLING	Fax #:	Phone #:	State: Zip:	vner: Derov City:	Address:	M Zip: 88240 Attn: Wes Mathew	k S20 Company: Deven	P.O. # 20 75-4435	BILL TO
Turnaround Time: Standard P Bacteria (only) Sample Condition Rush Cool Intact Observed Temp. °C Thermometer ID #113 PYet Yes	All Results are emailed. Please provide Email address: REMARKS:	ont, its subsidiaries, sons or otherwise. Verbal Result:	r the client for the applicable		0150	9/3 6/	17:50	1126	TIME	BTDX Chlorod T PII							5			ANALYSIS REQUEST

Received by OCD: 10/9/2024 8:11:05 PM

† Cardinal cannot accept verbal changes. Please email changes to celey.keene@cardinallabsnm.com



March 10, 2021

TOM BYNUM PIMA ENVIROMENTAL 1601 N TURNER STE. 500 HOBBS, NM 88240

RE: JONES FED B #3

Enclosed are the results of analyses for samples received by the laboratory on 03/08/21 11:15.

Cardinal Laboratories is accredited through Texas NELAP under certificate number T104704398-20-13. Accreditation applies to drinking water, non-potable water and solid and chemical materials. All accredited analytes are denoted by an asterisk (*). For a complete list of accredited analytes and matrices visit the TCEQ website at www.tceq.texas.gov/field/ga/lab_accred_certif.html.

Cardinal Laboratories is accreditated through the State of Colorado Department of Public Health and Environment for:

Method EPA 552.2	Haloacetic Acids (HAA-5)
Method EPA 524.2	Total Trihalomethanes (TTHM)
Method EPA 524.4	Regulated VOCs (V1, V2, V3)

Accreditation applies to public drinking water matrices.

This report meets NELAP requirements and is made up of a cover page, analytical results, and a copy of the original chain-of-custody. If you have any questions concerning this report, please feel free to contact me.

Sincerely,

Celey D. Keine

Celey D. Keene Lab Director/Quality Manager



		PIMA ENVIROMENTAL TOM BYNUM 1601 N TURNER STE. 500 HOBBS NM, 88240 Fax To:		
Received:	03/08/2021		Sampling Date:	03/05/2021
Reported:	03/10/2021		Sampling Type:	Soil
Project Name:	JONES FED B #3		Sampling Condition:	Cool & Intact
Project Number:	#53		Sample Received By:	Tamara Oldaker
Project Location:	DEVON ENERGY - E	DDY CO NM		

Sample ID: S2 - NW - 1' (H210550-01)

BTEX 8021B	mg/	′kg	Analyze	d By: ms					
Analyte	Result	Reporting Limit	Analyzed	Method Blank	BS	% Recovery	True Value QC	RPD	Qualifier
Benzene*	<0.050	0.050	03/09/2021	ND	1.94	96.9	2.00	3.83	
Toluene*	<0.050	0.050	03/09/2021	ND	2.05	102	2.00	1.60	
Ethylbenzene*	<0.050	0.050	03/09/2021	ND	2.05	102	2.00	2.20	
Total Xylenes*	<0.150	0.150	03/09/2021	ND	6.44	107	6.00	2.14	
Total BTEX	<0.300	0.300	03/09/2021	ND					
Surrogate: 4-Bromofluorobenzene (PID	109 9	% 73.3-12	9						
TPH 8015M	mg/kg		Analyzed By: MS						
Analyte	Result	Reporting Limit	Analyzed	Method Blank	BS	% Recovery	True Value QC	RPD	Qualifier
GRO C6-C10*	<10.0	10.0	03/08/2021	ND	201	101	200	2.56	
DRO >C10-C28*	<10.0	10.0	03/08/2021	ND	233	117	200	5.99	
EXT DRO >C28-C36	<10.0	10.0	03/08/2021	ND					
Surrogate: 1-Chlorooctane	87.0	% 44.3-14	4						
Surrogate: 1-Chlorooctadecane	87.2	% 42.2-15	6						

Cardinal Laboratories

*=Accredited Analyte

Celeg D. Keine

Celey D. Keene, Lab Director/Quality Manager



		PIMA ENVIROMENTAL TOM BYNUM 1601 N TURNER STE. 500 HOBBS NM, 88240 Fax To:		
Received:	03/08/2021		Sampling Date:	03/05/2021
Reported:	03/10/2021		Sampling Type:	Soil
Project Name:	JONES FED B #3		Sampling Condition:	Cool & Intact
Project Number:	#53		Sample Received By:	Tamara Oldaker
Project Location:	DEVON ENERGY - E	DDY CO NM		

Sample ID: S2 - CB - 1' (H210550-02)

BTEX 8021B	mg/	'kg	Analyze	d By: ms					
Analyte	Result	Reporting Limit	Analyzed	Method Blank	BS	% Recovery	True Value QC	RPD	Qualifier
Benzene*	<0.050	0.050	03/09/2021	ND	1.94	96.9	2.00	3.83	
Toluene*	<0.050	0.050	03/09/2021	ND	2.05	102	2.00	1.60	
Ethylbenzene*	<0.050	0.050	03/09/2021	ND	2.05	102	2.00	2.20	
Total Xylenes*	<0.150	0.150	03/09/2021	ND	6.44	107	6.00	2.14	
Total BTEX	<0.300	0.300	03/09/2021	ND					
Surrogate: 4-Bromofluorobenzene (PID	108 9	73.3-12	9						
TPH 8015M	mg/kg		Analyzed By: MS						
Analyte	Result	Reporting Limit	Analyzed	Method Blank	BS	% Recovery	True Value QC	RPD	Qualifier
GRO C6-C10*	<10.0	10.0	03/08/2021	ND	201	101	200	2.56	
DRO >C10-C28*	<10.0	10.0	03/08/2021	ND	233	117	200	5.99	
EXT DRO >C28-C36	<10.0	10.0	03/08/2021	ND					
Surrogate: 1-Chlorooctane	84.0	% 44.3-14	4						
Surrogate: 1-Chlorooctadecane	85.0	% 42.2-15	6						

Cardinal Laboratories

*=Accredited Analyte

Celez D. Keine

Celey D. Keene, Lab Director/Quality Manager



		PIMA ENVIROMENTAL TOM BYNUM 1601 N TURNER STE. 500 HOBBS NM, 88240 Fax To:		
Received:	03/08/2021		Sampling Date:	03/05/2021
Reported:	03/10/2021		Sampling Type:	Soil
Project Name:	JONES FED B #3		Sampling Condition:	Cool & Intact
Project Number:	#53		Sample Received By:	Tamara Oldaker
Project Location:	DEVON ENERGY - E	DDY CO NM		

Sample ID: S3 - SW - 1' (H210550-03)

BTEX 8021B	mg/	kg	Analyze	d By: ms					
Analyte	Result	Reporting Limit	Analyzed	Method Blank	BS	% Recovery	True Value QC	RPD	Qualifier
Benzene*	<0.050	0.050	03/09/2021	ND	1.94	96.9	2.00	3.83	
Toluene*	<0.050	0.050	03/09/2021	ND	2.05	102	2.00	1.60	
Ethylbenzene*	<0.050	0.050	03/09/2021	ND	2.05	102	2.00	2.20	
Total Xylenes*	<0.150	0.150	03/09/2021	ND	6.44	107	6.00	2.14	
Total BTEX	<0.300	0.300	03/09/2021	ND					
Surrogate: 4-Bromofluorobenzene (PID	110 9	73.3-12	9						
TPH 8015M	mg/kg		Analyzed By: MS						
Analyte	Result	Reporting Limit	Analyzed	Method Blank	BS	% Recovery	True Value QC	RPD	Qualifier
GRO C6-C10*	<10.0	10.0	03/08/2021	ND	201	101	200	2.56	
DRO >C10-C28*	<10.0	10.0	03/08/2021	ND	233	117	200	5.99	
EXT DRO >C28-C36	<10.0	10.0	03/08/2021	ND					
Surrogate: 1-Chlorooctane	76.7	% 44.3-14	4						
Surrogate: 1-Chlorooctadecane	77.0	% 42.2-15	6						

Cardinal Laboratories

*=Accredited Analyte

Celez D. Keine

Celey D. Keene, Lab Director/Quality Manager



		PIMA ENVIROMENTAL TOM BYNUM 1601 N TURNER STE. 500 HOBBS NM, 88240 Fax To:		
Received:	03/08/2021		Sampling Date:	03/05/2021
Reported:	03/10/2021		Sampling Type:	Soil
Project Name:	JONES FED B #3		Sampling Condition:	Cool & Intact
Project Number:	#53		Sample Received By:	Tamara Oldaker
Project Location:	DEVON ENERGY - E	DDY CO NM		

Sample ID: S3 - EW - 1' (H210550-04)

BTEX 8021B	mg/	′kg	Analyze	d By: ms					
Analyte	Result	Reporting Limit	Analyzed	Method Blank	BS	% Recovery	True Value QC	RPD	Qualifier
Benzene*	<0.050	0.050	03/09/2021	ND	1.94	96.9	2.00	3.83	
Toluene*	<0.050	0.050	03/09/2021	ND	2.05	102	2.00	1.60	
Ethylbenzene*	<0.050	0.050	03/09/2021	ND	2.05	102	2.00	2.20	
Total Xylenes*	<0.150	0.150	03/09/2021	ND	6.44	107	6.00	2.14	
Total BTEX	<0.300	0.300	03/09/2021	ND					
Surrogate: 4-Bromofluorobenzene (PID	108 9	% 73.3-12	9						
TPH 8015M	mg/kg		Analyzed By: MS						
Analyte	Result	Reporting Limit	Analyzed	Method Blank	BS	% Recovery	True Value QC	RPD	Qualifier
GRO C6-C10*	<10.0	10.0	03/08/2021	ND	201	101	200	2.56	
DRO >C10-C28*	<10.0	10.0	03/08/2021	ND	233	117	200	5.99	
EXT DRO >C28-C36	<10.0	10.0	03/08/2021	ND					
Surrogate: 1-Chlorooctane	81.3	% 44.3-14	4						
Surrogate: 1-Chlorooctadecane	82.5	% 42.2-15	6						

Cardinal Laboratories

*=Accredited Analyte

Celez D. Keine

Celey D. Keene, Lab Director/Quality Manager



		PIMA ENVIROMENTAL TOM BYNUM 1601 N TURNER STE. 500 HOBBS NM, 88240 Fax To:		
Received:	03/08/2021		Sampling Date:	03/05/2021
Reported:	03/10/2021		Sampling Type:	Soil
Project Name:	JONES FED B #3		Sampling Condition:	Cool & Intact
Project Number:	#53		Sample Received By:	Tamara Oldaker
Project Location:	DEVON ENERGY - E	DDY CO NM		

Sample ID: S3 - NW - 1' (H210550-05)

BTEX 8021B	mg,	'kg	Analyze	d By: ms					
Analyte	Result	Reporting Limit	Analyzed	Method Blank	BS	% Recovery	True Value QC	RPD	Qualifier
Benzene*	<0.050	0.050	03/09/2021	ND	1.94	96.9	2.00	3.83	
Toluene*	<0.050	0.050	03/09/2021	ND	2.05	102	2.00	1.60	
Ethylbenzene*	<0.050	0.050	03/09/2021	ND	2.05	102	2.00	2.20	
Total Xylenes*	<0.150	0.150	03/09/2021	ND	6.44	107	6.00	2.14	
Total BTEX	<0.300	0.300	03/09/2021	ND					
Surrogate: 4-Bromofluorobenzene (PID	109	73.3-12	9						
TPH 8015M	mg/	mg/kg Analyz		d By: MS					
Analyte	Result	Reporting Limit	Analyzed	Method Blank	BS	% Recovery	True Value QC	RPD	Qualifier
GRO C6-C10*	<10.0	10.0	03/09/2021	ND	188	93.8	200	0.797	
DRO >C10-C28*	<10.0	10.0	03/09/2021	ND	223	112	200	3.11	
EXT DRO >C28-C36	<10.0	10.0	03/09/2021	ND					
Surrogate: 1-Chlorooctane	95.8	% 44.3-14	4						

Cardinal Laboratories

*=Accredited Analyte

Celez D. Keine

Celey D. Keene, Lab Director/Quality Manager



Notes and Definitions

QR-03	The RPD value for the sample duplicate or MS/MSD was outside of QC acceptance limits due to matrix interference. QC batch accepted based on LCS and/or LCSD recovery and/or RPD values.
ND	Analyte NOT DETECTED at or above the reporting limit
RPD	Relative Percent Difference
**	Samples not received at proper temperature of 6°C or below.
***	Insufficient time to reach temperature.
-	Chloride by SM4500Cl-B does not require samples be received at or below 6°C
	Samples reported on an as received basis (wet) unless otherwise noted on report

Cardinal Laboratories

*=Accredited Analyte

PLEASE NOTE: Liability and Damages. Cardinal's liability and client's exclusive remedy for any claim arising, whether based in contract or tort, shall be limited to the amount paid by client for analyses. All claims, including those for negligence and any other cause whatscever shall be deemed waived unless made in writing and received by Cardinal within thirty (30) days after completion of the applicable service. In no event shall Cardinal be liable for incidental or consequential damages, including whose shall be deemed waived unless made in writing and received by Cardinal within thirty (30) days after completion of the applicable service. In no event shall Cardinal be liable for incidental or consequential damages, including whose share there applied by the services arise of the services hereunder by Cardinal, regardless of whether such claim is based upon any of the above stated reasons or otherwise. Results relate only to the samples identified above. This report shall not be reproduced except in full with written approval of Cardinal Laboratories.

Celeg D. Keine

Celey D. Keene, Lab Director/Quality Manager

Laboratories

CHAIN-OF-CUSTODY AND ANALYSIS REQUEST

101 East Marland, Hobbs, NM 88240 (575) 393-2326 FAX (575) 393-2476

Company Name: D						
tima	Enwonmentel		BILL IO		ANALYSIS REQUESI	1
Project Manager: 7 Own By num	ynun	7	P.O. #: 207544	0		
Address: 1601 N.	Juiner Ste	800	Company: Devon			
V	State: N/A	0,028	S	ews		
Phone #: 580-748-1613	т		Address:			
	Project Owner:	Devon	City:			
Project Name: Jowes	Fed 53		State: Zip:			
Project Location: Eddy		G	Phone #:			
Sampler Name: Rober	+ Can	П	Fax #:	-		
FOR LAB USE ONLY		MATRIX	ESERV.	SAMPLING		
		ERS ATER				
Lab I.D. Sam	Sample I.D.	# CONTAINE GROUNDW/ WASTEWAT SOIL OIL SLUDGE OTHER :	ACID/BASE: ICE / COOL OTHER :	TP) BTE		
- es 1	NW -1' C	7	K 3/5/24	10:05 K K		
2	CB-11		-	13:10 1		
2 53	- SW -1			10:15		
4 53.	Ew-1			10:20		
5 53-	1-MN-1' 1	~	4	1 7 50:01		
PLEASE NOTE: Ltability and Damages. Cardinal's ltability and client's exclusive remedy for any claim arising whether based in contract or bort, shall be limited to the amount paid by the client for the analyzes. All claims including those for negligence and any other cause whatboever shall be deemed waived unless made in writing and received by Cardinal within 30 days after completion of the applicable service. In no event shall Cardinal be liable for incidental or consequential damages, including without limitation, business interruptions, loss of use, or loss of profits incurred by client, its subaidiaries,	ility and client's exclusive remedy for any cla any other cause whatsoever shall be deem al or consequental damages, including with	im arising whether based in contract or to ed waived unless made in writing and rec put limitation, business interruptions, loss	ort, shall be limited to the arriount pai elved by Cardinal within 30 days after of use, or loss of profits incurred by c	d by the client for the ir completion of the applicable lient, its subsidiaries,	-	[
Relinguished By:	Date: 3/8	Ar Received By:	ara Maka	Verbal Result: Verbal Result:	Add'I Phone #: ovide Email address:	
Relinquished By:	Date: R	Received By:	and the	REMARKS:		1000
Delivered By: (Circle One) Sampler - UPS - Bus - Other:	Observed Temp. °C	4.4 Sample Condition	(Initials)	Turnaround Time: Standard Rush Correction Factor None	Bacteria (only) Sample Condition Cool Intact Observed Temp. °C	
	+ Cardinal cann	ot accept verbal change	oe Please email char	Cardinal cannot accept verbal changes. Please email changes to celev keene@cardinallabsnm.com		

Received by OCD: 10/9/2024 8:11:05 PM

Page 99 of 162



5796 U.S. Hwy 64 Farmington, NM 87401

Phone: (505) 632-1881 Envirotech-inc.com





envirotech

Practical Solutions for a Better Tomorrow

Analytical Report

Pima Environmental Services-Carlsbad

Project Name:

Jones Fed Battery #3

Work Order: E301109

Job Number: 01058-0007

Received: 1/20/2023

Revision: 1

Report Reviewed By:

Walter Hinchman Laboratory Director 1/24/23

Envirotech Inc. certifies the test results meet all requirements of TNI unless noted otherwise. Statement of Data Authenticity: Envirotech Inc, attests the data reported has not been altered in any way. Partial or incomplete reproduction of this report is prohibited, unless approved by Envirotech Inc. Envirotech Inc, holds the Utah TNI certification NM00979 for data reported. Envirotech Inc, holds the Texas TNI certification T104704557 for data reported. Envirotech Inc, holds the NM SDWA certification for data reported. (Lab #NM00979) Date Reported: 1/24/23

Tom Bynum PO Box 247 Plains, TX 79355-0247

Project Name: Jones Fed Battery #3 Workorder: E301109 Date Received: 1/20/2023 7:00:00AM

Tom Bynum,



Thank you for choosing Envirotech, Inc. as your analytical testing laboratory for the sample(s) received on, 1/20/2023 7:00:00AM, under the Project Name: Jones Fed Battery #3.

The analytical test results summarized in this report with the Project Name: Jones Fed Battery #3 apply to the individual samples collected, identified and submitted bearing the project name on the enclosed chain-of-custody. Subcontracted sample analyses not conducted by Envirotech, Inc., are attached in full as issued by the subcontract laboratory.

Please review the Chain-of-Custody (COC) and Sample Receipt Checklist (SRC) for any issues reguarding sample receipt temperature, containers, preservation etc. To best understand your test results, review the entire report summarizing your sample data and the associated quality control batch data.

All reported data in this analytical report were analyzed according to the referenced method(s) and are in compliance with the latest NELAC/TNI standards, unless otherwise noted. Samples or analytical quality control parameters not meeting specific QC criteria are qualified with a data flag. Data flag definitions are located in the Notes and Definitions section of this analytical report.

If you have any questions concerning this report, please feel free to contact Envirotech, Inc.

Respectfully,

Walter Hinchman Laboratory Director Office: 505-632-1881 Cell: 775-287-1762 whinchman@envirotech-inc.com

Field Offices:

Southern New Mexico Area Lynn Jarboe Technical Representative/Client Services

Office: 505-421-LABS(5227) Cell: 505-320-4759 ljarboe@envirotech-inc.com Raina Schwanz Laboratory Administrator Office: 505-632-1881 rainaschwanz@envirotech-inc.com Alexa Michaels Sample Custody Officer Office: 505-632-1881 labadmin@envirotech-inc.com

West Texas Midland/Odessa Area Rayny Hagan Technical Representative Office: 505-421-LABS(5227)

Envirotech Web Address: www.envirotech-inc.com

•

Table of Contents

Title Page	1
Cover Page	2
Table of Contents	3
Sample Summary	4
Sample Data	5
S-2 4'	5
S-3 4'	6
QC Summary Data	7
QC - Volatile Organic Compounds by EPA 8260B	7
QC - Nonhalogenated Organics by EPA 8015D - GRO	8
QC - Nonhalogenated Organics by EPA 8015D - DRO/ORO	9
QC - Anions by EPA 300.0/9056A	10
Definitions and Notes	11
Chain of Custody etc.	12

S-2 4'

S-3 4'

		Sample Sum					
Pima Environmental Services-Carlsbad		Project Name:	Jones Fed Battery #3			Reported:	
PO Box 247		Project Number:	01058-0007			Reporteu.	
Plains TX, 79355-0247		Project Manager:	Tom Bynum			01/24/23 12:03	
Client Sample ID	Lab Sample ID	Matrix	Sampled	Received	Container		

Soil

Soil

E301109-01A

E301109-02A

01/17/23

01/17/23

01/20/23

01/20/23

Released to	Imaging:	10/10/2024 7:50:04 AM
recounsel of	1	



.

Glass Jar, 2 oz.

Glass Jar, 2 oz.

		impic D						
Pima Environmental Services-Carlsbad PO Box 247 Plains TX, 79355-0247	Project Name: Project Numbe Project Manag	er: 0105	Jones Fed Battery #3 01058-0007 Tom Bynum				Reported: 1/24/2023 12:03:47PM	
Plains 1A, 79353-0247	Project Manag	er: Iom	Bynum				1/24/2023 12:03:4/PM	
		S-2 4'						
		E301109-01						
		Reporting						
Analyte	Result	Limit	Dilu	tion	Prepared	Analyzed	Notes	
Volatile Organic Compounds by EPA 8260B	mg/kg	mg/kg	1	Analyst: IY			Batch: 2303071	
Benzene	ND	0.0250	1		01/20/23	01/20/23		
Ethylbenzene	ND	0.0250	1		01/20/23	01/20/23		
Toluene	ND	0.0250	1		01/20/23	01/20/23		
o-Xylene	ND	0.0250	1		01/20/23	01/20/23		
p,m-Xylene	ND	0.0500	1		01/20/23	01/20/23		
Total Xylenes	ND	0.0250	1		01/20/23	01/20/23		
Surrogate: Bromofluorobenzene		104 %	70-130		01/20/23	01/20/23		
Surrogate: 1,2-Dichloroethane-d4		115 %	70-130		01/20/23	01/20/23		
Surrogate: Toluene-d8		91.3 %	70-130		01/20/23	01/20/23		
Nonhalogenated Organics by EPA 8015D - GRO	mg/kg	mg/kg	1	Analyst: IY			Batch: 2303071	
Gasoline Range Organics (C6-C10)	ND	20.0	1		01/20/23	01/20/23		
Surrogate: Bromofluorobenzene		104 %	70-130		01/20/23	01/20/23		
Surrogate: 1,2-Dichloroethane-d4		115 %	70-130		01/20/23	01/20/23		
Surrogate: Toluene-d8		91.3 %	70-130		01/20/23	01/20/23		
Nonhalogenated Organics by EPA 8015D - DRO/ORO	mg/kg	mg/kg	1	Analyst: KM			Batch: 2303063	
Diesel Range Organics (C10-C28)	ND	25.0	1		01/20/23	01/21/23		
Oil Range Organics (C28-C36)	ND	50.0	1		01/20/23	01/21/23		
Surrogate: n-Nonane		107 %	50-200		01/20/23	01/21/23		
Anions by EPA 300.0/9056A	mg/kg	mg/kg	1	Analyst: BA	1		Batch: 2303077	
Chloride	ND	40.0	2	!	01/20/23	01/20/23		

Sample Data



Sample Data

	5	ample D	ata				
Pima Environmental Services-Carlsbad	Project Name	: Jone	s Fed Batte	ry #3			
PO Box 247	Project Number: 01058-0007						Reported:
Plains TX, 79355-0247	Project Manag	ger: Tom	Bynum				1/24/2023 12:03:47PM
		S-3 4'					
		E301109-02					
		Reporting					
Analyte	Result	Limit	Dilu	tion Prepa	ared Ana	alyzed	Notes
Volatile Organic Compounds by EPA 8260B	mg/kg	mg/kg	1	Analyst: IY			Batch: 2303071
Benzene	ND	0.0250	1	01/20	0/23 01/2	20/23	
Ethylbenzene	ND	0.0250	1	01/20	0/23 01/2	20/23	
Toluene	ND	0.0250	1	01/20	0/23 01/2	20/23	
p-Xylene	ND	0.0250	1	01/20	0/23 01/2	20/23	
o,m-Xylene	ND	0.0500	1	01/20	0/23 01/2	20/23	
Total Xylenes	ND	0.0250	1	01/20	0/23 01/2	20/23	
Surrogate: Bromofluorobenzene		102 %	70-130	01/20	0/23 01/2	20/23	
Surrogate: 1,2-Dichloroethane-d4		112 %	70-130	01/20	0/23 01/2	20/23	
Surrogate: Toluene-d8		90.0 %	70-130	01/20	0/23 01/2	20/23	
Nonhalogenated Organics by EPA 8015D - GRO	mg/kg	mg/kg	tg Analyst: IY				Batch: 2303071
Gasoline Range Organics (C6-C10)	ND	20.0	1	01/20	0/23 01/2	20/23	
Surrogate: Bromofluorobenzene		102 %	70-130	01/20	0/23 01/2	20/23	
Surrogate: 1,2-Dichloroethane-d4		112 %	70-130	01/20	0/23 01/2	20/23	
Surrogate: Toluene-d8		90.0 %	70-130	01/20	0/23 01/2	20/23	
Nonhalogenated Organics by EPA 8015D - DRO/ORO	mg/kg	mg/kg	1	Analyst: KM			Batch: 2303063
Diesel Range Organics (C10-C28)	ND	25.0	1	01/20	0/23 01/2	21/23	
Dil Range Organics (C28-C36)	ND	50.0	1	01/20	0/23 01/2	21/23	
Surrogate: n-Nonane		107 %	50-200	01/20	0/23 01/2	21/23	
Anions by EPA 300.0/9056A	mg/kg	mg/kg	1	Analyst: BA			Batch: 2303077
Chloride	ND	20.0	1	01/20	0/23 01/2	20/23	



QC Summary Data

Pima Environmental Services-Carlsbad		Project Name:	Jo	nes Fed Batte	ry #3				Reported:
PO Box 247		Project Number:	01	058-0007					-
Plains TX, 79355-0247		Project Manager:	To	om Bynum				1	/24/2023 12:03:47PM
		Volatile Organic		Analyst: IY					
Analyte		Reporting	Spike	Source		Rec		RPD	
5	Result	Limit	Level	Result	Rec	Limits	RPD	Limit	
	mg/kg	mg/kg	mg/kg	mg/kg	%	%	%	%	Notes
Blank (2303071-BLK1)							Prepared: 0	1/20/23 An	alyzed: 01/20/23
Benzene	ND	0.0250							
Ethylbenzene	ND	0.0250							
Toluene	ND	0.0250							
p-Xylene	ND	0.0250							
o,m-Xylene	ND	0.0500							
Fotal Xylenes	ND	0.0250							
Surrogate: Bromofluorobenzene	0.520		0.500		104	70-130			
· ·			0.500						
Surrogate: 1,2-Dichloroethane-d4	0.571				114	70-130			
Surrogate: Toluene-d8	0.459		0.500		91.7	70-130			
LCS (2303071-BS1)							Prepared: 0	1/20/23 An	alyzed: 01/20/23
Benzene	3.14	0.0250	2.50		126	70-130			
Ethylbenzene	2.86	0.0250	2.50		115	70-130			
Toluene	2.89	0.0250	2.50		115	70-130			
p-Xylene	2.97	0.0250	2.50		119	70-130			
o,m-Xylene	5.91	0.0500	5.00		118	70-130			
Total Xylenes	8.88	0.0250	7.50		118	70-130			
Surrogate: Bromofluorobenzene	0.522		0.500		104	70-130			
Surrogate: 1,2-Dichloroethane-d4	0.591		0.500		118	70-130			
Surrogate: Toluene-d8	0.460		0.500		91.9	70-130			
Matrix Spike (2303071-MS1)				Source:	E301109-0	1	Prepared: 0	1/20/23 An	alyzed: 01/20/23
Benzene	2.78	0.0250	2.50	ND	111	48-131			-
Ethylbenzene	2.56	0.0250	2.50	ND	102	45-135			
Toluene	2.56	0.0250	2.50	ND	102	48-130			
p-Xylene	2.64	0.0250	2.50	ND	105	43-135			
o,m-Xylene	5.27	0.0500	5.00	ND	105	43-135			
Fotal Xylenes	7.91	0.0250	7.50	ND	105	43-135			
-		0.0230	0.500		103	70-130			
Surrogate: Bromofluorobenzene	0.520								
					115	70-130			
Surrogate: 1,2-Dichloroethane-d4 Surrogate: Toluene-d8	0.576 0.462		0.500 0.500						
Surrogate: Toluene-d8	0.576 0.462		0.300 0.500		92.4	70-130	_		
Surrogate: Toluene-d8 Matrix Spike Dup (2303071-MSD1)	0.462	00000	0.500		92.4 E301109-0	70-130 1			alyzed: 01/20/23
Surrogate: Toluene-d8 Matrix Spike Dup (2303071-MSD1) Benzene	0.462	0.0250	0.500	ND	92.4 E301109-0 109	70-130 1 48-131	1.61	23	alyzed: 01/20/23
Surrogate: Toluene-d8 Matrix Spike Dup (2303071-MSD1) Benzene Ethylbenzene	0.462 2.74 2.52	0.0250	0.500 2.50 2.50	ND ND	92.4 E301109-0 109 101	70-130 1 48-131 45-135	1.61 1.69	23 27	alyzed: 01/20/23
Surrogate: Toluene-d8 Matrix Spike Dup (2303071-MSD1) Benzene Ethylbenzene Foluene	0.462 2.74 2.52 2.52	0.0250 0.0250	0.500 2.50 2.50 2.50	ND ND ND	92.4 E301109-0 109 101 101	70-130 1 48-131 45-135 48-130	1.61 1.69 1.65	23 27 24	alyzed: 01/20/23
Surrogate: Toluene-d8 Matrix Spike Dup (2303071-MSD1) Benzene Ethylbenzene Toluene 5-Xylene	0.462 2.74 2.52 2.52 2.63	0.0250 0.0250 0.0250	0.500 2.50 2.50 2.50 2.50	ND ND ND ND	92.4 E301109-0 109 101 101 105	70-130 1 48-131 45-135 48-130 43-135	1.61 1.69 1.65 0.550	23 27 24 27	alyzed: 01/20/23
Surrogate: Toluene-d8 Matrix Spike Dup (2303071-MSD1) Benzene Ethylbenzene Toluene p-Xylene p.m-Xylene	0.462 2.74 2.52 2.52 2.63 5.21	0.0250 0.0250 0.0250 0.0500	0.500 2.50 2.50 2.50 2.50 5.00	ND ND ND ND	92.4 E301109-0 109 101 101 105 104	70-130 1 48-131 45-135 48-130 43-135 43-135	1.61 1.69 1.65 0.550 1.11	23 27 24 27 27	alyzed: 01/20/23
Surrogate: Toluene-d8 Matrix Spike Dup (2303071-MSD1) Benzene Ethylbenzene Toluene 5-Xylene	0.462 2.74 2.52 2.52 2.63	0.0250 0.0250 0.0250	0.500 2.50 2.50 2.50 2.50	ND ND ND ND	92.4 E301109-0 109 101 101 105	70-130 1 48-131 45-135 48-130 43-135	1.61 1.69 1.65 0.550	23 27 24 27	alyzed: 01/20/23
Surrogate: Toluene-d8 Matrix Spike Dup (2303071-MSD1) Benzene Ethylbenzene Toluene p-Xylene p.m-Xylene	0.462 2.74 2.52 2.52 2.63 5.21	0.0250 0.0250 0.0250 0.0500	0.500 2.50 2.50 2.50 2.50 5.00	ND ND ND ND	92.4 E301109-0 109 101 101 105 104	70-130 1 48-131 45-135 48-130 43-135 43-135	1.61 1.69 1.65 0.550 1.11	23 27 24 27 27	alyzed: 01/20/23
Surrogate: Toluene-d8 Matrix Spike Dup (2303071-MSD1) Benzene Ethylbenzene Toluene p-Xylene p,m-Xylene Total Xylenes	0.462 2.74 2.52 2.52 2.63 5.21 7.84	0.0250 0.0250 0.0250 0.0500	0.500 2.50 2.50 2.50 2.50 5.00 7.50	ND ND ND ND	92.4 E301109-0 109 101 101 105 104 104	70-130 1 48-131 45-135 48-130 43-135 43-135 43-135	1.61 1.69 1.65 0.550 1.11	23 27 24 27 27	alyzed: 01/20/23



QC Summary Data

		$\mathbf{x} \in \mathbf{v}$		ing Date						
Pima Environmental Services-Carlsbad PO Box 247 Plains TX, 79355-0247		Project Name: Project Number: Project Manager:	0	ones Fed Batte 1058-0007 om Bynum	ry #3				Reported: 1/24/2023 12:03:47PM	
	Nonhalogenated Organics by EPA 8015D - GRO							Analyst: IY		
Analyte	Result	Reporting Limit	Spike Level	Source Result	Rec	Rec Limits	RPD	RPD Limi		
	mg/kg	mg/kg	mg/kg	mg/kg	%	%	%	%	Notes	
Blank (2303071-BLK1)							Prepared: 0	1/20/23	Analyzed: 01/20/23	
Gasoline Range Organics (C6-C10)	ND	20.0								
Surrogate: Bromofluorobenzene	0.520		0.500		104	70-130				
Surrogate: 1,2-Dichloroethane-d4	0.571		0.500		114	70-130				
Surrogate: Toluene-d8	0.459		0.500		91.7	70-130				
LCS (2303071-BS2)							Prepared: 0	1/20/23	Analyzed: 01/20/23	
Gasoline Range Organics (C6-C10)	47.7	20.0	50.0		95.5	70-130				
Surrogate: Bromofluorobenzene	0.510		0.500		102	70-130				
Surrogate: 1,2-Dichloroethane-d4	0.575		0.500		115	70-130				
Surrogate: Toluene-d8	0.465		0.500		93.0	70-130				
Matrix Spike (2303071-MS2)				Source:	E301109-0	1	Prepared: 0	1/20/23	Analyzed: 01/20/23	
Gasoline Range Organics (C6-C10)	46.7	20.0	50.0	ND	93.5	70-130				
Surrogate: Bromofluorobenzene	0.512		0.500		102	70-130				
Surrogate: 1,2-Dichloroethane-d4	0.576		0.500		115	70-130				
Surrogate: Toluene-d8	0.464		0.500		92.7	70-130				
Matrix Spike Dup (2303071-MSD2)				Source:	E301109-0	1	Prepared: 0	1/20/23	Analyzed: 01/20/23	
Gasoline Range Organics (C6-C10)	48.3	20.0	50.0	ND	96.6	70-130	3.35	20		
Surrogate: Bromofluorobenzene	0.506		0.500		101	70-130				
Surrogate: 1,2-Dichloroethane-d4	0.558		0.500		112	70-130				
Surrogate: Toluene-d8	0.465		0.500		93.0	70-130				



QC Summary Data

		QU N	MIIII	ary Date					
Pima Environmental Services-Carlsbad PO Box 247 Plains TX, 79355-0247		Project Name: Project Number: Project Manager:		Jones Fed Batte 01058-0007 Tom Bynum	ry #3				Reported: 1/24/2023 12:03:47PM
Flams 1A, 79555-0247		Floject Manager.							1/24/2023 12:03:471 10
	Nonh	alogenated Org	anics b	y EPA 8015I) - DRO	/ORO			Analyst: KM
Analyte	Result	Reporting Limit	Spike Level	Source Result	Rec	Rec Limits	RPD	RPD Limit	
	mg/kg	mg/kg	mg/kg	mg/kg	%	%	%	%	Notes
Blank (2303063-BLK1)							Prepared: 0	1/20/23 A	Analyzed: 01/21/23
Diesel Range Organics (C10-C28)	ND	25.0							
Oil Range Organics (C28-C36)	ND	50.0							
Surrogate: n-Nonane	52.8		50.0		106	50-200			
LCS (2303063-BS1)							Prepared: 0	1/20/23 A	Analyzed: 01/21/23
Diesel Range Organics (C10-C28)	273	25.0	250		109	38-132			
Surrogate: n-Nonane	51.6		50.0		103	50-200			
Matrix Spike (2303063-MS1)				Source:	E301110-	18	Prepared: 0	1/20/23 A	Analyzed: 01/21/23
Diesel Range Organics (C10-C28)	274	25.0	250	ND	110	38-132			
Surrogate: n-Nonane	49.6		50.0		99.3	50-200			
Matrix Spike Dup (2303063-MSD1)				Source:	E301110-	18	Prepared: 0	1/20/23 A	Analyzed: 01/21/23
Diesel Range Organics (C10-C28)	274	25.0	250	ND	110	38-132	0.0582	20	
Surrogate: n-Nonane	50.7		50.0		101	50-200			



QC Summary Data

	$\mathbf{x} \in \mathbf{x}$		ary Dav					
1	5	(01058-0007	ery #3				Reported: 1/24/2023 12:03:47PM
	Anions	by EPA	300.0/90564	4				Analyst: BA
Result	Reporting Limit	Spike Level	Source Result	Rec	Rec Limits	RPD	RPD Limit	
mg/kg	mg/kg	mg/kg	mg/kg	%	%	%	%	Notes
						Prepared: 0	1/20/23 A	Analyzed: 01/20/23
ND	20.0							
						Prepared: 0	1/20/23 A	Analyzed: 01/20/23
259	20.0	250		104	90-110			
			Source:	E301109-()1	Prepared: 0	1/20/23 A	Analyzed: 01/20/23
257	40.0	250	ND	103	80-120			
			Source:	E301109-0)1	Prepared: 0	1/20/23 A	Analyzed: 01/20/23
259	40.0	250	ND	104	80-120	0.755	20	
	Result mg/kg ND 259 257	I Project Name: Project Number: Project Manager Anions Result mg/kg Reporting Limit mg/kg ND 20.0 259 20.0 257 40.0	Image: Project Name: Project Number: Project Number: Project Manager: Transby EPA Anions by EPA Result mg/kg Reporting Limit mg/kg ND 20.0 259 20.0 257 40.0	Image: Project Name: Jones Fed Batter Project Number: 01058-0007 Project Manager: Tom Bynum Anions by EPA 300.0/90564 Result Spike Result Spike mg/kg mg/kg ND 20.0 259 20.0 257 40.0 257 40.0	Project Number: 01058-0007 Project Number: 01058-0007 Project Manager: Tom Bynum Anions by EPA 300.0/9056A Result Reporting Spike Source Mg/kg mg/kg mg/kg % ND 20.0 250 104 259 20.0 250 104 257 40.0 250 ND 103 Source: E301109-0 257 40.0 250 ND 103	Image: Project Name: Dones Fed Battery #3 Project Number: 01058-0007 Project Manager: Tom Bynum Anions by EPA 300.0/9056A Result Colspan="2">Reporting Spike Source Result Result Result Result Result mg/kg mg/kg mg/kg mg/kg % % ND 20.0 259 20.0 250 104 90-110 Source: E301109-01 257 40.0 250 ND 103 80-120	Image: Project Name: Dones Fed Battery #3 Project Number: 01058-0007 Project Manager: Tom Bynum Anions by EPA 300.0/9056A Result mg/kg Spike Level Result Result mg/kg Rec Limits RPD %% ND 20.0 Prepared: 0 ND 20.0 104 90-110 Source: E301109-01 Prepared: 0 Source: E301109-01 Prepared: 0 Source: E301109-01 Prepared: 0 Prepared: 0 ND 250 ND 103 80-120	Image: Project Name: Dones Fed Battery #3 Project Number: 01058-0007 Project Manager: Tom Bynum Anions by EPA 300.0/9056A Result mg/kg Reporting Level Result Result Result Resc Rec Limits RPD Limit RPD Limit Rg/kg RPD Limit Ng/kg ND 20.0 20.0 250 104 90-110 Source: E301109-01 Prepared: 01/20/23 / 257 Prepared: 01/20/23 / 250 Prepared: 01/20/23 / 250

QC Summary Report Comment:

Calculations are based off of the raw (non-rounded) data. However, for reporting purposes all QC data is rounded to three significant figures. Therefore, hand calculated values may differ slightly.



Pima Environmental Services-Carlsbad	Project Name:	Jones Fed Battery #3	
PO Box 247	Project Number:	01058-0007	Reported:
Plains TX, 79355-0247	Project Manager:	Tom Bynum	01/24/23 12:03

ND	Analyte NOT DETECTED at or above the reporting limit
	· · · · · · · · · · · · · · · · · · ·

NR Not Reported

RPD Relative Percent Difference

DNI Did Not Ignite

Note (1): Methods marked with ** are non-accredited methods.

Note (2): Soil data is reported on an "as received" weight basis, unless reported otherwise.



	1
Page	of
rage	01

oject Information		of Custody	1										Page of
ent: Pima Environmental Services pject: Jones Fed Battery #3 pject Manager: Tom Bynum dress: 5614 N. Lovington Hwy. State Zin Ulabba NM 28240	Bill To Attention: Devon Energy Address: City, State, Zip Phone:		Lab E	wo# 30//			Olas	y umber 8-000 is and Mo	170	1D		AT Standard	EPA Program CWA SDW
y, State, Zip Hobbs, NM, 88240 pne: 580-748-1613 ail: tom@pimaoil.com port due by:	Email: Pima Project # /-53		RO by 8015	GRO/DRO by 8015	BTEX by 8021	8260	6010	Chloride 300.0		MM	ТX	NM CO	State
Time Date Matrix No. of Containers Sample ID		Lab Number	DRO/ORO by	GRO/D	BTEX b	VOC by 8260	Metals 6010	Chlorid		BGDOC	BGDOC		Remarks
100 1/17/23 S 1 5-2 H					_					X			
1:05 L L L 5-3 4	/	2			_	_	_			1			and an
		the second	-	-									
		-			_			-					
			-		-	_		-			-		
ditional Instructions:	a di												
ditional Instructions: B, 71 To Devor Id sampler), attest to the validity and authenticity of this sample. I are or time of collection is considered fraud and may be grounds for lega	aware that tampering with or intentionally mislabel action. <u>Sampled by: Aud Picn</u>	HH3 ling the sample a Bend	location WiC	lez			Profession - 199					eceived on ice the day 6 °C on subsequent d	they are sampled or recei ays.
Advished by: (Signature) Date Time 2:00 MUL/V/PIS Date Time 2:00 Advished by: (Signature) Date Time	Received by: (Signature)	Date 1-190 Date	13	Time 14 Time			Rece	ived on i	ce:		ab Use Or D/ N	nly	
Miller Currents 1-1923 17 nglighed by: (Signatuke) Date Time Kulerce hi 1-19-73 23	Received by: (Signature)	Date 1/20/2	N	17: Time 7:		2	T1	Temp °C	4	<u>T2</u>		<u>T3</u>	
ple Matric 5 - Soil Sd - Solid, Sg - Sludge, A - Aqueous, O - Other e: Samples are discarded 30 days after results are reported ur	less other arrangements are made. Hazardous		Type be ret	gr-gl	ass, p	o - pc	oly/pla dispos	stic, ag - ed of at th	ambei				alysis of the above
ples is applicable only to those samples received by the labor	atory with this COC. The liability of the laborator	y is limited to	o the a	mount	paid	tor or	the re				vi	roi	ec

Envirotech Analytical Laboratory

Sample Receipt Checklist (SRC)

Client:	Pima Environmental Services-Carlsbad Da	ate Received:	01/20/23	07:00	Work Order ID:	E301109
Phone:	(575) 631-6977 Da	ate Logged In:	01/19/23	16:01	Logged In By:	Caitlin Christian
Email:		le Date:	01/26/23	17:00 (4 day TAT)		
Chain o	of Custody (COC)					
1. Does	the sample ID match the COC?		Yes			
2. Does	the number of samples per sampling site location match	the COC	Yes			
3. Were	samples dropped off by client or carrier?		Yes	Carrier: Courier		
4. Was th	he COC complete, i.e., signatures, dates/times, requested	l analyses?	Yes			
5. Were	all samples received within holding time? Note: Analysis, such as pH which should be conducted in the i.e, 15 minute hold time, are not included in this disucssion.	e field,	Yes		<u>Commen</u>	ts/Resolution
Sample	Turn Around Time (TAT)					
	he COC indicate standard TAT, or Expedited TAT?		Yes			
Sample	· •					
	a sample cooler received?		Yes			
	, was cooler received in good condition?		Yes			
9. Was th	he sample(s) received intact, i.e., not broken?		Yes			
	e custody/security seals present?		No			
	es, were custody/security seals intact?		NA			
-	the sample received on ice? If yes, the recorded temp is 4°C, i.e.		Yes			
	Note: Thermal preservation is not required, if samples are re- minutes of sampling	ceived w/i 15				
13. If no	visible ice, record the temperature. Actual sample ter	nperature: <u>4°</u>	<u>C</u>			
Sample	<u>Container</u>					
14. Are	aqueous VOC samples present?		No			
15. Are	VOC samples collected in VOA Vials?		NA			
16. Is th	e head space less than 6-8 mm (pea sized or less)?		NA			
17. Was	a trip blank (TB) included for VOC analyses?		NA			
18. Are :	non-VOC samples collected in the correct containers?		Yes			
19. Is the	e appropriate volume/weight or number of sample containers	collected?	Yes			
Field La	abel					
20. Were	e field sample labels filled out with the minimum inform	ation:				
	Sample ID?		Yes			
	Date/Time Collected?		Yes			
	Collectors name?		No			
	<u>Preservation</u>	muod?	No			
	s the COC or field labels indicate the samples were prese sample(s) correctly preserved?	A VCU !	No NA			
	b filteration required and/or requested for dissolved meta	ls?	NA			
			110			
	nase Sample Matrix		• •			
	s the sample have more than one phase, i.e., multiphase?		No			
	es, does the COC specify which phase(s) is to be analyzed	ur	NA			
	tract Laboratory					
	samples required to get sent to a subcontract laboratory? a subcontract laboratory specified by the client and if so		No NA	Subcontract Lab: na		

Signature of client authorizing changes to the COC or sample disposition.



envirotech Inc.

•



5796 U.S. Hwy 64 Farmington, NM 87401

Phone: (505) 632-1881 Envirotech-inc.com





envirotech

Practical Solutions for a Better Tomorrow

Analytical Report

Pima Environmental Services-Carlsbad

Project Name:

Jones Fed B #3

Work Order: E302007

Job Number: 01058-0007

Received: 2/2/2023

Revision: 1

Report Reviewed By:

Walter Hinchman Laboratory Director 2/6/23

Envirotech Inc. certifies the test results meet all requirements of TNI unless noted otherwise. Statement of Data Authenticity: Envirotech Inc, attests the data reported has not been altered in any way. Partial or incomplete reproduction of this report is prohibited, unless approved by Envirotech Inc. Envirotech Inc, holds the Utah TNI certification NM00979 for data reported. Envirotech Inc, holds the Texas TNI certification T104704557 for data reported. Envirotech Inc, holds the NM SDWA certification for data reported. (Lab #NM00979) Date Reported: 2/6/23

Tom Bynum PO Box 247 Plains, TX 79355-0247

Project Name: Jones Fed B #3 Workorder: E302007 Date Received: 2/2/2023 8:15:00AM

Tom Bynum,



Page 114 of 162

Thank you for choosing Envirotech, Inc. as your analytical testing laboratory for the sample(s) received on, 2/2/2023 8:15:00AM, under the Project Name: Jones Fed B #3.

The analytical test results summarized in this report with the Project Name: Jones Fed B #3 apply to the individual samples collected, identified and submitted bearing the project name on the enclosed chain-of-custody. Subcontracted sample analyses not conducted by Envirotech, Inc., are attached in full as issued by the subcontract laboratory.

Please review the Chain-of-Custody (COC) and Sample Receipt Checklist (SRC) for any issues reguarding sample receipt temperature, containers, preservation etc. To best understand your test results, review the entire report summarizing your sample data and the associated quality control batch data.

All reported data in this analytical report were analyzed according to the referenced method(s) and are in compliance with the latest NELAC/TNI standards, unless otherwise noted. Samples or analytical quality control parameters not meeting specific QC criteria are qualified with a data flag. Data flag definitions are located in the Notes and Definitions section of this analytical report.

If you have any questions concerning this report, please feel free to contact Envirotech, Inc.

Respectfully,

Walter Hinchman Laboratory Director Office: 505-632-1881 Cell: 775-287-1762 whinchman@envirotech-inc.com

Field Offices:

Southern New Mexico Area Lynn Jarboe Technical Representative/Client Services

Office: 505-421-LABS(5227) Cell: 505-320-4759 ljarboe@envirotech-inc.com Raina Schwanz Laboratory Administrator Office: 505-632-1881 rainaschwanz@envirotech-inc.com Alexa Michaels Sample Custody Officer Office: 505-632-1881 labadmin@envirotech-inc.com

West Texas Midland/Odessa Area Rayny Hagan Technical Representative Office: 505-421-LABS(5227)

Envirotech Web Address: www.envirotech-inc.com

•

Table of Contents

Title Page	1
Cover Page	2
Table of Contents	3
Sample Summary	4
Sample Data	5
SW-1	5
SW-2	6
SW-3	7
SW-4	8
QC Summary Data	9
QC - Volatile Organics by EPA 8021B	9
QC - Nonhalogenated Organics by EPA 8015D - GRO	10
QC - Nonhalogenated Organics by EPA 8015D - DRO/ORO	11
QC - Anions by EPA 300.0/9056A	12
Definitions and Notes	13
Chain of Custody etc.	14

Sample Summary

Page 116 of 162

		Sample Sum	illal y		
Pima Environmental Services-Carlsbad		Project Name:	Jones Fed B #3		Reported:
PO Box 247		Project Number:	01058-0007		Keporteu.
Plains TX, 79355-0247		Project Manager:	Tom Bynum		02/06/23 14:57
Client Semule ID	Lah Samula ID	Matrix	Compled	Received	Container
Client Sample ID	Lab Sample ID	Matrix	Sampled	Received	Container
SW-1	E302007-01A	Soil	01/30/23	02/02/23	Glass Jar, 2 oz.
SW-2	E302007-02A	Soil	01/30/23	02/02/23	Glass Jar, 2 oz.
SW-3	E302007-03A	Soil	01/30/23	02/02/23	Glass Jar, 2 oz.
SW-4	E302007-04A	Soil	01/30/23	02/02/23	Glass Jar, 2 oz.



			ata			
Pima Environmental Services-Carlsbad	Project Name:	Jone	es Fed B #3			
PO Box 247	Project Numbe	er: 010	58-0007			Reported:
Plains TX, 79355-0247	Project Manag	ger: Tom	n Bynum			2/6/2023 2:57:54PM
		SW-1				
		E302007-01				
		Reporting				
Analyte	Result	Limit	Dilution	Prepared	Analyzed	Notes
Volatile Organics by EPA 8021B	mg/kg	mg/kg	Analy	st: IY		Batch: 2305048
Benzene	ND	0.0250	1	02/02/23	02/02/23	
Ethylbenzene	ND	0.0250	1	02/02/23	02/02/23	
Toluene	ND	0.0250	1	02/02/23	02/02/23	
p-Xylene	ND	0.0250	1	02/02/23	02/02/23	
o,m-Xylene	ND	0.0500	1	02/02/23	02/02/23	
Total Xylenes	ND	0.0250	1	02/02/23	02/02/23	
Surrogate: 4-Bromochlorobenzene-PID		102 %	70-130	02/02/23	02/02/23	
Nonhalogenated Organics by EPA 8015D - GRO	mg/kg	mg/kg	Analy	st: IY		Batch: 2305048
Gasoline Range Organics (C6-C10)	ND	20.0	1	02/02/23	02/02/23	
Surrogate: 1-Chloro-4-fluorobenzene-FID		89.6 %	70-130	02/02/23	02/02/23	
Nonhalogenated Organics by EPA 8015D - DRO/ORO	mg/kg	mg/kg	Analy	st: KM		Batch: 2305057
Diesel Range Organics (C10-C28)	ND	25.0	1	02/02/23	02/03/23	
Dil Range Organics (C28-C36)	ND	50.0	1	02/02/23	02/03/23	
Surrogate: n-Nonane		102 %	50-200	02/02/23	02/03/23	
Anions by EPA 300.0/9056A	mg/kg	mg/kg	Analy	st: BA		Batch: 2305052
Chloride	ND	20.0	1	02/02/23	02/02/23	



	52	ample D	ลเล				
Pima Environmental Services-Carlsbad	Project Name:	Jone	es Fed B #3				
PO Box 247	Project Numbe	er: 0103	58-0007			Reported:	
Plains TX, 79355-0247	Project Manag	ger: Tom	Bynum			2/6/2023 2:57:54PM	
		SW-2					
		E302007-02					
		Reporting					
Analyte	Result	Limit	Dilution	Prepared	Analyzed	Notes	
Volatile Organics by EPA 8021B	mg/kg	mg/kg	Analy	yst: IY		Batch: 2305048	
Benzene	ND	0.0250	1	02/02/23	02/02/23		
Ethylbenzene	ND	0.0250	1	02/02/23	02/02/23		
Toluene	ND	0.0250	1	02/02/23	02/02/23		
p-Xylene	ND	0.0250	1	02/02/23	02/02/23		
o,m-Xylene	ND	0.0500	1	02/02/23	02/02/23		
Total Xylenes	ND	0.0250	1	02/02/23	02/02/23		
Surrogate: 4-Bromochlorobenzene-PID		102 %	70-130	02/02/23	02/02/23		
Nonhalogenated Organics by EPA 8015D - GRO	mg/kg	mg/kg	Analy	Analyst: IY		Batch: 2305048	
Gasoline Range Organics (C6-C10)	ND	20.0	1	02/02/23	02/02/23		
Surrogate: 1-Chloro-4-fluorobenzene-FID		90.5 %	70-130	02/02/23	02/02/23		
Nonhalogenated Organics by EPA 8015D - DRO/ORO	mg/kg	mg/kg	Analy	vst: KM		Batch: 2305057	
Diesel Range Organics (C10-C28)	ND	25.0	1	02/02/23	02/03/23		
Dil Range Organics (C28-C36)	ND	50.0	1	02/02/23	02/03/23		
Surrogate: n-Nonane		105 %	50-200	02/02/23	02/03/23		
Anions by EPA 300.0/9056A	mg/kg	mg/kg	Analy	yst: BA		Batch: 2305052	
Chloride	ND	20.0	1	02/02/23	02/02/23		

	25	ample D	ลเล			
Pima Environmental Services-Carlsbad	Project Name:	Jone	es Fed B #3			
PO Box 247	Project Numbe	er: 0105	58-0007			Reported:
Plains TX, 79355-0247	Project Manag	ger: Tom	Bynum			2/6/2023 2:57:54PM
		SW-3				
		E302007-03				
		Reporting				
Analyte	Result	Limit	Dilution	Prepared	Analyzed	Notes
Volatile Organics by EPA 8021B	mg/kg	mg/kg	Analy	yst: IY		Batch: 2305048
Benzene	ND	0.0250	1	02/02/23	02/02/23	
Ethylbenzene	ND	0.0250	1	02/02/23	02/02/23	
Toluene	ND	0.0250	1	02/02/23	02/02/23	
p-Xylene	ND	0.0250	1	02/02/23	02/02/23	
o,m-Xylene	ND	0.0500	1	02/02/23	02/02/23	
Fotal Xylenes	ND	0.0250	1	02/02/23	02/02/23	
Surrogate: 4-Bromochlorobenzene-PID		102 %	70-130	02/02/23	02/02/23	
Nonhalogenated Organics by EPA 8015D - GRO	mg/kg	mg/kg	Analy	Analyst: IY		Batch: 2305048
Gasoline Range Organics (C6-C10)	ND	20.0	1	02/02/23	02/02/23	
Surrogate: 1-Chloro-4-fluorobenzene-FID		89.1 %	70-130	02/02/23	02/02/23	
Nonhalogenated Organics by EPA 8015D - DRO/ORO	mg/kg	mg/kg	Analy	yst: KM		Batch: 2305057
Diesel Range Organics (C10-C28)	ND	25.0	1	02/02/23	02/03/23	
Dil Range Organics (C28-C36)	ND	50.0	1	02/02/23	02/03/23	
Surrogate: n-Nonane		103 %	50-200	02/02/23	02/03/23	
Anions by EPA 300.0/9056A	mg/kg	mg/kg	Analy	yst: BA		Batch: 2305052
Chloride	ND	20.0	1	02/02/23	02/02/23	

	25	ample D	ลเล				
Pima Environmental Services-Carlsbad	Project Name:	Jone	es Fed B #3				
PO Box 247	Project Numbe	er: 0105	58-0007			Reported:	
Plains TX, 79355-0247	Project Manage	er: Tom	Bynum			2/6/2023 2:57:54PM	
		SW-4					
]	E302007-04					
		Reporting					
Analyte	Result	Limit	Dilution	n Prepared	Analyzed	Notes	
Volatile Organics by EPA 8021B	mg/kg	mg/kg	Ana	alyst: IY		Batch: 2305048	
Benzene	ND	0.0250	1	02/02/23	02/03/23		
Ethylbenzene	ND	0.0250	1	02/02/23	02/03/23		
Toluene	ND	0.0250	1	02/02/23	02/03/23		
p-Xylene	ND	0.0250	1	02/02/23	02/03/23		
o,m-Xylene	ND	0.0500	1	02/02/23	02/03/23		
Fotal Xylenes	ND	0.0250	1	02/02/23	02/03/23		
Surrogate: 4-Bromochlorobenzene-PID		103 %	70-130	02/02/23	02/03/23		
Nonhalogenated Organics by EPA 8015D - GRO	mg/kg	mg/kg	Ana	Analyst: IY		Batch: 2305048	
Gasoline Range Organics (C6-C10)	ND	20.0	1	02/02/23	02/03/23		
Surrogate: 1-Chloro-4-fluorobenzene-FID		92.4 %	70-130	02/02/23	02/03/23		
Nonhalogenated Organics by EPA 8015D - DRO/ORO	mg/kg	mg/kg	Ana	alyst: KM		Batch: 2305057	
Diesel Range Organics (C10-C28)	ND	25.0	1	02/02/23	02/03/23		
Dil Range Organics (C28-C36)	ND	50.0	1	02/02/23	02/03/23		
Surrogate: n-Nonane		102 %	50-200	02/02/23	02/03/23		
Anions by EPA 300.0/9056A	mg/kg	mg/kg	Ana	alyst: BA		Batch: 2305052	
Chloride	ND	20.0	1	02/02/23	02/02/23		

QC Summary Data

				-					
Pima Environmental Services-Carlsbad		Project Name:		ones Fed B #3					Reported:
PO Box 247		Project Number:	0	1058-0007					
Plains TX, 79355-0247		Project Manager:	Т	om Bynum					2/6/2023 2:57:54PM
		Volatile O	rganics	by EPA 802	1B				Analyst: IY
Analyte		Reporting	Spike	Source		Rec		RPD	
	Result	Limit	Level	Result	Rec	Limits	RPD	Limit	
	mg/kg	mg/kg	mg/kg	mg/kg	%	%	%	%	Notes
Blank (2305048-BLK1)							Prepared: 0	2/02/23 A	Analyzed: 02/02/23
Benzene	ND	0.0250							
Ethylbenzene	ND	0.0250							
Toluene	ND	0.0250							
p-Xylene	ND	0.0250							
o,m-Xylene	ND	0.0500							
Total Xylenes	ND	0.0250							
Surrogate: 4-Bromochlorobenzene-PID	8.18		8.00		102	70-130			
LCS (2305048-BS1)							Prepared: 0	2/02/23 A	Analyzed: 02/02/23
Benzene	4.76	0.0250	5.00		95.2	70-130			
Ethylbenzene	4.84	0.0250	5.00		96.8	70-130			
Toluene	4.94	0.0250	5.00		98.8	70-130			
p-Xylene	4.99	0.0250	5.00		99.9	70-130			
o,m-Xylene	9.82	0.0500	10.0		98.2	70-130			
Total Xylenes	14.8	0.0250	15.0		98.8	70-130			
Surrogate: 4-Bromochlorobenzene-PID	8.22		8.00		103	70-130			
Matrix Spike (2305048-MS1)				Source: I	E 302006 -	02	Prepared: 0	2/02/23 A	Analyzed: 02/02/23
Benzene	4.71	0.0250	5.00	ND	94.2	54-133			
Ethylbenzene	4.80	0.0250	5.00	ND	96.0	61-133			
Toluene	4.90	0.0250	5.00	ND	97.9	61-130			
p-Xylene	4.96	0.0250	5.00	ND	99.1	63-131			
p,m-Xylene	9.73	0.0500	10.0	ND	97.3	63-131			
Total Xylenes	14.7	0.0250	15.0	ND	97.9	63-131			
Surrogate: 4-Bromochlorobenzene-PID	8.37		8.00		105	70-130			
Matrix Spike Dup (2305048-MSD1)				Source: I	E 302006 -	02	Prepared: 0	2/02/23 A	Analyzed: 02/02/23
Benzene	4.82	0.0250	5.00	ND	96.3	54-133	2.19	20	
Ethylbenzene	4.90	0.0250	5.00	ND	97.9	61-133	1.98	20	
Toluene	5.00	0.0250	5.00	ND	100	61-130	2.13	20	
p-Xylene	5.07	0.0250	5.00	ND	101	63-131	2.18	20	
p,m-Xylene	9.94	0.0500	10.0	ND	99.4	63-131	2.13	20	
Total Xylenes	15.0	0.0250	15.0	ND	100	63-131	2.15	20	
Total Acylenes		0.0250	10.0	ND	100	05-151	2.10	20	



QC Summary Data

		$\mathbf{x} \in \mathbf{z}$		ary Data	•				
Pima Environmental Services-Carlsbad PO Box 247		Project Name: Project Number:	(fones Fed B #3 01058-0007					Reported:
Plains TX, 79355-0247		Project Manager:	1	Fom Bynum					2/6/2023 2:57:54PM
	No	nhalogenated O	rganics	s by EPA 801	5D - G	RO			Analyst: IY
Analyte	Result	Reporting Limit	Spike Level	Source Result	Rec	Rec Limits	RPD	RPD Limit	
	mg/kg	mg/kg	mg/kg	mg/kg	%	%	%	%	Notes
Blank (2305048-BLK1)							Prepared: 0	2/02/23 A	nalyzed: 02/02/23
Gasoline Range Organics (C6-C10)	ND	20.0							
Surrogate: 1-Chloro-4-fluorobenzene-FID	7.44		8.00		92.9	70-130			
LCS (2305048-BS2)							Prepared: 0	2/02/23 A	nalyzed: 02/02/23
Gasoline Range Organics (C6-C10)	49.1	20.0	50.0		98.1	70-130			
Surrogate: 1-Chloro-4-fluorobenzene-FID	7.33		8.00		91.7	70-130			
Matrix Spike (2305048-MS2)				Source: I	E 302006 -	02	Prepared: 0	2/02/23 A	nalyzed: 02/02/23
Gasoline Range Organics (C6-C10)	48.9	20.0	50.0	ND	97.8	70-130			
Surrogate: 1-Chloro-4-fluorobenzene-FID	7.44		8.00		92.9	70-130			
Matrix Spike Dup (2305048-MSD2)				Source: I	E 302006 -	02	Prepared: 0	2/02/23 A	nalyzed: 02/02/23
Gasoline Range Organics (C6-C10)	48.5	20.0	50.0	ND	97.0	70-130	0.888	20	
Surrogate: 1-Chloro-4-fluorobenzene-FID	7.26		8.00		90.7	70-130			



QC Summary Data

		QU DI	u 11111	lary Data	•				
Pima Environmental Services-Carlsbad PO Box 247 Plains TX, 79355-0247		Project Name: Project Number: Project Manager:		Jones Fed B #3 01058-0007 Tom Bynum					Reported: 2/6/2023 2:57:54PM
, 	Nonh	alogenated Orga			- DRO	/ORO			Analyst: KM
Analyte	Result mg/kg	Reporting Limit mg/kg	Spike Level mg/kg	Source Result mg/kg	Rec %	Rec Limits %	RPD %	RPD Limit %	Notes
Blank (2305057-BLK1)							Prepared: 0	2/02/23 A	analyzed: 02/02/23
Diesel Range Organics (C10-C28) Oil Range Organics (C28-C36)	ND ND	25.0 50.0							
Surrogate: n-Nonane	47.1		50.0		94.3	50-200			
LCS (2305057-BS1)							Prepared: 0	2/02/23 A	analyzed: 02/02/23
Diesel Range Organics (C10-C28)	270	25.0	250		108	38-132			
Surrogate: n-Nonane	50.5		50.0		101	50-200			
Matrix Spike (2305057-MS1)				Source: F	2302006-	06	Prepared: 0	2/02/23 A	analyzed: 02/02/23
Diesel Range Organics (C10-C28)	274	25.0	250	ND	110	38-132			
Surrogate: n-Nonane	48.6		50.0		97.2	50-200			
Matrix Spike Dup (2305057-MSD1)				Source: F	2302006-	06	Prepared: 0	2/02/23 A	analyzed: 02/02/23
Diesel Range Organics (C10-C28)	270	25.0	250	ND	108	38-132	1.70	20	
Surrogate: n-Nonane	45.8		50.0		91.7	50-200			



QC Summary Data

		$\mathbf{z} \in \mathbf{z}$	~~~~		•				
Pima Environmental Services-Carlsbad PO Box 247 Plains TX, 79355-0247		Project Name: Project Number: Project Manager:	(Jones Fed B #3 01058-0007 Tom Bynum					Reported: 2/6/2023 2:57:54PM
		Anions	by EPA	300.0/9056A					Analyst: BA
Analyte	Result	Reporting Limit	Spike Level	Source Result	Rec	Rec Limits	RPD	RPD Limit	
	mg/kg	mg/kg	mg/kg	mg/kg	%	%	%	%	Notes
Blank (2305052-BLK1)							Prepared: 0	2/02/23 A	Analyzed: 02/02/23
Chloride	ND	20.0							
LCS (2305052-BS1)							Prepared: 0	2/02/23 A	Analyzed: 02/02/23
Chloride	250	20.0	250		100	90-110			
Matrix Spike (2305052-MS1)				Source: I	E 302006- ()1	Prepared: 0	2/02/23 A	Analyzed: 02/02/23
Chloride	326	20.0	250	81.6	98.0	80-120			
Matrix Spike Dup (2305052-MSD1)				Source: I	E 302006- ()1	Prepared: 0	2/02/23 A	Analyzed: 02/02/23
Chloride	348	20.0	250	81.6	106	80-120	6.24	20	

QC Summary Report Comment:

Calculations are based off of the raw (non-rounded) data. However, for reporting purposes all QC data is rounded to three significant figures. Therefore, hand calculated values may differ slightly.



Pima Environmental Services-Carlsbad	Project Name:	Jones Fed B #3	
PO Box 247	Project Number:	01058-0007	Reported:
Plains TX, 79355-0247	Project Manager:	Tom Bynum	02/06/23 14:57

ND	Analyte NOT DETECTED at or above the reporting limit
----	--

NR Not Reported

RPD Relative Percent Difference

DNI Did Not Ignite

Note (1): Methods marked with ** are non-accredited methods.

Note (2): Soil data is reported on an "as received" weight basis, unless reported otherwise.



ient: Pima Environmental Services	Attention: Devon Energy				Lab	Use			TAT 1D 2D 3D Standard			EPA Program
oject: Jones Fed B#3	Attention: Nevon Energy		Lab	WO#	57		Job Number		10	2D 3D	Standard	CWA SDWA
oject Manager: Tom Bynum ddress: 5614 N. Lovington Hwy.	Address: City, State, Zip		ES	3020	21		SCOK	and Metho				RCRA
ty, State, Zip Hobbs, NM, 88240	Phone:		-		-		Talysis a		1	-		
none: 580-748-1613	Email:		5	10								State
nail: tom@pimaoil.com	T T		DRO/ORO by 8015	801			0		110		NM CO	
eport due by:	Pima Project # /-53			to by	8021	8260	Metals 6010 Chloride 300.	NN	¥	X		
Time Date Matrix No. of Containers Sample ID		Lab Number	DRO/OF	GRO/DRO by 8015	BTEX by 8021	VOC by 8260	Metals 6010 Chloride 300.0		BGDOC	BGDOC		Remarks
:00 1/30/23 5 1 SW-1	-	1							X			
105 1 1 SW-Z		2							1			
		3							1			
		14 1 - 2°	-		-	-	-		++			
7:15 I I I SW-H		4			_				1	-		
		1							-			
		1.2	-		-	+			-			
		-				-			-			
				-			_		-			
dditional Instructions: $B_{11} T_0 D_{00}$ field sampler), attest to the validity and authenticity of this sample. I se or time of collection is corridered fraud and may be grounds for le	on Energy: # 207	544	77									
eld sampler), attest to the validity and authenticity of this sample. I	am aware that tampering with or intentionally mislabeli	ng the sample	locatio	on, los		Sa	imples rec acked in ic	uiring thermal e at an avg tem	preserva p above	tion must be r 0 but less thar	eceived on ice the day 16 °C on subsequent d	they are sampled or receive ays.
e or time of collection is considered fraud and may be grounds for le inquished by: (Signature) Date Time	gal action. Sampled by: JOININ	Inato CIU	1120	Time	>	_				ab Use O	and the second se	
1120 KOEB 1-31-23 Z			23		5	R	leceive	d on ice:)/ N	iny.	
linquished by (Signature) Date Time	30 Received by: (Signature)	Date 2-1-2	3	Time 176	8	т	1		T2		T3	
linguished by: (Signature) Date Time	auth hote	Date	1	Time	15			90	11			
	20 Martin Cha		3			A	VG Te	mp C	T	CE V VOI		
nple Matrix: S - Soil, Sd - Solid, Sg - Sludge, A - Aqueous, O - Other		Container	TYPE	-/8 - BI	iass,p	- poly	isposed	c, ag - amb	el gid	55, V - VUF		

Page 126 of 162

Envirotech Analytical Laboratory

Sample Receipt Checklist (SRC)

Client:	Pima Environmental Services-Carlsbad Da	te Received:	02/02/23 08	:15	Work Order ID:	E302007
Phone:	(575) 631-6977 Da	te Logged In:	02/01/23 15	:57	Logged In By:	Caitlin Christian
Email:		ie Date:	02/07/23 17	2:00 (3 day TAT)		
Chain o	f Custody (COC)					
. Does	the sample ID match the COC?		Yes			
2. Does	the number of samples per sampling site location match	the COC	Yes			
3. Were	samples dropped off by client or carrier?		Yes	Carrier: Courier		
4. Was tl	he COC complete, i.e., signatures, dates/times, requested	analyses?	Yes			
5. Were	all samples received within holding time? Note: Analysis, such as pH which should be conducted in the i.e, 15 minute hold time, are not included in this disucssion.	e field,	Yes		Commen	ts/Resolution
Sample	<u>Turn Around Time (TAT)</u>					
6. Did th	ne COC indicate standard TAT, or Expedited TAT?		Yes			
Sample	Cooler					
7. Was a	sample cooler received?		Yes			
8. If yes	, was cooler received in good condition?		Yes			
9. Was th	he sample(s) received intact, i.e., not broken?		Yes			
10. Were	e custody/security seals present?		No			
	s, were custody/security seals intact?		NA			
2	the sample received on ice? If yes, the recorded temp is 4°C, i.e. Note: Thermal preservation is not required, if samples are real		Yes			
	minutes of sampling					
13. If no	visible ice, record the temperature. Actual sample tem	nperature: <u>4°</u>	<u>C</u>			
-	<u>Container</u>					
	aqueous VOC samples present?		No			
	VOC samples collected in VOA Vials?		NA			
	e head space less than 6-8 mm (pea sized or less)?		NA			
	a trip blank (TB) included for VOC analyses?		NA			
	non-VOC samples collected in the correct containers?		Yes			
19. Is the	e appropriate volume/weight or number of sample containers	collected?	Yes			
Field La	abel					
	e field sample labels filled out with the minimum inform	ation:				
	Sample ID?		Yes			
	Date/Time Collected? Collectors name?		Yes			
	Preservation_		No			
	s the COC or field labels indicate the samples were prese	rved?	No			
	sample(s) correctly preserved?		NA			
	b filteration required and/or requested for dissolved meta	ls?	No			
	nase Sample Matrix					
	s the sample have more than one phase, i.e., multiphase?		No			
	es, does the COC specify which phase(s) is to be analyzed		No NA			
-	tract Laboratory		NA			
	samples required to get sent to a subcontract laboratory?		No			
	a subcontract laboratory specified by the client and if so			Subcontract Lab: NA		
_>. mus	a successful activation of specified by the chefit and it so		1921 6	subcontract Lab. 1974		



envirotech Inc.

Signature of client authorizing changes to the COC or sample disposition.

•



5796 U.S. Hwy 64 Farmington, NM 87401

Phone: (505) 632-1881 Envirotech-inc.com





envirotech

Practical Solutions for a Better Tomorrow

Analytical Report

Pima Environmental Services-Carlsbad

Project Name:

Jones Federal B #3

Work Order: E309196

Job Number: 01058-0007

Received: 9/27/2023

Revision: 1

Report Reviewed By:

Walter Hinchman Laboratory Director 9/28/23

Envirotech Inc. certifies the test results meet all requirements of TNI unless noted otherwise. Statement of Data Authenticity: Envirotech Inc, attests the data reported has not been altered in any way. Partial or incomplete reproduction of this report is prohibited, unless approved by Envirotech Inc. Envirotech Inc, holds the Utah TNI certification NM00979 for data reported. Envirotech Inc, holds the Texas TNI certification T104704557 for data reported. Date Reported: 9/28/23

Tom Bynum PO Box 247 Plains, TX 79355-0247

Project Name: Jones Federal B #3 Workorder: E309196 Date Received: 9/27/2023 7:00:00AM

Tom Bynum,



Thank you for choosing Envirotech, Inc. as your analytical testing laboratory for the sample(s) received on, 9/27/2023 7:00:00AM, under the Project Name: Jones Federal B #3.

The analytical test results summarized in this report with the Project Name: Jones Federal B #3 apply to the individual samples collected, identified and submitted bearing the project name on the enclosed chain-of-custody. Subcontracted sample analyses not conducted by Envirotech, Inc., are attached in full as issued by the subcontract laboratory.

Please review the Chain-of-Custody (COC) and Sample Receipt Checklist (SRC) for any issues reguarding sample receipt temperature, containers, preservation etc. To best understand your test results, review the entire report summarizing your sample data and the associated quality control batch data.

All reported data in this analytical report were analyzed according to the referenced method(s) and are in compliance with the latest NELAC/TNI standards, unless otherwise noted. Samples or analytical quality control parameters not meeting specific QC criteria are qualified with a data flag. Data flag definitions are located in the Notes and Definitions section of this analytical report.

If you have any questions concerning this report, please feel free to contact Envirotech, Inc.

Respectfully,

Walter Hinchman Laboratory Director Office: 505-632-1881 Cell: 775-287-1762 whinchman@envirotech-inc.com

Field Offices:

Cell: 505-320-4759

ljarboe@envirotech-inc.com

Southern New Mexico Area Lynn Jarboe Technical Representative/Client Services Office: 505-421-LABS(5227)

Raina Schwanz Laboratory Administrator Office: 505-632-1881 rainaschwanz@envirotech-inc.com Alexa Michaels Sample Custody Officer Office: 505-632-1881 labadmin@envirotech-inc.com

West Texas Midland/Odessa Area Rayny Hagan Technical Representative Office: 505-421-LABS(5227)

Envirotech Web Address: www.envirotech-inc.com

•

Table of Contents

Title Page	1
Cover Page	2
Table of Contents	3
Sample Summary	5
Sample Data	6
CS2-4'	6
CS3-4'	7
CS4-4'	8
CS2W1	9
CS2W2	10
CS2W3	11
CS2W4	12
CS3W1	13
CS3W2	14
CS3W3	15
CS3W4	16
CS4W1	17
CS4W2	18
CS4W3	19
CS4W4	20
QC Summary Data	21
QC - Volatile Organics by EPA 8021B	21
QC - Nonhalogenated Organics by EPA 8015D - GRO	22
QC - Nonhalogenated Organics by EPA 8015D - DRO/ORO	23
QC - Anions by EPA 300.0/9056A	24

•

Table of Contents (continued)

Definitions and Notes	25
Chain of Custody etc.	26

Sample Summary

		Sample Sum	mary		
Pima Environmental Services-Carlsbad		Project Name:	Jones Federal B #3		Reported:
PO Box 247		Project Number:	01058-0007		00/22/22 12.49
Plains TX, 79355-0247		Project Manager:	Tom Bynum		09/28/23 13:48
lient Sample ID	Lab Sample ID	Matrix	Sampled	Received	Container
S2-4'	E309196-01A	Soil	09/22/23	09/27/23	Glass Jar, 2 oz.
\$3-4'	E309196-02A	Soil	09/22/23	09/27/23	Glass Jar, 2 oz.
'S4-4'	E309196-03A	Soil	09/22/23	09/27/23	Glass Jar, 2 oz.
S2W1	E309196-04A	Soil	09/22/23	09/27/23	Glass Jar, 2 oz.
S2W2	E309196-05A	Soil	09/22/23	09/27/23	Glass Jar, 2 oz.
S2W3	E309196-06A	Soil	09/22/23	09/27/23	Glass Jar, 2 oz.
S2W4	E309196-07A	Soil	09/22/23	09/27/23	Glass Jar, 2 oz.
\$3W1	E309196-08A	Soil	09/22/23	09/27/23	Glass Jar, 2 oz.
\$3W2	E309196-09A	Soil	09/22/23	09/27/23	Glass Jar, 2 oz.
S3W3	E309196-10A	Soil	09/22/23	09/27/23	Glass Jar, 2 oz.
S3W4	E309196-11A	Soil	09/22/23	09/27/23	Glass Jar, 2 oz.
S4W1	E309196-12A	Soil	09/22/23	09/27/23	Glass Jar, 2 oz.
S4W2	E309196-13A	Soil	09/22/23	09/27/23	Glass Jar, 2 oz.
S4W3	E309196-14A	Soil	09/22/23	09/27/23	Glass Jar, 2 oz.
54W4	E309196-15A	Soil	09/22/23	09/27/23	Glass Jar, 2 oz.



	5	ampic D	ala			
Pima Environmental Services-Carlsbad PO Box 247 Plains TX, 79355-0247	Project Name: Project Numbe Project Manag	er: 010:	es Federal B #3 58-0007 1 Bynum			Reported: 9/28/2023 1:48:01PM
		CS2-4'				
		E309196-01				
		Reporting				
Analyte	Result	Limit	Dilution	Prepared	Analyzed	Notes
Volatile Organics by EPA 8021B	mg/kg	mg/kg	Analy	Analyst: IY		Batch: 2339037
Benzene	ND	0.0250	1	09/27/23	09/27/23	
Ethylbenzene	ND	0.0250	1	09/27/23	09/27/23	
oluene	ND	0.0250	1	09/27/23	09/27/23	
o-Xylene	ND	0.0250	1	09/27/23	09/27/23	
o,m-Xylene	ND	0.0500	1	09/27/23	09/27/23	
Total Xylenes	ND	0.0250	1	09/27/23	09/27/23	
urrogate: 4-Bromochlorobenzene-PID		95.4 %	70-130	09/27/23	09/27/23	
Nonhalogenated Organics by EPA 8015D - GRO	mg/kg	mg/kg	Analy	vst: IY		Batch: 2339037
Gasoline Range Organics (C6-C10)	ND	20.0	1	09/27/23	09/27/23	
urrogate: 1-Chloro-4-fluorobenzene-FID		92.4 %	70-130	09/27/23	09/27/23	
Nonhalogenated Organics by EPA 8015D - DRO/ORO	mg/kg	mg/kg	Analy	vst: KM		Batch: 2339040
Diesel Range Organics (C10-C28)	ND	25.0	1	09/27/23	09/27/23	
Dil Range Organics (C28-C36)	ND	50.0	1	09/27/23	09/27/23	
Surrogate: n-Nonane		107 %	50-200	09/27/23	09/27/23	
Anions by EPA 300.0/9056A	mg/kg	mg/kg	Analy	vst: RAS		Batch: 2339031
Chloride	20.4	20.0	1	09/27/23	09/27/23	



	Da	ample D	ata			
Pima Environmental Services-Carlsbad	Project Name:	Jone	es Federal B #3			
PO Box 247	Project Numbe	er: 010	58-0007			Reported:
Plains TX, 79355-0247	Project Manag	ger: Tom	n Bynum			9/28/2023 1:48:01PM
		CS3-4'				
		E309196-02				
		Reporting				
Analyte	Result	Limit	Dilution	Prepared	Analyzed	Notes
Volatile Organics by EPA 8021B	mg/kg	mg/kg	Analys	t: IY		Batch: 2339037
Benzene	ND	0.0250	1	09/27/23	09/27/23	
Ethylbenzene	ND	0.0250	1	09/27/23	09/27/23	
Toluene	ND	0.0250	1	09/27/23	09/27/23	
p-Xylene	ND	0.0250	1	09/27/23	09/27/23	
o,m-Xylene	ND	0.0500	1	09/27/23	09/27/23	
Fotal Xylenes	ND	0.0250	1	09/27/23	09/27/23	
Surrogate: 4-Bromochlorobenzene-PID		95.8 %	70-130	09/27/23	09/27/23	
Nonhalogenated Organics by EPA 8015D - GRO	mg/kg	mg/kg	Analys	t: IY		Batch: 2339037
Gasoline Range Organics (C6-C10)	ND	20.0	1	09/27/23	09/27/23	
Surrogate: 1-Chloro-4-fluorobenzene-FID		93.4 %	70-130	09/27/23	09/27/23	
Nonhalogenated Organics by EPA 8015D - DRO/ORO	mg/kg	mg/kg	Analys	t: KM		Batch: 2339040
Diesel Range Organics (C10-C28)	ND	25.0	1	09/27/23	09/27/23	
Dil Range Organics (C28-C36)	ND	50.0	1	09/27/23	09/27/23	
Surrogate: n-Nonane		98.5 %	50-200	09/27/23	09/27/23	
Anions by EPA 300.0/9056A	mg/kg	mg/kg	Analys	t: RAS		Batch: 2339031
Chloride	ND	20.0	1	09/27/23	09/27/23	



	5	ample D	ลเล			
Pima Environmental Services-Carlsbad	Project Name:	Jone	es Federal B #3	3		
PO Box 247	Project Numb	er: 0105	58-0007			Reported:
Plains TX, 79355-0247	Project Manag	ger: Tom	Bynum			9/28/2023 1:48:01PM
		CS4-4'				
		E309196-03				
		Reporting				
Analyte	Result	Limit	Dilutio	n Prepared	Analyzed	Notes
Volatile Organics by EPA 8021B	mg/kg	mg/kg	An	alyst: IY		Batch: 2339037
Benzene	ND	0.0250	1	09/27/23	09/27/23	
Ethylbenzene	ND	0.0250	1	09/27/23	09/27/23	
Toluene	ND	0.0250	1	09/27/23	09/27/23	
p-Xylene	ND	0.0250	1	09/27/23	09/27/23	
p,m-Xylene	ND	0.0500	1	09/27/23	09/27/23	
Total Xylenes	ND	0.0250	1	09/27/23	09/27/23	
Surrogate: 4-Bromochlorobenzene-PID		96.2 %	70-130	09/27/23	09/27/23	
Nonhalogenated Organics by EPA 8015D - GRO	mg/kg	mg/kg	An	alyst: IY		Batch: 2339037
Gasoline Range Organics (C6-C10)	ND	20.0	1	09/27/23	09/27/23	
Surrogate: 1-Chloro-4-fluorobenzene-FID		92.6 %	70-130	09/27/23	09/27/23	
Nonhalogenated Organics by EPA 8015D - DRO/ORO	mg/kg	mg/kg	An	alyst: KM		Batch: 2339040
Diesel Range Organics (C10-C28)	ND	25.0	1	09/27/23	09/27/23	
Oil Range Organics (C28-C36)	ND	50.0	1	09/27/23	09/27/23	
Surrogate: n-Nonane		100 %	50-200	09/27/23	09/27/23	
Anions by EPA 300.0/9056A	mg/kg	mg/kg	An	alyst: RAS		Batch: 2339031
Chloride	ND	20.0	1	09/27/23	09/27/23	



	0	ample D	ala			
Pima Environmental Services-Carlsbad	Project Name	e: Jone	es Federal B #	3		
PO Box 247	Project Numb	ber: 010	58-0007			Reported:
Plains TX, 79355-0247	Project Mana	ger: Tom	Bynum			9/28/2023 1:48:01PM
		CS2W1				
		E309196-04				
		Reporting				
Analyte	Result	Limit	Dilutio	on Prepared	Analyzed	Notes
Volatile Organics by EPA 8021B	mg/kg	mg/kg	An	nalyst: IY		Batch: 2339037
Benzene	ND	0.0250	1	09/27/23	09/27/23	
Ethylbenzene	ND	0.0250	1	09/27/23	09/27/23	
` oluene	ND	0.0250	1	09/27/23	09/27/23	
o-Xylene	ND	0.0250	1	09/27/23	09/27/23	
p,m-Xylene	ND	0.0500	1	09/27/23	09/27/23	
Fotal Xylenes	ND	0.0250	1	09/27/23	09/27/23	
Surrogate: 4-Bromochlorobenzene-PID		97.5 %	70-130	09/27/23	09/27/23	
Nonhalogenated Organics by EPA 8015D - GRO	mg/kg	mg/kg	An	nalyst: IY		Batch: 2339037
Gasoline Range Organics (C6-C10)	ND	20.0	1	09/27/23	09/27/23	
Surrogate: 1-Chloro-4-fluorobenzene-FID		92.4 %	70-130	09/27/23	09/27/23	
Nonhalogenated Organics by EPA 8015D - DRO/ORO	mg/kg	mg/kg	An	nalyst: KM		Batch: 2339040
Diesel Range Organics (C10-C28)	ND	25.0	1	09/27/23	09/27/23	
Dil Range Organics (C28-C36)	ND	50.0	1	09/27/23	09/27/23	
Surrogate: n-Nonane		99.7 %	50-200	09/27/23	09/27/23	
Anions by EPA 300.0/9056A	mg/kg	mg/kg	An	nalyst: RAS		Batch: 2339031
Chloride	ND	20.0	1	09/27/23	09/27/23	



	3	ample D	ลเล			
Pima Environmental Services-Carlsbad	Project Name	: Jone	es Federal B #3			
PO Box 247	Project Numb	oer: 010:	58-0007			Reported:
Plains TX, 79355-0247	Project Mana	ger: Tor	n Bynum			9/28/2023 1:48:01PM
		CS2W2				
		E309196-05				
		Reporting				
Analyte	Result	Limit	Dilution	n Prepared	Analyzed	Notes
Volatile Organics by EPA 8021B	mg/kg	mg/kg	Ana	ılyst: IY		Batch: 2339037
Benzene	ND	0.0250	1	09/27/23	09/27/23	
Ethylbenzene	ND	0.0250	1	09/27/23	09/27/23	
Toluene	ND	0.0250	1	09/27/23	09/27/23	
p-Xylene	ND	0.0250	1	09/27/23	09/27/23	
o,m-Xylene	ND	0.0500	1	09/27/23	09/27/23	
Fotal Xylenes	ND	0.0250	1	09/27/23	09/27/23	
Surrogate: 4-Bromochlorobenzene-PID		95.5 %	70-130	09/27/23	09/27/23	
Nonhalogenated Organics by EPA 8015D - GRO	mg/kg	mg/kg	Ana	ılyst: IY		Batch: 2339037
Gasoline Range Organics (C6-C10)	ND	20.0	1	09/27/23	09/27/23	
Surrogate: 1-Chloro-4-fluorobenzene-FID		94.3 %	70-130	09/27/23	09/27/23	
Nonhalogenated Organics by EPA 8015D - DRO/ORO	mg/kg	mg/kg	Ana	ılyst: KM		Batch: 2339040
Diesel Range Organics (C10-C28)	ND	25.0	1	09/27/23	09/27/23	
Dil Range Organics (C28-C36)	ND	50.0	1	09/27/23	09/27/23	
Surrogate: n-Nonane		99.2 %	50-200	09/27/23	09/27/23	
Anions by EPA 300.0/9056A	mg/kg	mg/kg	Ana	ılyst: RAS		Batch: 2339031
Chloride	ND	20.0	1	09/27/23	09/27/23	



	0	ample D	ala			
Pima Environmental Services-Carlsbad	Project Name	e: Jone	es Federal B #	3		
PO Box 247	Project Numb	ber: 010	58-0007			Reported:
Plains TX, 79355-0247	Project Mana	ger: Tom	Bynum			9/28/2023 1:48:01PM
		CS2W3				
		E309196-06				
		Reporting				
Analyte	Result	Limit	Dilutio	on Prepared	Analyzed	Notes
Volatile Organics by EPA 8021B	mg/kg	mg/kg	Ar	nalyst: IY		Batch: 2339037
Benzene	ND	0.0250	1	09/27/23	09/27/23	
Ethylbenzene	ND	0.0250	1	09/27/23	09/27/23	
Toluene	ND	0.0250	1	09/27/23	09/27/23	
o-Xylene	ND	0.0250	1	09/27/23	09/27/23	
o,m-Xylene	ND	0.0500	1	09/27/23	09/27/23	
Total Xylenes	ND	0.0250	1	09/27/23	09/27/23	
Surrogate: 4-Bromochlorobenzene-PID		98.4 %	70-130	09/27/23	09/27/23	
Nonhalogenated Organics by EPA 8015D - GRO	mg/kg	mg/kg	Ar	nalyst: IY		Batch: 2339037
Gasoline Range Organics (C6-C10)	ND	20.0	1	09/27/23	09/27/23	
Surrogate: 1-Chloro-4-fluorobenzene-FID		87.0 %	70-130	09/27/23	09/27/23	
Nonhalogenated Organics by EPA 8015D - DRO/ORO	mg/kg	mg/kg	Ar	nalyst: KM		Batch: 2339040
Diesel Range Organics (C10-C28)	ND	25.0	1	09/27/23	09/27/23	
Dil Range Organics (C28-C36)	ND	50.0	1	09/27/23	09/27/23	
Surrogate: n-Nonane		100 %	50-200	09/27/23	09/27/23	
Anions by EPA 300.0/9056A	mg/kg	mg/kg	Ar	nalyst: RAS		Batch: 2339031
Chloride	ND	20.0	1	09/27/23	09/27/23	



	5	ample D	ala			
Pima Environmental Services-Carlsbad	Project Name	: Jone	es Federal B #	#3		
PO Box 247	Project Numb	oer: 010	58-0007			Reported:
Plains TX, 79355-0247	Project Manag	ger: Tom	Bynum			9/28/2023 1:48:01PM
		CS2W4				
		E309196-07				
		Reporting				
Analyte	Result	Limit	Dilutio	on Prepared	Analyzed	Notes
Volatile Organics by EPA 8021B	mg/kg	mg/kg	A	nalyst: IY		Batch: 2339037
Benzene	ND	0.0250	1	09/27/23	09/27/23	
Ethylbenzene	ND	0.0250	1	09/27/23	09/27/23	
Toluene	ND	0.0250	1	09/27/23	09/27/23	
p-Xylene	ND	0.0250	1	09/27/23	09/27/23	
o,m-Xylene	ND	0.0500	1	09/27/23	09/27/23	
Fotal Xylenes	ND	0.0250	1	09/27/23	09/27/23	
Surrogate: 4-Bromochlorobenzene-PID		97.0 %	70-130	09/27/23	09/27/23	
Nonhalogenated Organics by EPA 8015D - GRO	mg/kg	mg/kg	A	nalyst: IY		Batch: 2339037
Gasoline Range Organics (C6-C10)	ND	20.0	1	09/27/23	09/27/23	
Surrogate: 1-Chloro-4-fluorobenzene-FID		86.6 %	70-130	09/27/23	09/27/23	
Nonhalogenated Organics by EPA 8015D - DRO/ORO	mg/kg	mg/kg	A	nalyst: KM		Batch: 2339040
Diesel Range Organics (C10-C28)	ND	25.0	1	09/27/23	09/27/23	
Dil Range Organics (C28-C36)	ND	50.0	1	09/27/23	09/27/23	
Surrogate: n-Nonane		102 %	50-200	09/27/23	09/27/23	
Anions by EPA 300.0/9056A	mg/kg	mg/kg	A	nalyst: RAS		Batch: 2339031
Chloride	ND	20.0	1	09/27/23	09/27/23	



	S	ample D	ata			
Pima Environmental Services-Carlsbad	Project Name:	Jone	es Federal B #3			
PO Box 247	Project Numbe	er: 010	58-0007			Reported:
Plains TX, 79355-0247	Project Manag	ger: Tom	Bynum			9/28/2023 1:48:01PM
		CS3W1				
		E309196-08				
		Reporting				
Analyte	Result	Limit	Dilution	Prepared	Analyzed	Notes
Volatile Organics by EPA 8021B	mg/kg	mg/kg	Analys	st: IY		Batch: 2339037
Benzene	ND	0.0250	1	09/27/23	09/27/23	
Ethylbenzene	ND	0.0250	1	09/27/23	09/27/23	
Toluene	ND	0.0250	1	09/27/23	09/27/23	
p-Xylene	ND	0.0250	1	09/27/23	09/27/23	
p,m-Xylene	ND	0.0500	1	09/27/23	09/27/23	
Total Xylenes	ND	0.0250	1	09/27/23	09/27/23	
Surrogate: 4-Bromochlorobenzene-PID		96.0 %	70-130	09/27/23	09/27/23	
Nonhalogenated Organics by EPA 8015D - GRO	mg/kg	mg/kg	Analys	st: IY		Batch: 2339037
Gasoline Range Organics (C6-C10)	ND	20.0	1	09/27/23	09/27/23	
Surrogate: 1-Chloro-4-fluorobenzene-FID		87.4 %	70-130	09/27/23	09/27/23	
Nonhalogenated Organics by EPA 8015D - DRO/ORO	mg/kg	mg/kg	Analys	st: KM		Batch: 2339040
Diesel Range Organics (C10-C28)	ND	25.0	1	09/27/23	09/27/23	
Oil Range Organics (C28-C36)	ND	50.0	1	09/27/23	09/27/23	
Surrogate: n-Nonane		102 %	50-200	09/27/23	09/27/23	
Anions by EPA 300.0/9056A	mg/kg	mg/kg	Analys	st: RAS		Batch: 2339031
Chloride	ND	20.0	1	09/27/23	09/27/23	



	3	ample D	ลเล			
Pima Environmental Services-Carlsbad	Project Name	e: Jone	es Federal B #3			
PO Box 247	Project Numb	ber: 010	58-0007			Reported:
Plains TX, 79355-0247	Project Mana	ger: Tom	n Bynum			9/28/2023 1:48:01PM
		CS3W2				
		E309196-09				
		Reporting				
Analyte	Result	Limit	Dilution	Prepared	Analyzed	Notes
Volatile Organics by EPA 8021B	mg/kg	mg/kg	Analy	yst: IY		Batch: 2339037
Benzene	ND	0.0250	1	09/27/23	09/27/23	
Ethylbenzene	ND	0.0250	1	09/27/23	09/27/23	
Toluene	ND	0.0250	1	09/27/23	09/27/23	
p-Xylene	ND	0.0250	1	09/27/23	09/27/23	
o,m-Xylene	ND	0.0500	1	09/27/23	09/27/23	
Total Xylenes	ND	0.0250	1	09/27/23	09/27/23	
Surrogate: 4-Bromochlorobenzene-PID		93.4 %	70-130	09/27/23	09/27/23	
Nonhalogenated Organics by EPA 8015D - GRO	mg/kg	mg/kg	Analy	yst: IY		Batch: 2339037
Gasoline Range Organics (C6-C10)	ND	20.0	1	09/27/23	09/27/23	
Surrogate: 1-Chloro-4-fluorobenzene-FID		86.8 %	70-130	09/27/23	09/27/23	
Nonhalogenated Organics by EPA 8015D - DRO/ORO	mg/kg	mg/kg	Analy	vst: KM		Batch: 2339040
Diesel Range Organics (C10-C28)	ND	25.0	1	09/27/23	09/27/23	
Oil Range Organics (C28-C36)	ND	50.0	1	09/27/23	09/27/23	
Surrogate: n-Nonane		103 %	50-200	09/27/23	09/27/23	
Anions by EPA 300.0/9056A	mg/kg	mg/kg	Analy	yst: RAS		Batch: 2339031
Chloride	ND	20.0	1	09/27/23	09/27/23	



	5	ample D	ala			
Pima Environmental Services-Carlsbad	Project Name	: Jone	es Federal B #	\$		
PO Box 247	Project Numb	oer: 010	58-0007			Reported:
Plains TX, 79355-0247	Project Mana	ger: Tom	Bynum			9/28/2023 1:48:01PM
		CS3W3				
		E309196-10				
		Reporting				
Analyte	Result	Limit	Dilutio	on Prepared	Analyzed	Notes
Volatile Organics by EPA 8021B	mg/kg	mg/kg	Ai	nalyst: IY		Batch: 2339037
Benzene	ND	0.0250	1	09/27/23	09/27/23	
Ethylbenzene	ND	0.0250	1	09/27/23	09/27/23	
Toluene	ND	0.0250	1	09/27/23	09/27/23	
p-Xylene	ND	0.0250	1	09/27/23	09/27/23	
p,m-Xylene	ND	0.0500	1	09/27/23	09/27/23	
Total Xylenes	ND	0.0250	1	09/27/23	09/27/23	
Surrogate: 4-Bromochlorobenzene-PID		94.5 %	70-130	09/27/23	09/27/23	
Nonhalogenated Organics by EPA 8015D - GRO	mg/kg	mg/kg	Aı	nalyst: IY		Batch: 2339037
Gasoline Range Organics (C6-C10)	ND	20.0	1	09/27/23	09/27/23	
Surrogate: 1-Chloro-4-fluorobenzene-FID		87.8 %	70-130	09/27/23	09/27/23	
Nonhalogenated Organics by EPA 8015D - DRO/ORO	mg/kg	mg/kg	Aı	nalyst: KM		Batch: 2339040
Diesel Range Organics (C10-C28)	ND	25.0	1	09/27/23	09/27/23	
Dil Range Organics (C28-C36)	ND	50.0	1	09/27/23	09/27/23	
Surrogate: n-Nonane		102 %	50-200	09/27/23	09/27/23	
Anions by EPA 300.0/9056A	mg/kg	mg/kg	Ai	nalyst: RAS		Batch: 2339031
Chloride	ND	20.0	1	09/27/23	09/27/23	



	25	ample D	ลเล			
Pima Environmental Services-Carlsbad	Project Name:	Jone	es Federal B #3			
PO Box 247	Project Numbe	er: 0105	58-0007			Reported:
Plains TX, 79355-0247	Project Manag	ger: Tom	Bynum			9/28/2023 1:48:01PM
		CS3W4				
		E309196-11				
		Reporting				
Analyte	Result	Limit	Dilution	Prepared	Analyzed	Notes
Volatile Organics by EPA 8021B	mg/kg	mg/kg	Analys	st: IY		Batch: 2339037
Benzene	ND	0.0250	1	09/27/23	09/27/23	
Ethylbenzene	ND	0.0250	1	09/27/23	09/27/23	
Toluene	ND	0.0250	1	09/27/23	09/27/23	
p-Xylene	ND	0.0250	1	09/27/23	09/27/23	
o,m-Xylene	ND	0.0500	1	09/27/23	09/27/23	
Total Xylenes	ND	0.0250	1	09/27/23	09/27/23	
Surrogate: 4-Bromochlorobenzene-PID		94.4 %	70-130	09/27/23	09/27/23	
Nonhalogenated Organics by EPA 8015D - GRO	mg/kg	mg/kg	Analys	st: IY		Batch: 2339037
Gasoline Range Organics (C6-C10)	ND	20.0	1	09/27/23	09/27/23	
Surrogate: 1-Chloro-4-fluorobenzene-FID		86.7 %	70-130	09/27/23	09/27/23	
Nonhalogenated Organics by EPA 8015D - DRO/ORO	mg/kg	mg/kg	Analys	st: KM		Batch: 2339040
Diesel Range Organics (C10-C28)	ND	25.0	1	09/27/23	09/27/23	
Dil Range Organics (C28-C36)	ND	50.0	1	09/27/23	09/27/23	
Surrogate: n-Nonane		104 %	50-200	09/27/23	09/27/23	
Anions by EPA 300.0/9056A	mg/kg	mg/kg	Analys	st: RAS		Batch: 2339031
Chloride	ND	20.0	1	09/27/23	09/27/23	



	3	ample D	ลเล			
Pima Environmental Services-Carlsbad	Project Name	: Jone	es Federal B #3			
PO Box 247	Project Numb	oer: 010:	58-0007			Reported:
Plains TX, 79355-0247	Project Manag	ger: Tor	Bynum			9/28/2023 1:48:01PM
		CS4W1				
		E309196-12				
		Reporting				
Analyte	Result	Limit	Dilution	Prepared	Analyzed	Notes
Volatile Organics by EPA 8021B	mg/kg	mg/kg	Anal	yst: IY		Batch: 2339037
Benzene	ND	0.0250	1	09/27/23	09/27/23	
Ethylbenzene	ND	0.0250	1	09/27/23	09/27/23	
Toluene	ND	0.0250	1	09/27/23	09/27/23	
p-Xylene	ND	0.0250	1	09/27/23	09/27/23	
p,m-Xylene	ND	0.0500	1	09/27/23	09/27/23	
Fotal Xylenes	ND	0.0250	1	09/27/23	09/27/23	
Surrogate: 4-Bromochlorobenzene-PID		96.7 %	70-130	09/27/23	09/27/23	
Nonhalogenated Organics by EPA 8015D - GRO	mg/kg	mg/kg	Anal	yst: IY		Batch: 2339037
Gasoline Range Organics (C6-C10)	ND	20.0	1	09/27/23	09/27/23	
Surrogate: 1-Chloro-4-fluorobenzene-FID		94.9 %	70-130	09/27/23	09/27/23	
Nonhalogenated Organics by EPA 8015D - DRO/ORO	mg/kg	mg/kg	Anal	yst: KM		Batch: 2339040
Diesel Range Organics (C10-C28)	ND	25.0	1	09/27/23	09/27/23	
Dil Range Organics (C28-C36)	ND	50.0	1	09/27/23	09/27/23	
Surrogate: n-Nonane		110 %	50-200	09/27/23	09/27/23	
Anions by EPA 300.0/9056A	mg/kg	mg/kg	Anal	yst: RAS		Batch: 2339031
Chloride	ND	20.0	1	09/27/23	09/27/23	



Sample Data

	5	ample D	ala			
Pima Environmental Services-Carlsbad	Project Name	e: Jone	es Federal B #3	3		
PO Box 247	Project Numb	ber: 010	58-0007			Reported:
Plains TX, 79355-0247	Project Mana	ger: Tom	Bynum			9/28/2023 1:48:01PM
		CS4W2				
		E309196-13				
		Reporting				
Analyte	Result	Limit	Dilution	n Prepared	Analyzed	Notes
Volatile Organics by EPA 8021B	mg/kg	mg/kg	Ana	alyst: IY		Batch: 2339037
Benzene	ND	0.0250	1	09/27/23	09/27/23	
Ethylbenzene	ND	0.0250	1	09/27/23	09/27/23	
Toluene	ND	0.0250	1	09/27/23	09/27/23	
p-Xylene	ND	0.0250	1	09/27/23	09/27/23	
o,m-Xylene	ND	0.0500	1	09/27/23	09/27/23	
Total Xylenes	ND	0.0250	1	09/27/23	09/27/23	
Surrogate: 4-Bromochlorobenzene-PID		94.1 %	70-130	09/27/23	09/27/23	
Nonhalogenated Organics by EPA 8015D - GRO	mg/kg	mg/kg	Ana	alyst: IY		Batch: 2339037
Gasoline Range Organics (C6-C10)	ND	20.0	1	09/27/23	09/27/23	
Surrogate: 1-Chloro-4-fluorobenzene-FID		95.0 %	70-130	09/27/23	09/27/23	
Nonhalogenated Organics by EPA 8015D - DRO/ORO	mg/kg	mg/kg	Ana	alyst: KM		Batch: 2339040
Diesel Range Organics (C10-C28)	ND	25.0	1	09/27/23	09/27/23	
Dil Range Organics (C28-C36)	ND	50.0	1	09/27/23	09/27/23	
Surrogate: n-Nonane		109 %	50-200	09/27/23	09/27/23	
Anions by EPA 300.0/9056A	mg/kg	mg/kg	Ana	alyst: RAS		Batch: 2339031
Chloride	ND	20.0	1	09/27/23	09/27/23	



Sample Data

	Da	ample D	ata			
Pima Environmental Services-Carlsbad	Project Name:	Jone	es Federal B #3			
PO Box 247	Project Numbe	er: 010	58-0007			Reported:
Plains TX, 79355-0247	Project Manag	ger: Tom	n Bynum			9/28/2023 1:48:01PM
		CS4W3				
		E309196-14				
		Reporting				
Analyte	Result	Limit	Dilution	Prepared	Analyzed	Notes
Volatile Organics by EPA 8021B	mg/kg	mg/kg	Analy	vst: IY		Batch: 2339037
Benzene	ND	0.0250	1	09/27/23	09/27/23	
Ethylbenzene	ND	0.0250	1	09/27/23	09/27/23	
Toluene	ND	0.0250	1	09/27/23	09/27/23	
o-Xylene	ND	0.0250	1	09/27/23	09/27/23	
p,m-Xylene	ND	0.0500	1	09/27/23	09/27/23	
Total Xylenes	ND	0.0250	1	09/27/23	09/27/23	
Surrogate: 4-Bromochlorobenzene-PID		96.0 %	70-130	09/27/23	09/27/23	
Nonhalogenated Organics by EPA 8015D - GRO	mg/kg	mg/kg	Analy	/st: IY		Batch: 2339037
Gasoline Range Organics (C6-C10)	ND	20.0	1	09/27/23	09/27/23	
Surrogate: 1-Chloro-4-fluorobenzene-FID		93.2 %	70-130	09/27/23	09/27/23	
Nonhalogenated Organics by EPA 8015D - DRO/ORO	mg/kg	mg/kg	Analy	vst: KM		Batch: 2339040
Diesel Range Organics (C10-C28)	ND	25.0	1	09/27/23	09/27/23	
Dil Range Organics (C28-C36)	ND	50.0	1	09/27/23	09/27/23	
Surrogate: n-Nonane		104 %	50-200	09/27/23	09/27/23	
Anions by EPA 300.0/9056A	mg/kg	mg/kg	Analy	vst: RAS		Batch: 2339031
Chloride	ND	20.0	1	09/27/23	09/27/23	



Sample Data

	3	ample D	ata			
Pima Environmental Services-Carlsbad	Project Name:	Jone	es Federal B #3			
PO Box 247	Project Numb	er: 010	58-0007			Reported:
Plains TX, 79355-0247	Project Manag	ger: Tom	Bynum			9/28/2023 1:48:01PM
		CS4W4				
		E309196-15				
		Reporting				
Analyte	Result	Limit	Dilution	Prepared	Analyzed	Notes
Volatile Organics by EPA 8021B	mg/kg	mg/kg	Analy	st: IY		Batch: 2339037
Benzene	ND	0.0250	1	09/27/23	09/27/23	
Ethylbenzene	ND	0.0250	1	09/27/23	09/27/23	
Toluene	ND	0.0250	1	09/27/23	09/27/23	
p-Xylene	ND	0.0250	1	09/27/23	09/27/23	
p,m-Xylene	ND	0.0500	1	09/27/23	09/27/23	
Fotal Xylenes	ND	0.0250	1	09/27/23	09/27/23	
Surrogate: 4-Bromochlorobenzene-PID		93.7 %	70-130	09/27/23	09/27/23	
Nonhalogenated Organics by EPA 8015D - GRO	mg/kg	mg/kg	Analy	st: IY		Batch: 2339037
Gasoline Range Organics (C6-C10)	ND	20.0	1	09/27/23	09/27/23	
Surrogate: 1-Chloro-4-fluorobenzene-FID		93.4 %	70-130	09/27/23	09/27/23	
Nonhalogenated Organics by EPA 8015D - DRO/ORO	mg/kg	mg/kg	Analy	st: KM		Batch: 2339040
Diesel Range Organics (C10-C28)	ND	25.0	1	09/27/23	09/27/23	
Dil Range Organics (C28-C36)	ND	50.0	1	09/27/23	09/27/23	
Surrogate: n-Nonane		106 %	50-200	09/27/23	09/27/23	
Anions by EPA 300.0/9056A	mg/kg	mg/kg	Analy	st: RAS		Batch: 2339031
Chloride	ND	20.0	1	09/27/23	09/27/23	



QC Summary Data

		$\mathbf{z} \in \mathbb{R}$		ary Dav					
Pima Environmental Services-Carlsbad PO Box 247 Plains TX, 79355-0247		Project Name: Project Number: Project Manager:	0	ones Federal B 1058-0007 om Bynum	s #3				Reported: 9/28/2023 1:48:01PM
		Volatile O		by EPA 802	21B				Analyst: RKS
Analyte		Reporting	Spike	Source		Rec		RPD	
1 mary to	Result	Limit	Level	Result	Rec	Limits	RPD	Limit	
	mg/kg	mg/kg	mg/kg	mg/kg	%	%	%	%	Notes
Blank (2339037-BLK1)							Prepared: 0	9/27/23	Analyzed: 09/27/23
Benzene	ND	0.0250							
Ethylbenzene	ND	0.0250							
Toluene	ND	0.0250							
o-Xylene	ND	0.0250							
p,m-Xylene	ND	0.0500							
Total Xylenes	ND	0.0250							
Surrogate: 4-Bromochlorobenzene-PID	7.46		8.00		93.3	70-130			
LCS (2339037-BS1)							Prepared: 0	9/27/23	Analyzed: 09/27/23
Benzene	4.45	0.0250	5.00		88.9	70-130			
Ethylbenzene	4.29	0.0250	5.00		85.8	70-130			
Toluene	4.46	0.0250	5.00		89.1	70-130			
o-Xylene	4.43	0.0250	5.00		88.6	70-130			
p,m-Xylene	8.91	0.0500	10.0		89.1	70-130			
Total Xylenes	13.3	0.0250	15.0		88.9	70-130			
Surrogate: 4-Bromochlorobenzene-PID	7.49		8.00		93.6	70-130			
Matrix Spike (2339037-MS1)				Source:	E309196-	07	Prepared: 0	9/27/23	Analyzed: 09/27/23
Benzene	4.54	0.0250	5.00	ND	90.8	54-133			
Ethylbenzene	4.38	0.0250	5.00	ND	87.6	61-133			
Toluene	4.55	0.0250	5.00	ND	90.9	61-130			
o-Xylene	4.52	0.0250	5.00	ND	90.4	63-131			
p,m-Xylene	9.09	0.0500	10.0	ND	90.9	63-131			
Total Xylenes	13.6	0.0250	15.0	ND	90.7	63-131			
Surrogate: 4-Bromochlorobenzene-PID	7.56		8.00		94.5	70-130			
Matrix Spike Dup (2339037-MSD1)				Source:	E309196-	07	Prepared: 0	9/27/23	Analyzed: 09/27/23
Benzene	4.67	0.0250	5.00	ND	93.4	54-133	2.84	20	
Ethylbenzene	4.50	0.0250	5.00	ND	90.0	61-133	2.71	20	
Toluene	4.67	0.0250	5.00	ND	93.5	61-130	2.73	20	
Toluene				ND		63-131	2.55	20	
	4.64	0.0250	5.00	ND	92.7	05-151	2.00	20	
onzylene p.m-Xylene	4.64 9.34	0.0250 0.0500	5.00 10.0	ND	92.7 93.4	63-131	2.73	20	
o-Xylene									



QC Summary Data

		$\chi \circ \sim$		J					
Pima Environmental Services-Carlsbac PO Box 247	1	Project Name: Project Number:		Jones Federal B 01058-0007	#3				Reported:
Plains TX, 79355-0247		Project Manager:		Tom Bynum					9/28/2023 1:48:01PM
	No	onhalogenated C	Organic	s by EPA 801	5D - G	RO			Analyst: RKS
Analyte	Result	Reporting Limit	Spike Level	Source Result	Rec	Rec Limits	RPD	RPD Limit	
	mg/kg	mg/kg	mg/kg	mg/kg	%	%	%	%	Notes
Blank (2339037-BLK1)							Prepared: 0	9/27/23 A	Analyzed: 09/27/23
Gasoline Range Organics (C6-C10)	ND	20.0							
Surrogate: 1-Chloro-4-fluorobenzene-FID	6.97		8.00		87.2	70-130			
LCS (2339037-BS2)							Prepared: 0	9/27/23 A	Analyzed: 09/27/23
Gasoline Range Organics (C6-C10)	44.6	20.0	50.0		89.1	70-130			
Surrogate: 1-Chloro-4-fluorobenzene-FID	7.06		8.00		88.3	70-130			
Matrix Spike (2339037-MS2)				Source: I	E 309196 -	07	Prepared: 0	9/27/23 A	Analyzed: 09/27/23
Gasoline Range Organics (C6-C10)	44.2	20.0	50.0	ND	88.4	70-130			
Surrogate: 1-Chloro-4-fluorobenzene-FID	7.07		8.00		88.4	70-130			
Matrix Spike Dup (2339037-MSD2)				Source: I	E 3 09196-	07	Prepared: 0	9/27/23 A	Analyzed: 09/27/23
Gasoline Range Organics (C6-C10)	44.2	20.0	50.0	ND	88.4	70-130	0.0328	20	
Surrogate: 1-Chloro-4-fluorobenzene-FID	7.05		8.00		88.2	70-130			



QC Summary Data

		QC D	umm	ary Data	L					
Pima Environmental Services-Carlsbad PO Box 247 Plains TX, 79355-0247	Ι	Project Name: Project Number: Project Manager:	0	ones Federal B 1058-0007 Com Bynum	#3				Reported 9/28/2023 1:48	
T MILO 171, 79555 62 17		ogenated Org		•	- DRO	/ORO			Analyst: KM	
		Schuttu OIE	,anics by	LINCOIGD	DRO				Analyst: KM	
alyte	Result	Reporting Limit	Spike Level	Source Result	Rec	Rec Limits	RPD	RPD Limit		
	mg/kg	mg/kg	mg/kg	mg/kg	%	%	%	%	Notes	
ank (2339040-BLK1)							Prepared: 0	9/27/23	Analyzed: 09/27	/23
sel Range Organics (C10-C28)	ND	25.0								
Range Organics (C28-C36)	ND	50.0								
rogate: n-Nonane	48.7		50.0		97.3	50-200				
CS (2339040-BS1)							Prepared: 0	9/27/23	Analyzed: 09/27	/23
sel Range Organics (C10-C28)	278	25.0	250		111	38-132				
rogate: n-Nonane	54.1		50.0		108	50-200				
ntrix Spike (2339040-MS1)				Source: I	E309196-	07	Prepared: 0	9/27/23	Analyzed: 09/27	/23
sel Range Organics (C10-C28)	247	25.0	250	ND	98.9	38-132				
rogate: n-Nonane	47.1		50.0		94.3	50-200				
atrix Spike Dup (2339040-MSD1)				Source: I	E 309196 -	07	Prepared: 0	9/27/23	Analyzed: 09/27	/23
sel Range Organics (C10-C28)	259	25.0	250	ND	104	38-132	4.73	20		
rogate: n-Nonane	47.7		50.0		95.4	50-200				
I Range Organics (C10-C28) gate: n-Nonane rix Spike Dup (2339040-MSD1) I Range Organics (C10-C28)	47.1		<i>50.0</i> 250	ND Source: I	98.9 <i>94.3</i> E 309196- 104	38-132 50-200 07 38-132	Prepared: 0	9/27/23		



QC Summary Data

		$\mathbf{x} \in \mathbf{v}$	•••••	, <u> </u>						
Pima Environmental Services-Carlsbac PO Box 247 Plains TX, 79355-0247	l	Project Name: Project Number: Project Manager		Jones Federal B 01058-0007 Tom Bynum	\$ #3				Reporte 9/28/2023 1:4	
		Anions	by EPA	300.0/9056	4				Analyst: RA	.S
Analyte	Result	Reporting Limit	Spike Level	Source Result	Rec	Rec Limits	RPD	RPD Limit		
	mg/kg	mg/kg	mg/kg	mg/kg	%	%	%	%	Note	es
Blank (2339031-BLK1)							Prepared: 0	9/27/23	Analyzed: 09/2	7/23
Chloride	ND	20.0								
LCS (2339031-BS1)							Prepared: 0	9/27/23	Analyzed: 09/2	7/23
Chloride	246	20.0	250		98.5	90-110				
Matrix Spike (2339031-MS1)				Source:	E309196-0)1	Prepared: 0	9/27/23	Analyzed: 09/2	7/23
Chloride	264	20.0	250	20.4	97.5	80-120				
Matrix Spike Dup (2339031-MSD1)				Source:	E309196-0)1	Prepared: 0	9/27/23	Analyzed: 09/2	7/23
Chloride	268	20.0	250	20.4	98.9	80-120	1.25	20		

QC Summary Report Comment:

Calculations are based off of the raw (non-rounded) data. However, for reporting purposes all QC data is rounded to three significant figures. Therefore, hand calculated values may differ slightly.



	Demition		
Pima Environmental Services-Carlsbad	Project Name:	Jones Federal B #3	
PO Box 247	Project Number:	01058-0007	Reported:
Plains TX, 79355-0247	Project Manager:	Tom Bynum	09/28/23 13:48

NR Not Reported

RPD Relative Percent Difference

DNI Did Not Ignite

Note (1): Methods marked with ** are non-accredited methods.

Note (2): Soil data is reported on an "as received" weight basis, unless reported otherwise.



Released to Imaging: 10/10/2024 7:50:04 AM

Client: P	ma Env	ironmen	tal Servi	ces	D. Bill To		1				se Or					TAT		EPA Program		
Project: Project N	Jon S	Tom Bi	eral	B # 5	Attention:		Lab	WO#	210	10	Job	Num	ber • 0007	1D	2D	3D	Standard	CWA	SDWA	
			ton Hwy.		City, State, Zip		<u> </u>	201	11	a	Analy	ysis ar	nd Method	1	-				RCRA	
City, State Phone: 5			M, 88240	0	Phone:													State		
Email: t			m		Email:	C 2	, 8015	8015		~		0.0		-			NM CO	State	TX	
Report di					Pima Project # 2 -		RO by	RO by	y 802	y 8260	6010	je 300		MN	¥		X			
Time Sampled	Date Sampled	Matrix	No. of Containers	Sample ID		Lab Number	DRO/ORO by 8015	GRO/DRO by 8015	BTEX by 8021	VOC by 8260	Metals 6010	Chloride 300.0		BGDOC	BGDOC			Remarks		
3:30	9/22	5	1	CS2-1	4'	1								X						
3:32	1	1		CS3-0		2								1						
3:39				C54-4		3								1						
3:43	-			CSZU		4								\parallel						
3:51		•		CSZW		5	-						~							
3:57			+			6	-							\parallel			-			
3:59	-			CS ZW		7	-	-	_		-			\parallel	-					
	-			CS ZW		1	-	-		_	-	-	-	\mathbb{H}	-					
1:05	_		1	CS 3W		8							- 1	4			_			
4:11				CS31	νZ	9				A		_								
4:16				CS 34		10														
Addition	al Instru	tions:			Billing #	7175443	3													
					am aware that tampering with or intention			ion,			1000						ived on ice the day t C on subsequent da		led or received	
Relinguishe	d by: (Sign	ature)	Date	may be grounds for leg	Sampled by: Received by: COD	Date Date	12	Time	200	1				L	ab Us	se Only	Contraction & Second			
Relinquishe	d by: (Sign	ature)	Date	Time	Received by: (Signature)	11/1 Date		Time			Rec	eivec	d on ice:	C	D N					
Relinquishe	d by: (Sign	ature)	Date	2623 16 Time	Received by signature)	MUL 1/26/	23	Time	50	9	<u>T1</u>			<u>T2</u>	-		<u></u> <u>T3</u>			
Kink	wh	2 Har	1 91	24/23 22	45 Carth 1	la 9.27	.23	7.	:00	7	AVO	G Ten	np °C	1		in the				
		d - Solid, Sg carded 30 c		Aqueous, O - Other		Containe	er Type	e: g - I	glass,	p-p	oly/p	lastic	, ag - ambe	er gla	iss, v -	VOA				

Project Information

Client: Pir	<u>na Envi</u>	ronment	tal Servic	ces	1	D Bill To				La	ab Use	e On	ly				TA	Т		EPA P	rogram
Project: j Project Ma	Tones	File	ral B	#3	Attention:	Devon	-	Lab	WO#	10	10	Job	Number	my	1D	2D	3D	Stand	lard	CWA	SDWA
Address: 5					Address: City, State, Z	ip		E-	209	17			sis and I		x	_		1	-		RCRA
City, State,					Phone:									T	2					1.	
Phone: 58 Email: to			~		Email:			3015	3015									NIA	1100	State	TX
Report due		aoii.coi			Pima Proje	ect # 121-53		O by 8	O by 8	8021	3260	010	300.0		MN	¥		X		OT AZ	
Time	Date Sampled	Matrix	No. of Containers	Sample ID			Lab	DRO/ORO by 8015	GRO/DRO by 8015	BTEX by 8021	VOC by 8260	Metals 6010	Chloride 300.0		BGDOC	BGDOC		~		Remarks	5
	9/22	5	-1	C 53W	ч		Number	ā	0	8	×	Σ	5		X	ä				-	
	1/20	T	1		1		11	-		<u> </u>				-	1			-			
4:27				CS4W	1		12								1			_			
4:33				C54W	Z		13														
4:38				CSHW	3		14								1						
4:43	L	1	L	COLLI	Ú U		15														
-			-	COTW	7		15	-		-				-	-	1		-			
			-				-				<u>, , , , , , , , , , , , , , , , , , , </u>	_	1								
							1														
		1		÷				-	1	1											
	_						-	-	-			-		-	-	-					
						A			-				T								
Additiona	I Instruc	tions:				Billing # 2	2075	541	43	3											
				icity of this sample. I am nay be grounds for legal :		ng with or interitionally mislabe Sampled by:	lling the sample	locati	on,				es requiring d in ice at ar							they are samp ays.	pled or receive
Relinquished	hv: (Signa	ature)	Date	Time	Received	by: (Signature)	Date	12	Time								se On	ly			
Relinquished	t by: (Signa	Adam		26/23 1:0		by: (Signature)	9-26; Date	r	Time	00		Rec	eived or	n ice:	0	DIN	1				
Mich	ille	Jeury.	1 9-0	2623 Time	5 KM	hope of All	9/261	23	16	50	2	<u>T1</u>			<u>T2</u>			<u></u>		_	
Relinquished		ature)	Date	126/23 ZZL	15 Received	by: (Signature)	Date 9.27.	12	Time	Di	>	AVO	6 Temp	. 4							
1. 1. 10		- Solid, Sg -		queous, O - Other	- aue	with	Containe	r Type		-	1 2				er gla	155, V	- VOA				
						ments are made. Hazardou . The liability of the laborato	s samples will	be ret	turned	i to cl	ient or	disp	osed of at					eport for	the an	alysis of th	e above

Page ____ Z of ___ Z

Page 154 of 162

Envirotech Analytical Laboratory

Sample Receipt Checklist (SRC)

Client:	Pima Environmental Services-Carlsbad	Date Received:	09/27/23	07:00	Work Order ID:	E309196
Phone:	(575) 631-6977 E	Date Logged In:	09/26/23	15:03	Logged In By:	Caitlin Mars
Email:		Due Date:	09/27/23	17:00 (0 day TAT)		
Chain o	of Custody (COC)					
1. Does	the sample ID match the COC?		Yes			
2. Does	the number of samples per sampling site location match	the COC	Yes			
3. Were	samples dropped off by client or carrier?		Yes	Carrier: Courier		
4. Was t	he COC complete, i.e., signatures, dates/times, requeste	d analyses?	Yes			
5. Were	all samples received within holding time? Note: Analysis, such as pH which should be conducted in th i.e, 15 minute hold time, are not included in this disucssion.		Yes		Commen	ts/Resolution
Sample	<u>Turn Around Time (TAT)</u>					
6. Did tl	he COC indicate standard TAT, or Expedited TAT?		Yes			
Sample	Cooler					
7. Was a	a sample cooler received?		Yes			
8. If yes	, was cooler received in good condition?		Yes			
9. Was t	he sample(s) received intact, i.e., not broken?		Yes			
10. Wer	e custody/security seals present?		No			
11. If ye	es, were custody/security seals intact?		NA			
12. Was 1	the sample received on ice? If yes, the recorded temp is 4°C, i.e. Note: Thermal preservation is not required, if samples are re- minutes of sampling		Yes			
13. If no	visible ice, record the temperature. Actual sample te	mperature: 4°	с			
	Container	1				
	aqueous VOC samples present?		No			
	VOC samples collected in VOA Vials?		NA			
	he head space less than 6-8 mm (pea sized or less)?		NA			
	a trip blank (TB) included for VOC analyses?		NA			
17. Was						
			Yes			
18. Are	non-VOC samples collected in the correct containers?	s collected?	Yes Yes			
18. Are 19. Is the	non-VOC samples collected in the correct containers? e appropriate volume/weight or number of sample container	rs collected?				
18. Are 19. Is the Field La	non-VOC samples collected in the correct containers? e appropriate volume/weight or number of sample container					
18. Are 19. Is the Field La 20. Were	non-VOC samples collected in the correct containers? e appropriate volume/weight or number of sample container abel e field sample labels filled out with the minimum inform Sample ID?					
18. Are 19. Is the <u>Field L</u> 20. Were	non-VOC samples collected in the correct containers? e appropriate volume/weight or number of sample container abel e field sample labels filled out with the minimum inform Sample ID? Date/Time Collected?		Yes Yes Yes			
 18. Are 19. Is the Field La 20. Were 	non-VOC samples collected in the correct containers? e appropriate volume/weight or number of sample container abel e field sample labels filled out with the minimum inform Sample ID? Date/Time Collected? Collectors name?		Yes Yes			
 18. Are 19. Is the Field La 20. Were 	non-VOC samples collected in the correct containers? e appropriate volume/weight or number of sample container abel e field sample labels filled out with the minimum inform Sample ID? Date/Time Collected? Collectors name? Preservation	nation:	Yes Yes Yes No			
 18. Are 19. Is the Field La 20. Were Sample 21. Does 	non-VOC samples collected in the correct containers? e appropriate volume/weight or number of sample container abel e field sample labels filled out with the minimum inform Sample ID? Date/Time Collected? Collectors name? <u>Preservation</u> s the COC or field labels indicate the samples were pres	nation:	Yes Yes No No			
 Are Is the Field La Were Sample Does Are 	non-VOC samples collected in the correct containers? e appropriate volume/weight or number of sample container abel e field sample labels filled out with the minimum inform Sample ID? Date/Time Collected? Collectors name? <u>Preservation</u> s the COC or field labels indicate the samples were press sample(s) correctly preserved?	nation: erved?	Yes Yes No No NA			
 Are Is the Field La Were Were Sample Doe: Are Is la 	non-VOC samples collected in the correct containers? e appropriate volume/weight or number of sample container abel e field sample labels filled out with the minimum inform Sample ID? Date/Time Collected? Collectors name? <u>Preservation</u> s the COC or field labels indicate the samples were press sample(s) correctly preserved? b filteration required and/or requested for dissolved met	nation: erved?	Yes Yes No No			
 Are Is the Field La Were Sample Doce Doce Are Is la Multiph 	non-VOC samples collected in the correct containers? e appropriate volume/weight or number of sample container abel e field sample labels filled out with the minimum inform Sample ID? Date/Time Collected? Collectors name? <u>Preservation</u> s the COC or field labels indicate the samples were press sample(s) correctly preserved? b filteration required and/or requested for dissolved met mase Sample Matrix	nation: erved? als?	Yes Yes No No NA No			
 Are Is the Field La Were Were Sample Doce Are Is la Multiph Doce 	non-VOC samples collected in the correct containers? e appropriate volume/weight or number of sample container abel e field sample labels filled out with the minimum inform Sample ID? Date/Time Collected? Collectors name? <u>Preservation</u> s the COC or field labels indicate the samples were pres sample(s) correctly preserved? b filteration required and/or requested for dissolved met <u>nase Sample Matrix</u> s the sample have more than one phase, i.e., multiphase	nation: erved? als? ?	Yes Yes No No No No			
 Are Is the Field L: Wer Wer Wer Doe: Are Is la Multiph Doe: The 	non-VOC samples collected in the correct containers? e appropriate volume/weight or number of sample container abel e field sample labels filled out with the minimum inform Sample ID? Date/Time Collected? Collectors name? <u>Preservation</u> s the COC or field labels indicate the samples were press sample(s) correctly preserved? b filteration required and/or requested for dissolved met <u>nase Sample Matrix</u> s the sample have more than one phase, i.e., multiphase' es, does the COC specify which phase(s) is to be analyze	nation: erved? als? ?	Yes Yes No No NA No			
 Are Is the Field L: Wer Wer Wer Doe: Doe: Are Are Is la Multiph Doe: Ti ye Subcom 	non-VOC samples collected in the correct containers? e appropriate volume/weight or number of sample container abel e field sample labels filled out with the minimum inform Sample ID? Date/Time Collected? Collectors name? <u>Preservation</u> s the COC or field labels indicate the samples were press sample(s) correctly preserved? b filteration required and/or requested for dissolved met <u>hase Sample Matrix</u> s the sample have more than one phase, i.e., multiphase' es, does the COC specify which phase(s) is to be analyze <u>tract Laboratory</u>	nation: erved? als? ? ed?	Yes Yes No No No No NA			
 Are Is the Field La Were Were Sample Doe: Are Are Subcom Are 	non-VOC samples collected in the correct containers? e appropriate volume/weight or number of sample container abel e field sample labels filled out with the minimum inform Sample ID? Date/Time Collected? Collectors name? <u>Preservation</u> s the COC or field labels indicate the samples were press sample(s) correctly preserved? b filteration required and/or requested for dissolved met <u>nase Sample Matrix</u> s the sample have more than one phase, i.e., multiphase' es, does the COC specify which phase(s) is to be analyze	nation: erved? als? ? ed?	Yes Yes No No No No	Subcontract Lab: NA		

Signature of client authorizing changes to the COC or sample disposition.



•

811 S. First St., Artesia, NM 88210 Phone:(575) 748-1283 Fax:(575) 748-9720

District III

1000 Rio Brazos Rd., Aztec, NM 87410 Phone:(505) 334-6178 Fax:(505) 334-6170

District IV 1220 S. St Francis Dr., Santa Fe, NM 87505 Phone:(505) 476-3470 Fax:(505) 476-3462

State of New Mexico Energy, Minerals and Natural Resources Oil Conservation Division 1220 S. St Francis Dr. Santa Fe, NM 87505

QUESTIONS

Action 391403

QUESTIONS	
Operator:	OGRID:
DEVON ENERGY PRODUCTION COMPANY, LP	6137
333 West Sheridan Ave.	Action Number:
Oklahoma City, OK 73102	391403
	Action Type:
	[C-141] Site Char./Remediation Plan C-141 (C-141-v-Plan)

QUESTIONS

Prerequisites	
Incident ID (n#)	nMLB1129240104
Incident Name	NMLB1129240104 JONES FEDERAL B #3 @ 30-015-10394
Incident Type	Oil Release
Incident Status	Remediation Plan Received
Incident Well	[30-015-10394] JONES FEDERAL B #003

Location of Release Source

Please answer all the questions in this group.	
Site Name	JONES FEDERAL B #3
Date Release Discovered	10/01/2011
Surface Owner	Federal

Incident Details

Please answer all the questions in this group.	
Incident Type	Oil Release
Did this release result in a fire or is the result of a fire	No
Did this release result in any injuries	No
Has this release reached or does it have a reasonable probability of reaching a watercourse	No
Has this release endangered or does it have a reasonable probability of endangering public health	No
Has this release substantially damaged or will it substantially damage property or the environment	No
Is this release of a volume that is or may with reasonable probability be detrimental to fresh water	No

Nature and Volume of Release

Material(s) released, please answer all that apply below. Any calculations or specific justifications for	r the volumes provided should be attached to the follow-up C-141 submission.
Crude Oil Released (bbls) Details	Cause: Equipment Failure Separator Crude Oil Released: 32 BBL Recovered: 24 BBL Lost: 8 BBL.
Produced Water Released (bbls) Details	Not answered.
Is the concentration of chloride in the produced water >10,000 mg/l	Not answered.
Condensate Released (bbls) Details	Not answered.
Natural Gas Vented (Mcf) Details	Not answered.
Natural Gas Flared (Mcf) Details	Not answered.
Other Released Details	Not answered.
Are there additional details for the questions above (i.e. any answer containing Other, Specify, Unknown, and/or Fire, or any negative lost amounts)	Not answered.

811 S. First St., Artesia, NM 88210 Phone:(575) 748-1283 Fax:(575) 748-9720

District III

1000 Rio Brazos Rd., Aztec, NM 87410 Phone:(505) 334-6178 Fax:(505) 334-6170

District IV 1220 S. St Francis Dr., Santa Fe, NM 87505 Phone:(505) 476-3470 Fax:(505) 476-3462

State of New Mexico Energy, Minerals and Natural Resources Oil Conservation Division 1220 S. St Francis Dr. Santa Fe, NM 87505

QUESTIONS, Page 2

Action 391403

QUESTIONS (continued)		
Operator:	OGRID:	
DEVON ENERGY PRODUCTION COMPANY, LP	6137	
333 West Sheridan Ave.	Action Number:	
Oklahoma City, OK 73102	391403	
	Action Type:	
	[C-141] Site Char./Remediation Plan C-141 (C-141-v-Plan)	

QUESTIONS

Nature and Volume of Release (continued)	
Is this a gas only submission (i.e. only significant Mcf values reported)	No, according to supplied volumes this does not appear to be a "gas only" report.
Was this a major release as defined by Subsection A of 19.15.29.7 NMAC	Yes
Reasons why this would be considered a submission for a notification of a major release	From paragraph A. "Major release" determine using: (1) an unauthorized release of a volume, excluding gases, of 25 barrels or more.
With the implementation of the 19.15.27 NMAC (05/25/2021), venting and/or flaring of natural gas (i.e. gas only) are to be submitted on the C-129 form.	

Initial Response	
The responsible party must undertake the following actions immediately unless they could create a s	afety hazard that would result in injury.
The source of the release has been stopped	True
The impacted area has been secured to protect human health and the environment	True
Released materials have been contained via the use of berms or dikes, absorbent pads, or other containment devices	True
All free liquids and recoverable materials have been removed and managed appropriately	True
If all the actions described above have not been undertaken, explain why	Not answered.
	ation immediately after discovery of a release. If remediation has begun, please prepare and attach a narrative of ted or if the release occurred within a lined containment area (see Subparagraph (a) of Paragraph (5) of valuation in the follow-up C-141 submission.
to report and/or file certain release notifications and perform corrective actions for relea the OCD does not relieve the operator of liability should their operations have failed to a	knowledge and understand that pursuant to OCD rules and regulations all operators are required asses which may endanger public health or the environment. The acceptance of a C-141 report by adequately investigate and remediate contamination that pose a threat to groundwater, surface t does not relieve the operator of responsibility for compliance with any other federal, state, or
I hereby agree and sign off to the above statement	Name: Dale Woodall Title: EHS Professional Email: Dale Woodall@dvn.com

Date: 10/09/2024

811 S. First St., Artesia, NM 88210 Phone:(575) 748-1283 Fax:(575) 748-9720

District III

1000 Rio Brazos Rd., Aztec, NM 87410 Phone:(505) 334-6178 Fax:(505) 334-6170

District IV 1220 S. St Francis Dr., Santa Fe, NM 87505 Phone:(505) 476-3470 Fax:(505) 476-3462

State of New Mexico Energy, Minerals and Natural Resources Oil Conservation Division 1220 S. St Francis Dr. Santa Fe, NM 87505

Page 158 of 162

QUESTIONS, Page 3

Action 391403

QUESTIONS (continued)	
Operator:	OGRID:
DEVON ENERGY PRODUCTION COMPANY, LP	6137
333 West Sheridan Ave.	Action Number:
Oklahoma City, OK 73102	391403
	Action Type:
	[C-141] Site Char./Remediation Plan C-141 (C-141-v-Plan)

QUESTIONS

Site Characterization

Please answer all the questions in this group (only required when seeking remediation plan approval and beyond). This information must be provided to the appropriate district office no later than 90 days after the release discovery date.

What is the shallowest depth to groundwater beneath the area affected by the release in feet below ground surface (ft bgs)	Between 26 and 50 (ft.)
What method was used to determine the depth to ground water	NM OSE iWaters Database Search
Did this release impact groundwater or surface water	No
What is the minimum distance, between the closest lateral extents of the release and the following surface areas:	
A continuously flowing watercourse or any other significant watercourse	Greater than 5 (mi.)
Any lakebed, sinkhole, or playa lake (measured from the ordinary high-water mark)	Between 1 and 5 (mi.)
An occupied permanent residence, school, hospital, institution, or church	Greater than 5 (mi.)
A spring or a private domestic fresh water well used by less than five households for domestic or stock watering purposes	Greater than 5 (mi.)
Any other fresh water well or spring	Between 1 and 5 (mi.)
Incorporated municipal boundaries or a defined municipal fresh water well field	Greater than 5 (mi.)
A wetland	Greater than 5 (mi.)
A subsurface mine	Greater than 5 (mi.)
An (non-karst) unstable area	Greater than 5 (mi.)
Categorize the risk of this well / site being in a karst geology	Low
A 100-year floodplain	Greater than 5 (mi.)
Did the release impact areas not on an exploration, development, production, or storage site	Νο

Remediation Plan

		o the appropriate district office no later than 90 days after the release discovery date.
lease answer all the questions the	at apply or are indicated. This information must be provided t	
Requesting a remediation p	plan approval with this submission	Yes
ttach a comprehensive report der	monstrating the lateral and vertical extents of soil contamination	on associated with the release have been determined, pursuant to 19.15.29.11 NMAC and 19.15.29.13 NMAC.
Have the lateral and vertical	l extents of contamination been fully delineated	Yes
Was this release entirely co	ontained within a lined containment area	No
oil Contamination Sampling	: (Provide the highest observable value for each, in n	nilligrams per kilograms.)
Chloride	(EPA 300.0 or SM4500 CI B)	3000
TPH (GRO+DRO+MRO)	(EPA SW-846 Method 8015M)	10266
GRO+DRO	(EPA SW-846 Method 8015M)	15200
BTEX	(EPA SW-846 Method 8021B or 8260B)	77.5
0.2.0	· · · · · · · · · · · · · · · · · · ·	11.5
Benzene	(EPA SW-846 Method 8021B or 8260B)	0.4
Benzene Per Subsection B of 19.15.29.11 N		0.4
Benzene Per Subsection B of 19.15.29.11 N rhich includes the anticipated time	, IMAC unless the site characterization report includes complete	0.4
Benzene Per Subsection B of 19.15.29.11 N which includes the anticipated time On what estimated date will	IMAC unless the site characterization report includes complete elines for beginning and completing the remediation.	0.4 ed efforts at remediation, the report must include a proposed remediation plan in accordance with 19.15.29.12 NM
Benzene Per Subsection B of 19.15.29.11 N which includes the anticipated time On what estimated date will	IMAC unless the site characterization report includes complete elines for beginning and completing the remediation. Il the remediation commence he final sampling or liner inspection occur	0.4 ed efforts at remediation, the report must include a proposed remediation plan in accordance with 19.15.29.12 NM 11/11/2024
Benzene Per Subsection B of 19.15.29.11 N which includes the anticipated time On what estimated date will On what date will (or did) th On what date will (or was) t	IMAC unless the site characterization report includes complete elines for beginning and completing the remediation. Il the remediation commence he final sampling or liner inspection occur	0.4 ed efforts at remediation, the report must include a proposed remediation plan in accordance with 19.15.29.12 NM 11/11/2024 11/15/2024
Benzene Per Subsection B of 19.15.29.11 N which includes the anticipated time On what estimated date will On what date will (or did) th On what date will (or was) ti What is the estimated surfa	IMAC unless the site characterization report includes complete elines for beginning and completing the remediation. Il the remediation commence he final sampling or liner inspection occur the remediation complete(d)	0.4 ed efforts at remediation, the report must include a proposed remediation plan in accordance with 19.15.29.12 NM 11/11/2024 11/15/2024 12/01/2024
Benzene Per Subsection B of 19.15.29.11 N which includes the anticipated time On what estimated date will On what date will (or did) th On what date will (or was) th What is the estimated surfa What is the estimated volum	IMAC unless the site characterization report includes complete elines for beginning and completing the remediation. Il the remediation commence he final sampling or liner inspection occur the remediation complete(d) ice area (in square feet) that will be reclaimed	0.4 ed efforts at remediation, the report must include a proposed remediation plan in accordance with 19.15.29.12 NM 11/11/2024 11/15/2024 12/01/2024 200
Benzene Per Subsection B of 19.15.29.11 N which includes the anticipated time On what estimated date will On what date will (or did) th On what date will (or was) t What is the estimated surfa What is the estimated volun What is the estimated surfa	IMAC unless the site characterization report includes complete elines for beginning and completing the remediation. Il the remediation commence the final sampling or liner inspection occur the remediation complete(d) the remediation complete(d) the area (in square feet) that will be reclaimed me (in cubic yards) that will be reclaimed	0.4 ed efforts at remediation, the report must include a proposed remediation plan in accordance with 19.15.29.12 NM 11/11/2024 11/15/2024 12/01/2024 200 23

significantly deviate from the remediation plan proposed, then it should consult with the division to determine if another remediation plan submission is required

District I

1625 N. French Dr., Hobbs, NM 88240 Phone:(575) 393-6161 Fax:(575) 393-0720 District II

811 S. First St., Artesia, NM 88210 Phone:(575) 748-1283 Fax:(575) 748-9720

District III

1000 Rio Brazos Rd., Aztec, NM 87410 Phone:(505) 334-6178 Fax:(505) 334-6170

District IV 1220 S. St Francis Dr., Santa Fe, NM 87505 Phone:(505) 476-3470 Fax:(505) 476-3462

State of New Mexico Energy, Minerals and Natural Resources Oil Conservation Division 1220 S. St Francis Dr. Santa Fe, NM 87505

QUESTIONS, Page 4

Action 391403

QUESTIONS (continued)	
Operator:	OGRID:
DEVON ENERGY PRODUCTION COMPANY, LP	6137
333 West Sheridan Ave.	Action Number:
Oklahoma City, OK 73102	391403
	Action Type:
	[C-141] Site Char /Remediation Plan C-141 (C-141-v-Plan)

QUESTIONS

Remediation Plan (continued)

Please answer all the questions that apply or are indicated. This information must be provided to the appropriate district office no later than 90 days after the release discovery date This remediation will (or is expected to) utilize the following processes to remediate / reduce contaminants: (Select all answers below that apply.) (Ex Situ) Excavation and off-site disposal (i.e. dig and haul, hydrovac, etc.) Yes Which OCD approved facility will be used for off-site disposal R360 ARTESIA LLC LANDFARM [fEEM0112340644] OR which OCD approved well (API) will be used for off-site disposal Not answered. OR is the off-site disposal site, to be used, out-of-state Not answered. OR is the off-site disposal site, to be used, an NMED facility Not answered. (Ex Situ) Excavation and on-site remediation (i.e. On-Site Land Farms) Not answered (In Situ) Soil Vapor Extraction Not answered. (In Situ) Chemical processing (i.e. Soil Shredding, Potassium Permanganate, etc.) Not answered. (In Situ) Biological processing (i.e. Microbes / Fertilizer, etc.) Not answered. (In Situ) Physical processing (i.e. Soil Washing, Gypsum, Disking, etc.) Not answered. Ground Water Abatement pursuant to 19.15.30 NMAC Not answered. OTHER (Non-listed remedial process) Not answered. Per Subsection B of 19.15.29.11 NMAC unless the site characterization report includes completed efforts at remediation, the report must include a proposed remediation plan in accordance with 19.15.29.12 NMAC, which includes the anticipated timelines for beginning and completing the remediation I hereby certify that the information given above is true and complete to the best of my knowledge and understand that pursuant to OCD rules and regulations all operators are required to report and/or file certain release notifications and perform corrective actions for releases which may endanger public health or the environment. The acceptance of a C-141 report by the OCD does not relieve the operator of liability should their operations have failed to adequately investigate and remediate contamination that pose a threat to groundwater, surface water, human health or the environment. In addition, OCD acceptance of a C-141 report does not relieve the operator of responsibility for compliance with any other federal, state, or local laws and/or regulations. Name: Dale Woodall Title: EHS Professional I hereby agree and sign off to the above statement Email: Dale.Woodall@dvn.com

The OCD recognizes that proposed remediation measures may have to be minimally adjusted in accordance with the physical realities encountered during remediation. If the responsible party has any need to significantly deviate from the remediation plan proposed, then it should consult with the division to determine if another remediation plan submission is required

Date: 10/09/2024

811 S. First St., Artesia, NM 88210 Phone:(575) 748-1283 Fax:(575) 748-9720

District III

1000 Rio Brazos Rd., Aztec, NM 87410 Phone:(505) 334-6178 Fax:(505) 334-6170 District IV

1220 S. St Francis Dr., Santa Fe, NM 87505 Phone: (505) 476-3470 Fax: (505) 476-3462

State of New Mexico Energy, Minerals and Natural Resources Oil Conservation Division 1220 S. St Francis Dr. Santa Fe, NM 87505

QUESTIONS, Page 5

Action 391403

QUESTIONS (continued)		
Operator: DEVON ENERGY PRODUCTION COMPANY, LP	OGRID: 6137	
333 West Sheridan Ave. Oklahoma City, OK 73102	Action Number: 391403	
	Action Type: [C-141] Site Char./Remediation Plan C-141 (C-141-v-Plan)	
QUESTIONS		

Deferral Requests Only

Only answer the questions in this group if seeking a deferral upon approval this submission. Each of the following items must be confirmed as part of any request for deferral of remediation.				
Requesting a deferral of the remediation closure due date with the approval of this submission	No			

811 S. First St., Artesia, NM 88210 Phone:(575) 748-1283 Fax:(575) 748-9720

District III

1000 Rio Brazos Rd., Aztec, NM 87410 Phone:(505) 334-6178 Fax:(505) 334-6170 District IV

1220 S. St Francis Dr., Santa Fe, NM 87505 Phone:(505) 476-3470 Fax:(505) 476-3462

State of New Mexico Energy, Minerals and Natural Resources Oil Conservation Division 1220 S. St Francis Dr. Santa Fe, NM 87505

QUESTIONS, Page 6

Page 161 of 162

Action 391403

QUESTIONS (continued) Operator: OGRID: DEVON ENERGY PRODUCTION COMPANY, LP 6137 333 West Sheridan Ave. Action Number Oklahoma City, OK 73102 391403 Action Type: [C-141] Site Char./Remediation Plan C-141 (C-141-v-Plan)

QUESTIONS

ampling Event Information		
Last sampling notification (C-141N) recorded	369133	
Sampling date pursuant to Subparagraph (a) of Paragraph (1) of Subsection D of 19.15.29.12 NMAC	09/22/2023	
What was the (estimated) number of samples that were to be gathered	15	
What was the sampling surface area in square feet	2400	

Remediation Closure Request

Only answer the questions in this group if seeking remediation closure for this release because all remediation steps have been completed. Requesting a remediation closure approval with this submission No

811 S. First St., Artesia, NM 88210 Phone:(575) 748-1283 Fax:(575) 748-9720

District III

1000 Rio Brazos Rd., Aztec, NM 87410 Phone:(505) 334-6178 Fax:(505) 334-6170

District IV

1220 S. St Francis Dr., Santa Fe, NM 87505 Phone:(505) 476-3470 Fax:(505) 476-3462

State of New Mexico Energy, Minerals and Natural Resources Oil Conservation Division 1220 S. St Francis Dr. Santa Fe, NM 87505

CONDITIONS

Operator:	OGRID:
DEVON ENERGY PRODUCTION COMPANY, LP	6137
333 West Sheridan Ave.	Action Number:
Oklahoma City, OK 73102	391403
	Action Type:
	[C-141] Site Char./Remediation Plan C-141 (C-141-v-Plan)

CONDITIONS

oonbinone		
Created By	Condition	Condition Date
amaxwell	Work plan approved.	10/10/2024
amaxwell	Submit a report via the OCD permitting portal by December 6, 2024.	10/10/2024

Action 391403