Closure Report

INCIDENT ID#: nRM2018235623, nRM2023461379

	Site Description										
Site Name:	CEDAR CANYON 16-1										
Company:	Oxy USA, Inc.										
Legal Description:	U/L D, Section 16, T24S, R29E										
County:	Eddy County, NM										
GPS Coordinates:	N 32.223316 ,W-103.995515										

	Release Data
Date of Release:	6/10/2020,7/14/2020
Type of Release:	CRUDE OIL ,PRODUCED WATER
Source of Release:	GASKET FAILURE, 1/2" NPPLE ON WATER TRANSFER PUMP
Volume of Release:	7 BBLS,1BBLS / 7 BBS
Volume Recovered:	0 BBLS, 0BBLS /0BBLS

Remediation Specifications												
Remediation												
Parameters:	OXY excavate the spill area as depicted on the following site diagram. The leak area near SP1 - SP3, SP10, SP13, and SP16 (orange shade on diagram) was excavated to a depth of 1 foot. The leak area near SP4 (dark blue shade on diagram) was excavated to a defect. The leak area near SP8 and SP17 (purple shade on diagram) was excavated to a defect. The leak area near SP5 – SP7, SP9, SP11, SP12, SP14, and SP15 (white shade on diagram). OXY collected sidewall and confirmation samples every 400 square feet.											
Remediation Activities:	/29/24-10/9/24											
Plan Sent to OCD:												
OCD Approval of Plan:												
Plan Sent to BLM:												
BLM Approval of Plan:												

	Supporting Documentation
C-141, page 6	signed and included
Site Diagram	Google Earth map with excavation depths & confirmation sample points
Pictures	Remediation photos
Lab Summary/Analysis	Confirmation lab summary/analysis report for 10/7/24,10/8/24,10/9/24,10/162
Notifications	########

Request for Closure

Based on the completion of the remediation, OXY requests closure approval from the NMOCD.

Cliff Brunson, President of BBC International Inc.

12/11/2024

OXY, CEDAR CANYON16-1

SW 2

 N_{6}

BS 12

BS 11

BS 19

BS 13 BS 18 ASW 10

• BS 22

BS 31

SW 14 A BS 334SW 27

BS 16 BS 21 BS 25BS 29 B

BS 20 BS 24 0

SW 15

BS 23

S 3BS 4BS

BS 15

SW 17 🛆

SW 4

BS 5 BS 6

SW 8 🛆

SW 7

LEAK DATES :6/10/20, 7/14/20 EDDY COUNTY.NM ID# nRM2018235623.nRM2023461379

Received by OCD: 12/16/2024 9:51:58 AM

- Legend
 - 1' Excavation
 - 2' Excavation
 - 3' Excavation
- Bottom Confirmation Sample Points

Page 2 of 156

N

- 🍰 Leak Area 6-10-20
- 2 Leak Area 7-14-20
- Sidewall Confirmation Sample Points
- Zero Remedation

BS 38

BS 45

SW 22

BS 53

SW 19

BS 44

BS 47

BS-42-

4SW 26

SW 25

BS 46 •

BS 50

4SW 20

BS 51 BS 54 BS 5535 56

BS 48

SW 24

Google Earth

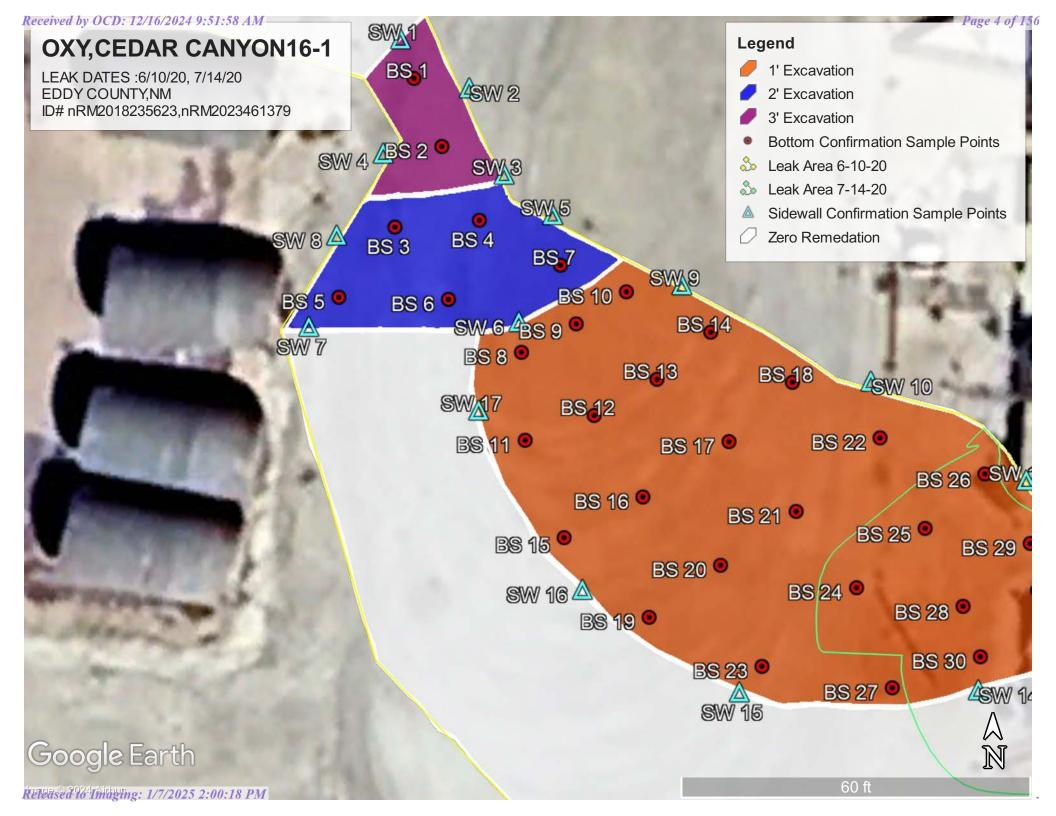
Keteased 984 Imaging: 1/7/2025 2:00:18 PM

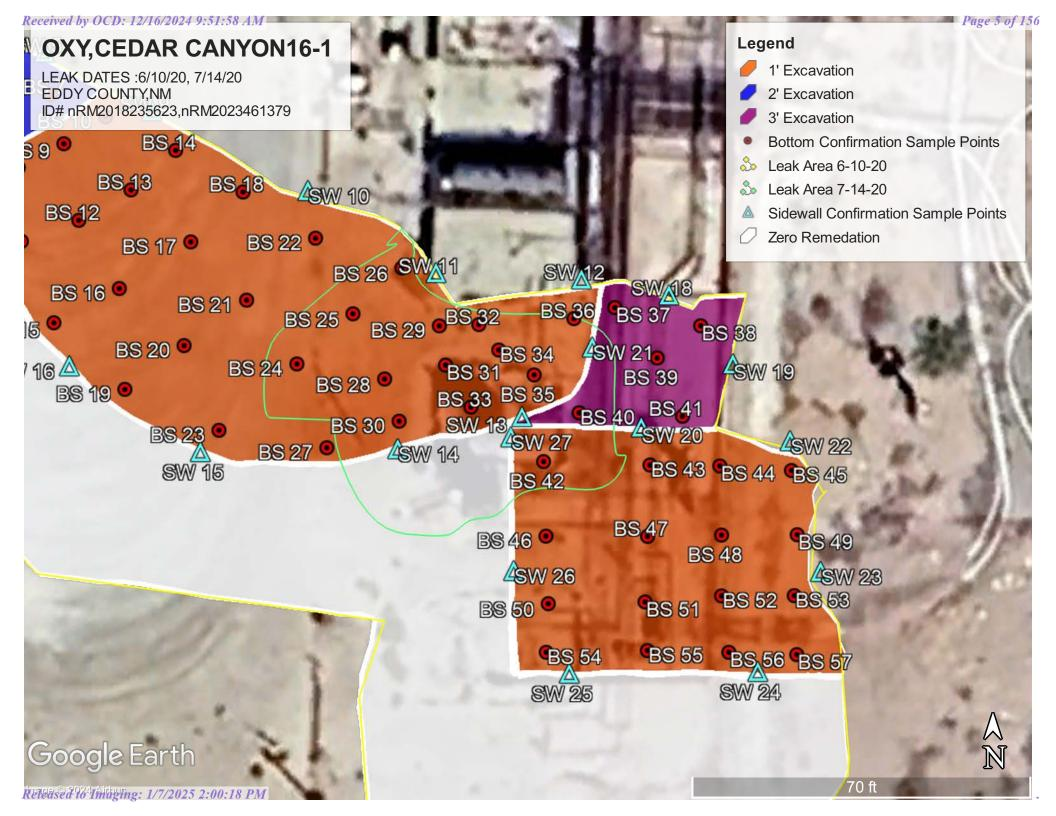
OXY,CEDAR CANYON16-1

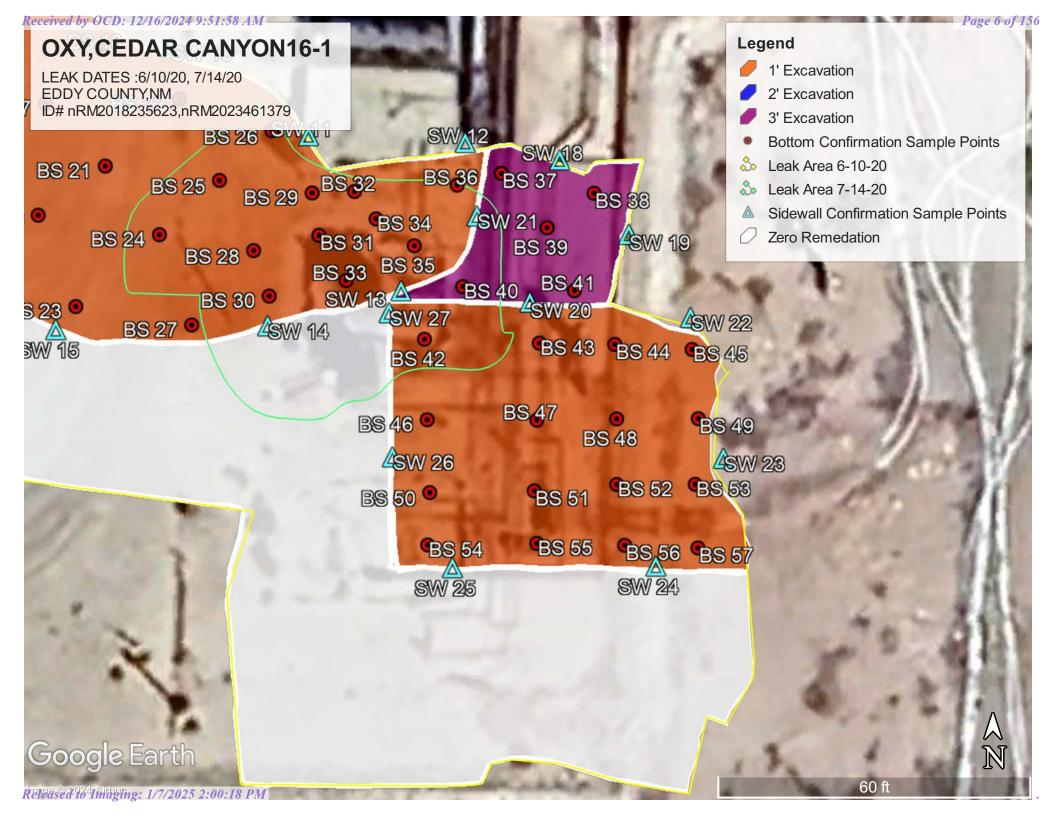
LEAK DATES :6/10/20, 7/14/20 EDDY COUNTY,NM ID# nRM2018235623,nRM2023461379

Page 3 of 156 Legend 1' Excavation 2' Excavation 3' Excavation **Bottom Confirmation Sample Points** 2 Leak Area 6-10-20 Leak Area 7-14-20 Sidewall Confirmation Sample Points ◬ Zero Remedation 4SW 2 SW3 SWA5 0 BS 4 BS₇7 SW/9 BS 10 • BS14 SW-6-85 9 •

SWA1 BS_1 SW 4 BS 2 0 BS 3 SW 8 🖄 BS 5 🔍 BS 6 🔍 SW 7 BS 8 0 BS13 BS18 SWA7 BS₁2 BS 11 • BS 17 • BS Google Earth BS 16 • BS 21 BS 15 • 70 ft Reteased 1241 mighting: 1/7/2025 2:00:18 P







OXY, CEDAR CANYON 16-1 (6/10/20,7/14/20) SAMPLE DATES 10/7/24 TO 10/09/24

BOTTOM SAMPLES POINTS

2000		
BS 1@3'	N 32.223591	W-103.995918
BS 2@3'	N 32.223558	W-103.995902
BS 3@2'	N 32.223520	W-103.995929
BS 4@2'	N 32.223523	W-103.995881
BS 5@2'	N 32.223487	W-103.995960
BS 6@2'	N 32.223486	W-103.995899
BS 7@2'	N 32.223502	W-103.995836
BS 8@1'	N 32.223461	W-103.995858
BS 9@1'	N 32.223474	W-103.995827
BS 10@1'	N 32.223489	W-103.995799
BS 11@1'	N 32.223419	W-103.995856
BS 12@1'	N 32.223431	W-103.995817
BS 13@1'	N 32.223448	W-103.995782
BS 14@1'	N 32.223470	W-103.995752
BS 15@1'	N 32.223373	W-103.995834
BS 16@1'	N 32.223392	W-103.995790
BS 17@1'	N 32.223418	W-103.995742
BS 18@1'	N 32.223446	W-103.995707
BS 19@1'	N 32.223335	W-103.995786
BS 20@1'	N 32.223360	W-103.995746
BS 21@1'	N 32.223386	W-103.995704
BS 22@1'	N 32.223420	W-103.995658
BS 23@1'	N 32.223312	W-103.995723
BS 24@1'	N 32.223350	W-103.995671
BS 25@1'	N 32.223378	W-103.995633
BS 26@1'	N 32.223403	W-103.995600
BS 27@1'	N 32.223302	W-103.995651
BS 28@1'	N 32.223341	W-103.995612
BS 29@1'	N 32.223371	W-103.995576
BS 30@1'	N 32.223317	W-103.955602
BS 31@1'	N 32.223349	W-103.995571
BS 32@1'	N 32.223371	W-103.995549
BS 33@1'	N 32.223325	W-103.995555
BS 34@1'	N 32.223357	W-103.995536
BS 35@1'	N 32.223343	W-103.995513
BS 36@1'	N 32.223375	W-103.995486
BS 37@3'	N 32.223381	W-103.995459
BS 38@3'	N 32.223371	W-103.995402
BS 39@3'	N 32.223353	W-103.995431
BS 40@3'	N 32.223322	W-103.995483
BS 41@3'	N 32.223320	W-103.995414

BC 12@1'	N 32.223295	W-103.995506
BS 43@1'		W-103.995436
-	N 32.223293	W-103.995438 W-103.995389
-	N 32.223292	W-103.995341
-		
-	N 32.223253	W-103.995505
BS 47@1'		W-103.995437
-	N 32.223253	W-103.995388
	N 32.223253	W-103.995337
-	N 32.223215	W-103.995503
-	N 32.223216	W-103.995439
_	N 32.223219	W-103.995388
_	N 32.223219	W-103.995339
-	N 32.223187	W-103.995505
BS 55@1'	N 32.223188	W-103.995437
BS 56@1'	N 32.223187	W-103.995383
BS 57@1'	N 32.223186	W-103.995337
SIDEWALL	SAMPLE POINTS	
SW 1	N 32.223609	W-103.995926
SW 2	N 32.223586	W-103.995887
SW 3	N 32.223544	W-103.995865
SW 4	N 32.223555	W-103.995935
SW 5	N 32.223525	W-103.995841
SW 6	N 32.223475	W-103.995859
SW 7	N 32.223473	W-103.995977
SW 8	N 32.223516	W-103.995962
SW 9	N 32.223492	W-103.995768
SW 10	N 32.223446	W-103.995664
SW 11	N 32.223400	W-103.995578
SW 12	N 32.223396	W-103.995482
SW 13	N 32.223319	W-103.995521
SW 14	N 32.223031	W-103.995604
SW 15	N 32.223299	W-103.995736
SW 16	N 32.223348	W-103.995824
SW 17	N 32.223433	W-103.995882
SW 18	N 32.223388	W-103.995424
SW 19	N 32.223349	W-103.995381
SW 20	N 32.223313	W-103.995442
SW 21	N 32.223358	W-103.995475
SW 22	N 32.223306	W-103.995343
SW 23	N 32.223232	W-103.995322
SW 24	N 32.223175	W-103.995364
SW 24 SW 25	N 32.223175	W-103.995490
SW 26	N 32.223233	W-103.995527
SW 20 SW 27	N 32.223233	W-103.995527 W-103.995529
500 27	11 32.223300	M-103'990079

	Sample ID	BS 1@'	BS 2@3'	BS 3@2'	BS 4@2'	BS 5@2'	BS 6@2'	BS 7@2'	BS 8@1'	BS 9@1'	BS 10@1'	BS 11@1'	BS 12@1'	BS 13@1'	BS 14@1'	BS 15@1'	BS 16@1'	BS 17@1'	BS 18@1'
Analyte	Date	10/7/24	10/7/24	10/7/24	10/7/24	10/7/24	10/7/24	10/7/24	10/7/24	10/7/24	10/7/24	10/7/24	10/7/24	10/7/24	10/7/24	10/7/24	10/7/24	10/7/24	10/7/24
		mg/kg	mg/kg	mg/kg	mg/kg	mg/kg	mg/kg	mg/kg	mg/kg	mg/kg									
Benzene		<0.050	<0.050	<0.050	<0.050	<0.050	<0.050	<0.050	<0.050	<0.050	<0.050	<0.050	<0.050	<0.050	<0.050	<0.050	<0.050	<0.050	<0.050
Toluene		<0.050	<0.050	<0.050	<0.050	<0.050	<0.050	<0.050	<0.050	<0.050	<0.050	<0.050	<0.050	<0.050	<0.050	<0.050	<0.050	<0.050	<0.050
Ethylbenzene		<0.050	<0.050	<0.050	<0.050	<0.050	<0.050	<0.050	<0.050	<0.050	<0.050	<0.050	<0.050	<0.050	< 0.050	<0.050	<0.050	<0.050	<0.050
Total Xylenes		<0.150	<0.150	<0.150	<0.150	<0.150	<0.150	<0.150	<0.150	<0.150	<0.150	<0.150	<0.150	<0.150	<0.150	<0.150	<0.150	<0.150	<0.150
Total BTEX		<0.300	<0.300	<0.300	<0.300	<0.300	<0.300	<0.300	<0.300	< 0.300	<0.300	<0.300	<0.300	<0.300	<0.300	< 0.300	<0.300	<0.300	<0.300
Chloride		640	80.0	64.0	80.0	80.0	80.0	80.0	80.0	80.0	112.0	64.0	64.0	96.0	96.0	144.0	80.0	80.0	80.0
GRO		<10.0	<10.0	<10.0	<10.0	<10.0	<10.0	<10.0	<10.0	<10.0	<10.0	<10.0	<10.0	<10.0	<10.0	<10.0	<10.0	<10.0	<10.0
DRO		<10.0	<10.0	<10.0	<10.0	<10.0	<10.0	<10.0	<10.0	<10.0	<10.0	<10.0	<10.0	<10.0	<10.0	<10.0	<10.0	<10.0	<10.0
EXT DRO		<10.0	<10.0	<10.0	<10.0	<10.0	<10.0	<10.0	<10.0	<10.0	<10.0	<10.0	<10.0	<10.0	<10.0	<10.0	<10.0	<10.0	<10.0

	Sample ID	BS 19@1'	BS 20@1'	BS 21@1'	BS 22@1'	BS 23@1'	BS 24@1'	BS 25@1'	BS 26@1'	BS 27@1'	BS 28@1'	BS 29@1'	BS 30@1'	BS 31@1'	BS 32@1'	BS 33@1'	BS 34@1'	BS 35@1'	BS 36@1'
Analyte	Date	10/7/24	10/7/24	10/7/24	10/7/24	10/7/24	10/7/24	10/7/24	10/7/24	10/7/24	10/7/24	10/7/24	10/7/24	10/8/24	10/8/24	10/8/24	10/8/24	10/8/24	10/8/24
		mg/kg																	
Benzene		<0.050	<0.050	<0.050	<0.050	<0.050	<0.050	<0.050	<0.050	<0.050	<0.050	<0.050	<0.050	< 0.050	<0.050	<0.050	<0.050	<0.050	< 0.050
Toluene		<0.050	<0.050	<0.050	<0.050	<0.050	<0.050	<0.050	<0.050	< 0.050	<0.050	<0.050	<0.050	<0.050	<0.050	<0.050	<0.050	<0.050	<0.050
Ethylbenzene		<0.050	< 0.050	<0.050	<0.050	< 0.050	<0.050	<0.050	<0.050	<0.050	<0.050	<0.050	<0.050	< 0.050	< 0.050	<0.050	<0.050	< 0.050	< 0.050
Total Xylenes		<0.150	<0.150	<0.150	<0.150	<0.150	<0.150	<0.150	<0.150	<0.150	<0.150	<0.150	<0.150	<0.150	<0.150	<0.150	<0.150	<0.150	<0.150
Total BTEX		<0.300	<0.300	<0.300	<0.300	<0.300	<0.300	<0.300	<0.300	<0.300	<0.300	<0.300	<0.300	<0.300	<0.300	<0.300	<0.300	<0.300	<0.300
Chloride		80.0	96.0	96.0	160.0	160.0	160.0	112.0	128.0	112.0	144.0	144.0	144.0	160.0	144.0	144.0	160.0	160.0	144.0
GRO		<10.0	<10.0	<10.0	<10.0	<10.0	<10.0	<10.0	<10.0	<10.0	<10.0	<10.0	<10.0	<10.0	<10.0	<10.0	<10.0	<10.0	<10.0
DRO		<10.0	<10.0	<10.0	<10.0	<10.0	<10.0	<10.0	<10.0	<10.0	<10.0	<10.0	<10.0	<10.0	<10.0	<10.0	<10.0	<10.0	<10.0
EXT DRO		<10.0	<10.0	<10.0	<10.0	<10.0	<10.0	<10.0	<10.0	<10.0	<10.0	<10.0	<10.0	<10.0	<10.0	<10.0	<10.0	<10.0	<10.0

	Sample ID	BS 37@1'	BS 38@1'	BS 39@1'	BS 40@1'	BS 41@1'	BS 42@1'	BS 43@1'	BS 44@1'	BS 45@1'	BS 46@1'	BS 47@1'	BS 48@1'	BS 49@1'	BS 50@1'	BS 51@1'	BS 52@1'	BS 53@1'	BS 54@1'
Analyte	Date	10/8/24	10/8/24	10/8/24	10/8/24	10/8/24	10/8/24	10/8/24	10/8/24	10/8/24	10/8/24	10/8/24	10/8/24	10/8/24	10/8/24	10/8/24	10/8/24	10/8/24	10/8/24
		mg/kg																	
Benzene		<0.050	<0.050	<0.050	<0.050	<0.050	<0.050	<0.050	<0.050	<0.050	<0.050	<0.050	<0.050	<0.050	<0.050	<0.050	< 0.050	<0.050	<0.050
Toluene		< 0.050	<0.050	< 0.050	<0.050	< 0.050	< 0.050	< 0.050	<0.050	< 0.050	<0.050	< 0.050	< 0.050	< 0.050	< 0.050	< 0.050	<0.050	< 0.050	< 0.050
Ethylbenzene		<0.050	<0.050	<0.050	<0.050	<0.050	<0.050	<0.050	<0.050	<0.050	<0.050	<0.050	<0.050	<0.050	<0.050	<0.050	<0.050	<0.050	<0.050
Total Xylenes		<0.150	<0.150	<0.150	<0.150	<0.150	<0.150	<0.150	<0.150	<0.150	<0.150	<0.150	<0.150	<0.150	<0.150	<0.150	<0.150	<0.150	<0.150
Total BTEX		< 0.300	<0.300	< 0.300	< 0.300	<0.300	< 0.300	<0.300	<0.300	<0.300	<0.300	<0.300	< 0.300	<0.300	<0.300	<0.300	<0.300	<0.300	<0.300
Chloride		160.0	144.0	160.0	128.0	144.0	144.0	160.0	160.0	128.0	144.0	144.0	128.0	144.0	160.0	160.0	160.0	144.0	160.0
GRO		<10.0	<10.0	<10.0	<10.0	<10.0	<10.0	<10.0	<10.0	<10.0	<10.0	<10.0	<10.0	<10.0	<10.0	<10.0	<10.0	<10.0	<10.0
DRO		<10.0	<10.0	<10.0	<10.0	<10.0	<10.0	<10.0	<10.0	<10.0	<10.0	<10.0	<10.0	<10.0	<10.0	<10.0	<10.0	<10.0	<10.0
EXT DRO		<10.0	<10.0	<10.0	<10.0	<10.0	<10.0	<10.0	<10.0	<10.0	<10.0	<10.0	<10.0	<10.0	<10.0	<10.0	<10.0	<10.0	<10.0

	Sample ID	BS 55@1'	BS 56@1'	BS 57@1'
Analyte	Date	10/8/24	10/8/24	10/8/24
		mg/kg	mg/kg	mg/kg
Benzene		<0.050	<0.050	<0.050
Toluene		<0.050	<0.050	<0.050
Ethylbenzene		<0.050	<0.050	<0.050
Total Xylenes		<0.150	<0.150	<0.150
Total BTEX		<0.300	<0.300	<0.300
Chloride		160.0	128.0	160.0
GRO		<10.0	<10.0	<10.0
DRO		<10.0	<10.0	<10.0
EXT DRO		<10.0	<10.0	<10.0

	Sample ID	SW 1	SW 2	SW 3	SW 4	SW 5	SW 6	SW 7	SW 8	SW 9	SW 10	SW 11	SW 12	SW 13	SW 14	SW 15	SW 16	SW 17	SW 18
Analyte	Date	10/8/24	10/8/24	10/8/24	10/8/24	10/8/24	10/8/24	10/8/24	10/8/24	10/9/24	10/9/24	10/9/24	10/9/24	10/9/24	10/9/24	10/9/24	10/9/24	10/9/24	10/9/24
		mg/kg																	
Benzene		<0.050	<0.050	<0.050	<0.050	<0.050	<0.050	<0.050	<0.050	<0.050	<0.050	<0.050	<0.050	<0.050	<0.050	<0.050	<0.050	<0.050	<0.050
Toluene		<0.050	<0.050	<0.050	<0.050	<0.050	< 0.050	<0.050	<0.050	< 0.050	<0.050	<0.050	< 0.050	<0.050	<0.050	<0.050	<0.050	< 0.050	<0.050
Ethylbenzene		<0.050	< 0.050	<0.050	<0.050	<0.050	<0.050	< 0.050	<0.050	<0.050	<0.050	<0.050	<0.050	<0.050	< 0.050	<0.050	<0.050	<0.050	<0.050
Total Xylenes		<0.150	<0.150	<0.150	<0.150	<0.150	<0.150	<0.150	<0.150	<0.150	<0.150	<0.150	<0.150	<0.150	<0.150	<0.150	<0.150	<0.150	<0.150
Total BTEX		<0.300	< 0.300	< 0.300	< 0.300	< 0.300	< 0.300	< 0.300	< 0.300	< 0.300	< 0.300	< 0.300	< 0.300	< 0.300	< 0.300	< 0.300	< 0.300	< 0.300	< 0.300
Chloride		144.0	128.0	128.0	128.0	160.0	112.0	144.0	144.0	128.0	144.0	128.0	160.0	128.0	80.0	112.0	144.0	144.0	144.0
GRO		<10.0	<10.0	<10.0	<10.0	<10.0	<10.0	<10.0	<10.0	<10.0	<10.0	<10.0	<10.0	<10.0	<10.0	<10.0	<10.0	<10.0	<10.0
DRO		<10.0	<10.0	<10.0	<10.0	<10.0	<10.0	<10.0	<10.0	<10.0	<10.0	<10.0	<10.0	<10.0	<10.0	<10.0	<10.0	<10.0	<10.0
EXT DRO		<10.0	<10.0	<10.0	<10.0	<10.0	<10.0	<10.0	<10.0	<10.0	<10.0	<10.0	<10.0	<10.0	<10.0	<10.0	<10.0	<10.0	<10.0

	Sample ID	SW 19	SW 20	SW 21	SW 22	SW 23	SW 24	SW 25	SW 26	SW 27
Analyte	Date	10/9/24	10/9/24	10/9/24	10/9/24	10/9/24	10/9/24	10/9/24	10/9/24	10/9/24
		mg/kg								
Benzene		<0.050	<0.050	<0.050	<0.050	<0.050	<0.050	<0.050	<0.050	<0.050
Toluene		<0.050	<0.050	< 0.050	< 0.050	< 0.050	< 0.050	< 0.050	< 0.050	<0.050
Ethylbenzene		<0.050	<0.050	<0.050	<0.050	< 0.050	<0.050	<0.050	<0.050	<0.050
Total Xylenes		<0.150	<0.150	<0.150	<0.150	<0.150	<0.150	<0.150	<0.150	<0.150
Total BTEX		<0.300	<0.300	<0.300	<0.300	<0.300	< 0.300	<0.300	<0.300	<0.300
Chloride		128.0	128.0	144.0	96.0	144.0	144.0	144.0	128.0	128.0
GRO		<10.0	<10.0	<10.0	<10.0	<10.0	<10.0	<10.0	<10.0	<10.0
DRO		<10.0	<10.0	<10.0	<10.0	<10.0	<10.0	<10.0	<10.0	<10.0
EXT DRO		<10.0	<10.0	<10.0	<10.0	<10.0	<10.0	<10.0	<10.0	<10.0

Received by OCD: 12/16/2024 9:51:58 AM Oxy, Cedar Canyon 16-1

Leak Date: 6-10-20 Eddy County, NM API: 30-015-39856

BLM CAVE KARST MAP

Harroun Canal

LegendPage 11 of 156SolutionLeak AreaMedium Potential

Google Earth Released to Imaging: 1/7/2025 2:00:18 PM © 2020 Google

Dog Town Rd



2000 ft

Received by OCD: 12/16/2024 9:51:58 AM National Flood Hazard Layer FIRMette



Legend

Page 12 of 156

104°0'3"W 32°13'39"N SEE FIS REPORT FOR DETAILED LEGEND AND INDEX MAP FOR FIRM PANEL LAYOUT Without Base Flood Elevation (BFE) AREA OF MINIMAL FLOOD HAZARD Zone A. V. A9 With BFE or Depth Zone AE, AO, AH, VE, AR SPECIAL FLOOD HAZARD AREAS **Regulatory Floodway** 0.2% Annual Chance Flood Hazard, Areas of 1% annual chance flood with average depth less than one foot or with drainage areas of less than one square mile Zone X Future Conditions 1% Annual Chance Flood Hazard Zone X Area with Reduced Flood Risk due to Levee. See Notes. Zone X OTHER AREAS OF FLOOD HAZARD Area with Flood Risk due to Levee Zone D NO SCREEN Area of Minimal Flood Hazard Zone X Effective LOMRs OTHER AREAS Area of Undetermined Flood Hazard Zone D GENERAL - - - - Channel, Culvert, or Storm Sewer STRUCTURES LIIIII Levee, Dike, or Floodwall 20.2 Cross Sections with 1% Annual Chance 17.5 Water Surface Elevation Eddy County **Coastal Transect** Base Flood Elevation Line (BFE) 350120 Limit of Study Jurisdiction Boundary **Coastal Transect Baseline** OTHER Profile Baseline 35015C1625D FEATURES Hydrographic Feature eff. 6/4/2010 **Digital Data Available** No Digital Data Available MAP PANELS Unmapped The pin displayed on the map is an approximate point selected by the user and does not represent an authoritative property location. This map complies with FEMA's standards for the use of digital flood maps if it is not void as described below. The basemap shown complies with FEMA's basemap accuracy standards The flood hazard information is derived directly from the authoritative NFHL web services provided by FEMA. This map was exported on 11/18/2024 at 9:17 PM and does not reflect changes or amendments subsequent to this date and time. The NFHL and effective information may change or become superseded by new data over time. This map image is void if the one or more of the following map elements do not appear: basemap imagery, flood zone labels, legend, scale bar, map creation date, community identifiers, FIRM panel number, and FIRM effective date. Map images for 103°59'26"W 32°13'9"N Feet 1:6,000 unmapped and unmodernized areas cannot be used for regulatory purposes. Releasea to Imaging: 1/7/2025 2.909.18 PM 1,500 2,000

Basemap Imagery Source: USGS National Map 2023

12021 0.51.50 11 Received by OCD.

U.S. Fish and Wildlife Service

National Wetlands Inventory

Page 13 of 156 OXY,CEDAR CANYON 16-1 6/10/20,7/14/2



November 18, 2024

Wetlands

- Estuarine and Marine Deepwater
- Estuarine and Marine Wetland
- Freshwater Emergent Wetland
- Freshwater Forested/Shrub Wetland
- **Freshwater Pond**

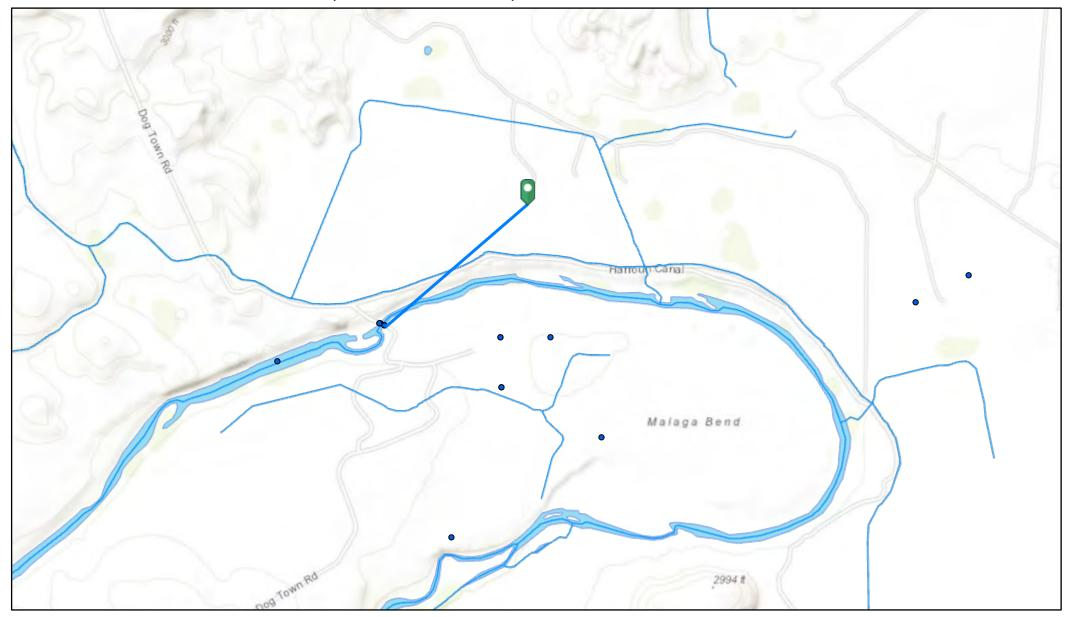
Lake Other Riverine

This map is for general reference only. The US Fish and Wildlife Service is not responsible for the accuracy or currentness of the base data shown on this map. All wetlands related data should be used in accordance with the layer metadata found on the Wetlands Mapper web site.

Released to Imaging: 1/7/2025 2:00:18 PM

National Wetlands Inventory (NWI) This page was produced by the NWI mapper

Receiver, CEDAR⁴CANYON 16-1 (6/10/20, 7/14/20) 0.47 MILES OR 2.493.3 FEET TO WATER POD of 156



11/18/2024, 1:56:54 PM

OSE Water PODs

OSW Water Bodys

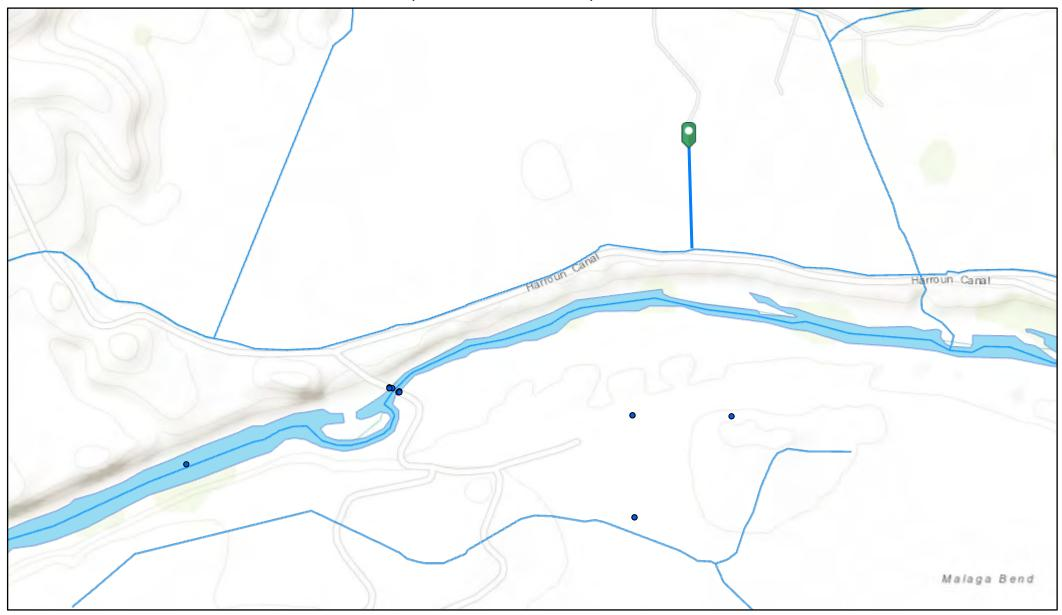


1:18,056 0 0.13 0.25 0.5 mi + + + + + + + + + + 0 0.2 0.4 0.8 km

New Mexico Oil Conservation Division

Bureau of Land Management, Texas Parks & Wildlife, Esri, HERE, Garmin, INCREMENT P, USGS, METI/NASA, EPA, USDA, NM OSE

Received by OCD: OXY, CEDAR CANYON 16-1 (6/10/20, 7/14/20) 670 FT OR 0.13 MILES TO H2O Page 15 of 156



11/18/2024, 1:49:55 PM

OSE Water PODs

OSW Water Bodys

Released to Imaging: 1/7/2025 2:00:18 PM

New Mexico Oil Conservation Division

L.		Figero,	C - 39214
the State Co.	NEW MEXICO OFFICE	OF THE STATE ENGINE	EER
Interstate Stream Commission	WITH NO CONSL	PERMIT TO DRILL A WELL MPTIVE USE OF WATER pplicable box):	
	For fees, see State Enginee	website: http://www.ose.state.nm.us/	
Purpose:	Dellution Control And / Or Record		
Exploratory	Construction Site De-Watering	Other (Describe): SOIL SA	MPLING
Monitoring	Mineral De-Watering		
Plugging Plan of Operati	ons Submitted? 🛛 Yes 🗌 No		STATE 2005 NO
APPLICANT(S)			
Name: EDDY COUNTY		Name: ENVIRO-DRILL, INC.	
Contact or Agent: PETTIGREW & ASSOCI, ATTN: ERICA HART	check here if Agent 🛛	Contact or Agent: RODNEY HAMMER - DRILLER	check here if Rent
Aailing Address: 100 E. N	AVAJO DRIVE, SUITE 100	Mailing Address: 8305 WASHINGT	ON PLACE, NE
ity: Hobbs		City: Albuquerque	
tate: NM	Zip Code: 88240	State: NM 2	Zip Code: 87113
hone: hone (Work): 575-393-9	Home Cell	Phone: Phone (Work): 505-857-9876	Home [] Cell
-mail (optional): EHART;	@PETTIGREW.US	E-mail (optional): rod.h@enviro-dr	ill.com

FOR OSE INTERNAL USE	Application for Permit, Form wr-07, Rev 8/25/11
File Number: C-3924	Trn Number: 579575
Trans Description (optional): EXPL -	PODSI-4
Sub-Basin: CUB	
PCW/LOG Due Date: 12-31	-16
	Page 1 of 3

Page 16 of 156

Released to Imaging: 1/7/2025 2:00:18 PM

2. WELL(S) Describe the well(s) applicable well(s) applicable

NM State Plane (NAD83)	[UTM (NAD83) (Mete Zone 12N Zone 13N	rs) X Lat/Long (WGS84) (to the nearest 1/10 th of second)
Well Number (if known):	X or Easting or Latitude:	Y or Northing or Longitude:	Optional: Complete boxes labeled "Other" below with PLSS (Public Land Survey System, i.e. Quarters, Section, Township, Range); Hydrographic Survey Map & Tract; Lot Block & Subdivision; OR Land Grant Name if known.
BH-1	32 13'8.23"n	104 0'7.63w	
BH-2	32 13'8.17"n	104 0'7367"w	201 201
ВН-3	32 13'7.96'n	104 0'6.87"w	2015 NOV 1
BH-4	32 13'7.89"n	104 0'6.91"w	·····································
			02 3 8 2
NOTE: If more well location Additional well descriptions	s need to be describ are attached:	ed, complete form Yes ⊠ No	WR-08 (Attachment 1 – POD Descriptions) If yes, how many
Other description relating well			
Well is on land owned by: B&I	D Holdings, Llc. Exp	loratory Holes Are	On An Eddy County Maintained Road
Vell Information: NOTE: If n If yes, how many4	ore than one (1) we	Il needs to be desc	ribed, provide attachment. Attached? 🗌 Yes 🛛 No
Approximate depth of well (fee	et): 30.00	Ou	tside diameter of well casing (inches):
Driller Name: Enviro-Drill, Inc		Dri	ller License Number: WD 1186

3. ADDITIONAL STATEMENTS OR EXPLANATIONS

200 - C	 	 	

FOR OSE INTERNAL USE

2

File Number:

924

Application for Permit, Form wr-07

<u>,</u>

TS Page 2 of 3

Trn Number: 5195

Released to Imaging: 1/7/2025 2:00:18 PM

Exploratory: Include a description of any proposed pump test, if applicable. Monitoring: Include the reason for the monitoring well, and, The duration of the planned monitoring.	Pollution Control and/or Recovery: Include a plan for pollution control/recovery, that includes the following: A description of the need for the pollution control or recovery operation. The estimated maximum period of time for completion of the operation. The annual diversion amount. The annual consumptive use amount. The maximum amount of water to be diverted and injected for the duration of the operation. The method and place of discharge. The method of measurement of water produced and discharged. The method of measurement of water injected. The method of determining the resulting annual consumptive use of water injected. Proof of any permit required from the New Mexico Environment Department. An access agreement if the applicant is not the owner of the land on	Construction De-Watering: Include a description of the proposed dewatering operation, The estimated duration of the operation, The maximum amount of water to be diverted, A description of the need for the dewatering operation, and, A description of how the diverted water will be disposed of. Geo-Thermal: Include a description of the geothermal heat exchange project, The amount of water to be diverted and re-injected for the project, The time frame for constructing the geothermal heat exchange project, and, The duration of the project. Preliminary surveys, design data, and additional information shall be included to	Mine De-Watering: Include a plan for pollution control/recovery, that includes the following A description of the need for mine dewatering. The estimated maximum period of time for completion of the operation. The source(s) of the water to be diverted The geohydrologic characteristics of the aquifer(s). The maximum amount of water to be diverted per annum. The maximum amount of water to be diverted for the duration of the operation. The quality of the water. The method of measurement of water diverted. The recharge of water to the aquifer. Description of the estimated area of hydrologic effect of the project. An estimation of the effects on surface water rights and underground water rights from the mine dewatering project. A description of the methods employed to estimate effects on surface water rights and underground water rights. Information on existing wells, rivers, springs, and wetlands within the area of
	which the pollution plume control or recovery well is to be located.	provide all essential facts relating to the request.	hydrologic effect.
		KNOWLEDGEMENT	2015 N
, We (name of a	pplicant(s)), RODNEY HAMMER WITH EI	NVIRO-DRILL, INC.	
	Pr regoing statements are true to the best of (int Name(s)	
ha	Ala		
100	7.11.5		

ACTION OF THE STATE ENGINEER

This application is:

partially approved

Applicant Signature

d 🗌 denied

02

provided it is not exercised to the detriment of any others having existing rights, and is not contrary to the conservation of water in New Mexico nor detrimental to the public welfare and further subject to the attached conditions of approval.

approved

Witness my hand and seal this 2nd	dave December 20 15	, for the State Engineer,
Tom Blaine, P.E.	, State Engineer	
By Signature		lernandez
Title: Engineer Specialist Supervis	Print	
Print	1812 - O.	
	FOR OSE INTERNAL USE	Application for Permit, Form wr-07
	File Number: C-3924	Trn Number: 579575
		Page 3 of 3

Applicant Signature

NEW MEXICO STATE ENGINEER OFFICE PERMIT TO EXPLORE

SPECIFIC CONDITIONS OF APPROVAL

- 1A Depth of the well shall not exceed the thickness of the valley fill.
- 4 No water shall be appropriated and beneficially used under this permit.
- 7 The Permittee shall utilize the highest and best technology available to ensure conservation of water to the maximum extent practical.
- B The well shall be drilled by a driller licensed in the State of New Mexico in accordance with Section 72-12-12 New Mexico Statutes Annotated.
- C Driller's well record must be filed with the State Engineer within 20 days after the well is drilled or driven. Well record forms will be provided by the State Engineer upon request.
- P The well shall be constructed, maintained, and operated to prevent inter-aquifer exchange of water and to prevent loss of hydraulic head between geologic zones.
- LOG The Point of Diversion C 03924 FOD1 must be completed and the Well Log filed on or before 12/31/2016.
- LOG The Point of Diversion C 03924 POD2 must be completed and the Well Log filed on or before 12/31/2016.
- LOG The Point of Diversion C 03924 POD3 must be completed and the Well Log filed on or before 12/31/2016.

Trn Desc: C 03924

File Number: <u>C 03924</u> Trn Number: <u>579575</u>

page: 1

NEW MEXICO STATE ENGINEER OFFICE PERMIT TO EXPLORE

SPECIFIC CONDITIONS OF APPROVAL (Continued)

LOG The Point of Diversion C 03924 POD4 must be completed and the Well Log filed on or before 12/31/2016.

IT IS THE PERMITTEE'S RESPONSIBILITY TO OBTAIN ALL AUTHORIZATIONS AND PERMISSIONS TO DRILL ON PROPERTY OF OTHER OWNERSHIP BEFORE COMMENCING ACTIVITIES UNDER THIS PERMIT.

ACTION OF STATE ENGINEER

Notice of Intention Rcvd:	Date Rcvd. Corrected:
Formal Application Rcvd: 11	/13/2015 Pub. of Notice Ordered:
Date Returned - Correction:	Affidavit of Pub. Filed:

This application is approved provided it is not exercised to the detriment of any others having existing rights, and is not contrary to the conservation of water in New Mexico nor detrimental to the public welfare of the state; and further subject to the specific conditions listed previously.

Witness my hand and seal this 02 day of Dec A.D., 2015

Tom Blaine, P.H State Engineer JUAN HERNAND

Trn Desc: C 03924

File Number: <u>C 03924</u> Trn Number: 579575

page: 2

Tom Blaine, P.E. State Engineer



Roswell Office 1900 WEST SECOND STREET ROSWELL, NM 88201

STATE OF NEW MEXICO OFFICE OF THE STATE ENGINEER

Trn Nbr: 579575 File Nbr: C 03924

Dec. 02, 2015

ERICA HART PETTIGREW AND ASSOCIATES 100 EAST NAVAJO DRIVE SUITE 100 HOBBS, NM 88240

Greetings:

Enclosed is your copy of the above numbered permit that has been approved subject to the conditions set forth on the approval page. In accordance with the conditions of approval, the well can only be tested for 10 cumulative days, and the well is to be plugged on or before 12/31/2016, unless a permit to use the water is acquired from this office.

A Well Record & Log (OSE Form wr-20) shall be filed in this office within twenty (20) days after completion of drilling, but no later than 12/31/2016.

Appropriate forms can be downloaded from the OSE website www.ose.state.nm.us or will be mailed upon request.

Sincerely,

Deborah Dunaway

(575) 622-6521

Enclosure

explore

Locator Tool Report

General Information:

Application ID:29

Date: 12-02-2015

Time: 14:01:44

WR File Number: C Purpose: POINT OF DIVERSION

Applicant First Name: ENVIRO-DRILL/PETTIGREW AND ASSOC Applicant Last Name: BH-2

GW Basin: CARLSBAD County: EDDY

Critical Management Area Name(s): NONE Special Condition Area Name(s): NONE Land Grant Name: NON GRANT

PLSS Description (New Mexico Principal Meridian):

NW 1/4 of SW 1/4 of SE 1/4 of NE 1/4 of Section 17, Township 24S, Range 29E.

Coordinate System Details:

Geographic Coordinates:

Latitude:	32 Degrees	13 Minutes	8.2 Seconds	Ν
Longitude:	104 Degrees	0 Minutes	7.4 Seconds	W

Universal Transverse Mercator Zone: 13N

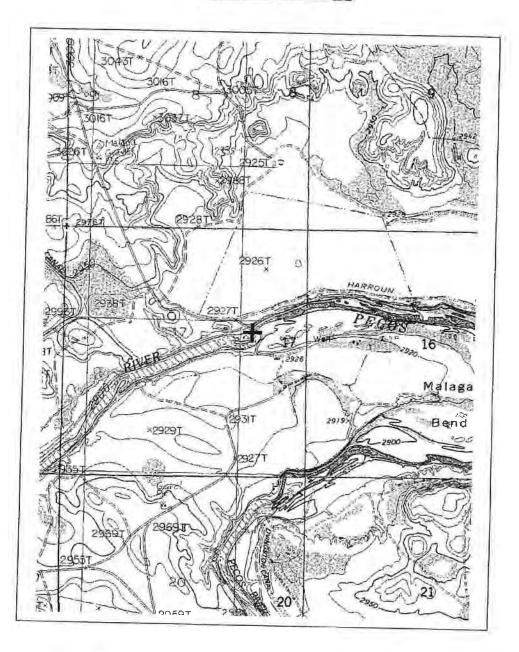
NAD 1983(92) (Meters)	N: 3,565,140	E: 594.039
NAD 1983(92) (Survey Feet)	N: 11,696,631	
NAD 1927 (Meters)	N: 3,564,939	
NAD 1927 (Survey Feet)	N: 11,695,969	

State Plane Coordinate System Zone: New Mexico East

NAD 1983(92) (Meters)	N: 135,192	E: 196,227
NAD 1983(92) (Survey Feet)	N: 443.541	E: 643,788
NAD 1927 (Meters)	N: 135,174	E: 183,674
NAD 1927 (Survey Feet)	N: 443,482	E: 602,604

NEW MEXICO OFFICE OF STATE ENGINEER

Locator Tool Report





WR File Number: C	Scale: 1:24,594	
Northing/Easting: UTM83(92) (Met	ter): N: 3,565,140	E: 594,039
Northing/Easting: SPCS83(92) (Fe	et): N: 443,541	E: 643,788
GW Basin: Carlsbad		

Page 2 of 2

Print Date: 12/02/2015

Locator Tool Report

General Information:

Application ID:29 Date: 11-19-2015

Time: 09:42:28

WR File Number: C Purpose: POINT OF DIVERSION

Applicant First Name: ENVIRO-DRILL/PETTIGREW AND ASSOC Applicant Last Name: BH-1

> GW Basin: CARLSBAD County: EDDY

Critical Management Area Name(s): NONE Special Condition Area Name(s): NONE Land Grant Name: NON GRANT

PLSS Description (New Mexico Principal Meridian):

NW 1/4 of SW 1/4 of SE 1/4 of NE 1/4 of Section 17, Township 24S, Range 29E.

Coordinate System Details:

Geographic Coordinates:

Latitude:	32 Degrees	13 Minutes	8.2 Seconds	Ν
Longitude:	104 Degrees	0 Minutes	7.6 Seconds	W

Universal Transverse Mercator Zone: 13N

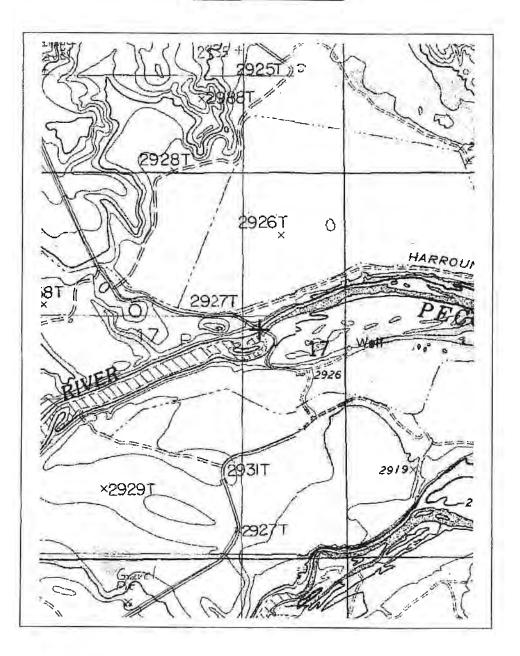
NAD 1983(92) (Meters)	N: 3,565,142	E: 594,033
NAD 1983(92) (Survey Feet)	N: 11,696,637	E: 1,948,922
NAD 1927 (Meters)	N: 3,564,940	E: 594,081
NAD 1927 (Survey Feet)	N: 11,695,975	E: 1,949,080

State Plane Coordinate System Zone: New Mexico East

NAD 1983(92) (Meters)	N: 135,193	E: 196,220
NAD 1983(92) (Survey Feet)	N: 443,547	E: 643,765
NAD 1927 (Meters)	N: 135,175	E: 183,667
NAD 1927 (Survey Feet)	N: 443,488	E: 602,581

NEW MEXICO OFFICE OF STATE ENGINEER

Locator Tool Report





WR File Number: C	Sca	ale: 1:15,834	
Northing/Easting: UTM83(92) (Met	er):	N: 3,565,142	E: 594,033
Northing/Easting: SPCS83(92) (Fe	et):	N: 443,547	E: 643,765
GW Basin: Carlsbad			

Page 2 of 2

Print Date: 11/19/2015

Locator Tool Report

General Information:

Application ID:29 Date: 11-19-2015

Time: 09:58:15

WR File Number: C Purpose: POINT OF DIVERSION

Applicant First Name: ENVIRO-DRILL/PETTIGREW AND ASSOC Applicant Last Name: BH-3

GW Basin: CARLSBAD County: EDDY

Critical Management Area Name(s): NONE Special Condition Area Name(s): NONE Land Grant Name: NON GRANT

PLSS Description (New Mexico Principal Meridian):

NW 1/4 of SW 1/4 of SE 1/4 of NE 1/4 of Section 17, Township 24S, Range 29E.

Coordinate System Details:

Geographic Coordinates:

Latitude:	32 Degrees	13 Minutes	8.0 Seconds	N
Longitude:	104 Degrees	0 Minutes	6.9 Seconds	W

Universal Transverse Mercator Zone: 13N

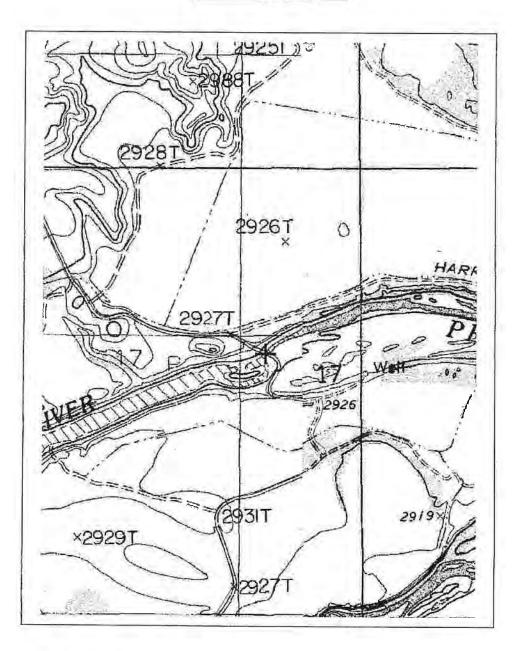
NAD 1983(92) (Meters)	N: 3,565,134	E: 594,053
NAD 1983(92) (Survey Feet)	N: 11,696,610	E: 1,948,987
NAD 1927 (Meters)	N: 3,564,932	E: 594,101
NAD 1927 (Survey Feet)	N: 11,695,949	E: 1,949,146

State Plane Coordinate System Zone: New Mexico East

NAD 1983(92) (Meters)	N: 135,185	E: 196,240
NAD 1983(92) (Survey Feet)	N: 443,520	E: 643,831
NAD 1927 (Meters)	N: 135,167	E: 183,687
NAD 1927 (Survey Feet)	N: 443,461	E: 602,647

NEW MEXICO OFFICE OF STATE ENGINEER

Locator Tool Report





	WR File Number: C	Sca	ale: 1:13,516	
	Northing/Easting: UTM83(92) (Met	er):	N: 3,565,134	E: 594,053
6	Northing/Easting: SPCS83(92) (Fe	et):	N: 443,520	E: 643,831
	GW Basin: Carlsbad			

Page 2 of 2

Print Date: 11/19/2015

Locator Tool Report

General Information:

Application ID:29 Date: 11-19-2015

Time: 09:58:58

WR File Number: C Purpose: POINT OF DIVERSION

Applicant First Name: ENVIRO-DRILL/PETTIGREW AND ASSOC Applicant Last Name: BH-4

> GW Basin: CARLSBAD County: EDDY

Critical Management Area Name(s): NONE Special Condition Area Name(s): NONE Land Grant Name: NON GRANT

PLSS Description (New Mexico Principal Meridian):

NW 1/4 of SW 1/4 of SE 1/4 of NE 1/4 of Section 17, Township 24S, Range 29E.

Coordinate System Details:

Geographic Coordinates:

Latitude:	32 Degrees	13 Minutes	7.9 Seconds	N
Longitude:	104 Degrees	0 Minutes	6.9 Seconds	W

Universal Transverse Mercator Zone: 13N

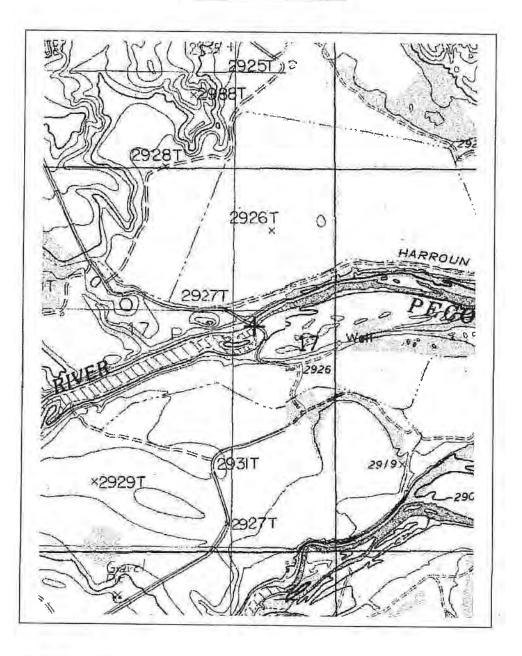
NAD 1983(92) (Meters)	N: 3,565,132	E: 594,051
NAD 1983(92) (Survey Feet)	N: 11,696,603	E: 1,948,984
NAD 1927 (Meters)	N: 3,564,930	E: 594,100
NAD 1927 (Survey Feet)	N: 11,695,942	E: 1,949,142

State Plane Coordinate System Zone: New Mexico East

NAD 1983(92) (Meters)	N: 135,183	E: 196,239
NAD 1983(92) (Survey Feet)	N: 443,513	E: 643,827
NAD 1927 (Meters)	N: 135,165	E: 183,686
NAD 1927 (Survey Feet)	N: 443,454	E: 602,643

NEW MEXICO OFFICE OF STATE ENGINEER

Locator Tool Report





	WR File Number: C	Sc	ale: 1:15,906	
Companya	Northing/Easting: UTM83(92) (Mete	er):	N: 3,565,132	E: 594,051
	Northing/Easting: SPCS83(92) (Fe	et):	N: 443,513	E: 643,827
	GW Basin: Carlsbad			

Page 2 of 2

Print Date: 11/19/2015

Eddy County Board of Commissioners

> Glenn Collier Susan Crockett Stella Davis Royce Pearson James Walterscheid



Rick J. Rudometkin Eddy County Manager

101 W. Greene St. Suite 110 Carlsbad, NM 88220 Phone: 575-887-9511 Fax: 575-234-1835

November 24, 2015

On our behalf, I authorize Erica Hart with Pettigrew and Associates to Act as agent for the Dogtown Bridge Permit Application process. For instances where our authorized agent signs the application for certification on our behalf, I acknowledge that all responsibility for complying with the terms and conditions for certification, still resides with Eddy County.

Christine A. McCroskey Christine A. McCroskey

Christine A. McCroskey Fiscal Officer – Public Works 410 E. Derrick Road Carlsbad, NM 88220 Mobile Phone: 575-361-5525 Email: <u>cmccroskey@co.eddy.nm.us</u> 2015 DEC -2 AN 7: 38

1

U.J cc



ENGINEERING SURVEYING | TESTING DEFINING QUALITY SINCE 1965

November 18, 2015

Southwest Salt Company, LLC. PO Box 445 Paola, Kansas 66071

unates THE TOP 100 COMPANIES IN NEW MEXICO

RE: Survey Permission Request -CR 788 Dogtown Road, Eddy County, New Mexico

Dear Southwest Salt Company, LLC.,

Pettigrew & Associates has been contracted by Eddy County to perform surveying and design to repair or rebuild county roads that have been damaged.

The purpose of this letter is to inform you that Pettigrew employees or contractors will be working in the area soon, and to obtain permission to enter your property for various survey and study activities that are necessary for us to complete our work.

I have enclosed a Permission to Enter Property Form which identifies activities that may be required on your property. If you feel that conditions should be added to the permission form, please feel free to specify those in the "Conditions requested by Owner" section. Please return the signed form in the enclosed envelope as soon as possible.

It may be necessary for us to establish the location of some of your property lines in order to accurately locate the parcels of land involved in this project. If you have knowledge or other information regarding past surveys, survey markers, property corner markers, fence lines, easements, rights of way, unrecorded deeds, plats or maps, or any other information that may assist us, please contact us at your earliest convenience to share this information.

Since communication is very important to both of us, please make certain we have your correct address, home or work phone numbers as well as any tenant or representative you would like us to contact.

Thank you for your cooperation with Pettigrew & Associates as well as Eddy County in completing needed road repairs. If you have any questions regarding the enclosed form, please feel free to contact me or Claudius Sanchez, PE at: 575-393-9827 or via e-mail csanchez@pettigrew.us.

Sincerely,

John P. Hicks

Pettigrew & Associates, P.A. Debra P. Hicks, PE/LSI President

1

Southwest Salt Company, LLC. PO Box 445 Paola, Kansas 66071

Parcel Number(s): Township 24 South, Range 29 East, Section 06: 4-169-139-398-201

Permission to Enter Property:

The undersigned property owner, owner's representative, or lessee hereby grants permission to Pettigrew & Associates, its contractor's, agents, and all others deemed necessary by Pettigrew & Associates, to enter the property identified above to perform the following activities:

Description of work to be done on the property:

Perform preliminary land surveys, which may including; recovery of, and measurements to, horizontal and vertical survey marks; topographic survey which includes the modeling of ground terrain and mapping of physical features; and the placement of temporary stakes.

Description of work to be done within 100' of existing centerline of the road:

Conduct preliminary environmental surveys to identify the presence of archaeological, historical, paleontological or ecological resources and perform noise or air quality measurements. These surveys may include the exterior inspection of structures and buildings; the collection of chipped stone, biological, botanical, or fossil specimens; or sampling of subsurface soil material.

Description of work to be done within the Eddy County ROW:

- Conduct soils or hydraulics investigation, including sampling and subsurface investigation to determine drainage characteristics, soil types or other geologic conditions. Subsurface investigations will be comprised of a 8 inch maximum diameter hole to a depth of 30 feet. Boreholes will be backfilled with bentonite grout, as outlined in the plugging plan approved by the Office of the State Engineer.
- The use of hand tools, drill rig, supply truck or other assigned vehicles.
- ⑦ The use of an ATV or Off-Road Vehicle to access remote areas of property.

Conditions Requested by Owner:

AUGAIL FIELA PERSONNEL CONTACT MIKE DIKIN, PLANT 1082 BEFERE ENTERING COSTLWEST 4# 913-259-

Permission Granted By:

Signature

Chalar J. Dirow 11-30-2015 Printed Name Date

Contact Phone Number: 913 - 594 - 2100

E-mail Address: SOUTHWESTSAIT@GMAil.COM

100 E. Navajo Drive Suite 100 Hobbs NM 88240 T 575 393 9827 F 575 393 1543 Pettigrew.us





ENGINEERING | SURVEYING | TESTING DEFINING QUALITY SINCE 1965

November 18, 2015

B&D Holdings LLC., PO Box 445 Paola, Kansas 66071

THENEWMEXICO THE TOP 100 COMPANIES IN NEW MEXICO

RE: Survey Permission Request -CR 788 Dogtown Road, Eddy County, New Mexico

Dear B&D Holdings LLC.,

Pettigrew & Associates has been contracted by Eddy County to perform surveying and design to repair or rebuild county roads that have been damaged.

The purpose of this letter is to inform you that Pettigrew employees or contractors will be working in the area soon, and to obtain permission to enter your property for various survey and study activities that are necessary for us to complete our work.

I have enclosed a Permission to Enter Property Form which identifies activities that may be required on your property. If you feel that conditions should be added to the permission form, please feel free to specify those in the "Conditions requested by Owner" section. Please return the signed form in the enclosed envelope as soon as possible.

It may be necessary for us to establish the location of some of your property lines in order to accurately locate the parcels of land involved in this project. If you have knowledge or other information regarding past surveys, survey markers, property corner markers, fence lines, easements, rights of way, unrecorded deeds, plats or maps, or any other information that may assist us, please contact us at your earliest convenience to share this information.

Since communication is very important to both of us, please make certain we have your correct address, home or work phone numbers as well as any tenant or representative you would like us to contact.

Thank you for your cooperation with Pettigrew & Associates as well as Eddy County in completing needed road repairs. If you have any questions regarding the enclosed form, please feel free to contact me or Claudius Sanchez, PE at: 575-393-9827 or via e-mail csanchez@pettigrew.us.

Sincerely.

Juhn P. Hicks

Pettigrew & Associates, P.A. Debra P. Hicks, PE/LSI President

100 E. Navajo Drive Sulte 100 Hobbs NM 88240 T 575 393 9827 F 575 393 1543 Pettiorew.us B&D Holdings LLC.; PO Box 445 Paola, Kansas 66071

Parcel Number(s): Township 24 South, Range 29 East, Section 17: 4-170-141-464-330

Permission to Enter Property:

The undersigned property owner, owner's representative, or lessee hereby grants permission to Pettigrew & Associates, its contractor's, agents, and all others deemed necessary by Pettigrew & Associates, to enter the property identified above to perform the following activities:

Description of work to be done on the property:

Perform preliminary land surveys, which may including; recovery of, and measurements to, horizontal and vertical survey marks; topographic survey which includes the modeling of ground terrain and mapping of physical features; and the placement of temporary stakes.

Description of work to be done within 100' of existing centerline of the road:

Conduct preliminary environmental surveys to identify the presence of archaeological, historical, paleontological or ecological resources and perform noise or air quality measurements. These surveys may include the exterior inspection of structures and buildings; the collection of chipped stone, biological, botanical, or fossil specimens; or sampling of subsurface soil material.

Description of work to be done within the Eddy County ROW:

- Conduct soils or hydraulics investigation, including sampling and subsurface investigation to determine drainage characteristics, soil types or other geologic conditions. Subsurface investigations will be comprised of a 8 inch maximum diameter hole to a depth of 30 feet. Boreholes will be backfilled with bentonite grout, as outlined in the plugging plan approved by the Office of the State Engineer.
- The use of hand tools, drill rig, supply truck or other assigned vehicles.
- ஂ The use of an ATV or Off-Road Vehicle to access remote areas of property.

Conditions Requested by Owner:

Permission Granted By:

Lule J F Signatufe

Chaultes J. D. YON 11-30-2015 Printed Name Date

a start program

Contact Phone Number: <u>913 - 594 - 2100</u> E-mail Address: <u>DXSEMM & Jahos COM</u>

100 E. Navajo Drive Suite 100 Hobbs NM 88240 T 575 393 9827 F 575 393 1543 Pettigrew.us









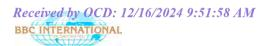






































































October 16, 2024

Cliff Brunson

BBC International, Inc.

P.O. Box 805

Hobbs, NM 88241

RE: CEDAR CANYON 16-1

Enclosed are the results of analyses for samples received by the laboratory on 10/10/24 14:00.

Cardinal Laboratories is accredited through Texas NELAP under certificate number TX-C24-00112. Accreditation applies to drinking water, non-potable water and solid and chemical materials. All accredited analytes are denoted by an asterisk (*). For a complete list of accredited analytes and matrices visit the TCEQ website at www.tceq.texas.gov/field/ga/lab_accred_certif.html.

Cardinal Laboratories is accreditated through the State of Colorado Department of Public Health and Environment for:

Method EPA 552.2	Haloacetic Acids (HAA-5)
Method EPA 524.2	Total Trihalomethanes (TTHM)
Method EPA 524.4	Regulated VOCs (V1, V2, V3)

Accreditation applies to public drinking water matrices.

This report meets NELAP requirements and is made up of a cover page, analytical results, and a copy of the original chain-of-custody. If you have any questions concerning this report, please feel free to contact me.

Sincerely,

Celey D. Keine

Celey D. Keene Lab Director/Quality Manager

Received:

Reported:

Project Number:

Project Location:



Tamara Oldaker

Sample Received By:

Analytical Results For:

BBC International, Inc. **Cliff Brunson** P.O. Box 805 Hobbs NM, 88241 Fax To: (575) 397-0397 10/10/2024 Sampling Date: 10/07/2024 10/16/2024 Sampling Type: Soil CEDAR CANYON 16-1 Project Name: Sampling Condition: Cool & Intact

Sample ID: BOTTOM SAMPLE 1 @ 3' (H246180-01)

(6/10/20 & 7/14/20)

OXY -EDDY COUNTY NM

BTEX 8021B	mg	/kg	Analyze	d By: JH					
Analyte	Result	Reporting Limit	Analyzed	Method Blank	BS	% Recovery	True Value QC	RPD	Qualifier
Benzene*	<0.050	0.050	10/11/2024	ND	2.06	103	2.00	3.05	
Toluene*	<0.050	0.050	10/11/2024	ND	2.18	109	2.00	1.56	
Ethylbenzene*	<0.050	0.050	10/11/2024	ND	2.34	117	2.00	4.77	
Total Xylenes*	<0.150	0.150	10/11/2024	ND	7.05	118	6.00	6.13	
Total BTEX	<0.300	0.300	10/11/2024	ND					
Surrogate: 4-Bromofluorobenzene (PID	110	% 77.5-12	5						
Chloride, SM4500Cl-B	mg	/kg	Analyze	d By: HM					
Analyte	Result	Reporting Limit	Analyzed	Method Blank	BS	% Recovery	True Value QC	RPD	Qualifier
Chloride	64.0	16.0	10/11/2024	ND	432	108	400	0.00	
TPH 8015M	mg	/kg	Analyze	d By: MS					
Analyte	Result	Reporting Limit	Analyzed	Method Blank	BS	% Recovery	True Value QC	RPD	Qualifier
GRO C6-C10*	<10.0	10.0	10/11/2024	ND	217	109	200	4.18	
DRO >C10-C28*	<10.0	10.0	10/11/2024	ND	193	96.4	200	2.21	
EXT DRO >C28-C36	<10.0	10.0	10/11/2024	ND					
Surrogate: 1-Chlorooctane	80.5	% 48.2-13	4						
Surrogate: 1-Chlorooctadecane	91.1	% 49.1-14	8						

Cardinal Laboratories

*=Accredited Analyte

Celecz D. Keine

Celey D. Keene, Lab Director/Quality Manager



	BBC Inter Cliff Brun P.O. Box Hobbs NI	805		
	Fax To:	(575) 397-0397		
Received:	10/10/2024		Sampling Date:	10/07/2024
Reported:	10/16/2024		Sampling Type:	Soil
Project Name:	CEDAR CANYON 16-1		Sampling Condition:	Cool & Intact
Project Number:	(6/10/20 & 7/14/20)		Sample Received By:	Tamara Oldaker
Project Location:	OXY -EDDY COUNTY NM			

Sample ID: BOTTOM SAMPLE 2 @ 3' (H246180-02)

BTEX 8021B	mg/	/kg	Analyze	d By: JH					
Analyte	Result	Reporting Limit	Analyzed	Method Blank	BS	% Recovery	True Value QC	RPD	Qualifier
Benzene*	<0.050	0.050	10/11/2024	ND	2.06	103	2.00	3.05	
Toluene*	<0.050	0.050	10/11/2024	ND	2.18	109	2.00	1.56	
Ethylbenzene*	<0.050	0.050	10/11/2024	ND	2.34	117	2.00	4.77	
Total Xylenes*	<0.150	0.150	10/11/2024	ND	7.05	118	6.00	6.13	
Total BTEX	<0.300	0.300	10/11/2024	ND					
Surrogate: 4-Bromofluorobenzene (PID	105	% 77.5-12	5						
Chloride, SM4500Cl-B	mg,	/kg	Analyze	d By: HM					
Analyte	Result	Reporting Limit	Analyzed	Method Blank	BS	% Recovery	True Value QC	RPD	Qualifier
Chloride	80.0	16.0	10/11/2024	ND	432	108	400	0.00	
TPH 8015M	mg,	/kg	Analyze	d By: MS					
Analyte	Result	Reporting Limit	Analyzed	Method Blank	BS	% Recovery	True Value QC	RPD	Qualifier
GRO C6-C10*	<10.0	10.0	10/11/2024	ND	217	109	200	4.18	
DRO >C10-C28*	<10.0	10.0	10/11/2024	ND	193	96.4	200	2.21	
EXT DRO >C28-C36	<10.0	10.0	10/11/2024	ND					
Surrogate: 1-Chlorooctane	90.0	% 48.2-13	4						
Surrogate: 1-Chlorooctadecane	<i>99.3</i>	% 49.1-14	8						

Cardinal Laboratories

*=Accredited Analyte

Celeg D. Keine

Celey D. Keene, Lab Director/Quality Manager



		BBC Intern Cliff Brunso P.O. Box 80 Hobbs NM,	05		
		Fax To:	(575) 397-0397		
Received:	10/10/2024			Sampling Date:	10/07/2024
Reported:	10/16/2024			Sampling Type:	Soil
Project Name:	CEDAR CANYON 16-	1		Sampling Condition:	Cool & Intact
Project Number:	(6/10/20 & 7/14/20)		Sample Received By:	Tamara Oldaker
Project Location:	OXY -EDDY COUNTY	(NM			

Sample ID: BOTTOM SAMPLE 3 @ 2' (H246180-03)

BTEX 8021B	mg/	′kg	Analyze	d By: JH					
Analyte	Result	Reporting Limit	Analyzed	Method Blank	BS	% Recovery	True Value QC	RPD	Qualifier
Benzene*	<0.050	0.050	10/11/2024	ND	2.06	103	2.00	3.05	
Toluene*	<0.050	0.050	10/11/2024	ND	2.18	109	2.00	1.56	
Ethylbenzene*	<0.050	0.050	10/11/2024	ND	2.34	117	2.00	4.77	
Total Xylenes*	<0.150	0.150	10/11/2024	ND	7.05	118	6.00	6.13	
Total BTEX	<0.300	0.300	10/11/2024	ND					
Surrogate: 4-Bromofluorobenzene (PID	110 9	% 77.5-12	5						
Chloride, SM4500Cl-B	mg/	′kg	Analyze	d By: HM					
Analyte	Result	Reporting Limit	Analyzed	Method Blank	BS	% Recovery	True Value QC	RPD	Qualifier
Chloride	64.0	16.0	10/11/2024	ND	432	108	400	0.00	
TPH 8015M	mg/	′kg	Analyze	d By: MS					
Analyte	Result	Reporting Limit	Analyzed	Method Blank	BS	% Recovery	True Value QC	RPD	Qualifier
GRO C6-C10*	<10.0	10.0	10/11/2024	ND	217	109	200	4.18	
DRO >C10-C28*	<10.0	10.0	10/11/2024	ND	193	96.4	200	2.21	
EXT DRO >C28-C36	<10.0	10.0	10/11/2024	ND					
Surrogate: 1-Chlorooctane	101 9	% 48.2-13	4						
Surrogate: 1-Chlorooctadecane	112 9	% 49.1-14	8						

Cardinal Laboratories

*=Accredited Analyte

Celeg D. Keine

Celey D. Keene, Lab Director/Quality Manager



	BBC Inter Cliff Brun P.O. Box Hobbs NI	805		
	Fax To:	(575) 397-0397		
Received:	10/10/2024		Sampling Date:	10/07/2024
Reported:	10/16/2024		Sampling Type:	Soil
Project Name:	CEDAR CANYON 16-1		Sampling Condition:	Cool & Intact
Project Number:	(6/10/20 & 7/14/20)		Sample Received By:	Tamara Oldaker
Project Location:	OXY -EDDY COUNTY NM			

Sample ID: BOTTOM SAMPLE 4 @ 2' (H246180-04)

BTEX 8021B	mg	/kg	Analyze	d By: JH					
Analyte	Result	Reporting Limit	Analyzed	Method Blank	BS	% Recovery	True Value QC	RPD	Qualifier
Benzene*	<0.050	0.050	10/11/2024	ND	2.06	103	2.00	3.05	
Toluene*	<0.050	0.050	10/11/2024	ND	2.18	109	2.00	1.56	
Ethylbenzene*	<0.050	0.050	10/11/2024	ND	2.34	117	2.00	4.77	
Total Xylenes*	<0.150	0.150	10/11/2024	ND	7.05	118	6.00	6.13	
Total BTEX	<0.300	0.300	10/11/2024	ND					
Surrogate: 4-Bromofluorobenzene (PID	107	% 77.5-12	5						
Chloride, SM4500Cl-B	mg,	/kg	Analyze	d By: HM					
Analyte	Result	Reporting Limit	Analyzed	Method Blank	BS	% Recovery	True Value QC	RPD	Qualifier
Chloride	80.0	16.0	10/11/2024	ND	432	108	400	0.00	
TPH 8015M	mg,	/kg	Analyze	d By: MS					
Analyte	Result	Reporting Limit	Analyzed	Method Blank	BS	% Recovery	True Value QC	RPD	Qualifier
GRO C6-C10*	<10.0	10.0	10/11/2024	ND	217	109	200	4.18	
DRO >C10-C28*	<10.0	10.0	10/11/2024	ND	193	96.4	200	2.21	
EXT DRO >C28-C36	<10.0	10.0	10/11/2024	ND					
Surrogate: 1-Chlorooctane	82.7	% 48.2-13	4						
Surrogate: 1-Chlorooctadecane	95.6	% 49.1-14	8						

Cardinal Laboratories

*=Accredited Analyte

Celeg D. Keine

Celey D. Keene, Lab Director/Quality Manager



		BBC Intern Cliff Brunso P.O. Box 80 Hobbs NM,	05		
		Fax To:	(575) 397-0397		
Received:	10/10/2024			Sampling Date:	10/07/2024
Reported:	10/16/2024			Sampling Type:	Soil
Project Name:	CEDAR CANYON 16-	1		Sampling Condition:	Cool & Intact
Project Number:	(6/10/20 & 7/14/20)		Sample Received By:	Tamara Oldaker
Project Location:	OXY -EDDY COUNTY	' NM			

Sample ID: BOTTOM SAMPLE 5 @ 2' (H246180-05)

BTEX 8021B	mg/	'kg	Analyze	d By: JH					
Analyte	Result	Reporting Limit	Analyzed	Method Blank	BS	% Recovery	True Value QC	RPD	Qualifier
Benzene*	<0.050	0.050	10/11/2024	ND	2.06	103	2.00	3.05	
Toluene*	<0.050	0.050	10/11/2024	ND	2.18	109	2.00	1.56	
Ethylbenzene*	<0.050	0.050	10/11/2024	ND	2.34	117	2.00	4.77	
Total Xylenes*	<0.150	0.150	10/11/2024	ND	7.05	118	6.00	6.13	
Total BTEX	<0.300	0.300	10/11/2024	ND					
Surrogate: 4-Bromofluorobenzene (PID	108 9	% 77.5-12	5						
Chloride, SM4500Cl-B	mg/	'kg	Analyze	d By: HM					
Analyte	Result	Reporting Limit	Analyzed	Method Blank	BS	% Recovery	True Value QC	RPD	Qualifier
Chloride	80.0	16.0	10/11/2024	ND	432	108	400	0.00	
TPH 8015M	mg/	kg	Analyze	d By: MS					
Analyte	Result	Reporting Limit	Analyzed	Method Blank	BS	% Recovery	True Value QC	RPD	Qualifier
GRO C6-C10*	<10.0	10.0	10/11/2024	ND	217	109	200	4.18	
DRO >C10-C28*	<10.0	10.0	10/11/2024	ND	193	96.4	200	2.21	
EXT DRO >C28-C36	<10.0	10.0	10/11/2024	ND					
Surrogate: 1-Chlorooctane	94.8	% 48.2-13	4						
Surrogate: 1-Chlorooctadecane	110 9	% 49.1-14	8						

Cardinal Laboratories

*=Accredited Analyte

Celeg D. Keine

Celey D. Keene, Lab Director/Quality Manager



	Cliff Bru P.O. Boy			
	Fax To:	(575) 397-0397		
Received:	10/10/2024		Sampling Date:	10/07/2024
Reported:	10/16/2024		Sampling Type:	Soil
Project Name:	CEDAR CANYON 16-1		Sampling Condition:	Cool & Intact
Project Number:	(6/10/20 & 7/14/20)		Sample Received By:	Tamara Oldaker
Project Location:	OXY -EDDY COUNTY NM			

Sample ID: BOTTOM SAMPLE 6 @ 2' (H246180-06)

BTEX 8021B	mg/	′kg	Analyze	d By: JH					
Analyte	Result	Reporting Limit	Analyzed	Method Blank	BS	% Recovery	True Value QC	RPD	Qualifier
Benzene*	<0.050	0.050	10/11/2024	ND	2.06	103	2.00	3.05	
Toluene*	<0.050	0.050	10/11/2024	ND	2.18	109	2.00	1.56	
Ethylbenzene*	<0.050	0.050	10/11/2024	ND	2.34	117	2.00	4.77	
Total Xylenes*	<0.150	0.150	10/11/2024	ND	7.05	118	6.00	6.13	
Total BTEX	<0.300	0.300	10/11/2024	ND					
Surrogate: 4-Bromofluorobenzene (PID	106 9	% 77.5-12	5						
Chloride, SM4500Cl-B	mg/	′kg	Analyze	d By: HM					
Analyte	Result	Reporting Limit	Analyzed	Method Blank	BS	% Recovery	True Value QC	RPD	Qualifier
Chloride	80.0	16.0	10/11/2024	ND	432	108	400	0.00	
TPH 8015M	mg/	′kg	Analyze	d By: MS					
Analyte	Result	Reporting Limit	Analyzed	Method Blank	BS	% Recovery	True Value QC	RPD	Qualifier
GRO C6-C10*	<10.0	10.0	10/11/2024	ND	217	109	200	4.18	
DRO >C10-C28*	<10.0	10.0	10/11/2024	ND	193	96.4	200	2.21	
EXT DRO >C28-C36	<10.0	10.0	10/11/2024	ND					
Surrogate: 1-Chlorooctane	104 9	% 48.2-13	4						
Surrogate: 1-Chlorooctadecane	110 9	% 49.1-14	8						

Cardinal Laboratories

*=Accredited Analyte

Celeg D. Keine

Celey D. Keene, Lab Director/Quality Manager



	Cliff Brur P.O. Box			
	Fax To:	(575) 397-0397		
Received:	10/10/2024		Sampling Date:	10/07/2024
Reported:	10/16/2024		Sampling Type:	Soil
Project Name:	CEDAR CANYON 16-1		Sampling Condition:	Cool & Intact
Project Number:	(6/10/20 & 7/14/20)		Sample Received By:	Tamara Oldaker
Project Location:	OXY -EDDY COUNTY NM			

Sample ID: BOTTOM SAMPLE 7 @ 2' (H246180-07)

BTEX 8021B	mg/	/kg	Analyze	d By: JH					
Analyte	Result	Reporting Limit	Analyzed	Method Blank	BS	% Recovery	True Value QC	RPD	Qualifier
Benzene*	<0.050	0.050	10/11/2024	ND	2.06	103	2.00	3.05	
Toluene*	<0.050	0.050	10/11/2024	ND	2.18	109	2.00	1.56	
Ethylbenzene*	<0.050	0.050	10/11/2024	ND	2.34	117	2.00	4.77	
Total Xylenes*	<0.150	0.150	10/11/2024	ND	7.05	118	6.00	6.13	
Total BTEX	<0.300	0.300	10/11/2024	ND					
Surrogate: 4-Bromofluorobenzene (PID	110 9	% 77.5-12	5						
Chloride, SM4500Cl-B	mg/	/kg	Analyzed By: HM						
Analyte	Result	Reporting Limit	Analyzed	Method Blank	BS	% Recovery	True Value QC	RPD	Qualifier
Chloride	80.0	16.0	10/11/2024	ND	432	108	400	0.00	
TPH 8015M	mg/	/kg	Analyze	d By: MS					
Analyte	Result	Reporting Limit	Analyzed	Method Blank	BS	% Recovery	True Value QC	RPD	Qualifier
GRO C6-C10*	<10.0	10.0	10/11/2024	ND	217	109	200	4.18	
DRO >C10-C28*	<10.0	10.0	10/11/2024	ND	193	96.4	200	2.21	
EXT DRO >C28-C36	<10.0	10.0	10/11/2024	ND					
Surrogate: 1-Chlorooctane	97.7	% 48.2-13	4						
Surrogate: 1-Chlorooctadecane	104 9	% 49.1-14	8						

Cardinal Laboratories

*=Accredited Analyte

Celeg D. Keine

Celey D. Keene, Lab Director/Quality Manager



		BBC Intern Cliff Brunso P.O. Box 80 Hobbs NM,	05		
		Fax To:	(575) 397-0397		
Received:	10/10/2024			Sampling Date:	10/07/2024
Reported:	10/16/2024			Sampling Type:	Soil
Project Name:	CEDAR CANYON 16-	1		Sampling Condition:	Cool & Intact
Project Number:	(6/10/20 & 7/14/20)		Sample Received By:	Tamara Oldaker
Project Location:	OXY -EDDY COUNTY	(NM			

Sample ID: BOTTOM SAMPLE 8 @ 1' (H246180-08)

BTEX 8021B	mg/	/kg	Analyze	d By: JH					
Analyte	Result	Reporting Limit	Analyzed	Method Blank	BS	% Recovery	True Value QC	RPD	Qualifier
Benzene*	<0.050	0.050	10/11/2024	ND	2.06	103	2.00	3.05	
Toluene*	<0.050	0.050	10/11/2024	ND	2.18	109	2.00	1.56	
Ethylbenzene*	<0.050	0.050	10/11/2024	ND	2.34	117	2.00	4.77	
Total Xylenes*	<0.150	0.150	10/11/2024	ND	7.05	118	6.00	6.13	
Total BTEX	<0.300	0.300	10/11/2024	ND					
Surrogate: 4-Bromofluorobenzene (PID	110 9	% 77.5-12	5						
Chloride, SM4500Cl-B	mg/	/kg	Analyzed By: HM						
Analyte	Result	Reporting Limit	Analyzed	Method Blank	BS	% Recovery	True Value QC	RPD	Qualifier
Chloride	80.0	16.0	10/11/2024	ND	432	108	400	0.00	
TPH 8015M	mg/	/kg	Analyze	d By: MS					
Analyte	Result	Reporting Limit	Analyzed	Method Blank	BS	% Recovery	True Value QC	RPD	Qualifier
GRO C6-C10*	<10.0	10.0	10/11/2024	ND	217	109	200	4.18	
DRO >C10-C28*	<10.0	10.0	10/11/2024	ND	193	96.4	200	2.21	
EXT DRO >C28-C36	<10.0	10.0	10/11/2024	ND					
Surrogate: 1-Chlorooctane	92.3	% 48.2-13	4						
Surrogate: 1-Chlorooctadecane	98.3	% 49.1-14	8						

Cardinal Laboratories

*=Accredited Analyte

Celeg D. Keine

Celey D. Keene, Lab Director/Quality Manager



	BBC Inter Cliff Bruns P.O. Box 8 Hobbs NM	305		
	Fax To:	(575) 397-0397	7	
Received:	10/10/2024		Sampling Date:	10/07/2024
Reported:	10/16/2024		Sampling Type:	Soil
Project Name:	CEDAR CANYON 16-1		Sampling Condition:	Cool & Intact
Project Number:	(6/10/20 & 7/14/20)		Sample Received By:	Tamara Oldaker
Project Location:	OXY -EDDY COUNTY NM			

Sample ID: BOTTOM SAMPLE 9 @ 1' (H246180-09)

BTEX 8021B	mg/	′kg	Analyze	d By: JH					
Analyte	Result	Reporting Limit	Analyzed	Method Blank	BS	% Recovery	True Value QC	RPD	Qualifier
Benzene*	<0.050	0.050	10/11/2024	ND	2.06	103	2.00	3.05	
Toluene*	<0.050	0.050	10/11/2024	ND	2.18	109	2.00	1.56	
Ethylbenzene*	<0.050	0.050	10/11/2024	ND	2.34	117	2.00	4.77	
Total Xylenes*	<0.150	0.150	10/11/2024	ND	7.05	118	6.00	6.13	
Total BTEX	<0.300	0.300	10/11/2024	ND					
Surrogate: 4-Bromofluorobenzene (PID	112 9	% 77.5-12	5						
Chloride, SM4500Cl-B	mg/	′kg	Analyzed By: HM						
Analyte	Result	Reporting Limit	Analyzed	Method Blank	BS	% Recovery	True Value QC	RPD	Qualifier
Chloride	80.0	16.0	10/11/2024	ND	432	108	400	0.00	
TPH 8015M	mg/	′kg	Analyze	d By: MS					
Analyte	Result	Reporting Limit	Analyzed	Method Blank	BS	% Recovery	True Value QC	RPD	Qualifier
GRO C6-C10*	<10.0	10.0	10/11/2024	ND	217	109	200	4.18	
DRO >C10-C28*	<10.0	10.0	10/11/2024	ND	193	96.4	200	2.21	
EXT DRO >C28-C36	<10.0	10.0	10/11/2024	ND					
Surrogate: 1-Chlorooctane	77.1	% 48.2-13	4						
Surrogate: 1-Chlorooctadecane	80.4	% 49.1-14	8						

Cardinal Laboratories

*=Accredited Analyte

Celeg D. Keine

Celey D. Keene, Lab Director/Quality Manager



BBC International, Inc. **Cliff Brunson** P.O. Box 805 Hobbs NM, 88241 Fax To: (575) 397-0397 Received: 10/10/2024 Sampling Date: 10/07/2024 Reported: Sampling Type: Soil 10/16/2024 Project Name: CEDAR CANYON 16-1 Sampling Condition: Cool & Intact Tamara Oldaker Project Number: (6/10/20 & 7/14/20) Sample Received By:

Sample ID: BOTTOM SAMPLE 10 @ 1' (H246180-10)

OXY -EDDY COUNTY NM

Project Location:

BTEX 8021B	mg/	kg	Analyze	d By: JH					
Analyte	Result	Reporting Limit	Analyzed	Method Blank	BS	% Recovery	True Value QC	RPD	Qualifier
Benzene*	<0.050	0.050	10/11/2024	ND	2.05	103	2.00	0.797	
Toluene*	<0.050	0.050	10/11/2024	ND	2.18	109	2.00	2.16	
Ethylbenzene*	<0.050	0.050	10/11/2024	ND	2.22	111	2.00	3.62	
Total Xylenes*	<0.150	0.150	10/11/2024	ND	6.76	113	6.00	3.72	
Total BTEX	<0.300	0.300	10/11/2024	ND					
Surrogate: 4-Bromofluorobenzene (PID	118 %	6 77.5-12	5						
Chloride, SM4500Cl-B	mg/	kg	Analyzed By: AC						
Analyte	Result	Reporting Limit	Analyzed	Method Blank	BS	% Recovery	True Value QC	RPD	Qualifier
Chloride	112	16.0	10/14/2024	ND	416	104	400	3.77	
TPH 8015M	mg/	kg	Analyze	d By: MS					
Analyte	Result	Reporting Limit	Analyzed	Method Blank	BS	% Recovery	True Value QC	RPD	Qualifier
GRO C6-C10*	<10.0	10.0	10/11/2024	ND	217	109	200	4.18	
DRO >C10-C28*	<10.0	10.0	10/11/2024	ND	193	96.4	200	2.21	
EXT DRO >C28-C36	<10.0	10.0	10/11/2024	ND					
Surrogate: 1-Chlorooctane	110 %	6 48.2-13	4						
Surrogate: 1-Chlorooctadecane	118 %	6 49.1-14	0						

Cardinal Laboratories

*=Accredited Analyte

Celey D. Keene

Celey D. Keene, Lab Director/Quality Manager



BBC International, Inc. **Cliff Brunson** P.O. Box 805 Hobbs NM, 88241 Fax To: (575) 397-0397 Received: 10/10/2024 Sampling Date: 10/07/2024 Reported: Sampling Type: Soil 10/16/2024 Project Name: CEDAR CANYON 16-1 Sampling Condition: Cool & Intact Tamara Oldaker Project Number: (6/10/20 & 7/14/20) Sample Received By:

Sample ID: BOTTOM SAMPLE 11 @ 1' (H246180-11)

OXY -EDDY COUNTY NM

Project Location:

BTEX 8021B	mg/	/kg	Analyze	d By: JH					
Analyte	Result	Reporting Limit	Analyzed	Method Blank	BS	% Recovery	True Value QC	RPD	Qualifier
Benzene*	<0.050	0.050	10/11/2024	ND	2.05	103	2.00	0.797	
Toluene*	<0.050	0.050	10/11/2024	ND	2.18	109	2.00	2.16	
Ethylbenzene*	<0.050	0.050	10/11/2024	ND	2.22	111	2.00	3.62	
Total Xylenes*	<0.150	0.150	10/11/2024	ND	6.76	113	6.00	3.72	
Total BTEX	<0.300	0.300	10/11/2024	ND					
Surrogate: 4-Bromofluorobenzene (PID	122	% 77.5-12	5						
Chloride, SM4500Cl-B	mg,	/kg	Analyzed By: AC						
Analyte	Result	Reporting Limit	Analyzed	Method Blank	BS	% Recovery	True Value QC	RPD	Qualifier
Chloride	64.0	16.0	10/14/2024	ND	416	104	400	3.77	
TPH 8015M	mg/	/kg	Analyze	d By: MS					
Analyte	Result	Reporting Limit	Analyzed	Method Blank	BS	% Recovery	True Value QC	RPD	Qualifier
GRO C6-C10*	<10.0	10.0	10/11/2024	ND	217	109	200	4.18	
DRO >C10-C28*	<10.0	10.0	10/11/2024	ND	193	96.4	200	2.21	
EXT DRO >C28-C36	<10.0	10.0	10/11/2024	ND					
Surrogate: 1-Chlorooctane	107	% 48.2-13	4						
Surrogate: 1-Chlorooctadecane	112 9	% 49.1-14	0						

Cardinal Laboratories

*=Accredited Analyte

Celey D. Keene

Celey D. Keene, Lab Director/Quality Manager



BBC International, Inc. **Cliff Brunson** P.O. Box 805 Hobbs NM, 88241 Fax To: (575) 397-0397 Received: 10/10/2024 Sampling Date: 10/07/2024 Reported: Sampling Type: Soil 10/16/2024 Project Name: CEDAR CANYON 16-1 Sampling Condition: Cool & Intact Tamara Oldaker Project Number: (6/10/20 & 7/14/20) Sample Received By:

Sample ID: BOTTOM SAMPLE 12 @ 1' (H246180-12)

OXY -EDDY COUNTY NM

Project Location:

BTEX 8021B	mg/	kg	Analyze	d By: JH					
Analyte	Result	Reporting Limit	Analyzed	Method Blank	BS	% Recovery	True Value QC	RPD	Qualifier
Benzene*	<0.050	0.050	10/11/2024	ND	2.05	103	2.00	0.797	
Toluene*	<0.050	0.050	10/11/2024	ND	2.18	109	2.00	2.16	
Ethylbenzene*	<0.050	0.050	10/11/2024	ND	2.22	111	2.00	3.62	
Total Xylenes*	<0.150	0.150	10/11/2024	ND	6.76	113	6.00	3.72	
Total BTEX	<0.300	0.300	10/11/2024	ND					
Surrogate: 4-Bromofluorobenzene (PID	125 %	6 77.5-12	5						
Chloride, SM4500Cl-B	mg/	kg	Analyzed By: AC						
Analyte	Result	Reporting Limit	Analyzed	Method Blank	BS	% Recovery	True Value QC	RPD	Qualifier
Chloride	64.0	16.0	10/14/2024	ND	416	104	400	3.77	
TPH 8015M	mg/	kg	Analyze	d By: MS					
Analyte	Result	Reporting Limit	Analyzed	Method Blank	BS	% Recovery	True Value QC	RPD	Qualifier
GRO C6-C10*	<10.0	10.0	10/11/2024	ND	217	109	200	4.18	
DRO >C10-C28*	<10.0	10.0	10/11/2024	ND	193	96.4	200	2.21	
EXT DRO >C28-C36	<10.0	10.0	10/11/2024	ND					
Surrogate: 1-Chlorooctane	88.1 9	48.2-13	4						
Surrogate: 1-Chlorooctadecane	98.0 9	% 49.1-14	8						

Cardinal Laboratories

*=Accredited Analyte

Celey D. Keene

Celey D. Keene, Lab Director/Quality Manager



BBC International, Inc. **Cliff Brunson** P.O. Box 805 Hobbs NM, 88241 Fax To: (575) 397-0397 Received: 10/10/2024 Sampling Date: 10/07/2024 Reported: Sampling Type: Soil 10/16/2024 Project Name: CEDAR CANYON 16-1 Sampling Condition: Cool & Intact Tamara Oldaker Project Number: (6/10/20 & 7/14/20) Sample Received By:

Sample ID: BOTTOM SAMPLE 13 @ 1' (H246180-13)

OXY -EDDY COUNTY NM

Project Location:

BTEX 8021B	mg/	/kg	Analyze	d By: JH					
Analyte	Result	Reporting Limit	Analyzed	Method Blank	BS	% Recovery	True Value QC	RPD	Qualifier
Benzene*	<0.050	0.050	10/11/2024	ND	2.05	103	2.00	0.797	
Toluene*	<0.050	0.050	10/11/2024	ND	2.18	109	2.00	2.16	
Ethylbenzene*	<0.050	0.050	10/11/2024	ND	2.22	111	2.00	3.62	
Total Xylenes*	<0.150	0.150	10/11/2024	ND	6.76	113	6.00	3.72	
Total BTEX	<0.300	0.300	10/11/2024	ND					
Surrogate: 4-Bromofluorobenzene (PID	120 9	% 77.5-12	5						
Chloride, SM4500Cl-B	mg/	/kg	Analyzed By: AC						
Analyte	Result	Reporting Limit	Analyzed	Method Blank	BS	% Recovery	True Value QC	RPD	Qualifier
Chloride	96.0	16.0	10/14/2024	ND	416	104	400	3.77	
TPH 8015M	mg/	/kg	Analyze	d By: MS					
Analyte	Result	Reporting Limit	Analyzed	Method Blank	BS	% Recovery	True Value QC	RPD	Qualifier
GRO C6-C10*	<10.0	10.0	10/11/2024	ND	217	109	200	4.18	
DRO >C10-C28*	<10.0	10.0	10/11/2024	ND	193	96.4	200	2.21	
EXT DRO >C28-C36	<10.0	10.0	10/11/2024	ND					
Surrogate: 1-Chlorooctane	97.1	% 48.2-13	4						
Surrogate: 1-Chlorooctadecane	103 9	% 49.1-14	0						

Cardinal Laboratories

*=Accredited Analyte

Celey D. Keene

Celey D. Keene, Lab Director/Quality Manager



BBC International, Inc. **Cliff Brunson** P.O. Box 805 Hobbs NM, 88241 Fax To: (575) 397-0397 Received: 10/10/2024 Sampling Date: 10/07/2024 Reported: Sampling Type: Soil 10/16/2024 Project Name: CEDAR CANYON 16-1 Sampling Condition: Cool & Intact Tamara Oldaker Project Number: (6/10/20 & 7/14/20) Sample Received By: Project Location: **OXY -EDDY COUNTY NM**

Sample ID: BOTTOM SAMPLE 14 @ 1' (H246180-14)

BTEX 8021B	mg/	′kg	Analyze	d By: JH					
Analyte	Result	Reporting Limit	Analyzed	Method Blank	BS	% Recovery	True Value QC	RPD	Qualifier
Benzene*	<0.050	0.050	10/11/2024	ND	2.05	103	2.00	0.797	
Toluene*	<0.050	0.050	10/11/2024	ND	2.18	109	2.00	2.16	
Ethylbenzene*	<0.050	0.050	10/11/2024	ND	2.22	111	2.00	3.62	
Total Xylenes*	<0.150	0.150	10/11/2024	ND	6.76	113	6.00	3.72	
Total BTEX	<0.300	0.300	10/11/2024	ND					
Surrogate: 4-Bromofluorobenzene (PID	120 9	% 77.5-12	5						
Chloride, SM4500Cl-B	mg/	′kg	Analyzed By: AC						
Analyte	Result	Reporting Limit	Analyzed	Method Blank	BS	% Recovery	True Value QC	RPD	Qualifier
Chloride	96.0	16.0	10/14/2024	ND	416	104	400	3.77	
TPH 8015M	mg/	′kg	Analyze	d By: MS					
Analyte	Result	Reporting Limit	Analyzed	Method Blank	BS	% Recovery	True Value QC	RPD	Qualifier
GRO C6-C10*	<10.0	10.0	10/11/2024	ND	217	109	200	4.18	
DRO >C10-C28*	<10.0	10.0	10/11/2024	ND	193	96.4	200	2.21	
EXT DRO >C28-C36	<10.0	10.0	10/11/2024	ND					
Surrogate: 1-Chlorooctane	92.2	% 48.2-13	4						
Surrogate: 1-Chlorooctadecane	97.7	% 49.1-14	8						

Cardinal Laboratories

*=Accredited Analyte

Celey D. Keene

Celey D. Keene, Lab Director/Quality Manager



BBC International, Inc. **Cliff Brunson** P.O. Box 805 Hobbs NM, 88241 Fax To: (575) 397-0397 Received: 10/10/2024 Sampling Date: 10/07/2024 Reported: Sampling Type: Soil 10/16/2024 Project Name: CEDAR CANYON 16-1 Sampling Condition: Cool & Intact Tamara Oldaker Project Number: (6/10/20 & 7/14/20) Sample Received By: Project Location: **OXY -EDDY COUNTY NM**

Sample ID: BOTTOM SAMPLE 15 @ 1' (H246180-15)

BTEX 8021B	mg/	/kg	Analyze	d By: JH					
Analyte	Result	Reporting Limit	Analyzed	Method Blank	BS	% Recovery	True Value QC	RPD	Qualifier
Benzene*	<0.050	0.050	10/11/2024	ND	2.05	103	2.00	0.797	
Toluene*	<0.050	0.050	10/11/2024	ND	2.18	109	2.00	2.16	
Ethylbenzene*	<0.050	0.050	10/11/2024	ND	2.22	111	2.00	3.62	
Total Xylenes*	<0.150	0.150	10/11/2024	ND	6.76	113	6.00	3.72	
Total BTEX	<0.300	0.300	10/11/2024	ND					
Surrogate: 4-Bromofluorobenzene (PID	123 9	% 77.5-12	5						
Chloride, SM4500Cl-B	mg/	/kg	Analyzed By: AC						
Analyte	Result	Reporting Limit	Analyzed	Method Blank	BS	% Recovery	True Value QC	RPD	Qualifier
Chloride	144	16.0	10/14/2024	ND	416	104	400	3.77	
TPH 8015M	mg/	/kg	Analyze	Analyzed By: MS					
Analyte	Result	Reporting Limit	Analyzed	Method Blank	BS	% Recovery	True Value QC	RPD	Qualifier
GRO C6-C10*	<10.0	10.0	10/11/2024	ND	217	109	200	4.18	
DRO >C10-C28*	<10.0	10.0	10/11/2024	ND	193	96.4	200	2.21	
EXT DRO >C28-C36	<10.0	10.0	10/11/2024	ND					
Surrogate: 1-Chlorooctane	95.4	% 48.2-13	4						
Surrogate: 1-Chlorooctadecane	98.5	% 49.1-14	8						

Cardinal Laboratories

*=Accredited Analyte

Celey D. Keene

Celey D. Keene, Lab Director/Quality Manager



	CI P.	BC Interna liff Brunsor .O. Box 80 lobbs NM, 8				
	Fa	ax To:	(575) 397-0397			
Received:	10/10/2024			Sampling Date:	10	/07/2024
Reported:	10/16/2024			Sampling Type:	So	il
Project Name:	CEDAR CANYON 16-1			Sampling Condition:	Co	ol & Intact
Project Number:	(6/10/20 & 7/14/20)			Sample Received By:	Та	mara Oldaker
Project Location:	OXY -EDDY COUNTY NI	М				

Sample ID: BOTTOM SAMPLE 16 @ 1' (H246180-16)

BTEX 8021B	mg/kg		Analyzed By: JH						
Analyte	Result	Reporting Limit	Analyzed	Method Blank	BS	% Recovery	True Value QC	RPD	Qualifier
Benzene*	<0.050	0.050	10/11/2024	ND	2.05	103	2.00	0.797	
Toluene*	<0.050	0.050	10/11/2024	ND	2.18	109	2.00	2.16	
Ethylbenzene*	<0.050	0.050	10/11/2024	ND	2.22	111	2.00	3.62	
Total Xylenes*	<0.150	0.150	10/11/2024	ND	6.76	113	6.00	3.72	
Total BTEX	<0.300	0.300	10/11/2024	ND					
Surrogate: 4-Bromofluorobenzene (PID	120	% 77.5-12	5						
Chloride, SM4500Cl-B	mg/kg		Analyzed By: AC						
Analyte	Result	Reporting Limit	Analyzed	Method Blank	BS	% Recovery	True Value QC	RPD	Qualifier
Chloride	80.0	16.0	10/14/2024	ND	416	104	400	3.77	
TPH 8015M	mg/kg		Analyzed By: MS						
Analyte	Result	Reporting Limit	Analyzed	Method Blank	BS	% Recovery	True Value QC	RPD	Qualifier
GRO C6-C10*	<10.0	10.0	10/11/2024	ND	217	109	200	4.18	
DRO >C10-C28*	<10.0	10.0	10/11/2024	ND	193	96.4	200	2.21	
EXT DRO >C28-C36	<10.0	10.0	10/11/2024	ND					
Surrogate: 1-Chlorooctane	94.0 % 48.2-13		4						
Surrogate: 1-Chlorooctadecane	100	% 49.1-14	0						

Cardinal Laboratories

*=Accredited Analyte

Celeg D. Keine

Celey D. Keene, Lab Director/Quality Manager



BBC International, Inc. **Cliff Brunson** P.O. Box 805 Hobbs NM, 88241 Fax To: (575) 397-0397 Received: 10/10/2024 Sampling Date: 10/07/2024 Reported: Sampling Type: Soil 10/16/2024 Project Name: CEDAR CANYON 16-1 Sampling Condition: Cool & Intact Tamara Oldaker Project Number: (6/10/20 & 7/14/20) Sample Received By:

Sample ID: BOTTOM SAMPLE 17 @ 1' (H246180-17)

OXY -EDDY COUNTY NM

Project Location:

BTEX 8021B	mg/kg		Analyzed By: JH						
Analyte	Result	Reporting Limit	Analyzed	Method Blank	BS	% Recovery	True Value QC	RPD	Qualifier
Benzene*	<0.050	0.050	10/11/2024	ND	2.05	103	2.00	0.797	
Toluene*	<0.050	0.050	10/11/2024	ND	2.18	109	2.00	2.16	
Ethylbenzene*	<0.050	0.050	10/11/2024	ND	2.22	111	2.00	3.62	
Total Xylenes*	<0.150	0.150	10/11/2024	ND	6.76	113	6.00	3.72	
Total BTEX	<0.300	0.300	10/11/2024	ND					
Surrogate: 4-Bromofluorobenzene (PID	122 9	% 77.5-12	5						
Chloride, SM4500Cl-B	mg/kg		Analyzed By: AC						
Analyte	Result	Reporting Limit	Analyzed	Method Blank	BS	% Recovery	True Value QC	RPD	Qualifier
Chloride	80.0	16.0	10/14/2024	ND	416	104	400	3.77	
TPH 8015M	mg/kg		Analyzed By: MS						
Analyte	Result	Reporting Limit	Analyzed	Method Blank	BS	% Recovery	True Value QC	RPD	Qualifier
GRO C6-C10*	<10.0	10.0	10/11/2024	ND	217	109	200	4.18	
DRO >C10-C28*	<10.0	10.0	10/11/2024	ND	193	96.4	200	2.21	
EXT DRO >C28-C36	<10.0	10.0	10/11/2024	ND					
Surrogate: 1-Chlorooctane	98.7	% 48.2-13	4						
Surrogate: 1-Chlorooctadecane	105 9	% 49.1-14	8						

Cardinal Laboratories

*=Accredited Analyte

Celey D. Keene

Celey D. Keene, Lab Director/Quality Manager



BBC International, Inc. **Cliff Brunson** P.O. Box 805 Hobbs NM, 88241 Fax To: (575) 397-0397 Received: 10/10/2024 Sampling Date: 10/07/2024 Reported: Sampling Type: Soil 10/16/2024 Project Name: CEDAR CANYON 16-1 Sampling Condition: Cool & Intact Tamara Oldaker Project Number: (6/10/20 & 7/14/20) Sample Received By: Project Location: **OXY -EDDY COUNTY NM**

Sample ID: BOTTOM SAMPLE 18 @ 1' (H246180-18)

BTEX 8021B	mg/kg		Analyzed By: JH						
Analyte	Result	Reporting Limit	Analyzed	Method Blank	BS	% Recovery	True Value QC	RPD	Qualifier
Benzene*	<0.050	0.050	10/11/2024	ND	2.05	103	2.00	0.797	
Toluene*	<0.050	0.050	10/11/2024	ND	2.18	109	2.00	2.16	
Ethylbenzene*	<0.050	0.050	10/11/2024	ND	2.22	111	2.00	3.62	
Total Xylenes*	<0.150	0.150	10/11/2024	ND	6.76	113	6.00	3.72	
Total BTEX	<0.300	0.300	10/11/2024	ND					
Surrogate: 4-Bromofluorobenzene (PID	122 9	% 77.5-12	5						
Chloride, SM4500Cl-B	mg/kg		Analyzed By: AC						
Analyte	Result	Reporting Limit	Analyzed	Method Blank	BS	% Recovery	True Value QC	RPD	Qualifier
Chloride	80.0	16.0	10/14/2024	ND	416	104	400	3.77	
TPH 8015M	mg/kg		Analyzed By: MS						
Analyte	Result	Reporting Limit	Analyzed	Method Blank	BS	% Recovery	True Value QC	RPD	Qualifier
GRO C6-C10*	<10.0	10.0	10/11/2024	ND	217	109	200	4.18	
DRO >C10-C28*	<10.0	10.0	10/11/2024	ND	193	96.4	200	2.21	
EXT DRO >C28-C36	<10.0	10.0	10/11/2024	ND					
Surrogate: 1-Chlorooctane	133 9	48.2-13	4						
Surrogate: 1-Chlorooctadecane	145 9	% 49.1-14	0						

Cardinal Laboratories

*=Accredited Analyte

Celey D. Keene

Celey D. Keene, Lab Director/Quality Manager



BBC International, Inc. **Cliff Brunson** P.O. Box 805 Hobbs NM, 88241 Fax To: (575) 397-0397 Received: 10/10/2024 Sampling Date: 10/07/2024 Reported: Sampling Type: Soil 10/16/2024 Project Name: CEDAR CANYON 16-1 Sampling Condition: Cool & Intact Tamara Oldaker Project Number: (6/10/20 & 7/14/20) Sample Received By:

Sample ID: BOTTOM SAMPLE 19 @ 1' (H246180-19)

OXY -EDDY COUNTY NM

Project Location:

BTEX 8021B	mg/	/kg	Analyze	d By: JH					
Analyte	Result	Reporting Limit	Analyzed	Method Blank	BS	% Recovery	True Value QC	RPD	Qualifier
Benzene*	<0.050	0.050	10/11/2024	ND	2.05	103	2.00	0.797	
Toluene*	<0.050	0.050	10/11/2024	ND	2.18	109	2.00	2.16	
Ethylbenzene*	<0.050	0.050	10/11/2024	ND	2.22	111	2.00	3.62	
Total Xylenes*	<0.150	0.150	10/11/2024	ND	6.76	113	6.00	3.72	
Total BTEX	<0.300	0.300	10/11/2024	ND					
Surrogate: 4-Bromofluorobenzene (PID	120 9	% 77.5-12	5						
Chloride, SM4500Cl-B	mg/	/kg	Analyze	d By: AC					
Analyte	Result	Reporting Limit	Analyzed	Method Blank	BS	% Recovery	True Value QC	RPD	Qualifier
Chloride	80.0	16.0	10/14/2024	ND	416	104	400	3.77	
TPH 8015M	mg/	/kg	Analyze	d By: MS					
Analyte	Result	Reporting Limit	Analyzed	Method Blank	BS	% Recovery	True Value QC	RPD	Qualifier
GRO C6-C10*	<10.0	10.0	10/11/2024	ND	217	109	200	4.18	
DRO >C10-C28*	<10.0	10.0	10/11/2024	ND	193	96.4	200	2.21	
EXT DRO >C28-C36	<10.0	10.0	10/11/2024	ND					
Surrogate: 1-Chlorooctane	105 9	% 48.2-13	4						
Surrogate: 1-Chlorooctadecane	109 9	% 49.1-14	0						

Cardinal Laboratories

*=Accredited Analyte

Celey D. Keene

Celey D. Keene, Lab Director/Quality Manager



BBC International, Inc. **Cliff Brunson** P.O. Box 805 Hobbs NM, 88241 Fax To: (575) 397-0397 Received: 10/10/2024 Sampling Date: 10/07/2024 Reported: Sampling Type: Soil 10/16/2024 Project Name: CEDAR CANYON 16-1 Sampling Condition: Cool & Intact Tamara Oldaker Project Number: (6/10/20 & 7/14/20) Sample Received By: Project Location: **OXY -EDDY COUNTY NM**

Sample ID: BOTTOM SAMPLE 20 @ 1' (H246180-20)

BTEX 8021B	mg/	'kg	Analyze	d By: JH					
Analyte	Result	Reporting Limit	Analyzed	Method Blank	BS	% Recovery	True Value QC	RPD	Qualifier
Benzene*	<0.050	0.050	10/11/2024	ND	2.05	103	2.00	0.797	
Toluene*	<0.050	0.050	10/11/2024	ND	2.18	109	2.00	2.16	
Ethylbenzene*	<0.050	0.050	10/11/2024	ND	2.22	111	2.00	3.62	
Total Xylenes*	<0.150	0.150	10/11/2024	ND	6.76	113	6.00	3.72	
Total BTEX	<0.300	0.300	10/11/2024	ND					
Surrogate: 4-Bromofluorobenzene (PID	120 9	% 77.5-12	5						
Chloride, SM4500Cl-B	mg/	'kg	Analyze	d By: AC					
Analyte	Result	Reporting Limit	Analyzed	Method Blank	BS	% Recovery	True Value QC	RPD	Qualifier
Chloride	96.0	16.0	10/14/2024	ND	416	104	400	3.77	
TPH 8015M	mg/	kg	Analyze	d By: MS					
Analyte	Result	Reporting Limit	Analyzed	Method Blank	BS	% Recovery	True Value QC	RPD	Qualifier
GRO C6-C10*	<10.0	10.0	10/11/2024	ND	217	109	200	4.18	
DRO >C10-C28*	<10.0	10.0	10/11/2024	ND	193	96.4	200	2.21	
EXT DRO >C28-C36	<10.0	10.0	10/11/2024	ND					
Surrogate: 1-Chlorooctane	110 9	48.2-13	4						
Surrogate: 1-Chlorooctadecane	116 9	49.1-14	8						

Cardinal Laboratories

*=Accredited Analyte

Celey D. Keene

Celey D. Keene, Lab Director/Quality Manager



BBC International, Inc. **Cliff Brunson** P.O. Box 805 Hobbs NM, 88241 Fax To: (575) 397-0397 Received: 10/10/2024 Sampling Date: 10/07/2024 Reported: Sampling Type: Soil 10/16/2024 Project Name: CEDAR CANYON 16-1 Sampling Condition: Cool & Intact Tamara Oldaker Project Number: (6/10/20 & 7/14/20) Sample Received By: Project Location: **OXY -EDDY COUNTY NM**

Sample ID: BOTTOM SAMPLE 21 @ 1' (H246180-21)

BTEX 8021B	mg	′kg	Analyze	d By: JH					
Analyte	Result	Reporting Limit	Analyzed	Method Blank	BS	% Recovery	True Value QC	RPD	Qualifier
Benzene*	<0.050	0.050	10/11/2024	ND	2.05	103	2.00	0.797	
Toluene*	<0.050	0.050	10/11/2024	ND	2.18	109	2.00	2.16	
Ethylbenzene*	<0.050	0.050	10/11/2024	ND	2.22	111	2.00	3.62	
Total Xylenes*	<0.150	0.150	10/11/2024	ND	6.76	113	6.00	3.72	
Total BTEX	<0.300	0.300	10/11/2024	ND					
Surrogate: 4-Bromofluorobenzene (PID	119	% 77.5-12	5						
Chloride, SM4500Cl-B	mg	′kg	Analyze	d By: AC					
Analyte	Result	Reporting Limit	Analyzed	Method Blank	BS	% Recovery	True Value QC	RPD	Qualifier
Chloride	96.0	16.0	10/14/2024	ND	416	104	400	3.77	
TPH 8015M	mg	′kg	Analyze	d By: MS					
Analyte	Result	Reporting Limit	Analyzed	Method Blank	BS	% Recovery	True Value QC	RPD	Qualifier
GRO C6-C10*	<10.0	10.0	10/11/2024	ND	202	101	200	2.74	
DRO >C10-C28*	<10.0	10.0	10/11/2024	ND	199	99.7	200	4.17	
EXT DRO >C28-C36	<10.0	10.0	10/11/2024	ND					
Surrogate: 1-Chlorooctane	76.0	% 48.2-13	4						
Surrogate: 1-Chlorooctadecane	59.5	% 49.1-14	8						

Cardinal Laboratories

*=Accredited Analyte

Celey D. Keene

Celey D. Keene, Lab Director/Quality Manager



BBC International, Inc. **Cliff Brunson** P.O. Box 805 Hobbs NM, 88241 Fax To: (575) 397-0397 Received: 10/10/2024 Sampling Date: 10/07/2024 Reported: Sampling Type: Soil 10/16/2024 Project Name: CEDAR CANYON 16-1 Sampling Condition: Cool & Intact Tamara Oldaker Project Number: (6/10/20 & 7/14/20) Sample Received By:

Sample ID: BOTTOM SAMPLE 22 @ 1' (H246180-22)

OXY -EDDY COUNTY NM

Project Location:

BTEX 8021B	mg/	kg	Analyze	d By: JH					
Analyte	Result	Reporting Limit	Analyzed	Method Blank	BS	% Recovery	True Value QC	RPD	Qualifier
Benzene*	<0.050	0.050	10/11/2024	ND	2.05	103	2.00	0.797	
Toluene*	<0.050	0.050	10/11/2024	ND	2.18	109	2.00	2.16	
Ethylbenzene*	<0.050	0.050	10/11/2024	ND	2.22	111	2.00	3.62	
Total Xylenes*	<0.150	0.150	10/11/2024	ND	6.76	113	6.00	3.72	
Total BTEX	<0.300	0.300	10/11/2024	ND					
Surrogate: 4-Bromofluorobenzene (PID	123 9	% 77.5-12	5						
Chloride, SM4500Cl-B	mg/	kg	Analyze	d By: AC					
Analyte	Result	Reporting Limit	Analyzed	Method Blank	BS	% Recovery	True Value QC	RPD	Qualifier
Chloride	160	16.0	10/14/2024	ND	416	104	400	3.77	
TPH 8015M	mg/	kg	Analyze	d By: MS					
Analyte	Result	Reporting Limit	Analyzed	Method Blank	BS	% Recovery	True Value QC	RPD	Qualifier
GRO C6-C10*	<10.0	10.0	10/11/2024	ND	202	101	200	2.74	
DRO >C10-C28*	<10.0	10.0	10/11/2024	ND	199	99.7	200	4.17	
EXT DRO >C28-C36	<10.0	10.0	10/11/2024	ND					
Surrogate: 1-Chlorooctane	96.8	% 48.2-13	4						
Surrogate: 1-Chlorooctadecane	79.6	% 49.1-14	8						

Cardinal Laboratories

*=Accredited Analyte

Celey D. Keene

Celey D. Keene, Lab Director/Quality Manager



	Cliff Brur P.O. Box			
	Fax To:	(575) 397-0397		
Received:	10/10/2024		Sampling Date:	10/07/2024
Reported:	10/16/2024		Sampling Type:	Soil
Project Name:	CEDAR CANYON 16-1		Sampling Condition:	Cool & Intact
Project Number:	(6/10/20 & 7/14/20)		Sample Received By:	Tamara Oldaker
Project Location:	OXY -EDDY COUNTY NM			

Sample ID: BOTTOM SAMPLE 23 @ 1' (H246180-23)

BTEX 8021B	mg/	/kg	Analyze	d By: JH					
Analyte	Result	Reporting Limit	Analyzed	Method Blank	BS	% Recovery	True Value QC	RPD	Qualifier
Benzene*	<0.050	0.050	10/11/2024	ND	2.05	103	2.00	0.797	
Toluene*	<0.050	0.050	10/11/2024	ND	2.18	109	2.00	2.16	
Ethylbenzene*	<0.050	0.050	10/11/2024	ND	2.22	111	2.00	3.62	
Total Xylenes*	<0.150	0.150	10/11/2024	ND	6.76	113	6.00	3.72	
Total BTEX	<0.300	0.300	10/11/2024	ND					
Surrogate: 4-Bromofluorobenzene (PID	120 9	% 77.5-12	5						
Chloride, SM4500Cl-B	mg/	/kg	Analyze	d By: AC					
Analyte	Result	Reporting Limit	Analyzed	Method Blank	BS	% Recovery	True Value QC	RPD	Qualifier
Chloride	160	16.0	10/14/2024	ND	416	104	400	3.77	
TPH 8015M	mg/	/kg	Analyze	d By: MS					
Analyte	Result	Reporting Limit	Analyzed	Method Blank	BS	% Recovery	True Value QC	RPD	Qualifier
GRO C6-C10*	<10.0	10.0	10/11/2024	ND	202	101	200	2.74	
DRO >C10-C28*	<10.0	10.0	10/11/2024	ND	199	99.7	200	4.17	
EXT DRO >C28-C36	<10.0	10.0	10/11/2024	ND					
Surrogate: 1-Chlorooctane	95.3	% 48.2-13	4						
Surrogate: 1-Chlorooctadecane	78.4	% 49.1-14	8						

Cardinal Laboratories

*=Accredited Analyte

Celez D. Keine

Celey D. Keene, Lab Director/Quality Manager



BBC International, Inc. **Cliff Brunson** P.O. Box 805 Hobbs NM, 88241 Fax To: (575) 397-0397 Received: 10/10/2024 Sampling Date: 10/07/2024 Reported: Sampling Type: Soil 10/16/2024 Project Name: CEDAR CANYON 16-1 Sampling Condition: Cool & Intact Tamara Oldaker Project Number: (6/10/20 & 7/14/20) Sample Received By: Project Location: **OXY -EDDY COUNTY NM**

Sample ID: BOTTOM SAMPLE 24 @ 1' (H246180-24)

BTEX 8021B	mg/	'kg	Analyze	d By: JH					
Analyte	Result	Reporting Limit	Analyzed	Method Blank	BS	% Recovery	True Value QC	RPD	Qualifier
Benzene*	<0.050	0.050	10/11/2024	ND	2.05	103	2.00	0.797	
Toluene*	<0.050	0.050	10/11/2024	ND	2.18	109	2.00	2.16	
Ethylbenzene*	<0.050	0.050	10/11/2024	ND	2.22	111	2.00	3.62	
Total Xylenes*	<0.150	0.150	10/11/2024	ND	6.76	113	6.00	3.72	
Total BTEX	<0.300	0.300	10/11/2024	ND					
Surrogate: 4-Bromofluorobenzene (PID	121 9	% 77.5-12	5						
Chloride, SM4500Cl-B	mg/	'kg	Analyze	d By: AC					
Analyte	Result	Reporting Limit	Analyzed	Method Blank	BS	% Recovery	True Value QC	RPD	Qualifier
Chloride	160	16.0	10/14/2024	ND	416	104	400	3.77	
TPH 8015M	mg/	kg	Analyze	d By: MS					
Analyte	Result	Reporting Limit	Analyzed	Method Blank	BS	% Recovery	True Value QC	RPD	Qualifier
GRO C6-C10*	<10.0	10.0	10/11/2024	ND	202	101	200	2.74	
DRO >C10-C28*	<10.0	10.0	10/11/2024	ND	199	99.7	200	4.17	
EXT DRO >C28-C36	<10.0	10.0	10/11/2024	ND					
Surrogate: 1-Chlorooctane	101 9	48.2-13	4						
Surrogate: 1-Chlorooctadecane	84.8	% 49.1-14	8						

Cardinal Laboratories

*=Accredited Analyte

Celey D. Keene

Celey D. Keene, Lab Director/Quality Manager



	BBC Inter Cliff Bruns P.O. Box 8 Hobbs NM	305		
	Fax To:	(575) 397-0397	7	
Received:	10/10/2024		Sampling Date:	10/07/2024
Reported:	10/16/2024		Sampling Type:	Soil
Project Name:	CEDAR CANYON 16-1		Sampling Condition:	Cool & Intact
Project Number:	(6/10/20 & 7/14/20)		Sample Received By:	Tamara Oldaker
Project Location:	OXY -EDDY COUNTY NM			

Sample ID: BOTTOM SAMPLE 25 @ 1' (H246180-25)

BTEX 8021B	mg/	/kg	Analyze	d By: JH					
Analyte	Result	Reporting Limit	Analyzed	Method Blank	BS	% Recovery	True Value QC	RPD	Qualifier
Benzene*	<0.050	0.050	10/11/2024	ND	2.05	103	2.00	0.797	
Toluene*	<0.050	0.050	10/11/2024	ND	2.18	109	2.00	2.16	
Ethylbenzene*	<0.050	0.050	10/11/2024	ND	2.22	111	2.00	3.62	
Total Xylenes*	<0.150	0.150	10/11/2024	ND	6.76	113	6.00	3.72	
Total BTEX	<0.300	0.300	10/11/2024	ND					
Surrogate: 4-Bromofluorobenzene (PID	121	% 77.5-12	5						
Chloride, SM4500Cl-B	mg,	/kg	Analyze	d By: AC					
Analyte	Result	Reporting Limit	Analyzed	Method Blank	BS	% Recovery	True Value QC	RPD	Qualifier
Chloride	112	16.0	10/14/2024	ND	416	104	400	3.77	
TPH 8015M	mg,	/kg	Analyze	d By: MS					
Analyte	Result	Reporting Limit	Analyzed	Method Blank	BS	% Recovery	True Value QC	RPD	Qualifier
GRO C6-C10*	<10.0	10.0	10/11/2024	ND	202	101	200	2.74	
DRO >C10-C28*	<10.0	10.0	10/11/2024	ND	199	99.7	200	4.17	
EXT DRO >C28-C36	<10.0	10.0	10/11/2024	ND					
Surrogate: 1-Chlorooctane	92.9	% 48.2-13	4						
Surrogate: 1-Chlorooctadecane	78.1	% 49.1-14	8						

Cardinal Laboratories

*=Accredited Analyte

Celeg D. Keine

Celey D. Keene, Lab Director/Quality Manager



	BBC Inter Cliff Bruns P.O. Box 8 Hobbs NM	305		
	Fax To:	(575) 397-0397	7	
Received:	10/10/2024		Sampling Date:	10/07/2024
Reported:	10/16/2024		Sampling Type:	Soil
Project Name:	CEDAR CANYON 16-1		Sampling Condition:	Cool & Intact
Project Number:	(6/10/20 & 7/14/20)		Sample Received By:	Tamara Oldaker
Project Location:	OXY -EDDY COUNTY NM			

Sample ID: BOTTOM SAMPLE 26 @ 1' (H246180-26)

BTEX 8021B	mg/	/kg	Analyze	d By: JH					
Analyte	Result	Reporting Limit	Analyzed	Method Blank	BS	% Recovery	True Value QC	RPD	Qualifier
Benzene*	<0.050	0.050	10/11/2024	ND	2.05	103	2.00	0.797	
Toluene*	<0.050	0.050	10/11/2024	ND	2.18	109	2.00	2.16	
Ethylbenzene*	<0.050	0.050	10/11/2024	ND	2.22	111	2.00	3.62	
Total Xylenes*	<0.150	0.150	10/11/2024	ND	6.76	113	6.00	3.72	
Total BTEX	<0.300	0.300	10/11/2024	ND					
Surrogate: 4-Bromofluorobenzene (PID	123	% 77.5-12	5						
Chloride, SM4500Cl-B	mg,	/kg	Analyze	d By: AC					
Analyte	Result	Reporting Limit	Analyzed	Method Blank	BS	% Recovery	True Value QC	RPD	Qualifier
Chloride	128	16.0	10/14/2024	ND	416	104	400	3.77	
TPH 8015M	mg,	/kg	Analyze	d By: MS					
Analyte	Result	Reporting Limit	Analyzed	Method Blank	BS	% Recovery	True Value QC	RPD	Qualifier
GRO C6-C10*	<10.0	10.0	10/11/2024	ND	202	101	200	2.74	
DRO >C10-C28*	<10.0	10.0	10/11/2024	ND	199	99.7	200	4.17	
EXT DRO >C28-C36	<10.0	10.0	10/11/2024	ND					
Surrogate: 1-Chlorooctane	94.3	% 48.2-13	4						
Surrogate: 1-Chlorooctadecane	79.8	% 49.1-14	8						

Cardinal Laboratories

*=Accredited Analyte

Celez D. Keine

Celey D. Keene, Lab Director/Quality Manager



		BBC Intern Cliff Brunso P.O. Box 8 Hobbs NM,	05		
		Fax To:	(575) 397-0397		
Received:	10/10/2024			Sampling Date:	10/07/2024
Reported:	10/16/2024			Sampling Type:	Soil
Project Name:	CEDAR CANYON 16-	-1		Sampling Condition:	Cool & Intact
Project Number:	(6/10/20 & 7/14/20))		Sample Received By:	Tamara Oldaker
Project Location:	OXY -EDDY COUNTY	Y NM			

Sample ID: BOTTOM SAMPLE 27 @ 1' (H246180-27)

BTEX 8021B	mg/	/kg	Analyze	d By: JH					
Analyte	Result	Reporting Limit	Analyzed	Method Blank	BS	% Recovery	True Value QC	RPD	Qualifier
Benzene*	<0.050	0.050	10/11/2024	ND	2.05	103	2.00	0.797	
Toluene*	<0.050	0.050	10/11/2024	ND	2.18	109	2.00	2.16	
Ethylbenzene*	<0.050	0.050	10/11/2024	ND	2.22	111	2.00	3.62	
Total Xylenes*	<0.150	0.150	10/11/2024	ND	6.76	113	6.00	3.72	
Total BTEX	<0.300	0.300	10/11/2024	ND					
Surrogate: 4-Bromofluorobenzene (PID	123 9	% 77.5-12	5						
Chloride, SM4500Cl-B	mg/	/kg	Analyze	d By: AC					
Analyte	Result	Reporting Limit	Analyzed	Method Blank	BS	% Recovery	True Value QC	RPD	Qualifier
Chloride	112	16.0	10/14/2024	ND	416	104	400	3.77	
TPH 8015M	mg/	/kg	Analyze	d By: MS					
Analyte	Result	Reporting Limit	Analyzed	Method Blank	BS	% Recovery	True Value QC	RPD	Qualifier
GRO C6-C10*	<10.0	10.0	10/11/2024	ND	202	101	200	2.74	
DRO >C10-C28*	<10.0	10.0	10/11/2024	ND	199	99.7	200	4.17	
EXT DRO >C28-C36	<10.0	10.0	10/11/2024	ND					
Surrogate: 1-Chlorooctane	84.3	% 48.2-13	4						
Surrogate: 1-Chlorooctadecane	68.6	% 49.1-14	8						

Cardinal Laboratories

*=Accredited Analyte

Celeg D. Keine

Celey D. Keene, Lab Director/Quality Manager



	BBC Inter Cliff Bruns P.O. Box 3 Hobbs NM	805		
	Fax To:	(575) 397-0397	7	
Received:	10/10/2024		Sampling Date:	10/07/2024
Reported:	10/16/2024		Sampling Type:	Soil
Project Name:	CEDAR CANYON 16-1		Sampling Condition:	Cool & Intact
Project Number:	(6/10/20 & 7/14/20)		Sample Received By:	Tamara Oldaker
Project Location:	OXY -EDDY COUNTY NM			

Sample ID: BOTTOM SAMPLE 28 @ 1' (H246180-28)

BTEX 8021B	mg/	/kg	Analyze	d By: JH					
Analyte	Result	Reporting Limit	Analyzed	Method Blank	BS	% Recovery	True Value QC	RPD	Qualifier
Benzene*	<0.050	0.050	10/11/2024	ND	2.05	103	2.00	0.797	
Toluene*	<0.050	0.050	10/11/2024	ND	2.18	109	2.00	2.16	
Ethylbenzene*	<0.050	0.050	10/11/2024	ND	2.22	111	2.00	3.62	
Total Xylenes*	<0.150	0.150	10/11/2024	ND	6.76	113	6.00	3.72	
Total BTEX	<0.300	0.300	10/11/2024	ND					
Surrogate: 4-Bromofluorobenzene (PID	120 9	% 77.5-12	5						
Chloride, SM4500Cl-B	mg/	/kg	Analyze	d By: AC					
Analyte	Result	Reporting Limit	Analyzed	Method Blank	BS	% Recovery	True Value QC	RPD	Qualifier
Chloride	144	16.0	10/14/2024	ND	416	104	400	3.77	
TPH 8015M	mg/	/kg	Analyze	d By: MS					
Analyte	Result	Reporting Limit	Analyzed	Method Blank	BS	% Recovery	True Value QC	RPD	Qualifier
GRO C6-C10*	<10.0	10.0	10/11/2024	ND	202	101	200	2.74	
DRO >C10-C28*	<10.0	10.0	10/11/2024	ND	199	99.7	200	4.17	
EXT DRO >C28-C36	<10.0	10.0	10/11/2024	ND					
Surrogate: 1-Chlorooctane	90.7	% 48.2-13	4						
Surrogate: 1-Chlorooctadecane	72.7	% 49.1-14	8						

Cardinal Laboratories

*=Accredited Analyte

Celeg D. Keine

Celey D. Keene, Lab Director/Quality Manager



	Cliff Brur P.O. Box			
	Fax To:	(575) 397-0397		
Received:	10/10/2024		Sampling Date:	10/07/2024
Reported:	10/16/2024		Sampling Type:	Soil
Project Name:	CEDAR CANYON 16-1		Sampling Condition:	Cool & Intact
Project Number:	(6/10/20 & 7/14/20)		Sample Received By:	Tamara Oldaker
Project Location:	OXY -EDDY COUNTY NM			

Sample ID: BOTTOM SAMPLE 29 @ 1' (H246180-29)

BTEX 8021B	mg/	/kg	Analyze	d By: JH					
Analyte	Result	Reporting Limit	Analyzed	Method Blank	BS	% Recovery	True Value QC	RPD	Qualifier
Benzene*	<0.050	0.050	10/11/2024	ND	2.05	103	2.00	0.797	
Toluene*	<0.050	0.050	10/11/2024	ND	2.18	109	2.00	2.16	
Ethylbenzene*	<0.050	0.050	10/11/2024	ND	2.22	111	2.00	3.62	
Total Xylenes*	<0.150	0.150	10/11/2024	ND	6.76	113	6.00	3.72	
Total BTEX	<0.300	0.300	10/11/2024	ND					
Surrogate: 4-Bromofluorobenzene (PID	124	% 77.5-12	5						
Chloride, SM4500Cl-B	mg,	/kg	Analyze	d By: AC					
Analyte	Result	Reporting Limit	Analyzed	Method Blank	BS	% Recovery	True Value QC	RPD	Qualifier
Chloride	144	16.0	10/14/2024	ND	416	104	400	3.77	
TPH 8015M	mg,	/kg	Analyze	d By: MS					
Analyte	Result	Reporting Limit	Analyzed	Method Blank	BS	% Recovery	True Value QC	RPD	Qualifier
GRO C6-C10*	<10.0	10.0	10/11/2024	ND	202	101	200	2.74	
DRO >C10-C28*	<10.0	10.0	10/11/2024	ND	199	99.7	200	4.17	
EXT DRO >C28-C36	<10.0	10.0	10/11/2024	ND					
Surrogate: 1-Chlorooctane	98.1	% 48.2-13	4						
Surrogate: 1-Chlorooctadecane	84.4	% 49.1-14	8						

Cardinal Laboratories

*=Accredited Analyte

Celez D. Keine

Celey D. Keene, Lab Director/Quality Manager



	Cliff Brur P.O. Box			
	Fax To:	(575) 397-0397		
Received:	10/10/2024		Sampling Date:	10/07/2024
Reported:	10/16/2024		Sampling Type:	Soil
Project Name:	CEDAR CANYON 16-1		Sampling Condition:	Cool & Intact
Project Number:	(6/10/20 & 7/14/20)		Sample Received By:	Tamara Oldaker
Project Location:	OXY -EDDY COUNTY NM			

Sample ID: BOTTOM SAMPLE 30 @ 1' (H246180-30)

BTEX 8021B	mg	/kg	Analyze	d By: JH					
Analyte	Result	Reporting Limit	Analyzed	Method Blank	BS	% Recovery	True Value QC	RPD	Qualifier
Benzene*	<0.050	0.050	10/11/2024	ND	2.06	103	2.00	3.15	
Toluene*	<0.050	0.050	10/11/2024	ND	2.19	110	2.00	1.66	
Ethylbenzene*	<0.050	0.050	10/11/2024	ND	2.25	112	2.00	1.58	
Total Xylenes*	<0.150	0.150	10/11/2024	ND	6.89	115	6.00	1.45	
Total BTEX	<0.300	0.300	10/11/2024	ND					
Surrogate: 4-Bromofluorobenzene (PID	123	% 77.5-12	5						
Chloride, SM4500Cl-B	mg	/kg	Analyze	d By: HM					
Analyte	Result	Reporting Limit	Analyzed	Method Blank	BS	% Recovery	True Value QC	RPD	Qualifier
Chloride	144	16.0	10/11/2024	ND	432	108	400	3.64	
TPH 8015M	mg	/kg	Analyze	d By: MS					
Analyte	Result	Reporting Limit	Analyzed	Method Blank	BS	% Recovery	True Value QC	RPD	Qualifier
GRO C6-C10*	<10.0	10.0	10/11/2024	ND	202	101	200	2.74	
DRO >C10-C28*	<10.0	10.0	10/11/2024	ND	199	99.7	200	4.17	
EXT DRO >C28-C36	<10.0	10.0	10/11/2024	ND					
Surrogate: 1-Chlorooctane	80.4	% 48.2-13	4						
Surrogate: 1-Chlorooctadecane	68.6	% 49.1-14	8						

Cardinal Laboratories

*=Accredited Analyte

Celeg D. Keine

Celey D. Keene, Lab Director/Quality Manager



BBC International, Inc. **Cliff Brunson** P.O. Box 805 Hobbs NM, 88241 Fax To: (575) 397-0397 Received: 10/10/2024 Sampling Date: 10/08/2024 Reported: Sampling Type: Soil 10/16/2024 Project Name: CEDAR CANYON 16-1 Sampling Condition: Cool & Intact Sample Received By: Project Number: (6/10/20 & 7/14/20) Tamara Oldaker

Sample ID: BOTTOM SAMPLE 31 @ 1' (H246180-31)

OXY -EDDY COUNTY NM

Project Location:

BTEX 8021B	mg/	/kg	Analyze	d By: JH					
Analyte	Result	Reporting Limit	Analyzed	Method Blank	BS	% Recovery	True Value QC	RPD	Qualifier
Benzene*	<0.050	0.050	10/11/2024	ND	2.06	103	2.00	3.15	
Toluene*	<0.050	0.050	10/11/2024	ND	2.19	110	2.00	1.66	
Ethylbenzene*	<0.050	0.050	10/11/2024	ND	2.25	112	2.00	1.58	
Total Xylenes*	<0.150	0.150	10/11/2024	ND	6.89	115	6.00	1.45	
Total BTEX	<0.300	0.300	10/11/2024	ND					
Surrogate: 4-Bromofluorobenzene (PID	122	% 77.5-12	5						
Chloride, SM4500Cl-B	mg,	/kg	Analyze	d By: HM					
Analyte	Result	Reporting Limit	Analyzed	Method Blank	BS	% Recovery	True Value QC	RPD	Qualifier
Chloride	160	16.0	10/11/2024	ND	432	108	400	3.64	
TPH 8015M	mg,	/kg	Analyze	d By: MS					
Analyte	Result	Reporting Limit	Analyzed	Method Blank	BS	% Recovery	True Value QC	RPD	Qualifier
GRO C6-C10*	<10.0	10.0	10/11/2024	ND	202	101	200	2.74	
DRO >C10-C28*	<10.0	10.0	10/11/2024	ND	199	99.7	200	4.17	
EXT DRO >C28-C36	<10.0	10.0	10/11/2024	ND					
Surrogate: 1-Chlorooctane	80.9	% 48.2-13	4						
Surrogate: 1-Chlorooctadecane	68.0	% 49.1-14	8						

Cardinal Laboratories

*=Accredited Analyte

Celey D. Keene

Celey D. Keene, Lab Director/Quality Manager



BBC International, Inc. **Cliff Brunson** P.O. Box 805 Hobbs NM, 88241 Fax To: (575) 397-0397 Received: 10/10/2024 Sampling Date: 10/08/2024 Reported: Sampling Type: Soil 10/16/2024 Project Name: CEDAR CANYON 16-1 Sampling Condition: Cool & Intact Sample Received By: Project Number: (6/10/20 & 7/14/20) Tamara Oldaker

Sample ID: BOTTOM SAMPLE 32 @ 1' (H246180-32)

OXY -EDDY COUNTY NM

Project Location:

BTEX 8021B	mg/	kg	Analyze	d By: JH					
Analyte	Result	Reporting Limit	Analyzed	Method Blank	BS	% Recovery	True Value QC	RPD	Qualifier
Benzene*	<0.050	0.050	10/11/2024	ND	2.06	103	2.00	3.15	
Toluene*	<0.050	0.050	10/11/2024	ND	2.19	110	2.00	1.66	
Ethylbenzene*	<0.050	0.050	10/11/2024	ND	2.25	112	2.00	1.58	
Total Xylenes*	<0.150	0.150	10/11/2024	ND	6.89	115	6.00	1.45	
Total BTEX	<0.300	0.300	10/11/2024	ND					
Surrogate: 4-Bromofluorobenzene (PID	122 %	6 77.5-12	5						
Chloride, SM4500Cl-B	mg/	kg	Analyze	d By: HM					
Analyte	Result	Reporting Limit	Analyzed	Method Blank	BS	% Recovery	True Value QC	RPD	Qualifier
Chloride	144	16.0	10/11/2024	ND	432	108	400	3.64	
TPH 8015M	mg/	kg	Analyze	d By: MS					
Analyte	Result	Reporting Limit	Analyzed	Method Blank	BS	% Recovery	True Value QC	RPD	Qualifier
GRO C6-C10*	<10.0	10.0	10/11/2024	ND	202	101	200	2.74	
DRO >C10-C28*	<10.0	10.0	10/11/2024	ND	199	99.7	200	4.17	
EXT DRO >C28-C36	<10.0	10.0	10/11/2024	ND					
Surrogate: 1-Chlorooctane	88.6 9	48.2-13	4						
Surrogate: 1-Chlorooctadecane	75.5 9	6 49.1-14	8						

Cardinal Laboratories

*=Accredited Analyte

Celey D. Keene

Celey D. Keene, Lab Director/Quality Manager



BBC International, Inc. **Cliff Brunson** P.O. Box 805 Hobbs NM, 88241 Fax To: (575) 397-0397 Received: 10/10/2024 Sampling Date: 10/08/2024 Reported: Sampling Type: Soil 10/16/2024 Project Name: CEDAR CANYON 16-1 Sampling Condition: Cool & Intact Project Number: (6/10/20 & 7/14/20) Sample Received By: Tamara Oldaker Project Location: **OXY -EDDY COUNTY NM**

Sample ID: BOTTOM SAMPLE 33 @ 1' (H246180-33)

BTEX 8021B	mg/	/kg	Analyze	d By: JH					
Analyte	Result	Reporting Limit	Analyzed	Method Blank	BS	% Recovery	True Value QC	RPD	Qualifier
Benzene*	<0.050	0.050	10/11/2024	ND	2.06	103	2.00	3.15	
Toluene*	<0.050	0.050	10/11/2024	ND	2.19	110	2.00	1.66	
Ethylbenzene*	<0.050	0.050	10/11/2024	ND	2.25	112	2.00	1.58	
Total Xylenes*	<0.150	0.150	10/11/2024	ND	6.89	115	6.00	1.45	
Total BTEX	<0.300	0.300	10/11/2024	ND					
Surrogate: 4-Bromofluorobenzene (PID	123	% 77.5-12	5						
Chloride, SM4500Cl-B	mg,	/kg	Analyze	d By: HM					
Analyte	Result	Reporting Limit	Analyzed	Method Blank	BS	% Recovery	True Value QC	RPD	Qualifier
Chloride	144	16.0	10/11/2024	ND	432	108	400	3.64	
TPH 8015M	mg,	/kg	Analyze	d By: MS					
Analyte	Result	Reporting Limit	Analyzed	Method Blank	BS	% Recovery	True Value QC	RPD	Qualifier
GRO C6-C10*	<10.0	10.0	10/11/2024	ND	202	101	200	2.74	
DRO >C10-C28*	<10.0	10.0	10/11/2024	ND	199	99.7	200	4.17	
EXT DRO >C28-C36	<10.0	10.0	10/11/2024	ND					
Surrogate: 1-Chlorooctane	91.3	% 48.2-13	4						
Surrogate: 1-Chlorooctadecane	78.0	% 49.1-14	8						

Cardinal Laboratories

*=Accredited Analyte

Celey D. Keene

Celey D. Keene, Lab Director/Quality Manager



BBC International, Inc. **Cliff Brunson** P.O. Box 805 Hobbs NM, 88241 Fax To: (575) 397-0397 Received: 10/10/2024 Sampling Date: 10/08/2024 Reported: Sampling Type: Soil 10/16/2024 Project Name: CEDAR CANYON 16-1 Sampling Condition: Cool & Intact Sample Received By: Tamara Oldaker Project Number: (6/10/20 & 7/14/20) Project Location: **OXY -EDDY COUNTY NM**

Sample ID: BOTTOM SAMPLE 34 @ 1' (H246180-34)

BTEX 8021B	mg/	kg	Analyze	d By: JH					
Analyte	Result	Reporting Limit	Analyzed	Method Blank	BS	% Recovery	True Value QC	RPD	Qualifier
Benzene*	<0.050	0.050	10/11/2024	ND	2.06	103	2.00	3.15	
Toluene*	<0.050	0.050	10/11/2024	ND	2.19	110	2.00	1.66	
Ethylbenzene*	<0.050	0.050	10/11/2024	ND	2.25	112	2.00	1.58	
Total Xylenes*	<0.150	0.150	10/11/2024	ND	6.89	115	6.00	1.45	
Total BTEX	<0.300	0.300	10/11/2024	ND					
Surrogate: 4-Bromofluorobenzene (PID	124 %	6 77.5-12	5						
Chloride, SM4500Cl-B	mg/	kg	Analyze	d By: HM					
Analyte	Result	Reporting Limit	Analyzed	Method Blank	BS	% Recovery	True Value QC	RPD	Qualifier
Chloride	160	16.0	10/11/2024	ND	432	108	400	3.64	
TPH 8015M	mg/	kg	Analyze	d By: MS					
Analyte	Result	Reporting Limit	Analyzed	Method Blank	BS	% Recovery	True Value QC	RPD	Qualifier
GRO C6-C10*	<10.0	10.0	10/11/2024	ND	202	101	200	2.74	
DRO >C10-C28*	<10.0	10.0	10/11/2024	ND	199	99.7	200	4.17	
EXT DRO >C28-C36	<10.0	10.0	10/11/2024	ND					
Surrogate: 1-Chlorooctane	97.9 \$	48.2-13	4						
Surrogate: 1-Chlorooctadecane	83.7 9	% 49.1-14	8						

Cardinal Laboratories

*=Accredited Analyte

Celey D. Keene

Celey D. Keene, Lab Director/Quality Manager



	BBC Inter Cliff Bruns P.O. Box 8 Hobbs NM	305		
	Fax To:	(575) 397-0397	7	
Received:	10/10/2024		Sampling Date:	10/08/2024
Reported:	10/16/2024		Sampling Type:	Soil
Project Name:	CEDAR CANYON 16-1		Sampling Condition:	Cool & Intact
Project Number:	(6/10/20 & 7/14/20)		Sample Received By:	Tamara Oldaker
Project Location:	OXY -EDDY COUNTY NM			

Sample ID: BOTTOM SAMPLE 35 @ 1' (H246180-35)

BTEX 8021B	mg/	′kg	Analyze	d By: JH					
Analyte	Result	Reporting Limit	Analyzed	Method Blank	BS	% Recovery	True Value QC	RPD	Qualifier
Benzene*	<0.050	0.050	10/11/2024	ND	2.06	103	2.00	3.15	
Toluene*	<0.050	0.050	10/11/2024	ND	2.19	110	2.00	1.66	
Ethylbenzene*	<0.050	0.050	10/11/2024	ND	2.25	112	2.00	1.58	
Total Xylenes*	<0.150	0.150	10/11/2024	ND	6.89	115	6.00	1.45	
Total BTEX	<0.300	0.300	10/11/2024	ND					
Surrogate: 4-Bromofluorobenzene (PID	123	% 77.5-12	5						
Chloride, SM4500Cl-B	mg,	′kg	Analyze	d By: HM					
Analyte	Result	Reporting Limit	Analyzed	Method Blank	BS	% Recovery	True Value QC	RPD	Qualifier
Chloride	160	16.0	10/11/2024	ND	432	108	400	3.64	
TPH 8015M	mg,	′kg	Analyze	d By: MS					
Analyte	Result	Reporting Limit	Analyzed	Method Blank	BS	% Recovery	True Value QC	RPD	Qualifier
GRO C6-C10*	<10.0	10.0	10/11/2024	ND	202	101	200	2.74	
DRO >C10-C28*	<10.0	10.0	10/11/2024	ND	199	99.7	200	4.17	
EXT DRO >C28-C36	<10.0	10.0	10/11/2024	ND					
Surrogate: 1-Chlorooctane	84.3	% 48.2-13	4						
Surrogate: 1-Chlorooctadecane	71.2	% 49.1-14	8						

Cardinal Laboratories

*=Accredited Analyte

Celeg D. Keine

Celey D. Keene, Lab Director/Quality Manager



BBC International, Inc. **Cliff Brunson** P.O. Box 805 Hobbs NM, 88241 Fax To: (575) 397-0397 Received: 10/10/2024 Sampling Date: 10/08/2024 Reported: Sampling Type: Soil 10/16/2024 Project Name: CEDAR CANYON 16-1 Sampling Condition: Cool & Intact Project Number: (6/10/20 & 7/14/20) Sample Received By: Tamara Oldaker Project Location: **OXY -EDDY COUNTY NM**

Sample ID: BOTTOM SAMPLE 36 @ 1' (H246180-36)

BTEX 8021B	mg/	/kg	Analyze	d By: JH					
Analyte	Result	Reporting Limit	Analyzed	Method Blank	BS	% Recovery	True Value QC	RPD	Qualifier
Benzene*	<0.050	0.050	10/11/2024	ND	2.06	103	2.00	3.15	
Toluene*	<0.050	0.050	10/11/2024	ND	2.19	110	2.00	1.66	
Ethylbenzene*	<0.050	0.050	10/11/2024	ND	2.25	112	2.00	1.58	
Total Xylenes*	<0.150	0.150	10/11/2024	ND	6.89	115	6.00	1.45	
Total BTEX	<0.300	0.300	10/11/2024	ND					
Surrogate: 4-Bromofluorobenzene (PID	122	% 77.5-12	5						
Chloride, SM4500Cl-B	mg,	/kg	Analyze	d By: HM					
Analyte	Result	Reporting Limit	Analyzed	Method Blank	BS	% Recovery	True Value QC	RPD	Qualifier
Chloride	144	16.0	10/11/2024	ND	432	108	400	3.64	
TPH 8015M	mg,	/kg	Analyze	d By: MS					
Analyte	Result	Reporting Limit	Analyzed	Method Blank	BS	% Recovery	True Value QC	RPD	Qualifier
GRO C6-C10*	<10.0	10.0	10/11/2024	ND	202	101	200	2.74	
DRO >C10-C28*	<10.0	10.0	10/11/2024	ND	199	99.7	200	4.17	
EXT DRO >C28-C36	<10.0	10.0	10/11/2024	ND					
Surrogate: 1-Chlorooctane	86.9	% 48.2-13	4						
Surrogate: 1-Chlorooctadecane	72.3	% 49.1-14	8						

Cardinal Laboratories

*=Accredited Analyte

Celey D. Keene

Celey D. Keene, Lab Director/Quality Manager



BBC International, Inc. **Cliff Brunson** P.O. Box 805 Hobbs NM, 88241 Fax To: (575) 397-0397 Received: 10/10/2024 Sampling Date: 10/08/2024 Reported: Sampling Type: Soil 10/16/2024 Project Name: CEDAR CANYON 16-1 Sampling Condition: Cool & Intact Project Number: (6/10/20 & 7/14/20) Sample Received By: Tamara Oldaker

Sample ID: BOTTOM SAMPLE 37 @ 1' (H246180-37)

OXY -EDDY COUNTY NM

Project Location:

BTEX 8021B	mg/	kg	Analyze	d By: JH					
Analyte	Result	Reporting Limit	Analyzed	Method Blank	BS	% Recovery	True Value QC	RPD	Qualifier
Benzene*	<0.050	0.050	10/11/2024	ND	2.06	103	2.00	3.15	
Toluene*	<0.050	0.050	10/11/2024	ND	2.19	110	2.00	1.66	
Ethylbenzene*	<0.050	0.050	10/11/2024	ND	2.25	112	2.00	1.58	
Total Xylenes*	<0.150	0.150	10/11/2024	ND	6.89	115	6.00	1.45	
Total BTEX	<0.300	0.300	10/11/2024	ND					
Surrogate: 4-Bromofluorobenzene (PID	120 %	6 77.5-12	5						
Chloride, SM4500Cl-B	mg/	kg	Analyze	d By: HM					
Analyte	Result	Reporting Limit	Analyzed	Method Blank	BS	% Recovery	True Value QC	RPD	Qualifier
Chloride	160	16.0	10/11/2024	ND	432	108	400	3.64	
TPH 8015M	mg/	kg	Analyze	d By: MS					
Analyte	Result	Reporting Limit	Analyzed	Method Blank	BS	% Recovery	True Value QC	RPD	Qualifier
GRO C6-C10*	<10.0	10.0	10/11/2024	ND	202	101	200	2.74	
DRO >C10-C28*	<10.0	10.0	10/11/2024	ND	199	99.7	200	4.17	
EXT DRO >C28-C36	<10.0	10.0	10/11/2024	ND					
Surrogate: 1-Chlorooctane	87.7 9	48.2-13	4						
Surrogate: 1-Chlorooctadecane	72.4 9	% 49.1-14	8						

Cardinal Laboratories

*=Accredited Analyte

Celey D. Keene

Celey D. Keene, Lab Director/Quality Manager



BBC International, Inc. **Cliff Brunson** P.O. Box 805 Hobbs NM, 88241 Fax To: (575) 397-0397 Received: 10/10/2024 Sampling Date: 10/08/2024 Reported: Sampling Type: Soil 10/16/2024 Project Name: CEDAR CANYON 16-1 Sampling Condition: Cool & Intact Project Number: (6/10/20 & 7/14/20) Sample Received By: Tamara Oldaker Project Location: **OXY -EDDY COUNTY NM**

Sample ID: BOTTOM SAMPLE 38 @ 1' (H246180-38)

BTEX 8021B	mg/	'kg	Analyze	d By: JH					
Analyte	Result	Reporting Limit	Analyzed	Method Blank	BS	% Recovery	True Value QC	RPD	Qualifier
Benzene*	<0.050	0.050	10/11/2024	ND	2.06	103	2.00	3.15	
Toluene*	<0.050	0.050	10/11/2024	ND	2.19	110	2.00	1.66	
Ethylbenzene*	<0.050	0.050	10/11/2024	ND	2.25	112	2.00	1.58	
Total Xylenes*	<0.150	0.150	10/11/2024	ND	6.89	115	6.00	1.45	
Total BTEX	<0.300	0.300	10/11/2024	ND					
Surrogate: 4-Bromofluorobenzene (PID	123 9	% 77.5-12	5						
Chloride, SM4500Cl-B	mg/	'kg	Analyze	d By: HM					
Analyte	Result	Reporting Limit	Analyzed	Method Blank	BS	% Recovery	True Value QC	RPD	Qualifier
Chloride	144	16.0	10/11/2024	ND	432	108	400	3.64	
TPH 8015M	mg/	kg	Analyze	d By: MS					
Analyte	Result	Reporting Limit	Analyzed	Method Blank	BS	% Recovery	True Value QC	RPD	Qualifier
GRO C6-C10*	<10.0	10.0	10/11/2024	ND	202	101	200	2.74	
DRO >C10-C28*	<10.0	10.0	10/11/2024	ND	199	99.7	200	4.17	
EXT DRO >C28-C36	<10.0	10.0	10/11/2024	ND					
Surrogate: 1-Chlorooctane	96.8	% 48.2-13	4						
Surrogate: 1-Chlorooctadecane	82.4	% 49.1-14	8						

Cardinal Laboratories

*=Accredited Analyte

Celey D. Keene

Celey D. Keene, Lab Director/Quality Manager



BBC International, Inc. **Cliff Brunson** P.O. Box 805 Hobbs NM, 88241 Fax To: (575) 397-0397 Received: 10/10/2024 Sampling Date: 10/08/2024 Reported: Sampling Type: Soil 10/16/2024 Project Name: CEDAR CANYON 16-1 Sampling Condition: Cool & Intact Project Number: (6/10/20 & 7/14/20) Sample Received By: Tamara Oldaker Project Location: **OXY -EDDY COUNTY NM**

Sample ID: BOTTOM SAMPLE 39 @ 1' (H246180-39)

BTEX 8021B	mg/	kg	Analyze	d By: JH					
Analyte	Result	Reporting Limit	Analyzed	Method Blank	BS	% Recovery	True Value QC	RPD	Qualifier
Benzene*	<0.050	0.050	10/11/2024	ND	2.06	103	2.00	3.15	
Toluene*	<0.050	0.050	10/11/2024	ND	2.19	110	2.00	1.66	
Ethylbenzene*	<0.050	0.050	10/11/2024	ND	2.25	112	2.00	1.58	
Total Xylenes*	<0.150	0.150	10/11/2024	ND	6.89	115	6.00	1.45	
Total BTEX	<0.300	0.300	10/11/2024	ND					
Surrogate: 4-Bromofluorobenzene (PID	122 %	6 77.5-12	5						
Chloride, SM4500Cl-B	mg/	kg	Analyze	d By: HM					
Analyte	Result	Reporting Limit	Analyzed	Method Blank	BS	% Recovery	True Value QC	RPD	Qualifier
Chloride	160	16.0	10/11/2024	ND	432	108	400	3.64	
TPH 8015M	mg/	kg	Analyze	d By: MS					
Analyte	Result	Reporting Limit	Analyzed	Method Blank	BS	% Recovery	True Value QC	RPD	Qualifier
GRO C6-C10*	<10.0	10.0	10/11/2024	ND	202	101	200	2.74	
DRO >C10-C28*	<10.0	10.0	10/11/2024	ND	199	99.7	200	4.17	
EXT DRO >C28-C36	<10.0	10.0	10/11/2024	ND					
Surrogate: 1-Chlorooctane	87.9 \$	48.2-13	4						
Surrogate: 1-Chlorooctadecane	71.3 9	% 49.1-14	8						

Cardinal Laboratories

*=Accredited Analyte

Celey D. Keene

Celey D. Keene, Lab Director/Quality Manager



		BBC Intern Cliff Brunso P.O. Box 80 Hobbs NM,	05		
		Fax To:	(575) 397-0397		
Received:	10/10/2024			Sampling Date:	10/08/2024
Reported:	10/16/2024			Sampling Type:	Soil
Project Name:	CEDAR CANYON 16-	1		Sampling Condition:	Cool & Intact
Project Number:	(6/10/20 & 7/14/20)		Sample Received By:	Tamara Oldaker
Project Location:	OXY -EDDY COUNTY	' NM			

Sample ID: BOTTOM SAMPLE 40 @ 1' (H246180-40)

BTEX 8021B	mg/	/kg	Analyze	d By: JH					
Analyte	Result	Reporting Limit	Analyzed	Method Blank	BS	% Recovery	True Value QC	RPD	Qualifier
Benzene*	<0.050	0.050	10/11/2024	ND	2.06	103	2.00	3.15	
Toluene*	<0.050	0.050	10/11/2024	ND	2.19	110	2.00	1.66	
Ethylbenzene*	<0.050	0.050	10/11/2024	ND	2.25	112	2.00	1.58	
Total Xylenes*	<0.150	0.150	10/11/2024	ND	6.89	115	6.00	1.45	
Total BTEX	<0.300	0.300	10/11/2024	ND					
Surrogate: 4-Bromofluorobenzene (PID	121	% 77.5-12	5						
Chloride, SM4500Cl-B	mg,	/kg	Analyze	d By: HM					
Analyte	Result	Reporting Limit	Analyzed	Method Blank	BS	% Recovery	True Value QC	RPD	Qualifier
Chloride	128	16.0	10/11/2024	ND	432	108	400	3.64	
TPH 8015M	mg,	/kg	Analyze	d By: MS					
Analyte	Result	Reporting Limit	Analyzed	Method Blank	BS	% Recovery	True Value QC	RPD	Qualifier
GRO C6-C10*	<10.0	10.0	10/11/2024	ND	202	101	200	2.74	
DRO >C10-C28*	<10.0	10.0	10/11/2024	ND	199	99.7	200	4.17	
EXT DRO >C28-C36	<10.0	10.0	10/11/2024	ND					
Surrogate: 1-Chlorooctane	97.0	% 48.2-13	4						
Surrogate: 1-Chlorooctadecane	82.5	% 49.1-14	8						

Cardinal Laboratories

*=Accredited Analyte

Celez D. Keine

Celey D. Keene, Lab Director/Quality Manager



BBC International, Inc. **Cliff Brunson** P.O. Box 805 Hobbs NM, 88241 Fax To: (575) 397-0397 Received: 10/10/2024 Sampling Date: 10/08/2024 Reported: Sampling Type: Soil 10/16/2024 Project Name: CEDAR CANYON 16-1 Sampling Condition: Cool & Intact Project Number: (6/10/20 & 7/14/20) Sample Received By: Tamara Oldaker Project Location: **OXY -EDDY COUNTY NM**

Sample ID: BOTTOM SAMPLE 41 @ 1' (H246180-41)

BTEX 8021B	mg,	/kg	Analyze	d By: JH					
Analyte	Result	Reporting Limit	Analyzed	Method Blank	BS	% Recovery	True Value QC	RPD	Qualifier
Benzene*	<0.050	0.050	10/11/2024	ND	2.06	103	2.00	3.15	
Toluene*	<0.050	0.050	10/11/2024	ND	2.19	110	2.00	1.66	
Ethylbenzene*	<0.050	0.050	10/11/2024	ND	2.25	112	2.00	1.58	
Total Xylenes*	<0.150	0.150	10/11/2024	ND	6.89	115	6.00	1.45	
Total BTEX	<0.300	0.300	10/11/2024	ND					
Surrogate: 4-Bromofluorobenzene (PID	122	% 77.5-12	5						
Chloride, SM4500Cl-B	mg/	/kg	Analyze	d By: HM					
Analyte	Result	Reporting Limit	Analyzed	Method Blank	BS	% Recovery	True Value QC	RPD	Qualifier
Chloride	144	16.0	10/11/2024	ND	432	108	400	3.64	
TPH 8015M	mg/	/kg	Analyze	d By: MS					
Analyte	Result	Reporting Limit	Analyzed	Method Blank	BS	% Recovery	True Value QC	RPD	Qualifier
GRO C6-C10*	<10.0	10.0	10/11/2024	ND	211	105	200	7.69	
DRO >C10-C28*	<10.0	10.0	10/11/2024	ND	194	97.1	200	7.48	
EXT DRO >C28-C36	<10.0	10.0	10/11/2024	ND					
Surrogate: 1-Chlorooctane	88.2	% 48.2-13	4						
Surrogate: 1-Chlorooctadecane	80.8	% 49.1-14	8						

Cardinal Laboratories

*=Accredited Analyte

Celey D. Keene

Celey D. Keene, Lab Director/Quality Manager



BBC International, Inc. **Cliff Brunson** P.O. Box 805 Hobbs NM, 88241 Fax To: (575) 397-0397 Received: 10/10/2024 Sampling Date: 10/08/2024 Reported: Sampling Type: Soil 10/16/2024 Project Name: CEDAR CANYON 16-1 Sampling Condition: Cool & Intact Project Number: (6/10/20 & 7/14/20) Sample Received By: Tamara Oldaker Project Location: **OXY -EDDY COUNTY NM**

Sample ID: BOTTOM SAMPLE 42 @ 1' (H246180-42)

BTEX 8021B	mg/	/kg	Analyze	d By: JH					
Analyte	Result	Reporting Limit	Analyzed	Method Blank	BS	% Recovery	True Value QC	RPD	Qualifier
Benzene*	<0.050	0.050	10/11/2024	ND	2.06	103	2.00	3.15	
Toluene*	<0.050	0.050	10/11/2024	ND	2.19	110	2.00	1.66	
Ethylbenzene*	<0.050	0.050	10/11/2024	ND	2.25	112	2.00	1.58	
Total Xylenes*	<0.150	0.150	10/11/2024	ND	6.89	115	6.00	1.45	
Total BTEX	<0.300	0.300	10/11/2024	ND					
Surrogate: 4-Bromofluorobenzene (PID	123	% 77.5-12	5						
Chloride, SM4500Cl-B	mg,	/kg	Analyze	d By: HM					
Analyte	Result	Reporting Limit	Analyzed	Method Blank	BS	% Recovery	True Value QC	RPD	Qualifier
Chloride	144	16.0	10/11/2024	ND	432	108	400	3.64	
TPH 8015M	mg,	/kg	Analyze	d By: MS					
Analyte	Result	Reporting Limit	Analyzed	Method Blank	BS	% Recovery	True Value QC	RPD	Qualifier
GRO C6-C10*	<10.0	10.0	10/11/2024	ND	211	105	200	7.69	
DRO >C10-C28*	<10.0	10.0	10/11/2024	ND	194	97.1	200	7.48	
EXT DRO >C28-C36	<10.0	10.0	10/11/2024	ND					
Surrogate: 1-Chlorooctane	95.5	% 48.2-13	4						
Surrogate: 1-Chlorooctadecane	85.2	% 49.1-14	8						

Cardinal Laboratories

*=Accredited Analyte

Celey D. Keene

Celey D. Keene, Lab Director/Quality Manager



BBC International, Inc. **Cliff Brunson** P.O. Box 805 Hobbs NM, 88241 Fax To: (575) 397-0397 Received: 10/10/2024 Sampling Date: 10/08/2024 Reported: Sampling Type: Soil 10/16/2024 Project Name: CEDAR CANYON 16-1 Sampling Condition: Cool & Intact Project Number: (6/10/20 & 7/14/20) Sample Received By: Tamara Oldaker

Sample ID: BOTTOM SAMPLE 43 @ 1' (H246180-43)

OXY -EDDY COUNTY NM

Project Location:

BTEX 8021B	mg/	′kg	Analyze	d By: JH					
Analyte	Result	Reporting Limit	Analyzed	Method Blank	BS	% Recovery	True Value QC	RPD	Qualifier
Benzene*	<0.050	0.050	10/11/2024	ND	2.06	103	2.00	3.15	
Toluene*	<0.050	0.050	10/11/2024	ND	2.19	110	2.00	1.66	
Ethylbenzene*	<0.050	0.050	10/11/2024	ND	2.25	112	2.00	1.58	
Total Xylenes*	<0.150	0.150	10/11/2024	ND	6.89	115	6.00	1.45	
Total BTEX	<0.300	0.300	10/11/2024	ND					
Surrogate: 4-Bromofluorobenzene (PID	118 9	% 77.5-12	5						
Chloride, SM4500Cl-B	mg/	′kg	Analyze	d By: HM					
Analyte	Result	Reporting Limit	Analyzed	Method Blank	BS	% Recovery	True Value QC	RPD	Qualifier
Chloride	160	16.0	10/11/2024	ND	432	108	400	3.64	
TPH 8015M	mg/	′kg	Analyze	d By: MS					
Analyte	Result	Reporting Limit	Analyzed	Method Blank	BS	% Recovery	True Value QC	RPD	Qualifier
GRO C6-C10*	<10.0	10.0	10/11/2024	ND	211	105	200	7.69	
DRO >C10-C28*	<10.0	10.0	10/11/2024	ND	194	97.1	200	7.48	
EXT DRO >C28-C36	<10.0	10.0	10/11/2024	ND					
Surrogate: 1-Chlorooctane	101 9	48.2-13	4						
Surrogate: 1-Chlorooctadecane	94.0	% 49.1-14	8						

Cardinal Laboratories

*=Accredited Analyte

Celecz D. Keine

Celey D. Keene, Lab Director/Quality Manager



BBC International, Inc. Cliff Brunson P.O. Box 805 Hobbs NM, 88241 Fax To: (575) 397-0397 Received: 10/10/2024 Sampling Date: 10/08/2024 Reported: Sampling Type: Soil 10/16/2024 Project Name: CEDAR CANYON 16-1 Sampling Condition: Cool & Intact Project Number: (6/10/20 & 7/14/20) Sample Received By: Tamara Oldaker Project Location: **OXY -EDDY COUNTY NM**

Sample ID: BOTTOM SAMPLE 44 @ 1' (H246180-44)

BTEX 8021B	mg/	'kg	Analyze	d By: JH					
Analyte	Result	Reporting Limit	Analyzed	Method Blank	BS	% Recovery	True Value QC	RPD	Qualifier
Benzene*	<0.050	0.050	10/11/2024	ND	2.06	103	2.00	3.15	
Toluene*	<0.050	0.050	10/11/2024	ND	2.19	110	2.00	1.66	
Ethylbenzene*	<0.050	0.050	10/11/2024	ND	2.25	112	2.00	1.58	
Total Xylenes*	<0.150	0.150	10/11/2024	ND	6.89	115	6.00	1.45	
Total BTEX	<0.300	0.300	10/11/2024	ND					
Surrogate: 4-Bromofluorobenzene (PID	120 9	% 77.5-12	5						
Chloride, SM4500Cl-B	mg/	'kg	Analyze	d By: HM					
Analyte	Result	Reporting Limit	Analyzed	Method Blank	BS	% Recovery	True Value QC	RPD	Qualifier
Chloride	160	16.0	10/11/2024	ND	432	108	400	3.64	
TPH 8015M	mg/	kg	Analyze	d By: MS					
Analyte	Result	Reporting Limit	Analyzed	Method Blank	BS	% Recovery	True Value QC	RPD	Qualifier
GRO C6-C10*	<10.0	10.0	10/11/2024	ND	211	105	200	7.69	
DRO >C10-C28*	<10.0	10.0	10/11/2024	ND	194	97.1	200	7.48	
EXT DRO >C28-C36	<10.0	10.0	10/11/2024	ND					
Surrogate: 1-Chlorooctane	99.3	% 48.2-13	4						
Surrogate: 1-Chlorooctadecane	92.0	% 49.1-14	8						

Cardinal Laboratories

*=Accredited Analyte

Celey D. Keene

Celey D. Keene, Lab Director/Quality Manager



	Cliff B P.O. B	nternational, Inc. Irunson 30x 805 5 NM, 88241		
	Fax To	o: (575) 397-0397		
Received:	10/10/2024		Sampling Date:	10/08/2024
Reported:	10/16/2024		Sampling Type:	Soil
Project Name:	CEDAR CANYON 16-1		Sampling Condition:	Cool & Intact
Project Number:	(6/10/20 & 7/14/20)		Sample Received By:	Tamara Oldaker
Project Location:	OXY -EDDY COUNTY NM			

Sample ID: BOTTOM SAMPLE 45 @ 1' (H246180-45)

BTEX 8021B	mg/	/kg	Analyze	d By: JH					
Analyte	Result	Reporting Limit	Analyzed	Method Blank	BS	% Recovery	True Value QC	RPD	Qualifier
Benzene*	<0.050	0.050	10/11/2024	ND	2.06	103	2.00	3.15	
Toluene*	<0.050	0.050	10/11/2024	ND	2.19	110	2.00	1.66	
Ethylbenzene*	<0.050	0.050	10/11/2024	ND	2.25	112	2.00	1.58	
Total Xylenes*	<0.150	0.150	10/11/2024	ND	6.89	115	6.00	1.45	
Total BTEX	<0.300	0.300	10/11/2024	ND					
Surrogate: 4-Bromofluorobenzene (PID	123	% 77.5-12	5						
Chloride, SM4500Cl-B	mg,	/kg	Analyze	d By: HM					
Analyte	Result	Reporting Limit	Analyzed	Method Blank	BS	% Recovery	True Value QC	RPD	Qualifier
Chloride	128	16.0	10/11/2024	ND	432	108	400	3.64	
TPH 8015M	mg,	/kg	Analyze	d By: MS					
Analyte	Result	Reporting Limit	Analyzed	Method Blank	BS	% Recovery	True Value QC	RPD	Qualifier
GRO C6-C10*	<10.0	10.0	10/11/2024	ND	211	105	200	7.69	
DRO >C10-C28*	<10.0	10.0	10/11/2024	ND	194	97.1	200	7.48	
EXT DRO >C28-C36	<10.0	10.0	10/11/2024	ND					
Surrogate: 1-Chlorooctane	90.0	% 48.2-13	4						
Surrogate: 1-Chlorooctadecane	84.5	% 49.1-14	8						

Cardinal Laboratories

*=Accredited Analyte

Celez D. Keine

Celey D. Keene, Lab Director/Quality Manager



BBC International, Inc. Cliff Brunson P.O. Box 805 Hobbs NM, 88241 Fax To: (575) 397-0397 Received: 10/10/2024 Sampling Date: 10/08/2024 Reported: Sampling Type: Soil 10/16/2024 Project Name: CEDAR CANYON 16-1 Sampling Condition: Cool & Intact Project Number: (6/10/20 & 7/14/20) Sample Received By: Tamara Oldaker Project Location: **OXY -EDDY COUNTY NM**

Sample ID: BOTTOM SAMPLE 46 @ 1' (H246180-46)

BTEX 8021B	mg/	/kg	Analyze	d By: JH					
Analyte	Result	Reporting Limit	Analyzed	Method Blank	BS	% Recovery	True Value QC	RPD	Qualifier
Benzene*	<0.050	0.050	10/11/2024	ND	2.06	103	2.00	3.15	
Toluene*	<0.050	0.050	10/11/2024	ND	2.19	110	2.00	1.66	
Ethylbenzene*	<0.050	0.050	10/11/2024	ND	2.25	112	2.00	1.58	
Total Xylenes*	<0.150	0.150	10/11/2024	ND	6.89	115	6.00	1.45	
Total BTEX	<0.300	0.300	10/11/2024	ND					
Surrogate: 4-Bromofluorobenzene (PID	122	% 77.5-12	5						
Chloride, SM4500Cl-B	mg/	/kg	Analyze	d By: HM					
Analyte	Result	Reporting Limit	Analyzed	Method Blank	BS	% Recovery	True Value QC	RPD	Qualifier
Chloride	144	16.0	10/11/2024	ND	432	108	400	3.64	
TPH 8015M	mg/	/kg	Analyze	d By: MS					
Analyte	Result	Reporting Limit	Analyzed	Method Blank	BS	% Recovery	True Value QC	RPD	Qualifier
GRO C6-C10*	<10.0	10.0	10/11/2024	ND	211	105	200	7.69	
DRO >C10-C28*	<10.0	10.0	10/11/2024	ND	194	97.1	200	7.48	
EXT DRO >C28-C36	<10.0	10.0	10/11/2024	ND					
Surrogate: 1-Chlorooctane	94.5	% 48.2-13	4						
Surrogate: 1-Chlorooctadecane	86.8	% 49.1-14	8						

Cardinal Laboratories

*=Accredited Analyte

Celey D. Keene

Celey D. Keene, Lab Director/Quality Manager



BBC International, Inc. Cliff Brunson P.O. Box 805 Hobbs NM, 88241 Fax To: (575) 397-0397 Received: 10/10/2024 Sampling Date: 10/08/2024 Reported: Sampling Type: Soil 10/16/2024 Project Name: CEDAR CANYON 16-1 Sampling Condition: Cool & Intact Project Number: (6/10/20 & 7/14/20) Sample Received By: Tamara Oldaker Project Location: **OXY -EDDY COUNTY NM**

Sample ID: BOTTOM SAMPLE 47 @ 1' (H246180-47)

BTEX 8021B	mg	/kg	Analyze	d By: JH					
Analyte	Result	Reporting Limit	Analyzed	Method Blank	BS	% Recovery	True Value QC	RPD	Qualifier
Benzene*	<0.050	0.050	10/11/2024	ND	2.06	103	2.00	3.15	
Toluene*	<0.050	0.050	10/11/2024	ND	2.19	110	2.00	1.66	
Ethylbenzene*	<0.050	0.050	10/11/2024	ND	2.25	112	2.00	1.58	
Total Xylenes*	<0.150	0.150	10/11/2024	ND	6.89	115	6.00	1.45	
Total BTEX	<0.300	0.300	10/11/2024	ND					
Surrogate: 4-Bromofluorobenzene (PID	121	% 77.5-12	5						
Chloride, SM4500Cl-B	mg	/kg	Analyze	d By: HM					
Analyte	Result	Reporting Limit	Analyzed	Method Blank	BS	% Recovery	True Value QC	RPD	Qualifier
Chloride	144	16.0	10/11/2024	ND	432	108	400	3.64	
TPH 8015M	mg	/kg	Analyze	d By: MS					
Analyte	Result	Reporting Limit	Analyzed	Method Blank	BS	% Recovery	True Value QC	RPD	Qualifier
GRO C6-C10*	<10.0	10.0	10/11/2024	ND	211	105	200	7.69	
DRO >C10-C28*	<10.0	10.0	10/11/2024	ND	194	97.1	200	7.48	
EXT DRO >C28-C36	<10.0	10.0	10/11/2024	ND					
Surrogate: 1-Chlorooctane	101	% 48.2-13	4						
Surrogate: 1-Chlorooctadecane	93.9	% 49.1-14	8						

Cardinal Laboratories

*=Accredited Analyte

Celey D. Keene

Celey D. Keene, Lab Director/Quality Manager



BBC International, Inc. Cliff Brunson P.O. Box 805 Hobbs NM, 88241 Fax To: (575) 397-0397 Received: 10/10/2024 Sampling Date: 10/08/2024 Reported: Sampling Type: Soil 10/16/2024 Project Name: CEDAR CANYON 16-1 Sampling Condition: Cool & Intact Project Number: (6/10/20 & 7/14/20) Sample Received By: Tamara Oldaker Project Location: **OXY -EDDY COUNTY NM**

Sample ID: BOTTOM SAMPLE 48 @ 1' (H246180-48)

BTEX 8021B	mg/	/kg	Analyze	d By: JH					
Analyte	Result	Reporting Limit	Analyzed	Method Blank	BS	% Recovery	True Value QC	RPD	Qualifier
Benzene*	<0.050	0.050	10/11/2024	ND	2.06	103	2.00	3.15	
Toluene*	<0.050	0.050	10/11/2024	ND	2.19	110	2.00	1.66	
Ethylbenzene*	<0.050	0.050	10/11/2024	ND	2.25	112	2.00	1.58	
Total Xylenes*	<0.150	0.150	10/11/2024	ND	6.89	115	6.00	1.45	
Total BTEX	<0.300	0.300	10/11/2024	ND					
Surrogate: 4-Bromofluorobenzene (PID	120	% 77.5-12	5						
Chloride, SM4500Cl-B	mg,	/kg	Analyze	d By: HM					
Analyte	Result	Reporting Limit	Analyzed	Method Blank	BS	% Recovery	True Value QC	RPD	Qualifier
Chloride	128	16.0	10/11/2024	ND	432	108	400	3.64	
TPH 8015M	mg,	/kg	Analyze	d By: MS					
Analyte	Result	Reporting Limit	Analyzed	Method Blank	BS	% Recovery	True Value QC	RPD	Qualifier
GRO C6-C10*	<10.0	10.0	10/11/2024	ND	211	105	200	7.69	
DRO >C10-C28*	<10.0	10.0	10/11/2024	ND	194	97.1	200	7.48	
EXT DRO >C28-C36	<10.0	10.0	10/11/2024	ND					
Surrogate: 1-Chlorooctane	96.0	% 48.2-13	4						
Surrogate: 1-Chlorooctadecane	89.7	% 49.1-14	8						

Cardinal Laboratories

*=Accredited Analyte

Celey D. Keene

Celey D. Keene, Lab Director/Quality Manager



BBC International, Inc. Cliff Brunson P.O. Box 805 Hobbs NM, 88241 Fax To: (575) 397-0397 Received: 10/10/2024 Sampling Date: 10/08/2024 Reported: Sampling Type: Soil 10/16/2024 Project Name: CEDAR CANYON 16-1 Sampling Condition: Cool & Intact Project Number: (6/10/20 & 7/14/20) Sample Received By: Tamara Oldaker Project Location: **OXY -EDDY COUNTY NM**

Sample ID: BOTTOM SAMPLE 49 @ 1' (H246180-49)

BTEX 8021B	mg/	/kg	Analyze	d By: JH					
Analyte	Result	Reporting Limit	Analyzed	Method Blank	BS	% Recovery	True Value QC	RPD	Qualifier
Benzene*	<0.050	0.050	10/12/2024	ND	2.06	103	2.00	3.15	
Toluene*	<0.050	0.050	10/12/2024	ND	2.19	110	2.00	1.66	
Ethylbenzene*	<0.050	0.050	10/12/2024	ND	2.25	112	2.00	1.58	
Total Xylenes*	<0.150	0.150	10/12/2024	ND	6.89	115	6.00	1.45	
Total BTEX	<0.300	0.300	10/12/2024	ND					
Surrogate: 4-Bromofluorobenzene (PID	124	% 77.5-12	5						
Chloride, SM4500Cl-B	mg,	/kg	Analyze	d By: HM					
Analyte	Result	Reporting Limit	Analyzed	Method Blank	BS	% Recovery	True Value QC	RPD	Qualifier
Chloride	144	16.0	10/11/2024	ND	432	108	400	3.64	
TPH 8015M	mg,	/kg	Analyze	d By: MS					
Analyte	Result	Reporting Limit	Analyzed	Method Blank	BS	% Recovery	True Value QC	RPD	Qualifier
GRO C6-C10*	<10.0	10.0	10/11/2024	ND	211	105	200	7.69	
DRO >C10-C28*	<10.0	10.0	10/11/2024	ND	194	97.1	200	7.48	
EXT DRO >C28-C36	<10.0	10.0	10/11/2024	ND					
Surrogate: 1-Chlorooctane	97.8	% 48.2-13	4						
Surrogate: 1-Chlorooctadecane	91.4	% 49.1-14	8						

Cardinal Laboratories

*=Accredited Analyte

Celey D. Keene

Celey D. Keene, Lab Director/Quality Manager



BBC International, Inc. Cliff Brunson P.O. Box 805 Hobbs NM, 88241 Fax To: (575) 397-0397 Received: 10/10/2024 Sampling Date: 10/08/2024 Reported: Sampling Type: Soil 10/16/2024 Project Name: CEDAR CANYON 16-1 Sampling Condition: Cool & Intact Project Number: (6/10/20 & 7/14/20) Sample Received By: Tamara Oldaker Project Location: **OXY -EDDY COUNTY NM**

Sample ID: BOTTOM SAMPLE 50 @ 1' (H246180-50)

BTEX 8021B	mg/	/kg	Analyze	d By: JH					
Analyte	Result	Reporting Limit	Analyzed	Method Blank	BS	% Recovery	True Value QC	RPD	Qualifier
Benzene*	<0.050	0.050	10/14/2024	ND	2.08	104	2.00	1.17	
Toluene*	<0.050	0.050	10/14/2024	ND	2.11	105	2.00	1.84	
Ethylbenzene*	<0.050	0.050	10/14/2024	ND	2.17	108	2.00	2.16	
Total Xylenes*	<0.150	0.150	10/14/2024	ND	6.46	108	6.00	2.78	
Total BTEX	<0.300	0.300	10/14/2024	ND					
Surrogate: 4-Bromofluorobenzene (PID	106 9	% 71.5-13	4						
Chloride, SM4500Cl-B	mg/	/kg	Analyze	d By: AC					
Analyte	Result	Reporting Limit	Analyzed	Method Blank	BS	% Recovery	True Value QC	RPD	Qualifier
Chloride	160	16.0	10/14/2024	ND	416	104	400	3.77	
TPH 8015M	mg/	/kg	Analyze	d By: MS					
Analyte	Result	Reporting Limit	Analyzed	Method Blank	BS	% Recovery	True Value QC	RPD	Qualifier
GRO C6-C10*	<10.0	10.0	10/11/2024	ND	211	105	200	7.69	
DRO >C10-C28*	<10.0	10.0	10/11/2024	ND	194	97.1	200	7.48	
EXT DRO >C28-C36	<10.0	10.0	10/11/2024	ND					
Surrogate: 1-Chlorooctane	90.0	% 48.2-13	4						
Surrogate: 1-Chlorooctadecane	81.9	% 49.1-14	8						

Cardinal Laboratories

*=Accredited Analyte

Celey D. Keene

Celey D. Keene, Lab Director/Quality Manager



BBC International, Inc. Cliff Brunson P.O. Box 805 Hobbs NM, 88241 Fax To: (575) 397-0397 Received: 10/10/2024 Sampling Date: 10/08/2024 Reported: Sampling Type: Soil 10/16/2024 Project Name: CEDAR CANYON 16-1 Sampling Condition: Cool & Intact Project Number: (6/10/20 & 7/14/20) Sample Received By: Tamara Oldaker Project Location: **OXY -EDDY COUNTY NM**

Sample ID: BOTTOM SAMPLE 51 @ 1' (H246180-51)

BTEX 8021B	mg/	′kg	Analyze	d By: JH					
Analyte	Result	Reporting Limit	Analyzed	Method Blank	BS	% Recovery	True Value QC	RPD	Qualifier
Benzene*	<0.050	0.050	10/14/2024	ND	2.08	104	2.00	1.17	
Toluene*	<0.050	0.050	10/14/2024	ND	2.11	105	2.00	1.84	
Ethylbenzene*	<0.050	0.050	10/14/2024	ND	2.17	108	2.00	2.16	
Total Xylenes*	<0.150	0.150	10/14/2024	ND	6.46	108	6.00	2.78	
Total BTEX	<0.300	0.300	10/14/2024	ND					
Surrogate: 4-Bromofluorobenzene (PID	109	% 71.5-13	4						
Chloride, SM4500Cl-B	mg,	′kg	Analyze	d By: AC					
Analyte	Result	Reporting Limit	Analyzed	Method Blank	BS	% Recovery	True Value QC	RPD	Qualifier
Chloride	160	16.0	10/14/2024	ND	416	104	400	3.77	
TPH 8015M	mg/	′kg	Analyze	d By: MS					
Analyte	Result	Reporting Limit	Analyzed	Method Blank	BS	% Recovery	True Value QC	RPD	Qualifier
GRO C6-C10*	<10.0	10.0	10/11/2024	ND	211	105	200	7.69	
DRO >C10-C28*	<10.0	10.0	10/11/2024	ND	194	97.1	200	7.48	
EXT DRO >C28-C36	<10.0	10.0	10/11/2024	ND					
Surrogate: 1-Chlorooctane	89.1	% 48.2-13	4						
Surrogate: 1-Chlorooctadecane	80.8	% 49.1-14	8						

Cardinal Laboratories

*=Accredited Analyte

Celey D. Keene

Celey D. Keene, Lab Director/Quality Manager



BBC International, Inc. Cliff Brunson P.O. Box 805 Hobbs NM, 88241 Fax To: (575) 397-0397 Received: 10/10/2024 Sampling Date: 10/08/2024 Reported: Sampling Type: Soil 10/16/2024 Project Name: CEDAR CANYON 16-1 Sampling Condition: Cool & Intact Project Number: (6/10/20 & 7/14/20) Sample Received By: Tamara Oldaker Project Location: **OXY -EDDY COUNTY NM**

Sample ID: BOTTOM SAMPLE 52 @ 1' (H246180-52)

BTEX 8021B	mg/	/kg	Analyze	d By: JH					
Analyte	Result	Reporting Limit	Analyzed	Method Blank	BS	% Recovery	True Value QC	RPD	Qualifier
Benzene*	<0.050	0.050	10/14/2024	ND	2.08	104	2.00	1.17	
Toluene*	<0.050	0.050	10/14/2024	ND	2.11	105	2.00	1.84	
Ethylbenzene*	<0.050	0.050	10/14/2024	ND	2.17	108	2.00	2.16	
Total Xylenes*	<0.150	0.150	10/14/2024	ND	6.46	108	6.00	2.78	
Total BTEX	<0.300	0.300	10/14/2024	ND					
Surrogate: 4-Bromofluorobenzene (PID	103	% 71.5-13	4						
Chloride, SM4500Cl-B	mg,	/kg	Analyze	d By: AC					
Analyte	Result	Reporting Limit	Analyzed	Method Blank	BS	% Recovery	True Value QC	RPD	Qualifier
Chloride	160	16.0	10/14/2024	ND	416	104	400	3.77	
TPH 8015M	mg/	/kg	Analyze	d By: MS					
Analyte	Result	Reporting Limit	Analyzed	Method Blank	BS	% Recovery	True Value QC	RPD	Qualifier
GRO C6-C10*	<10.0	10.0	10/11/2024	ND	211	105	200	7.69	
DRO >C10-C28*	<10.0	10.0	10/11/2024	ND	194	97.1	200	7.48	
EXT DRO >C28-C36	<10.0	10.0	10/11/2024	ND					
Surrogate: 1-Chlorooctane	97.8	% 48.2-13	4						
Surrogate: 1-Chlorooctadecane	90.1	% 49.1-14	8						

Cardinal Laboratories

*=Accredited Analyte

Celey D. Keene

Celey D. Keene, Lab Director/Quality Manager



BBC International, Inc. Cliff Brunson P.O. Box 805 Hobbs NM, 88241 Fax To: (575) 397-0397 Received: 10/10/2024 Sampling Date: 10/08/2024 Reported: Sampling Type: Soil 10/16/2024 Project Name: CEDAR CANYON 16-1 Sampling Condition: Cool & Intact Project Number: (6/10/20 & 7/14/20) Sample Received By: Tamara Oldaker Project Location: **OXY -EDDY COUNTY NM**

Sample ID: BOTTOM SAMPLE 53 @ 1' (H246180-53)

BTEX 8021B	mg	/kg	Analyze	d By: JH					
Analyte	Result	Reporting Limit	Analyzed	Method Blank	BS	% Recovery	True Value QC	RPD	Qualifier
Benzene*	<0.050	0.050	10/14/2024	ND	2.08	104	2.00	1.17	
Toluene*	<0.050	0.050	10/14/2024	ND	2.11	105	2.00	1.84	
Ethylbenzene*	<0.050	0.050	10/14/2024	ND	2.17	108	2.00	2.16	
Total Xylenes*	<0.150	0.150	10/14/2024	ND	6.46	108	6.00	2.78	
Total BTEX	<0.300	0.300	10/14/2024	ND					
Surrogate: 4-Bromofluorobenzene (PID	106	% 71.5-13	4						
Chloride, SM4500Cl-B	mg,	/kg	Analyze	d By: AC					
Analyte	Result	Reporting Limit	Analyzed	Method Blank	BS	% Recovery	True Value QC	RPD	Qualifier
Chloride	144	16.0	10/14/2024	ND	416	104	400	3.77	
TPH 8015M	mg,	/kg	Analyze	d By: MS					
Analyte	Result	Reporting Limit	Analyzed	Method Blank	BS	% Recovery	True Value QC	RPD	Qualifier
GRO C6-C10*	<10.0	10.0	10/11/2024	ND	211	105	200	7.69	
DRO >C10-C28*	<10.0	10.0	10/11/2024	ND	194	97.1	200	7.48	
EXT DRO >C28-C36	<10.0	10.0	10/11/2024	ND					
Surrogate: 1-Chlorooctane	100	% 48.2-13	4						
Surrogate: 1-Chlorooctadecane	93.8	% 49.1-14	8						

Cardinal Laboratories

*=Accredited Analyte

Celey D. Keene

Celey D. Keene, Lab Director/Quality Manager



BBC International, Inc. Cliff Brunson P.O. Box 805 Hobbs NM, 88241 Fax To: (575) 397-0397 Received: 10/10/2024 Sampling Date: 10/08/2024 Reported: Sampling Type: Soil 10/16/2024 Project Name: CEDAR CANYON 16-1 Sampling Condition: Cool & Intact Project Number: (6/10/20 & 7/14/20) Sample Received By: Tamara Oldaker Project Location: **OXY -EDDY COUNTY NM**

Sample ID: BOTTOM SAMPLE 54 @ 1' (H246180-54)

BTEX 8021B	mg/	kg	Analyze	d By: JH					
Analyte	Result	Reporting Limit	Analyzed	Method Blank	BS	% Recovery	True Value QC	RPD	Qualifier
Benzene*	<0.050	0.050	10/14/2024	ND	2.08	104	2.00	1.17	
Toluene*	<0.050	0.050	10/14/2024	ND	2.11	105	2.00	1.84	
Ethylbenzene*	<0.050	0.050	10/14/2024	ND	2.17	108	2.00	2.16	
Total Xylenes*	<0.150	0.150	10/14/2024	ND	6.46	108	6.00	2.78	
Total BTEX	<0.300	0.300	10/14/2024	ND					
Surrogate: 4-Bromofluorobenzene (PID	103 %	% 71.5-13	4						
Chloride, SM4500Cl-B	mg/	kg	Analyze	d By: AC					
Analyte	Result	Reporting Limit	Analyzed	Method Blank	BS	% Recovery	True Value QC	RPD	Qualifier
Chloride	160	16.0	10/14/2024	ND	416	104	400	3.77	
TPH 8015M	mg/	kg	Analyze	d By: MS					
Analyte	Result	Reporting Limit	Analyzed	Method Blank	BS	% Recovery	True Value QC	RPD	Qualifier
GRO C6-C10*	<10.0	10.0	10/11/2024	ND	211	105	200	7.69	
DRO >C10-C28*	<10.0	10.0	10/11/2024	ND	194	97.1	200	7.48	
EXT DRO >C28-C36	<10.0	10.0	10/11/2024	ND					
Surrogate: 1-Chlorooctane	95.1 9	% 48.2-13	4						
Surrogate: 1-Chlorooctadecane	88.1 9	% 49.1-14	8						

Cardinal Laboratories

*=Accredited Analyte

Celey D. Keene

Celey D. Keene, Lab Director/Quality Manager



BBC International, Inc. **Cliff Brunson** P.O. Box 805 Hobbs NM, 88241 Fax To: (575) 397-0397 Received: 10/10/2024 Sampling Date: 10/08/2024 Reported: Sampling Type: Soil 10/16/2024 Project Name: CEDAR CANYON 16-1 Sampling Condition: Cool & Intact Project Number: (6/10/20 & 7/14/20) Sample Received By: Tamara Oldaker

Sample ID: BOTTOM SAMPLE 55 @ 1' (H246180-55)

OXY -EDDY COUNTY NM

Project Location:

BTEX 8021B	mg/	′kg	Analyze	d By: JH					
Analyte	Result	Reporting Limit	Analyzed	Method Blank	BS	% Recovery	True Value QC	RPD	Qualifier
Benzene*	<0.050	0.050	10/14/2024	ND	2.08	104	2.00	1.17	
Toluene*	<0.050	0.050	10/14/2024	ND	2.11	105	2.00	1.84	
Ethylbenzene*	<0.050	0.050	10/14/2024	ND	2.17	108	2.00	2.16	
Total Xylenes*	<0.150	0.150	10/14/2024	ND	6.46	108	6.00	2.78	
Total BTEX	<0.300	0.300	10/14/2024	ND					
Surrogate: 4-Bromofluorobenzene (PID	107 9	% 71.5-13	4						
Chloride, SM4500Cl-B	mg/	′kg	Analyze	d By: AC					
Analyte	Result	Reporting Limit	Analyzed	Method Blank	BS	% Recovery	True Value QC	RPD	Qualifier
Chloride	160	16.0	10/14/2024	ND	416	104	400	3.77	
TPH 8015M	mg/	′kg	Analyze	d By: MS					
Analyte	Result	Reporting Limit	Analyzed	Method Blank	BS	% Recovery	True Value QC	RPD	Qualifier
GRO C6-C10*	<10.0	10.0	10/11/2024	ND	211	105	200	7.69	
DRO >C10-C28*	<10.0	10.0	10/11/2024	ND	194	97.1	200	7.48	
EXT DRO >C28-C36	<10.0	10.0	10/11/2024	ND					
Surrogate: 1-Chlorooctane	99.1	% 48.2-13	4						
Surrogate: 1-Chlorooctadecane	91.9	% 49.1-14	8						

Cardinal Laboratories

*=Accredited Analyte

Celey D. Keene

Celey D. Keene, Lab Director/Quality Manager



BBC International, Inc. **Cliff Brunson** P.O. Box 805 Hobbs NM, 88241 Fax To: (575) 397-0397 Received: 10/10/2024 Sampling Date: 10/08/2024 Reported: Sampling Type: Soil 10/16/2024 Project Name: CEDAR CANYON 16-1 Sampling Condition: Cool & Intact Project Number: (6/10/20 & 7/14/20) Sample Received By: Tamara Oldaker Project Location: **OXY -EDDY COUNTY NM**

Sample ID: BOTTOM SAMPLE 56 @ 1' (H246180-56)

BTEX 8021B	mg/	/kg	Analyze	d By: JH					
Analyte	Result	Reporting Limit	Analyzed	Method Blank	BS	% Recovery	True Value QC	RPD	Qualifier
Benzene*	<0.050	0.050	10/14/2024	ND	2.08	104	2.00	1.17	
Toluene*	<0.050	0.050	10/14/2024	ND	2.11	105	2.00	1.84	
Ethylbenzene*	<0.050	0.050	10/14/2024	ND	2.17	108	2.00	2.16	
Total Xylenes*	<0.150	0.150	10/14/2024	ND	6.46	108	6.00	2.78	
Total BTEX	<0.300	0.300	10/14/2024	ND					
Surrogate: 4-Bromofluorobenzene (PID	103	% 71.5-13	4						
Chloride, SM4500Cl-B	mg/	/kg	Analyze	d By: AC					
Analyte	Result	Reporting Limit	Analyzed	Method Blank	BS	% Recovery	True Value QC	RPD	Qualifier
Chloride	128	16.0	10/14/2024	ND	416	104	400	3.77	
TPH 8015M	mg/	/kg	Analyze	d By: MS					
Analyte	Result	Reporting Limit	Analyzed	Method Blank	BS	% Recovery	True Value QC	RPD	Qualifier
GRO C6-C10*	<10.0	10.0	10/11/2024	ND	211	105	200	7.69	
DRO >C10-C28*	<10.0	10.0	10/11/2024	ND	194	97.1	200	7.48	
EXT DRO >C28-C36	<10.0	10.0	10/11/2024	ND					
Surrogate: 1-Chlorooctane	98.6	% 48.2-13	4						
Surrogate: 1-Chlorooctadecane	90.8	% 49.1-14	8						

Cardinal Laboratories

*=Accredited Analyte

Celey D. Keene

Celey D. Keene, Lab Director/Quality Manager



BBC International, Inc. **Cliff Brunson** P.O. Box 805 Hobbs NM, 88241 Fax To: (575) 397-0397 Received: 10/10/2024 Sampling Date: 10/08/2024 Reported: Sampling Type: Soil 10/16/2024 Project Name: CEDAR CANYON 16-1 Sampling Condition: Cool & Intact Project Number: (6/10/20 & 7/14/20) Sample Received By: Tamara Oldaker Project Location: **OXY -EDDY COUNTY NM**

Sample ID: BOTTOM SAMPLE 57 @ 1' (H246180-57)

BTEX 8021B	mg/	kg	Analyze	d By: JH					
Analyte	Result	Reporting Limit	Analyzed	Method Blank	BS	% Recovery	True Value QC	RPD	Qualifier
Benzene*	<0.050	0.050	10/14/2024	ND	2.08	104	2.00	1.17	
Toluene*	<0.050	0.050	10/14/2024	ND	2.11	105	2.00	1.84	
Ethylbenzene*	<0.050	0.050	10/14/2024	ND	2.17	108	2.00	2.16	
Total Xylenes*	<0.150	0.150	10/14/2024	ND	6.46	108	6.00	2.78	
Total BTEX	<0.300	0.300	10/14/2024	ND					
Surrogate: 4-Bromofluorobenzene (PID	109 9	% 71.5-13	4						
Chloride, SM4500Cl-B	mg/	kg	Analyze	d By: AC					
Analyte	Result	Reporting Limit	Analyzed	Method Blank	BS	% Recovery	True Value QC	RPD	Qualifier
Chloride	160	16.0	10/14/2024	ND	416	104	400	3.77	
TPH 8015M	mg/	kg	Analyze	d By: MS					
Analyte	Result	Reporting Limit	Analyzed	Method Blank	BS	% Recovery	True Value QC	RPD	Qualifier
GRO C6-C10*	<10.0	10.0	10/11/2024	ND	211	105	200	7.69	
DRO >C10-C28*	<10.0	10.0	10/11/2024	ND	194	97.1	200	7.48	
EXT DRO >C28-C36	<10.0	10.0	10/11/2024	ND					
Surrogate: 1-Chlorooctane	96.5	% 48.2-13	4						
Surrogate: 1-Chlorooctadecane	93.1	% 49.1-14	8						

Cardinal Laboratories

*=Accredited Analyte

Celey D. Keene

Celey D. Keene, Lab Director/Quality Manager



BBC International, Inc. Cliff Brunson P.O. Box 805 Hobbs NM, 88241 Fax To: (575) 397-0397

Received:	10/10/2024	Sampling Date:	10/08/2024
Reported:	10/16/2024	Sampling Type:	Soil
Project Name:	CEDAR CANYON 16-1	Sampling Condition:	Cool & Intact
Project Number:	(6/10/20 & 7/14/20)	Sample Received By:	Tamara Oldaker
Project Location:	OXY -EDDY COUNTY NM		

Sample ID: SIDEWALL 1 (H246180-58)

BTEX 8021B	mg,	/kg	Analyze	d By: JH					
Analyte	Result	Reporting Limit	Analyzed	Method Blank	BS	% Recovery	True Value QC	RPD	Qualifier
Benzene*	<0.050	0.050	10/14/2024	ND	2.08	104	2.00	1.17	
Toluene*	<0.050	0.050	10/14/2024	ND	2.11	105	2.00	1.84	
Ethylbenzene*	<0.050	0.050	10/14/2024	ND	2.17	108	2.00	2.16	
Total Xylenes*	<0.150	0.150	10/14/2024	ND	6.46	108	6.00	2.78	
Total BTEX	<0.300	0.300	10/14/2024	ND					
Surrogate: 4-Bromofluorobenzene (PID	104	% 71.5-13	4						
Chloride, SM4500Cl-B	mg,	/kg	Analyze	d By: AC					
Analyte	Result	Reporting Limit	Analyzed	Method Blank	BS	% Recovery	True Value QC	RPD	Qualifier
Chloride	144	16.0	10/14/2024	ND	416	104	400	3.77	
TPH 8015M	mg/	/kg	Analyze	d By: MS					
Analyte	Result	Reporting Limit	Analyzed	Method Blank	BS	% Recovery	True Value QC	RPD	Qualifier
GRO C6-C10*	<10.0	10.0	10/11/2024	ND	211	105	200	7.69	
DRO >C10-C28*	<10.0	10.0	10/11/2024	ND	194	97.1	200	7.48	
EXT DRO >C28-C36	<10.0	10.0	10/11/2024	ND					
Surrogate: 1-Chlorooctane	94.9	% 48.2-13	4						
Surrogate: 1-Chlorooctadecane	89.1	% 49.1-14	8						

Cardinal Laboratories

*=Accredited Analyte

Celez D. Keine

Celey D. Keene, Lab Director/Quality Manager



BBC International, Inc. Cliff Brunson P.O. Box 805 Hobbs NM, 88241 Fax To: (575) 397-0397

Received:	10/10/2024	Sampling Date:	10/08/2024
Reported:	10/16/2024	Sampling Type:	Soil
Project Name:	CEDAR CANYON 16-1	Sampling Condition:	Cool & Intact
Project Number:	(6/10/20 & 7/14/20)	Sample Received By:	Tamara Oldaker
Project Location:	OXY -EDDY COUNTY NM		

Sample ID: SIDEWALL 2 (H246180-59)

BTEX 8021B	mg/	′kg	Analyze	d By: JH					
Analyte	Result	Reporting Limit	Analyzed	Method Blank	BS	% Recovery	True Value QC	RPD	Qualifier
Benzene*	<0.050	0.050	10/14/2024	ND	2.08	104	2.00	1.17	
Toluene*	<0.050	0.050	10/14/2024	ND	2.11	105	2.00	1.84	
Ethylbenzene*	<0.050	0.050	10/14/2024	ND	2.17	108	2.00	2.16	
Total Xylenes*	<0.150	0.150	10/14/2024	ND	6.46	108	6.00	2.78	
Total BTEX	<0.300	0.300	10/14/2024	ND					
Surrogate: 4-Bromofluorobenzene (PID	109 9	% 71.5-13	4						
Chloride, SM4500Cl-B	mg/	′kg	Analyze	d By: AC					
Analyte	Result	Reporting Limit	Analyzed	Method Blank	BS	% Recovery	True Value QC	RPD	Qualifier
Chloride	128	16.0	10/14/2024	ND	416	104	400	3.77	
TPH 8015M	mg/	′kg	Analyze	d By: MS					
Analyte	Result	Reporting Limit	Analyzed	Method Blank	BS	% Recovery	True Value QC	RPD	Qualifier
GRO C6-C10*	<10.0	10.0	10/11/2024	ND	211	105	200	7.69	
DRO >C10-C28*	<10.0	10.0	10/11/2024	ND	194	97.1	200	7.48	
EXT DRO >C28-C36	<10.0	10.0	10/11/2024	ND					
Surrogate: 1-Chlorooctane	97.2	% 48.2-13	4						
Surrogate: 1-Chlorooctadecane	89.7	% 49.1-14	8						

Cardinal Laboratories

*=Accredited Analyte

Celez D. Keine

Celey D. Keene, Lab Director/Quality Manager



BBC International, Inc. Cliff Brunson P.O. Box 805 Hobbs NM, 88241 Fax To: (575) 397-0397

Received:	10/10/2024	Sampling Date:	10/08/2024
Reported:	10/16/2024	Sampling Type:	Soil
Project Name:	CEDAR CANYON 16-1	Sampling Condition:	Cool & Intact
Project Number:	(6/10/20 & 7/14/20)	Sample Received By:	Tamara Oldaker
Project Location:	OXY -EDDY COUNTY NM		

Sample ID: SIDEWALL 3 (H246180-60)

BTEX 8021B	mg,	/kg	Analyze	d By: JH					
Analyte	Result	Reporting Limit	Analyzed	Method Blank	BS	% Recovery	True Value QC	RPD	Qualifier
Benzene*	<0.050	0.050	10/14/2024	ND	2.08	104	2.00	1.17	
Toluene*	<0.050	0.050	10/14/2024	ND	2.11	105	2.00	1.84	
Ethylbenzene*	<0.050	0.050	10/14/2024	ND	2.17	108	2.00	2.16	
Total Xylenes*	<0.150	0.150	10/14/2024	ND	6.46	108	6.00	2.78	
Total BTEX	<0.300	0.300	10/14/2024	ND					
Surrogate: 4-Bromofluorobenzene (PID	104	% 71.5-13	4						
Chloride, SM4500Cl-B	mg/	/kg	Analyze	d By: AC					
Analyte	Result	Reporting Limit	Analyzed	Method Blank	BS	% Recovery	True Value QC	RPD	Qualifier
Chloride	128	16.0	10/14/2024	ND	416	104	400	3.77	
TPH 8015M	mg,	/kg	Analyze	d By: MS					
Analyte	Result	Reporting Limit	Analyzed	Method Blank	BS	% Recovery	True Value QC	RPD	Qualifier
GRO C6-C10*	<10.0	10.0	10/11/2024	ND	211	105	200	7.69	
DRO >C10-C28*	<10.0	10.0	10/11/2024	ND	194	97.1	200	7.48	
EXT DRO >C28-C36	<10.0	10.0	10/11/2024	ND					
Surrogate: 1-Chlorooctane	95.7	% 48.2-13	4						
Surrogate: 1-Chlorooctadecane	88.4	% 49.1-14	8						

Cardinal Laboratories

*=Accredited Analyte

Celez D. Keine

Celey D. Keene, Lab Director/Quality Manager



BBC International, Inc. Cliff Brunson P.O. Box 805 Hobbs NM, 88241 Fax To: (575) 397-0397

Received:	10/10/2024	Sampling Date:	10/08/2024
Reported:	10/16/2024	Sampling Type:	Soil
Project Name:	CEDAR CANYON 16-1	Sampling Condition:	Cool & Intact
Project Number:	(6/10/20 & 7/14/20)	Sample Received By:	Tamara Oldaker
Project Location:	OXY -EDDY COUNTY NM		

Sample ID: SIDEWALL 4 (H246180-61)

BTEX 8021B	mg,	/kg	Analyze	d By: JH					
Analyte	Result	Reporting Limit	Analyzed	Method Blank	BS	% Recovery	True Value QC	RPD	Qualifier
Benzene*	<0.050	0.050	10/14/2024	ND	2.08	104	2.00	1.17	
Toluene*	<0.050	0.050	10/14/2024	ND	2.11	105	2.00	1.84	
Ethylbenzene*	<0.050	0.050	10/14/2024	ND	2.17	108	2.00	2.16	
Total Xylenes*	<0.150	0.150	10/14/2024	ND	6.46	108	6.00	2.78	
Total BTEX	<0.300	0.300	10/14/2024	ND					
Surrogate: 4-Bromofluorobenzene (PID	108	% 71.5-13	4						
Chloride, SM4500Cl-B	mg,	/kg	Analyze	d By: AC					
Analyte	Result	Reporting Limit	Analyzed	Method Blank	BS	% Recovery	True Value QC	RPD	Qualifier
Chloride	128	16.0	10/14/2024	ND	416	104	400	3.77	
TPH 8015M	mg,	/kg	Analyze	d By: MS					
Analyte	Result	Reporting Limit	Analyzed	Method Blank	BS	% Recovery	True Value QC	RPD	Qualifier
GRO C6-C10*	<10.0	10.0	10/11/2024	ND	210	105	200	9.92	
DRO >C10-C28*	<10.0	10.0	10/11/2024	ND	195	97.4	200	11.2	
EXT DRO >C28-C36	<10.0	10.0	10/11/2024	ND					
Surrogate: 1-Chlorooctane	76.9	% 48.2-13	4						
Surrogate: 1-Chlorooctadecane	77.7	% 49.1-14	8						

Cardinal Laboratories

*=Accredited Analyte

Celeg D. Keine

Celey D. Keene, Lab Director/Quality Manager



BBC International, Inc. Cliff Brunson P.O. Box 805 Hobbs NM, 88241 Fax To: (575) 397-0397

Received:	10/10/2024	Sampling Date:	10/08/2024
Reported:	10/16/2024	Sampling Type:	Soil
Project Name:	CEDAR CANYON 16-1	Sampling Condition:	Cool & Intact
Project Number:	(6/10/20 & 7/14/20)	Sample Received By:	Tamara Oldaker
Project Location:	OXY -EDDY COUNTY NM		

Sample ID: SIDEWALL 5 (H246180-62)

BTEX 8021B	mg/	′kg	Analyze	d By: JH					
Analyte	Result	Reporting Limit	Analyzed	Method Blank	BS	% Recovery	True Value QC	RPD	Qualifier
Benzene*	<0.050	0.050	10/14/2024	ND	2.08	104	2.00	1.17	
Toluene*	<0.050	0.050	10/14/2024	ND	2.11	105	2.00	1.84	
Ethylbenzene*	<0.050	0.050	10/14/2024	ND	2.17	108	2.00	2.16	
Total Xylenes*	<0.150	0.150	10/14/2024	ND	6.46	108	6.00	2.78	
Total BTEX	<0.300	0.300	10/14/2024	ND					
Surrogate: 4-Bromofluorobenzene (PID	103 9	% 71.5-13	4						
Chloride, SM4500Cl-B	mg/	′kg	Analyze	d By: AC					
Analyte	Result	Reporting Limit	Analyzed	Method Blank	BS	% Recovery	True Value QC	RPD	Qualifier
Chloride	160	16.0	10/14/2024	ND	416	104	400	3.77	
TPH 8015M	mg/	′kg	Analyze	d By: MS					
Analyte	Result	Reporting Limit	Analyzed	Method Blank	BS	% Recovery	True Value QC	RPD	Qualifier
GRO C6-C10*	<10.0	10.0	10/11/2024	ND	210	105	200	9.92	
DRO >C10-C28*	<10.0	10.0	10/11/2024	ND	195	97.4	200	11.2	
EXT DRO >C28-C36	<10.0	10.0	10/11/2024	ND					
Surrogate: 1-Chlorooctane	92.9	% 48.2-13	4						
Surrogate: 1-Chlorooctadecane	93.3	% 49.1-14	8						

Cardinal Laboratories

*=Accredited Analyte

Celeg D. Keine

Celey D. Keene, Lab Director/Quality Manager



BBC International, Inc. Cliff Brunson P.O. Box 805 Hobbs NM, 88241 Fax To: (575) 397-0397

Received:	10/10/2024	Sampling Date:	10/08/2024
Reported:	10/16/2024	Sampling Type:	Soil
Project Name:	CEDAR CANYON 16-1	Sampling Condition:	Cool & Intact
Project Number:	(6/10/20 & 7/14/20)	Sample Received By:	Tamara Oldaker
Project Location:	OXY -EDDY COUNTY NM		

Sample ID: SIDEWALL 6 (H246180-63)

BTEX 8021B	mg/	/kg	Analyze	d By: JH					
Analyte	Result	Reporting Limit	Analyzed	Method Blank	BS	% Recovery	True Value QC	RPD	Qualifier
Benzene*	<0.050	0.050	10/14/2024	ND	2.08	104	2.00	1.17	
Toluene*	<0.050	0.050	10/14/2024	ND	2.11	105	2.00	1.84	
Ethylbenzene*	<0.050	0.050	10/14/2024	ND	2.17	108	2.00	2.16	
Total Xylenes*	<0.150	0.150	10/14/2024	ND	6.46	108	6.00	2.78	
Total BTEX	<0.300	0.300	10/14/2024	ND					
Surrogate: 4-Bromofluorobenzene (PID	104 9	% 71.5-13	4						
Chloride, SM4500Cl-B	mg/	/kg	Analyze	d By: AC					
Analyte	Result	Reporting Limit	Analyzed	Method Blank	BS	% Recovery	True Value QC	RPD	Qualifier
Chloride	112	16.0	10/14/2024	ND	416	104	400	3.77	
TPH 8015M	mg/	/kg	Analyze	d By: MS					
Analyte	Result	Reporting Limit	Analyzed	Method Blank	BS	% Recovery	True Value QC	RPD	Qualifier
GRO C6-C10*	<10.0	10.0	10/11/2024	ND	210	105	200	9.92	
DRO >C10-C28*	<10.0	10.0	10/11/2024	ND	195	97.4	200	11.2	
EXT DRO >C28-C36	<10.0	10.0	10/11/2024	ND					
Surrogate: 1-Chlorooctane	94.7	% 48.2-13	4						
Surrogate: 1-Chlorooctadecane	101 9	% 49.1-14	8						

Cardinal Laboratories

*=Accredited Analyte

Celez D. Keine

Celey D. Keene, Lab Director/Quality Manager



BBC International, Inc. Cliff Brunson P.O. Box 805 Hobbs NM, 88241 Fax To: (575) 397-0397

Received:	10/10/2024	Sampling Date:	10/08/2024
Reported:	10/16/2024	Sampling Type:	Soil
Project Name:	CEDAR CANYON 16-1	Sampling Condition:	Cool & Intact
Project Number:	(6/10/20 & 7/14/20)	Sample Received By:	Tamara Oldaker
Project Location:	OXY -EDDY COUNTY NM		

Sample ID: SIDEWALL 7 (H246180-64)

BTEX 8021B	mg	/kg	Analyze	d By: JH					
Analyte	Result	Reporting Limit	Analyzed	Method Blank	BS	% Recovery	True Value QC	RPD	Qualifier
Benzene*	<0.050	0.050	10/14/2024	ND	2.08	104	2.00	1.17	
Toluene*	<0.050	0.050	10/14/2024	ND	2.11	105	2.00	1.84	
Ethylbenzene*	<0.050	0.050	10/14/2024	ND	2.17	108	2.00	2.16	
Total Xylenes*	<0.150	0.150	10/14/2024	ND	6.46	108	6.00	2.78	
Total BTEX	<0.300	0.300	10/14/2024	ND					
Surrogate: 4-Bromofluorobenzene (PID	108	% 71.5-13	4						
Chloride, SM4500Cl-B	mg/	/kg	Analyze	d By: AC					
Analyte	Result	Reporting Limit	Analyzed	Method Blank	BS	% Recovery	True Value QC	RPD	Qualifier
Chloride	144	16.0	10/14/2024	ND	416	104	400	3.77	
TPH 8015M	mg/	/kg	Analyze	d By: MS					
Analyte	Result	Reporting Limit	Analyzed	Method Blank	BS	% Recovery	True Value QC	RPD	Qualifier
GRO C6-C10*	<10.0	10.0	10/11/2024	ND	210	105	200	9.92	
DRO >C10-C28*	<10.0	10.0	10/11/2024	ND	195	97.4	200	11.2	
EXT DRO >C28-C36	<10.0	10.0	10/11/2024	ND					
Surrogate: 1-Chlorooctane	76.7	% 48.2-13	4						
Surrogate: 1-Chlorooctadecane	78.9	% 49.1-14	8						

Cardinal Laboratories

*=Accredited Analyte

Celeg D. Keine

Celey D. Keene, Lab Director/Quality Manager



BBC International, Inc. Cliff Brunson P.O. Box 805 Hobbs NM, 88241 Fax To: (575) 397-0397

Received:	10/10/2024	Sampling Date:	10/08/2024
Reported:	10/16/2024	Sampling Type:	Soil
Project Name:	CEDAR CANYON 16-1	Sampling Condition:	Cool & Intact
Project Number:	(6/10/20 & 7/14/20)	Sample Received By:	Tamara Oldaker
Project Location:	OXY -EDDY COUNTY NM		

Sample ID: SIDEWALL 8 (H246180-65)

BTEX 8021B	mg/	/kg	Analyze	d By: JH					
Analyte	Result	Reporting Limit	Analyzed	Method Blank	BS	% Recovery	True Value QC	RPD	Qualifier
Benzene*	<0.050	0.050	10/14/2024	ND	2.08	104	2.00	1.17	
Toluene*	<0.050	0.050	10/14/2024	ND	2.11	105	2.00	1.84	
Ethylbenzene*	<0.050	0.050	10/14/2024	ND	2.17	108	2.00	2.16	
Total Xylenes*	<0.150	0.150	10/14/2024	ND	6.46	108	6.00	2.78	
Total BTEX	<0.300	0.300	10/14/2024	ND					
Surrogate: 4-Bromofluorobenzene (PID	102 9	% 71.5-13	4						
Chloride, SM4500Cl-B	mg/	/kg	Analyze	d By: AC					
Analyte	Result	Reporting Limit	Analyzed	Method Blank	BS	% Recovery	True Value QC	RPD	Qualifier
Chloride	144	16.0	10/14/2024	ND	416	104	400	3.77	
TPH 8015M	mg/	/kg	Analyze	d By: MS					
Analyte	Result	Reporting Limit	Analyzed	Method Blank	BS	% Recovery	True Value QC	RPD	Qualifier
GRO C6-C10*	<10.0	10.0	10/11/2024	ND	210	105	200	9.92	
DRO >C10-C28*	<10.0	10.0	10/11/2024	ND	195	97.4	200	11.2	
EXT DRO >C28-C36	<10.0	10.0	10/11/2024	ND					
Surrogate: 1-Chlorooctane	94.9	% 48.2-13	4						
Surrogate: 1-Chlorooctadecane	95.7	% 49.1-14	8						

Cardinal Laboratories

*=Accredited Analyte

Celez D. Keine

Celey D. Keene, Lab Director/Quality Manager



BBC International, Inc. Cliff Brunson P.O. Box 805 Hobbs NM, 88241 Fax To: (575) 397-0397

Received:	10/10/2024	Sampling Date:	10/09/2024
Reported:	10/16/2024	Sampling Type:	Soil
Project Name:	CEDAR CANYON 16-1	Sampling Condition:	Cool & Intact
Project Number:	(6/10/20 & 7/14/20)	Sample Received By:	Tamara Oldaker
Project Location:	OXY -EDDY COUNTY NM		

Sample ID: SIDEWALL 9 (H246180-66)

BTEX 8021B	mg/	′kg	Analyze	d By: JH					
Analyte	Result	Reporting Limit	Analyzed	Method Blank	BS	% Recovery	True Value QC	RPD	Qualifier
Benzene*	<0.050	0.050	10/14/2024	ND	2.08	104	2.00	1.17	
Toluene*	<0.050	0.050	10/14/2024	ND	2.11	105	2.00	1.84	
Ethylbenzene*	<0.050	0.050	10/14/2024	ND	2.17	108	2.00	2.16	
Total Xylenes*	<0.150	0.150	10/14/2024	ND	6.46	108	6.00	2.78	
Total BTEX	<0.300	0.300	10/14/2024	ND					
Surrogate: 4-Bromofluorobenzene (PID	104 9	% 71.5-13	4						
Chloride, SM4500Cl-B	mg/	′kg	Analyze	d By: AC					
Analyte	Result	Reporting Limit	Analyzed	Method Blank	BS	% Recovery	True Value QC	RPD	Qualifier
Chloride	128	16.0	10/14/2024	ND	416	104	400	3.77	
TPH 8015M	mg/	′kg	Analyze	d By: MS					
Analyte	Result	Reporting Limit	Analyzed	Method Blank	BS	% Recovery	True Value QC	RPD	Qualifier
GRO C6-C10*	<10.0	10.0	10/11/2024	ND	210	105	200	9.92	
DRO >C10-C28*	<10.0	10.0	10/11/2024	ND	195	97.4	200	11.2	
EXT DRO >C28-C36	<10.0	10.0	10/11/2024	ND					
Surrogate: 1-Chlorooctane	96.5	% 48.2-13	4						
Surrogate: 1-Chlorooctadecane	97.4	% 49.1-14	8						

Cardinal Laboratories

*=Accredited Analyte

Celez D. Keine

Celey D. Keene, Lab Director/Quality Manager



BBC International, Inc. Cliff Brunson P.O. Box 805 Hobbs NM, 88241 Fax To: (575) 397-0397

Received:	10/10/2024	Sampling Date:	10/09/2024
Reported:	10/16/2024	Sampling Type:	Soil
Project Name:	CEDAR CANYON 16-1	Sampling Condition:	Cool & Intact
Project Number:	(6/10/20 & 7/14/20)	Sample Received By:	Tamara Oldaker
Project Location:	OXY -EDDY COUNTY NM		

Sample ID: SIDEWALL 10 (H246180-67)

BTEX 8021B	mg	/kg	Analyze	d By: JH					
Analyte	Result	Reporting Limit	Analyzed	Method Blank	BS	% Recovery	True Value QC	RPD	Qualifier
Benzene*	<0.050	0.050	10/14/2024	ND	2.08	104	2.00	1.17	
Toluene*	<0.050	0.050	10/14/2024	ND	2.11	105	2.00	1.84	
Ethylbenzene*	<0.050	0.050	10/14/2024	ND	2.17	108	2.00	2.16	
Total Xylenes*	<0.150	0.150	10/14/2024	ND	6.46	108	6.00	2.78	
Total BTEX	<0.300	0.300	10/14/2024	ND					
Surrogate: 4-Bromofluorobenzene (PID	106	% 71.5-13	4						
Chloride, SM4500Cl-B	mg	/kg	Analyze	d By: AC					
Analyte	Result	Reporting Limit	Analyzed	Method Blank	BS	% Recovery	True Value QC	RPD	Qualifier
Chloride	144	16.0	10/14/2024	ND	416	104	400	3.77	
TPH 8015M	mg	/kg	Analyze	d By: MS					
Analyte	Result	Reporting Limit	Analyzed	Method Blank	BS	% Recovery	True Value QC	RPD	Qualifier
GRO C6-C10*	<10.0	10.0	10/11/2024	ND	210	105	200	9.92	
DRO >C10-C28*	<10.0	10.0	10/11/2024	ND	195	97.4	200	11.2	
EXT DRO >C28-C36	<10.0	10.0	10/11/2024	ND					
Surrogate: 1-Chlorooctane	92.7	% 48.2-13	4						
Surrogate: 1-Chlorooctadecane	92.1	% 49.1-14	8						

Cardinal Laboratories

*=Accredited Analyte

Celez D. Keine

Celey D. Keene, Lab Director/Quality Manager



BBC International, Inc. Cliff Brunson P.O. Box 805 Hobbs NM, 88241 Fax To: (575) 397-0397

Received:	10/10/2024	Sampling Date:	10/09/2024
Reported:	10/16/2024	Sampling Type:	Soil
Project Name:	CEDAR CANYON 16-1	Sampling Condition:	Cool & Intact
Project Number:	(6/10/20 & 7/14/20)	Sample Received By:	Tamara Oldaker
Project Location:	OXY -EDDY COUNTY NM		

Sample ID: SIDEWALL 11 (H246180-68)

BTEX 8021B	mg,	/kg	Analyze	d By: JH					
Analyte	Result	Reporting Limit	Analyzed	Method Blank	BS	% Recovery	True Value QC	RPD	Qualifier
Benzene*	<0.050	0.050	10/14/2024	ND	2.08	104	2.00	1.17	
Toluene*	<0.050	0.050	10/14/2024	ND	2.11	105	2.00	1.84	
Ethylbenzene*	<0.050	0.050	10/14/2024	ND	2.17	108	2.00	2.16	
Total Xylenes*	<0.150	0.150	10/14/2024	ND	6.46	108	6.00	2.78	
Total BTEX	<0.300	0.300	10/14/2024	ND					
Surrogate: 4-Bromofluorobenzene (PID	106	% 71.5-13	4						
Chloride, SM4500Cl-B	mg/	/kg	Analyze	d By: AC					
Analyte	Result	Reporting Limit	Analyzed	Method Blank	BS	% Recovery	True Value QC	RPD	Qualifier
Chloride	128	16.0	10/14/2024	ND	416	104	400	3.77	
TPH 8015M	mg/	/kg	Analyze	d By: MS					
Analyte	Result	Reporting Limit	Analyzed	Method Blank	BS	% Recovery	True Value QC	RPD	Qualifier
GRO C6-C10*	<10.0	10.0	10/11/2024	ND	210	105	200	9.92	
DRO >C10-C28*	<10.0	10.0	10/11/2024	ND	195	97.4	200	11.2	
EXT DRO >C28-C36	<10.0	10.0	10/11/2024	ND					
Surrogate: 1-Chlorooctane	99.8	% 48.2-13	4						
Surrogate: 1-Chlorooctadecane	101	% 49.1-14	8						

Cardinal Laboratories

*=Accredited Analyte

Celeg D. Keine

Celey D. Keene, Lab Director/Quality Manager



BBC International, Inc. Cliff Brunson P.O. Box 805 Hobbs NM, 88241 Fax To: (575) 397-0397

Received:	10/10/2024	Sampling Date:	10/09/2024
Reported:	10/16/2024	Sampling Type:	Soil
Project Name:	CEDAR CANYON 16-1	Sampling Condition:	Cool & Intact
Project Number:	(6/10/20 & 7/14/20)	Sample Received By:	Tamara Oldaker
Project Location:	OXY -EDDY COUNTY NM		

Sample ID: SIDEWALL 12 (H246180-69)

BTEX 8021B	mg,	/kg	Analyze	d By: JH					
Analyte	Result	Reporting Limit	Analyzed	Method Blank	BS	% Recovery	True Value QC	RPD	Qualifier
Benzene*	<0.050	0.050	10/14/2024	ND	2.08	104	2.00	1.17	
Toluene*	<0.050	0.050	10/14/2024	ND	2.11	105	2.00	1.84	
Ethylbenzene*	<0.050	0.050	10/14/2024	ND	2.17	108	2.00	2.16	
Total Xylenes*	<0.150	0.150	10/14/2024	ND	6.46	108	6.00	2.78	
Total BTEX	<0.300	0.300	10/14/2024	ND					
Surrogate: 4-Bromofluorobenzene (PID	105	% 71.5-13	4						
Chloride, SM4500Cl-B	mg/	/kg	Analyze	d By: AC					
Analyte	Result	Reporting Limit	Analyzed	Method Blank	BS	% Recovery	True Value QC	RPD	Qualifier
Chloride	160	16.0	10/14/2024	ND	416	104	400	3.77	
TPH 8015M	mg/	/kg	Analyze	d By: MS					
Analyte	Result	Reporting Limit	Analyzed	Method Blank	BS	% Recovery	True Value QC	RPD	Qualifier
GRO C6-C10*	<10.0	10.0	10/11/2024	ND	210	105	200	9.92	
DRO >C10-C28*	<10.0	10.0	10/11/2024	ND	195	97.4	200	11.2	
EXT DRO >C28-C36	<10.0	10.0	10/11/2024	ND					
Surrogate: 1-Chlorooctane	105	% 48.2-13	4						
Surrogate: 1-Chlorooctadecane	106	% 49.1-14	8						

Cardinal Laboratories

*=Accredited Analyte

Celez D. Keine

Celey D. Keene, Lab Director/Quality Manager



BBC International, Inc. Cliff Brunson P.O. Box 805 Hobbs NM, 88241 Fax To: (575) 397-0397

Received:	10/10/2024	Sampling Date:	10/09/2024
Reported:	10/16/2024	Sampling Type:	Soil
Project Name:	CEDAR CANYON 16-1	Sampling Condition:	Cool & Intact
Project Number:	(6/10/20 & 7/14/20)	Sample Received By:	Tamara Oldaker
Project Location:	OXY -EDDY COUNTY NM		

Sample ID: SIDEWALL 13 (H246180-70)

BTEX 8021B	mg/	′kg	Analyze	d By: JH					
Analyte	Result	Reporting Limit	Analyzed	Method Blank	BS	% Recovery	True Value QC	RPD	Qualifier
Benzene*	<0.050	0.050	10/14/2024	ND	2.01	101	2.00	3.75	
Toluene*	<0.050	0.050	10/14/2024	ND	1.97	98.6	2.00	1.45	
Ethylbenzene*	<0.050	0.050	10/14/2024	ND	2.00	100	2.00	0.501	
Total Xylenes*	<0.150	0.150	10/14/2024	ND	5.99	99.8	6.00	0.0412	
Total BTEX	<0.300	0.300	10/14/2024	ND					
Surrogate: 4-Bromofluorobenzene (PID	105 9	% 71.5-13	4						
Chloride, SM4500Cl-B	mg/	′kg	Analyze	d By: HM					
Analyte	Result	Reporting Limit	Analyzed	Method Blank	BS	% Recovery	True Value QC	RPD	Qualifier
Chloride	128	16.0	10/11/2024	ND	416	104	400	3.77	
TPH 8015M	mg/	′kg	Analyze	d By: MS					
Analyte	Result	Reporting Limit	Analyzed	Method Blank	BS	% Recovery	True Value QC	RPD	Qualifier
GRO C6-C10*	<10.0	10.0	10/11/2024	ND	210	105	200	9.92	
DRO >C10-C28*	<10.0	10.0	10/11/2024	ND	195	97.4	200	11.2	
EXT DRO >C28-C36	<10.0	10.0	10/11/2024	ND					
Surrogate: 1-Chlorooctane	102 9	48.2-13	4						
Surrogate: 1-Chlorooctadecane	104 9	% 49.1-14	8						

Cardinal Laboratories

*=Accredited Analyte

Celez D. Keine

Celey D. Keene, Lab Director/Quality Manager



BBC International, Inc. Cliff Brunson P.O. Box 805 Hobbs NM, 88241 Fax To: (575) 397-0397

Received:	10/10/2024	Sampling Date:	10/09/2024
Reported:	10/16/2024	Sampling Type:	Soil
Project Name:	CEDAR CANYON 16-1	Sampling Condition:	Cool & Intact
Project Number:	(6/10/20 & 7/14/20)	Sample Received By:	Tamara Oldaker
Project Location:	OXY -EDDY COUNTY NM		

Sample ID: SIDEWALL 14 (H246180-71)

BTEX 8021B	mg,	/kg	Analyze	d By: JH					
Analyte	Result	Reporting Limit	Analyzed	Method Blank	BS	% Recovery	True Value QC	RPD	Qualifier
Benzene*	<0.050	0.050	10/14/2024	ND	2.01	101	2.00	3.75	
Toluene*	<0.050	0.050	10/14/2024	ND	1.97	98.6	2.00	1.45	
Ethylbenzene*	<0.050	0.050	10/14/2024	ND	2.00	100	2.00	0.501	
Total Xylenes*	<0.150	0.150	10/14/2024	ND	5.99	99.8	6.00	0.0412	
Total BTEX	<0.300	0.300	10/14/2024	ND					
Surrogate: 4-Bromofluorobenzene (PID	104	% 71.5-13	4						
Chloride, SM4500Cl-B	mg,	/kg	Analyze	d By: HM					
Analyte	Result	Reporting Limit	Analyzed	Method Blank	BS	% Recovery	True Value QC	RPD	Qualifier
Chloride	80.0	16.0	10/11/2024	ND	416	104	400	3.77	
TPH 8015M	mg/	/kg	Analyze	d By: MS					
Analyte	Result	Reporting Limit	Analyzed	Method Blank	BS	% Recovery	True Value QC	RPD	Qualifier
GRO C6-C10*	<10.0	10.0	10/11/2024	ND	210	105	200	9.92	
DRO >C10-C28*	<10.0	10.0	10/11/2024	ND	195	97.4	200	11.2	
EXT DRO >C28-C36	<10.0	10.0	10/11/2024	ND					
Surrogate: 1-Chlorooctane	82.6	% 48.2-13	4						
Surrogate: 1-Chlorooctadecane	84.1	% 49.1-14	8						

Cardinal Laboratories

*=Accredited Analyte

Celeg D. Keine

Celey D. Keene, Lab Director/Quality Manager



BBC International, Inc. Cliff Brunson P.O. Box 805 Hobbs NM, 88241 Fax To: (575) 397-0397

Received:	10/10/2024	Sampling Date:	10/09/2024
Reported:	10/16/2024	Sampling Type:	Soil
Project Name:	CEDAR CANYON 16-1	Sampling Condition:	Cool & Intact
Project Number:	(6/10/20 & 7/14/20)	Sample Received By:	Tamara Oldaker
Project Location:	OXY -EDDY COUNTY NM		

Sample ID: SIDEWALL 15 (H246180-72)

BTEX 8021B	mg,	/kg	Analyze	ed By: JH					
Analyte	Result	Reporting Limit	Analyzed	Method Blank	BS	% Recovery	True Value QC	RPD	Qualifier
Benzene*	<0.050	0.050	10/14/2024	ND	2.01	101	2.00	3.75	
Toluene*	<0.050	0.050	10/14/2024	ND	1.97	98.6	2.00	1.45	
Ethylbenzene*	<0.050	0.050	10/14/2024	ND	2.00	100	2.00	0.501	
Total Xylenes*	<0.150	0.150	10/14/2024	ND	5.99	99.8	6.00	0.0412	
Total BTEX	<0.300	0.300	10/14/2024	ND					
Surrogate: 4-Bromofluorobenzene (PID	105	% 71.5-13	4						
Chloride, SM4500Cl-B	mg,	/kg	Analyze	ed By: HM					
Analyte	Result	Reporting Limit	Analyzed	Method Blank	BS	% Recovery	True Value QC	RPD	Qualifier
Chloride	112	16.0	10/11/2024	ND	416	104	400	3.77	
TPH 8015M	mg/	/kg	Analyze	ed By: MS					
Analyte	Result	Reporting Limit	Analyzed	Method Blank	BS	% Recovery	True Value QC	RPD	Qualifier
GRO C6-C10*	<10.0	10.0	10/11/2024	ND	210	105	200	9.92	
DRO >C10-C28*	<10.0	10.0	10/11/2024	ND	195	97.4	200	11.2	
EXT DRO >C28-C36	<10.0	10.0	10/11/2024	ND					
Surrogate: 1-Chlorooctane	98.6	% 48.2-13	4						
Surrogate: 1-Chlorooctadecane	101	% 49.1-14	8						

Cardinal Laboratories

*=Accredited Analyte

Celeg D. Keine

Celey D. Keene, Lab Director/Quality Manager



BBC International, Inc. Cliff Brunson P.O. Box 805 Hobbs NM, 88241 Fax To: (575) 397-0397

Received:	10/10/2024	Sampling Date:	10/09/2024
Reported:	10/16/2024	Sampling Type:	Soil
Project Name:	CEDAR CANYON 16-1	Sampling Condition:	Cool & Intact
Project Number:	(6/10/20 & 7/14/20)	Sample Received By:	Tamara Oldaker
Project Location:	OXY -EDDY COUNTY NM		

Sample ID: SIDEWALL 16 (H246180-73)

BTEX 8021B	mg/	'kg	Analyze	d By: JH					
Analyte	Result	Reporting Limit	Analyzed	Method Blank	BS	% Recovery	True Value QC	RPD	Qualifier
Benzene*	<0.050	0.050	10/14/2024	ND	2.01	101	2.00	3.75	
Toluene*	<0.050	0.050	10/14/2024	ND	1.97	98.6	2.00	1.45	
Ethylbenzene*	<0.050	0.050	10/14/2024	ND	2.00	100	2.00	0.501	
Total Xylenes*	<0.150	0.150	10/14/2024	ND	5.99	99.8	6.00	0.0412	
Total BTEX	<0.300	0.300	10/14/2024	ND					
Surrogate: 4-Bromofluorobenzene (PID	104 9	% 71.5-13	4						
Chloride, SM4500Cl-B	mg/	'kg	Analyze	d By: HM					
Analyte	Result	Reporting Limit	Analyzed	Method Blank	BS	% Recovery	True Value QC	RPD	Qualifier
Chloride	144	16.0	10/11/2024	ND	416	104	400	3.77	
TPH 8015M	mg/	kg	Analyze	d By: MS					
Analyte	Result	Reporting Limit	Analyzed	Method Blank	BS	% Recovery	True Value QC	RPD	Qualifier
GRO C6-C10*	<10.0	10.0	10/11/2024	ND	210	105	200	9.92	
DRO >C10-C28*	<10.0	10.0	10/11/2024	ND	195	97.4	200	11.2	
EXT DRO >C28-C36	<10.0	10.0	10/11/2024	ND					
Surrogate: 1-Chlorooctane	97.2	% 48.2-13	4						
Surrogate: 1-Chlorooctadecane	105 9	% 49.1-14	8						

Cardinal Laboratories

*=Accredited Analyte

Celez D. Keine

Celey D. Keene, Lab Director/Quality Manager



BBC International, Inc. Cliff Brunson P.O. Box 805 Hobbs NM, 88241 Fax To: (575) 397-0397

Received:	10/10/2024	Sampling Date:	10/09/2024
Reported:	10/16/2024	Sampling Type:	Soil
Project Name:	CEDAR CANYON 16-1	Sampling Condition:	Cool & Intact
Project Number:	(6/10/20 & 7/14/20)	Sample Received By:	Tamara Oldaker
Project Location:	OXY -EDDY COUNTY NM		

Sample ID: SIDEWALL 17 (H246180-74)

BTEX 8021B	mg,	/kg	Analyze	d By: JH					
Analyte	Result	Reporting Limit	Analyzed	Method Blank	BS	% Recovery	True Value QC	RPD	Qualifier
Benzene*	<0.050	0.050	10/14/2024	ND	2.01	101	2.00	3.75	
Toluene*	<0.050	0.050	10/14/2024	ND	1.97	98.6	2.00	1.45	
Ethylbenzene*	<0.050	0.050	10/14/2024	ND	2.00	100	2.00	0.501	
Total Xylenes*	<0.150	0.150	10/14/2024	ND	5.99	99.8	6.00	0.0412	
Total BTEX	<0.300	0.300	10/14/2024	ND					
Surrogate: 4-Bromofluorobenzene (PID	103	% 71.5-13	4						
Chloride, SM4500Cl-B	mg,	/kg	Analyze	d By: HM					
Analyte	Result	Reporting Limit	Analyzed	Method Blank	BS	% Recovery	True Value QC	RPD	Qualifier
Chloride	144	16.0	10/11/2024	ND	416	104	400	3.77	
TPH 8015M	mg,	/kg	Analyze	d By: MS					
Analyte	Result	Reporting Limit	Analyzed	Method Blank	BS	% Recovery	True Value QC	RPD	Qualifier
GRO C6-C10*	<10.0	10.0	10/11/2024	ND	210	105	200	9.92	
DRO >C10-C28*	<10.0	10.0	10/11/2024	ND	195	97.4	200	11.2	
EXT DRO >C28-C36	<10.0	10.0	10/11/2024	ND					
Surrogate: 1-Chlorooctane	104	% 48.2-13	4						
Surrogate: 1-Chlorooctadecane	104	% 49.1-14	8						

Cardinal Laboratories

*=Accredited Analyte

Celeg D. Keine

Celey D. Keene, Lab Director/Quality Manager



BBC International, Inc. Cliff Brunson P.O. Box 805 Hobbs NM, 88241 Fax To: (575) 397-0397

Received:	10/10/2024	Sampling Date:	10/09/2024
Reported:	10/16/2024	Sampling Type:	Soil
Project Name:	CEDAR CANYON 16-1	Sampling Condition:	Cool & Intact
Project Number:	(6/10/20 & 7/14/20)	Sample Received By:	Tamara Oldaker
Project Location:	OXY -EDDY COUNTY NM		

Sample ID: SIDEWALL 18 (H246180-75)

BTEX 8021B	mg/	/kg	Analyze	d By: JH					
Analyte	Result	Reporting Limit	Analyzed	Method Blank	BS	% Recovery	True Value QC	RPD	Qualifier
Benzene*	<0.050	0.050	10/14/2024	ND	2.01	101	2.00	3.75	
Toluene*	<0.050	0.050	10/14/2024	ND	1.97	98.6	2.00	1.45	
Ethylbenzene*	<0.050	0.050	10/14/2024	ND	2.00	100	2.00	0.501	
Total Xylenes*	<0.150	0.150	10/14/2024	ND	5.99	99.8	6.00	0.0412	
Total BTEX	<0.300	0.300	10/14/2024	ND					
Surrogate: 4-Bromofluorobenzene (PID	104 9	% 71.5-13	4						
Chloride, SM4500Cl-B	mg/	′kg	Analyze	d By: HM					
Analyte	Result	Reporting Limit	Analyzed	Method Blank	BS	% Recovery	True Value QC	RPD	Qualifier
Chloride	144	16.0	10/11/2024	ND	416	104	400	3.77	
TPH 8015M	mg/	′kg	Analyze	d By: MS					
Analyte	Result	Reporting Limit	Analyzed	Method Blank	BS	% Recovery	True Value QC	RPD	Qualifier
GRO C6-C10*	<10.0	10.0	10/11/2024	ND	210	105	200	9.92	
DRO >C10-C28*	<10.0	10.0	10/11/2024	ND	195	97.4	200	11.2	
EXT DRO >C28-C36	<10.0	10.0	10/11/2024	ND					
Surrogate: 1-Chlorooctane	89.2	% 48.2-13	4						
Surrogate: 1-Chlorooctadecane	93.6	% 49.1-14	8						

Cardinal Laboratories

*=Accredited Analyte

Celez D. Keine

Celey D. Keene, Lab Director/Quality Manager



BBC International, Inc. Cliff Brunson P.O. Box 805 Hobbs NM, 88241 Fax To: (575) 397-0397

Received:	10/10/2024	Sampling Date:	10/09/2024
Reported:	10/16/2024	Sampling Type:	Soil
Project Name:	CEDAR CANYON 16-1	Sampling Condition:	Cool & Intact
Project Number:	(6/10/20 & 7/14/20)	Sample Received By:	Tamara Oldaker
Project Location:	OXY -EDDY COUNTY NM		

Sample ID: SIDEWALL 19 (H246180-76)

BTEX 8021B	mg	/kg	Analyze	d By: JH					
Analyte	Result	Reporting Limit	Analyzed	Method Blank	BS	% Recovery	True Value QC	RPD	Qualifier
Benzene*	<0.050	0.050	10/14/2024	ND	2.01	101	2.00	3.75	
Toluene*	<0.050	0.050	10/14/2024	ND	1.97	98.6	2.00	1.45	
Ethylbenzene*	<0.050	0.050	10/14/2024	ND	2.00	100	2.00	0.501	
Total Xylenes*	<0.150	0.150	10/14/2024	ND	5.99	99.8	6.00	0.0412	
Total BTEX	<0.300	0.300	10/14/2024	ND					
Surrogate: 4-Bromofluorobenzene (PID	104	% 71.5-13	4						
Chloride, SM4500Cl-B	mg	/kg	Analyze	d By: HM					
Analyte	Result	Reporting Limit	Analyzed	Method Blank	BS	% Recovery	True Value QC	RPD	Qualifier
Chloride	128	16.0	10/11/2024	ND	416	104	400	3.77	
TPH 8015M	mg	/kg	Analyze	d By: MS					
Analyte	Result	Reporting Limit	Analyzed	Method Blank	BS	% Recovery	True Value QC	RPD	Qualifier
GRO C6-C10*	<10.0	10.0	10/11/2024	ND	210	105	200	9.92	
DRO >C10-C28*	<10.0	10.0	10/11/2024	ND	195	97.4	200	11.2	
EXT DRO >C28-C36	<10.0	10.0	10/11/2024	ND					
Surrogate: 1-Chlorooctane	98.4	% 48.2-13	4						
Surrogate: 1-Chlorooctadecane	98.3	% 49.1-14	8						

Cardinal Laboratories

*=Accredited Analyte

Celez D. Keine

Celey D. Keene, Lab Director/Quality Manager



BBC International, Inc. Cliff Brunson P.O. Box 805 Hobbs NM, 88241 Fax To: (575) 397-0397

Received:	10/10/2024	Sampling Date:	10/09/2024
Reported:	10/16/2024	Sampling Type:	Soil
Project Name:	CEDAR CANYON 16-1	Sampling Condition:	Cool & Intact
Project Number:	(6/10/20 & 7/14/20)	Sample Received By:	Tamara Oldaker
Project Location:	OXY -EDDY COUNTY NM		

Sample ID: SIDEWALL 20 (H246180-77)

BTEX 8021B	mg,	/kg	Analyze	d By: JH					
Analyte	Result	Reporting Limit	Analyzed	Method Blank	BS	% Recovery	True Value QC	RPD	Qualifier
Benzene*	<0.050	0.050	10/14/2024	ND	2.01	101	2.00	3.75	
Toluene*	<0.050	0.050	10/14/2024	ND	1.97	98.6	2.00	1.45	
Ethylbenzene*	<0.050	0.050	10/14/2024	ND	2.00	100	2.00	0.501	
Total Xylenes*	<0.150	0.150	10/14/2024	ND	5.99	99.8	6.00	0.0412	
Total BTEX	<0.300	0.300	10/14/2024	ND					
Surrogate: 4-Bromofluorobenzene (PID	104	% 71.5-13	4						
Chloride, SM4500Cl-B	mg,	/kg	Analyze	d By: HM					
Analyte	Result	Reporting Limit	Analyzed	Method Blank	BS	% Recovery	True Value QC	RPD	Qualifier
Chloride	128	16.0	10/11/2024	ND	416	104	400	3.77	
TPH 8015M	mg/	/kg	Analyze	d By: MS					
Analyte	Result	Reporting Limit	Analyzed	Method Blank	BS	% Recovery	True Value QC	RPD	Qualifier
GRO C6-C10*	<10.0	10.0	10/11/2024	ND	210	105	200	9.92	
DRO >C10-C28*	<10.0	10.0	10/11/2024	ND	195	97.4	200	11.2	
EXT DRO >C28-C36	<10.0	10.0	10/11/2024	ND					
Surrogate: 1-Chlorooctane	100	% 48.2-13	4						
Surrogate: 1-Chlorooctadecane	107	% 49.1-14	8						

Cardinal Laboratories

*=Accredited Analyte

Celez D. Keine

Celey D. Keene, Lab Director/Quality Manager



BBC International, Inc. Cliff Brunson P.O. Box 805 Hobbs NM, 88241 Fax To: (575) 397-0397

Received:	10/10/2024	Sampling Date:	10/09/2024
Reported:	10/16/2024	Sampling Type:	Soil
Project Name:	CEDAR CANYON 16-1	Sampling Condition:	Cool & Intact
Project Number:	(6/10/20 & 7/14/20)	Sample Received By:	Tamara Oldaker
Project Location:	OXY -EDDY COUNTY NM		

Sample ID: SIDEWALL 21 (H246180-78)

BTEX 8021B	mg/	'kg	Analyze	d By: JH					
Analyte	Result	Reporting Limit	Analyzed	Method Blank	BS	% Recovery	True Value QC	RPD	Qualifier
Benzene*	<0.050	0.050	10/14/2024	ND	2.01	101	2.00	3.75	
Toluene*	<0.050	0.050	10/14/2024	ND	1.97	98.6	2.00	1.45	
Ethylbenzene*	<0.050	0.050	10/14/2024	ND	2.00	100	2.00	0.501	
Total Xylenes*	<0.150	0.150	10/14/2024	ND	5.99	99.8	6.00	0.0412	
Total BTEX	<0.300	0.300	10/14/2024	ND					
Surrogate: 4-Bromofluorobenzene (PID	103 9	% 71.5-13	4						
Chloride, SM4500Cl-B	mg/	'kg	Analyze	d By: HM					
Analyte	Result	Reporting Limit	Analyzed	Method Blank	BS	% Recovery	True Value QC	RPD	Qualifier
Chloride	144	16.0	10/11/2024	ND	416	104	400	3.77	
TPH 8015M	mg/	kg	Analyze	d By: MS					
Analyte	Result	Reporting Limit	Analyzed	Method Blank	BS	% Recovery	True Value QC	RPD	Qualifier
GRO C6-C10*	<10.0	10.0	10/11/2024	ND	210	105	200	9.92	
DRO >C10-C28*	<10.0	10.0	10/11/2024	ND	195	97.4	200	11.2	
EXT DRO >C28-C36	<10.0	10.0	10/11/2024	ND					
Surrogate: 1-Chlorooctane	98.2	% 48.2-13	4						
Surrogate: 1-Chlorooctadecane	101 9	% 49.1-14	8						

Cardinal Laboratories

*=Accredited Analyte

Celez D. Keine

Celey D. Keene, Lab Director/Quality Manager



BBC International, Inc. Cliff Brunson P.O. Box 805 Hobbs NM, 88241 Fax To: (575) 397-0397

Received:	10/10/2024	Sampling Date:	10/09/2024
Reported:	10/16/2024	Sampling Type:	Soil
Project Name:	CEDAR CANYON 16-1	Sampling Condition:	Cool & Intact
Project Number:	(6/10/20 & 7/14/20)	Sample Received By:	Tamara Oldaker
Project Location:	OXY -EDDY COUNTY NM		

Sample ID: SIDEWALL 22 (H246180-79)

BTEX 8021B	mg	/kg	Analyze	d By: JH					
Analyte	Result	Reporting Limit	Analyzed	Method Blank	BS	% Recovery	True Value QC	RPD	Qualifier
Benzene*	<0.050	0.050	10/14/2024	ND	2.01	101	2.00	3.75	
Toluene*	<0.050	0.050	10/14/2024	ND	1.97	98.6	2.00	1.45	
Ethylbenzene*	<0.050	0.050	10/14/2024	ND	2.00	100	2.00	0.501	
Total Xylenes*	<0.150	0.150	10/14/2024	ND	5.99	99.8	6.00	0.0412	
Total BTEX	<0.300	0.300	10/14/2024	ND					
Surrogate: 4-Bromofluorobenzene (PID	104	% 71.5-13	4						
Chloride, SM4500Cl-B	mg,	/kg	Analyze	d By: HM					
Analyte	Result	Reporting Limit	Analyzed	Method Blank	BS	% Recovery	True Value QC	RPD	Qualifier
Chloride	96.0	16.0	10/11/2024	ND	416	104	400	3.77	
TPH 8015M	mg,	/kg	Analyze	d By: MS					
Analyte	Result	Reporting Limit	Analyzed	Method Blank	BS	% Recovery	True Value QC	RPD	Qualifier
GRO C6-C10*	<10.0	10.0	10/11/2024	ND	210	105	200	9.92	
DRO >C10-C28*	<10.0	10.0	10/11/2024	ND	195	97.4	200	11.2	
EXT DRO >C28-C36	<10.0	10.0	10/11/2024	ND					
Surrogate: 1-Chlorooctane	96.5	% 48.2-13	4						
Surrogate: 1-Chlorooctadecane	96.0	% 49.1-14	8						

Cardinal Laboratories

*=Accredited Analyte

Celez D. Keine

Celey D. Keene, Lab Director/Quality Manager



BBC International, Inc. Cliff Brunson P.O. Box 805 Hobbs NM, 88241 Fax To: (575) 397-0397

Received:	10/10/2024	Sampling Date:	10/09/2024
Reported:	10/16/2024	Sampling Type:	Soil
Project Name:	CEDAR CANYON 16-1	Sampling Condition:	Cool & Intact
Project Number:	(6/10/20 & 7/14/20)	Sample Received By:	Tamara Oldaker
Project Location:	OXY -EDDY COUNTY NM		

Sample ID: SIDEWALL 23 (H246180-80)

BTEX 8021B	mg,	/kg	Analyze	d By: JH					
Analyte	Result	Reporting Limit	Analyzed	Method Blank	BS	% Recovery	True Value QC	RPD	Qualifier
Benzene*	<0.050	0.050	10/14/2024	ND	2.08	104	2.00	2.50	
Toluene*	<0.050	0.050	10/14/2024	ND	2.21	110	2.00	2.93	
Ethylbenzene*	<0.050	0.050	10/14/2024	ND	2.23	112	2.00	4.30	
Total Xylenes*	<0.150	0.150	10/14/2024	ND	6.84	114	6.00	3.43	
Total BTEX	<0.300	0.300	10/14/2024	ND					
Surrogate: 4-Bromofluorobenzene (PID	121	% 71.5-13	4						
Chloride, SM4500Cl-B	mg,	/kg	Analyze	d By: HM					
Analyte	Result	Reporting Limit	Analyzed	Method Blank	BS	% Recovery	True Value QC	RPD	Qualifier
Chloride	144	16.0	10/11/2024	ND	416	104	400	3.77	
TPH 8015M	mg,	/kg	Analyze	d By: MS					
Analyte	Result	Reporting Limit	Analyzed	Method Blank	BS	% Recovery	True Value QC	RPD	Qualifier
GRO C6-C10*	<10.0	10.0	10/11/2024	ND	210	105	200	9.92	
DRO >C10-C28*	<10.0	10.0	10/11/2024	ND	195	97.4	200	11.2	
EXT DRO >C28-C36	<10.0	10.0	10/11/2024	ND					
Surrogate: 1-Chlorooctane	95.4	% 48.2-13	4						
Surrogate: 1-Chlorooctadecane	95.5	% 49.1-14	8						

Cardinal Laboratories

*=Accredited Analyte

Celez D. Keine

Celey D. Keene, Lab Director/Quality Manager



BBC International, Inc. Cliff Brunson P.O. Box 805 Hobbs NM, 88241 Fax To: (575) 397-0397

Received:	10/10/2024	Sampling Date:	10/09/2024
Reported:	10/16/2024	Sampling Type:	Soil
Project Name:	CEDAR CANYON 16-1	Sampling Condition:	Cool & Intact
Project Number:	(6/10/20 & 7/14/20)	Sample Received By:	Tamara Oldaker
Project Location:	OXY -EDDY COUNTY NM		

Sample ID: SIDEWALL 24 (H246180-81)

BTEX 8021B	mg/	/kg	Analyze	d By: JH					
Analyte	Result	Reporting Limit	Analyzed	Method Blank	BS	% Recovery	True Value QC	RPD	Qualifier
Benzene*	<0.050	0.050	10/14/2024	ND	2.08	104	2.00	2.50	
Toluene*	<0.050	0.050	10/14/2024	ND	2.21	110	2.00	2.93	
Ethylbenzene*	<0.050	0.050	10/14/2024	ND	2.23	112	2.00	4.30	
Total Xylenes*	<0.150	0.150	10/14/2024	ND	6.84	114	6.00	3.43	
Total BTEX	<0.300	0.300	10/14/2024	ND					
Surrogate: 4-Bromofluorobenzene (PID	122	% 71.5-13	4						
Chloride, SM4500Cl-B	mg/	/kg	Analyze	d By: HM					
Analyte	Result	Reporting Limit	Analyzed	Method Blank	BS	% Recovery	True Value QC	RPD	Qualifier
Chloride	144	16.0	10/11/2024	ND	416	104	400	3.77	
TPH 8015M	mg/	/kg	Analyze	d By: MS					
Analyte	Result	Reporting Limit	Analyzed	Method Blank	BS	% Recovery	True Value QC	RPD	Qualifier
GRO C6-C10*	<10.0	10.0	10/11/2024	ND	200	100	200	3.47	
DRO >C10-C28*	<10.0	10.0	10/11/2024	ND	181	90.5	200	2.59	
EXT DRO >C28-C36	<10.0	10.0	10/11/2024	ND					
Surrogate: 1-Chlorooctane	80.2	% 48.2-13	4						
Surrogate: 1-Chlorooctadecane	66.6	% 49.1-14	8						

Cardinal Laboratories

*=Accredited Analyte

Celez D. Keine

Celey D. Keene, Lab Director/Quality Manager



BBC International, Inc. Cliff Brunson P.O. Box 805 Hobbs NM, 88241 Fax To: (575) 397-0397

Received:	10/10/2024	Sampling Date:	10/09/2024
Reported:	10/16/2024	Sampling Type:	Soil
Project Name:	CEDAR CANYON 16-1	Sampling Condition:	Cool & Intact
Project Number:	(6/10/20 & 7/14/20)	Sample Received By:	Tamara Oldaker
Project Location:	OXY -EDDY COUNTY NM		

Sample ID: SIDEWALL 25 (H246180-82)

BTEX 8021B	mg/	/kg	Analyze	d By: JH					
Analyte	Result	Reporting Limit	Analyzed	Method Blank	BS	% Recovery	True Value QC	RPD	Qualifier
Benzene*	<0.050	0.050	10/14/2024	ND	2.08	104	2.00	2.50	
Toluene*	<0.050	0.050	10/14/2024	ND	2.21	110	2.00	2.93	
Ethylbenzene*	<0.050	0.050	10/14/2024	ND	2.23	112	2.00	4.30	
Total Xylenes*	<0.150	0.150	10/14/2024	ND	6.84	114	6.00	3.43	
Total BTEX	<0.300	0.300	10/14/2024	ND					
Surrogate: 4-Bromofluorobenzene (PID	124	% 71.5-13	4						
Chloride, SM4500Cl-B	mg/	/kg	Analyze	d By: HM					
Analyte	Result	Reporting Limit	Analyzed	Method Blank	BS	% Recovery	True Value QC	RPD	Qualifier
Chloride	144	16.0	10/11/2024	ND	416	104	400	3.77	
TPH 8015M	mg/	/kg	Analyze	d By: MS					
Analyte	Result	Reporting Limit	Analyzed	Method Blank	BS	% Recovery	True Value QC	RPD	Qualifier
GRO C6-C10*	<10.0	10.0	10/11/2024	ND	200	100	200	3.47	
DRO >C10-C28*	<10.0	10.0	10/11/2024	ND	181	90.5	200	2.59	
EXT DRO >C28-C36	<10.0	10.0	10/11/2024	ND					
Surrogate: 1-Chlorooctane	77.9	% 48.2-13	4						
Surrogate: 1-Chlorooctadecane	65.5	% 49.1-14	8						

Cardinal Laboratories

*=Accredited Analyte

Celez D. Keine

Celey D. Keene, Lab Director/Quality Manager



BBC International, Inc. Cliff Brunson P.O. Box 805 Hobbs NM, 88241 Fax To: (575) 397-0397

Received:	10/10/2024	Sampling Date:	10/09/2024
Reported:	10/16/2024	Sampling Type:	Soil
Project Name:	CEDAR CANYON 16-1	Sampling Condition:	Cool & Intact
Project Number:	(6/10/20 & 7/14/20)	Sample Received By:	Tamara Oldaker
Project Location:	OXY -EDDY COUNTY NM		

Sample ID: SIDEWALL 26 (H246180-83)

BTEX 8021B	mg,	/kg	Analyze	d By: JH					
Analyte	Result	Reporting Limit	Analyzed	Method Blank	BS	% Recovery	True Value QC	RPD	Qualifier
Benzene*	<0.050	0.050	10/14/2024	ND	2.08	104	2.00	2.50	
Toluene*	<0.050	0.050	10/14/2024	ND	2.21	110	2.00	2.93	
Ethylbenzene*	<0.050	0.050	10/14/2024	ND	2.23	112	2.00	4.30	
Total Xylenes*	<0.150	0.150	10/14/2024	ND	6.84	114	6.00	3.43	
Total BTEX	<0.300	0.300	10/14/2024	ND					
Surrogate: 4-Bromofluorobenzene (PID	117 9	% 71.5-13	4						
Chloride, SM4500Cl-B	mg,	/kg	Analyze	d By: HM					
Analyte	Result	Reporting Limit	Analyzed	Method Blank	BS	% Recovery	True Value QC	RPD	Qualifier
Chloride	128	16.0	10/11/2024	ND	416	104	400	3.77	
TPH 8015M	mg,	/kg	Analyze	d By: MS					
Analyte	Result	Reporting Limit	Analyzed	Method Blank	BS	% Recovery	True Value QC	RPD	Qualifier
GRO C6-C10*	<10.0	10.0	10/11/2024	ND	200	100	200	3.47	
DRO >C10-C28*	<10.0	10.0	10/11/2024	ND	181	90.5	200	2.59	
EXT DRO >C28-C36	<10.0	10.0	10/11/2024	ND					
Surrogate: 1-Chlorooctane	86.7	% 48.2-13	4						
Surrogate: 1-Chlorooctadecane	72.3	% 49.1-14	8						

Cardinal Laboratories

*=Accredited Analyte

Celez D. Keine

Celey D. Keene, Lab Director/Quality Manager



BBC International, Inc. Cliff Brunson P.O. Box 805 Hobbs NM, 88241 Fax To: (575) 397-0397

Received:	10/10/2024	Sampling Date:	10/09/2024
Reported:	10/16/2024	Sampling Type:	Soil
Project Name:	CEDAR CANYON 16-1	Sampling Condition:	Cool & Intact
Project Number:	(6/10/20 & 7/14/20)	Sample Received By:	Tamara Oldaker
Project Location:	OXY -EDDY COUNTY NM		

Sample ID: SIDEWALL 27 (H246180-84)

BTEX 8021B	mg,	/kg	Analyze	d By: JH					
Analyte	Result	Reporting Limit	Analyzed	Method Blank	BS	% Recovery	True Value QC	RPD	Qualifier
Benzene*	<0.050	0.050	10/14/2024	ND	2.08	104	2.00	2.50	
Toluene*	<0.050	0.050	10/14/2024	ND	2.21	110	2.00	2.93	
Ethylbenzene*	<0.050	0.050	10/14/2024	ND	2.23	112	2.00	4.30	
Total Xylenes*	<0.150	0.150	10/14/2024	ND	6.84	114	6.00	3.43	
Total BTEX	<0.300	0.300	10/14/2024	ND					
Surrogate: 4-Bromofluorobenzene (PID	122	% 71.5-13	4						
Chloride, SM4500Cl-B	mg,	/kg	Analyze	d By: HM					
Analyte	Result	Reporting Limit	Analyzed	Method Blank	BS	% Recovery	True Value QC	RPD	Qualifier
Chloride	128	16.0	10/11/2024	ND	416	104	400	3.77	
TPH 8015M	mg,	/kg	Analyze	d By: MS					
Analyte	Result	Reporting Limit	Analyzed	Method Blank	BS	% Recovery	True Value QC	RPD	Qualifier
GRO C6-C10*	<10.0	10.0	10/11/2024	ND	200	100	200	3.47	
DRO >C10-C28*	<10.0	10.0	10/11/2024	ND	181	90.5	200	2.59	
EXT DRO >C28-C36	<10.0	10.0	10/11/2024	ND					
Surrogate: 1-Chlorooctane	83.4	% 48.2-13	4						
Surrogate: 1-Chlorooctadecane	69.8	% 49.1-14	8						

Cardinal Laboratories

*=Accredited Analyte

Celez D. Keine

Celey D. Keene, Lab Director/Quality Manager



Notes and Definitions

S-05	The surrogate recovery is outside of lab established statistical control limits but still within method limits. Data is not adversely affected.
QM-07	The spike recovery was outside acceptance limits for the MS and/or MSD. The batch was accepted based on acceptable LCS recovery.
ND	Analyte NOT DETECTED at or above the reporting limit
RPD	Relative Percent Difference
**	Samples not received at proper temperature of 6°C or below.
***	Insufficient time to reach temperature.
-	Chloride by SM4500Cl-B does not require samples be received at or below 6°C
	Samples reported on an as received basis (wet) unless otherwise noted on report

Cardinal Laboratories

*=Accredited Analyte

Celez D. Keine

Celey D. Keene, Lab Director/Quality Manager

ARDINAL LABORATORIES (505) 393-2326 FAX (505) 393-2476 101 East Marland, Hobbs, NM 88240

Company Name:

CHAIN-OF-CUSTODY AND ANALYSIS REQUEST

Sampler - UPS - Bus - Other: Relinquished By: Delivered By: (Circle One) Relinquished By † Cardinal cannot accept verbal changes. Please fax written changes to 505-393-2476 EASE NOT Lab I.D. Sampler Name: Project Location: New Mexico Project Name: CEDAR CANYON 16-1 (6/10/20, 7/14/20) Project #: Phone #: 575-397-6388 Address: P.O. Box 805 City: Hobbs Project Manager: Cliff Brunson LAB USE ONLY X 00 BOTTOM SMAPLE 10@1 BOTTOM SAMPLE 9@1' BOTTOM SAMPLE 8@1' BOTTOM SMAPLE 7@2' BOTTOM SAMPLE 6@2" BOTTOM SAMPLE 4@2' BOTTOM SAMPLE 5@2" BOTTOM SAMPLE 3@2' BOTTOM SAMPLE 2@3' BOTTOM SAMPLE 1@3' SIMON RENDON BBC International, Inc. Sample I.D. 2 30.6 0.60 fime: 1400 Time: 0-10.2 Project Owner: Oxy Fax #: State: NM #140 -12.62 575-397-0397 Received By: Received By: G)RAB OR (C)OMP Zip: # CONTAINERS Cool Intact Sample Condition Marta GROUNDWATER 88241 WASTEWATER SOIL MATRIX OIL SLUDGE OTHER CHECKED BY: Fax #: State: Phone #: City: ACID/BASE Address Attn: Company: P.O. #: (Initials) PRESERV ICE / COOL OTHER 10/7/24 10/7/24 10/7/24 10/7/24 10/7/24 10/7/24 10/7/24 10/7/24 10/7/24 BILL TO 10/7/24 DATE Zip: Oxy SAMPLING Phone Result: Fax Result: REMARKS: 11:12AM 11:02AM 10:36AM 9:41AM 10:51AM 10:24AM 9:34AM 9:22AM 10:10AM 9:53AM TIME 5 5 5 0 0 Yes Yes ۲ ۲ ۲ 5 5 5 5 ۲ 5 5 2 No Add'l Phone #: Add'l Fax #: ANALYSIS REQUEST

Released to Imaging: 1/7/2025 2:00:18 PM

ceived by OCD: 12/16/2024 9:51:58	4 <i>M</i>	Page 141 of
Received By: Date: Date: Received By: Pelivered By: Circle One) Time: Received By: Impler - UPS - Bus - Other: Date: Received By: Cool Intact Impler - UPS - Bus - Other: Date: Received By: Cool Intact Impler - UPS - Bus - Other: Date: Received By: Cool Intact Impler - UPS - Bus - Other: Date: Cool Intact Received By: Impler - UPS - Bus - Other: Date: Cool Intact Received By: Image: Image: Image: Received By: Cool Intact Image: Image: Image: Received By: Cool Intact Image: Image: Image: Image: Cool Intact Image: Image: Image: Image: Image: Image: Ima	Sample I.D. BOTTOM SAMPLE 11@1' BOTTOM SAMPLE 12@1' BOTTOM SAMPLE 13@1' BOTTOM SAMPLE 13@1' BOTTOM SAMPLE 15@1' BOTTOM SAMPLE 15@1' BOTTOM SAMPLE 16@1' BOTTOM SAMPLE 17@1' BOTTOM SAMPLE 18@1' BOTTOM SAMPLE 18@1' BOTTOM SAMPLE 18@1' BOTTOM SAMPLE 18@1' BOTTOM SAMPLE 20@1' BOTTOM SAMPLE 18@1' BOTTOM SAMPLE 18' BOTTOM SAMPLE 18' BOTTOM SAMPLE 18' BOTTOM SAMPLE 18' BO	ARDINAL LABORATORIES 101 East Marland, Hobbs, NM 88240 505) 393-2326 FAX (505) 393-2476 Project Manager: Cliff Brunson Address: P.O. Box 805 City: Hobbs Phone #: 575-397-6388 Project Name: CEDAR CANYON 16-1 (6/10/20, 7/14/20) Sampler Name: SIMON RENDON
All white SG days and the time of politic compression of the applicable of the appli	ATRIX PRESERV SAMPLING OIL SLUDGE OTHER: ACID/BASE: ICE / COOL 10/7/24 11:24AM 10/7/24 11:52AM 10/7/24 12:04PM 10/7/24 12:56PM 10/7/24 11:55PM 10/7/24 12:56PM	P.O. #: P.O. #: Company: Oxy Attn: Address: City: State: Zip: Phone #:
Add'l Phone #: Add'l Fax #:		CHAIN-OF-CUSTODY AND ANALYSIS REQUEST

Page 88 of 95

Received by OCD: 12/16/2024 9:51:58 AM

Address: P.O. Box 805	P.O. #:	ANALYSIS REQUEST
Phone #: 575-397-6388 Project #: Project Name: CEDAR CANYON 16-1 (6/10/20, 7/14/20) Project Location: New Mexico Sampler Name: SIMON RENDON	VIM Zip: 88241 Company: Oxy 575-397-0397 Attn: -	
	DGE ER : PRES MBASE: PRES COOL	
All BOTTOM SAMPLE 21@1 ZZ BOTTOM SAMPLE 22@1 AJ BOTTOM SAMPLE 22@1 AJ BOTTOM SAMPLE 22@1 AJ BOTTOM SAMPLE 24@1 AJ BOTTOM SAMPLE 26@1 AJ BOTTOM SAMPLE 26@1 AJ BOTTOM SAMPLE 26@1 AJ BOTTOM SAMPLE 26@1 AJ BOTTOM SAMPLE 28@1 BOTTOM SAMPLE 28@1 BOTTOM SAMPLE 29@1 BOTTOM SAMPLE 20@1 BOTTOM SAMPLE 20@1 AJ BOTTOM SAMPLE 20@1 BOTTOM SAMPLE 20@1 BOTTOM SAMPLE 20@1 BOTTOM SAMPLE 30@1 BOTTOM SAMPLE 30@1 BOTTOM SAMPLE 30@21 BOTTOM SAMPLE 30 BOTTOM SAMPLE 30	GR WA	
Relinquished By: Date: Re	Received By: A Control and any of the above subschame, or communes of the control	Add'l Phone #: Add'l Fax #:

Page 142 of 156

Page 89 of 95

Received by OCD: 12/16/2024 9:51:58 AM

ANALYSIS REQUEST
Company: Oxy Attn: Address: City: State: Zip:
PRESERV SAMPLING
OTHER 10/8/24 10/8/24 10/8/24 10/8/24
-48AM
It by Catchail with a disjust paid by the client for the en or loss of profits increased by Client for the applicable upon any of the allower allowers or otherwise. Phone Result: Ves No Add'I Phone #: Fax Result: Ves No Add'I Phone #:

Page 143 of 156

ARDINAL

Receive

144 of 156

Address: P.O. Box 805	P.O. #: BILL TO ANALYSIS REQUEST
ON 16	18241 Company: Oxy 397 Attn: 397 City:
Sampler Name: SIMON RENDON	8#: 4: 4:
	-
Lab I.D. Sample I.D.	IRAB OR (C)O ONTAINERS OUNDWATER STEWATER L DGE ER : /BASE: COOL :R :
US BOTTOM SAMPLE 41@1	GR GR WA SOIL SLU OTH ACIE CE/ OTH
49 BOTTOM SAMPLE 44@1	10/8/24
47 BOTTOM SAMPLE 46@1	10/8/24 11:45AM
48 BOTTOM SAMPLE 48@1	10/8/24 11:57AM / /
BOTTOM SAMPLE 49@1 SBOTTOM SMAPLE 50@1 malyes Al class including these the concentrative intelling and classes are not malyes. Al class in the concentrative intelling and classes are not set of the concentrative intelling and classes are not are not set of the concentrative intelling and classes are not are not are not set of the concentrative intelling and classes are not	10/8/24 10/8/24
Attinition or secret shall Cardinal be lundle for incomma or yourse white one white one successors and and of or incomma or concentration and many other and the performance of services the Relinquished By:	re that be defined whether backet in contract or locit that be limited to the anount and by Inter Charles of the classifier back of the c
Relinquished By:	Received By:
Sampler - UPS - Bus - Other:	i th

ARDINAL LABORATORIES

101 East Marland, Hobbs, NM 88240

CHAIN-OF-CUSTODY AND ANALYSIS REQUEST

Project Manager: Cliff Brunson Company Name: (505) 393-2326 FAX (505) 393-2476 BBC International, Inc.

BILL TO

Sampler - UPS - Bus - Other: Relinquished By: Delivered By: (Circle One) Relinquished B EASE NOTE Cardinal cannot accept verbal changes. Please fax written changes to 505-393-2476 OU IN 1246 Lab I.D. All claims Sampler Name: Project Location: New Mexico Project Name: CEDAR CANYON 16-1 (6/10/20, 7/14/20) Project #: Phone #: 575-397-6388 City: Hobbs OR LAB USE ONLY Address: P.O. Box 805 2 3 20 8 BOTTOM SAMPLE 57@1 BOTTOM SAMPLE 56@1 BOTTOM SAMPLE 55@1' BOTTOM SAMPLE 54@1' BOTTOM SAMPLE 53@1 BOTTOM SAMPLE 52@1 BOTTOM SAMPLE 51@1 SIMON RENDON Sample I.D. -0.6 Time: Date: Time: LOO Date 0-10-24 Fax #: 575-397-0397 State: NM e #140 Received B Received By: G)RAB OR (C)OMP Zip: # CONTAINERS Pres Pres No No No Sample Condition GROUNDWATER 88241 WASTEWATER SOIL MATRIX OIL SLUDGE OTHER Phone #: CHECKED BY: State: Fax #: City: Address ACID/BASE Attn: Company: P.O. #: (Initials) PRESERV ICE / COOL OTHER 10/8/24 10/8/24 10/8/24 10/8/24 10/8/24 10/8/24 10/8/24 DATE Oxy Zip: SAMPLING Fax Result: REMARKS: Phone Result 2:29PM 2:15PM 2:40PM 2:05PM 1:40PM 1:53PM 1:27PM TIME of the 5 ٩, ۲ 5 5 0 0 Yes Yes 5 5 ٩, 5 ٩, 2 5 ۲. 5 2 < No Add'l Phone #: Add'l Fax #: ANALYSIS REQUEST

Received by OCD: 12/16/2024 9:51:58 AM

101 East Marland Hohen

101 East Marland, Hobbs, NM 88240 (505) 393-2326 FAX (505) 393-2476 BBC International, Inc.

CHAIN-OF-CUSTODY AND ANALYSIS REQUEST

Any service in no event shall call of the negligence and any other cause whether the service whether these diministration of the service in non-event shall be service in an event shall be service in any other cause whether the service in a	obbs State: NM Zip: State: NM Zip: Rex #: 575-397-6388 Fax #: 575-397-0397 Addr Iame: CEDAR CANYON 16-1 (6/10/20, 7/14/20) Project Owner: Oxy Oxy City: City: Over SIMON RENDON Simple 1.D. Simple 1.D. Fax #: Simple 1.D. Fax #: Fax #: SIDEWALL 2 SIDEWALL 2 SIDEWALL 2 GROUNDWATER MATRIX Fax #: SIDEWALL 5 SIDEWALL 5 SIDEWALL 5 SIDEWALL 6 SIDEWALL 6 SIDEWALL 8 SIDEWALL 8 GROUNDWATER OIL SIDEWALL 6 SIDEWALL 8 SIDEWALL 8 SIDEWALL 8 SIDEWALL 8	Project Manager: Cliff Brunson Address: P.O. Box 805 Po #
No Add' Phone #:	THEXT	ANALYSIS BEOLES

Received by OCD: 12/16/2024 9:51:58 AM

-

R

70 5 8

S

Address P.O. Box ooc	P.O. #: ANALYSIS
575-397-6388 Fax #: 575-397-0397	Company: Oxy Attn:
	Address: City: State: Zip:
SIMON RENDON	Phone #:
(G)RAB OR (C)OMP. # CONTAINERS GROUNDWATER WASTEWATER SOIL DIL SLUDGE	CED/BASE: PRESERV
68 SIDEWALL 11 69 SIDEWALL 12	10/9/24 9.27AM V V V
70 SIDEWALL 13 71 SIDEWALL 14	10/9/24 9:52AM , , , , 10/9/24 10:10AM , , , ,
73 SIDEWALL 16	10/9/24 10:39AM
A can't with the set of the set o	
equencia damagae, ancluding without immation, business made in writing and eccen- e of derivers herwunder by Cardinal regarigless of whether such claim is base. Date:	rd by Cardinal within 30 days after completion of the applicable rule, or loss of profits incurred by client: its autosolaures, digon any of the above status reviews or subsolaures,
elinquished By: Date: 400 Barewish Bull BYR (Phone Result: Yes No Add'l Phone #: Fax Result: Yes No Add'l Phone #:

Page 147 of 156

Page 94 of 95

Released to Imaging: 1/7/2025 2:00:18 PM

CHAIN-OF-CUSTODY AND ANALYSIS REQUEST

101 East Marland, Hobbs, NM 88240

Company Name: BBC International, Inc. (505) 393-2326 FAX (505) 393-2476

Address: P.O. Roy 205	P.O. #: ANALYSIS REQUEST
City: Hobbs State: NM	Zip: 88241
Project #: 07 3-397-5388 Fax #:	575-397-0397 Address:
Project O	
Project Location: New Mexico	
Sampler Name: SIMON RENDON	Phone #:
TO IN LAB USE COULY	P. MATRIX PRESERV SAMPLING
Lab I.D. Sample I.D.	WATER ATER
H246180	CONT/ ROUNE ASTEM DIL L UDGE HER : ID/BAS E/COO HER :
77 SIDEWALL 20	Y 10/9/24 11.40AM
78 SIDEWALL 21	10/9/24 11:51AM V V
	• •
-	1:03PM
SIDEWALL 25	
SUDEWALL 26	
PLEASE NOTE: Luthing and Damages Cardinal's liability and classic even	10/9/24 1:49PM
ess Ail claims including those for negligence and any other sectors remedy for in no event shall Cardonal be liable for incleental or consequental damages, includin the or successors anison out of or reliand to a solution of consequental damages, including the or successors anison out of or reliand.	samples 4 claims including those for negligence and any other services remety to any claim arising whether based in contract or tort shall be similed to the amount paid by the claim of the service in the version of the service in the event shall be denoted were shall be denoted were what be set and or tort shall be similed to the amount paid by the claim of the service in the se
Relinquished By: Date: United by: Date: Date: United by: Date: Date: United by: Date: Date:	Relinquished By: Relinquished By: Date: Received By R
Time:	

Re

Sampler - UPS - Bus - Other:

† Cardinal cannot accept verbal changes. Please fax written changes to 505-393-2476

2.0 c é 0

0

Pres Pres Sample Condition

CHECKED BY: (Initials) R

General Information Phone: (505) 629-6116

Online Phone Directory https://www.emnrd.nm.gov/ocd/contact-us

State of New Mexico Energy, Minerals and Natural Resources Oil Conservation Division 1220 S. St Francis Dr. Santa Fe, NM 87505

Page 149 of 156

QUESTIONS

Action 412079

QUESTIONS	
Operator:	OGRID:
OXY USA INC	16696
P.O. Box 4294	Action Number:
Houston, TX 772104294	412079
	Action Type:
	[C-141] Remediation Closure Request C-141 (C-141-v-Closure)

QUESTIONS

nRM2018235623
NRM2018235623 CEDAR CANYON 16-1 @ 30-015-39856
Release Other
Remediation Closure Report Received
[30-015-39856] CEDAR CANYON 16 #001H

Location of Release Source

	Please answer all the	questions in this group.
--	-----------------------	--------------------------

Site Name	CEDAR CANYON 16-1
Date Release Discovered	06/10/2020
Surface Owner	Private

Incident Details

Please answer all the questions in this group.	
Incident Type	Release Other
Did this release result in a fire or is the result of a fire	No
Did this release result in any injuries	No
Has this release reached or does it have a reasonable probability of reaching a watercourse	Νο
Has this release endangered or does it have a reasonable probability of endangering public health	No
Has this release substantially damaged or will it substantially damage property or the environment	Νο
Is this release of a volume that is or may with reasonable probability be detrimental to fresh water	Νο

Nature and Volume of Release

Material(s) released, please answer all that apply below. Any calculations or specific justifications for	r the volumes provided should be attached to the follow-up C-141 submission.
Crude Oil Released (bbls) Details	Cause: Equipment Failure Gasket Crude Oil Released: 7 BBL Recovered: 0 BBL Lost: 7 BBL.
Produced Water Released (bbls) Details	Cause: Equipment Failure Gasket Produced Water Released: 1 BBL Recovered: 0 BBL Lost: 1 BBL.
Is the concentration of chloride in the produced water >10,000 mg/l	Yes
Condensate Released (bbls) Details	Not answered.
Natural Gas Vented (Mcf) Details	Not answered.
Natural Gas Flared (Mcf) Details	Not answered.
Other Released Details	Not answered.
Are there additional details for the questions above (i.e. any answer containing Other, Specify, Unknown, and/or Fire, or any negative lost amounts)	Not answered.

General Information Phone: (505) 629-6116

Online Phone Directory https://www.emnrd.nm.gov/ocd/contact-us

State of New Mexico Energy, Minerals and Natural Resources Oil Conservation Division 1220 S. St Francis Dr. Santa Fe, NM 87505

QUESTIONS, Page 2

Action 412079

QUESTIONS (continued)	
Operator:	OGRID:
OXY USA INC	16696
P.O. Box 4294	Action Number:
Houston, TX 772104294	412079
	Action Type:
	[C-141] Remediation Closure Request C-141 (C-141-v-Closure)

QUESTIONS

Nature and Volume of Release (continued)	
Is this a gas only submission (i.e. only significant Mcf values reported)	No, according to supplied volumes this does not appear to be a "gas only" report.
Was this a major release as defined by Subsection A of 19.15.29.7 NMAC	No
Reasons why this would be considered a submission for a notification of a major release	Unavailable.
With the implementation of the 19.15.27 NMAC (05/25/2021), venting and/or flaring of natural gas (i.e. gas only) are to be submitted on the C-129 form.	

Initial Response		
The responsible party must undertake the following actions immediately unless they could create a safety hazard that would result in injury.		
The source of the release has been stopped	True	
The impacted area has been secured to protect human health and the environment	True	
Released materials have been contained via the use of berms or dikes, absorbent pads, or other containment devices	True	
All free liquids and recoverable materials have been removed and managed appropriately	True	
If all the actions described above have not been undertaken, explain why	Not answered.	
Per Paragraph (4) of Subsection B of 19.15.29.8 NMAC the responsible party may commence remediation immediately after discovery of a release. If remediation has begun, please prepare and attach a narrative of actions to date in the follow-up C-141 submission. If remedial efforts have been successfully completed or if the release occurred within a lined containment area (see Subparagraph (a) of Paragraph (5) of Subsection A of 19.15.29.11 NMAC), please prepare and attach all information needed for closure evaluation in the follow-up C-141 submission.		
I hereby certify that the information given above is true and complete to the best of my knowledge and understand that pursuant to OCD rules and regulations all operators are required to report and/or file certain release notifications and perform corrective actions for releases which may endanger public health or the environment. The acceptance of a C-141 report by the OCD does not relieve the operator of liability should their operations have failed to adequately investigate and remediate contamination that pose a threat to groundwater, surface water, human health or the environment. In addition, OCD acceptance of a C-141 report does not relieve the operator of responsibility for compliance with any other federal, state, or local laws and/or regulations.		
I hereby agree and sign off to the above statement	Name: Wade Dittrich Title: Environmental Coordinator Email: wade_dittrich@oxy.com	

Date: 12/16/2024

General Information Phone: (505) 629-6116

Online Phone Directory https://www.emnrd.nm.gov/ocd/contact-us

State of New Mexico Energy, Minerals and Natural Resources Oil Conservation Division 1220 S. St Francis Dr. Santa Fe, NM 87505

QUESTIONS (continued)

Operator:	OGRID:
OXY USA INC	16696
P.O. Box 4294	Action Number:
Houston, TX 772104294	412079
	Action Type:
	[C-141] Remediation Closure Request C-141 (C-141-v-Closure)

QUESTIONS

Site Characterization

Please answer all the questions in this group (only required when seeking remediation plan approval and beyond). This information must be provided to the appropriate district office no later than 90 days after the release discovery date.

What is the shallowest depth to groundwater beneath the area affected by the release in feet below ground surface (ft bgs)	Between 26 and 50 (ft.)
What method was used to determine the depth to ground water	NM OSE iWaters Database Search
Did this release impact groundwater or surface water	No
What is the minimum distance, between the closest lateral extents of the release ar	nd the following surface areas:
A continuously flowing watercourse or any other significant watercourse	Between 500 and 1000 (ft.)
Any lakebed, sinkhole, or playa lake (measured from the ordinary high-water mark)	Between 1 and 5 (mi.)
An occupied permanent residence, school, hospital, institution, or church	Greater than 5 (mi.)
A spring or a private domestic fresh water well used by less than five households for domestic or stock watering purposes	Between ½ and 1 (mi.)
Any other fresh water well or spring	Between ½ and 1 (mi.)
Incorporated municipal boundaries or a defined municipal fresh water well field	Between ½ and 1 (mi.)
A wetland	Between ½ and 1 (mi.)
A subsurface mine	Between 1 and 5 (mi.)
An (non-karst) unstable area	Between 1 and 5 (mi.)
Categorize the risk of this well / site being in a karst geology	Medium
A 100-year floodplain	Between ½ and 1 (mi.)
Did the release impact areas not on an exploration, development, production, or storage site	No

Remediation Plan

Please answer all the questions that apply or are indicated. This information must be provided to	the appropriate district office no later than 90 days after the release discovery date.
Requesting a remediation plan approval with this submission	Yes
Attach a comprehensive report demonstrating the lateral and vertical extents of soil contamination	n associated with the release have been determined, pursuant to 19.15.29.11 NMAC and 19.15.29.13 NMAC.
Have the lateral and vertical extents of contamination been fully delineated	Yes
Was this release entirely contained within a lined containment area	No
Soil Contamination Sampling: (Provide the highest observable value for each, in mi	lligrams per kilograms.)
Chloride (EPA 300.0 or SM4500 Cl B)	160
TPH (GRO+DRO+MRO) (EPA SW-846 Method 8015M)	10
GRO+DRO (EPA SW-846 Method 8015M)	10
BTEX (EPA SW-846 Method 8021B or 8260B)	0.3
Benzene (EPA SW-846 Method 8021B or 8260B)	0.5
Per Subsection B of 19.15.29.11 NMAC unless the site characterization report includes completed which includes the anticipated timelines for beginning and completing the remediation.	d efforts at remediation, the report must include a proposed remediation plan in accordance with 19.15.29.12 NMAC,
On what estimated date will the remediation commence	08/29/2024
On what date will (or did) the final sampling or liner inspection occur	10/09/2024
On what date will (or was) the remediation complete(d)	10/09/2024
What is the estimated surface area (in square feet) that will be reclaimed	11147
What is the estimated volume (in cubic yards) that will be reclaimed	276
What is the estimated surface area (in square feet) that will be remediated	11147
What is the estimated volume (in cubic yards) that will be remediated	276
These estimated dates and measurements are recognized to be the best guess or calculation at the	e time of submission and may (be) change(d) over time as more remediation efforts are completed.

The OCD recognizes that proposed remediation measures may have to be minimally adjusted in accordance with the physical realities encountered during remediation. If the responsible party has any need to significantly deviate from the remediation plan proposed, then it should consult with the division to determine if another remediation plan submission is required.

Released to Imaging: 1/7/2025 2:00:18 PM

Action 412079

General Information Phone: (505) 629-6116

Online Phone Directory https://www.emnrd.nm.gov/ocd/contact-us

State of New Mexico Energy, Minerals and Natural Resources Oil Conservation Division 1220 S. St Francis Dr. Santa Fe, NM 87505

w Mexico	QUESTIONS, Page 4
Natural Resources	Action 412079

QUESTIONS (continued)	
Operator:	OGRID:
OXY USA INC	16696
P.O. Box 4294	Action Number:
Houston, TX 772104294	412079
	Action Type:
	[C-141] Remediation Closure Request C-141 (C-141-v-Closure)

QUESTIONS

Remediation Plan (continued)

emediation Plan (continued)	
Please answer all the questions that apply or are indicated. This information must be provided to the	
This remediation will (or is expected to) utilize the following processes to remediate	/ reduce contaminants:
(Select all answers below that apply.)	
(Ex Situ) Excavation and off-site disposal (i.e. dig and haul, hydrovac, etc.)	Yes
Which OCD approved facility will be used for off-site disposal	LEA LAND LANDFILL [fEEM0112342028]
OR which OCD approved well (API) will be used for off-site disposal	Not answered.
OR is the off-site disposal site, to be used, out-of-state	Not answered.
OR is the off-site disposal site, to be used, an NMED facility	Not answered.
(Ex Situ) Excavation and on-site remediation (i.e. On-Site Land Farms)	Not answered.
(In Situ) Soil Vapor Extraction	Not answered.
(In Situ) Chemical processing (i.e. Soil Shredding, Potassium Permanganate, etc.)	Not answered.
(In Situ) Biological processing (i.e. Microbes / Fertilizer, etc.)	Not answered.
(In Situ) Physical processing (i.e. Soil Washing, Gypsum, Disking, etc.)	Not answered.
Ground Water Abatement pursuant to 19.15.30 NMAC	Not answered.
OTHER (Non-listed remedial process)	Not answered.
Per Subsection B of 19.15.29.11 NMAC unless the site characterization report includes completed efforts at remediation, the report must include a proposed remediation plan in accordance with 19.15.29.12 NMAC which includes the anticipated timelines for beginning and completing the remediation.	
to report and/or file certain release notifications and perform corrective actions for relea the OCD does not relieve the operator of liability should their operations have failed to a	knowledge and understand that pursuant to OCD rules and regulations all operators are required ases which may endanger public health or the environment. The acceptance of a C-141 report by adequately investigate and remediate contamination that pose a threat to groundwater, surface t does not relieve the operator of responsibility for compliance with any other federal, state, or
I hereby agree and sign off to the above statement	Name: Wade Dittrich Title: Environmental Coordinator

I hereby agree and sign off to the above statement
I title: Environmental Coordinator
Email: wade_dittrich@oxy.com
Date: 12/16/2024
The OCD recognizes that proposed remediation measures may have to be minimally adjusted in accordance with the physical realities encountered during remediation. If the responsible party has any need to

The OCD recognizes that proposed remediation measures may have to be minimally adjusted in accordance with the physical realities encountered during remediation. If the responsible party has any need to significantly deviate from the remediation plan proposed, then it should consult with the division to determine if another remediation plan submission is required.

General Information Phone: (505) 629-6116

Online Phone Directory https://www.emnrd.nm.gov/ocd/contact-us

State of New Mexico Energy, Minerals and Natural Resources Oil Conservation Division 1220 S. St Francis Dr. Santa Fe, NM 87505

QUESTIONS, Page 5

Page 153 of 156

Action 412079

QUESTIONS (continued)	
Operator:	OGRID:
OXY USA INC	16696
P.O. Box 4294	Action Number:
Houston, TX 772104294	412079
	Action Type:
	[C-141] Remediation Closure Request C-141 (C-141-v-Closure)

QUESTIONS

Deferral Requests Only	
Only answer the questions in this group if seeking a deferral upon approval this submission. Each of the following items must be confirmed as part of any request for deferral of remediation.	
Requesting a deferral of the remediation closure due date with the approval of this submission	Νο

General Information Phone: (505) 629-6116

Online Phone Directory https://www.emnrd.nm.gov/ocd/contact-us

State of New Mexico Energy, Minerals and Natural Resources Oil Conservation Division 1220 S. St Francis Dr. Santa Fe, NM 87505

QUESTIONS, Page 6

Action 412079

Page 154 of 156

QUESTIONS (continued)	
Operator:	OGRID:
OXY USA INC	16696
P.O. Box 4294	Action Number:
Houston, TX 772104294	412079
	Action Type:
	[C-141] Remediation Closure Request C-141 (C-141-v-Closure)

QUESTIONS

Sampling Event Information	
Last sampling notification (C-141N) recorded	389429
Sampling date pursuant to Subparagraph (a) of Paragraph (1) of Subsection D of 19.15.29.12 NMAC	10/09/2024
What was the (estimated) number of samples that were to be gathered	84
What was the sampling surface area in square feet	11147

Remediation Closure Request

Requesting a remediation closure approval with this submission	Yes	
Have the lateral and vertical extents of contamination been fully delineated	Yes	
Was this release entirely contained within a lined containment area	No	
All areas reasonably needed for production or subsequent drilling operations have been stabilized, returned to the sites existing grade, and have a soil cover that prevents ponding of water, minimizing dust and erosion	Yes	
What was the total surface area (in square feet) remediated	11147	
What was the total volume (cubic yards) remediated	276	
All areas not reasonably needed for production or subsequent drilling operations have been reclaimed to contain a minimum of four feet of non-waste contain earthen material with concentrations less than 600 mg/kg chlorides, 100 mg/kg TPH, 50 mg/kg BTEX, and 10 mg/kg Benzene	Yes	
What was the total surface area (in square feet) reclaimed	11147	
What was the total volume (in cubic yards) reclaimed	276	
Summarize any additional remediation activities not included by answers (above)	OXY excavatd the spill area as depicted on the following site diagram. The leak area near SP1 - SP3, SP10, SP13, and SP16 (orange shade on diagram) was excavated to a depth of 1 foot. The leak area near SP4 (dark blue shade on diagram) was excavated to a depth of 2 feet. The leak area near SP8 and SP17 (purple shade on diagram) was excavated to a depth of 3 feet. The leak area near SP5 – SP7, SP9, SP11, SP12, SP14, and SP15 (white shade on diagram) require zero remediation. OXY collected sidewall and confirmation samples every 400 square feet.	
The responsible party must attach information demonstrating they have complied with all applicable closure requirements and any conditions or directives of the OCD. This demonstration should be in the form of a comprehensive report (in .pdf format) including a scaled site map, sampling diagrams, relevant field notes, photographs of any excavation prior to backfilling, laboratory data including chain of custody documents of final sampling, and a narrative of the remedial activities. Refer to 19.15.29.12 NMAC.		
to report and/or file certain release notifications and perform corrective actions for relea the OCD does not relieve the operator of liability should their operations have failed to a water, human health or the environment. In addition, OCD acceptance of a C-141 repor local laws and/or regulations. The responsible party acknowledges they must substanti	knowledge and understand that pursuant to OCD rules and regulations all operators are required ises which may endanger public health or the environment. The acceptance of a C-141 report by adequately investigate and remediate contamination that pose a threat to groundwater, surface t does not relieve the operator of responsibility for compliance with any other federal, state, or ially restore, reclaim, and re-vegetate the impacted surface area to the conditions that existed ng notification to the OCD when reclamation and re-vegetation are complete.	

I hereby agree and sign off to the above statement	Name: Wade Dittrich
	Title: Environmental Coordinator
	Email: wade_dittrich@oxy.com
	Date: 12/16/2024

General Information Phone: (505) 629-6116

Online Phone Directory https://www.emnrd.nm.gov/ocd/contact-us

State of New Mexico Energy, Minerals and Natural Resources Oil Conservation Division 1220 S. St Francis Dr. Santa Fe, NM 87505

QUESTIONS, Page 7

Action 412079

Page 155 of 156

QUESTIONS (continued)	
Operator: OXY USA INC	OGRID: 16696
P.O. Box 4294 Houston, TX 772104294	Action Number: 412079
	Action Type: [C-141] Remediation Closure Request C-141 (C-141-v-Closure)
OU LESTIONS	

QUESTIONS

Reclamation Report		
Only answer the questions in this group if all reclamation steps have been completed.		
Requesting a reclamation approval with this submission	No	

General Information Phone: (505) 629-6116

Online Phone Directory https://www.emnrd.nm.gov/ocd/contact-us

State of New Mexico Energy, Minerals and Natural Resources Oil Conservation Division 1220 S. St Francis Dr. Santa Fe, NM 87505

COND	PINOIT
COND	CINO

Operator:	OGRID:
OXY USA INC	16696
P.O. Box 4294	Action Number:
Houston, TX 772104294	412079
	Action Type:
	[C-141] Remediation Closure Request C-141 (C-141-v-Closure)

CONDITIONS

Created By Condition

 Date
 Date

 rhamlet
 We have received your Remediation Closure Report for Incident #NRM2018235623, thank you. This Remediation Closure Report is approved.
 1/7/2025

CONDITIONS

Action 412079

Condition