

# Lario Area 51 SWD Pipeline Incident #NAPP2506450529

Remediation Workplan A-22-18S-34E

# Lease's Affected VC06480002, VC04240003, VC05630003, VB23040002

32.740167,-103.539861 NAD83



2525 NW County Rd Hobbs, NM 88240 (575) 392-9996

# Introduction

This report outlines the proposed remediation activities at the South LARIO AREA 51 SWD Pipeline release. On behalf of LARIO OIL & GAS CO., Diamondback Disposal Services, Inc. has been contracted to conduct remediation for incident NAPP2506450529. The incident falls under the jurisdiction of NMSLO Leases VC06480002, VC04240003, VC05630003, and VB23040002.

The release site is located in Unit Letter A, Section 22, Township 18S, Range 34E, at coordinates 32.740167, -103.539861—approximately 23 miles west of Hobbs, New Mexico. The area is designated for oil and gas development as well as agricultural use.

The release occurred due to a leak in an underground pipeline caused by undetermined factors, resulting in the discharge of an unknown volume of produced fluid. A total of 80 barrels of fluid were recovered during initial response efforts.

This report is submitted to ensure compliance with applicable regulatory requirements and to outline the planned approach for restoring the site to pre-disturbance conditions.

The site can be accessed starting at the intersection of NM-529 and Gemini Ln. From this point:

- Head north on Gemini Ln for 0.6 miles (the road will curve right).
- Continue east for 1.1 miles to a T-intersection.
- Turn left and go north for 0.3 miles to another T-intersection.
- Turn left again and travel west for 0.7 miles to the start of the project.

A site map is included in Appendix B.

# **Site Description**

The site is located approximately 23 miles west of Hobbs, New Mexico, within a region designated for oil and gas operations. According to the USDA Web Soil Survey (see Appendix A), the native soil is classified as part of the Kimbrough-Lea complex. The surface material consists of either loam to a depth of 10 inches or gravelly loam for the top 3 inches, underlain by loam extending to approximately 10 inches in depth, followed by cemented material beyond 10 inches.

Reclamation of the site will include seeding to restore native vegetation. The New Mexico State Land Office (NMSLO) Seed Mix L will be applied following soil grading and site stabilization to ensure compliance with revegetation requirements and promote long-term ecological recovery.

Because planned operations will extend beyond the original right-of-way, an additional archaeological survey was conducted on March 15, 2025, to evaluate potential cultural resource concerns. The results of this survey are included in Appendix E (Communications). The impacted area has been assessed and determined to be free of protected cultural properties, ensuring continued compliance with NMAC 19.2.24 (Cultural Properties Protection) as well as applicable biological compliance requirements.

# **Groundwater and Surface Water Assessment**

A review of site characteristics and groundwater data from the New Mexico Office of the State Engineer (NMOSE) was conducted to evaluate potential impacts and identify any sensitive hydrological receptors. The assessment included:

- Depth to Groundwater Survey Two registered wells were identified within a ½-mile radius of the site, with reported depths to groundwater of 100 and 110 feet below ground surface (bgs). The average depth to groundwater in the area is approximately 105 feet bgs.
- Registered Water Wells Search The nearest well, POD L 04531, is located approximately 0.4 miles
  northeast of the site, with a confirmed groundwater depth of 100 feet bgs (see Appendix B). Both
  wells are active, and groundwater depths were further verified through consultation with the
  agricultural leaseholder, Ricky Pearce.

As an additional verification measure, an old windmill located approximately 0.7 miles north of the site was gauged to a depth of 100 feet. No groundwater was encountered. Supporting photographs are provided in Appendix D.

A riverine wetland was identified approximately 732 feet from the site, and several emergent wetlands were also noted in proximity. However, no watercourses or other sensitive hydrological receptors were identified within a 1-mile radius. The site is located in an area classified as having low karst potential.

The site will be evaluated in accordance with the closure criteria outlined in Table 1 of NMAC 19.15.29.12. Soil from the upper four feet will be assessed using standards for areas where groundwater is less than 50 feet below ground surface, ensuring protection of the root zone and near-surface ecology. Pursuant to NMAC 19.15.29.12(C)(2), soils deeper than four feet will be evaluated using criteria for sites where groundwater exceeds 100 feet below ground surface. These thresholds are designed to protect groundwater quality while supporting long-term vegetation and wildlife sustainability. (See Table Below)

Groundwater Depth	Chloride (mg/kg)	TPH (GRO+DRO+MRO) (mg/kg)	GRO+DRO (mg/kg)	BTEX (mg/kg)	Benzene (mg/kg)
Less than 50 feet	600	100	N/A	50	10
Greater than 100 feet	20,000	2,500	1,000	50	10

# **Biological and Environmental Factors**

- IPaC data, the CHAT layer (rating of 5), and BLM sensitive receptor layers were reviewed, confirming that no critical protected plant or animal habitats exist near the site (see Appendix A).
- A field assessment confirmed no active burrows, nests, or evidence of federally or state-protected species within the project area.
- An archaeological survey was conducted prior to planned disturbance beyond the existing footprint, in accordance with the Cultural Properties Protection Rule (NMAC 19.2.24). The survey confirmed that no cultural resources of concern are present within the work area. All activities will remain in compliance with applicable CPP requirements throughout the duration of the project. Documentation related to this assessment is included in Appendix E (Communications).

All reclamation activities will be conducted in compliance with the Endangered Species Act (ESA),
the Migratory Bird Treaty Act (MBTA), and applicable state wildlife regulations to avoid impacts to
sensitive species and their habitats. If protected species are identified during reclamation activities,
work will be halted, and the appropriate regulatory agencies will be contacted for guidance on
mitigation measures.

# **Remediation Activities**

Upon approval of this work plan:

- All areas requiring remediation will be excavated using a mid-size trackhoe, such as a Cat 320 or equivalent (20–25 ton class), with impacted soils removed in controlled increments. Excavation will proceed until field screening indicates that the remaining in-situ material is likely to meet applicable closure standards. Impacted soils will be loaded into 20-yard trucks and transported to a disposal facility approved by the New Mexico Oil Conservation Division (NMOCD). The excavation process is expected to take approximately 30 days.
- A variance is requested to increase the sampling interval for excavation floor composites from every 200 square feet to every 400 square feet. This request is supported by site-specific conditions, including an average groundwater depth of approximately 105 feet below ground surface (bgs) and the absence of sensitive hydrological or biological receptors of concern. Sidewall sampling will remain at 200-square-foot intervals.
- Field screening will be conducted using the Silver Nitrate Field Titration Method to evaluate in-situ soils exposed during excavation. Areas that meet field screening criteria will proceed to confirmation sampling.
- A 48-hour notice will be submitted to ECO, the New Mexico State Land Office (NMSLO), and the New Mexico Oil Conservation Division (NMOCD) prior to confirmation sampling. Sampling will be conducted on the date specified in the notice.
- Composite confirmation samples will be collected from the excavation floor and sidewalls in
  accordance with the approved variance request and submitted under chain of custody to a third-party
  laboratory for analysis. If laboratory results exceed Regulatory Remediation Action Levels (RRALs),
  additional excavation and resampling will be conducted as needed. Laboratory turnaround is
  anticipated within four business days.

# **Seedbed Preparation and Contouring**

The site will be back-filled using locally sourced caliche to raise excavated areas to approximately one foot below the final surface grade. These areas will then be capped with locally sourced topsoil to support re-vegetation. In locations designated as roadways, the surface will be rebuilt entirely with caliche and graded to establish proper slope and drainage. Grading will be performed using a Cat 140M or equivalent motor grader to ensure consistent shaping and water management. Final contours will be blended with surrounding terrain to promote long-term stability. Soil characteristics are further detailed in Appendix A (Soil Report).

# **Seeding and Site Protection**

During the first week of October, the site will be disced and broadcast-seeded using the approved NMSLO Seed Mix L at double the Pure Live Seed (PLS) drilling rate, totaling 36 PLS pounds per acre.

The seeded areas will be bermed to prevent unauthorized vehicular traffic, and the berms will be seeded to promote stability and reduce erosion.

#### See Table Below

LOAMY (L) SITES SEED M	IIXTURE:	
COMMON NAME VARIETY APPLICATION	RATE (PLS/Acre)	Drill Box
Grasses:		
Black grama VNS, Southern	1	D
Blue grama Lovington	1	D
Sideoats grama Vaughn, El Reno	4	F
Sand dropseed VNS, Southern	2	S
Alkali sacaton VNS, Southern	1	
Little bluestem Cimarron, Pastura	1.5	F
Forbs:		
Firewheel (Gaillardia) VNS, Southern	1	D
Shrubs:		
Fourwing saltbush Marana, Santa Rita	1	D
Common winterfat VNS, Southern	0.5	F
Total PLS/acre	18	

# Schedule of Implementation

The project is expected to take six weeks:

- Week 1: Mobilization and initiation of excavation.
- Week 2: Excavation continues, with verification sampling performed as soon as sufficient area is exposed to justify collection of confirmation samples.
- Weeks 3–5: Ongoing excavation, sampling, confirmation, and resampling as needed until the remediation effort is complete.
- Week 6: Backfilling, seedbed preparation, seeding, and site stabilization.

A final remediation activities report will be completed and submitted by September 2025.

# Post-Reclamation Monitoring

The site will be monitored following reclamation to ensure successful establishment of vegetation, adequate ground coverage, and the absence of noxious or invasive weeds. Measures will also be taken to prevent unauthorized vehicular traffic that could interfere with site recovery. Inspections will be conducted semi-annually, beginning in March 2026, and will continue until reclamation is deemed complete.

As part of the monitoring process, the site will be assessed for signs of erosion. If necessary, erosion control measures such as berms or wattles will be installed to maintain stability. If the site does not show substantial recovery after two years, it will be amended and reseeded as needed to promote vegetative growth and achieve reclamation objectives.

Once vegetation has reached 70% of the pre-disturbance coverage, excluding noxious and invasive species, a final reclamation report will be prepared and submitted to spills@nmslo.gov and the New Mexico Oil Conservation Division (NMOCD) for review.

# Conclusion

This work plan outlines the proposed remediation and reclamation activities for the South LARIO AREA 51 SWD Pipeline release, located in Unit Letter A, Section 22, Township 18S, Range 34E, at coordinates 32.740167, -103.539861. The site falls under the jurisdiction of NMSLO Leases VC06480002, VC04240003, VC05630003, and VB23040002 and has been historically used for oil and gas operations. The goal of this work plan is to restore the site to conditions consistent with its predisturbance state while ensuring compliance with applicable regulatory standards.

On behalf of LARIO OIL & GAS CO., Diamondback Disposal Services, Inc. will carry out all remediation and reclamation activities described herein, including excavation of impacted soils, confirmation sampling, backfilling with locally sourced caliche, topsoil capping, road reconstruction, grading, and final seeding using the NMSLO-approved Seed Mix L. Grading will be performed using Cat 140M-class equipment to establish appropriate drainage and surface stability. All activities will be conducted in accordance with regulatory requirements, including NMAC 19.15.29.12, the Endangered Species Act (ESA), the Migratory Bird Treaty Act (MBTA), and the Cultural Properties Protection Rule (NMAC 19.2.24). An archaeological survey has been completed to ensure cultural compliance, and no cultural resources of concern were identified within the project area.

Following reclamation, the site will undergo semi-annual monitoring beginning in March 2026 to evaluate vegetation establishment, erosion, and overall site stability. If necessary, reseeding or additional amendments will be applied to support long-term reclamation success. Once the site has achieved 70% of pre-disturbance vegetative cover—excluding noxious and invasive species—a final reclamation report will be submitted to spills@nmslo.gov and the New Mexico Oil Conservation Division (NMOCD) for review and closure consideration.

We appreciate your review of this work plan and respectfully request approval to proceed with the activities described. Please contact us with any questions or requests for additional information.

# Appendix A Site Characterization

# Received by OCD: 4/9/2025 3:11:13 PM National Flood Hazard Layer FIRMette



# Legend

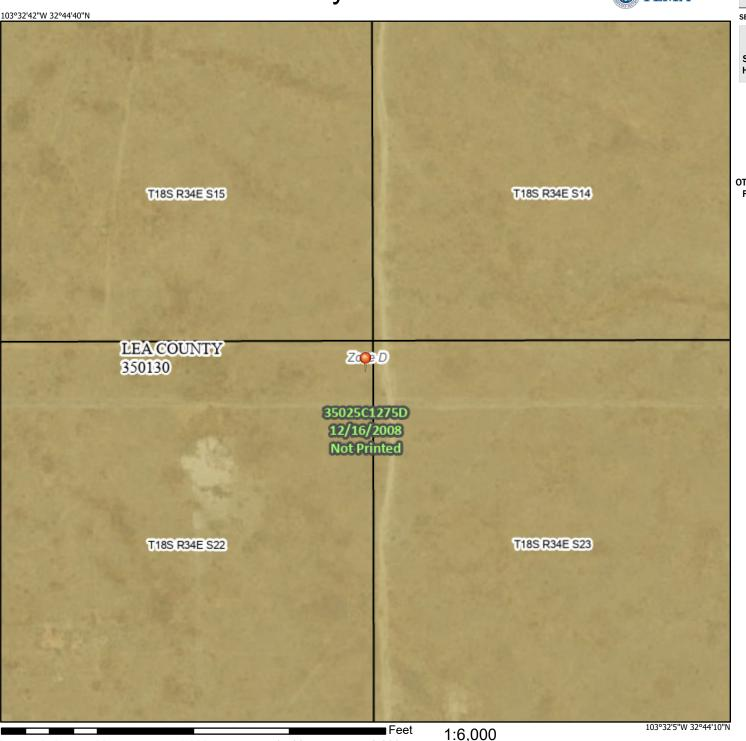
SEE FIS REPORT FOR DETAILED LEGEND AND INDEX MAP FOR FIRM PANEL LAYOUT Without Base Flood Elevation (BFE) With BFE or Depth Zone AE, AO, AH, VE, AR SPECIAL FLOOD HAZARD AREAS Regulatory Floodway 0.2% Annual Chance Flood Hazard, Areas of 1% annual chance flood with average depth less than one foot or with drainage areas of less than one square mile Zone X **Future Conditions 1% Annual** Chance Flood Hazard Zone X Area with Reduced Flood Risk due to Levee. See Notes. Zone X OTHER AREAS OF Area with Flood Risk due to Levee Zone D FLOOD HAZARD NO SCREEN Area of Minimal Flood Hazard Zone X Effective LOMRs OTHER AREAS Area of Undetermined Flood Hazard Zone D - - - Channel, Culvert, or Storm Sewer **GENERAL** STRUCTURES | LILLILL Levee, Dike, or Floodwall 20.2 Cross Sections with 1% Annual Chance 17.5 Water Surface Elevation **Coastal Transect** Base Flood Elevation Line (BFE) Limit of Study Jurisdiction Boundary -- Coastal Transect Baseline OTHER **Profile Baseline FEATURES** Hydrographic Feature Digital Data Available No Digital Data Available MAP PANELS Unmapped The pin displayed on the map is an approximate point selected by the user and does not represent

This map complies with FEMA's standards for the use of digital flood maps if it is not void as described below. The basemap shown complies with FEMA's basemap accuracy standards

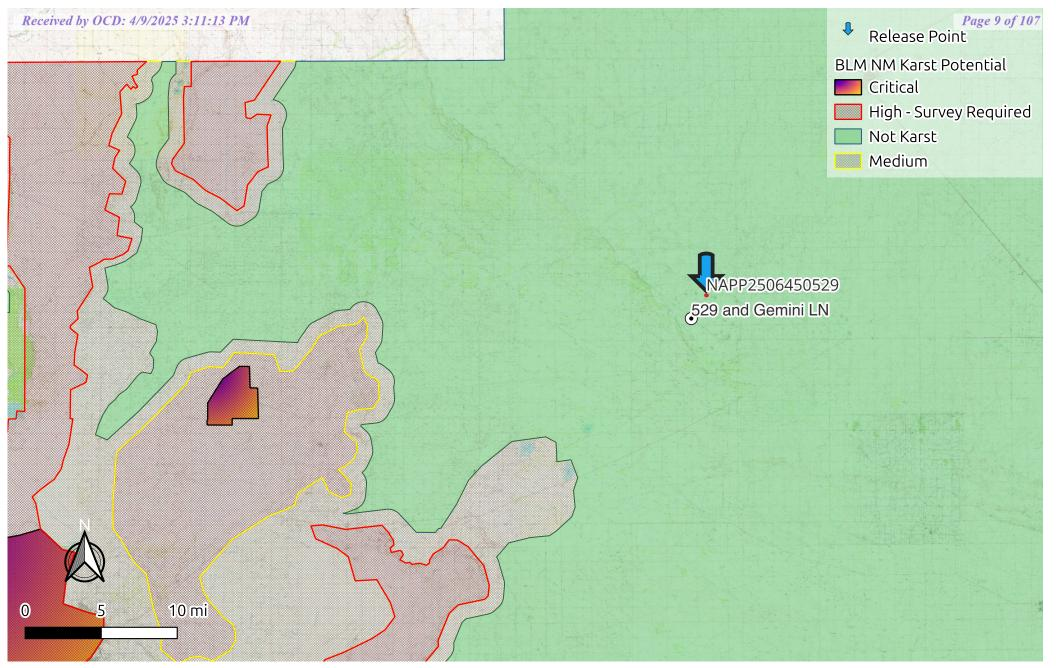
an authoritative property location.

The flood hazard information is derived directly from the authoritative NFHL web services provided by FEMA. This map was exported on 3/6/2025 at 7:12 PM and does not reflect changes or amendments subsequent to this date and time. The NFHL and effective information may change or become superseded by new data over time.

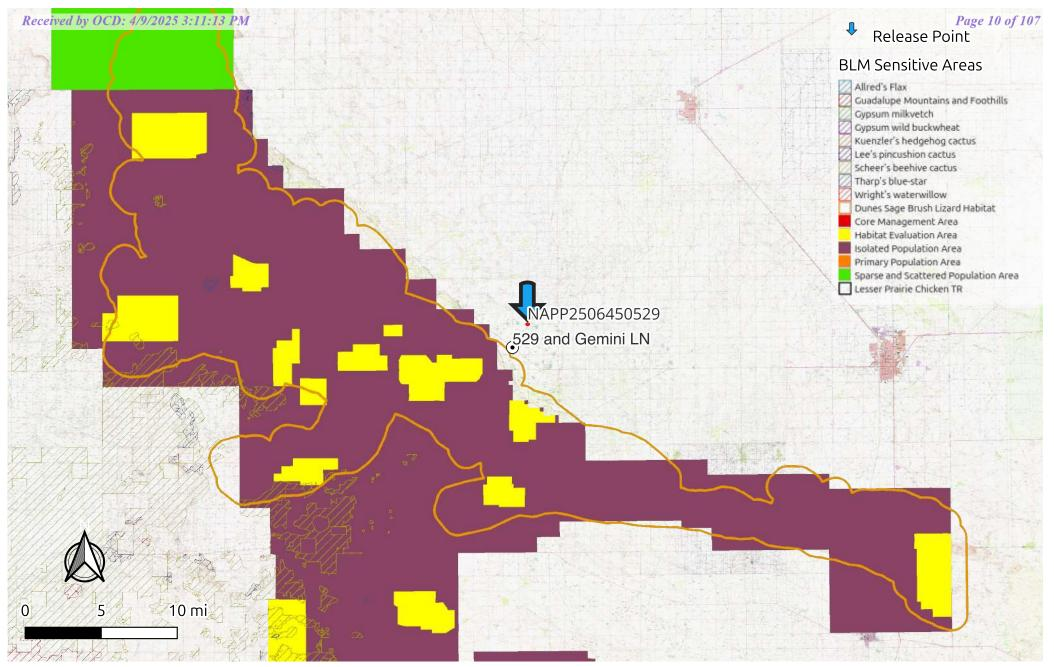
This map image is void if the one or more of the following map elements do not appear: basemap imagery, flood zone labels, legend, scale bar, map creation date, community identifiers, FIRM panel number, and FIRM effective date. Map images for unmapped and unmodernized areas cannot be used for regulatory purposes.



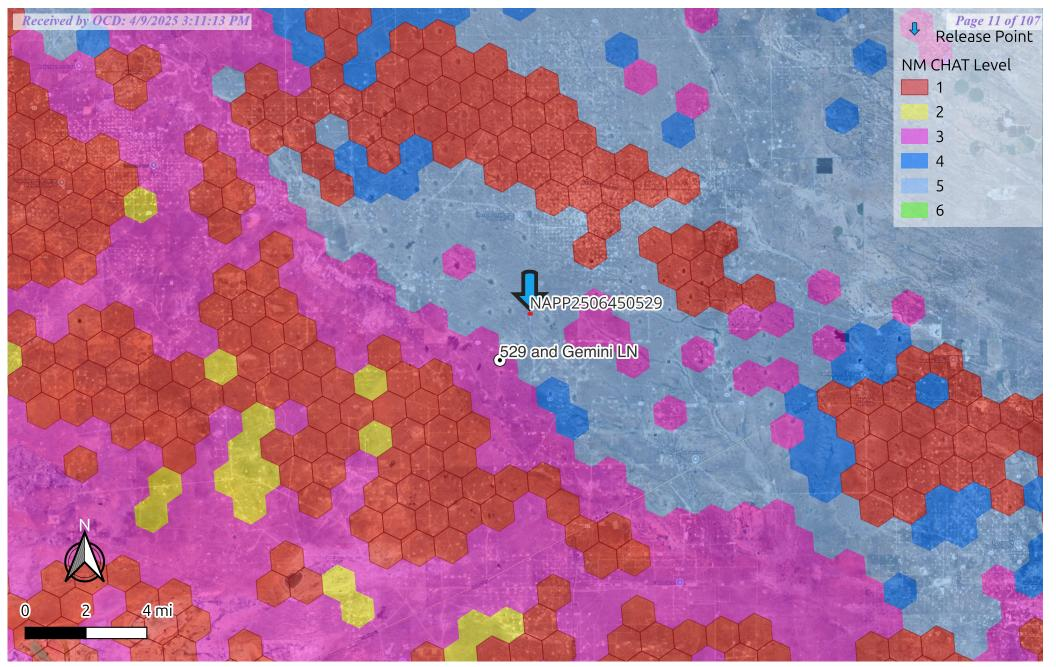
2,000















# United States Department of the Interior



## FISH AND WILDLIFE SERVICE

New Mexico Ecological Services Field Office 2105 Osuna Road Ne Albuquerque, NM 87113-1001 Phone: (505) 346-2525 Fax: (505) 346-2542

In Reply Refer To: 03/06/2025 17:48:38 UTC

Project Code: 2025-0065159

Project Name: Lario Oil, Area 51 SWD Pipeline

Subject: List of threatened and endangered species that may occur in your proposed project

location or may be affected by your proposed project

# To Whom It May Concern:

Thank you for your recent request for information on federally listed species and important wildlife habitats that may occur in your project area. The U.S. Fish and Wildlife Service (Service) has responsibility for certain species of New Mexico wildlife under the Endangered Species Act (ESA) of 1973 as amended (16 USC 1531 et seq.), the Migratory Bird Treaty Act as amended (16 USC 701-715), and the Bald and Golden Eagle Protection Act as amended (16 USC 668-668(c)). We are providing the following guidance to assist you in determining which federally imperiled species may or may not occur within your project area, and to recommend some conservation measures that can be included in your project design.

The enclosed species list identifies threatened, endangered, proposed and candidate species, as well as proposed and final designated critical habitat, that may occur within the boundary of your proposed project and/or may be affected by your proposed project. The species list fulfills the requirements of the U.S. Fish and Wildlife Service (Service) under section 7(c) of the ESA of 1973, as amended (16 U.S.C. 1531 *et seq.*).

New information based on updated surveys, changes in the abundance and distribution of species, changed habitat conditions, or other factors could change this list. Please feel free to contact us if you need more current information or assistance regarding the potential impacts to federally proposed, listed, and candidate species and federally designated and proposed critical habitat. Please note that under 50 CFR 402.12(e) of the regulations implementing section 7 of the ESA, the accuracy of this species list should be verified after 90 days. The Service recommends that verification be completed by visiting the IPaC website at regular intervals during project planning and implementation for updates to species lists and information. An updated list may be requested through the IPaC system by completing the same process used to receive the enclosed list.

The purpose of the ESA is to provide a means whereby threatened and endangered species and

Project code: 2025-0065159

03/06/2025 17:48:38 UTC

the ecosystems upon which they depend may be conserved. Under sections 7(a)(1) and 7(a)(2) of the ESA and its implementing regulations (50 CFR 402 *et seq.*), Federal agencies are required to utilize their authorities to carry out programs for the conservation of threatened and endangered species and to determine whether projects may affect threatened and endangered species and/or designated critical habitat.

A Biological Assessment is required for construction projects (or other undertakings having similar physical impacts) that are major Federal actions significantly affecting the quality of the human environment as defined in the National Environmental Policy Act (NEPA; 42 USC 4332(2) (c)). For projects other than major construction activities, the Service suggests that a biological evaluation similar to a Biological Assessment be prepared to determine whether the project may affect listed or proposed species and/or designated or proposed critical habitat. Recommended contents of a Biological Assessment are described at 50 CFR 402.12.

If a Federal agency determines, based on the Biological Assessment or biological evaluation, that listed species and/or designated critical habitat may be affected by the proposed project, the agency is required to consult with the Service pursuant to 50 CFR 402. In addition, the Service recommends that candidate species, proposed species and proposed critical habitat be addressed within the consultation. More information on the regulations and procedures for section 7 consultation, including the role of permit or license applicants, can be found in the "Endangered Species Consultation Handbook" at <a href="https://www.fws.gov/sites/default/files/documents/endangered-species-consultation-handbook.pdf">https://www.fws.gov/sites/default/files/documents/endangered-species-consultation-handbook.pdf</a>.

# **Candidate Species and Other Sensitive Species**

A list of candidate and other sensitive species in your area is also attached. Candidate species and other sensitive species are species that have no legal protection under the ESA, although we recommend that candidate and other sensitive species be included in your surveys and considered for planning purposes. The Service monitors the status of these species. If significant declines occur, these species could potentially be listed. Therefore, actions that may contribute to their decline should be avoided.

Lists of sensitive species including State-listed endangered and threatened species are compiled by New Mexico State agencies. These lists, along with species information, can be found at the following websites.

Biota Information System of New Mexico (BISON-M): www.bison-m.org

New Mexico State Forestry. The New Mexico Endangered Plant Program: https://www.emnrd.nm.gov/sfd/rare-plants/

New Mexico Rare Plant Technical Council, New Mexico Rare Plants: nmrareplants.unm.edu

Natural Heritage New Mexico, online species database: <a href="nhnm.unm.edu">nhnm.unm.edu</a>

Project code: 2025-0065159

03/06/2025 17:48:38 UTC

# WETLANDS AND FLOODPLAINS

Under Executive Orders 11988 and 11990, Federal agencies are required to minimize the destruction, loss, or degradation of wetlands and floodplains, and preserve and enhance their natural and beneficial values. These habitats should be conserved through avoidance, or mitigated to ensure that there would be no net loss of wetlands function and value.

We encourage you to use the National Wetland Inventory (NWI) maps in conjunction with ground-truthing to identify wetlands occurring in your project area. The Service's NWI program website, <a href="https://www.fws.gov/wetlands/Data/Mapper.html">www.fws.gov/wetlands/Data/Mapper.html</a>, integrates digital map data with other resource information. We also recommend you contact the U.S. Army Corps of Engineers for permitting requirements under section 404 of the Clean Water Act if your proposed action could impact floodplains or wetlands.

# **MIGRATORY BIRDS**

In addition to responsibilities to protect threatened and endangered species under the ESA, there are additional responsibilities under the Migratory Bird Treaty Act (MBTA) and the Bald and Golden Eagle Protection Act (BGEPA) to protect native birds from project-related impacts. Any activity, intentional or unintentional, resulting in take of migratory birds, including eagles, is prohibited unless otherwise permitted by the Service (50 CFR 10.12 and 16 USC 668(a)). For more information regarding these Acts, see <a href="https://www.fws.gov/program/migratory-bird-permit/what-we-do">https://www.fws.gov/program/migratory-bird-permit/what-we-do</a>.

The MBTA has no provision for allowing take of migratory birds that may be unintentionally killed or injured by otherwise lawful activities. It is the responsibility of the project proponent to comply with these Acts by identifying potential impacts to migratory birds and eagles within applicable NEPA documents (when there is a Federal nexus) or a Bird/Eagle Conservation Plan (when there is no Federal nexus). Proponents should implement conservation measures to avoid or minimize the production of project-related stressors or minimize the exposure of birds and their resources to the project-related stressors. For more information on avian stressors and recommended conservation measures, see <a href="https://www.fws.gov/library/collections/threats-birds">https://www.fws.gov/library/collections/threats-birds</a>. We also recommend review of the Birds of Conservation Concern list (<a href="https://www.fws.gov/media/birds-conservation-concern-2021">https://www.fws.gov/media/birds-conservation-concern-2021</a>) to fully evaluate the effects to the birds at your site. This list identifies migratory and non-migratory bird species (beyond those already designated as federally threatened or endangered) that represent top conservation priorities for the Service, and are potentially threatened by disturbance, habitat impacts, or other project development activities.

In addition to MBTA and BGEPA, Executive Order 13186: *Responsibilities of Federal Agencies to Protect Migratory Birds*, obligates all Federal agencies that engage in or authorize activities that might affect migratory birds, to minimize those effects and encourage conservation measures that will improve bird populations. Executive Order 13186 thereby provides additional protection for both migratory birds and migratory bird habitat. Please visit <a href="https://www.fws.gov/partner/council-conservation-migratory-birds">https://www.fws.gov/partner/council-conservation-migratory-birds</a> for information regarding the implementation of Executive Order 13186.

We suggest you contact the New Mexico Department of Game and Fish, and the New Mexico Energy, Minerals, and Natural Resources Department, Forestry Division for information regarding State protected and at-risk species fish, wildlife, and plants.

For further consultation with the Service we recommend submitting inquiries or assessments electronically to our incoming email box at <a href="mailto:nmesfo@fws.gov">nmesfo@fws.gov</a>, where it will be more promptly routed to the appropriate biologist for review.

We appreciate your concern for threatened and endangered species. The Service encourages Federal agencies to include conservation of threatened and endangered species into their project planning to further the purposes of the Act. Please include the Consultation Code in the header of this letter with any request for consultation or correspondence about your project that you submit to our office.

Attachment(s):

Official Species List

# OFFICIAL SPECIES LIST

This list is provided pursuant to Section 7 of the Endangered Species Act, and fulfills the requirement for Federal agencies to "request of the Secretary of the Interior information whether any species which is listed or proposed to be listed may be present in the area of a proposed action".

This species list is provided by:

New Mexico Ecological Services Field Office 2105 Osuna Road Ne Albuquerque, NM 87113-1001 (505) 346-2525

# **PROJECT SUMMARY**

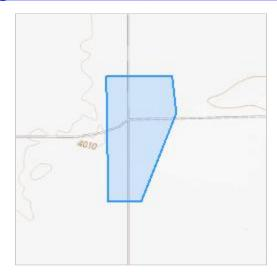
Project Code: 2025-0065159

Project Name: Lario Oil, Area 51 SWD Pipeline

Project Type: NPL Site Remediation Project Description: Soil Remediation

Project Location:

The approximate location of the project can be viewed in Google Maps: <a href="https://www.google.com/maps/@32.73985709999995">https://www.google.com/maps/@32.739857099999995</a>,-103.53932104544893,14z



Counties: Lea County, New Mexico

# **ENDANGERED SPECIES ACT SPECIES**

There is a total of 3 threatened, endangered, or candidate species on this species list.

Species on this list should be considered in an effects analysis for your project and could include species that exist in another geographic area. For example, certain fish may appear on the species list because a project could affect downstream species.

IPaC does not display listed species or critical habitats under the sole jurisdiction of NOAA Fisheries<sup>1</sup>, as USFWS does not have the authority to speak on behalf of NOAA and the Department of Commerce.

See the "Critical habitats" section below for those critical habitats that lie wholly or partially within your project area under this office's jurisdiction. Please contact the designated FWS office if you have questions.

1. <u>NOAA Fisheries</u>, also known as the National Marine Fisheries Service (NMFS), is an office of the National Oceanic and Atmospheric Administration within the Department of Commerce.

**BIRDS** 

NAME STATUS

Lesser Prairie-chicken Tympanuchus pallidicinctus

Endangered

Population: Southern DPS

No critical habitat has been designated for this species. Species profile: <a href="https://ecos.fws.gov/ecp/species/1924">https://ecos.fws.gov/ecp/species/1924</a>

Northern Aplomado Falcon Falco femoralis septentrionalis

Population: U.S.A (AZ, NM)
No critical habitat has been designated for this species.
Species profile: <a href="https://ecos.fws.gov/ecp/species/1923">https://ecos.fws.gov/ecp/species/1923</a>

Population, Non-Essential

Experimental

**INSECTS** 

NAME STATUS

Monarch Butterfly *Danaus plexippus* 

Proposed

There is **proposed** critical habitat for this species. Your location does not overlap the critical

Threatened

habitat.

Species profile: <a href="https://ecos.fws.gov/ecp/species/9743">https://ecos.fws.gov/ecp/species/9743</a>

# **CRITICAL HABITATS**

THERE ARE NO CRITICAL HABITATS WITHIN YOUR PROJECT AREA UNDER THIS OFFICE'S JURISDICTION.

YOU ARE STILL REQUIRED TO DETERMINE IF YOUR PROJECT(S) MAY HAVE EFFECTS ON ALL ABOVE LISTED SPECIES.

# **IPAC USER CONTACT INFORMATION**

Agency: Private Entity Name: Jason Owsley

Address: 2525 NW County Road

City: Hobbs State: NM Zip: 88240

Email jasono@diamondbacknm.com

Phone: 5756025998



**NRCS** 

Natural Resources Conservation Service A product of the National Cooperative Soil Survey, a joint effort of the United States Department of Agriculture and other Federal agencies, State agencies including the Agricultural Experiment Stations, and local participants

# Custom Soil Resource Report for Lea County, New Mexico

**Area 51 SWD Pipeline** 





#### MAP LEGEND

å

Ŷ

Δ

**Water Features** 

Transportation

---

00

Background

Spoil Area

Stony Spot

Wet Spot

Other

Rails

**US Routes** 

Major Roads

Local Roads

Very Stony Spot

Special Line Features

Streams and Canals

Interstate Highways

Aerial Photography

#### Area of Interest (AOI)

Area of Interest (AOI)

#### Soils

Soil Map Unit Polygons

Soil Map Unit Lines

Soil Map Unit Points

#### Special Point Features

ဖ

Blowout

Borrow Pit

Clay Spot

**Closed Depression** 

Gravel Pit

Gravelly Spot

Landfill

Lava Flow Marsh or swamp

Mine or Quarry

Miscellaneous Water

Perennial Water Rock Outcrop

Saline Spot

Sandy Spot

Severely Eroded Spot

Sinkhole

Slide or Slip

Sodic Spot

# MAP INFORMATION

The soil surveys that comprise your AOI were mapped at 1:20.000.

Warning: Soil Map may not be valid at this scale.

Enlargement of maps beyond the scale of mapping can cause misunderstanding of the detail of mapping and accuracy of soil line placement. The maps do not show the small areas of contrasting soils that could have been shown at a more detailed scale.

Please rely on the bar scale on each map sheet for map measurements.

Source of Map: Natural Resources Conservation Service Web Soil Survey URL:

Coordinate System: Web Mercator (EPSG:3857)

Maps from the Web Soil Survey are based on the Web Mercator projection, which preserves direction and shape but distorts distance and area. A projection that preserves area, such as the Albers equal-area conic projection, should be used if more accurate calculations of distance or area are required.

This product is generated from the USDA-NRCS certified data as of the version date(s) listed below.

Soil Survey Area: Lea County, New Mexico Survey Area Data: Version 21, Sep 3, 2024

Soil map units are labeled (as space allows) for map scales 1:50.000 or larger.

Date(s) aerial images were photographed: Feb 7, 2020—May 12. 2020

The orthophoto or other base map on which the soil lines were compiled and digitized probably differs from the background imagery displayed on these maps. As a result, some minor shifting of map unit boundaries may be evident.

# Map Unit Legend

Map Unit Symbol	Map Unit Name	Acres in AOI	Percent of AOI
KU	Kimbrough-Lea complex, dry, 0 to 3 percent slopes	13.3	100.0%
Totals for Area of Interest		13.3	100.0%

# **Map Unit Descriptions**

The map units delineated on the detailed soil maps in a soil survey represent the soils or miscellaneous areas in the survey area. The map unit descriptions, along with the maps, can be used to determine the composition and properties of a unit.

A map unit delineation on a soil map represents an area dominated by one or more major kinds of soil or miscellaneous areas. A map unit is identified and named according to the taxonomic classification of the dominant soils. Within a taxonomic class there are precisely defined limits for the properties of the soils. On the landscape, however, the soils are natural phenomena, and they have the characteristic variability of all natural phenomena. Thus, the range of some observed properties may extend beyond the limits defined for a taxonomic class. Areas of soils of a single taxonomic class rarely, if ever, can be mapped without including areas of other taxonomic classes. Consequently, every map unit is made up of the soils or miscellaneous areas for which it is named and some minor components that belong to taxonomic classes other than those of the major soils.

Most minor soils have properties similar to those of the dominant soil or soils in the map unit, and thus they do not affect use and management. These are called noncontrasting, or similar, components. They may or may not be mentioned in a particular map unit description. Other minor components, however, have properties and behavioral characteristics divergent enough to affect use or to require different management. These are called contrasting, or dissimilar, components. They generally are in small areas and could not be mapped separately because of the scale used. Some small areas of strongly contrasting soils or miscellaneous areas are identified by a special symbol on the maps. If included in the database for a given area, the contrasting minor components are identified in the map unit descriptions along with some characteristics of each. A few areas of minor components may not have been observed, and consequently they are not mentioned in the descriptions, especially where the pattern was so complex that it was impractical to make enough observations to identify all the soils and miscellaneous areas on the landscape.

The presence of minor components in a map unit in no way diminishes the usefulness or accuracy of the data. The objective of mapping is not to delineate pure taxonomic classes but rather to separate the landscape into landforms or landform segments that have similar use and management requirements. The delineation of such segments on the map provides sufficient information for the development of resource plans. If intensive use of small areas is planned, however, onsite investigation is needed to define and locate the soils and miscellaneous areas.

An identifying symbol precedes the map unit name in the map unit descriptions. Each description includes general facts about the unit and gives important soil properties and qualities.

Soils that have profiles that are almost alike make up a *soil series*. Except for differences in texture of the surface layer, all the soils of a series have major horizons that are similar in composition, thickness, and arrangement.

Soils of one series can differ in texture of the surface layer, slope, stoniness, salinity, degree of erosion, and other characteristics that affect their use. On the basis of such differences, a soil series is divided into *soil phases*. Most of the areas shown on the detailed soil maps are phases of soil series. The name of a soil phase commonly indicates a feature that affects use or management. For example, Alpha silt loam, 0 to 2 percent slopes, is a phase of the Alpha series.

Some map units are made up of two or more major soils or miscellaneous areas. These map units are complexes, associations, or undifferentiated groups.

A *complex* consists of two or more soils or miscellaneous areas in such an intricate pattern or in such small areas that they cannot be shown separately on the maps. The pattern and proportion of the soils or miscellaneous areas are somewhat similar in all areas. Alpha-Beta complex, 0 to 6 percent slopes, is an example.

An *association* is made up of two or more geographically associated soils or miscellaneous areas that are shown as one unit on the maps. Because of present or anticipated uses of the map units in the survey area, it was not considered practical or necessary to map the soils or miscellaneous areas separately. The pattern and relative proportion of the soils or miscellaneous areas are somewhat similar. Alpha-Beta association, 0 to 2 percent slopes, is an example.

An *undifferentiated group* is made up of two or more soils or miscellaneous areas that could be mapped individually but are mapped as one unit because similar interpretations can be made for use and management. The pattern and proportion of the soils or miscellaneous areas in a mapped area are not uniform. An area can be made up of only one of the major soils or miscellaneous areas, or it can be made up of all of them. Alpha and Beta soils, 0 to 2 percent slopes, is an example.

Some surveys include *miscellaneous areas*. Such areas have little or no soil material and support little or no vegetation. Rock outcrop is an example.

# Lea County, New Mexico

# KU—Kimbrough-Lea complex, dry, 0 to 3 percent slopes

# **Map Unit Setting**

National map unit symbol: 2tw46 Elevation: 2,500 to 4,800 feet

Mean annual precipitation: 14 to 16 inches Mean annual air temperature: 57 to 63 degrees F

Frost-free period: 180 to 220 days

Farmland classification: Not prime farmland

# **Map Unit Composition**

Kimbrough and similar soils: 45 percent Lea and similar soils: 25 percent Minor components: 30 percent

Estimates are based on observations, descriptions, and transects of the mapunit.

# **Description of Kimbrough**

# Setting

Landform: Playa rims, plains
Down-slope shape: Convex, linear
Across-slope shape: Concave, linear

Parent material: Loamy eolian deposits derived from sedimentary rock

# **Typical profile**

A - 0 to 3 inches: gravelly loam Bw - 3 to 10 inches: loam

Bkkm1 - 10 to 16 inches: cemented material Bkkm2 - 16 to 80 inches: cemented material

# Properties and qualities

Slope: 0 to 3 percent

Depth to restrictive feature: 4 to 18 inches to petrocalcic

Drainage class: Well drained Runoff class: Very high

Capacity of the most limiting layer to transmit water (Ksat): Very low to moderately

low (0.00 to 0.01 in/hr)

Depth to water table: More than 80 inches

Frequency of flooding: None Frequency of ponding: None

Calcium carbonate, maximum content: 95 percent

Maximum salinity: Nonsaline to very slightly saline (0.0 to 2.0 mmhos/cm)

Sodium adsorption ratio, maximum: 1.0

Available water supply, 0 to 60 inches: Very low (about 1.4 inches)

# Interpretive groups

Land capability classification (irrigated): None specified

Land capability classification (nonirrigated): 7s

Hydrologic Soil Group: D

Ecological site: R077DY049TX - Very Shallow 12-17" PZ

Hydric soil rating: No

# **Description of Lea**

# Setting

Landform: Plains

Down-slope shape: Convex Across-slope shape: Linear

Parent material: Calcareous, loamy eolian deposits from the blackwater draw formation of pleistocene age over indurated caliche of pliocene age

# **Typical profile**

A - 0 to 10 inches: loam Bk - 10 to 18 inches: loam

Bkk - 18 to 26 inches: gravelly fine sandy loam Bkkm - 26 to 80 inches: cemented material

# **Properties and qualities**

Slope: 0 to 3 percent

Depth to restrictive feature: 22 to 30 inches to petrocalcic

Drainage class: Well drained

Runoff class: High

Capacity of the most limiting layer to transmit water (Ksat): Very low to moderately

low (0.00 to 0.06 in/hr)

Depth to water table: More than 80 inches

Frequency of flooding: None Frequency of ponding: None

Calcium carbonate, maximum content: 90 percent

Maximum salinity: Nonsaline to very slightly saline (0.0 to 2.0 mmhos/cm)

Sodium adsorption ratio, maximum: 3.0

Available water supply, 0 to 60 inches: Very low (about 2.9 inches)

# Interpretive groups

Land capability classification (irrigated): None specified

Land capability classification (nonirrigated): 7s

Hydrologic Soil Group: D

Ecological site: R077DY047TX - Sandy Loam 12-17" PZ

Hydric soil rating: No

# **Minor Components**

#### **Douro**

Percent of map unit: 12 percent

Landform: Plains

Down-slope shape: Linear Across-slope shape: Linear

Ecological site: R077DY047TX - Sandy Loam 12-17" PZ Other vegetative classification: Unnamed (G077DH000TX)

Hydric soil rating: No

#### Kenhill

Percent of map unit: 12 percent

Landform: Plains

Down-slope shape: Linear Across-slope shape: Linear

Ecological site: R077DY038TX - Clay Loam 12-17" PZ

Hydric soil rating: No

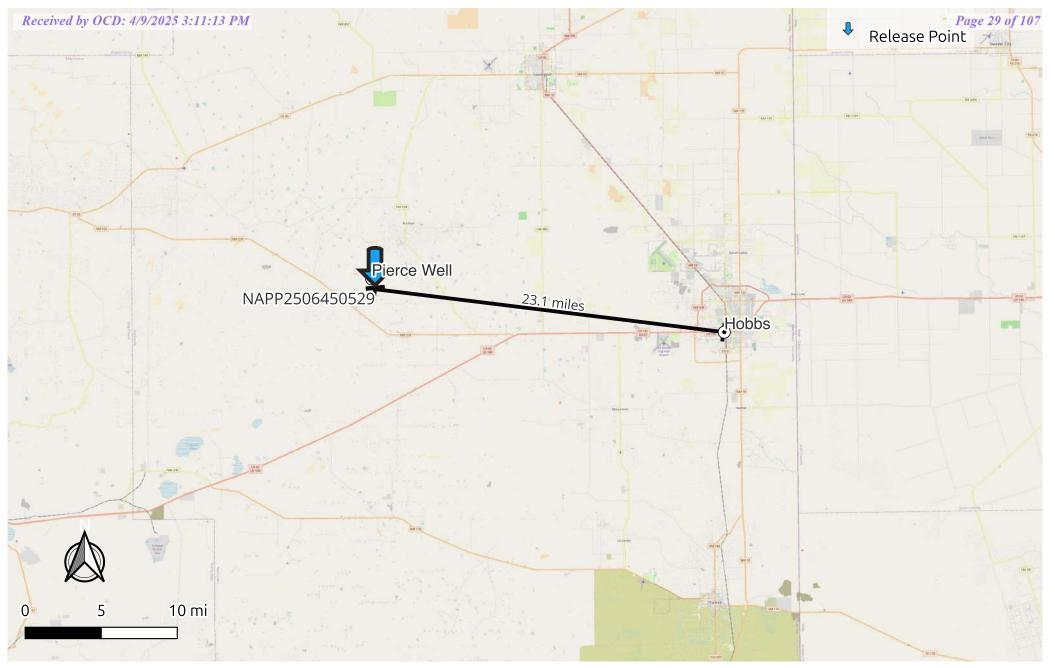
# Spraberry

Percent of map unit: 6 percent Landform: Playa rims, plains Down-slope shape: Convex, linear Across-slope shape: Linear

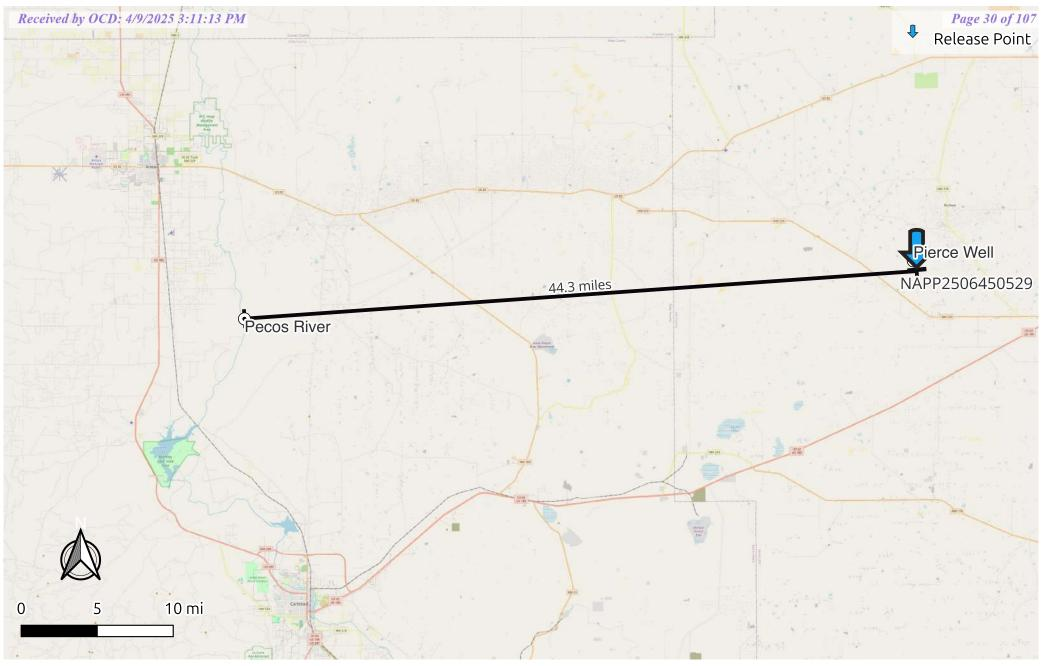
Ecological site: R077DY049TX - Very Shallow 12-17" PZ Other vegetative classification: Unnamed (G077DH000TX)

Hydric soil rating: No

# Appendix B Depth to Groundwater Topographical Information



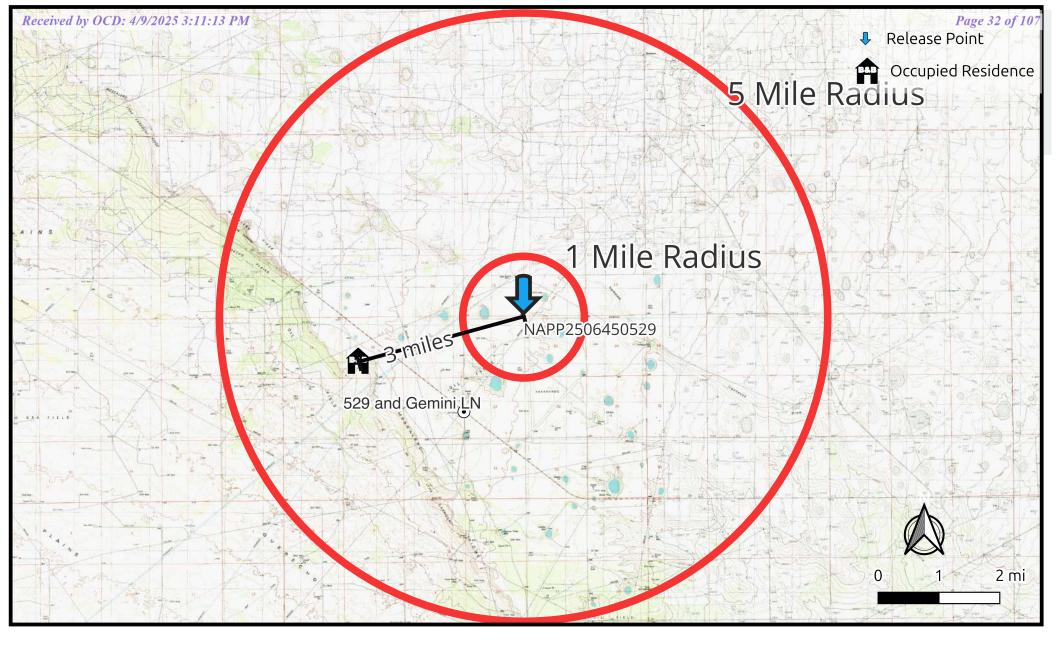




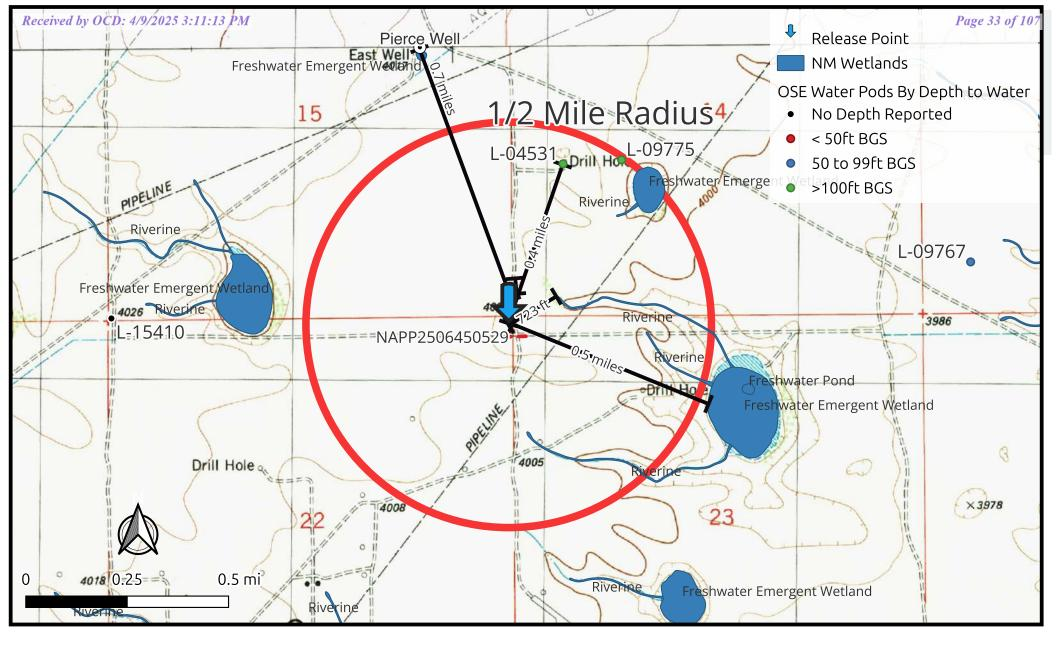
















# New Mexico Office of the State Engineer

# Water Column/Average Depth to Water

CLW##### in the  $\ensuremath{\mathsf{POD}}$ suffix indicates the POD has

(R=POD has replaced & no longer replaced, serves a water right C=the file is

O=orphaned,

(quarters are smallest to

file.) closed)				largest)									(meters) (In feet)			
POD Number	Code	Sub basin	County	Q64	Q16	Q4	Sec	Tws	Range	X	Y	Мар	Distance		Depth Water	
<u>L 04531</u>		L	LE		NW	SW	14	18S	34E	637016.0	3624067.0 *	•	655	125	100	25
1 00775		Т	IF	NIM	NE	CM	1/	185	31E	637248 6	3624084-4		777	183	110	73

Average Depth to Water: 105 feet

Minimum Depth: 100 feet

Maximum Depth: 110 feet

**Record Count:** 2

# **UTM Filters (in meters):**

**Easting:** 636804.769 **Northing:** 3623445.956

**Radius:** 1609

\* UTM location was derived from PLSS - see Help

The data is furnished by the NMOSE/ISC and is accepted by the recipient with the expressed understanding that the OSE/ISC make no warranties, expressed or implied, concerning the accuracy, completeness, reliability, usability, or suitability for any particular purpose of the data.

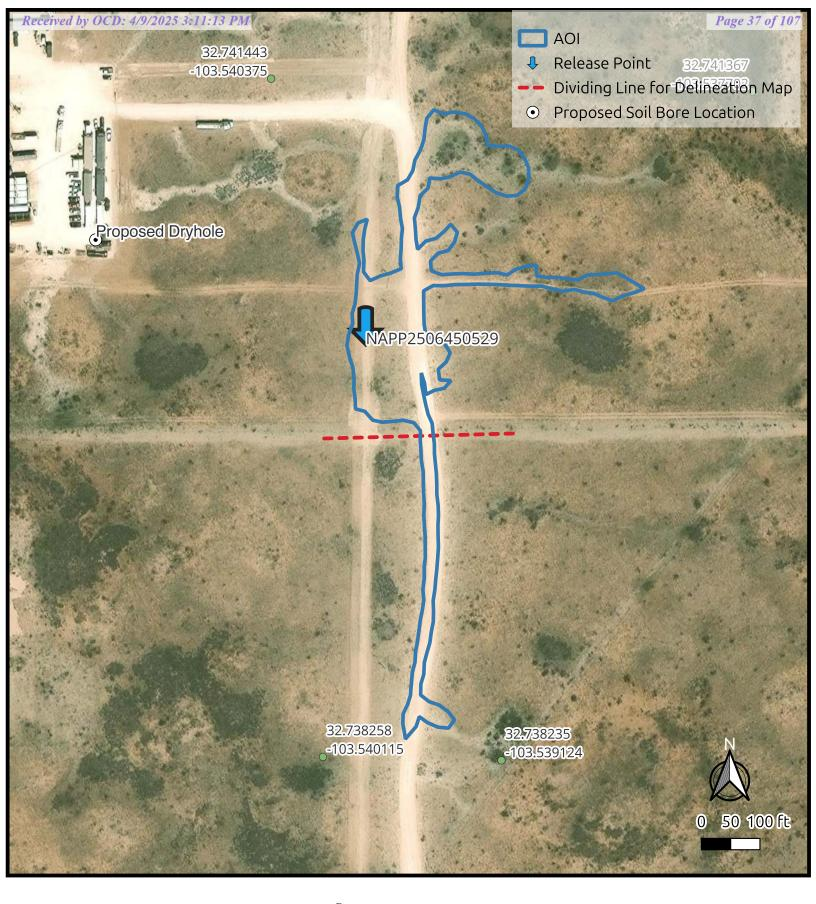
# Appendix C Site Delineation Mapping and Summary Report

## AREA 51 SWD SOUTH -- #NAPP2506450529 Vertical Summary

	Vertical Cultimary												
SAMPLE ID	LAB ID NUMBER	SAMPLE DEPTH	SAMPLE DATE	BENZENE	TOLUENE (mg/kg)	ETHYL- BENZENE ( mg/kg)	TOTAL XYLENES (mg/kg)	TOTAL BTEX (mg/kg)	GRO C6-C10 (mg/kg)	DRO C10-C28 (mg/kg)	EXT DRO C28-C36 (mg/kg)	TOTAL TPH C6-C36 (mg/kg)	CHLORIDE
SP1	H251487-17	Surface	3/12/25	0.133	0.351	0.233	0.437	1.15	<10.0	63.2	21.7	84.9	61600
SP1	H251563-01	2'	3/17/25	<0.050	<0.050	<0.050	<0.150	<0.300	<10.0	<10.0	<10.0	<10.0	2440
SP1	H251563-02	2'6"	3/17/25	<0.050	<0.050	<0.050	<0.150	<0.300	<10.0	<10.0	<10.0	<10.0	144
SP2	H251487-18	Surface	3/12/25	0.0705	0.107	<0.050	<0.150	<0.300	<10.0	<10.0	<10.0	<10.0	28000
SP2	H251563-03	2'	3/17/25	< 0.050	<0.050	<0.050	<0.150	<0.300	<10.0	<10.0	<10.0	<10.0	912
SP2	H251563-04	3'	3/17/25	<0.050	<0.050	<0.050	<0.150	<0.300	<10.0	<10.0	<10.0	<10.0	288
SP3	H251518-01	Surface	3/13/25	<0.050	<0.050	<0.050	<0.150	<0.300	<10.0	<10.0	<10.0	<10.0	10400
SP3	H251518-08	3'	3/13/25	<0.050	<0.050	<0.050	<0.150	<0.300	<10.0	<10.0	<10.0	<10.0	6480
SP4	H251487-19	Surface	3/12/25	< 0.050	<0.050	<0.050	<0.150	<0.300	<10.0	<10.0	<10.0	<10.0	128
SP4	H251487-20	1'	3/12/25	<0.050	<0.050	<0.050	<0.150	<0.300	<10.0	<10.0	<10.0	<10.0	64
SP5					This	Sampled Poin	Was Planned	But never Collection	cted				
SP6	H251518-02	Surface	3/13/25	<0.050	<0.050	<0.050	<0.150	<0.300	<10.0	<10.0	<10.0	<10.0	18200
SP6	H251518-09	1'	3/13/25	<0.050	<0.050	<0.050	<0.150	<0.300	<10.0	<10.0	<10.0	<10.0	8600
SP6	H251563-06	2'	3/17/25	<0.050	<0.050	<0.050	<0.150	<0.300	<10.0	20.2	<10.0	20.2	288
SP7	H251518-03	Surface		< 0.050	<0.050	<0.050	<0.150	<0.300	<10.0	<10.0	<10.0	<10.0	9800
SP7	H251518-10	2'	3/13/25	<0.050	<0.050	<0.050	<0.150	<0.300	<10.0	<10.0	<10.0	<10.0	7800
SP7	H251563-05	2'6"	3/17/25	< 0.050	<0.050	<0.050	<0.150	<0.300	<10.0	108	28	136	160
SP8	H251518-04	Surface	3/13/25	<0.050	<0.050	<0.050	<0.150	<0.300	<10.0	<10.0	<10.0	<10.0	16
SP8	H251518-06	1'	3/13/25	<0.050	<0.050	<0.050	<0.150	<0.300	<10.0	<10.0	<10.0	<10.0	32
SP9	H251518-05	Surface	3/13/25	<0.050	<0.050	<0.050	<0.150	<0.300	<10.0	<10.0	<10.0	<10.0	16
SP9	H251518-07	1'	3/13/25	< 0.050	<0.050	<0.050	<0.150	<0.300	<10.0	<10.0	<10.0	<10.0	16

# AREA 51 SWD SOUTH -- #NAPP2506450529 Horizontal Summary

SAMPLE ID	LAB ID NUMBER	SAMPLE DEPTH	SAMPLE DATE	BENZENE	TOLUENE (mg/kg)	ETHYL- BENZENE ( mg/kg)	TOTAL XYLENES (mg/kg)	TOTAL BTEX (mg/kg)	GRO C6-C10 (mg/kg)	DRO C10-C28 (mg/kg)	EXT DRO C28-C36 (mg/kg)	TOTAL TPH C6-C36 (mg/kg)	CHLORIDE
H1	H251487-01	Surface	03/12/25	<0.050	<0.050	<0.050	<0.150	<0.300	<10.0	<10.0	<10.0	<10.0	32
H2	H251487-02	Surface	03/12/25	<0.050	<0.050	<0.050	<0.150	<0.300	<10.0	<10.0	<10.0	<10.0	64
H3	H251487-03	Surface	03/12/25	<0.050	<0.050	<0.050	<0.150	<0.300	<10.0	<10.0	<10.0	<10.0	32
H4	H251487-04	Surface	03/12/25	<0.050	<0.050	<0.050	<0.150	<0.300	<10.0	<10.0	<10.0	<10.0	<16.0
H5	H251487-05	Surface	03/12/25	<0.050	<0.050	<0.050	<0.150	<0.300	<10.0	<10.0	<10.0	<10.0	16
H6	H251487-06	Surface	03/12/25	<0.050	<0.050	<0.050	<0.150	<0.300	<10.0	<10.0	<10.0	<10.0	32
H7	H251487-07	Surface	03/12/25	<0.050	<0.050	<0.050	<0.150	<0.300	<10.0	<10.0	<10.0	<10.0	96
H8	H251487-08	Surface	03/12/25	<0.050	<0.050	<0.050	<0.150	<0.300	<10.0	<10.0	<10.0	<10.0	16
H9	H251487-09	Surface	03/12/25	<0.050	<0.050	<0.050	<0.150	<0.300	<10.0	<10.0	<10.0	<10.0	32
H10	H251487-10	Surface	03/12/25	<0.050	<0.050	<0.050	<0.150	<0.300	<10.0	<10.0	<10.0	<10.0	32
H11	H251487-11	Surface	03/12/25	<0.050	<0.050	<0.050	<0.150	<0.300	<10.0	<10.0	<10.0	<10.0	16
H12	H251487-12	Surface	03/12/25	<0.050	<0.050	<0.050	<0.150	<0.300	<10.0	<10.0	<10.0	<10.0	32
H13	H251487-13	Surface	03/12/25	<0.050	<0.050	<0.050	<0.150	<0.300	<10.0	39.1	35.4	74.5	16
H14	H251487-14	Surface	03/12/25	<0.050	<0.050	<0.050	<0.150	<0.300	<10.0	<10.0	<10.0	<10.0	64
H15	H251487-15	Surface	03/12/25	<0.050	<0.050	<0.050	<0.150	<0.300	<10.0	<10.0	<10.0	<10.0	32
H16	H251487-16	Surface	03/12/25	<0.050	<0.050	<0.050	<0.150	<0.300	<10.0	<10.0	<10.0	<10.0	32

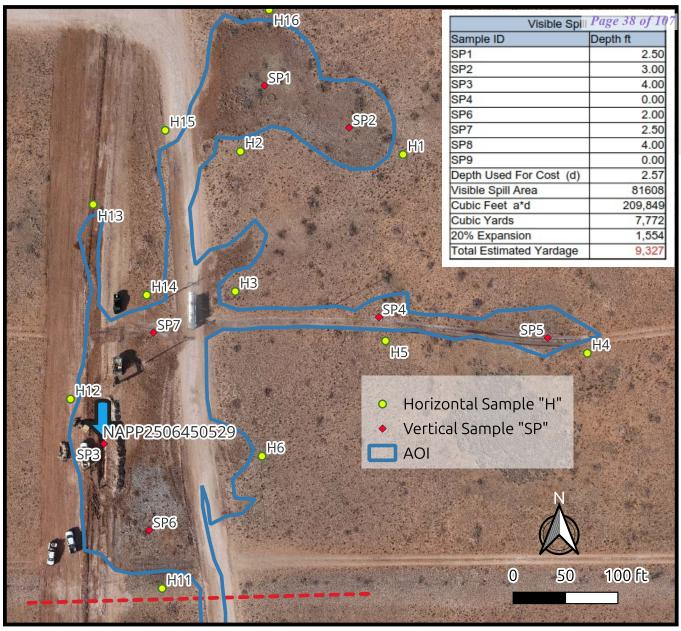


LARIO OIL & GAS CO
AREA 51 SWD PIPELINE @ 0
Incident #NAPP2506450529
32.740167,-103.539861 NAD83
VC06480002, VC04240003,
VC05630003,VB23040002
Released to Imaging: 4/23/2025 3:29:24 PM



Diamondback Disposal Services, Inc P.O. Box 2491 Hobbs, NM 88241 575-392-9996



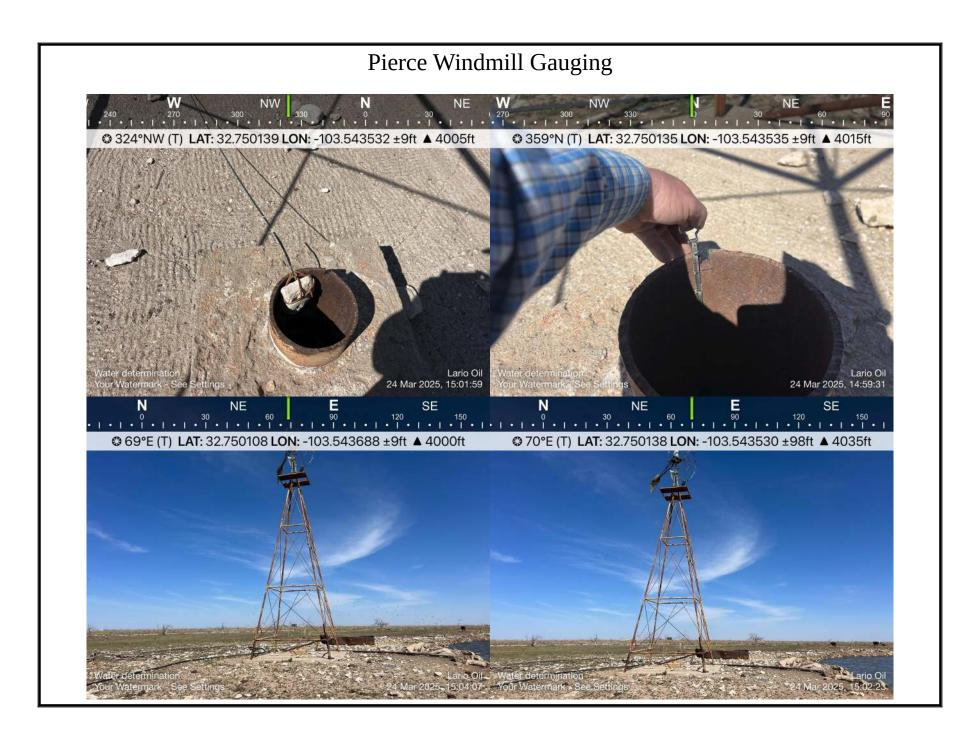


LARIO OIL & GAS CO AREA 51 SWD PIPELINE @ 0 Incident #NAPP2506450529 32.740167,-103.539861 NAD83 VC06480002, VC04240003, VC05630003,VB23040002



Diamondback Disposal Services, Inc P.O. Box 2491 Hobbs, NM 88241 575-392-9996

### Appendix D Site Photography And Field Notes



### Appendix E Communications

NMCRIS INVESTIGATION ABSTRACT FORM (NIAF)

1. NMCRIS Activity No.: 158081	2a. Lead (Sponsoring) Agency: New Mexico Sta Land Office (NMSLO)		ther Permitting cy(ies): N/A		ad Agency Report No.: 250317-002313
4. Title of Report:		•		_	pe of Report
Cultural Resource Survey Report for the Lario Oil and Gas Company for the Proposed Remediation of the Area 51 Salt Water Disposal Pipeline Located Within, Township 18 South, Range 34 East; Sections 14, 15, 22 and 23 in Lea County, New Mexico					legative
Author(s) Michael St	owe, M.A., RPA				
6. Investigation Type ☐ Research Design ☐ Overview/Lit Review	_ , , _	Test Excavatior Ethnographic st	<del></del>		Non-Field Study
		<u> </u>			
7. Description of Undertaking (what does the project entail?):  The Lario Oil and Gas Company proposes the remediation of the Area 51 Salt Water Disposal Pipeline Located Within, Township 18 South, Range 34 East; Sections 14, 15, 22 and 23 in Lea County, New Mexico. The survey area included the spill area/ area of concern which was in two separate locations. The northern most area measured roughly 330 feet (east/west) by 580 feet (north/ south). In addition, a roughly 100-foot survey buffer was added to the existing survey area location to a total of 530 foot by 780-foot survey parcel. The total survey for the northern location has been estimated to be 6.05 survey acres. The southern most area measured roughly 480 feet (east/west) by 1,000 feet (north/ south). In addition, a roughly 100-foot survey buffer was added to the existing survey area location to a total of 680 foot by 1200-foot survey parcel. The total survey for the southern location has been estimated to be 10.20 survey acres. It should be noted that a large portion of the project area is located within an existing disturbed oil facility roadway that runs adjacent and atop the area of concern location. Lands surveyed for the project area are administered by the New Mexico State Land Office.  10. Performing Agency/Consultant:  Advanced Archaeological Solutions (ADAS)  Principal Investigator: Michael Stowe, M.A., RPA  Field Supervisor: Michael Stowe, M.A., RPA  Field Personnel Names: Nathan Montalvo		8. Dates of Investigation: (from: 3/15/2025 to: 3/15/2025)  9. Report Date: March 17, 2025  11. Performing Agency/Consultant Report No.: AAS 25-626  12. Applicable Cultural Resource Permit No(s): NM State Permit 25-172-S			
13. Client/Customer (p Permits \ Address: 37 Verand Santa Fe,	West, Inc.		14. Client/Custome	er Project No.:	N/A
15. Land Ownership Status (Must be indicated on project map):					
Land Owner			Acres Surveyed	Acres in APE	<u> </u>
New Mexico State	Land Office		16.25	16.25	
<b>Y</b>					_
		16.25	16.25	_	
		10.23	10.20		
16 Records Search(es):					
Date(s) of ARMS File F	Review 3/12/2025	Name of Revie	ewer(s) M.Stowe		
Date(s) of NR/SR File Review 3/12/2025 Name of Reviewer		ewer(s) M.Stowe	A		
Date(s) of Other Agend	cy File Review	Name of Revie	ewer(s)	Agency	

17. Survey Data:				
a. Source Graphics 🖂 NAD 27 🖂 NAD 83				
	⊠ USGS 7	.5' (1:24,000) topo ma	ap 🗌 Othe	r topo map, Scale:
	⊠ GPS U	Init Accuracy 🗌	<1.0m 🔀 1-10ı	m □ 10-100m □>100m
h USGS 7.5'	Topographic Map Nan	ne USGS Qu	ad Code	
	e Well, New Mexico	32103-F5		
_				
		<u> </u>		
c. County(ie	s): Lea County			
17. Survey D	ata (continued):			
d. Nearest C	ity or Town: Artesia, I	NM		
e. Legal Des	scription:			
	Township (N/S)	Range (E/W)	Section	1/4 1/4 1/4
	18South	34 East	14, 15, 22, 23	See Attached Maps
Projected leg	gal description? Yes [	x ] , No [ ] Un	platted [ ]	
f. Other Desc	cription (e.g. well pad	footages, mile marke	rs, plats, land gra	int name, etc.):
				ater Disposal Pipeline Located Within, Township 18
				xico. The survey area included the spill area/ area of
				asured roughly 330 feet (east/west) by 580 feet (north/ ting survey area location to a total of 530 foot by 780-
				stimated to be 6.05 survey acres. The southern most
				addition, a roughly 100-foot survey buffer was added
				yey parcel. The total survey for the southern location arge portion of the project area is located within an
				arge portion of the project area is located within an a of concern location. Lands surveyed for the project
area are adm	inistered by the New N			tached survey map for precise locational information
and land owi	nership.			
10 Curvoy E	Field Methods:			
	100% coverage	<100% coverage		
Configuration	n: ⊠ block survey units	linear survey ur	nits (I x w):	other survey units (specify):
Scope: 🛛 no	n-selective (all sites red	corded)	thematic (selected	sites recorded)
Coverage Me	ethod: Systematic p	edestrian coverage [	other method (d	lescribe)
Survey Interv	val (m): 15 Crew Size	: 2 Fieldwork Dates	s: 3/15/2025 (1 Da	y)
Survey Perso	on Hours: 6 Recordi	ng Person Hours: 0	Total Hours: 6	
Additional Narrative:				
				led by the client, Lario Oil and Gas Company. Two
				ct coordinates in conjunction with GPS units to locate on-overlapping transects spaced at approximately 50
ft (15 m) inter	vals, in accordance w	ith Federal and State	guidelines. All cu	Itural resources encountered were documented and
these resour	ces were categorized	as I.O.s (Isolated Occ	currences) or arcl	haeological sites.
				vere encountered during the current survey. Three
				ely adjacent to the current project area and include of state and federal files no archaeological sites were
NMCRIS 153645, 153789 and 155997. During a preliminary records search of state and federal files no archaeological sites were noted within 1000 feet of the current survey area. No isolated occurrences were observed within the survey area.				

19. Environmental Setting (NRCS soil designation; v	regetative community; elevation; etc.):	
The project area is located within a dunal desert rangeland that has been impacted by numerous sheet washing events and wind erosion. The vegetation consists of mesquite, and assorted range grasses and forbs which provide 75-100 percent surface visibility. The soil consists of light tan silty sand with a large amount of intermixed caliche gravel. NRCS Soil Classification: Kimbrough-Lea complex, dry, 0 to 3 percent slopes, Kimbrough gravelly loam, dry, 0 to 3 percent slopes and Kermit soils and Dune land, 0 to 12 percent slopes. The elevation within the project area is approximately 3900 and 4000 feet above mean sea level (AMSL).		
20. a. Percent Ground Visibility: 75-100 percent b. Co	ondition of Survey Area (grazed, bladed, u	indisturbed, etc.):
Disturbed (roughly 80% of survey area is previous maintenance and existing oil and gas activities.	usly disturbed) by water erosion (locat	ed within drainage), roadway
21. CULTURAL RESOURCE FINDINGS	Page 3 No, Discuss Why:	
None Present, large portion of the survey area is located within previously disturbed oil and gas facilities and within active drainage and no cultural resources were noted.		
22. Required Attachments (check all appropriate boxes):  ☐ USGS 7.5 Topographic Map with sites, isolates, and survey area clearly drawn ☐ Copy of NMCRIS Mapserver Map Check ☐ LA Site Forms - new sites (with sketch map & topographic map) ☐ LA Site Forms (update) - previously recorded & un-relocated sites (first 2 pages minimum) ☐ Historic Cultural Property Inventory Forms ☐ List and Description of isolates, if applicable ☐ List and Description of Collections, if applicable		
24. I certify the information provided above is correct and accurate and meets all applicable agency standards.		
Principal Investigator/Responsible Archaeologist: Michael Stowe, M.A., RPA		
Signature Massac	Date <u>3/17/25</u> Title (if not I	PI): Principal Investigator
25. Reviewing Agency:	26. SHPO	
Reviewer's Name/Date  Accepted ( ) Rejected ( )  Tribal Consultation (if applicable):   Yes   No	Reviewer's Name/Date:  HPD Log #:  SHPO File Location:  Date sent to ARMS:	

### **CULTURAL RESOURCE FINDINGS**

[fill in appropriate section(s)]

1. NMCRIS Activity

No.: 158081

2. Lead (Sponsoring) Agency:

New Mexico State Land Office (NMSLO)

3. Lead Agency Report No.: N-20250317-002313

### **SURVEY RESULTS:**

Sites discovered and registered: 0
Sites discovered and NOT registered: 0

Previously recorded sites revisited (site update form required): 0
Previously recorded sites not relocated (site update form required): 0

**TOTAL SITES VISITED: 0** 

Total isolates recorded: 0 Non-selective isolate recording? 
Total structures recorded (new and previously recorded, including acequias): 0

### **MANAGEMENT SUMMARY:**

No new archaeological sites or historic properties (built environment) were encountered during the current survey. Three previous cultural resource surveys were conducted within or immediately adjacent to the current project area and include NMCRIS 153645, 153789 and 155997. During a preliminary records search of state and federal files no archaeological sites were noted within 1000 feet of the current survey area. No isolated occurrences were observed within the survey area.

Archaeological clearance for the proposed remediation of the Area 51 Salt Water Disposal Pipeline Located Within, Township 18 South, Range 34 East; Sections 14, 15, 22 and 23 in Lea County, New Mexico. is recommended to proceed as currently defined. The New Mexico State Land Trust and Advanced Archaeological Solutions should be immediately notified if cultural resources are encountered during the clean-up phase of this undertaking.



Overview of Spill/Remediation Area



Overview of Spill/ Remediation Area

Overview of Spill/ Remediation Area





Overview of Spill/ Remediation Area



Overview of Spill/ Remediation Area



### Stephanie Garcia Richard, Commissioner of Public Lands State of New Mexico

### NMSLO Cultural Resources Cover Sheet Exhibit

NMCRIS Activity Number: 158081 (if applicable) **Exhibit Type** (select one) ARMS Inspection/Review - Summarize the results (select one): (A) The entire area of potential effect or project area has been previously surveyed to current standards and **no cultural properties** were found within the survey area. (B) The entire area of potential effect or project area has been previously surveyed to current standards and cultural properties were found within the survey area. (C) The entire area of potential effect or project area has **not** been previously surveyed or has not been surveyed to current standards. A complete archaeological survey will be conducted and submitted for review. **Archaeological Survey** Findings: ✓ Negative - No further archaeological review is required. **Positive** - Have avoidance and protection measures been devised? Select one: Comments: The Lario Oil and Gas Company proposes the remediation of the Area 51 Salt Water Disposal Pipeline Located Within, Township 18 South, Range 34 East; Sections 14, 15, 22 and 23 in Lea County, New Mexico. The survey area included the spill area/ area of concern which was in two **Project Details:** NMSLO Lease Number (if available): Cultural Resources Consultant: Advanced Archaeological Solutions Project Proponent (Applicant): Lario Oil and Gas Company Project Title/Description: Cultural Resource Survey Report for the Lario Oil and Gas Company for the Proposed Remediation of the Area 51 Salt Water Disposal Pipeline Located Within Township 19 South Pange 24 East: Sections 14, 15, 22 and 22 in Loa **Project Location:** County(ies): Lea County PLSS/Section/Township/Range): Township 18 South, Range 34 East; Section 14, 15, 22 and 23 For NMSLO Agency Use Only: NMSLO Lease Number: Acknowledgment-Only: Lease Analyst: Date Exhibit Routed to Cultural Resources Office:

No person may alter the wording of the questions or layout of the cover sheet. The completion of this cover sheet by itself does not authorize anyone to engage in new surface disturbing activity before the review and approvals required by the Cultural Properties Protections Rule.

Form Revised 12 22

General Information Phone: (505) 629-6116

Online Phone Directory https://www.emnrd.nm.gov/ocd/contact-us

# State of New Mexico Energy, Minerals and Natural Resources Oil Conservation Division 1220 S. St Francis Dr. Santa Fe, NM 87505

QUESTIONS

Action 439271

### **QUESTIONS**

Operator:	OGRID:
LARIO OIL & GAS CO	13089
260 N. Josephine St	Action Number:
Denver, CO 80206	439271
	Action Type:
	[NOTIFY] Notification Of Release (NOR)

### QUESTIONS

Location of Release Source		
Please answer all the questions in this group.		
Site Name	Lario Area 51 SWD Pipeline	
Date Release Discovered	03/04/2025	
Surface Owner	State	

Incident Details		
Please answer all the questions in this group.		
Incident Type	Produced Water Release	
Did this release result in a fire or is the result of a fire	No	
Did this release result in any injuries	No	
Has this release reached or does it have a reasonable probability of reaching a watercourse	No	
Has this release endangered or does it have a reasonable probability of endangering public health	No	
Has this release substantially damaged or will it substantially damage property or the environment	No	
Is this release of a volume that is or may with reasonable probability be detrimental to fresh water	No	

Nature and Volume of Release		
Material(s) released, please answer all that apply below. Any calculations or specific justifications for the volumes provided should be attached to the follow-up C-141 submission.		
Crude Oil Released (bbls) Details	Not answered.	
Produced Water Released (bbls) Details	Cause: Corrosion   Pipeline (Any)   Produced Water   Released: 80 BBL   Recovered: 80 BBL   Lost: 0 BBL.	
Is the concentration of chloride in the produced water >10,000 mg/l	Yes	
Condensate Released (bbls) Details	Not answered.	
Natural Gas Vented (Mcf) Details	Not answered.	
Natural Gas Flared (Mcf) Details	Not answered.	
Other Released Details	Not answered.	
Are there additional details for the questions above (i.e. any answer containing Other, Specify, Unknown, and/or Fire, or any negative lost amounts)	Not answered.	

General Information Phone: (505) 629-6116

Online Phone Directory https://www.emnrd.nm.gov/ocd/contact-us

# State of New Mexico Energy, Minerals and Natural Resources Oil Conservation Division 1220 S. St Francis Dr. Santa Fe, NM 87505

QUESTIONS, Page 2

Action 439271

QUESTIONS (continu
--------------------

ı	Operator:	OGRID:
ı	LARIO OIL & GAS CO	13089
ı	260 N. Josephine St	Action Number:
ı	Denver, CO 80206	439271
ı		Action Type:
l		[NOTIFY] Notification Of Release (NOR)
Ī		

### QUESTIONS

Nature and Volume of Release (continued)		
Is this a gas only submission (i.e. only significant Mcf values reported)	No, according to supplied volumes this does not appear to be a "gas only" report.	
Was this a major release as defined by Subsection A of 19.15.29.7 NMAC	Yes	
Reasons why this would be considered a submission for a notification of a major release	From paragraph A. "Major release" determine using: (1) an unauthorized release of a volume, excluding gases, of 25 barrels or more.	
With the implementation of the 19.15.27 NMAC (05/25/2021), venting and/or flaring of natural gas (i.e. gas only) are to be submitted on the C-129 form.		

Initial Response	
The responsible party must undertake the following actions immediately unless they could create a safety hazard that would result in injury.	
The source of the release has been stopped	True
The impacted area has been secured to protect human health and the environment	True
Released materials have been contained via the use of berms or dikes, absorbent pads, or other containment devices	True
All free liquids and recoverable materials have been removed and managed appropriately	True
If all the actions described above have not been undertaken, explain why	Not answered.

Per Paragraph 4 of Subsection B of 19.15.29.8 NMAC the responsible party may commence remediation immediately after discovery of a release. If remediation has begun, please prepare and attach a narrative of actions to date in the follow-up C-141 submission. If remedial efforts have been successfully completed or if the release occurred within a lined containment area (see 19.15.29.11(A)(5)(a) NMAC), please prepare and attach all information needed for closure evaluation in the follow-up C-141 submission.

General Information Phone: (505) 629-6116

Online Phone Directory https://www.emnrd.nm.gov/ocd/contact-us

# State of New Mexico Energy, Minerals and Natural Resources Oil Conservation Division 1220 S. St Francis Dr. Santa Fe, NM 87505

ACKNOWLEDGMENTS

Action 439271

### **ACKNOWLEDGMENTS**

ı	Operator:	OGRID:
ı	LARIO OIL & GAS CO	13089
ı	260 N. Josephine St	Action Number:
ı	Denver, CO 80206	439271
ı		Action Type:
ı		[NOTIFY] Notification Of Release (NOR)

### ACKNOWLEDGMENTS

$\overline{\lor}$	I acknowledge that I am authorized to submit notification of a release on behalf of my operator.
V	I acknowledge that upon submitting this application, I will be creating a new incident file (assigned to my operator) to track the notification(s) and corrective action(s) for a release, pursuant to NMAC 19.15.29.
V	I acknowledge that creating a new incident file will require my operator to file subsequent submission(s) of form "C-141, Application for administrative approval of a release notification and corrective action", pursuant to NMAC 19.15.29.
14/8	I hereby certify that the information given above is true and complete to the best of my knowledge and understand that pursuant to OCD rules and regulations all operators are required to report and/or file certain release notifications and perform corrective actions for releases which may endanger public health or the environment.
V	I acknowledge the fact that the acceptance of a C-141 report by the OCD does not relieve the operator of liability should their operations have failed to adequately investigate and remediate contamination that pose a threat to groundwater, surface water, human health or the environment.
V	I acknowledge the fact that, in addition, OCD acceptance of a C-141 report does not relieve the operator of responsibility for compliance with any other federal, state, or local laws and/or regulations.

General Information Phone: (505) 629-6116

Online Phone Directory https://www.emnrd.nm.gov/ocd/contact-us

# State of New Mexico Energy, Minerals and Natural Resources Oil Conservation Division 1220 S. St Francis Dr. Santa Fe, NM 87505

CONDITIONS

Action 439271

### **CONDITIONS**

Operator:	OGRID:
LARIO OIL & GAS CO	13089
260 N. Josephine St	Action Number:
Denver, CO 80206	439271
	Action Type:
	[NOTIFY] Notification Of Release (NOR)

### CONDITIONS

	Created	Condition	Condition
L	Ву		Date
	ryanb	When submitting future reports regarding this release, please submit the calculations used or specific justification for the volumes reported on the initial C-141.	3/5/2025

### Appendix F Lab Results Originals



March 19, 2025

JUSTIN ROBERTS

DIAMONDBACK DISPOSAL SERVICE INC.

P. O. BOX 2491

HOBBS, NM 88241

RE: AREA 51 SWD SOUTH

Enclosed are the results of analyses for samples received by the laboratory on 03/13/25 9:04.

Cardinal Laboratories is accredited through Texas NELAP under certificate number TX-C24-00112. Accreditation applies to drinking water, non-potable water and solid and chemical materials. All accredited analytes are denoted by an asterisk (\*). For a complete list of accredited analytes and matrices visit the TCEQ website at <a href="https://www.tceq.texas.gov/field/ga/lab">www.tceq.texas.gov/field/ga/lab</a> accred certif.html.

Cardinal Laboratories is accreditated through the State of Colorado Department of Public Health and Environment for:

Method EPA 552.2 Haloacetic Acids (HAA-5)
Method EPA 524.2 Total Trihalomethanes (TTHM)
Method EPA 524.4 Regulated VOCs (V1, V2, V3)

Accreditation applies to public drinking water matrices.

Celey D. Keine

This report meets NELAP requirements and is made up of a cover page, analytical results, and a copy of the original chain-of-custody. If you have any questions concerning this report, please feel free to contact me.

Sincerely,

Celey D. Keene

Lab Director/Quality Manager



### Analytical Results For:

DIAMONDBACK DISPOSAL SERVICE INC. JUSTIN ROBERTS P. O. BOX 2491 HOBBS NM, 88241

Fax To: (575) 392-9376

Received: 03/13/2025 Sampling Date: 03/12/2025

Reported: 03/19/2025 Sampling Type: Soil

Project Name: AREA 51 SWD SOUTH Sampling Condition: Cool & Intact
Project Number: LAR - 102 Sample Received By: Tamara Oldaker

Project Location: 32.74296, -103.541036

### Sample ID: H 1 @ SFC (H251487-01)

BTEX 8021B	mg,	/kg	Analyze	d By: JH					
Analyte	Result	Reporting Limit	Analyzed	Method Blank	BS	% Recovery	True Value QC	RPD	Qualifier
Benzene*	<0.050	0.050	03/14/2025	ND	2.22	111	2.00	2.31	
Toluene*	<0.050	0.050	03/14/2025	ND	2.30	115	2.00	4.25	
Ethylbenzene*	<0.050	0.050	03/14/2025	ND	2.44	122	2.00	4.34	
Total Xylenes*	<0.150	0.150	03/14/2025	ND	7.48	125	6.00	4.26	
Total BTEX	<0.300	0.300	03/14/2025	ND					
Surrogate: 4-Bromofluorobenzene (PID	121	% 71.5-13	4						
Chloride, SM4500CI-B	mg,	/kg	Analyze	d By: HM					
Analyte	Result	Reporting Limit	Analyzed	Method Blank	BS	% Recovery	True Value QC	RPD	Qualifier
Chloride	32.0	16.0	03/13/2025	ND	432	108	400	0.00	
TPH 8015M	mg,	/kg	Analyze	d By: MS					
Analyte	Result	Reporting Limit	Analyzed	Method Blank	BS	% Recovery	True Value QC	RPD	Qualifier
GRO C6-C10*	<10.0	10.0	03/13/2025	ND	203	102	200	1.70	
DRO >C10-C28*	<10.0	10.0	03/13/2025	ND	197	98.4	200	1.50	
EXT DRO >C28-C36	<10.0	10.0	03/13/2025	ND					
Surrogate: 1-Chlorooctane	83.9	% 44.4-14	5						
Surrogate: 1-Chlorooctadecane	78.4	% 40.6-15	3						

### Cardinal Laboratories \*=Accredited Analyte

PLEASE NOTE: Liability and Damages. Cardinal's liability and client's exclusive remedy for any claim arising, whether based in contract or tort, shall be limited to the amount paid by client for analyses. All claims, including those for negligence and any other cause whistoever shall be deemed waived unless made in writing and received by Cardinal within thirty (30) days after completion of the applicable service. In no event shall Cardinal be liable for incidental or consequential damages, including, without limitation, business interruptions, loss of use, or loss of profits incurred by client, its subsidiaries, affiliates or successors arising out of or related to the performance of the services hereunder by Cardinal, regardless of whether such claim is based upon any of the above stated reasons or otherwise. Results related only to the samples identified above. This report shall not be reproduced except in full with written approval of Cardinal Laboratories.

Celey D. Keine



### Analytical Results For:

DIAMONDBACK DISPOSAL SERVICE INC. JUSTIN ROBERTS P. O. BOX 2491 HOBBS NM, 88241

Fax To: (575) 392-9376

Received: 03/13/2025 Sampling Date: 03/12/2025

Reported: 03/19/2025 Sampling Type: Soil

Project Name: AREA 51 SWD SOUTH Sampling Condition: Cool & Intact
Project Number: LAR - 102 Sample Received By: Tamara Oldaker

Project Location: 32.74296, -103.541036

### Sample ID: H 2 @ SFC (H251487-02)

BTEX 8021B	mg	/kg	Analyze	ed By: JH					
Analyte	Result	Reporting Limit	Analyzed	Method Blank	BS	% Recovery	True Value QC	RPD	Qualifier
Benzene*	<0.050	0.050	03/14/2025	ND	2.22	111	2.00	2.31	
Toluene*	<0.050	0.050	03/14/2025	ND	2.30	115	2.00	4.25	
Ethylbenzene*	<0.050	0.050	03/14/2025	ND	2.44	122	2.00	4.34	
Total Xylenes*	<0.150	0.150	03/14/2025	ND	7.48	125	6.00	4.26	
Total BTEX	<0.300	0.300	03/14/2025	ND					
Surrogate: 4-Bromofluorobenzene (PID	124	% 71.5-13	4						
Chloride, SM4500CI-B	mg	/kg	Analyze	ed By: HM					
Analyte	Result	Reporting Limit	Analyzed	Method Blank	BS	% Recovery	True Value QC	RPD	Qualifier
Chloride	64.0	16.0	03/13/2025	ND	432	108	400	0.00	
TPH 8015M	mg	/kg	Analyze	ed By: MS					
Analyte	Result	Reporting Limit	Analyzed	Method Blank	BS	% Recovery	True Value QC	RPD	Qualifier
GRO C6-C10*	<10.0	10.0	03/13/2025	ND	203	102	200	1.70	
DRO >C10-C28*	<10.0	10.0	03/13/2025	ND	197	98.4	200	1.50	
EXT DRO >C28-C36	<10.0	10.0	03/13/2025	ND					
Surrogate: 1-Chlorooctane	66.4	% 44.4-14	15						
Surrogate: 1-Chlorooctadecane	63.6	% 40.6-15	3						

### Cardinal Laboratories \*=Accredited Analyte

PLEASE NOTE: Liability and Damages. Cardinal's liability and client's exclusive remedy for any claim arising, whether based in contract or tort, shall be limited to the amount paid by client for analyses. All claims, including those for negligence and any other cause whistoever shall be deemed waived unless made in writing and received by Cardinal within thirty (30) days after completion of the applicable service. In no event shall Cardinal be liable for incidental or consequential damages, including, without limitation, business interruptions, loss of use, or loss of profits incurred by client, its subsidiaries, affiliates or successors arising out of or related to the performance of the services hereunder by Cardinal, regardless of whether such claim is based upon any of the above stated reasons or otherwise. Results relate only to the samples identified above. This report shall not be reproduced except in full with written approval of Cardinal Laboratories.

Celey D. Keine



### Analytical Results For:

DIAMONDBACK DISPOSAL SERVICE INC. JUSTIN ROBERTS P. O. BOX 2491 HOBBS NM, 88241

Fax To: (575) 392-9376

Received: 03/13/2025 Sampling Date: 03/12/2025

Reported: 03/19/2025 Sampling Type: Soil

Project Name: AREA 51 SWD SOUTH Sampling Condition: Cool & Intact Sample Received By: Project Number: LAR - 102 Tamara Oldaker

Project Location: 32.74296, -103.541036

### Sample ID: H 3 @ SFC (H251487-03)

BTEX 8021B	mg/	'kg	Analyze	d By: JH					
Analyte	Result	Reporting Limit	Analyzed	Method Blank	BS	% Recovery	True Value QC	RPD	Qualifier
Benzene*	<0.050	0.050	03/14/2025	ND	2.22	111	2.00	2.31	
Toluene*	<0.050	0.050	03/14/2025	ND	2.30	115	2.00	4.25	
Ethylbenzene*	<0.050	0.050	03/14/2025	ND	2.44	122	2.00	4.34	
Total Xylenes*	<0.150	0.150	03/14/2025	ND	7.48	125	6.00	4.26	
Total BTEX	<0.300	0.300	03/14/2025	ND					
Surrogate: 4-Bromofluorobenzene (PID	125 9	% 71.5-13	4						
Chloride, SM4500Cl-B	mg/	/kg	Analyze	d By: HM					
Analyte	Result	Reporting Limit	Analyzed	Method Blank	BS	% Recovery	True Value QC	RPD	Qualifier
Chloride	32.0	16.0	03/13/2025	ND	432	108	400	0.00	
TPH 8015M	mg/	/kg	Analyze	d By: MS					
Analyte	Result	Reporting Limit	Analyzed	Method Blank	BS	% Recovery	True Value QC	RPD	Qualifier
GRO C6-C10*	<10.0	10.0	03/13/2025	ND	203	102	200	1.70	
DRO >C10-C28*	<10.0	10.0	03/13/2025	ND	197	98.4	200	1.50	
EXT DRO >C28-C36	<10.0	10.0	03/13/2025	ND					
Surrogate: 1-Chlorooctane	77.5	% 44.4-14	5						
Surrogate: 1-Chlorooctadecane	73.6	% 40.6-15	3						

Cardinal Laboratories \*=Accredited Analyte

PLEASE NOTE: Liability and Damages. Cardinal's liability and client's exclusive remedy for any claim arising, whether based in contract or tort, shall be limited to the amount paid by client for analyses. All claims, including those for negligence and any other cause whatsoever shall be deemed waived unless made in writing and received by Cardinal within thirty (30) days after completion of the applicable service. In no event shall Cardinal be liable for incidental or consequential damages, including, without limitation, business interruptions, loss of use, or loss of profits incurred by client, its subsidiaries, affiliates or successors arising out of or related to the performance of the services hereunder by Cardinal, regardless of whether such claim is based upon any of the above stated reasons or otherwise. Results relate only to the samples identified above. This report shall not be reproduced except in full with written approval of Cardinal Laboratories.

Celecy D. Keens



### Analytical Results For:

DIAMONDBACK DISPOSAL SERVICE INC. JUSTIN ROBERTS P. O. BOX 2491 HOBBS NM, 88241

Fax To: (575) 392-9376

Received: 03/13/2025 Sampling Date: 03/12/2025

Reported: 03/19/2025 Sampling Type: Soil

Project Name: AREA 51 SWD SOUTH Sampling Condition: Cool & Intact Tamara Oldaker Project Number: LAR - 102 Sample Received By:

Project Location: 32.74296, -103.541036

### Sample ID: H 4 @ SFC (H251487-04)

BTEX 8021B	mg/	'kg	Analyze	d By: JH					
Analyte	Result	Reporting Limit	Analyzed	Method Blank	BS	% Recovery	True Value QC	RPD	Qualifier
Benzene*	<0.050	0.050	03/14/2025	ND	2.22	111	2.00	2.31	
Toluene*	<0.050	0.050	03/14/2025	ND	2.30	115	2.00	4.25	
Ethylbenzene*	<0.050	0.050	03/14/2025	ND	2.44	122	2.00	4.34	
Total Xylenes*	<0.150	0.150	03/14/2025	ND	7.48	125	6.00	4.26	
Total BTEX	<0.300	0.300	03/14/2025	ND					
Surrogate: 4-Bromofluorobenzene (PID	119 9	% 71.5-13	4						
Chloride, SM4500CI-B	mg/	'kg	Analyze	d By: HM					
Analyte	Result	Reporting Limit	Analyzed	Method Blank	BS	% Recovery	True Value QC	RPD	Qualifier
Chloride	<16.0	16.0	03/13/2025	ND	432	108	400	0.00	
TPH 8015M	mg/	/kg	Analyze	d By: MS					
Analyte	Result	Reporting Limit	Analyzed	Method Blank	BS	% Recovery	True Value QC	RPD	Qualifier
GRO C6-C10*	<10.0	10.0	03/13/2025	ND	203	102	200	1.70	
DRO >C10-C28*	<10.0	10.0	03/13/2025	ND	197	98.4	200	1.50	
EXT DRO >C28-C36	<10.0	10.0	03/13/2025	ND					
Surrogate: 1-Chlorooctane	80.0	% 44.4-14	5						
Surrogate: 1-Chlorooctadecane	75.6	% 40.6-15	3						

Cardinal Laboratories \*=Accredited Analyte

PLEASE NOTE: Liability and Damages. Cardinal's liability and client's exclusive remedy for any claim arising, whether based in contract or tort, shall be limited to the amount paid by client for analyses. All claims, including those for negligence and any other cause whatsoever shall be deemed waived unless made in writing and received by Cardinal within thirty (30) days after completion of the applicable service. In no event shall Cardinal be liable for incidental or consequential damages, including, without limitation, business interruptions, loss of use, or loss of profits incurred by client, its subsidiaries, affiliates or successors arising out of or related to the performance of the services hereunder by Cardinal, regardless of whether such claim is based upon any of the above stated reasons or otherwise. Results relate only to the samples identified above. This report shall not be reproduced except in full with written approval of Cardinal Laboratories.

Celey D. Keine



### Analytical Results For:

DIAMONDBACK DISPOSAL SERVICE INC. JUSTIN ROBERTS P. O. BOX 2491 HOBBS NM, 88241

Fax To: (575) 392-9376

Received: 03/13/2025 Sampling Date: 03/12/2025

Reported: 03/19/2025 Sampling Type: Soil

Project Name: AREA 51 SWD SOUTH Sampling Condition: Cool & Intact
Project Number: LAR - 102 Sample Received By: Tamara Oldaker

Project Location: 32.74296, -103.541036

### Sample ID: H 5 @ SFC (H251487-05)

BTEX 8021B	mg	/kg	Analyze	ed By: JH					
Analyte	Result	Reporting Limit	Analyzed	Method Blank	BS	% Recovery	True Value QC	RPD	Qualifier
Benzene*	<0.050	0.050	03/14/2025	ND	2.22	111	2.00	2.31	
Toluene*	<0.050	0.050	03/14/2025	ND	2.30	115	2.00	4.25	
Ethylbenzene*	<0.050	0.050	03/14/2025	ND	2.44	122	2.00	4.34	
Total Xylenes*	<0.150	0.150	03/14/2025	ND	7.48	125	6.00	4.26	
Total BTEX	<0.300	0.300	03/14/2025	ND					
Surrogate: 4-Bromofluorobenzene (PID	129	% 71.5-13	4						
Chloride, SM4500CI-B	mg,	/kg	Analyze	ed By: HM					
Analyte	Result	Reporting Limit	Analyzed	Method Blank	BS	% Recovery	True Value QC	RPD	Qualifier
Chloride	16.0	16.0	03/13/2025	ND	432	108	400	0.00	
TPH 8015M	mg,	/kg	Analyze	ed By: MS					
Analyte	Result	Reporting Limit	Analyzed	Method Blank	BS	% Recovery	True Value QC	RPD	Qualifier
GRO C6-C10*	<10.0	10.0	03/13/2025	ND	203	102	200	1.70	
DRO >C10-C28*	<10.0	10.0	03/13/2025	ND	197	98.4	200	1.50	
EXT DRO >C28-C36	<10.0	10.0	03/13/2025	ND					
Surrogate: 1-Chlorooctane	72.9	% 44.4-14	5						
Surrogate: 1-Chlorooctadecane	75.4	% 40.6-15	3						

### Cardinal Laboratories \*=Accredited Analyte

PLEASE NOTE: Liability and Damages. Cardinal's liability and client's exclusive remedy for any claim arising, whether based in contract or tort, shall be limited to the amount paid by client for analyses. All claims, including those for negligence and any other cause whistoever shall be deemed waived unless made in writing and received by Cardinal within thirty (30) days after completion of the applicable service. In no event shall Cardinal be liable for incidental or consequential damages, including, without limitation, business interruptions, loss of use, or loss of profits incurred by client, its subsidiaries, affiliates or successors arising out of or related to the performance of the services hereunder by Cardinal, regardless of whether such claim is based upon any of the above stated reasons or otherwise. Results related only to the samples identified above. This report shall not be reproduced except in full with written approval of Cardinal Laboratories.

Celey D. Keine



### Analytical Results For:

DIAMONDBACK DISPOSAL SERVICE INC. JUSTIN ROBERTS P. O. BOX 2491 HOBBS NM, 88241

Fax To: (575) 392-9376

Received: 03/13/2025 Sampling Date: 03/12/2025

Reported: 03/19/2025 Sampling Type: Soil

Project Name: AREA 51 SWD SOUTH Sampling Condition: Cool & Intact
Project Number: LAR - 102 Sample Received By: Tamara Oldaker

Project Location: 32.74296, -103.541036

### Sample ID: H 6 @ SFC (H251487-06)

BTEX 8021B	mg	/kg	Analyze	d By: JH					
Analyte	Result	Reporting Limit	Analyzed	Method Blank	BS	% Recovery	True Value QC	RPD	Qualifier
Benzene*	<0.050	0.050	03/14/2025	ND	2.22	111	2.00	2.31	
Toluene*	<0.050	0.050	03/14/2025	ND	2.30	115	2.00	4.25	
Ethylbenzene*	<0.050	0.050	03/14/2025	ND	2.44	122	2.00	4.34	
Total Xylenes*	<0.150	0.150	03/14/2025	ND	7.48	125	6.00	4.26	
Total BTEX	<0.300	0.300	03/14/2025	ND					
Surrogate: 4-Bromofluorobenzene (PID	123	% 71.5-13	4						
Chloride, SM4500CI-B	mg/kg		Analyzed By: HM						
Analyte	Result	Reporting Limit	Analyzed	Method Blank	BS	% Recovery	True Value QC	RPD	Qualifier
Chloride	32.0	16.0	03/13/2025	ND	432	108	400	0.00	
TPH 8015M	mg,	/kg	Analyze	d By: MS					
Analyte	Result	Reporting Limit	Analyzed	Method Blank	BS	% Recovery	True Value QC	RPD	Qualifier
GRO C6-C10*	<10.0	10.0	03/13/2025	ND	203	102	200	1.70	
DRO >C10-C28*	<10.0	10.0	03/13/2025	ND	197	98.4	200	1.50	
EXT DRO >C28-C36	<10.0	10.0	03/13/2025	ND					
Surrogate: 1-Chlorooctane	81.6	% 44.4-14	15						
Surrogate: 1-Chlorooctadecane	77.6	% 40.6-15	3						

### Cardinal Laboratories

PLEASE NOTE: Liability and Damages. Cardinal's liability and client's exclusive remedy for any claim arising, whether based in contract or tort, shall be limited to the amount paid by client for analyses. All claims, including those for negligence and any other cause whistoever shall be deemed waived unless made in writing and received by Cardinal within thirty (30) days after completion of the applicable service. In no event shall Cardinal be liable for incidental or consequential damages, including, without limitation, business interruptions, loss of use, or loss of profits incurred by client, its subsidiaries, affiliates or successors arising out of or related to the performance of the services hereunder by Cardinal, regardless of whether such claim is based upon any of the above stated reasons or otherwise. Results relate only to the samples identified above. This report shall not be reproduced except in full with written approval of Cardinal Laboratories.

Celey D. Keine

Celey D. Keene, Lab Director/Quality Manager

\*=Accredited Analyte



### Analytical Results For:

DIAMONDBACK DISPOSAL SERVICE INC. JUSTIN ROBERTS P. O. BOX 2491 HOBBS NM, 88241

Fax To: (575) 392-9376

Received: 03/13/2025 Sampling Date: 03/12/2025

Reported: 03/19/2025 Sampling Type: Soil

Project Name: AREA 51 SWD SOUTH Sampling Condition: Cool & Intact
Project Number: LAR - 102 Sample Received By: Tamara Oldaker

Project Location: 32.74296, -103.541036

### Sample ID: H 7 @ SFC (H251487-07)

BTEX 8021B	mg	/kg	Analyze	ed By: JH					
Analyte	Result	Reporting Limit	Analyzed	Method Blank	BS	% Recovery	True Value QC	RPD	Qualifier
Benzene*	<0.050	0.050	03/13/2025	ND	1.93	96.4	2.00	6.31	
Toluene*	<0.050	0.050	03/13/2025	ND	1.97	98.4	2.00	6.73	
Ethylbenzene*	<0.050	0.050	03/13/2025	ND	2.22	111	2.00	10.3	
Total Xylenes*	<0.150	0.150	03/13/2025	ND	6.82	114	6.00	11.2	
Total BTEX	<0.300	0.300	03/13/2025	ND					
Surrogate: 4-Bromofluorobenzene (PID	117	% 71.5-13	4						
Chloride, SM4500Cl-B	mg/kg		Analyzed By: HM						
Analyte	Result	Reporting Limit	Analyzed	Method Blank	BS	% Recovery	True Value QC	RPD	Qualifier
Chloride	96.0	16.0	03/13/2025	ND	432	108	400	0.00	
TPH 8015M	mg	/kg	Analyze	ed By: MS					
Analyte	Result	Reporting Limit	Analyzed	Method Blank	BS	% Recovery	True Value QC	RPD	Qualifier
GRO C6-C10*	<10.0	10.0	03/13/2025	ND	203	102	200	1.70	
DRO >C10-C28*	<10.0	10.0	03/13/2025	ND	197	98.4	200	1.50	
EXT DRO >C28-C36	<10.0	10.0	03/13/2025	ND					
Surrogate: 1-Chlorooctane	83.6	% 44.4-14	75						
Surrogate: 1-Chlorooctadecane	79.2	% 40.6-15	3						

### Cardinal Laboratories

\*=Accredited Analyte

PLEASE NOTE: Liability and Damages. Cardinal's liability and client's exclusive remedy for any claim arising, whether based in contract or tort, shall be limited to the amount paid by client for analyses. All claims, including those for negligence and any other cause whistoever shall be deemed waived unless made in writing and received by Cardinal within thirty (30) days after completion of the applicable service. In no event shall Cardinal be liable for incidental or consequential damages, including, without limitation, business interruptions, loss of use, or loss of profits incurred by client, its subsidiaries, affiliates or successors arising out of or related to the performance of the services hereunder by Cardinal, regardless of whether such claim is based upon any of the above stated reasons or otherwise. Results related only to the samples identified above. This report shall not be reproduced except in full with written approval of Cardinal Laboratories.

Celeg D. Kreine



### Analytical Results For:

DIAMONDBACK DISPOSAL SERVICE INC. JUSTIN ROBERTS P. O. BOX 2491 HOBBS NM, 88241

Fax To: (575) 392-9376

Received: 03/13/2025 Sampling Date: 03/12/2025

Reported: 03/19/2025 Sampling Type: Soil

Project Name: AREA 51 SWD SOUTH Sampling Condition: Cool & Intact Sample Received By: Project Number: LAR - 102 Tamara Oldaker

Project Location: 32.74296, -103.541036

### Sample ID: H 8 @ SFC (H251487-08)

BTEX 8021B	mg/	kg	Analyze	d By: JH					
Analyte	Result	Reporting Limit	Analyzed	Method Blank	BS	% Recovery	True Value QC	RPD	Qualifier
Benzene*	<0.050	0.050	03/13/2025	ND	1.93	96.4	2.00	6.31	
Toluene*	<0.050	0.050	03/13/2025	ND	1.97	98.4	2.00	6.73	
Ethylbenzene*	<0.050	0.050	03/13/2025	ND	2.22	111	2.00	10.3	
Total Xylenes*	<0.150	0.150	03/13/2025	ND	6.82	114	6.00	11.2	
Total BTEX	<0.300	0.300	03/13/2025	ND					
Surrogate: 4-Bromofluorobenzene (PID	109 9	% 71.5-13	4						
Chloride, SM4500Cl-B	mg/	'kg	Analyze	d By: HM					
Analyte	Result	Reporting Limit	Analyzed	Method Blank	BS	% Recovery	True Value QC	RPD	Qualifier
Chloride	16.0	16.0	03/13/2025	ND	432	108	400	0.00	
TPH 8015M	mg/	'kg	Analyze	d By: MS					
Analyte	Result	Reporting Limit	Analyzed	Method Blank	BS	% Recovery	True Value QC	RPD	Qualifier
GRO C6-C10*	<10.0	10.0	03/13/2025	ND	203	102	200	1.70	
DRO >C10-C28*	<10.0	10.0	03/13/2025	ND	197	98.4	200	1.50	
EXT DRO >C28-C36	<10.0	10.0	03/13/2025	ND					
Surrogate: 1-Chlorooctane	84.5	% 44.4-14	5						
Surrogate: 1-Chlorooctadecane	82.8	% 40.6-15	3						

### Cardinal Laboratories \*=Accredited Analyte

PLEASE NOTE: Liability and Damages. Cardinal's liability and client's exclusive remedy for any claim arising, whether based in contract or tort, shall be limited to the amount paid by client for analyses. All claims, including those for negligence and any other cause whatsoever shall be deemed waived unless made in writing and received by Cardinal within thirty (30) days after completion of the applicable service. In no event shall Cardinal be liable for incidental or consequential damages, including, without limitation, business interruptions, loss of use, or loss of profits incurred by client, its subsidiaries, affiliates or successors arising out of or related to the performance of the services hereunder by Cardinal, regardless of whether such claim is based upon any of the above stated reasons or otherwise. Results relate only to the samples identified above. This report shall not be reproduced except in full with written approval of Cardinal Laboratories.

Celecy D. Keens



### Analytical Results For:

DIAMONDBACK DISPOSAL SERVICE INC. JUSTIN ROBERTS P. O. BOX 2491 HOBBS NM, 88241

(575) 392-9376 Fax To:

Received: 03/13/2025 Sampling Date: 03/12/2025

Reported: 03/19/2025 Sampling Type: Soil

Project Name: AREA 51 SWD SOUTH Sampling Condition: Cool & Intact Project Number: Sample Received By: Tamara Oldaker LAR - 102

Project Location: 32.74296, -103.541036

### Sample ID: H 9 @ SFC (H251487-09)

BTEX 8021B	mg,	/kg	Analyze	d By: JH					
Analyte	Result	Reporting Limit	Analyzed	Method Blank	BS	% Recovery	True Value QC	RPD	Qualifier
Benzene*	<0.050	0.050	03/13/2025	ND	1.93	96.4	2.00	6.31	
Toluene*	<0.050	0.050	03/13/2025	ND	1.97	98.4	2.00	6.73	
Ethylbenzene*	<0.050	0.050	03/13/2025	ND	2.22	111	2.00	10.3	
Total Xylenes*	<0.150	0.150	03/13/2025	ND	6.82	114	6.00	11.2	
Total BTEX	<0.300	0.300	03/13/2025	ND					
Surrogate: 4-Bromofluorobenzene (PID	116	% 71.5-13	4						
Chloride, SM4500CI-B	mg,	/kg	Analyze	d By: HM					
Analyte	Result	Reporting Limit	Analyzed	Method Blank	BS	% Recovery	True Value QC	RPD	Qualifier
Chloride	32.0	16.0	03/13/2025	ND	432	108	400	0.00	
TPH 8015M	mg/kg		Analyzed By: MS						
Analyte	Result	Reporting Limit	Analyzed	Method Blank	BS	% Recovery	True Value QC	RPD	Qualifier
GRO C6-C10*	<10.0	10.0	03/13/2025	ND	203	102	200	1.70	
DRO >C10-C28*	<10.0	10.0	03/13/2025	ND	197	98.4	200	1.50	
EXT DRO >C28-C36	<10.0	10.0	03/13/2025	ND					
Surrogate: 1-Chlorooctane	78.9	% 44.4-14	5						
Surrogate: 1-Chlorooctadecane	73.4	% 40.6-15	3						

Cardinal Laboratories \*=Accredited Analyte

PLEASE NOTE: Liability and Damages. Cardinal's liability and client's exclusive remedy for any claim arising, whether based in contract or tort, shall be limited to the amount paid by client for analyses. All claims, including those for negligence and any other cause whatsoever shall be deemed waived unless made in writing and received by Cardinal within thirty (30) days after completion of the applicable service. In no event shall Cardinal be liable for incidental or consequential damages, including, without limitation, business interruptions, loss of use, or loss of profits incurred by client, its subsidiaries, affiliates or successors arising out of or related to the performance of the services hereunder by Cardinal, regardless of whether such claim is based upon any of the above stated reasons or otherwise. Results relate only to the samples identified above. This report shall not be reproduced except in full with written approval of Cardinal Laboratories.

Celecy D. Keens



### Analytical Results For:

DIAMONDBACK DISPOSAL SERVICE INC. JUSTIN ROBERTS P. O. BOX 2491 HOBBS NM, 88241

Fax To: (575) 392-9376

Received: 03/13/2025 Sampling Date: 03/12/2025

Reported: 03/19/2025 Sampling Type: Soil

Project Name: AREA 51 SWD SOUTH Sampling Condition: Cool & Intact
Project Number: LAR - 102 Sample Received By: Tamara Oldaker

Project Location: 32.74296, -103.541036

### Sample ID: H 10 @ SFC (H251487-10)

BTEX 8021B	mg/kg		Analyze	Analyzed By: JH					
Analyte	Result	Reporting Limit	Analyzed	Method Blank	BS	% Recovery	True Value QC	RPD	Qualifier
Benzene*	<0.050	0.050	03/13/2025	ND	1.93	96.4	2.00	6.31	
Toluene*	<0.050	0.050	03/13/2025	ND	1.97	98.4	2.00	6.73	
Ethylbenzene*	<0.050	0.050	03/13/2025	ND	2.22	111	2.00	10.3	
Total Xylenes*	<0.150	0.150	03/13/2025	ND	6.82	114	6.00	11.2	
Total BTEX	<0.300	0.300	03/13/2025	ND					
Surrogate: 4-Bromofluorobenzene (PID	115	% 71.5-13	4						
Chloride, SM4500Cl-B	mg,	/kg	Analyzed By: HM						
Analyte	Result	Reporting Limit	Analyzed	Method Blank	BS	% Recovery	True Value QC	RPD	Qualifier
Chloride	32.0	16.0	03/13/2025	ND	432	108	400	0.00	
TPH 8015M	mg	/kg	Analyzed By: MS						
Analyte	Result	Reporting Limit	Analyzed	Method Blank	BS	% Recovery	True Value QC	RPD	Qualifier
GRO C6-C10*	<10.0	10.0	03/13/2025	ND	203	102	200	1.70	
DRO >C10-C28*	<10.0	10.0	03/13/2025	ND	197	98.4	200	1.50	
EXT DRO >C28-C36	<10.0	10.0	03/13/2025	ND					
Surrogate: 1-Chlorooctane	83.2	% 44.4-14	5						
Surrogate: 1-Chlorooctadecane	78.3	% 40.6-15	3						

Cardinal Laboratories \*=Accredited Analyte

PLEASE NOTE: Liability and Damages. Cardinal's liability and client's exclusive remedy for any claim arising, whether based in contract or tort, shall be limited to the amount paid by client for analyses. All claims, including those for negligence and any other cause whistoever shall be deemed waived unless made in writing and received by Cardinal within thirty (30) days after completion of the applicable service. In no event shall Cardinal be liable for incidental or consequential damages, including, without limitation, business interruptions, loss of use, or loss of profits incurred by client, its subsidiaries, affiliates or successors arising out of or related to the performance of the services hereunder by Cardinal, regardless of whether such claim is based upon any of the above stated reasons or otherwise. Results relate only to the samples identified above. This report shall not be reproduced except in full with written approval of Cardinal Laboratories.

Celey D. Keine



### Analytical Results For:

DIAMONDBACK DISPOSAL SERVICE INC. JUSTIN ROBERTS P. O. BOX 2491 HOBBS NM, 88241

Fax To: (575) 392-9376

Received: 03/13/2025 Sampling Date: 03/12/2025

Reported: 03/19/2025 Sampling Type: Soil

Project Name: AREA 51 SWD SOUTH Sampling Condition: Cool & Intact Sample Received By: Project Number: LAR - 102 Tamara Oldaker

Project Location: 32.74296, -103.541036

### Sample ID: H 11 @ SFC (H251487-11)

BTEX 8021B	mg/kg		Analyzed By: JH						
Analyte	Result	Reporting Limit	Analyzed	Method Blank	BS	% Recovery	True Value QC	RPD	Qualifier
Benzene*	<0.050	0.050	03/13/2025	ND	1.93	96.4	2.00	6.31	
Toluene*	<0.050	0.050	03/13/2025	ND	1.97	98.4	2.00	6.73	
Ethylbenzene*	<0.050	0.050	03/13/2025	ND	2.22	111	2.00	10.3	
Total Xylenes*	<0.150	0.150	03/13/2025	ND	6.82	114	6.00	11.2	
Total BTEX	<0.300	0.300	03/13/2025	ND					
Surrogate: 4-Bromofluorobenzene (PID	107	% 71.5-13	4						
Chloride, SM4500CI-B	mg,	'kg	Analyzed By: HM						
Analyte	Result	Reporting Limit	Analyzed	Method Blank	BS	% Recovery	True Value QC	RPD	Qualifier
Chloride	16.0	16.0	03/13/2025	ND	432	108	400	0.00	
TPH 8015M	mg,	/kg	Analyzed By: MS						
Analyte	Result	Reporting Limit	Analyzed	Method Blank	BS	% Recovery	True Value QC	RPD	Qualifier
GRO C6-C10*	<10.0	10.0	03/13/2025	ND	203	102	200	1.70	
DRO >C10-C28*	<10.0	10.0	03/13/2025	ND	197	98.4	200	1.50	
EXT DRO >C28-C36	<10.0	10.0	03/13/2025	ND					
Surrogate: 1-Chlorooctane	82.0	% 44.4-14	5						
Surrogate: 1-Chlorooctadecane	78.2	% 40.6-15	3						

Cardinal Laboratories \*=Accredited Analyte

PLEASE NOTE: Liability and Damages. Cardinal's liability and client's exclusive remedy for any claim arising, whether based in contract or tort, shall be limited to the amount paid by client for analyses. All claims, including those for negligence and any other cause whatsoever shall be deemed waived unless made in writing and received by Cardinal within thirty (30) days after completion of the applicable service. In no event shall Cardinal be liable for incidental or consequential damages, including, without limitation, business interruptions, loss of use, or loss of profits incurred by client, its subsidiaries, affiliates or successors arising out of or related to the performance of the services hereunder by Cardinal, regardless of whether such claim is based upon any of the above stated reasons or otherwise. Results relate only to the samples identified above. This report shall not be reproduced except in full with written approval of Cardinal Laboratories.

Celey D. Keine



### Analytical Results For:

DIAMONDBACK DISPOSAL SERVICE INC. JUSTIN ROBERTS P. O. BOX 2491 HOBBS NM, 88241

Fax To: (575) 392-9376

Received: 03/13/2025 Sampling Date: 03/12/2025

Reported: 03/19/2025 Sampling Type: Soil

Project Name: AREA 51 SWD SOUTH Sampling Condition: Cool & Intact
Project Number: LAR - 102 Sample Received By: Tamara Oldaker

Applyzod By: 14

Project Location: 32.74296, -103.541036

### Sample ID: H 12 @ SFC (H251487-12)

RTFY 8021R

Result	Reporting Limit	A b d						
	. 3	Analyzed	Method Blank	BS	% Recovery	True Value QC	RPD	Qualifier
< 0.050	0.050	03/13/2025	ND	1.93	96.4	2.00	6.31	
<0.050	0.050	03/13/2025	ND	1.97	98.4	2.00	6.73	
<0.050	0.050	03/13/2025	ND	2.22	111	2.00	10.3	
<0.150	0.150	03/13/2025	ND	6.82	114	6.00	11.2	
<0.300	0.300	03/13/2025	ND					
115	% 71.5-13	4						
mg,	/kg	Analyzed By: AC						
Result	Reporting Limit	Analyzed	Method Blank	BS	% Recovery	True Value QC	RPD	Qualifier
32.0	16.0	03/13/2025	ND	384	96.0	400	8.00	
mg,	/kg	Analyzed By: MS						
Result	Reporting Limit	Analyzed	Method Blank	BS	% Recovery	True Value QC	RPD	Qualifier
<10.0	10.0	03/14/2025	ND	200	100	200	6.00	
<10.0	10.0	03/14/2025	ND	189	94.4	200	4.45	
<10.0	10.0	03/14/2025	ND					
79.3	% 44.4-14	5						
86.8	% 40.6-15	3						
	<0.050 <0.050 <0.050 <0.150 <0.300  115 9  Result 32.0  mg/  Result <10.0 <10.0 <79.3	<0.050 <0.050 <0.050 <0.150 <0.300 115 % 71.5-13 mg/kg Result Reporting Limit 32.0 16.0 mg/kg Result Reporting Limit <10.0 10.0 <10.0 10.0 <10.0 <10.0 <10.0 <10.0 <10.0 <10.0 <10.0 <10.0 <10.0 <10.0 <10.0 <10.0 <10.0 <10.0 <10.0 <10.0 <10.0 <10.0 <10.0 <10.0 <10.0 <10.0 <10.0 <10.0 <10.0 <10.0 <10.0 <10.0 <10.0 <10.0 <10.0 <10.0 <10.0 <10.0 <10.0 <10.0 <10.0 <10.0 <10.0 <10.0 <10.0 <10.0 <10.0 <10.0 <10.0 <10.0 <10.0 <10.0 <10.0 <10.0 <10.0 <10.0 <10.0 <10.0 <10.0 <10.0 <10.0 <10.0 <10.0 <10.0 <10.0 <10.0 <10.0 <10.0 <10.0 <10.0 <10.0 <10.0 <10.0 <10.0 <10.0 <10.0 <10.0 <10.0 <10.0 <10.0 <10.0 <10.0 <10.0 <10.0 <10.0 <10.0 <10.0 <10.0 <10.0 <10.0 <10.0 <10.0 <10.0 <10.0 <10.0 <10.0 <10.0 <10.0 <10.0 <10.0 <10.0 <10.0 <10.0 <10.0 <10.0 <10.0 <10.0 <10.0 <10.0 <10.0 <10.0 <10.0 <10.0 <10.0 <10.0 <10.0 <10.0 <10.0 <10.0 <10.0 <10.0 <10.0 <10.0 <10.0 <10.0 <10.0 <10.0 <10.0 <10.0 <10.0 <10.0 <10.0 <10.0 <10.0 <10.0 <10.0 <10.0 <10.0 <10.0 <10.0 <1	<0.050	<0.050	<0.050	<0.050	<0.050	<0.050

Cardinal Laboratories \*=Accredited Analyte

PLEASE NOTE: Liability and Damages. Cardinal's liability and client's exclusive remedy for any claim arising, whether based in contract or tort, shall be limited to the amount paid by client for analyses. All claims, including those for negligence and any other cause whistoever shall be deemed waived unless made in writing and received by Cardinal within thirty (30) days after completion of the applicable service. In no event shall Cardinal be liable for incidental or consequential damages, including, without limitation, business interruptions, loss of use, or loss of profits incurred by client, its subsidiaries, affiliates or successors arising out of or related to the performance of the services hereunder by Cardinal, regardless of whether such claim is based upon any of the above stated reasons or otherwise. Results relate only to the samples identified above. This report shall not be reproduced except in full with written approval of Cardinal Laboratories.

Celey D. Keene



### Analytical Results For:

DIAMONDBACK DISPOSAL SERVICE INC. JUSTIN ROBERTS P. O. BOX 2491

HOBBS NM, 88241

Fax To: (575) 392-9376

Received: 03/13/2025 Sampling Date: 03/12/2025

Reported: 03/19/2025 Sampling Type: Soil

Project Name: AREA 51 SWD SOUTH Sampling Condition: Cool & Intact Tamara Oldaker Project Number: LAR - 102 Sample Received By:

Project Location: 32.74296, -103.541036

### Sample ID: H 13 @ SFC (H251487-13)

BTEX 8021B	mg/kg		Analyzed By: JH						
Analyte	Result	Reporting Limit	Analyzed	Method Blank	BS % Recover	% Recovery	y True Value QC	RPD	Qualifier
Benzene*	<0.050	0.050	03/13/2025	ND	1.93	96.4	2.00	6.31	
Toluene*	<0.050	0.050	03/13/2025	ND	1.97	98.4	2.00	6.73	
Ethylbenzene*	<0.050	0.050	03/13/2025	ND	2.22	111	2.00	10.3	
Total Xylenes*	<0.150	0.150	03/13/2025	ND	6.82	114	6.00	11.2	
Total BTEX	<0.300	0.300	03/13/2025	ND					
Surrogate: 4-Bromofluorobenzene (PID	112	% 71.5-13	4						
Chloride, SM4500Cl-B	mg/kg		Analyzed By: AC						
Analyte	Result	Reporting Limit	Analyzed	Method Blank	BS	% Recovery	True Value QC	RPD	Qualifier
Chloride	16.0	16.0	03/13/2025	ND	384	96.0	400	8.00	
TPH 8015M	mg,	/kg	Analyzed By: MS						
Analyte	Result	Reporting Limit	Analyzed	Method Blank	BS	% Recovery	True Value QC	RPD	Qualifier
GRO C6-C10*	<10.0	10.0	03/14/2025	ND	200	100	200	6.00	
DRO >C10-C28*	39.1	10.0	03/14/2025	ND	189	94.4	200	4.45	
EXT DRO >C28-C36	35.4	10.0	03/14/2025	ND					
Surrogate: 1-Chlorooctane	71.3	% 44.4-14	15						
Surrogate: 1-Chlorooctadecane	68.7	% 40.6-15	3						

Cardinal Laboratories \*=Accredited Analyte

PLEASE NOTE: Liability and Damages. Cardinal's liability and client's exclusive remedy for any claim arising, whether based in contract or tort, shall be limited to the amount paid by client for analyses. All claims, including those for negligence and any other cause whatsoever shall be deemed waived unless made in writing and received by Cardinal within thirty (30) days after completion of the applicable service. In no event shall Cardinal be liable for incidental or consequential damages, including, without limitation, business interruptions, loss of use, or loss of profits incurred by client, its subsidiaries, affiliates or successors arising out of or related to the performance of the services hereunder by Cardinal, regardless of whether such claim is based upon any of the above stated reasons or otherwise. Results relate only to the samples identified above. This report shall not be reproduced except in full with written approval of Cardinal Laboratories.

Celey D. Keine



### Analytical Results For:

DIAMONDBACK DISPOSAL SERVICE INC.
JUSTIN ROBERTS
P. O. BOX 2491

HOBBS NM, 88241

Fax To: (575) 392-9376

Received: 03/13/2025 Sampling Date: 03/12/2025

Reported: 03/19/2025 Sampling Type: Soil

Project Name: AREA 51 SWD SOUTH Sampling Condition: Cool & Intact
Project Number: LAR - 102 Sample Received By: Tamara Oldaker

Project Location: 32.74296, -103.541036

### Sample ID: H 14 @ SFC (H251487-14)

BTEX 8021B	mg/kg		Analyzed By: JH						
Analyte	Result	Reporting Limit	Analyzed	Method Blank	BS	% Recovery	True Value QC	RPD	Qualifier
Benzene*	<0.050	0.050	03/13/2025	ND	1.93	96.4	2.00	6.31	
Toluene*	<0.050	0.050	03/13/2025	ND	1.97	98.4	2.00	6.73	
Ethylbenzene*	<0.050	0.050	03/13/2025	ND	2.22	111	2.00	10.3	
Total Xylenes*	<0.150	0.150	03/13/2025	ND	6.82	114	6.00	11.2	
Total BTEX	<0.300	0.300	03/13/2025	ND					
Surrogate: 4-Bromofluorobenzene (PID	116	% 71.5-13	4						
Chloride, SM4500Cl-B	mg,	/kg	Analyzed By: AC						
Analyte	Result	Reporting Limit	Analyzed	Method Blank	BS	% Recovery	True Value QC	RPD	Qualifier
Chloride	64.0	16.0	03/13/2025	ND	384	96.0	400	8.00	
TPH 8015M	mg,	/kg	Analyze	d By: MS					
Analyte	Result	Reporting Limit	Analyzed	Method Blank	BS	% Recovery	True Value QC	RPD	Qualifier
GRO C6-C10*	<10.0	10.0	03/14/2025	ND	200	100	200	6.00	
DRO >C10-C28*	<10.0	10.0	03/14/2025	ND	189	94.4	200	4.45	
EXT DRO >C28-C36	<10.0	10.0	03/14/2025	ND					
Surrogate: 1-Chlorooctane	83.5	% 44.4-14	15						
Surrogate: 1-Chlorooctadecane	79.9	% 40.6-15	3						

Cardinal Laboratories \*=Accredited Analyte

PLEASE NOTE: Liability and Damages. Cardinal's liability and client's exclusive remedy for any claim arising, whether based in contract or tort, shall be limited to the amount paid by client for analyses. All claims, including those for negligence and any other cause whistoever shall be deemed waived unless made in writing and received by Cardinal within thirty (30) days after completion of the applicable service. In no event shall Cardinal be liable for incidental or consequential damages, including, without limitation, business interruptions, loss of use, or loss of profits incurred by client, its subsidiaries, affiliates or successors arising out of or related to the performance of the services hereunder by Cardinal, regardless of whether such claim is based upon any of the above stated reasons or otherwise. Results related only to the samples identified above. This report shall not be reproduced except in full with written approval of Cardinal Laboratories.

Celeg D. Freene



### Analytical Results For:

DIAMONDBACK DISPOSAL SERVICE INC. JUSTIN ROBERTS P. O. BOX 2491 HOBBS NM, 88241

Fax To: (575) 392-9376

Received: 03/13/2025 Sampling Date: 03/12/2025

Reported: 03/19/2025 Sampling Type: Soil

Project Name: AREA 51 SWD SOUTH Sampling Condition: Cool & Intact
Project Number: LAR - 102 Sample Received By: Tamara Oldaker

Applyzod By: 14

Project Location: 32.74296, -103.541036

### Sample ID: H 15 @ SFC (H251487-15)

RTFY 8021R

BIEX 8021B	тд/кд		Analyzed By: JH						
Analyte	Result	Reporting Limit	Analyzed	Method Blank	BS	% Recovery	True Value QC	RPD	Qualifier
Benzene*	<0.050	0.050	03/13/2025	ND	1.93	96.4	2.00	6.31	
Toluene*	<0.050	0.050	03/13/2025	ND	1.97	98.4	2.00	6.73	
Ethylbenzene*	<0.050	0.050	03/13/2025	ND	2.22	111	2.00	10.3	
Total Xylenes*	<0.150	0.150	03/13/2025	ND	6.82	114	6.00	11.2	
Total BTEX	<0.300	0.300	03/13/2025	ND					
Surrogate: 4-Bromofluorobenzene (PID	115 % 71.5-13		4						
Chloride, SM4500CI-B	mg,	/kg	Analyzed By: AC						
Analyte	Result	Reporting Limit	Analyzed	Method Blank	BS	% Recovery	True Value QC	RPD	Qualifier
Chloride	32.0	16.0	03/13/2025	ND	384	96.0	400	8.00	
TPH 8015M	mg	/kg	Analyzed By: MS						
Analyte	Result	Reporting Limit	Analyzed	Method Blank	BS	% Recovery	True Value QC	RPD	Qualifier
GRO C6-C10*	<10.0	10.0	03/14/2025	ND	200	100	200	6.00	
DRO >C10-C28*	<10.0	10.0	03/14/2025	ND	189	94.4	200	4.45	
EXT DRO >C28-C36	<10.0	10.0	03/14/2025	ND					
Surrogate: 1-Chlorooctane	79.8	% 44.4-14	5						
Surrogate: 1-Chlorooctadecane	83.1	% 40.6-15	3						

Cardinal Laboratories \*=Accredited Analyte

PLEASE NOTE: Liability and Damages. Cardinal's liability and client's exclusive remedy for any claim arising, whether based in contract or tort, shall be limited to the amount paid by client for analyses. All claims, including those for negligence and any other cause whistoever shall be deemed waived unless made in writing and received by Cardinal within thirty (30) days after completion of the applicable service. In no event shall Cardinal be liable for incidental or consequential damages, including, without limitation, business interruptions, loss of use, or loss of profits incurred by client, its subsidiaries, affiliates or successors arising out of or related to the performance of the services hereunder by Cardinal, regardless of whether such claim is based upon any of the above stated reasons or otherwise. Results relate only to the samples identified above. This report shall not be reproduced except in full with written approval of Cardinal Laboratories.

Celeg & Keine



### Analytical Results For:

DIAMONDBACK DISPOSAL SERVICE INC. JUSTIN ROBERTS P. O. BOX 2491 HOBBS NM, 88241

Fax To: (575) 392-9376

Received: 03/13/2025 Sampling Date: 03/12/2025

Reported: 03/19/2025 Sampling Type: Soil

Project Name: AREA 51 SWD SOUTH Sampling Condition: Cool & Intact
Project Number: LAR - 102 Sample Received By: Tamara Oldaker

Project Location: 32.74296, -103.541036

### Sample ID: H 16 @ SFC (H251487-16)

BTEX 8021B	mg/kg		Analyzed By: JH						
Analyte	Result	Reporting Limit	Analyzed	Method Blank	BS	% Recovery	True Value QC	RPD	Qualifier
Benzene*	<0.050	0.050	03/13/2025	ND	1.93	96.4	2.00	6.31	
Toluene*	<0.050	0.050	03/13/2025	ND	1.97	98.4	2.00	6.73	
Ethylbenzene*	<0.050	0.050	03/13/2025	ND	2.22	111	2.00	10.3	
Total Xylenes*	<0.150	0.150	03/13/2025	ND	6.82	114	6.00	11.2	
Total BTEX	<0.300	0.300	03/13/2025	ND					
Surrogate: 4-Bromofluorobenzene (PID	111	% 71.5-13	4						
Chloride, SM4500CI-B	mg,	/kg	Analyzed By: AC						
Analyte	Result	Reporting Limit	Analyzed	Method Blank	BS	% Recovery	True Value QC	RPD	Qualifier
Chloride	32.0	16.0	03/13/2025	ND	384	96.0	400	8.00	
TPH 8015M	mg,	/kg	Analyzed By: MS						
Analyte	Result	Reporting Limit	Analyzed	Method Blank	BS	% Recovery	True Value QC	RPD	Qualifier
GRO C6-C10*	<10.0	10.0	03/14/2025	ND	200	100	200	6.00	
DRO >C10-C28*	<10.0	10.0	03/14/2025	ND	189	94.4	200	4.45	
EXT DRO >C28-C36	<10.0	10.0	03/14/2025	ND					
Surrogate: 1-Chlorooctane	77.9	% 44.4-14	15						
Surrogate: 1-Chlorooctadecane	74.8	% 40.6-15	3						

### Cardinal Laboratories \*=Accredited Analyte

PLEASE NOTE: Liability and Damages. Cardinal's liability and client's exclusive remedy for any claim arising, whether based in contract or tort, shall be limited to the amount paid by client for analyses. All claims, including those for negligence and any other cause whistoever shall be deemed waived unless made in writing and received by Cardinal within thirty (30) days after completion of the applicable service. In no event shall Cardinal be liable for incidental or consequential damages, including, without limitation, business interruptions, loss of use, or loss of profits incurred by client, its subsidiaries, affiliates or successors arising out of or related to the performance of the services hereunder by Cardinal, regardless of whether such claim is based upon any of the above stated reasons or otherwise. Results relate only to the samples identified above. This report shall not be reproduced except in full with written approval of Cardinal Laboratories.

Celey D. Keine



### Analytical Results For:

DIAMONDBACK DISPOSAL SERVICE INC. JUSTIN ROBERTS P. O. BOX 2491

HOBBS NM, 88241

Fax To: (575) 392-9376

Received: 03/13/2025 Sampling Date: 03/12/2025

Reported: 03/19/2025 Sampling Type: Soil

Project Name: AREA 51 SWD SOUTH Sampling Condition: Cool & Intact
Project Number: LAR - 102 Sample Received By: Tamara Oldaker

Project Location: 32.74296, -103.541036

### Sample ID: SP 1 @ SFC (H251487-17)

BTEX 8021B	mg/kg		Analyzed By: JH						
Analyte	Result	Reporting Limit	Analyzed	Method Blank	BS	% Recovery	True Value QC	RPD	Qualifier
Benzene*	0.133	0.050	03/13/2025	ND	1.93	96.4	2.00	6.31	
Toluene*	0.351	0.050	03/13/2025	ND	1.97	98.4	2.00	6.73	
Ethylbenzene*	0.233	0.050	03/13/2025	ND	2.22	111	2.00	10.3	
Total Xylenes*	0.437	0.150	03/13/2025	ND	6.82	114	6.00	11.2	
Total BTEX	1.15	0.300	03/13/2025	ND					
Surrogate: 4-Bromofluorobenzene (PID	116 % 71.5-13		4						
Chloride, SM4500CI-B	mg	/kg	Analyzed By: AC						
Analyte	Result	Reporting Limit	Analyzed	Method Blank	BS	% Recovery	True Value QC	RPD	Qualifier
Chloride	61600	16.0	03/13/2025	ND	384	96.0	400	8.00	
TPH 8015M	mg	/kg	Analyzed By: MS						
Analyte	Result	Reporting Limit	Analyzed	Method Blank	BS	% Recovery	True Value QC	RPD	Qualifier
GRO C6-C10*	<10.0	10.0	03/14/2025	ND	200	100	200	6.00	
DRO >C10-C28*	63.2	10.0	03/14/2025	ND	189	94.4	200	4.45	
EXT DRO >C28-C36	21.7	10.0	03/14/2025	ND					
Surrogate: 1-Chlorooctane	84.6	% 44.4-14	15						
Surrogate: 1-Chlorooctadecane	84.1	% 40.6-15	3						

Cardinal Laboratories \*=Accredited Analyte

PLEASE NOTE: Liability and Damages. Cardinal's liability and client's exclusive remedy for any claim arising, whether based in contract or tort, shall be limited to the amount paid by client for analyses. All claims, including those for negligence and any other cause whistoever shall be deemed waived unless made in writing and received by Cardinal within thirty (30) days after completion of the applicable service. In no event shall Cardinal be liable for incidental or consequential damages, including, without limitation, business interruptions, loss of use, or loss of profits incurred by client, its subsidiaries, affiliates or successors arising out of or related to the performance of the services hereunder by Cardinal, regardless of whether such claim is based upon any of the above stated reasons or otherwise. Results relate only to the samples identified above. This report shall not be reproduced except in full with written approval of Cardinal Laboratories.

Celeg D. Kreens



# Analytical Results For:

DIAMONDBACK DISPOSAL SERVICE INC. JUSTIN ROBERTS P. O. BOX 2491 HOBBS NM, 88241

Fax To: (575) 392-9376

Received: 03/13/2025 Sampling Date: 03/12/2025

Reported: 03/19/2025 Sampling Type: Soil

Project Name: AREA 51 SWD SOUTH Sampling Condition: Cool & Intact
Project Number: LAR - 102 Sample Received By: Tamara Oldaker

Analyzed By: JH

Project Location: 32.74296, -103.541036

mg/kg

### Sample ID: SP 2 @ SFC (H251487-18)

BTEX 8021B

	<u> </u>			. ,					
Analyte	Result	Reporting Limit	Analyzed	Method Blank	BS	% Recovery	True Value QC	RPD	Qualifier
Benzene*	0.075	0.050	03/14/2025	ND	1.93	96.4	2.00	6.31	
Toluene*	0.107	0.050	03/14/2025	ND	1.97	98.4	2.00	6.73	
Ethylbenzene*	< 0.050	0.050	03/14/2025	ND	2.22	111	2.00	10.3	
Total Xylenes*	<0.150	0.150	03/14/2025	ND	6.82	114	6.00	11.2	
Total BTEX	<0.300	0.300	03/14/2025	ND					
Surrogate: 4-Bromofluorobenzene (PID	116	% 71.5-13	4						
Chloride, SM4500CI-B	mg	/kg	Analyze	d By: AC					
Analyte	Result	Reporting Limit	Analyzed	Method Blank	BS	% Recovery	True Value QC	RPD	Qualifier
Chloride	28000	16.0	03/13/2025	ND	384	96.0	400	8.00	
TPH 8015M	mg	/kg	Analyze	d By: MS					
Analyte	Result	Reporting Limit	Analyzed	Method Blank	BS	% Recovery	True Value QC	RPD	Qualifier
GRO C6-C10*	<10.0	10.0	03/14/2025	ND	200	100	200	6.00	
DRO >C10-C28*	<10.0	10.0	03/14/2025	ND	189	94.4	200	4.45	
EXT DRO >C28-C36	<10.0	10.0	03/14/2025	ND					
Surrogate: 1-Chlorooctane	68.4	% 44.4-14	5						
Surrogate: 1-Chlorooctadecane	79.2	% 40.6-15	3						

# Cardinal Laboratories \*=Accredited Analyte

PLEASE NOTE: Liability and Damages. Cardinal's liability and client's exclusive remedy for any claim arising, whether based in contract or tort, shall be limited to the amount paid by client for analyses. All claims, including those for negligence and any other cause whistoever shall be deemed waived unless made in writing and received by Cardinal within thirty (30) days after completion of the applicable service. In no event shall Cardinal be liable for incidental or consequential damages, including, without limitation, business interruptions, loss of use, or loss of profits incurred by client, its subsidiaries, affiliates or successors arising out of or related to the performance of the services hereunder by Cardinal, regardless of whether such claim is based upon any of the above stated reasons or otherwise. Results related only to the samples identified above. This report shall not be reproduced except in full with written approval of Cardinal Laboratories.

Celeg D. Freene



### Analytical Results For:

DIAMONDBACK DISPOSAL SERVICE INC.
JUSTIN ROBERTS
P. O. BOX 2491

HOBBS NM, 88241

Fax To: (575) 392-9376

Received: 03/13/2025 Sampling Date: 03/12/2025

Reported: 03/19/2025 Sampling Type: Soil

Project Name: AREA 51 SWD SOUTH Sampling Condition: Cool & Intact
Project Number: LAR - 102 Sample Received By: Tamara Oldaker

Applyzod By: 14

Project Location: 32.74296, -103.541036

### Sample ID: SP 4 @ SFC (H251487-19)

RTFY 8021R

BIEX 8021B	mg	/ <b>kg</b>	Anaiyze	a By: JH					
Analyte	Result	Reporting Limit	Analyzed	Method Blank	BS	% Recovery	True Value QC	RPD	Qualifier
Benzene*	<0.050	0.050	03/14/2025	ND	1.93	96.4	2.00	6.31	
Toluene*	<0.050	0.050	03/14/2025	ND	1.97	98.4	2.00	6.73	
Ethylbenzene*	<0.050	0.050	03/14/2025	ND	2.22	111	2.00	10.3	
Total Xylenes*	<0.150	0.150	03/14/2025	ND	6.82	114	6.00	11.2	
Total BTEX	<0.300	0.300	03/14/2025	ND					
Surrogate: 4-Bromofluorobenzene (PID	120	% 71.5-13	4						
Chloride, SM4500CI-B	mg,	/kg	Analyze	d By: AC					
Analyte	Result	Reporting Limit	Analyzed	Method Blank	BS	% Recovery	True Value QC	RPD	Qualifier
Chloride	128	16.0	03/13/2025	ND	384	96.0	400	8.00	
TPH 8015M	mg	/kg	Analyze	d By: MS					
Analyte	Result	Reporting Limit	Analyzed	Method Blank	BS	% Recovery	True Value QC	RPD	Qualifier
GRO C6-C10*	<10.0	10.0	03/14/2025	ND	200	100	200	6.00	
DRO >C10-C28*	<10.0	10.0	03/14/2025	ND	189	94.4	200	4.45	
EXT DRO >C28-C36	<10.0	10.0	03/14/2025	ND					
Surrogate: 1-Chlorooctane	82.7	% 44.4-14	5						
Surrogate: 1-Chlorooctadecane	79.9	% 40.6-15	3						

Cardinal Laboratories \*=Accredited Analyte

PLEASE NOTE: Liability and Damages. Cardinal's liability and client's exclusive remedy for any claim arising, whether based in contract or tort, shall be limited to the amount paid by client for analyses. All claims, including those for negligence and any other cause whistoever shall be deemed waived unless made in writing and received by Cardinal within thirty (30) days after completion of the applicable service. In no event shall Cardinal be liable for incidental or consequential damages, including, without limitation, business interruptions, loss of use, or loss of profits incurred by client, its subsidiaries, affiliates or successors arising out of or related to the performance of the services hereunder by Cardinal, regardless of whether such claim is based upon any of the above stated reasons or otherwise. Results relate only to the samples identified above. This report shall not be reproduced except in full with written approval of Cardinal Laboratories.

Celey D. Keene



### Analytical Results For:

DIAMONDBACK DISPOSAL SERVICE INC. JUSTIN ROBERTS P. O. BOX 2491 HOBBS NM, 88241

Fax To: (575) 392-9376

Received: 03/13/2025 Sampling Date: 03/12/2025

Reported: 03/19/2025 Sampling Type: Soil

Project Name: AREA 51 SWD SOUTH Sampling Condition: Cool & Intact Sample Received By: Project Number: LAR - 102 Tamara Oldaker

Analyzed By: JH

Project Location: 32.74296, -103.541036

mg/kg

### Sample ID: SP 4 @ 1' (H251487-20)

BTEX 8021B

	<u> </u>			. ,					
Analyte	Result	Reporting Limit	Analyzed	Method Blank	BS	% Recovery	True Value QC	RPD	Qualifier
Benzene*	<0.050	0.050	03/14/2025	ND	1.93	96.4	2.00	6.31	
Toluene*	<0.050	0.050	03/14/2025	ND	1.97	98.4	2.00	6.73	
Ethylbenzene*	<0.050	0.050	03/14/2025	ND	2.22	111	2.00	10.3	
Total Xylenes*	<0.150	0.150	03/14/2025	ND	6.82	114	6.00	11.2	
Total BTEX	<0.300	0.300	03/14/2025	ND					
Surrogate: 4-Bromofluorobenzene (PID	113	% 71.5-13	4						
Chloride, SM4500CI-B	mg,	/kg	Analyze	d By: AC					
Analyte	Result	Reporting Limit	Analyzed	Method Blank	BS	% Recovery	True Value QC	RPD	Qualifier
Chloride	64.0	16.0	03/13/2025	ND	384	96.0	400	8.00	
TPH 8015M	mg	/kg	Analyze	d By: MS					
Analyte	Result	Reporting Limit	Analyzed	Method Blank	BS	% Recovery	True Value QC	RPD	Qualifier
GRO C6-C10*	<10.0	10.0	03/14/2025	ND	200	100	200	6.00	
DRO >C10-C28*	<10.0	10.0	03/14/2025	ND	189	94.4	200	4.45	
EXT DRO >C28-C36	<10.0	10.0	03/14/2025	ND					
Surrogate: 1-Chlorooctane	88.2	% 44.4-14	5						
Surrogate: 1-Chlorooctadecane	84.3	% 40.6-15	3						

### Cardinal Laboratories \*=Accredited Analyte

PLEASE NOTE: Liability and Damages. Cardinal's liability and client's exclusive remedy for any claim arising, whether based in contract or tort, shall be limited to the amount paid by client for analyses. All claims, including those for negligence and any other cause whatsoever shall be deemed waived unless made in writing and received by Cardinal within thirty (30) days after completion of the applicable service. In no event shall Cardinal be liable for incidental or consequential damages, including, without limitation, business interruptions, loss of use, or loss of profits incurred by client, its subsidiaries, affiliates or successors arising out of or related to the performance of the services hereunder by Cardinal, regardless of whether such claim is based upon any of the above stated reasons or otherwise. Results relate only to the samples identified above. This report shall not be reproduced except in full with written approval of Cardinal Laboratories.

Celey D. Keine



# **Notes and Definitions**

QM-07	The spike recovery was outside acceptance limits for the MS and/or MSD. The batch was accepted based on acceptable LCS recovery.
BS-3	Blank spike recovery outside of lab established statistical limits, but still within method limits. Data is not adversely affected.
BS1	Blank spike recovery above laboratory acceptance criteria. Results for analyte potentially biased high.
ND	Analyte NOT DETECTED at or above the reporting limit
RPD	Relative Percent Difference
**	Samples not received at proper temperature of 6°C or below.
***	Insufficient time to reach temperature.
-	Chloride by SM4500Cl-B does not require samples be received at or below 6°C

Samples reported on an as received basis (wet) unless otherwise noted on report

Cardinal Laboratories \*=Accredited Analyte

PLEASE NOTE: Liability and Damages. Cardinal's liability and client's exclusive remedy for any claim arising, whether based in contract or tort, shall be limited to the amount paid by client for analyses. All claims, including those for negligence and any other cause whistoever shall be deemed waived unless made in writing and received by Cardinal within thirty (30) days after completion of the applicable service. In no event shall Cardinal be liable for incidental or consequential damages, including, without limitation, business interruptions, loss of use, or loss of profits incurred by client; is subsidiaries, affiliates or successors arising out of or related to the performance of the services hereunder by Cardinal, regardless of whether such claim is based upon any of the above stated reasons or otherwise. Results relate only to the samples identified above. This report shall not be reproduced except in full with written approval of Cardinal Laboratories.

Celeg D. Freene

101 East Marland, Hobbs, NM 88240 (575) 393-2326 FAX (575) 393-2476

# CHAIN-OF-CUSTODY AND ANALYSIS REQUEST

Company Name: DiamondBack Disposals	nondBack Disposals										BI	BILL TO					ANAL	ANALYSIS REQUEST	REC	)JES	ĭ								
Project Manager: Justin Roberts	tin Roberts							,	P.O. #:	#				┪	=			┪	7	$\dashv$		٦	$\dashv$	-		$\exists$	$\dashv$		$\dashv$
Address: 2525 NW County RD	ounty RD								Con	pan	y: La	Company: Lario Oil & Gas Company	Company	_						_									
City: Hobbs	State:	NM ZIP: 88240							Attn	Attn: Mark	구			_										_					
Phone #: (575)-392-9996	996								Add	Address:	"					1				_							_		_
Project #:	LAR-102								City:	"				_				I)		_				_			_		
Project Name:	Area 51 SWD South								State:	e.		Zip:		_									_	_					
Project Location:	32.74296, -103.541036			- 1	-1		1		Pho	Phone #:								T					_	_					
Sampler Name:	Josh James								Fax #:	#				_		,		L											
FOR LAB USE ONLY				Н		MA	MATRIX		P	PRESERV.	ERV.	SAMPLING	G	Н										_			_		
Lab I.D.			MP.	, ,	_	Н			ð.	-								O H	z.								3		11
	Sample I.D.	,	B OR (C)C	NTAINERS INDWATER	orposecono vonesco.	EWATER		GE	R : BASE:	COOL <									R 0										
L841SBH				300000		SOIL	OIL	SLUD	OTHE		OTHE	DATE	TIME	_	CL	TPH I	BTEX	-	13										
	HI @ sfc		89			×						3/12/25	9:20 AM	х		x x		-		_				_			$\dashv$		
.د0	H2 @ sfc		αo	_	_	×				×	-	3/12/25	9:22 AM	×		x x								_					
ردن	H3 @ sfc		ac a			×				×		3/12/25	9:24 AM	×		x											-		
+	H4 @ sfc		go 1		_	×		,	-	×		3/12/25	9:26 AM	×		x				_				-			-	-	
Q	H5 @ sfc		QQ.	_	$\vdash$	×			-	×		3/12/25	9:28 AM	×		х										Г	-		
6	H6@sfc		80		_	×			L	×		3/12/25	9:30 AM	×		х											_		
۷	H7 @ sfc		80		_	×				×		3/12/25	9:32 AM	×		x x							_				-		
8	H8 @ sfc		80	-		×			H	×		3/12/25	9:34 AM	×		x x											Н		
9	H9 @ sfc		60		_	×			_	×	6.1	3/12/25	9:36 AM	×		x x								_					
			go.		_	×			_	×			9:38 AM	×		х				_			$\vdash$	-			$\vdash$		
cable service. In no event shall the or successors arising out of	ISE NOTE: Liabily and Daminges. Cerdinal is liability and client's exclusive revisely for any salar stand whether desend nomed of tor, shall be amount pad by the client for the analyses. All claims including the client is no event shall Cardinal be liable for incidental or consequental damages, including without limitation, business interruptions, loss of use, or loss of profits incurred by client, its subsidiaries in the performance of services hereunder by Cardinal, regardless of whether such claim is based upon any of the above stated reasons or otherwise.	wedy for any claim arising windfier based in contract or fort, shall be initiated to the sequential damages, iniciuding without limitation, business interruptions, i se hereunder by Cardinal, regardless of whether such claim is based up	nitation, but whether s	ort, shall usiness uch clai	interrup m is bar	tions, to sed upon	ss of us	of use, or loss ny of the above	e clent is of pn we stat	sent for the of profits income stated reas	analyses surred by ons or of	<ul> <li>All claims including those for ne y client, its subsidiaries, otherwise.</li> </ul>	lose for negligence a	and any	other ca	gigence and any other cause whatsoever shall be deemed walved unless made in writing and received by Cardinal within 30 days after completion of the	shall be d	eemed waive	d unless	made in	Buggan	and reco	sived by	Cardinal	within 30	days at	ter com	pletion o	of the
2025 Finquished By:	Burer	Time:904	Received By:	ved	lo à		The same	A	(II)	de	10	R	Verbal Result: □ Yes □ No   Add'l Phone #:   All Results are emailed. Please provide Email address: environmental@diamondbacknm.com	It:	□ Ye	S □ No Please p	ovide	Email ad	Add	'l Pho	ne #:	ental	@dian	nondb	acknr	n.com			
4/ linquished By:		Date:	Received By:	ved	By:					30			REMARKS:				1												
Silvered By: (Circle One) Simpler - UPS - Bus - Other:		Observed Temp. °C 3.6 Corrected Temp. °C 3.6	se		Com	Sample Condition Cool Intact	tact	lion	^	1	CHECK (Init	CHECKED BY: (Initials)	Turnaround Time: Rush Thermometer I	#1 Coo St	andard Intac	Standard Bacteria (only) Sample Condition Cool Infact - Observed temp. C	derla (on)	y) Sample Co	ondition	j l		Í							
ceivo				_	1				$\vdash$				Correction Factor 10.	23	35	8/13	25	1			ON ON		Correcte	Corrected Temp. *C	ď				
Re FORM-006 R 3.2 10/07/21	+	Cardinal cannot accent verhal channes Please	2000	D	0360	email channes to celev ke	3	ange	1	000	v ko	ana@cardinall	ahenm com																

Page 23 of 24

# CHAIN-OF-CUSTODY AND ANALYSIS REQUEST

Relinquished By: In a event shall Cardinal be liable for incidental or consequential sets or successors arising out of or related to the performance of services here Sampler Name: Project Location: Project Name: Phone #: (575)-392-9996 City: Hobbs Project Manager: Justin Roberts Company Name: DiamondBack Disposals Lab I.D. Project #: Address: 2525 NW County RD 表の「み」 5 y 0 5 2 SP4 @ 1" SP4 @ sfc SP2 @ sfc SPI @ sfc H16 @ sfc H14 @ sfc H13 @ sfc H12 @ sfc H15 @ sfc H11 @ sfc 32.74296, -103.541036 Area 51 SWD South LAR-102 Josh James Sample I.D. 101 East Marland, Hobbs, NM 88240 (575) 393-2326 FAX (575) 393-2476 State: X ZIP: 88240 (G)RAB OR (C)OMP WASTEWATER SOIL MATRIX OIL SLUDGE OTHER Fax #: State: City: P.O. #: Company: Lario Oil & Gas Company Phone #: Address: Attn: Mark ACID/BASE: PRESERV. ICE / COOL BILL TO OTHER 3/12/25 3/12/25 3/12/25 3/12/25 3/12/25 3/12/25 3/12/25 3/12/25 3/12/25 3/12/25 Zip: DATE SAMPLING 9:50 AM 10:36 AM x 9:48 AM 9:46 AM 9:44 AM 9:42 AM 9:40 AM 10:34 AM x 10:32 AM 10:30 AM x TIME CL TPH EXT BTEX ANALYSIS REQUEST LLCE ICT MROZ

† Cardinal cannot accept verbal changes. Please email changes to celey.keene@cardinallabsnm.com

Divered By: (Circle One)

Ompler - UPS - Bus - Other:

FORM-006 R 3.2 10/07/21

Observed Temp. °C Corrected Temp. °C

300

Sample Condition Cool Intact

CHECKED BY:

(Initials)

Standard Cool Intact V Observe

3 13 25

| No | No

Correction Factor +0,30

ON ON ON

FORM-006 R 3.2 10/07/21

4/9/2025

O Pullemin 3-13-2S

Received By

 Verbal Result:
 □ Yes
 □ No
 Add'I Phone #:

 All Results are emailed. Please provide Email address: environmental@diamondbacknm.com

Received By:

REMARKS:

Released to Imaging: 4/23/2025 3:29:24

Page 24 of 24



March 19, 2025

JUSTIN ROBERTS

DIAMONDBACK DISPOSAL SERVICE INC.

P. O. BOX 2491

HOBBS, NM 88241

RE: AREA 51 SWD SOUTH

Enclosed are the results of analyses for samples received by the laboratory on 03/13/25 16:39.

Cardinal Laboratories is accredited through Texas NELAP under certificate number TX-C24-00112. Accreditation applies to drinking water, non-potable water and solid and chemical materials. All accredited analytes are denoted by an asterisk (\*). For a complete list of accredited analytes and matrices visit the TCEQ website at <a href="https://www.tceq.texas.gov/field/ga/lab">www.tceq.texas.gov/field/ga/lab</a> accred certif.html.

Cardinal Laboratories is accreditated through the State of Colorado Department of Public Health and Environment for:

Method EPA 552.2 Haloacetic Acids (HAA-5)
Method EPA 524.2 Total Trihalomethanes (TTHM)
Method EPA 524.4 Regulated VOCs (V1, V2, V3)

Accreditation applies to public drinking water matrices.

Celey D. Keine

This report meets NELAP requirements and is made up of a cover page, analytical results, and a copy of the original chain-of-custody. If you have any questions concerning this report, please feel free to contact me.

Sincerely,

Celey D. Keene

Lab Director/Quality Manager



### Analytical Results For:

DIAMONDBACK DISPOSAL SERVICE INC. JUSTIN ROBERTS P. O. BOX 2491 HOBBS NM, 88241

Fax To: (575) 392-9376

Received: 03/13/2025 Sampling Date: 03/13/2025

Reported: 03/19/2025 Sampling Type: Soil

Project Name: AREA 51 SWD SOUTH Sampling Condition: Cool & Intact
Project Number: LAR - 102 Sample Received By: Alyssa Parras

Analyzed By: JH

Project Location: 32.74296, -103.541036

mg/kg

### Sample ID: SP 3 @ SFC (H251518-01)

BTEX 8021B

DILX OUZID	ilig	r kg	Allalyze	a by. 311					
Analyte	Result	Reporting Limit	Analyzed	Method Blank	BS	% Recovery	True Value QC	RPD	Qualifier
Benzene*	<0.050	0.050	03/15/2025	ND	1.89	94.4	2.00	8.44	
Toluene*	<0.050	0.050	03/15/2025	ND	1.96	98.1	2.00	4.70	
Ethylbenzene*	< 0.050	0.050	03/15/2025	ND	2.09	105	2.00	4.98	
Total Xylenes*	<0.150	0.150	03/15/2025	ND	6.07	101	6.00	6.42	
Total BTEX	<0.300	0.300	03/15/2025	ND					
Surrogate: 4-Bromofluorobenzene (PID	114	% 71.5-13	4						
Chloride, SM4500CI-B	mg	/kg	Analyze	ed By: HM					
Analyte	Result	Reporting Limit	Analyzed	Method Blank	BS	% Recovery	True Value QC	RPD	Qualifier
Chloride	10400	16.0	03/17/2025	ND	432	108	400	3.77	
TPH 8015M	mg	/kg	Analyze	ed By: MS					
Analyte	Result	Reporting Limit	Analyzed	Method Blank	BS	% Recovery	True Value QC	RPD	Qualifier
GRO C6-C10*	<10.0	10.0	03/16/2025	ND	195	97.6	200	0.332	
DRO >C10-C28*	<10.0	10.0	03/16/2025	ND	192	96.0	200	0.899	
EXT DRO >C28-C36	<10.0	10.0	03/16/2025	ND					
Surrogate: 1-Chlorooctane	95.4	% 44.4-14	5						
Surrogate: 1-Chlorooctadecane	90.4	% 40.6-15	3						

Cardinal Laboratories \*=Accredited Analyte

PLEASE NOTE: Liability and Damages. Cardinal's liability and client's exclusive remedy for any claim arising, whether based in contract or tort, shall be limited to the amount paid by client for analyses. All claims, including those for negligence and any other cause whistoever shall be deemed waived unless made in writing and received by Cardinal within thirty (30) days after completion of the applicable service. In no event shall Cardinal be liable for incidental or consequential damages, including, without limitation, business interruptions, loss of use, or loss of profits incurred by client, its subsidiaries, affiliates or successors arising out of or related to the performance of the services hereunder by Cardinal, regardless of whether such claim is based upon any of the above stated reasons or otherwise. Results related only to the samples identified above. This report shall not be reproduced except in full with written approval of Cardinal Laboratories.

Celey D. Keine



### Analytical Results For:

DIAMONDBACK DISPOSAL SERVICE INC.
JUSTIN ROBERTS
P. O. BOX 2491

HOBBS NM, 88241

Fax To: (575) 392-9376

Received: 03/13/2025 Sampling Date: 03/13/2025

Reported: 03/19/2025 Sampling Type: Soil

Project Name: AREA 51 SWD SOUTH Sampling Condition: Cool & Intact
Project Number: LAR - 102 Sample Received By: Alyssa Parras

Analyzed By: JH

Project Location: 32.74296, -103.541036

### Sample ID: SP 6 @ SFC (H251518-02)

BTEX 8021B

	9/	9	7	7 5					
Analyte	Result	Reporting Limit	Analyzed	Method Blank	BS	% Recovery	True Value QC	RPD	Qualifier
Benzene*	<0.050	0.050	03/15/2025	ND	1.89	94.4	2.00	8.44	
Toluene*	<0.050	0.050	03/15/2025	ND	1.96	98.1	2.00	4.70	
Ethylbenzene*	<0.050	0.050	03/15/2025	ND	2.09	105	2.00	4.98	
Total Xylenes*	<0.150	0.150	03/15/2025	ND	6.07	101	6.00	6.42	
Total BTEX	<0.300	0.300	03/15/2025	ND					
Surrogate: 4-Bromofluorobenzene (PID	113 9	% 71.5-13	4						
Chloride, SM4500Cl-B	mg,	/kg	Analyze	d By: HM					
Analyte	Result	Reporting Limit	Analyzed	Method Blank	BS	% Recovery	True Value QC	RPD	Qualifier
Chloride	18200	16.0	03/17/2025	ND	432	108	400	3.77	
TPH 8015M	mg,	/kg	Analyze	d By: MS					
Analyte	Result	Reporting Limit	Analyzed	Method Blank	BS	% Recovery	True Value QC	RPD	Qualifier
GRO C6-C10*	<10.0	10.0	03/16/2025	ND	195	97.6	200	0.332	
DRO >C10-C28*	<10.0	10.0	03/16/2025	ND	192	96.0	200	0.899	
EXT DRO >C28-C36	<10.0	10.0	03/16/2025	ND					
Surrogate: 1-Chlorooctane	88.2	% 44.4-14	5						
Surrogate: 1-Chlorooctadecane	82.9	% 40.6-15	3						

Cardinal Laboratories \*=Accredited Analyte

PLEASE NOTE: Liability and Damages. Cardinal's liability and client's exclusive remedy for any claim arising, whether based in contract or tort, shall be limited to the amount paid by client for analyses. All claims, including those for negligence and any other cause whistoever shall be deemed waived unless made in writing and received by Cardinal within thirty (30) days after completion of the applicable service. In no event shall Cardinal be liable for incidental or consequential damages, including, without limitation, business interruptions, loss of use, or loss of profits incurred by client, its subsidiaries, affiliates or successors arising out of or related to the performance of the services hereunder by Cardinal, regardless of whether such claim is based upon any of the above stated reasons or otherwise. Results related only to the samples identified above. This report shall not be reproduced except in full with written approval of Cardinal Laboratories.

Celeg D. Freene



### Analytical Results For:

DIAMONDBACK DISPOSAL SERVICE INC.
JUSTIN ROBERTS
P. O. BOX 2491

HOBBS NM, 88241

Fax To: (575) 392-9376

Received: 03/13/2025 Sampling Date: 03/13/2025

Reported: 03/19/2025 Sampling Type: Soil

Project Name: AREA 51 SWD SOUTH Sampling Condition: Cool & Intact
Project Number: LAR - 102 Sample Received By: Alyssa Parras

Analyzed By: JH

Project Location: 32.74296, -103.541036

mg/kg

### Sample ID: SP 7 @ SFC (H251518-03)

BTEX 8021B

	9,	9	7	7: :					
Analyte	Result	Reporting Limit	Analyzed	Method Blank	BS	% Recovery	True Value QC	RPD	Qualifier
Benzene*	<0.050	0.050	03/15/2025	ND	1.89	94.4	2.00	8.44	
Toluene*	<0.050	0.050	03/15/2025	ND	1.96	98.1	2.00	4.70	
Ethylbenzene*	<0.050	0.050	03/15/2025	ND	2.09	105	2.00	4.98	
Total Xylenes*	<0.150	0.150	03/15/2025	ND	6.07	101	6.00	6.42	
Total BTEX	<0.300	0.300	03/15/2025	ND					
Surrogate: 4-Bromofluorobenzene (PID	114	% 71.5-13	4						
Chloride, SM4500Cl-B	mg,	/kg	Analyze	d By: HM					
Analyte	Result	Reporting Limit	Analyzed	Method Blank	BS	% Recovery	True Value QC	RPD	Qualifier
Chloride	9800	16.0	03/17/2025	ND	432	108	400	3.77	
TPH 8015M	mg,	/kg	Analyze	d By: MS					
Analyte	Result	Reporting Limit	Analyzed	Method Blank	BS	% Recovery	True Value QC	RPD	Qualifier
GRO C6-C10*	<10.0	10.0	03/17/2025	ND	195	97.6	200	0.332	
DRO >C10-C28*	<10.0	10.0	03/17/2025	ND	192	96.0	200	0.899	
EXT DRO >C28-C36	<10.0	10.0	03/17/2025	ND					
Surrogate: 1-Chlorooctane	92.7	% 44.4-14	5						
Surrogate: 1-Chlorooctadecane	88.6	% 40.6-15	3						

# Cardinal Laboratories \*=Accredited Analyte

PLEASE NOTE: Liability and Damages. Cardinal's liability and client's exclusive remedy for any claim arising, whether based in contract or tort, shall be limited to the amount paid by client for analyses. All claims, including those for negligence and any other cause whistoever shall be deemed waived unless made in writing and received by Cardinal within thirty (30) days after completion of the applicable service. In no event shall Cardinal be liable for incidental or consequential damages, including, without limitation, business interruptions, loss of use, or loss of profits incurred by client, its subsidiaries, affiliates or successors arising out of or related to the performance of the services hereunder by Cardinal, regardless of whether such claim is based upon any of the above stated reasons or otherwise. Results related only to the samples identified above. This report shall not be reproduced except in full with written approval of Cardinal Laboratories.

Celeg D. Freene



### Analytical Results For:

DIAMONDBACK DISPOSAL SERVICE INC. JUSTIN ROBERTS P. O. BOX 2491 HOBBS NM, 88241

Fax To: (575) 392-9376

Received: 03/13/2025 Sampling Date: 03/13/2025

Reported: 03/19/2025 Sampling Type: Soil

Project Name: AREA 51 SWD SOUTH Sampling Condition: Cool & Intact
Project Number: LAR - 102 Sample Received By: Alyssa Parras

Analyzed By: JH

Project Location: 32.74296, -103.541036

mg/kg

### Sample ID: SP 8 @ SFC (H251518-04)

BTEX 8021B

	9/	9	7						
Analyte	Result	Reporting Limit	Analyzed	Method Blank	BS	% Recovery	True Value QC	RPD	Qualifier
Benzene*	<0.050	0.050	03/15/2025	ND	1.89	94.4	2.00	8.44	
Toluene*	<0.050	0.050	03/15/2025	ND	1.96	98.1	2.00	4.70	
Ethylbenzene*	<0.050	0.050	03/15/2025	ND	2.09	105	2.00	4.98	
Total Xylenes*	<0.150	0.150	03/15/2025	ND	6.07	101	6.00	6.42	
Total BTEX	<0.300	0.300	03/15/2025	ND					
Surrogate: 4-Bromofluorobenzene (PID	113	% 71.5-13	4						
Chloride, SM4500CI-B	mg,	/kg	Analyze	ed By: HM					
Analyte	Result	Reporting Limit	Analyzed	Method Blank	BS	% Recovery	True Value QC	RPD	Qualifier
Chloride	16.0	16.0	03/17/2025	ND	432	108	400	3.77	
TPH 8015M	mg,	/kg	Analyze	ed By: MS					
Analyte	Result	Reporting Limit	Analyzed	Method Blank	BS	% Recovery	True Value QC	RPD	Qualifier
GRO C6-C10*	<10.0	10.0	03/17/2025	ND	195	97.6	200	0.332	
DRO >C10-C28*	<10.0	10.0	03/17/2025	ND	192	96.0	200	0.899	
EXT DRO >C28-C36	<10.0	10.0	03/17/2025	ND					
Surrogate: 1-Chlorooctane	100	% 44.4-14	5						
Surrogate: 1-Chlorooctadecane	96.7	% 40.6-15	3						

Cardinal Laboratories \*=Accredited Analyte

PLEASE NOTE: Liability and Damages. Cardinal's liability and client's exclusive remedy for any claim arising, whether based in contract or tort, shall be limited to the amount paid by client for analyses. All claims, including those for negligence and any other cause whistoever shall be deemed waived unless made in writing and received by Cardinal within thirty (30) days after completion of the applicable service. In no event shall Cardinal be liable for incidental or consequential damages, including, without limitation, business interruptions, loss of use, or loss of profits incurred by client, its subsidiaries, affiliates or successors arising out of or related to the performance of the services hereunder by Cardinal, regardless of whether such claim is based upon any of the above stated reasons or otherwise. Results related only to the samples identified above. This report shall not be reproduced except in full with written approval of Cardinal Laboratories.

Celey D. Keene



Alyssa Parras

### Analytical Results For:

DIAMONDBACK DISPOSAL SERVICE INC. JUSTIN ROBERTS P. O. BOX 2491 HOBBS NM, 88241

Fax To: (575) 392-9376

Received: 03/13/2025 Sampling Date: 03/13/2025

Reported: 03/19/2025 Sampling Type: Soil
Project Name: AREA 51 SWD SOUTH Sampling Condition: Cool & Intact

Project Name: AREA 51 SWD SOUTH Sampling Condition:
Project Number: LAR - 102 Sample Received By:

Project Location: 32.74296, -103.541036

### Sample ID: SP 9 @ SFC (H251518-05)

RTFY 8021R

B1EX 8021B	mg	/кд	Anaiyze	a By: JH					
Analyte	Result	Reporting Limit	Analyzed	Method Blank	BS	% Recovery	True Value QC	RPD	Qualifier
Benzene*	<0.050	0.050	03/15/2025	ND	1.89	94.4	2.00	8.44	
Toluene*	<0.050	0.050	03/15/2025	ND	1.96	98.1	2.00	4.70	
Ethylbenzene*	<0.050	0.050	03/15/2025	ND	2.09	105	2.00	4.98	
Total Xylenes*	<0.150	0.150	03/15/2025	ND	6.07	101	6.00	6.42	
Total BTEX	<0.300	0.300	03/15/2025	ND					
Surrogate: 4-Bromofluorobenzene (PID	113	% 71.5-13	4						
Chloride, SM4500CI-B	mg,	/kg	Analyze	d By: HM					
Analyte	Result	Reporting Limit	Analyzed	Method Blank	BS	% Recovery	True Value QC	RPD	Qualifier
Chloride	16.0	16.0	03/17/2025	ND	432	108	400	3.77	
TPH 8015M	mg,	/kg	Analyze	d By: MS					
Analyte	Result	Reporting Limit	Analyzed	Method Blank	BS	% Recovery	True Value QC	RPD	Qualifier
GRO C6-C10*	<10.0	10.0	03/17/2025	ND	195	97.6	200	0.332	
DRO >C10-C28*	<10.0	10.0	03/17/2025	ND	192	96.0	200	0.899	
EXT DRO >C28-C36	<10.0	10.0	03/17/2025	ND					
Surrogate: 1-Chlorooctane	87.7	% 44.4-14	5						
Surrogate: 1-Chlorooctadecane	81.8	% 40.6-15	3						

Applyzod By: 14

# Cardinal Laboratories \*=Accredited Analyte

PLEASE NOTE: Liability and Damages. Cardinal's liability and client's exclusive remedy for any claim arising, whether based in contract or tort, shall be limited to the amount paid by client for analyses. All claims, including those for negligence and any other cause whistoever shall be deemed waived unless made in writing and received by Cardinal within thirty (30) days after completion of the applicable service. In no event shall Cardinal be liable for incidental or consequential damages, including, without limitation, business interruptions, loss of use, or loss of profits incurred by client, its subsidiaries, affiliates or successors arising out of or related to the performance of the services hereunder by Cardinal, regardless of whether such claim is based upon any of the above stated reasons or otherwise. Results related only to the samples identified above. This report shall not be reproduced except in full with written approval of Cardinal Laboratories.

Celey D. Keine



### Analytical Results For:

DIAMONDBACK DISPOSAL SERVICE INC. JUSTIN ROBERTS P. O. BOX 2491

HOBBS NM, 88241

Fax To: (575) 392-9376

Received: 03/13/2025 Sampling Date: 03/13/2025

Reported: 03/19/2025 Sampling Type: Soil

Project Name: AREA 51 SWD SOUTH Sampling Condition: Cool & Intact Project Number: LAR - 102 Sample Received By: Alyssa Parras

Project Location: 32.74296, -103.541036

### Sample ID: SP 8 @ 1' (H251518-06)

BTEX 8021B	mg/	kg	Analyze	d By: JH					
Analyte	Result	Reporting Limit	Analyzed	Method Blank	BS	% Recovery	True Value QC	RPD	Qualifier
Benzene*	<0.050	0.050	03/15/2025	ND	1.89	94.4	2.00	8.44	
Toluene*	<0.050	0.050	03/15/2025	ND	1.96	98.1	2.00	4.70	
Ethylbenzene*	<0.050	0.050	03/15/2025	ND	2.09	105	2.00	4.98	
Total Xylenes*	<0.150	0.150	03/15/2025	ND	6.07	101	6.00	6.42	
Total BTEX	<0.300	0.300	03/15/2025	ND					
Surrogate: 4-Bromofluorobenzene (PID	114 %	% 71.5-13	4						
Chloride, SM4500Cl-B	mg/	'kg	Analyze	d By: HM					
Analyte	Result	Reporting Limit	Analyzed	Method Blank	BS	% Recovery	True Value QC	RPD	Qualifier
Chloride	32.0	16.0	03/17/2025	ND	432	108	400	3.77	
TPH 8015M	mg/	'kg	Analyze	d By: MS					
Analyte	Result	Reporting Limit	Analyzed	Method Blank	BS	% Recovery	True Value QC	RPD	Qualifier
GRO C6-C10*	<10.0	10.0	03/17/2025	ND	195	97.6	200	0.332	
DRO >C10-C28*	<10.0	10.0	03/17/2025	ND	192	96.0	200	0.899	
EXT DRO >C28-C36	<10.0	10.0	03/17/2025	ND					
Surrogate: 1-Chlorooctane	93.5	% 44.4-14	5						
Surrogate: 1-Chlorooctadecane	90.1	% 40.6-15	3						

### Cardinal Laboratories \*=Accredited Analyte

PLEASE NOTE: Liability and Damages. Cardinal's liability and client's exclusive remedy for any claim arising, whether based in contract or tort, shall be limited to the amount paid by client for analyses. All claims, including those for negligence and any other cause whatsoever shall be deemed waived unless made in writing and received by Cardinal within thirty (30) days after completion of the applicable service. In no event shall Cardinal be liable for incidental or consequential damages, including, without limitation, business interruptions, loss of use, or loss of profits incurred by client, its subsidiaries, affiliates or successors arising out of or related to the performance of the services hereunder by Cardinal, regardless of whether such claim is based upon any of the above stated reasons or otherwise. Results relate only to the samples identified above. This report shall not be reproduced except in full with written approval of Cardinal Laboratories.

Celecy D. Keens



### Analytical Results For:

DIAMONDBACK DISPOSAL SERVICE INC. JUSTIN ROBERTS P. O. BOX 2491 HOBBS NM, 88241

Fax To: (575) 392-9376

Received: 03/13/2025 Sampling Date: 03/13/2025

Reported: 03/19/2025 Sampling Type: Soil

Project Name: AREA 51 SWD SOUTH Sampling Condition: Cool & Intact Sample Received By: Project Number: LAR - 102 Alyssa Parras

Project Location: 32.74296, -103.541036

### Sample ID: SP 9 @ 1' (H251518-07)

BTEX 8021B	mg	/kg	Analyze	d By: JH					
Analyte	Result	Reporting Limit	Analyzed	Method Blank	BS	% Recovery	True Value QC	RPD	Qualifier
Benzene*	<0.050	0.050	03/15/2025	ND	1.89	94.4	2.00	8.44	
Toluene*	<0.050	0.050	03/15/2025	ND	1.96	98.1	2.00	4.70	
Ethylbenzene*	<0.050	0.050	03/15/2025	ND	2.09	105	2.00	4.98	
Total Xylenes*	<0.150	0.150	03/15/2025	ND	6.07	101	6.00	6.42	
Total BTEX	<0.300	0.300	03/15/2025	ND					
Surrogate: 4-Bromofluorobenzene (PID	112	% 71.5-13	4						
Chloride, SM4500CI-B	mg,	/kg	Analyze	d By: HM					
Analyte	Result	Reporting Limit	Analyzed	Method Blank	BS	% Recovery	True Value QC	RPD	Qualifier
Chloride	16.0	16.0	03/17/2025	ND	432	108	400	3.77	
TPH 8015M	mg	/kg	Analyze	d By: MS					
Analyte	Result	Reporting Limit	Analyzed	Method Blank	BS	% Recovery	True Value QC	RPD	Qualifier
GRO C6-C10*	<10.0	10.0	03/17/2025	ND	195	97.6	200	0.332	
DRO >C10-C28*	<10.0	10.0	03/17/2025	ND	192	96.0	200	0.899	
EXT DRO >C28-C36	<10.0	10.0	03/17/2025	ND					
Surrogate: 1-Chlorooctane	96.9	% 44.4-14	5						
Surrogate: 1-Chlorooctadecane	93.5	% 40.6-15	3						

### Cardinal Laboratories \*=Accredited Analyte

PLEASE NOTE: Liability and Damages. Cardinal's liability and client's exclusive remedy for any claim arising, whether based in contract or tort, shall be limited to the amount paid by client for analyses. All claims, including those for negligence and any other cause whatsoever shall be deemed waived unless made in writing and received by Cardinal within thirty (30) days after completion of the applicable service. In no event shall Cardinal be liable for incidental or consequential damages, including, without limitation, business interruptions, loss of use, or loss of profits incurred by client, its subsidiaries, affiliates or successors arising out of or related to the performance of the services hereunder by Cardinal, regardless of whether such claim is based upon any of the above stated reasons or otherwise. Results relate only to the samples identified above. This report shall not be reproduced except in full with written approval of Cardinal Laboratories.

Celecy D. Keens



### Analytical Results For:

DIAMONDBACK DISPOSAL SERVICE INC. JUSTIN ROBERTS P. O. BOX 2491 HOBBS NM, 88241

Fax To: (575) 392-9376

Received: 03/13/2025 Sampling Date: 03/13/2025

Reported: 03/19/2025 Sampling Type: Soil

Project Name: AREA 51 SWD SOUTH Sampling Condition: Cool & Intact Project Number: LAR - 102 Sample Received By: Alyssa Parras

Project Location: 32.74296, -103.541036

### Sample ID: SP 3 @ 3' (H251518-08)

BTEX 8021B	mg/	kg	Analyze	d By: JH					
Analyte	Result	Reporting Limit	Analyzed	Method Blank	BS	% Recovery	True Value QC	RPD	Qualifier
Benzene*	<0.050	0.050	03/15/2025	ND	1.89	94.4	2.00	8.44	
Toluene*	<0.050	0.050	03/15/2025	ND	1.96	98.1	2.00	4.70	
Ethylbenzene*	<0.050	0.050	03/15/2025	ND	2.09	105	2.00	4.98	
Total Xylenes*	<0.150	0.150	03/15/2025	ND	6.07	101	6.00	6.42	
Total BTEX	<0.300	0.300	03/15/2025	ND					
Surrogate: 4-Bromofluorobenzene (PID	113 %	71.5-13	4						
Chloride, SM4500Cl-B	mg/	kg	Analyze	d By: HM					
Analyte	Result	Reporting Limit	Analyzed	Method Blank	BS	% Recovery	True Value QC	RPD	Qualifier
Chloride	6480	16.0	03/17/2025	ND	432	108	400	3.77	
TPH 8015M	mg/	kg	Analyze	d By: MS					
Analyte	Result	Reporting Limit	Analyzed	Method Blank	BS	% Recovery	True Value QC	RPD	Qualifier
GRO C6-C10*	<10.0	10.0	03/17/2025	ND	195	97.6	200	0.332	
DRO >C10-C28*	<10.0	10.0	03/17/2025	ND	192	96.0	200	0.899	
EXT DRO >C28-C36	<10.0	10.0	03/17/2025	ND					
Surrogate: 1-Chlorooctane	93.7	% 44.4-14	5						
Surrogate: 1-Chlorooctadecane	88.6	% 40.6-15	3						

### Cardinal Laboratories \*=Accredited Analyte

PLEASE NOTE: Liability and Damages. Cardinal's liability and client's exclusive remedy for any claim arising, whether based in contract or tort, shall be limited to the amount paid by client for analyses. All claims, including those for negligence and any other cause whatsoever shall be deemed waived unless made in writing and received by Cardinal within thirty (30) days after completion of the applicable service. In no event shall Cardinal be liable for incidental or consequential damages, including, without limitation, business interruptions, loss of use, or loss of profits incurred by client, its subsidiaries, affiliates or successors arising out of or related to the performance of the services hereunder by Cardinal, regardless of whether such claim is based upon any of the above stated reasons or otherwise. Results relate only to the samples identified above. This report shall not be reproduced except in full with written approval of Cardinal Laboratories.

Celecy D. Keens



### Analytical Results For:

DIAMONDBACK DISPOSAL SERVICE INC. JUSTIN ROBERTS P. O. BOX 2491

HOBBS NM, 88241

Fax To: (575) 392-9376

Received: 03/13/2025 Sampling Date: 03/13/2025

Reported: 03/19/2025 Sampling Type: Soil

Project Name: AREA 51 SWD SOUTH Sampling Condition: Cool & Intact
Project Number: LAR - 102 Sample Received By: Alyssa Parras

Project Location: 32.74296, -103.541036

### Sample ID: SP 6 @ 1' (H251518-09)

BTEX 8021B	mg	/kg	Analyze	ed By: JH					
Analyte	Result	Reporting Limit	Analyzed	Method Blank	BS	% Recovery	True Value QC	RPD	Qualifier
Benzene*	<0.050	0.050	03/15/2025	ND	1.89	94.4	2.00	8.44	
Toluene*	<0.050	0.050	03/15/2025	ND	1.96	98.1	2.00	4.70	
Ethylbenzene*	<0.050	0.050	03/15/2025	ND	2.09	105	2.00	4.98	
Total Xylenes*	<0.150	0.150	03/15/2025	ND	6.07	101	6.00	6.42	
Total BTEX	<0.300	0.300	03/15/2025	ND					
Surrogate: 4-Bromofluorobenzene (PID	113	% 71.5-13	4						
Chloride, SM4500CI-B	mg	/kg	Analyze	ed By: HM					
Analyte	Result	Reporting Limit	Analyzed	Method Blank	BS	% Recovery	True Value QC	RPD	Qualifier
Chloride	8600	16.0	03/17/2025	ND	432	108	400	3.77	
TPH 8015M	mg	/kg	Analyze	ed By: MS					
Analyte	Result	Reporting Limit	Analyzed	Method Blank	BS	% Recovery	True Value QC	RPD	Qualifier
GRO C6-C10*	<10.0	10.0	03/17/2025	ND	195	97.6	200	0.332	
DRO >C10-C28*	<10.0	10.0	03/17/2025	ND	192	96.0	200	0.899	
EXT DRO >C28-C36	<10.0	10.0	03/17/2025	ND					
Surrogate: 1-Chlorooctane	91.5	% 44.4-14	25						
Surrogate: 1-Chlorooctadecane	85.6	% 40.6-15	3						

# Cardinal Laboratories \*=Accredited Analyte

PLEASE NOTE: Liability and Damages. Cardinal's liability and client's exclusive remedy for any claim arising, whether based in contract or tort, shall be limited to the amount paid by client for analyses. All claims, including those for negligence and any other cause whistoever shall be deemed waived unless made in writing and received by Cardinal within thirty (30) days after completion of the applicable service. In no event shall Cardinal be liable for incidental or consequential damages, including, without limitation, business interruptions, loss of use, or loss of profits incurred by client, its subsidiaries, affiliates or successors arising out of or related to the performance of the services hereunder by Cardinal, regardless of whether such claim is based upon any of the above stated reasons or otherwise. Results related only to the samples identified above. This report shall not be reproduced except in full with written approval of Cardinal Laboratories.

Celeg D. Kreine



### Analytical Results For:

DIAMONDBACK DISPOSAL SERVICE INC.
JUSTIN ROBERTS
P. O. BOX 2491

HOBBS NM, 88241

Fax To: (575) 392-9376

Received: 03/13/2025 Sampling Date: 03/13/2025

Reported: 03/19/2025 Sampling Type: Soil

Project Name: AREA 51 SWD SOUTH Sampling Condition: Cool & Intact
Project Number: LAR - 102 Sample Received By: Alyssa Parras

Project Location: 32.74296, -103.541036

### Sample ID: SP 7 @ 2' (H251518-10)

BTEX 8021B	mg	/kg	Analyze	ed By: JH					
Analyte	Result	Reporting Limit	Analyzed	Method Blank	BS	% Recovery	True Value QC	RPD	Qualifier
Benzene*	<0.050	0.050	03/15/2025	ND	1.89	94.4	2.00	8.44	
Toluene*	<0.050	0.050	03/15/2025	ND	1.96	98.1	2.00	4.70	
Ethylbenzene*	<0.050	0.050	03/15/2025	ND	2.09	105	2.00	4.98	
Total Xylenes*	<0.150	0.150	03/15/2025	ND	6.07	101	6.00	6.42	
Total BTEX	<0.300	0.300	03/15/2025	ND					
Surrogate: 4-Bromofluorobenzene (PID	112	% 71.5-13	4						
Chloride, SM4500CI-B	mg,	/kg	Analyze	ed By: HM					
Analyte	Result	Reporting Limit	Analyzed	Method Blank	BS	% Recovery	True Value QC	RPD	Qualifier
Chloride	7800	16.0	03/17/2025	ND	432	108	400	3.77	
TPH 8015M	mg,	/kg	Analyze	ed By: MS					
Analyte	Result	Reporting Limit	Analyzed	Method Blank	BS	% Recovery	True Value QC	RPD	Qualifier
GRO C6-C10*	<10.0	10.0	03/17/2025	ND	195	97.6	200	0.332	
DRO >C10-C28*	<10.0	10.0	03/17/2025	ND	192	96.0	200	0.899	
EXT DRO >C28-C36	<10.0	10.0	03/17/2025	ND					
Surrogate: 1-Chlorooctane	91.3	% 44.4-14	15						
Surrogate: 1-Chlorooctadecane	85.2	% 40.6-15	3						

# Cardinal Laboratories \*=Accredited Analyte

PLEASE NOTE: Liability and Damages. Cardinal's liability and client's exclusive remedy for any claim arising, whether based in contract or tort, shall be limited to the amount paid by client for analyses. All claims, including those for negligence and any other cause whistoever shall be deemed waived unless made in writing and received by Cardinal within thirty (30) days after completion of the applicable service. In no event shall Cardinal be liable for incidental or consequential damages, including, without limitation, business interruptions, loss of use, or loss of profits incurred by client, its subsidiaries, affiliates or successors arising out of or related to the performance of the services hereunder by Cardinal, regardless of whether such claim is based upon any of the above stated reasons or otherwise. Results related only to the samples identified above. This report shall not be reproduced except in full with written approval of Cardinal Laboratories.

Celeg D. Kreine



### **Notes and Definitions**

ND Analyte NOT DETECTED at or above the reporting limit

RPD Relative Percent Difference

\*\* Samples not received at proper temperature of 6°C or below.

\*\*\* Insufficient time to reach temperature.

- Chloride by SM4500Cl-B does not require samples be received at or below 6°C

Samples reported on an as received basis (wet) unless otherwise noted on report

Cardinal Laboratories \*=Accredited Analyte

PLEASE NOTE: Liability and Damages. Cardinal's liability and client's exclusive remedy for any claim arising, whether based in contract or tort, shall be limited to the amount paid by client for analyses. All claims, including those for negligence and any other cause whistoever shall be deemed waived unless made in writing and received by Cardinal within thirty (30) days after completion of the applicable service. In no event shall Cardinal be liable for incidental or consequential damages, including, without limitation, business interruptions, loss of use, or loss of profits incurred by client, its subsidiaries, affiliates or successors arising out of or related to the performance of the services hereunder by Cardinal, regardless of whether such claim is based upon any of the above stated reasons or otherwise. Results related only to the samples identified above. This report shall not be reproduced except in full with written approval of Cardinal Laboratories.

Celeg D. Kreene



# CHAIN-OF-CUSTODY AND ANALYSIS REQUEST

	P.O.#:	Project Manager: Justin Roberts
ANALIGIO DE COLO	BILL TO	Company Name: DiamondBack Disposals
Pa		101 East Marland, Hobbs, NM 88240 (575) 393-2326 FAX (575) 393-2476
STODY AND ANALYSIS REQUEST ge 13 of 13	CHAIN-OF-CUSTO	CARDINAL

ompany Name: DiamondBack Cisposals	sals	DILL . C		-	-	
Listin Dobote		P.O. #:				
roject Manager: Justin Noverse		Company: Lario Oil & Gas Company	ompany	_	_	_
ddress: 2525 NW County No	State: NM ZIP: 88240	Attn:		_		
ity: Hobbs		Address:				_
575)-392-999		City:		Ŧ		
		State: Zip:		. U		_
roject Name: Area 51 SWD South	South	#		L		
Project Location: 32.74296, -103.541036	.541036	FIIOIIG #.		1		
ampler Name: Josh James		1		_		
	MATRIX	PRESERV. SAMPLING	G	Т		
ab i.D.	R			0 N		
Sar	Sample I.D.  OR (C)  AINER  DWATE	ASE:	EVI			
	CONT	OTHER ACID/B/ OTHER DATE	TIME CL TPH	BTEX		
136158	- #	×	12:00 PM x x	×		
SP3 (a) SIC	-		12:04 PM x x	×		
SP6@stc		x 3/13/25	12:06 PM x x	×		
SP7 @ sfc			12:08 PM x x	×		
SP8 @ sic	-	x 3/13/25	12:10 PM x x	×		
SP9 @ stc	-	x 3/13/25	12:12 PM x x	×		
SP8 (a) 1	-		12:14 PM x x	x		
SP9@1			PM x	×		
SP3 @ 3			12:18 PM x x	×		PM
G SP6 @ 1			12:20 PM x x	X	unless made in writing and received by Cardinal within 30 days after completion of the	lays after completion of the 4
SP / (d) Z  SERVICE: Liability and Damages. Cardral's liability and clerific sociulative remedy for any specific property in the liability for injection of consequential specific property.	et sechaive remedy for any claim sharing whether based in contract or not, shall be limited to the amount paid by the cleient for the amalyses. All claims including claims including white claims including without limitation, business interruptions, loss of use, or loss of profits incurred by client, its subsidiaries, claims are consequential damages, including without limitation, business interruptions, loss of use, or loss of profits incurred by client, its subsidiaries, and the consequential damages, including without limitation, business interruptions, loss of use, or loss of profits incurred by client, its subsidiaries.	paid by the client for the analyses. All claims including those for neg use, or loss of profits incurred by client, its subsidiaries, of the above stated reasons or otherwise.	those for neg	Igence and any other cause whatsoever shall be ween the		:29:2
filiates or successors arising out of or related to the performance of	illates or successors arising out of or related to the performance of services hereunder by vacuums, representations of the performance of services hereunder by vacuums, representations of the performance of services here	0	Verbal Result: ☐ Yes All Results are emailed. Pic	□ No Add'l P ease provide Email address: en	Verbal Result:         □ Yes         □ No           Add'i Phone #:           All Results are emailed. Please provide Email address: environmental@diamondbacknm.com	
-	Time: 20					3/2
Relinquished By:	Date: Received By:		REMARKS.			g: 4/2
(Circle One)	Observed Temp. °C	tion CHECKED BY:	ound Time: Standard	Bacteria (only) Sample Condition		aei
Sampler - UPS - Bus - Other:	Collected sembs 7.1.7 Axe Q xes	,	P	_	Yes Yes	l to In
eive		R				ease
FORM-006 R 3.2 10/07/21	Cardinal cannot accept verbal changes. Please email changes to celey.keene@cardinallabsnm.com	nanges to celey.keene@cardina	allabsnm.com			Rela

† Cardinal cannot accept verbal changes. Please email changes to celey.keene@cardinallabsnm.com



March 21, 2025

JUSTIN ROBERTS

DIAMONDBACK DISPOSAL SERVICE INC.

P. O. BOX 2491

HOBBS, NM 88241

RE: AREA 51 SWD SOUTH

Enclosed are the results of analyses for samples received by the laboratory on 03/17/25 16:46.

Cardinal Laboratories is accredited through Texas NELAP under certificate number TX-C24-00112. Accreditation applies to drinking water, non-potable water and solid and chemical materials. All accredited analytes are denoted by an asterisk (\*). For a complete list of accredited analytes and matrices visit the TCEQ website at <a href="https://www.tceq.texas.gov/field/ga/lab">www.tceq.texas.gov/field/ga/lab</a> accred certif.html.

Cardinal Laboratories is accreditated through the State of Colorado Department of Public Health and Environment for:

Method EPA 552.2 Haloacetic Acids (HAA-5)
Method EPA 524.2 Total Trihalomethanes (TTHM)
Method EPA 524.4 Regulated VOCs (V1, V2, V3)

Accreditation applies to public drinking water matrices.

Celey D. Keine

This report meets NELAP requirements and is made up of a cover page, analytical results, and a copy of the original chain-of-custody. If you have any questions concerning this report, please feel free to contact me.

Sincerely,

Celey D. Keene

Lab Director/Quality Manager



### Analytical Results For:

DIAMONDBACK DISPOSAL SERVICE INC. JUSTIN ROBERTS P. O. BOX 2491 HOBBS NM, 88241

Fax To: (575) 392-9376

03/17/2025 Received: 03/17/2025 Sampling Date:

Reported: 03/21/2025 Sampling Type: Soil Project Name: AREA 51 SWD SOUTH

Sampling Condition: Cool & Intact Project Number: LAR - 102 Sample Received By: Alyssa Parras

Project Location: 32.74296, -103.541036

### Sample ID: SP 1 @ 2' (H251563-01)

BTEX 8021B	mg,	/kg	Analyze	d By: JH					
Analyte	Result	Reporting Limit	Analyzed	Method Blank	BS	% Recovery	True Value QC	RPD	Qualifier
Benzene*	<0.050	0.050	03/19/2025	ND	2.07	104	2.00	15.7	
Toluene*	<0.050	0.050	03/19/2025	ND	2.08	104	2.00	13.6	
Ethylbenzene*	<0.050	0.050	03/19/2025	ND	2.04	102	2.00	12.8	
Total Xylenes*	<0.150	0.150	03/19/2025	ND	5.93	98.9	6.00	12.9	
Total BTEX	<0.300	0.300	03/19/2025	ND					
Surrogate: 4-Bromofluorobenzene (PID	84.2	% 71.5-13	4						
Chloride, SM4500CI-B	mg,	/kg	Analyze	d By: CT					
Analyte	Result	Reporting Limit	Analyzed	Method Blank	BS	% Recovery	True Value QC	RPD	Qualifier
Chloride	2440	16.0	03/18/2025	ND	432	108	400	0.00	
TPH 8015M	mg,	/kg	Analyze	d By: MS					
Analyte	Result	Reporting Limit	Analyzed	Method Blank	BS	% Recovery	True Value QC	RPD	Qualifier
GRO C6-C10*	<10.0	10.0	03/18/2025	ND	219	110	200	2.20	
DRO >C10-C28*	<10.0	10.0	03/18/2025	ND	203	101	200	3.33	
EXT DRO >C28-C36	<10.0	10.0	03/18/2025	ND					
Surrogate: 1-Chlorooctane	95.7	% 44.4-14	5						
Surrogate: 1-Chlorooctadecane	92.3	% 40.6-15	3						

### Cardinal Laboratories \*=Accredited Analyte

PLEASE NOTE: Liability and Damages. Cardinal's liability and client's exclusive remedy for any claim arising, whether based in contract or tort, shall be limited to the amount paid by client for analyses. All claims, including those for negligence and any other cause whatsoever shall be deemed waived unless made in writing and received by Cardinal within thirty (30) days after completion of the applicable service. In no event shall Cardinal be liable for incidental or consequential damages, including, without limitation, business interruptions, loss of use, or loss of profits incurred by client, its subsidiaries, affiliates or successors arising out of or related to the performance of the services hereunder by Cardinal, regardless of whether such claim is based upon any of the above stated reasons or otherwise. Results relate only to the samples identified above. This report shall not be reproduced except in full with written approval of Cardinal Laboratories.

Celey D. Keine



### Analytical Results For:

DIAMONDBACK DISPOSAL SERVICE INC. JUSTIN ROBERTS P. O. BOX 2491

HOBBS NM, 88241

Fax To: (575) 392-9376

Received: 03/17/2025 Sampling Date: 03/17/2025

Reported: 03/21/2025 Sampling Type: Soil

Project Name: AREA 51 SWD SOUTH Sampling Condition: Cool & Intact
Project Number: LAR - 102 Sample Received By: Alyssa Parras

Applyzod By: 14

Project Location: 32.74296, -103.541036

### Sample ID: SP 1 @ 2'6" (H251563-02)

RTFY 8021R

BIEX 8021B	mg	/ <b>kg</b>	Anaiyze	a By: JH					
Analyte	Result	Reporting Limit	Analyzed	Method Blank	BS	% Recovery	True Value QC	RPD	Qualifier
Benzene*	<0.050	0.050	03/19/2025	ND	2.07	104	2.00	15.7	
Toluene*	<0.050	0.050	03/19/2025	ND	2.08	104	2.00	13.6	
Ethylbenzene*	<0.050	0.050	03/19/2025	ND	2.04	102	2.00	12.8	
Total Xylenes*	<0.150	0.150	03/19/2025	ND	5.93	98.9	6.00	12.9	
Total BTEX	<0.300	0.300	03/19/2025	ND					
Surrogate: 4-Bromofluorobenzene (PID	84.5	% 71.5-13	4						
Chloride, SM4500CI-B	mg,	/kg	Analyze	d By: CT					
Analyte	Result	Reporting Limit	Analyzed	Method Blank	BS	% Recovery	True Value QC	RPD	Qualifier
Chloride	144	16.0	03/18/2025	ND	432	108	400	0.00	
TPH 8015M	mg	/kg	Analyze	d By: MS					
Analyte	Result	Reporting Limit	Analyzed	Method Blank	BS	% Recovery	True Value QC	RPD	Qualifier
GRO C6-C10*	<10.0	10.0	03/18/2025	ND	219	110	200	2.20	
DRO >C10-C28*	<10.0	10.0	03/18/2025	ND	203	101	200	3.33	
EXT DRO >C28-C36	<10.0	10.0	03/18/2025	ND					
Surrogate: 1-Chlorooctane	109	% 44.4-14	5						
Surrogate: 1-Chlorooctadecane	106	% 40.6-15	3						

Cardinal Laboratories \*=Accredited Analyte

PLEASE NOTE: Liability and Damages. Cardinal's liability and client's exclusive remedy for any claim arising, whether based in contract or tort, shall be limited to the amount paid by client for analyses. All claims, including those for negligence and any other cause whistoever shall be deemed waived unless made in writing and received by Cardinal within thirty (30) days after completion of the applicable service. In no event shall Cardinal be liable for incidental or consequential damages, including, without limitation, business interruptions, loss of use, or loss of profits incurred by client, its subsidiaries, affiliates or successors arising out of or related to the performance of the services hereunder by Cardinal, regardless of whether such claim is based upon any of the above stated reasons or otherwise. Results relate only to the samples identified above. This report shall not be reproduced except in full with written approval of Cardinal Laboratories.

Celeg & Keene



### Analytical Results For:

DIAMONDBACK DISPOSAL SERVICE INC. JUSTIN ROBERTS P. O. BOX 2491

HOBBS NM, 88241

Fax To: (575) 392-9376

Received: 03/17/2025 Sampling Date: 03/17/2025

Reported: 03/21/2025 Sampling Type: Soil

Project Name: AREA 51 SWD SOUTH Sampling Condition: Cool & Intact Sample Received By: Project Number: LAR - 102 Alyssa Parras

Project Location: 32.74296, -103.541036

### Sample ID: SP 2 @ 2' (H251563-03)

BTEX 8021B	mg/	kg	Analyze	d By: JH					
Analyte	Result	Reporting Limit	Analyzed	Method Blank	BS	% Recovery	True Value QC	RPD	Qualifier
Benzene*	<0.050	0.050	03/19/2025	ND	2.07	104	2.00	15.7	
Toluene*	<0.050	0.050	03/19/2025	ND	2.08	104	2.00	13.6	
Ethylbenzene*	<0.050	0.050	03/19/2025	ND	2.04	102	2.00	12.8	
Total Xylenes*	<0.150	0.150	03/19/2025	ND	5.93	98.9	6.00	12.9	
Total BTEX	<0.300	0.300	03/19/2025	ND					
Surrogate: 4-Bromofluorobenzene (PID	83.7	% 71.5-13	4						
Chloride, SM4500Cl-B	mg/	kg	Analyze	d By: CT					
Analyte	Result	Reporting Limit	Analyzed	Method Blank	BS	% Recovery	True Value QC	RPD	Qualifier
Chloride	912	16.0	03/18/2025	ND	432	108	400	0.00	
TPH 8015M	mg/	kg	Analyze	d By: MS					
Analyte	Result	Reporting Limit	Analyzed	Method Blank	BS	% Recovery	True Value QC	RPD	Qualifier
GRO C6-C10*	<10.0	10.0	03/18/2025	ND	219	110	200	2.20	
DRO >C10-C28*	<10.0	10.0	03/18/2025	ND	203	101	200	3.33	
EXT DRO >C28-C36	<10.0	10.0	03/18/2025	ND					
Surrogate: 1-Chlorooctane	111 %	6 44.4-14	5						
Surrogate: 1-Chlorooctadecane	111 9	6 40.6-15	3						

### Cardinal Laboratories \*=Accredited Analyte

PLEASE NOTE: Liability and Damages. Cardinal's liability and client's exclusive remedy for any claim arising, whether based in contract or tort, shall be limited to the amount paid by client for analyses. All claims, including those for negligence and any other cause whatsoever shall be deemed waived unless made in writing and received by Cardinal within thirty (30) days after completion of the applicable service. In no event shall Cardinal be liable for incidental or consequential damages, including, without limitation, business interruptions, loss of use, or loss of profits incurred by client, its subsidiaries, affiliates or successors arising out of or related to the performance of the services hereunder by Cardinal, regardless of whether such claim is based upon any of the above stated reasons or otherwise. Results relate only to the samples identified above. This report shall not be reproduced except in full with written approval of Cardinal Laboratories.

Celecy D. Keens



### Analytical Results For:

DIAMONDBACK DISPOSAL SERVICE INC. JUSTIN ROBERTS P. O. BOX 2491

HOBBS NM, 88241

Fax To: (575) 392-9376

mg/kg

Received: 03/17/2025 Sampling Date: 03/17/2025

Reported: 03/21/2025 Sampling Type: Soil

Project Name: AREA 51 SWD SOUTH Sampling Condition: Cool & Intact
Project Number: LAR - 102 Sample Received By: Alyssa Parras

Analyzed By: JH

Project Location: 32.74296, -103.541036

### Sample ID: SP 2 @ 3' (H251563-04)

BTEX 8021B

	<u> </u>								
Analyte	Result	Reporting Limit	Analyzed	Method Blank	BS	% Recovery	True Value QC	RPD	Qualifier
Benzene*	<0.050	0.050	03/19/2025	ND	2.07	104	2.00	15.7	
Toluene*	<0.050	0.050	03/19/2025	ND	2.08	104	2.00	13.6	
Ethylbenzene*	<0.050	0.050	03/19/2025	ND	2.04	102	2.00	12.8	
Total Xylenes*	<0.150	0.150	03/19/2025	ND	5.93	98.9	6.00	12.9	
Total BTEX	<0.300	0.300	03/19/2025	ND					
Surrogate: 4-Bromofluorobenzene (PID	84.8	% 71.5-13	4						
Chloride, SM4500CI-B	mg,	/kg	Analyze	d By: CT					
Analyte	Result	Reporting Limit	Analyzed	Method Blank	BS	% Recovery	True Value QC	RPD	Qualifier
Chloride	288	16.0	03/18/2025	ND	432	108	400	0.00	
TPH 8015M	mg	/kg	Analyze	d By: MS					
Analyte	Result	Reporting Limit	Analyzed	Method Blank	BS	% Recovery	True Value QC	RPD	Qualifier
GRO C6-C10*	<10.0	10.0	03/18/2025	ND	219	110	200	2.20	
DRO >C10-C28*	<10.0	10.0	03/18/2025	ND	203	101	200	3.33	
EXT DRO >C28-C36	<10.0	10.0	03/18/2025	ND					
Surrogate: 1-Chlorooctane	92.5	% 44.4-14	5						
Surrogate: 1-Chlorooctadecane	92.0	% 40.6-15	3						

Cardinal Laboratories \*=Accredited Analyte

PLEASE NOTE: Liability and Damages. Cardinal's liability and client's exclusive remedy for any claim arising, whether based in contract or tort, shall be limited to the amount paid by client for analyses. All claims, including those for negligence and any other cause whistoever shall be deemed waived unless made in writing and received by Cardinal within thirty (30) days after completion of the applicable service. In no event shall Cardinal be liable for incidental or consequential damages, including, without limitation, business interruptions, loss of use, or loss of profits incurred by client, its subsidiaries, affiliates or successors arising out of or related to the performance of the services hereunder by Cardinal, regardless of whether such claim is based upon any of the above stated reasons or otherwise. Results relate only to the samples identified above. This report shall not be reproduced except in full with written approval of Cardinal Laboratories.

Celey D. Keine



### Analytical Results For:

DIAMONDBACK DISPOSAL SERVICE INC. JUSTIN ROBERTS P. O. BOX 2491

HOBBS NM, 88241

Fax To: (575) 392-9376

Received: 03/17/2025 Sampling Date: 03/17/2025

Reported: 03/21/2025 Sampling Type: Soil

Project Name: AREA 51 SWD SOUTH Sampling Condition: Cool & Intact
Project Number: LAR - 102 Sample Received By: Alyssa Parras

Project Location: 32.74296, -103.541036

### Sample ID: SP 7 @ 2'6" (H251563-05)

BTEX 8021B	mg	/kg	Analyze	d By: JH					
Analyte	Result	Reporting Limit	Analyzed	Method Blank	BS	% Recovery	True Value QC	RPD	Qualifier
Benzene*	<0.050	0.050	03/19/2025	ND	2.07	104	2.00	15.7	
Toluene*	<0.050	0.050	03/19/2025	ND	2.08	104	2.00	13.6	
Ethylbenzene*	<0.050	0.050	03/19/2025	ND	2.04	102	2.00	12.8	
Total Xylenes*	<0.150	0.150	03/19/2025	ND	5.93	98.9	6.00	12.9	
Total BTEX	<0.300	0.300	03/19/2025	ND					
Surrogate: 4-Bromofluorobenzene (PID	84.5	% 71.5-13	14						
Chloride, SM4500CI-B	mg	/kg	Analyze	d By: CT					
Analyte	Result	Reporting Limit	Analyzed	Method Blank	BS	% Recovery	True Value QC	RPD	Qualifier
Chloride	160	16.0	03/18/2025	ND	432	108	400	0.00	
TPH 8015M	mg	/kg	Analyze	d By: MS					
Analyte	Result	Reporting Limit	Analyzed	Method Blank	BS	% Recovery	True Value QC	RPD	Qualifier
GRO C6-C10*	<10.0	10.0	03/18/2025	ND	219	110	200	2.20	
DRO >C10-C28*	107	10.0	03/18/2025	ND	203	101	200	3.33	
EXT DRO >C28-C36	28.0	10.0	03/18/2025	ND					
Surrogate: 1-Chlorooctane	95.4	% 44.4-14	15						
Surrogate: 1-Chlorooctadecane	89.9	% 40.6-15	:3						

Cardinal Laboratories \*=Accredited Analyte

PLEASE NOTE: Liability and Damages. Cardinal's liability and client's exclusive remedy for any claim arising, whether based in contract or tort, shall be limited to the amount paid by client for analyses. All claims, including those for negligence and any other cause whistoever shall be deemed waived unless made in writing and received by Cardinal within thirty (30) days after completion of the applicable service. In no event shall Cardinal be liable for incidental or consequential damages, including, without limitation, business interruptions, loss of use, or loss of profits incurred by client, its subsidiaries, affiliates or successors arising out of or related to the performance of the services hereunder by Cardinal, regardless of whether such claim is based upon any of the above stated reasons or otherwise. Results related only to the samples identified above. This report shall not be reproduced except in full with written approval of Cardinal Laboratories.

Celley D. Keene



### Analytical Results For:

DIAMONDBACK DISPOSAL SERVICE INC.
JUSTIN ROBERTS
P. O. BOX 2491
HORRS NM 88241

HOBBS NM, 88241

Fax To: (575) 392-9376

Received: 03/17/2025 Sampling Date: 03/17/2025

Reported: 03/21/2025 Sampling Type: Soil

Project Name: AREA 51 SWD SOUTH Sampling Condition: Cool & Intact
Project Number: LAR - 102 Sample Received By: Alyssa Parras

Applyzod By: 14

Project Location: 32.74296, -103.541036

ma/ka

### Sample ID: SP 6 @ 2' (H251563-06)

RTFY 8021R

BIEX 8021B	mg	/ <b>kg</b>	Anaiyze	а ву: ЈН					
Analyte	Result	Reporting Limit	Analyzed	Method Blank	BS	% Recovery	True Value QC	RPD	Qualifier
Benzene*	<0.050	0.050	03/19/2025	ND	2.00	100	2.00	2.95	
Toluene*	<0.050	0.050	03/19/2025	ND	2.05	103	2.00	1.49	
Ethylbenzene*	<0.050	0.050	03/19/2025	ND	2.00	100	2.00	0.861	
Total Xylenes*	<0.150	0.150	03/19/2025	ND	5.96	99.3	6.00	0.959	
Total BTEX	<0.300	0.300	03/19/2025	ND					
Surrogate: 4-Bromofluorobenzene (PID	99.5	% 71.5-13	4						
Chloride, SM4500CI-B	mg	/kg	Analyze	ed By: CT					
Analyte	Result	Reporting Limit	Analyzed	Method Blank	BS	% Recovery	True Value QC	RPD	Qualifier
Chloride	288	16.0	03/18/2025	ND	432	108	400	0.00	
TPH 8015M	mg,	/kg	Analyze	ed By: MS					
Analyte	Result	Reporting Limit	Analyzed	Method Blank	BS	% Recovery	True Value QC	RPD	Qualifier
GRO C6-C10*	<10.0	10.0	03/18/2025	ND	219	110	200	2.20	
DRO >C10-C28*	20.2	10.0	03/18/2025	ND	203	101	200	3.33	
EXT DRO >C28-C36	<10.0	10.0	03/18/2025	ND					
Surrogate: 1-Chlorooctane	98.3	% 44.4-14	5						
Surrogate: 1-Chlorooctadecane	96.1	% 40.6-15	3						

Cardinal Laboratories \*=Accredited Analyte

PLEASE NOTE: Liability and Damages. Cardinal's liability and client's exclusive remedy for any claim arising, whether based in contract or tort, shall be limited to the amount paid by client for analyses. All claims, including those for negligence and any other cause whistoever shall be deemed waived unless made in writing and received by Cardinal within thirty (30) days after completion of the applicable service. In no event shall Cardinal be liable for incidental or consequential damages, including, without limitation, business interruptions, loss of use, or loss of profits incurred by client, its subsidiaries, affiliates or successors arising out of or related to the performance of the services hereunder by Cardinal, regardless of whether such claim is based upon any of the above stated reasons or otherwise. Results relate only to the samples identified above. This report shall not be reproduced except in full with written approval of Cardinal Laboratories.

Celey D. Kreens



### **Notes and Definitions**

QM-07 The spike recovery was outside acceptance limits for the MS and/or MSD. The batch was accepted based on acceptable LCS recovery.

BS-3 Blank spike recovery outside of lab established statistical limits, but still within method limits. Data is not adversely affected.

ND Analyte NOT DETECTED at or above the reporting limit

RPD Relative Percent Difference

\*\* Samples not received at proper temperature of 6°C or below.

\*\*\* Insufficient time to reach temperature.

- Chloride by SM4500Cl-B does not require samples be received at or below 6°C

Samples reported on an as received basis (wet) unless otherwise noted on report

Cardinal Laboratories \*=Accredited Analyte

PLEASE NOTE: Liability and Damages. Cardinal's liability and client's exclusive remedy for any claim arising, whether based in contract or tort, shall be limited to the amount paid by client for analyses. All claims, including those for negligence and any other cause whistoever shall be deemed waived unless made in writing and received by Cardinal within thirty (30) days after completion of the applicable service. In no event shall Cardinal be liable for incidental or consequential damages, including, without limitation, business interruptions, loss of use, or loss of profits incurred by client, its subsidiaries, affiliates or successors arising out of or related to the performance of the services hereunder by Cardinal, regardless of whether such claim is based upon any of the above stated reasons or otherwise. Results relate only to the samples identified above. This report shall not be reproduced except in full with written approval of Cardinal Laboratories.

Celeg D. Kreene



# CHAIN-OF-CUSTODY AND ANALYSIS REQUEST

Page 9 of 9

101 East Marland, Hobbs, NM 88240 (575) 393-2326 FAX (575) 393-2476

	(0.0)					District Control of					20 00	2 10	i			[
Company Name: DiamondBack Disposals	dBack Disposals					BILL 10				AINAL OIG REGION	1 2		۱;			
Project Manager: Justin Roberts	Roberts				P.O. #:	2							_			
Address: 2525 NW County RD	ty RD				Diamondback Disposal	Disposal										
City: Hobbs	State: NM ZIP: 88240				Attn: Yesenia							_	_			_
Phone #: (575)-392-9996					Address:						1	_				_
Project #:	LAR-102				City:	41		_				_	_			
ame:	Area 51 SWD South				State:	zip:					- 0					
on:	32.741539, -103.541036				Phone #:						- (				1	
	losh James				Fax #:						t	_				
ille.		1	+	MATRIX	PRESERV.	SAMPLING	G				3					
Lab I.D.		IP.	$\neg$								C -	z				
	Sample I.D.	B)RAB OR (C)OM	CONTAINERS	VASTEWATER OIL IL LUDGE	THER: CID/BASE: CE / COOL OTHER:	DATE	TIME	9	ЕХТ	ВТЕХ	P I	M R O				F
1001543	EB1 @ 27	1		×	X	3/17/25	11:00 AM x		×	X			1	-		
	Sp1 @ 2'6"	70	_	×	х	3/17/25	11:02 AM x		Х	X		1	1	+		
20	SP7 @ 2'	ra	4	х	X.	3/17/25	11:04 AM x		×	X		1	1	+		
	SP2 @ 3'	(C)	-	Х	×	3/17/25	11:06 AM x		×	×		1	1	+		
1	SP7 @ 2.6"	ασ	_	×	х	3/17/25			×	×		1	1	+		
	SP6 @ 2'	ao	-	×	×	3/17/25	11:40 AM X		×	×						
			+													
			+											1 1	the Pardical within 30 days after on	completion of the
CRUEASE NOTE: Liability and Damages. Ca	EASE NOTE: Lability and Damages. Cardinal's lability and clear'ts exclusive remody for any claim arising whether bessed in contract or tort, shall be limited to any claim arising whether bessed in contract or tort, shall be limited to include that or contract or tort, shall be limited to include that or contract or to the shall be limited to the contract or tort, shall be limited to the contract or to the con	in contract or it limitation,	r tort, shall b business in	e limited to the amount pai iterruptions, loss of use	or tort, shall be limited to the amount paid by the cleent for the analyses. All claims including business interruptions, loss of use, or loss of profits incurred by client, its subsidiaries business interruptions, loss of the abrons stated reasons or otherwise.	S SILLI	including those for negligence and any other cause whistoorws som on openiors was resource. Insidiaries.	any other ca	use whatsoe	yer small be de	anness paris					29:2
Selinquished By:	relates or successors arising out of or related to the performance of services inscurate by various, or specific and by:    Date:   Date:   Received By:	Rec	Received By:	, y,			Verbal Result.	□ Ye emailed	. Please	provide	Email add	Add'I P	vironme	ntal@diamo	Verbal Result: ☐ Yes ☐ No Add'l Phone #: All Results are emailed. Please provide Email address: environmental@diamondbacknm.com	/2025 3
A belinquished By:	Date:	Rec	Received By:	Зу:			REMARKS:									no: 4/23
Osampler - UPS - Bus - Other:	Observed Temp. °C Corrected Temp. °C	200		Sample Condition Cool Intact Cool Intact No No		CHECKED BY: (Initials)	Turnaround Time: Stant  Rush Cool Int  Thermometer ID #140  Correction Factor (2-)	Cool Intact C		Observed Temp. *C	Bacteria (only) sample continuo id Temp. °C			Yes	ramon d	! to Imagi
ervei						8						-				ensei
FORM-006 R 3.2 10/07/21	: 10/07/21 † Cardinal cannot accept verbal changes. Please email changes to celey.keene@cardinallabsnm.com	chang	ges. Pl	ease email ch	anges to celey.	ceene@cardina	llabsnm.com									Rela

Sante Fe Main Office Phone: (505) 476-3441 General Information

Phone: (505) 629-6116
Online Phone Directory
https://www.emnrd.nm.gov/ocd/contact-us

# State of New Mexico Energy, Minerals and Natural Resources Oil Conservation Division 1220 S. St Francis Dr. Santa Fe, NM 87505

QUESTIONS

Action 450492

### **QUESTIONS**

Operator:	OGRID:
LARIO OIL & GAS CO	13089
260 N. Josephine St	Action Number:
Denver, CO 80206	450492
	Action Type:
	[C-141] Site Char./Remediation Plan C-141 (C-141-v-Plan)

### QUESTIONS

Prerequisites	
Incident ID (n#)	nAPP2506450529
Incident Name	NAPP2506450529 LARIO AREA 51 SWD PIPELINE @ 0
Incident Type	Produced Water Release
Incident Status	Remediation Plan Received

Location of Release Source	
Please answer all the questions in this group.	
Site Name	Lario Area 51 SWD Pipeline
Date Release Discovered	03/04/2025
Surface Owner	State

Incident Details	
Please answer all the questions in this group.	
Incident Type	Produced Water Release
Did this release result in a fire or is the result of a fire	No
Did this release result in any injuries	No
Has this release reached or does it have a reasonable probability of reaching a watercourse	No
Has this release endangered or does it have a reasonable probability of endangering public health	No
Has this release substantially damaged or will it substantially damage property or the environment	No
Is this release of a volume that is or may with reasonable probability be detrimental to fresh water	No

Nature and Volume of Release	
Material(s) released, please answer all that apply below. Any calculations or specific justifications for the volumes provided should be attached to the follow-up C-141 submission.	
Crude Oil Released (bbls) Details	Not answered.
Produced Water Released (bbls) Details	Cause: Corrosion   Pipeline (Any)   Produced Water   Released: 80 BBL (Unknown Released Amount)   Recovered: 80 BBL   Lost: 0 BBL.
Is the concentration of chloride in the produced water >10,000 mg/l	Yes
Condensate Released (bbls) Details	Not answered.
Natural Gas Vented (Mcf) Details	Not answered.
Natural Gas Flared (Mcf) Details	Not answered.
Other Released Details	Not answered.
Are there additional details for the questions above (i.e. any answer containing Other, Specify, Unknown, and/or Fire, or any negative lost amounts)	Not answered.

Operator:

General Information Phone: (505) 629-6116

Online Phone Directory https://www.emnrd.nm.gov/ocd/contact-us

# State of New Mexico Energy, Minerals and Natural Resources Oil Conservation Division 1220 S. St Francis Dr. Santa Fe, NM 87505

QUESTIONS, Page 2

Action 450492

QUESTIONS (continued)

OGRID:

LARIO OIL & GAS CO	13089	
260 N. Josephine St	Action Number:	
Denver, CO 80206	450492	
	Action Type: [C-141] Site Char./Remediation Plan C-141 (C-141-v-Plan)	
QUESTIONS		
Nature and Volume of Release (continued)		
Is this a gas only submission (i.e. only significant Mcf values reported)	No, according to supplied volumes this does not appear to be a "gas only" report.	
Was this a major release as defined by Subsection A of 19.15.29.7 NMAC	Yes	
Reasons why this would be considered a submission for a notification of a major release	From paragraph A. "Major release" determine using: (1) an unauthorized release of a volume, excluding gases, of 25 barrels or more.	
With the implementation of the 19.15.27 NMAC (05/25/2021), venting and/or flaring of natural gas (i.e	. gas only) are to be submitted on the C-129 form.	
Initial Response		
The responsible party must undertake the following actions immediately unless they could create a sa	afety hazard that would result in injury	
The source of the release has been stopped	True	
The impacted area has been secured to protect human health and the environment	True	
Released materials have been contained via the use of berms or dikes, absorbent pads, or other containment devices	True	
All free liquids and recoverable materials have been removed and managed appropriately	True	
If all the actions described above have not been undertaken, explain why	Not answered.	
	ation immediately after discovery of a release. If remediation has begun, please prepare and attach a narrative or ed or if the release occurred within a lined containment area (see Subparagraph (a) of Paragraph (5) of valuation in the follow-up C-141 submission.	
to report and/or file certain release notifications and perform corrective actions for relea the OCD does not relieve the operator of liability should their operations have failed to a	nowledge and understand that pursuant to OCD rules and regulations all operators are required ses which may endanger public health or the environment. The acceptance of a C-141 report by dequately investigate and remediate contamination that pose a threat to groundwater, surface does not relieve the operator of responsibility for compliance with any other federal, state, or	
I hereby agree and sign off to the above statement	Name: Jason Owsley Email: jasono@diamondbacknm.com Date: 04/09/2025	

General Information Phone: (505) 629-6116 Online Phone Directory

https://www.emnrd.nm.gov/ocd/contact-us

# **State of New Mexico Energy, Minerals and Natural Resources Oil Conservation Division** 1220 S. St Francis Dr. **Santa Fe, NM 87505**

QUESTIONS, Page 3

Action 450492

**QUESTIONS** (continued)

Operator:	OGRID:
LARIO OIL & GAS CO	13089
260 N. Josephine St	Action Number:
Denver, CO 80206	450492
	Action Type:
	[C-141] Site Char./Remediation Plan C-141 (C-141-v-Plan)

### QUESTIONS

Site Characterization	
Please answer all the questions in this group (only required when seeking remediation plan approva release discovery date.	l and beyond). This information must be provided to the appropriate district office no later than 90 days after the
What is the shallowest depth to groundwater beneath the area affected by the release in feet below ground surface (ft bgs)	Between 100 and 500 (ft.)
What method was used to determine the depth to ground water	Direct Measurement
Did this release impact groundwater or surface water	No
What is the minimum distance, between the closest lateral extents of the release and the following surface areas:	
A continuously flowing watercourse or any other significant watercourse	Greater than 5 (mi.)
Any lakebed, sinkhole, or playa lake (measured from the ordinary high-water mark)	Between ½ and 1 (mi.)
An occupied permanent residence, school, hospital, institution, or church	Between 1 and 5 (mi.)
A spring or a private domestic fresh water well used by less than five households for domestic or stock watering purposes	Between 1000 (ft.) and ½ (mi.)
Any other fresh water well or spring	Between ½ and 1 (mi.)
Incorporated municipal boundaries or a defined municipal fresh water well field	Greater than 5 (mi.)
A wetland	Between 500 and 1000 (ft.)
A subsurface mine	Greater than 5 (mi.)
An (non-karst) unstable area	Greater than 5 (mi.)
Categorize the risk of this well / site being in a karst geology	Low
A 100-year floodplain	Greater than 5 (mi.)
Did the release impact areas not on an exploration, development, production, or storage site	Yes

Remediation Plan		
Please answer all the questions that apply or are indicated. This information must be provided to the appropriate district office no later than 90 days after the release discovery date.		
Requesting a remediation plan approval with this submission	Yes	
Attach a comprehensive report demonstrating the lateral and vertical extents of soil contamination associated with the release have been determined, pursuant to 19.15.29.11 NMAC and 19.15.29.13 NMAC.		
Have the lateral and vertical extents of contamination been fully delineated	Yes	
Was this release entirely contained within a lined containment area	No	
Soil Contamination Sampling: (Provide the highest observable value for each, in milligrams per kilograms.)		
Chloride (EPA 300.0 or SM4500 CI B)	61600	
TPH (GRO+DRO+MRO) (EPA SW-846 Method 8015M)	136	
GRO+DRO (EPA SW-846 Method 8015M)	108	
BTEX (EPA SW-846 Method 8021B or 8260B)	0	
Benzene (EPA SW-846 Method 8021B or 8260B)	0	
Per Subsection B of 19.15.29.11 NMAC unless the site characterization report includes completed efforts at remediation, the report must include a proposed remediation plan in accordance with 19.15.29.12 NMAC which includes the anticipated timelines for beginning and completing the remediation.		
On what estimated date will the remediation commence	05/01/2025	
On what date will (or did) the final sampling or liner inspection occur	06/01/2025	
On what date will (or was) the remediation complete(d)	06/01/2025	
What is the estimated surface area (in square feet) that will be reclaimed	81604	
What is the estimated volume (in cubic yards) that will be reclaimed	9327	
What is the estimated surface area (in square feet) that will be remediated	81604	
What is the estimated volume (in cubic yards) that will be remediated	9327	
These estimated dates and measurements are recognized to be the best guess or calculation at the time of submission and may (be) change(d) over time as more remediation efforts are completed.		

The OCD recognizes that proposed remediation measures may have to be minimally adjusted in accordance with the physical realities encountered during remediation. If the responsible party has any need to significantly deviate from the remediation plan proposed, then it should consult with the division to determine if another remediation plan submission is required.

General Information Phone: (505) 629-6116

Online Phone Directory <a href="https://www.emnrd.nm.gov/ocd/contact-us">https://www.emnrd.nm.gov/ocd/contact-us</a>

# State of New Mexico Energy, Minerals and Natural Resources Oil Conservation Division 1220 S. St Francis Dr. Santa Fe, NM 87505

QUESTIONS, Page 4

Action 450492

**QUESTIONS** (continued)

Operator:	OGRID:
LARIO OIL & GAS CO	13089
260 N. Josephine St	Action Number:
Denver, CO 80206	450492
	Action Type:
	[C-141] Site Char./Remediation Plan C-141 (C-141-v-Plan)

### QUESTIONS

Remediation Plan (continued)	
appropriate district office no later than 90 days after the release discovery date.	
This remediation will (or is expected to) utilize the following processes to remediate / reduce contaminants:	
(Select all answers below that apply.)	
Yes	
LEA LAND LANDFILL [fEEM0112342028]	
Not answered.	

Per Subsection B of 19.15.29.11 NMAC unless the site characterization report includes completed efforts at remediation, the report must include a proposed remediation plan in accordance with 19.15.29.12 NMAC, which includes the anticipated timelines for beginning and completing the remediation.

I hereby certify that the information given above is true and complete to the best of my knowledge and understand that pursuant to OCD rules and regulations all operators are required to report and/or file certain release notifications and perform corrective actions for releases which may endanger public health or the environment. The acceptance of a C-141 report by the OCD does not relieve the operator of liability should their operations have failed to adequately investigate and remediate contamination that pose a threat to groundwater, surface water, human health or the environment. In addition, OCD acceptance of a C-141 report does not relieve the operator of responsibility for compliance with any other federal, state, or local laws and/or regulations.

I hereby agree and sign off to the above statement  Email: jasono@diamondbacknm.com  Date: 04/09/2025	I hereby agree and sign off to the above statement	Email: jasono@diamondbacknm.com
---	--	---------------------------------

The OCD recognizes that proposed remediation measures may have to be minimally adjusted in accordance with the physical realities encountered during remediation. If the responsible party has any need to significantly deviate from the remediation plan proposed, then it should consult with the division to determine if another remediation plan submission is required.

General Information Phone: (505) 629-6116

Online Phone Directory https://www.emnrd.nm.gov/ocd/contact-us

# State of New Mexico Energy, Minerals and Natural Resources Oil Conservation Division 1220 S. St Francis Dr. Santa Fe, NM 87505

QUESTIONS, Page 5

Action 450492

**QUESTIONS** (continued)

Operator:	OGRID:
LARIO OIL & GAS CO	13089
260 N. Josephine St	Action Number:
Denver, CO 80206	450492
	Action Type:
	[C-141] Site Char./Remediation Plan C-141 (C-141-v-Plan)

### QUESTIONS

Deferral Requests Only		
Only answer the questions in this group if seeking a deferral upon approval this submission. Each of the following items must be confirmed as part of any request for deferral of remediation.		
Requesting a deferral of the remediation closure due date with the approval of this submission	No	

General Information Phone: (505) 629-6116

Online Phone Directory https://www.emnrd.nm.gov/ocd/contact-us

# State of New Mexico Energy, Minerals and Natural Resources Oil Conservation Division 1220 S. St Francis Dr. Santa Fe, NM 87505

QUESTIONS, Page 6

Action 450492

Operator: LARIO OIL & GAS CO

QUESTIONS (continued)

OGRID: 13089

 260 N. Josephine St
 Action Number:

 Denver, CO 80206
 450492

Action Type: [C-141] Site Char./Remediation Plan C-141 (C-141-v-Plan)

QUESTIONS

Sampling Event Information

Last sampling notification (C-141N) recorded

{Unavailable.}

Remediation Closure Request

Only answer the questions in this group if seeking remediation closure for this release because all remediation steps have been completed.

Requesting a remediation closure approval with this submission

No

General Information Phone: (505) 629-6116

Online Phone Directory https://www.emnrd.nm.gov/ocd/contact-us

# State of New Mexico Energy, Minerals and Natural Resources Oil Conservation Division 1220 S. St Francis Dr. Santa Fe, NM 87505

CONDITIONS

Action 450492

### **CONDITIONS**

Operator:	OGRID:
LARIO OIL & GAS CO	13089
260 N. Josephine St	Action Number:
Denver, CO 80206	450492
	Action Type:
	[C-141] Site Char./Remediation Plan C-141 (C-141-v-Plan)

### CONDITIONS

Created By	Condition	Condition Date
nvelez	Remediation plan is approved as written except with the following condition; 1. Prior to backfilling the open excavation per 19.15.29.12D (2) NMAC, Lario Oil & Gas Company (Lario) must collect a minimum of one (1) 5pc from the media being used as backfill to verify that it meets non-waste containing, uncontaminated, earthen material with chloride concentrations less than 600 mg/kg as analyzed by EPA Method 300.0, or other test methods approved by the division. 2. Lario has 90-days (July 22, 2025) to submit to OCD its appropriate or final remediation closure report.	4/23/2025