Submit 1 Copy To Appropriate District Office	State of New Ivi		Form C-103
<u>District I</u> – (575) 393-6161 1625 N. French Dr., Hobbs, NM 88240	Energy, Minerals and Nat	ural Resources	Revised July 18, 2013 WELL API NO. 20, 205, 20224
<u>District II</u> – (575) 748-1283 811 S. First St., Artesia, NM 88210	OIL CONSERVATION	N DIVISION	30-025-28824
<u>District III</u> – (505) 334-6178 1000 Rio Brazos Rd., Aztec, NM 8741	1220 South St. Fra		5. Indicate Type of Lease STATE FEE
<u>District IV</u> - (505) 476-3460	Santa Fe, NM 8	7505	6. State Oil & Gas Lease No.
1220 S. St. Francis Dr., Santa Fe, NM 87505		~	
(DO NOT USE THIS FORM FOR PR	OTICES AND REPORTS ON WELL: OPOSALS TO DRILL OR TO DEEPEN OR PL	UG BACK TO A	7. Lease Name or Unit Agreement Name
DIFFERENT RESERVOIR. USE "AF PROPOSALS.)	PPLICATION FOR PERMIT" (FORM C-101) F	OR SUCH	NM BG State NCT 1
1. Type of Well: Oil Well	Gas Well Other		8. Well Number #6
2. Name of Operator	CrownQuest Operating LLC		9. OGRID Number 188294
3. Address of Operator	P.O. Box 53310, Midland, T	X 79710	10. Pool name or Wildcat Saunder Permo Upper Penn
4. Well Location	. 1980 feet from the N	21	80 F
Unit Letter G Section 14	1980 feet from the N Township 14S R	line and 218	80 feet from the E line NMPM County Lea
Section 11	11. Elevation (Show whether DF	·····O*	11112111
	4,200'		
12. Chec	k Appropriate Box to Indicate N	Nature of Notice,	Report or Other Data
NOTICE OF	INTENTION TO:	SUB	SEQUENT REPORT OF:
PERFORM REMEDIAL WORK		REMEDIAL WOR	K ☐ ALTERING CASING ☐
TEMPORARILY ABANDON PULL OR ALTER CASING	☐ CHANGE PLANS ☐ ☐ MULTIPLE COMPL ☐	COMMENCE DRI	
DOWNHOLE COMMINGLE			
CLOSED-LOOP SYSTEM OTHER:		OTHER:	
13. Describe proposed or co		pertinent details, and	give pertinent dates, including estimated date
of starting any proposed proposed completion or		C. For Multiple Cor	mpletions: Attach wellbore diagram of
	•		
1. Set 5 1/2" CIBP	@ 9,725'. Circ hole with MLF. P	ressure test csg.	Spot 25 sx cmt @ 9,725-9,575'.
2. Spot 25 sx cmt	@ 7,050-6,900'. (Tubb) @ 4,300-4,150'. (8 5/8" Shoe a	nd San Andres)	
4. Spot 25 sx cmt	@ 1,900-1,750'. (Yates) @ 535' – surface.	na San Andres)	
5. Spot 60 sx cmt 6. Cut off well hea	@ 535' – surface. id, verify cmt to surface, weld or	n Dry Hole Marke	er .
o. out on won not	ia, verify erric to barrage, were er	. Dry more marke	••
4" diameter 4"	tall Above Ground Marker	SEE A	ATTACHED CONDITIONS
i diamotor i	an 715070 Ground marker		PPROVAL
Spud Date: 8/7/1985	Rig Release D	ate:	
L.,,,,,,,,,,,,,,,,,,,,,,,,,,,,,,,,,,,,			
I hereby certify that the informat	ion above is true and complete to the b	est of my knowledge	e and belief.
100	0		
SIGNATURE SIGNATURE		Engineer	DATE 5-24-24
Type or print name For State Use Only	E-mail addres	s: sleyuge cro	432-559-9044
APPROVED BY:	y forther TITLE COR	mpliance Officer	A DATE 6/10/21
Conditions of Approval (if any):		1	DATE

CrownQuest Operating, LLC New Mexico "BG" State NCT-1 #6

1980' FNL, 2180' FEL, Sec. 14, T-14-S, R-33-E, Lea County, NM, API #30-025-28824

Pumping Unit Setup

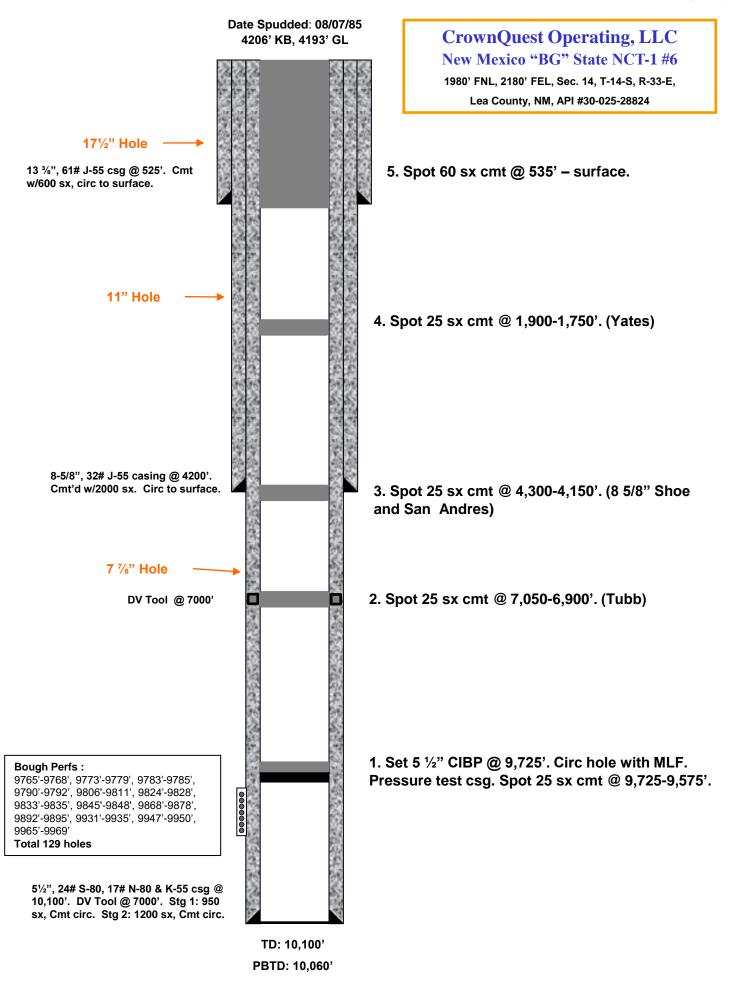
Chamption Conventional C-640-365-168		
Stroke Length:	124	in
SPM:	6	
Approx. Pump Spacing:		in
Motor:	Nema D	

Rod Record

1	Polish Rod	26.00 ft
1	1" Pony rods	6.00 ft
175	7/8" N97 rods	4,375.00 ft
210	3/4" N97 rods	5,250.00 ft
14	1.5" Kbar	350.00 ft
1	Stab Sub	4.00 ft
1	2.0" x 1.25" Pump	24.00 ft
	Total Length	10,035.00 ft

Tubing Record

1	KB Delta	10.00	ft
83	Jts 2-7/8" 6.5# N-80 Tbg (±)	2,636.08	
223	Jts 2-3/8" 4.7# N-80 Tbg (±)	7,082.48	ft
1	2-7/8" x 5-1/2" TAC	2.75	ft
13	Jts 2-3/8" 6.5# N-80 Tbg (±)	412.88	ft
1	2-3/8" MC SN	1.10	ft
1	Perf Sub	4.00	ft
1	Jts 2-7/8" 6.5# N-80 MH	31.00	ft
	Total Length	10,180.29	ft
	TAC Depth:	9,728.56	ft
	SN Depth:	10,144.19	ft



CONDITIONS OF APPROVAL FOR PLUGGING AND ABANDONMENT OCD - Southern District

The following is a guide or checklist in preparation of a plugging program, this is not all inclusive and care must be exercised in establishing special plugging programs in unique and unusual cases, Notify NMOCD District Office I (Hobbs) at (575)-263-6633 at least 24 hours before beginning work. After MIRU rig will remain on well until it is plugged to surface. OCD is to be notified before rig down.

Company representative will be on location during plugging procedures.

- **1.** A notice of intent to plug and abandon a wellbore is required to be approved before plugging operations are conducted. A cement evaluation tool is required in order to ensure isolation of producing formations, protection of water and correlative rights. A cement bond log or other accepted cement evaluation tool is to be provided to the division for evaluation if one has not been previously run or if the well did not have cement circulated to surface during the original casing cementing job or subsequent cementing jobs. Insure all bradenheads have been exposed, identified and valves are operational prior to rig up.
- **2.** Closed loop system is to be used for entire plugging operation. Upon completion, contents of steel pits are to be hauled to a permitted disposal location.
- **3.** Trucking companies being used to haul oilfield waste fluids to a disposal commercial or private- shall have an approved NMOCD C-133 permit. A copy of this permit shall be available in each truck used to haul waste products. It is the responsibility of the operator as well as the contractor, to verify that this permit is in place prior to performing work. Drivers shall be able to produce a copy upon request of an NMOCD Field inspector.
- 4. Filing a subsequent C-103 will serve as notification that the well has been plugged.
- **5.** A final C-103 shall be filed (and a site inspection by NMOCD Inspector to determine if the location is satisfactorily cleaned, all equipment, electric poles and trash has been removed to Meet NMOCD standards) before bonding can +be released.
- **6.** If work has not begun within 1 Year of the approval of this procedure, an extension request must be file stating the reason the well has not been plugged.
- 7. Squeeze pressures are not to exceed 500 psi, unless approval is given by NMOCD.
- **8.** Produced water will not be used during any part of the plugging operation.
- 9. Mud laden fluids must be placed between all cement plugs mixed at 25 sacks per 100 bbls of water.
- **10.** All cement plugs will be a minimum of 100' in length or a minimum of 25 sacks of cement, whichever is greater. 50' of calculated cement excess required for inside casing plugs and 100% calculated cement excess required on outside casing plugs.
- 11. Class 'C' cement will be used above 7500 feet.
- 12. Class 'H' cement will be used below 7500 feet.
- **13.** A cement plug is required to be set 50' above and 50' below, casing stubs, DV tools, attempted casing cut offs, cement tops outside casing, salt sections and anywhere the casing is perforated, these plugs require a 4 hour WOC and then will be tagged
- **14.** All Casing Shoes Will Be Perforated 50' below shoe depth and Attempted to be Squeezed, cement needs to be 50' above and 50' Below Casing Shoe inside the Production Casing.
- **16.** When setting the top out cement plug in production, intermediate and surface casing, wellbores should remain full at least 30 minutes after plugs are set
- 17. A CIBP is to be set within 100' of production perforations, capped with 100' of cement, WOC 4 hours and tag.
- **18.** A CIBP with 35' of cement may be used in lieu of the 100' plug if set with a bailer. This plug will be placed within 100' of the top perforation, (WOC 4 hrs and tag).

- 19. No more than 3000' is allowed between cement plugs in cased hole and 2000' in open hole.
- 20. Some of the Formations to be isolated with cement plugs are: These plugs to be set to isolate formation tops
- A) Fusselman
- B) Devonian
- C) Morrow
- D) Wolfcamp
- E) Bone Springs
- F) Delaware
- G) Any salt sections
- H) Abo
- I) Glorieta
- J) Yates.
- K) Potash---(In the R-111-P Area (Potash Mine Area),

A solid cement plug must be set across the salt section. Fluid used to mix the cement shall be saturated with the salts that are common to the section penetrated and in suitable proportions, not more than 3% calcium chloride (by weight of cement) will be considered the desired mixture whenever possible, woe 4 hours and tag, this plug will be SO' below the bottom and 50' above the top of the Formation.

21. If cement does not exist behind casing strings at recommended formation depths, the casing can be cut and pulled with plugs set at recommended depths. If casing is not pulled, perforations will be shot and cement squeezed behind casing, woe and tagged. These plugs will be set SO' below formation bottom to 50' above formation top inside the casing.

DRY HOLE MARKER REQ.UIRMENTS

The operator shall mark the exact location of the plugged and abandoned well with a steel marker not less than four inches in diameter, 3' below ground level with a plate of at least¼" welded to the top of the casing and the dry hole marker welded on the plate with the following information welded on the dry hole marker:

- 1. Operator name
- 2. Lease and Well Number
- 3. API Number
- 4. Unit letter
- 5. Quarter Section (feet from the North, South, East or West)
- 6. Section, Township and Range
- 7. Plugging Date
- 8. County

SPECIAL CASES ----AGRICULTURE OR PRARIE CHICKEN BREEDING AREAS

In these areas, a below ground marker is required with all pertinent information mentioned above on a plate, set 3' below ground level, a picture of the plate will be supplied to NMOCD for record, the exact location of the marker (longitude and latitude by GPS) will be provided to NMOCD (We typically require a current survey to verify the GPS)

SITE REMEDIATION DUE WITHIN ONE YEAR OF WELL PLUGGING COMPLETION

Office	o Appropriate District 3:	47 AM	State of New Me	exico		Form C-103 of 13
$\underline{\text{District I}} - (575)$	393-6161 Dr., Hobbs, NM 88240	Energy,	Minerals and Natu	ıral Resources	WELL API NO.	Revised July 18, 2013
<u>District II</u> – (575)		OIL CO	ONSERVATION	DIVISION	5. Indicate Type	30-025-28824
District III – (505	5) 334-6178 Rd., Aztec, NM 87410	12:	20 South St. Fra	ncis Dr.		FEE
District IV - (505	5) 476-3460		Santa Fe, NM 8'	7505	6. State Oil & G	
1220 S. St. France 87505	is Dr., Santa Fe, NM					
(DO NOT LISE T	SUNDRY NOT		PORTS ON WELLS		7. Lease Name of	or Unit Agreement Name
DIFFERENT RE	SERVOIR. USE "APPL				NM BG S	State NCT 1
PROPOSALS.) 1. Type of W		Gas Well	Other		8. Well Number	#10
2. Name of O	perator	CrownQues	st Operating LLC	;	9. OGRID Num	^{ber} 188294
3. Address of		P.O. Box 53	310, Midland, T	X 79710	10. Pool name o Saunder Perm	r Wildcat no Upper Penn
4. Well Locat	tion Letter <mark>G</mark>	. 1980 _{feet}	from the N	line and 21	80 fact for	om the Eline
Section		1001	vnship 14S R		NMPM	om the County Lea
Beetr			(Show whether DR			County
			4,200'			
TEMPORARIL PULL OR ALT DOWNHOLE CLOSED-LOC OTHER: 13. Descri of star propos 1. \$ 2. \$ 3. \$ 4. \$ 5. \$ 5. \$	COMMINGLE DP SYSTEM the proposed or comiting any proposed with the proposed or completion or responsed completion or responsed.	PLUG AND A CHANGE PL MULTIPLE C pleted operations ork). SEE RUL completion. 9,725'. Circ h 7,050-6,900' 4,300-4,150' 1,900-1,750' 535' – surfac	ABANDON ANS OMPL S. (Clearly state all personal sta	REMEDIAL WOR COMMENCE DR CASING/CEMEN OTHER: pertinent details, an C. For Multiple Co	ILLING OPNS. T JOB d give pertinent dampletions: Attach	EPORT OF: ALTERING CASING PAND A stes, including estimated date wellbore diagram of the well of the we
Spud Date:	8/7/1985		Rig Release Da	ate:		
I hereby certify	that the information	above is true ar	nd complete to the b	est of my knowledg	ge and belief.	
SIGNATURE_			TITLE		D	ATE
Type or print no	ame		F-mail address	s.	DI	HONE:
For State Use			L-man addres	o	FJ	
APPROVED B	Y:		TITLE		DA	ATE
Conditions of A	Approval (if any):					

CrownQuest Operating, LLC New Mexico "BG" State NCT-1 #6

1980' FNL, 2180' FEL, Sec. 14, T-14-S, R-33-E, Lea County, NM, API #30-025-28824

Pumping Unit Setup

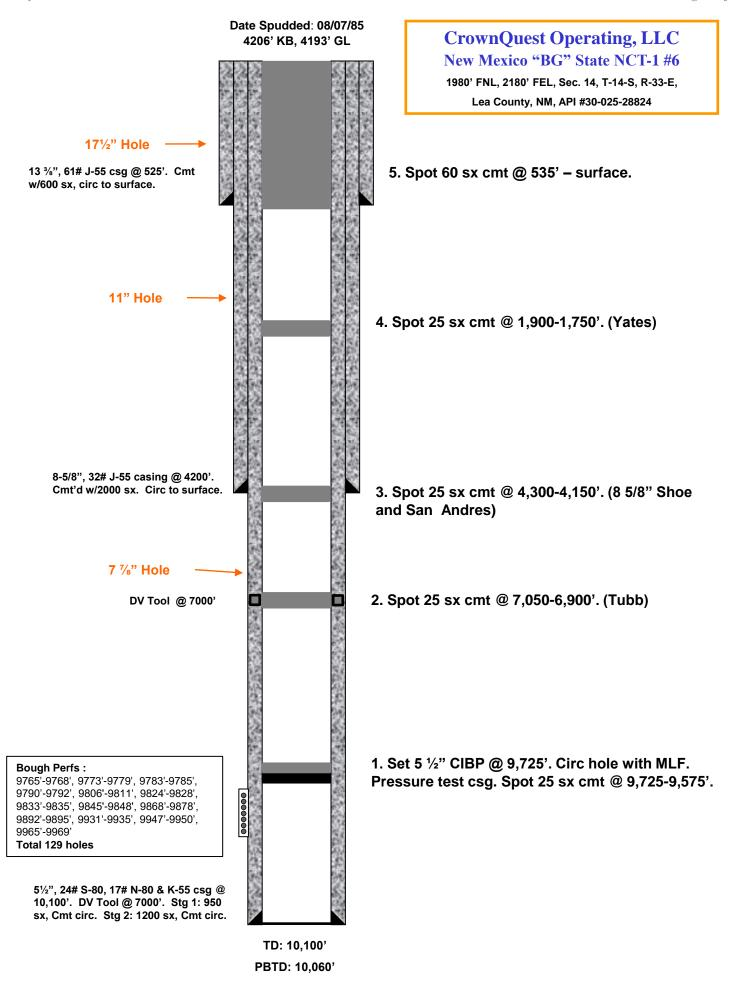
Chamption Conventional C-640-365-168		
Stroke Length:	124	in
SPM:	6	
Approx. Pump Spacing:		in
Motor:	Nema D	

Rod Record

	U. U.		
1	Polish Rod	26.00	ft
1	1" Pony rods	6.00	ft
175	7/8" N97 rods	4,375.00	ft
210	3/4" N97 rods	5,250.00	ft
14	1.5" Kbar	350.00	ft
1	Stab Sub	4.00	ft
1	2.0" x 1.25" Pump	24.00	ft
	Total Length	10,035.00	ft

Tubing Record

1	KB Delta	10.00	ft
83	Jts 2-7/8" 6.5# N-80 Tbg (±)	2,636.08	
223	Jts 2-3/8" 4.7# N-80 Tbg (±)	7,082.48	ft
1	2-7/8" x 5-1/2" TAC	2.75	ft
13	Jts 2-3/8" 6.5# N-80 Tbg (±)	412.88	ft
1	2-3/8" MC SN	1.10	ft
1	Perf Sub	4.00	ft
1	Jts 2-7/8" 6.5# N-80 MH	31.00	ft
	Total Length	10,180.29	ft
	TAC Depth:	9,728.56	ft
	SN Depth:	10,144.19	ft



Office	o Appropriate District 3:	47 AM	State of New Me	exico		Form C-103 of 13
$\underline{\text{District I}} - (575)$	393-6161 Dr., Hobbs, NM 88240	Energy,	Minerals and Natu	iral Resources	WELL API NO.	Revised July 18, 2013
<u>District II</u> – (575)		OIL CO	ONSERVATION	DIVISION	5 Indicate Type	30-025-28824
District III - (505	5) 334-6178	12:	20 South St. Frai	ncis Dr.	5. Indicate Type STATE	FEE
<u>District IV</u> – (505	Rd., Aztec, NM 87410 5) 476-3460		Santa Fe, NM 8'	7505	6. State Oil & G	
1220 S. St. Franc 87505	is Dr., Santa Fe, NM					
	SUNDRY NOT		PORTS ON WELLS		7. Lease Name of	or Unit Agreement Name
DIFFERENT RE	SERVOIR. USE "APPL				NM BG S	State NCT 1
PROPOSALS.) 1. Type of W		Gas Well	Other		8. Well Number	#10
2. Name of O	perator	CrownQues	st Operating LLC		9. OGRID Num	^{ber} 188294
3. Address of		P.O. Box 53	310, Midland, T	X 79710	10. Pool name o Saunder Perm	r Wildcat no Upper Penn
4. Well Locat	tion Letter <mark>G</mark>	. 1980 feet	from the N	line and 21	80 foot fre	om the Eline
Secti		1001	vnship 14S Ra		NMPM	County Lea
Beeti			(Show whether DR			County
			4,200'			
TEMPORARII PULL OR ALT DOWNHOLE CLOSED-LOC OTHER: 13. Descri of star propos 1. \$ 2. \$ 3. \$ 4. \$ 5. \$ 5. \$	COMMINGLE DP SYSTEM the proposed or comiting any proposed with the proposed or completion or responsed completion or responsed.	PLUG AND A CHANGE PL MULTIPLE C pleted operations ork). SEE RUL completion. 9,725'. Circ h 7,050-6,900' 4,300-4,150' 1,900-1,750' 535' – surfac	ABANDON ANS OMPL S. (Clearly state all personal	REMEDIAL WOR COMMENCE DR CASING/CEMEN OTHER: pertinent details, an C. For Multiple Control of the control of t	ILLING OPNS. T JOB	EPORT OF: ALTERING CASING
Spud Date:	8/7/1985		Rig Release Da	nte:		
I hereby certify	that the information	above is true an	nd complete to the b	est of my knowledg	ge and belief.	
SIGNATURE_			TITLE		D	ATE
Type or print n	ame		E-mail address	ş.·	DI	HONE:
For State Use			D man address	·	11	
APPROVED B	Y:		TITLE		DA	ATE
Conditions of A	Approval (if any):					

CrownQuest Operating, LLC New Mexico "BG" State NCT-1 #6

1980' FNL, 2180' FEL, Sec. 14, T-14-S, R-33-E, Lea County, NM, API #30-025-28824

Pumping Unit Setup

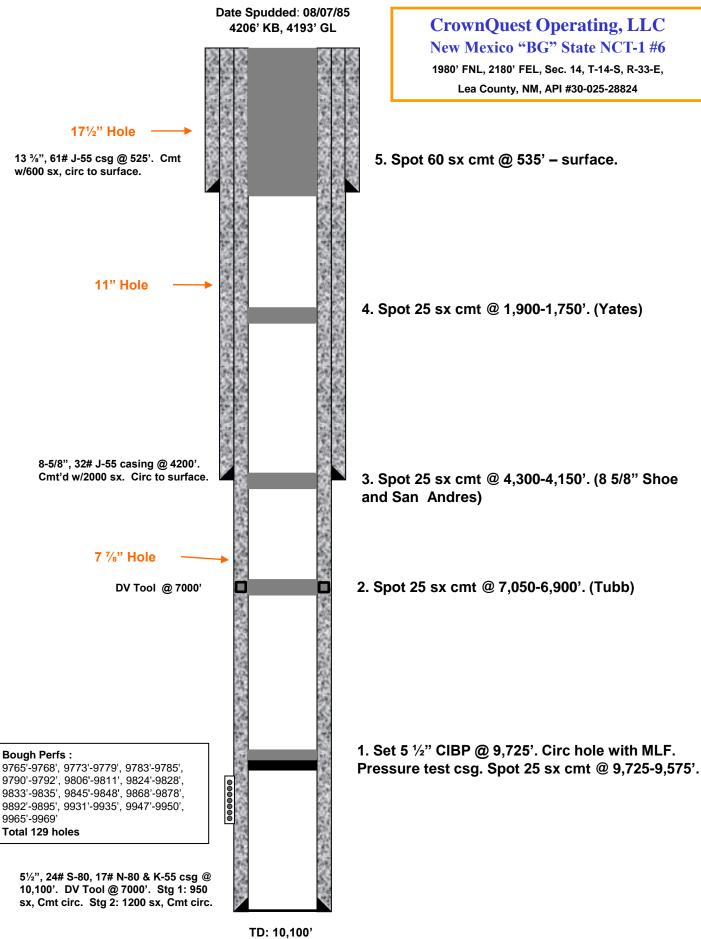
Chamption Conventional C-640-365-168		
Stroke Length:	124	in
SPM:	6	
Approx. Pump Spacing:		in
Motor:	Nema D	

Rod Record

1100 1100	5.4		
1	Polish Rod	26.00	ft
1	1" Pony rods	6.00	ft
175	7/8" N97 rods	4,375.00	ft
210	3/4" N97 rods	5,250.00	ft
14	1.5" Kbar	350.00	ft
1	Stab Sub	4.00	ft
1	2.0" x 1.25" Pump	24.00	ft
	Total Length	10 035 00	ft

Tubing Record

1	KB Delta	10.00	ft
83	Jts 2-7/8" 6.5# N-80 Tbg (±)	2,636.08	
223	Jts 2-3/8" 4.7# N-80 Tbg (±)	7,082.48	ft
1	2-7/8" x 5-1/2" TAC	2.75	ft
13	Jts 2-3/8" 6.5# N-80 Tbg (±)	412.88	ft
1	2-3/8" MC SN	1.10	ft
1	Perf Sub	4.00	ft
1	Jts 2-7/8" 6.5# N-80 MH	31.00	ft
	Total Length	10,180.29	ft
	TAC Depth:	9,728.56	ft
	SN Depth:	10,144.19	ft



PBTD: 10,060'

	5 5/26/2021-19:53:	47 AM	State of New Me	exico		Form C-103 of
Office <u>District I</u> – (575) 393-6161 1625 N. French Dr. Hobbe, NM 88240		Energy, Minerals and Natural Resources		WELL API NO.	Revised July 18, 2013	
1625 N. French Dr., Hobbs, NM 88240 <u>District II</u> – (575) 748-1283 811 S. First St., Artesia, NM 88210 <u>District III</u> – (505) 334-6178		OIL CONSERVATION DIVISION			30-025-28824	
			20 South St. Fran		5. Indicate Type STATE	
1000 Rio Brazos Rd., Aztec, NM 87410 District IV – (505) 476-3460			Santa Fe, NM 8'	7505	6. State Oil & G	
	is Dr., Santa Fe, NM					
			PORTS ON WELLS		7. Lease Name of	or Unit Agreement Name
,			OR TO DEEPEN OR PL MIT" (FORM C-101) FO		NM BG S	State NCT 1
PROPOSALS.) 1. Type of Well: Oil Well Gas Well Other				8. Well Number	#6	
Name of Operator CrownQuest Operating LLC			;	9. OGRID Num	ber 188294	
3. Address of Operator D. D. Boy 53210, Midland, TV 70710			10. Pool name o			
4. Well Locat		4000				
	Letter		from the N	line and 21		om the Eline
Section	on 14		vnship 14S Ra (Show whether DR		NMPM	County Lea
		11. Elevation	4,200'	, KKD, KI, GK, eic	(.)	
	12. Check	Appropriate E	Box to Indicate N	lature of Notice,	, Report or Other	: Data
	NOTICE OF I	NTENTION 1	TO:	SUE	SEQUENT RE	PORT OF:
	EMEDIAL WORK	-		REMEDIAL WOR	_	ALTERING CASING
TEMPORARIL PULL OR ALT] CHANGE PL] MULTIPLE C	 -	COMMENCE DR	RILLING OPNS.	P AND A
DOWNHOLE			OMPL	CASING/CEIVIEN	NI JOB	
CLOSED-LOC						
OTHER:	h 1		Classis state all	OTHER:	. 4	
						es, including estimated date wellbore diagram of
	sed completion or re				F	
1. S	Set 5 ½" CIBP @	9,725'. Circ h	nole with MLF. P	ressure test csq	ı. Spot 25 sx cm	t @ 9,725-9,575'.
2. 5	Spot 25 sx cmt @	7,050-6,900	. (Tubb)		' '	
3. S 4. S	Spot 25 sx cmt (a Spot 25 sx cmt (a	0 4,300-4,150 6 1 900-1 750	. (Tubb) . (8 5/8" Shoe ai . (Yates)	nd San Andres)		
5. 8	Spot 60 sx cmt (a) 535' – surtad	ce.			
6. C	Cut off well head	, verify cmt to	surface, weld on	Dry Hole Mark	er.	
Г						
Spud Date:	8/7/1985		Rig Release Da	ate:		
L.						
hereby certify	that the information	ahove is true ar	nd complete to the b	est of my knowledd	ge and helief	
nereby certify	that the information	i above is true ar	id complete to the o	est of my knowledg	ge and benef.	
SIGNATURE		TITLE		D	ATE	
Type or print name		E-mail address:		PI	HONE:	
For State Use					1.	
APPROVED R	Y:		TITLE		DA	ATE
Conditions of A	Approval (if any):				Dr	~

CrownQuest Operating, LLC New Mexico "BG" State NCT-1 #6

1980' FNL, 2180' FEL, Sec. 14, T-14-S, R-33-E, Lea County, NM, API #30-025-28824

Pumping Unit Setup

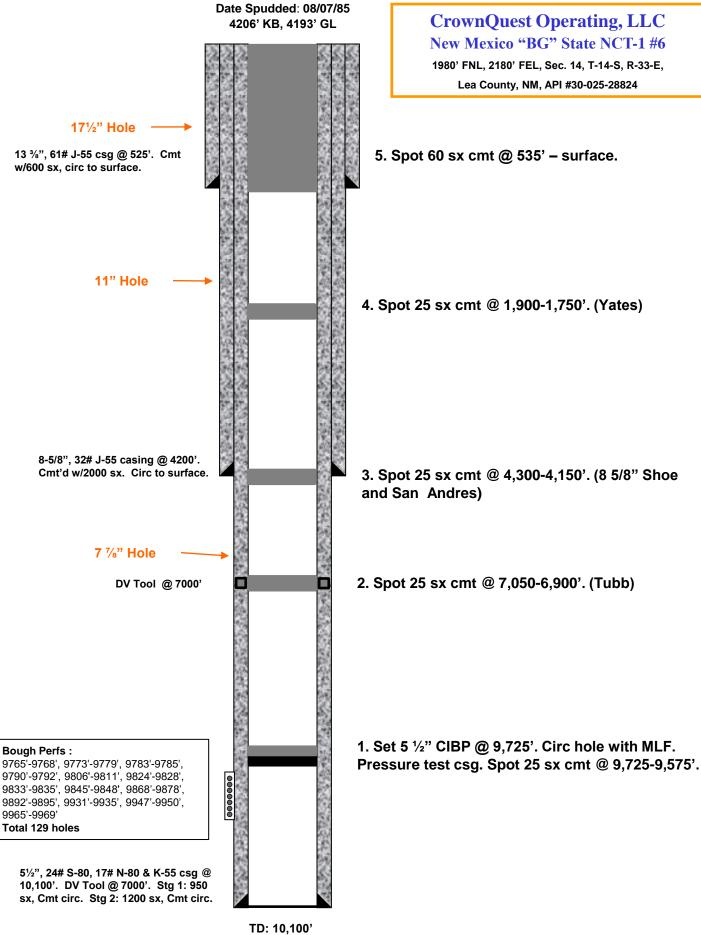
Chamption Conventional C-640-365-168	
Stroke Length:	124 in
SPM:	6
Approx. Pump Spacing:	in
Motor:	Nema D

Rod Record

1	Polish Rod	26.00 ft
1	1" Pony rods	6.00 ft
175	7/8" N97 rods	4,375.00 ft
210	3/4" N97 rods	5,250.00 ft
14	1.5" Kbar	350.00 ft
1	Stab Sub	4.00 ft
1	2.0" x 1.25" Pump	24.00 ft
	Total Length	10,035.00 ft

Tubing Record

1	KB Delta	10.00	ft
83	Jts 2-7/8" 6.5# N-80 Tbg (±)	2,636.08	
223	Jts 2-3/8" 4.7# N-80 Tbg (±)	7,082.48	ft
1	2-7/8" x 5-1/2" TAC	2.75	ft
13	Jts 2-3/8" 6.5# N-80 Tbg (±)	412.88	ft
1	2-3/8" MC SN	1.10	ft
1	Perf Sub	4.00	ft
1	Jts 2-7/8" 6.5# N-80 MH	31.00	ft
	Total Length	10,180.29	ft
	TAC Depth:	9,728.56	ft
	SN Depth:	10,144.19	ft



PBTD: 10,060'

District I
1625 N. French Dr., Hobbs, NM 88240
Phone: (575) 393-6161 Fax: (575) 393-0720

District II 811 S. First St., Artesia, NM 88210 Phone:(575) 748-1283 Fax:(575) 748-9720

District III 1000 Rio Brazos Rd., Aztec, NM 87410 Phone:(505) 334-6178 Fax:(505) 334-6170

1220 S. St Francis Dr., Santa Fe, NM 87505 Phone:(505) 476-3470 Fax:(505) 476-3462

State of New Mexico Energy, Minerals and Natural Resources Oil Conservation Division 1220 S. St Francis Dr. **Santa Fe, NM 87505**

CONDITIONS

Action 29599

CONDITIONS

Г	Operator:	OGRID:
	CROWNQUEST OPERATING, LLC	213190
	P.O. Box 53310	Action Number:
	Midland, TX 79710	29599
		Action Type:
l		[C-103] NOI Plug & Abandon (C-103F)

CONDITIONS

Created By	Condition	Condition Date
kfortner	See attached conditions of approval	6/10/2021