# Sundry Print Report

U.S. Department of the Interior BUREAU OF LAND MANAGEMENT

Well Name: VACA DRAW 9418 JV P Well Location: T25S / R33E / SEC 10 /

NWNE / 32.151303 / -103.557583

County or Parish/State: LEA /

NM

Well Number: 3H Type of Well: OIL WELL Allottee or Tribe Name:

Lease Number: NMNM97153 Unit or CA Name: Unit or CA Number:

US Well Number: 3002541622 Well Status: Temporarily Abandoned Operator: BTA OIL

PRODUCERS LLC

#### **Notice of Intent**

**Sundry ID: 2669583** 

Type of Submission: Notice of Intent

Type of Action: Temporary Abandonment

Date Sundry Submitted: 05/02/2022 Time Sundry Submitted: 02:33

Date proposed operation will begin: 05/16/2022

**Procedure Description:** 

#### **Surface Disturbance**

Is any additional surface disturbance proposed?: No

# **NOI Attachments**

#### **Procedure Description**

Vaca\_Draw\_3H\_\_\_BLM\_Sundry\_for\_TA\_20220502143003.pdf

Vaca\_Draw\_3H\_\_\_Purposed\_20220502142954.pdf

Vaca\_Draw\_3H\_\_\_Current\_20220502142945.pdf

Procedure\_\_\_TA\_Vaca\_Draw\_3H\_20220502142925.pdf

Accepted for Record Only

SUBJECT TO LIKE APPROVAL BY BLM

Xx

NMOCD 6/29/22

eceived by OCD: 5/27/2022 6:59:06 AM P

Well Location: T25S / R33E / SEC 10 /

NWNE / 32.151303 / -103.557583

County or Parish/State: LEA/ 2 of

Well Number: 3H

Type of Well: OIL WELL

**Allottee or Tribe Name:** 

Lease Number: NMNM97153

**Unit or CA Name:** 

**Unit or CA Number:** 

**US Well Number:** 3002541622

Well Status: Temporarily Abandoned

Operator: BTA OIL PRODUCERS LLC

# **Conditions of Approval**

### **Specialist Review**

TA\_COA\_20220526112951.pdf

# **Operator**

I certify that the foregoing is true and correct. Title 18 U.S.C. Section 1001 and Title 43 U.S.C. Section 1212, make it a crime for any person knowingly and willfully to make to any department or agency of the United States any false, fictitious or fraudulent statements or representations as to any matter within its jurisdiction. Electronic submission of Sundry Notices through this system satisfies regulations requiring a

**Operator Electronic Signature: KEVIN JONES** Signed on: MAY 02, 2022 02:33 PM

Name: BTA OIL PRODUCERS LLC

Title: Completion Foreman

Street Address: 104 S PECOS

City: MIDLAND State: TX

Phone: (432) 682-3753

Email address: KJONES@BTAOIL.COM

#### **Field**

**Representative Name:** 

**Street Address:** 

City:

Phone:

**Email address:** 

# **BLM Point of Contact**

Signature: Zota Stevens

**BLM POC Name: ZOTA M STEVENS BLM POC Title:** Petroleum Engineer

**BLM POC Phone:** 5752345998 BLM POC Email Address: ZSTEVENS@BLM.GOV

Zip:


**Disposition:** Approved Disposition Date: 05/26/2022

State:

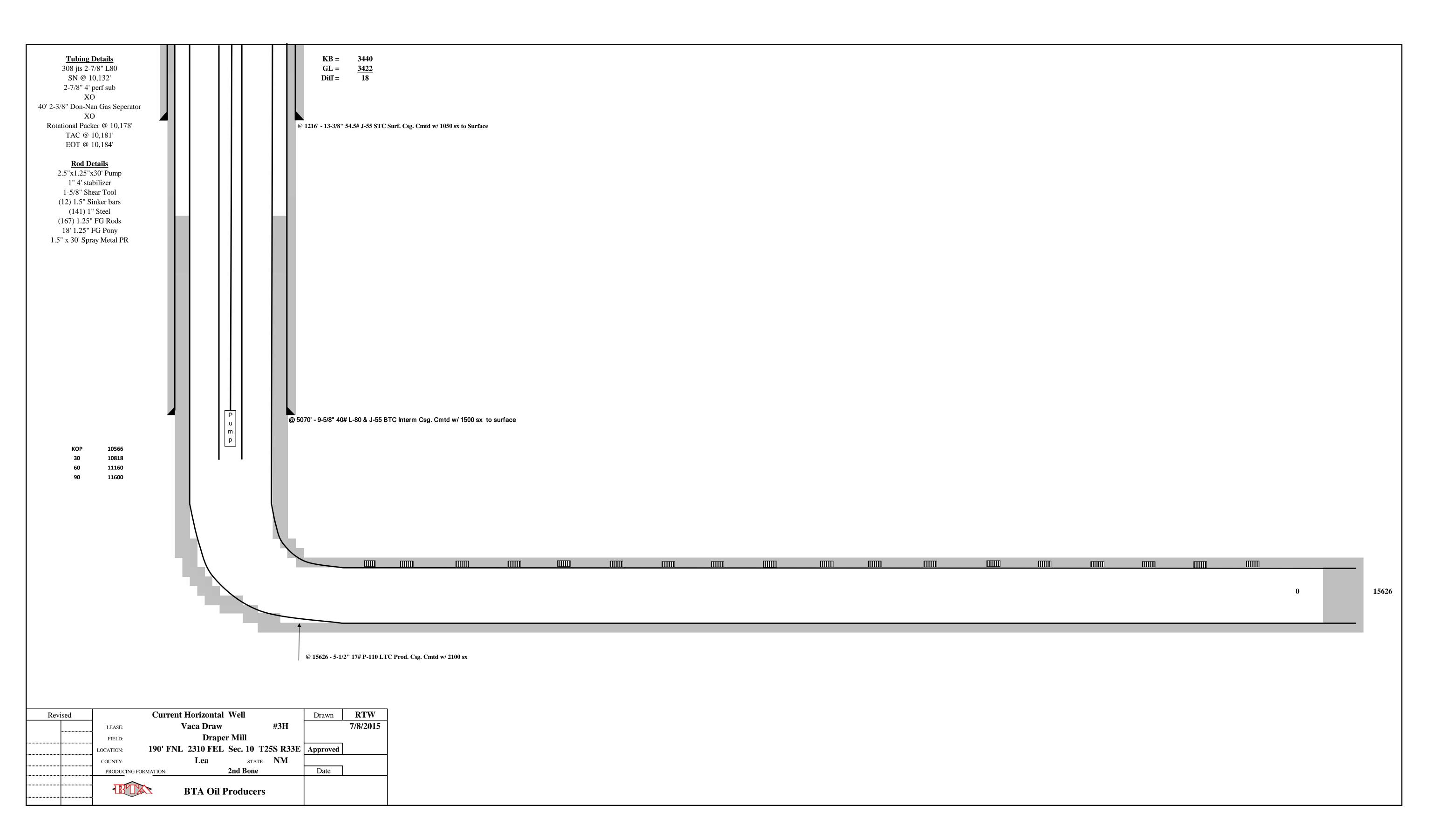
Page 2 of 2

Circle by Copy Po Appropriate 206:59:06 AM Office	State of New Me			Page 3 01
1625 N. French Dr., Hobbs, NM 88240	Energy, Minerals and Natural Resources OIL CONSERVATION DIVISION 1220 South St. Francis Dr. Santa Fe, NM 87505		Revised July WELL API NO.	18, 2013
511 5. 1 list 5t., 7 litesia, 1 livi 65210			30-025-41622 5. Indicate Type of Lease	
<u>District III</u> – (505) 334-6178 1000 Rio Brazos Rd., Aztec, NM 87410			STATE FEE 6. State Oil & Gas Lease No.	
<u>District IV</u> – (505) 476-3460 1220 S. St. Francis Dr., Santa Fe, NM 87505			NMNM97153	
SUNDRY NOTICES AN (DO NOT USE THIS FORM FOR PROPOSALS TO		JG BACK TO A	7. Lease Name or Unit Agreement	Name
DIFFERENT RESERVOIR. USE "APPLICATION FOR PERMIT" (FORM C-101) FOR SUCH PROPOSALS.)  1. Type of Well: Oil Well  Gas Well  Other			9418 JV-P Vaca Draw 8. Well Number 3H	
2. Name of Operator BTA Oil Producers LLC			9. OGRID Number 260297	
3. Address of Operator			10. Pool name or Wildcat	,
104 S. Pecos, Midland, TX 79701			Red Hills; Bone Springs, Upper Sha	ile
4. Well Location Unit Letter B: 190	feet from theNorth_	line and 2	2310feet from the _East	line
Section 10	Township 25S	Range 33E	NMPM Lea Count	_
11. El	evation (Show whether DR,			
12 Check Approp	riate Box to Indicate N	ature of Notice	Report or Other Data	
11 1		•	•	
			SEQUENT REPORT OF: $ \langle \qquad \qquad \Box \qquad \text{ALTERING CASI} $	NG 🗆
PERFORM REMEDIAL WORK  PLUG AND ABANDON  REMEDIAL WORI TEMPORARILY ABANDON  CHANGE PLANS  COMMENCE DRI			LLING OPNS. P AND A	
<del></del>	TIPLE COMPL	CASING/CEMENT	<del></del>	_
DOWNHOLE COMMINGLE				
CLOSED-LOOP SYSTEM  OTHER:	П	OTHER:		
13. Describe proposed or completed ope of starting any proposed work). SE proposed completion or recompletion	E RULE 19.15.7.14 NMAC		I give pertinent dates, including estim inpletions: Attach wellbore diagram of	
2) MIRU Pulling Unit and reverse	e unit package.			
	g down, send pump in to DonNan	for inspection.		
4) Release TAC, NDWH, NU XC	O spool and 7-1/16" 5M BOP.			
5) MIRU Tubing Scanners, POH	scanning and laying down prod. tu	ibing (keep yellow band	only).	
6) MIRU WL unit, RIH w/CIBP	for 5-1/2" 17#. RIH and Set @ 10,	500' +/- 15', bail 35' cla	ss H on top of plug.	
7) RIH w/ production tubing, tag	cement and note in report.			
8) Circulate PKR fluid.				
9) Test Casing to 500 psi for 30 n	nins.			
10) ND BOP, and NUWH.				
11) RDMO pulling unit and all ec 12) Set up official MIT with NMO	quipment. OCD, send chart into office upon c	completion.		
Spud Date:	Rig Release Da	ite:		
L		<u> </u>		
hereby certify that the information above is	true and complete to the be	est of my knowledge	e and belief.	
La Donn				
SIGNATURE:	TITLE: Produ	ction Superintender	nt DATE: <u>5/27/2022</u>	
Type or print name: <u>Kevin Jones</u> E-mail add For State Use Only	lress: <u>kjones@btaoil.com</u> I	PHONE: <u>432-664-5</u>	<u>452</u>	
APPROVED BY:	TITLE		DATE	
Conditions of Approval (if any): eased to Imaging: 7/6/2022 8:15:51 AM				

Page 4 of 12



Page 5 of 12





# BTA Oil Producers 9418 Vaca Draw #3H TA Wellbore Lea County, New Mexico

## **Procedure**

- 1) Check anchors. Re-test if necessary.
- 2) MIRU Pulling Unit and reverse unit package.
- 3) Unhang and POH w/rods laying down, send pump in to DonNan for inspection.
- 4) Release TAC, NDWH, NU XO spool and 7-1/16" 5M BOP.
- 5) MIRU Tubing Scanners, POH scanning and laying down prod. tubing (keep yellow band only).
- 6) MIRU WL unit, RIH w/CIBP for 5-1/2" 17#. RIH and Set @ 10,500' +/- 15'
- 7) Bail 35' of cement on top of plug.
- 8) RIH w/ production tubing, tag cement and note in report.
- 9) Circulate PKR fluid.
- 10) Test Casing to 500 psi for 30 mins.
- 11) ND BOP, and NUWH.
- 12) RDMO pulling unit and all equipment.
- 13) Set up official MIT with NMOCD, send chart in to office upon completion.

BTA Oil Producers 9418 Vaca Draw #3H TA Procedure Lea County, New Mexico

# Sundry Print Report

U.S. Department of the Interior BUREAU OF LAND MANAGEMENT

Well Name: VACA DRAW 9418 JV P Well Location: T25S / R33E / SEC 10 / County or Parish/State: LEA /

NWNE / 32.151303 / -103.557583

Well Number: 3H Type of Well: OIL WELL Allottee or Tribe Name:

Lease Number: NMNM97153 Unit or CA Name: Unit or CA Number:

US Well Number: 3002541622 Well Status: Temporarily Abandoned Operator: BTA OIL

PRODUCERS LLC

#### **Notice of Intent**

**Sundry ID**: 2669583

Type of Submission: Notice of Intent

Type of Action: Temporary Abandonment

Date Sundry Submitted: 05/02/2022 Time Sundry Submitted: 02:33

Date proposed operation will begin: 05/16/2022

**Procedure Description:** 

# **Surface Disturbance**

Is any additional surface disturbance proposed?: No

# **NOI Attachments**

#### **Procedure Description**

Vaca\_Draw\_3H\_\_\_BLM\_Sundry\_for\_TA\_20220502143003.pdf

Vaca\_Draw\_3H\_\_\_Purposed\_20220502142954.pdf

Vaca\_Draw\_3H\_\_\_Current\_20220502142945.pdf

Procedure\_\_\_TA\_Vaca\_Draw\_3H\_20220502142925.pdf

eceived by OCD: 5/27/2022 6:59:06 AM P

Well Location: T25S / R33E / SEC 10 /

NWNE / 32.151303 / -103.557583

County or Parish/State: LEA/

NM

Well Number: 3H

Type of Well: OIL WELL

Allottee or Tribe Name:

Lease Number: NMNM97153

**Unit or CA Name:** 

**Unit or CA Number:** 

**US Well Number:** 3002541622

Well Status: Temporarily Abandoned

Operator: BTA OIL PRODUCERS LLC

# **Conditions of Approval**

### **Specialist Review**

TA\_COA\_20220526112951.pdf

# **Operator**

I certify that the foregoing is true and correct. Title 18 U.S.C. Section 1001 and Title 43 U.S.C. Section 1212, make it a crime for any person knowingly and willfully to make to any department or agency of the United States any false, fictitious or fraudulent statements or representations as to any matter within its jurisdiction. Electronic submission of Sundry Notices through this system satisfies regulations requiring a

Operator Electronic Signature: KEVIN JONES Signed on: MAY 02, 2022 02:33 PM

Name: BTA OIL PRODUCERS LLC

Title: Completion Foreman

Street Address: 104 S PECOS

City: MIDLAND State: TX

Phone: (432) 682-3753

Email address: KJONES@BTAOIL.COM

#### **Field**

**Representative Name:** 

**Street Address:** 

City:

Zip:

State:

Phone:

Email address:

# **BLM Point of Contact**

Signature: Zota Stevens

BLM POC Name: ZOTA M STEVENS BLM POC Title: Petroleum Engineer

BLM POC Phone: 5752345998 BLM POC Email Address: ZSTEVENS@BLM.GOV

**Disposition:** Approved **Disposition Date:** 05/26/2022

isposition. Approved Disposition Date: 05/20/2020

Page 2 of 2

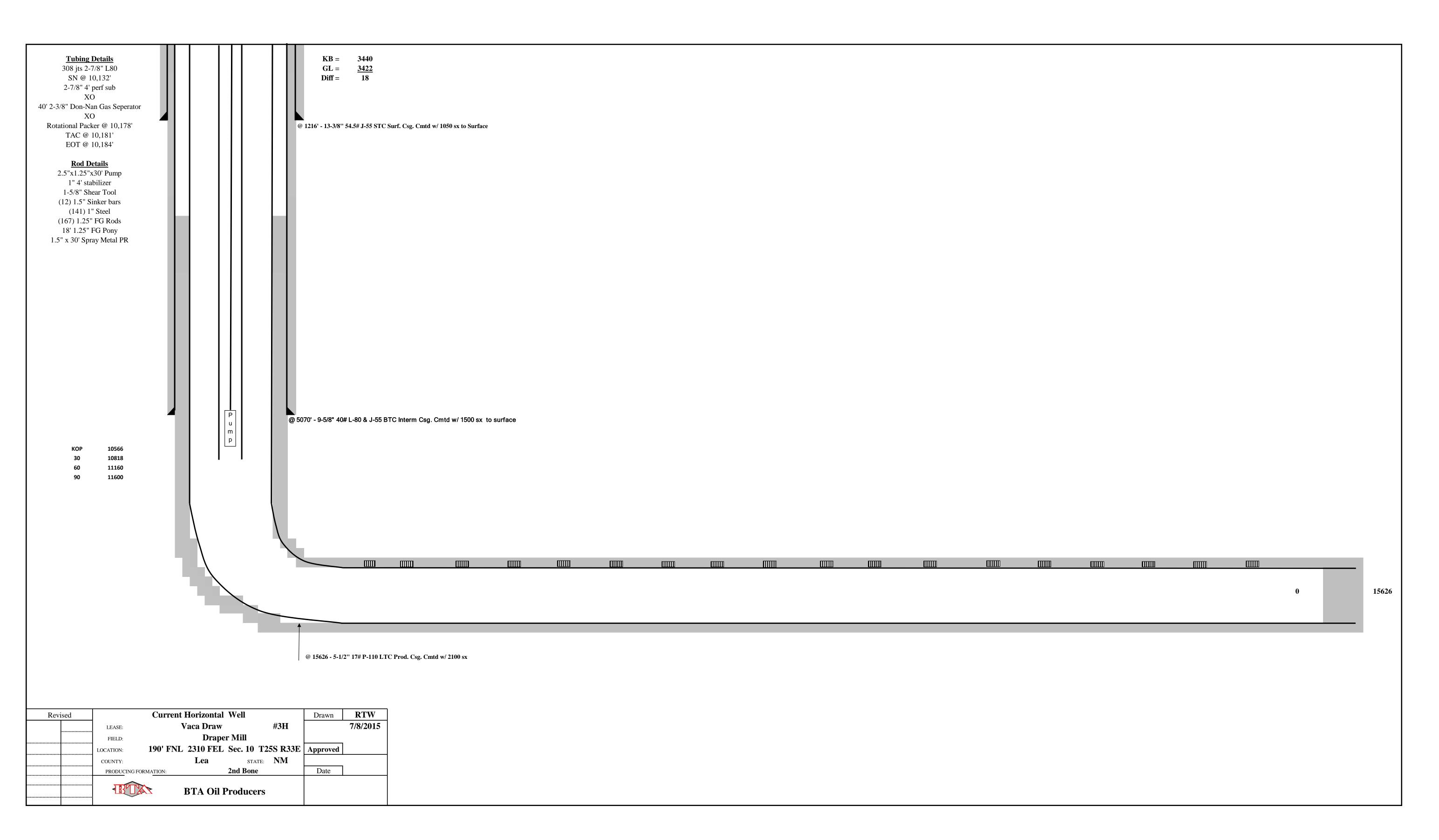


# BTA Oil Producers 9418 Vaca Draw #3H TA Wellbore Lea County, New Mexico


## **Procedure**

- 1) Check anchors. Re-test if necessary.
- 2) MIRU Pulling Unit and reverse unit package.
- 3) Unhang and POH w/rods laying down, send pump in to DonNan for inspection.
- 4) Release TAC, NDWH, NU XO spool and 7-1/16" 5M BOP.
- 5) MIRU Tubing Scanners, POH scanning and laying down prod. tubing (keep yellow band only).
- 6) MIRU WL unit, RIH w/CIBP for 5-1/2" 17#. RIH and Set @ 10,500' +/- 15'
- 7) Bail 35' of cement on top of plug.
- 8) RIH w/ production tubing, tag cement and note in report.
- 9) Circulate PKR fluid.
- 10) Test Casing to 500 psi for 30 mins.
- 11) ND BOP, and NUWH.
- 12) RDMO pulling unit and all equipment.
- 13) Set up official MIT with NMOCD, send chart in to office upon completion.

BTA Oil Producers 9418 Vaca Draw #3H TA Procedure Lea County, New Mexico Page 10 of 12



Page 11 of 12



District I
1625 N. French Dr., Hobbs, NM 88240
Phone: (575) 393-6161 Fax: (575) 393-0720 District II

811 S. First St., Artesia, NM 88210 Phone:(575) 748-1283 Fax:(575) 748-9720 District III

1000 Rio Brazos Rd., Aztec, NM 87410 Phone:(505) 334-6178 Fax:(505) 334-6170

1220 S. St Francis Dr., Santa Fe, NM 87505 Phone:(505) 476-3470 Fax:(505) 476-3462

**State of New Mexico Energy, Minerals and Natural Resources Oil Conservation Division** 1220 S. St Francis Dr. **Santa Fe, NM 87505** 

CONDITIONS

Action 111490

#### **CONDITIONS**

Operator:	OGRID:
BTA OIL PRODUCERS, LLC	260297
104 S Pecos	Action Number:
Midland, TX 79701	111490
	Action Type:
	[C-103] NOI Temporary Abandonment (C-103I)

#### CONDITIONS

Created By	Condition	Condition Date
kfortner	Like approval from BLM	6/29/2022