Sundry Print Report

U.S. Department of the Interior BUREAU OF LAND MANAGEMENT

Well Name: HICCUP A Well Location: T26N / R12W / SEC 3 / County or Parish/State: SAN

Well Number: 1 Type of Well: CONVENTIONAL GAS Allottee or Tribe Name:

WELL

Lease Number: NMSF080384B Unit or CA Name: Unit or CA Number:

US Well Number: 3004530249 Well Status: Abandoned Operator: MUSTANG

RESOURCES LLC

Subsequent Report

Sundry ID: 2677269

Type of Submission: Subsequent Report

Type of Action: Plug and Abandonment

Date Sundry Submitted: 06/16/2022 Time Sundry Submitted: 09:49

Date Operation Actually Began: 05/18/2022

Actual Procedure: See attached P&A procedure and subsequent WBD.

SR Attachments

Actual Procedure

Hiccup_A1_P_A_Summary_for_Reporting_wit_WBD_22_06_16_20220616094928.pdf

Page 1 of 2

eceived by OCD: 6/23/2022 8:48:23 AM Well Name: HICCUP A

Well Location: T26N / R12W / SEC 3 /

NWNW / 36.521287 / -108.104922

County or Parish/State: SAN 20

JUAN / NM

Well Number: 1

Type of Well: CONVENTIONAL GAS

Unit or CA Number:

Allottee or Tribe Name:

Lease Number: NMSF080384B

Well Status: Abandoned

Unit or CA Name:

Operator: MUSTANG RESOURCES LLC

Operator

US Well Number: 3004530249

I certify that the foregoing is true and correct. Title 18 U.S.C. Section 1001 and Title 43 U.S.C. Section 1212, make it a crime for any person knowingly and willfully to make to any department or agency of the United States any false, fictitious or fraudulent statements or representations as to any matter within its jurisdiction. Electronic submission of Sundry Notices through this system satisfies regulations requiring a

Signed on: JUN 16, 2022 09:49 AM **Operator Electronic Signature: DEB LEMON**

Name: MUSTANG RESOURCES LLC

Title: RegulatoryManager

Street Address: 1660 Lincoln St., Ste 1450

State: CO City: Denver

Phone: (720) 550-7507

Email address: dlemon@mustangresourcesllc.com

Field

Representative Name:

Street Address:

City:

State:

Zip:

Phone:

Email address:

BLM Point of Contact

BLM POC Name: KENNETH G RENNICK BLM POC Title: Petroleum Engineer

BLM POC Phone: 5055647742 BLM POC Email Address: krennick@blm.gov

Disposition: Accepted Disposition Date: 06/16/2022

Signature: Kenneth Rennick

Page 2 of 2

P&A Subsequent Report

Company: Mustang Resources, LLC

Well: Hiccup A 1

County/ST: San Juan, New Mexico

Location: Sec 3, T26N, R12W 1145' FNL & 895' FWL (D)

Elevation: 6040' GL, 6045' KB API No. API# 30-045-30249

5/19/22

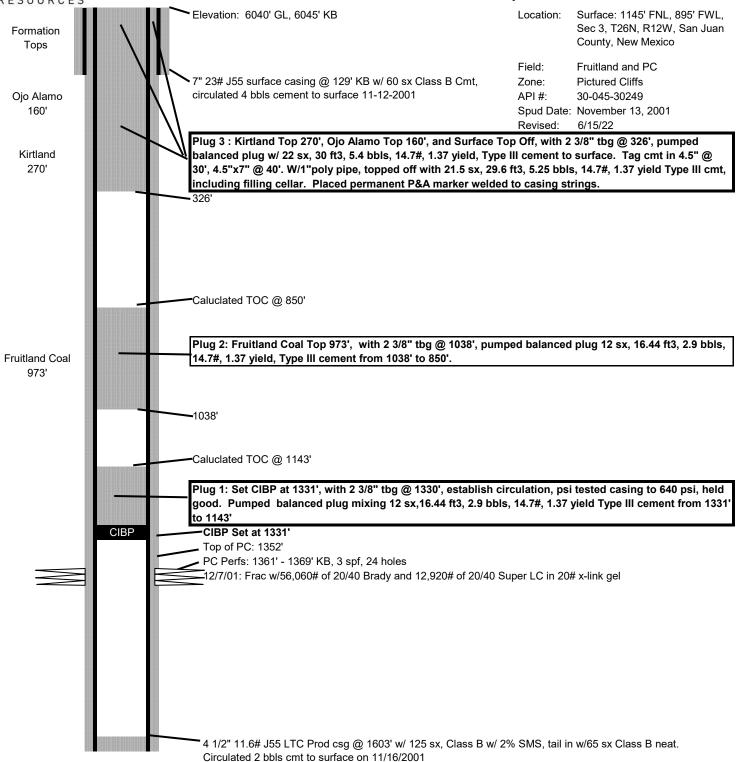
Rig on location. SITP=0/SICP=0/Bradenhead=0. Long stroked pump to 500 psi. Had good pump action. Tested good. POH 54 3/4" rods. TOH 42 joints of 2-3/8" tbg, 4' sub, & tbg pump. TIH with 3-7/8" workover bit, 3-7/8 casing scraper and bit sub on 2-3/8" J55 EU8RD tbg. Tally going in the well. Ran 42 joints to a bit depth of 1364'. TOH with Scraper. Secure well. SDFN. BLM Inspector Mike Gilbreath on location to witness operations.

<u>5/20/22</u>

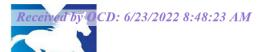
MU setting tool and CIBP on 2-3/8 tubing and TIH. Set CIBP at 1331'KB. Established circulation down tubing and up casing with 19 bbls. Pressure tested casing and CIBP to 640 psi. Test held. Mix and pump 12 sks, 16.44 cuft,14.7#/gal, 2.9 bbls, 1.37 yield, type 3 cement from 1331'KB to 1143'KB. Displaced with 4 bbls of water. POH laying down 9 joints to 1038'KB. Reverse circulated clean. Mix and pump 12 sks, 16.44 cuft, 14.7#/gal, 2.9 bbls, 1.37 yield, type 3 cement from 1038'KB to 850'KB. Displaced with 3 bbls of water. Dug out cellar around WH. POH laying down 22 joints and reverse circulate clean from 326'. POH with setting tool. TIH to 326' KB. Mix and pump 22 sks, 1.37 yield, 30 cuft, 14.7#/gal, 5.4 bbls, type 3 cement from 326' to surface, circulated .5 bbls cmt out csg valve. Cut off wellhead from casing strings. Welded P&A marker on casing string. Check cement top with tubing strap. 4-1/2x7" tagged 40'. 4-1/2" tagged 30'. Crew laid down derrick. With 1" poly pipe downhole got cement to surface with 21.5 sks, 29.5 cuft, 5.25 bbls, 1.37 yield, 14.7#/gal. (circulated 1.75bbls, 7.5 sks) type 3 cement, 14.6ppg, 1.37 yield including filling cellar. Rig Down and move Rig.

Hiccup A 1

P&A Subsequent Schematic Completed 5-20-22

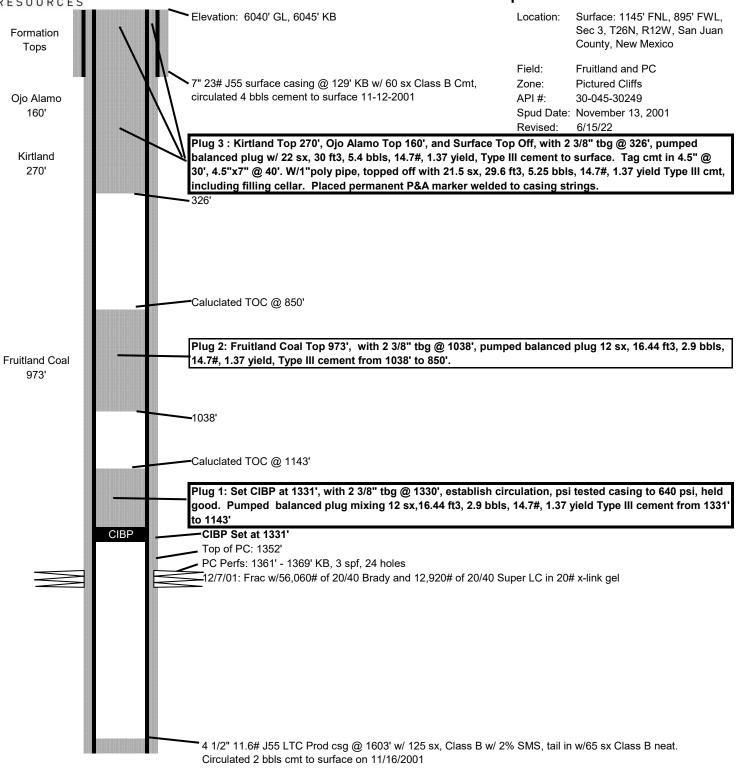


TD @ 1610' KB



Hiccup A 1

P&A Subsequent Schematic Completed 5-20-22



TD @ 1610' KB

District I
1625 N. French Dr., Hobbs, NM 88240
Phone: (575) 393-6161 Fax: (575) 393-0720

District II 811 S. First St., Artesia, NM 88210 Phone:(575) 748-1283 Fax:(575) 748-9720

District III 1000 Rio Brazos Rd., Aztec, NM 87410 Phone:(505) 334-6178 Fax:(505) 334-6170

1220 S. St Francis Dr., Santa Fe, NM 87505 Phone:(505) 476-3470 Fax:(505) 476-3462

State of New Mexico Energy, Minerals and Natural Resources Oil Conservation Division 1220 S. St Francis Dr. **Santa Fe, NM 87505**

CONDITIONS

Action 119779

CONDITIONS

Operator:	OGRID:
Mustang Resources LLC	373495
1660 Lincoln Street	Action Number:
Denver, CO 80264	119779
	Action Type:
	[C-103] Sub. Plugging (C-103P)

CONDITIONS

Created By	Condition	Condition Date
mkuehlir	g None	7/25/2022