Form 3160-5 (June 2019)

# UNITED STATES DEPARTMENT OF THE INTERIOR BUREAU OF LAND MANAGEMENT

FORM APPROVED
OMB No. 1004-0137
Expires: October 31, 2021

BUREAU OF LAND MANAGEMENT			5. Lease Serial No.	NMNM077002
Do not use this f	OTICES AND REPORTS ON Worm for proposals to drill or to Jse Form 3160-3 (APD) for suc	o re-enter an	6. If Indian, Allottee	
	FRIPLICATE - Other instructions on pag	7. If Unit of CA/Agr	eement, Name and/or No.	
<ol> <li>Type of Well</li> <li>Oil Well</li> <li>Gas W</li> </ol>	Vell Other		8. Well Name and No	O. NELLIS FEDERAL/4
2. Name of Operator LEGACY RESE	 RVES OPERATING LP		9. API Well No. 300	2529680
	E 3000, MIDLAND, TX 79 3b. Phone No.	(include area code)	10. Field and Pool or	
10 CIMITITIONS COITE	(432) 221-63		BUFFALO VALLE	EY/BUFFALO VALLEY
4. Location of Well (Footage, Sec., T.,R SEC 6/T19S/R33E/NMP	.,M., or Survey Description)		11. Country or Parish  LEA/NM	ı, State
12. CHE	CK THE APPROPRIATE BOX(ES) TO IN	DICATE NATURE OF N	OTICE, REPORT OR OT	THER DATA
TYPE OF SUBMISSION		TYPE OF	ACTION	
the proposal is to deepen directiona the Bond under which the work wil completion of the involved operatio completed. Final Abandonment Not is ready for final inspection.)  1. MIRU. ND Wellhead, NU BO Circ with MLF. Spot 40 sx cmt	Casing Repair New Change Plans Plug	raulic Fracturing F Construction F and Abandon T Back V Including estimated starting ace locations and measure file with BLM/BIA. Requirely recompletion in testing including reclamation, and Tubing (last known and Tubing (last known and @ 3000'-2800'. (Tans	d and true vertical depths ired subsequent reports men a new interval, a Form have been completed and anchor set at 3483'). 2. sill) 4. Spot 25 sx cmt @	Well Integrity  Other  Ork and approximate duration thereof. If of all pertinent markers and zones. Attacust be filed within 30 days following 3160-4 must be filed once testing has bee the operator has detennined that the site  Set 5 1/2 CIBP @ 3470.
Accepted for Record Only  SUBJECT TO LIKE APPROVAL BY BLM  NMOCD 8/15.	722			
4. I hereby certify that the foregoing is MELANIE REYES / Ph: (432) 221-0	true and correct. Name (Printed/Typed) 6358	Compliance Coo	ordinator	
Signature	Date	07/28/	2022	
	THE SPACE FOR FED	ERAL OR STATE	OFICE USE	
Approved by				
LONG VO / Ph: (575) 234-5972 / A	pproved	Petroleum   Title	Engineer	08/03/2022 Date
	ned. Approval of this notice does not warran quitable title to those rights in the subject led duct operations thereon.		AD	

Title 18 U.S.C Section 1001 and Title 43 U.S.C Section 1212, make it a crime for any person knowingly and willfully to make to any department or agency of the United States any false, fictitious or fraudulent statements or representations as to any matter within its jurisdiction.

### **GENERAL INSTRUCTIONS**

This form is designed for submitting proposals to perform certain well operations and reports of such operations when completed as indicated on Federal and Indian lands pursuant to applicable Federal law and regulations. Any necessary special instructions concerning the use of this form and the number of copies to be submitted, particularly with regard to local area or regional procedures and practices, are either shown below, will be issued by or may be obtained from the local Federal office.

### **SPECIFIC INSTRUCTIONS**

*Item 4* - Locations on Federal or Indian land should be described in accordance with Federal requirements. Consult the local Federal office for specific instructions.

Item 13: Proposals to abandon a well and subsequent reports of abandonment should include such special information as is required by the local Federal office. In addition, such proposals and reports should include reasons for the abandonment; data on any former or present productive zones or other zones with present significant fluid contents not sealed off by cement or otherwise; depths (top and bottom) and method of placement of cement plugs; mud or other material placed below, between and above plugs; amount, size, method of parting of any casing, liner or tubing pulled and the depth to the top of any tubing left in the hole; method of closing top of well and date well site conditioned for final inspection looking for approval of the abandonment. If the proposal will involve **hydraulic fracturing operations**, you must comply with 43 CFR 3162.3-3, including providing information about the protection of usable water. Operators should provide the best available information about all formations containing water and their depths. This information could include data and interpretation of resistivity logs run on nearby wells. Information may also be obtained from state or tribal regulatory agencies and from local BLM offices.

## **NOTICES**

The privacy Act of 1974 and the regulation in 43 CFR 2.48(d) provide that you be furnished the following information in connection with information required by this application.

AUTHORITY: 30 U.S.C. 181 et seq., 351 et seq., 25 U.S.C. 396; 43 CFR 3160.

PRINCIPAL PURPOSE: The information is used to: (1) Evaluate, when appropriate, approve applications, and report completion of subsequent well operations, on a Federal or Indian lease; and (2) document for administrative use, information for the management, disposal and use of National Resource lands and resources, such as: (a) evaluating the equipment and procedures to be used during a proposed subsequent well operation and reviewing the completed well operations for compliance with the approved plan; (b) requesting and granting approval to perform those actions covered by 43 CFR 3162.3-2, 3162.3-3, and 3162.3-4; (c) reporting the beginning or resumption of production, as required by 43 CFR 3162.4-1(c)and (d) analyzing future applications to drill or modify operations in light of data obtained and methods used.

ROUTINE USES: Information from the record and/or the record will be transferred to appropriate Federal, State, local or foreign agencies, when relevant to civil, criminal or regulatory investigations or prosecutions in connection with congressional inquiries or to consumer reporting agencies to facilitate collection of debts owed the Government.

EFFECT OF NOT PROVIDING THE INFORMATION: Filing of this notice and report and disclosure of the information is mandatory for those subsequent well operations specified in 43 CFR 3162.3-2, 3162.3-3, 3162.3-4.

The Paperwork Reduction Act of 1995 requires us to inform you that:

The BLM collects this information to evaluate proposed and/or completed subsequent well operations on Federal or Indian oil and gas leases.

Response to this request is mandatory.

The BLM would like you to know that you do not have to respond to this or any other Federal agency-sponsored information collection unless it displays a currently valid OMB control number.

**BURDEN HOURS STATEMENT:** Public reporting burden for this form is estimated to average 8 hours per response, including the time for reviewing instructions, gathering and maintaining data, and completing and reviewing the form. Direct comments regarding the burden estimate or any other aspect of this form to U.S. Department of the Interior, Bureau of Land Management (1004-0137), Bureau Information Collection Clearance Officer (WO-630), 1849 C St., N.W., Mail Stop 401 LS, Washington, D.C. 20240

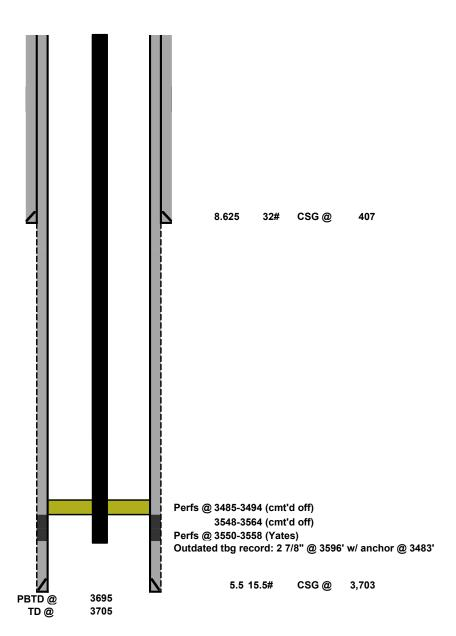
# **Additional Information**

# **Location of Well**

0. SHL: SWNE / 1980 FNL / 1980 FEL / TWSP: 19S / RANGE: 33E / SECTION: 6 / LAT: 0.0 / LONG: 0.0 ( TVD: 0 feet, MD: 0 feet ) BHL: SWNE / 1980 FNL / 1980 FEL / TWSP: 19S / SECTION: / LAT: 0.0 / LONG: 0.0 ( TVD: 0 feet, MD: 0 feet )

Legacy Rese	erves Operating	ting CURRENT		
Author:	C. Greene			
Well Name	Nellis Federal	Well No.	#4	
Field/Pool	Buffalo Yates	API #:	30-025-29680	
County	Lea	Location:	Sec 6, T19S, R33E	
State	NM		1980' FNL & 1980' FEL	
Spud Date	5/29/1986	GL:	3694	

Description	O.D.	Grade	Weight	Depth	Hole	Cmt Sx	TOC
Surface Csg	8 5/8	K-55	32#	407	12 1/4	300	circ
Inter Csg							
Prod Csg	5 1/2	K-55	15.5#	3,703	7 7/8	1,175	circ



Formation	Тор
Rustler (T Salt)	1460
Tansill (B Salt)	2944
Yates	3128

Top

1460

2944

3128

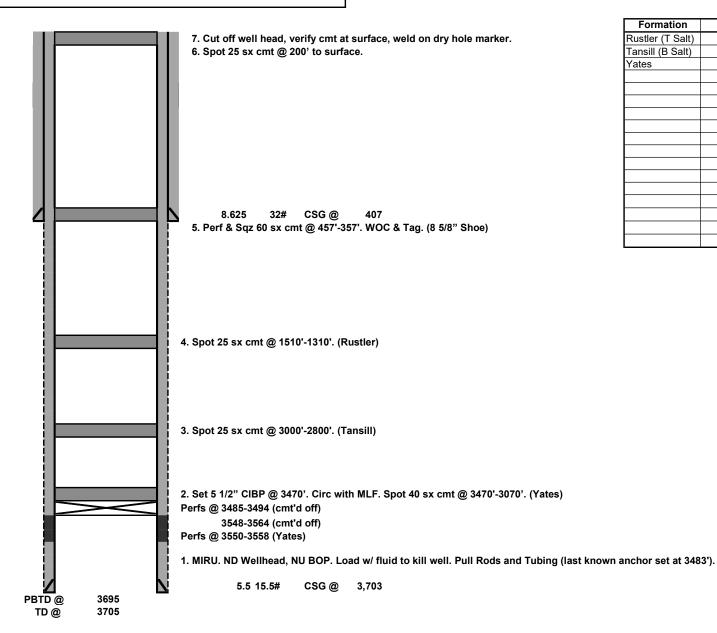
Formation

Rustler (T Salt)

Tansill (B Salt) Yates

rves Operating	PROPOSED		
C. Greene			
Nellis Federal	Well No.	#4	
<b>Buffalo Yates</b>	API #:	30-025-29680	
Lea	Location:	Sec 6, T19S, R33E	
NM		1980' FNL & 1980' FEL	
5/29/1986	GL:	3694	
	C. Greene Nellis Federal Buffalo Yates Lea NM	C. Greene  Nellis Federal Buffalo Yates Lea NM  Well No. API #: Location:	

Description	O.D.	Grade	Weight	Depth	Hole	Cmt Sx	TOC
Surface Csg	8 5/8	K-55	32#	407	12 1/4	300	circ
Inter Csg							
Prod Csg	5 1/2	K-55	15.5#	3,703	7 7/8	1,175	circ



Page 6 of 19

U.S. Department of the Interior BUREAU OF LAND MANAGEMENT

Well Name: NELLIS FEDERAL

Well Location: T19S / R33E / SEC 6 /

SWNE /

County or Parish/State: LEA /

NM

Well Number: 4

Type of Well: OIL WELL

Allottee or Tribe Name:

Lease Number: NMNM077002

Unit or CA Name:

Unit or CA Number:

**US Well Number: 3002529680** 

Well Status: Producing Oil Well

Operator: LEGACY RESERVES

OPERATING LP

# Notice of Intent

LONG VO

Digitally signed by LONG VO Date: 2022.08.02 16:34:10

-05'00

Sundry ID: 2684584

Type of Submission: Notice of Intent

rent Type of Action: Plug and Abandonment

Date Sundry Submitted: 07/28/2022

Time Sundry Submitted: 02:13

Date proposed operation will begin: 09/02/2022

**Procedure Description:** 1. MIRU. ND Wellhead, NU BOP. Load w/ fluid to kill well. Pull Rods and Tubing (last known anchor set at 3483'). 2. Set 5 1/2" CIBP @ 3470'. Circ with MLF. Spot 40 sx cmt @ 3470'-3070'. (Yates) 3. Spot 25 sx cmt @ 3000'-2800'. (Tansill) 4. Spot 25 sx cmt @ 1510'-1310'. (Rustler) 5. Perf & Sqz 60 sx cmt @ 457'-357'. WOC & Tag. (8 5/8" Shoe) 6. Spot 25 sx cmt @ 200' to surface. 7. Cut off well head, verify cmt at surface, weld on dry hole marker.

# **Surface Disturbance**

Is any additional surface disturbance proposed?: No

# **NOI Attachments**

### **Procedure Description**

Nellis\_Federal\_4\_WBDs\_20220728141157.pdf

Received by OCD: Wendland NALIS PMERAL

Well Location: T19S / R33E / SEC 6 / SWNE /

County or Parish/State: LEA /

Page 7 of 19

Well Number: 4

Type of Well: OIL WELL

Allottee or Tribe Name:

Lease Number: NMNM077002

Unit or CA Name:

**Unit or CA Number:** 

**US Well Number: 3002529680** 

Well Status: Producing Oil Well

**Operator:** LEGACY RESERVES

OPERATING LP

# **Operator**

I certify that the foregoing is true and correct. Title 18 U.S.C. Section 1001 and Title 43 U.S.C. Section 1212, make it a crime for any person knowingly and willfully to make to any department or agency of the United States any false, fictitious or fraudulent statements or representations as to any matter within its jurisdiction. Electronic submission of Sundry Notices through this system satisfies regulations requiring a

**Operator Electronic Signature: MELANIE REYES** Signed on: JUL 28, 2022 02:12 PM

Name: LEGACY RESERVES OPERATING LP

Title: Compliance Coordinator

Street Address: 15 SMITH ROAD SUITE 3000 City: MIDLAND State: TX

Phone: (432) 221-6358

Email address: MREYES@LEGACYRESERVES.COM

### Field

Representative Name:

Street Address:

State: City: Zip:

Phone:

Email address:

# PLUG AND ABANDONMENT CONDITIONS OF APPROVAL

<b>OPERATOR'S NAME:</b>	Legacy Reserves Operating LP
LEASE NO.:	NMNM077002

WELL NAME & NO.: Nellis Federal 4
US Well Number: 3002529680

**LOCATION:** Section 6, T.19 S., R.33 E., NMPM

**COUNTY:** Lea County, New Mexico

**Sundry ID:** | 2684584

**Karst:** | ⊠Low □ Medium □ High □ Critical

Potash: ☐ Secretary ☐ R111P

Special Area: | ⊠Prairie Chicken □Capitan Reef

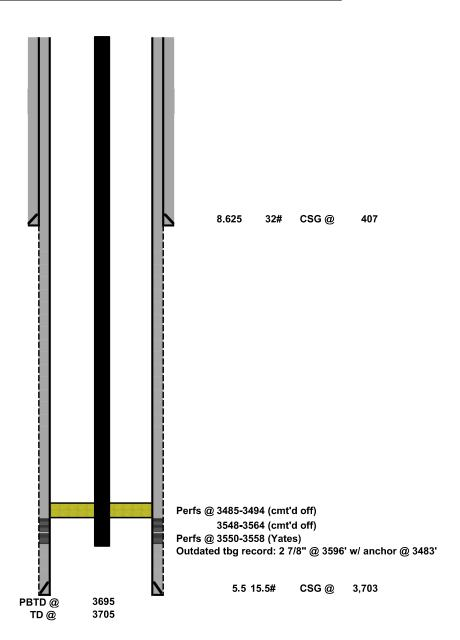
- 1. MIRU. ND Wellhead, NU BOP. Load w/ fluid to kill well. Pull Rods and Tubing (last known anchor set at 3483').
- 2. Set 5 1/2" CIBP @ <u>3435'3470</u>'. Circ with MLF. Spot 40 sx cmt @ <u>3470'3435'</u>-<u>3070'3046'</u>. (Yates) <u>Leak</u> <u>test CIBP</u>.
- 3. Spot 25 sx cmt @ 3000' 2800'Spot from 2994' to 2864'. (Tansill) (Base of Salt) WOC and Tag
- 4. Spot 25 sx cmt @ 1510'-1310'. (Rustler)
- 5. Perf & Sqz 60 sx cmt @ 457'-357'. WOC & Tag. (8 5/8" Shoe)
- 6. Spot 25 sx cmt @ 200' to surface. 7. Cut off well head, verify cmt at surface, weld on dry hole marker.

# **Approval Subject to General Requirements and Special Stipulations Attached**

- No more than 3000 feet between cement plugs in cased hole.
- Wait on Cement and Tag Top of Cement Requirement:
  - 1. Shoe, Top of Salt, Base of Salt, DV tool, Perforate and Squeeze, Open Perforation.
  - 2. Formation plug is optional if a solid base is established and confirmed.

rves Operating		CURRENT
C. Greene		
Nellis Federal	Well No.	#4
Buffalo Yates	API #:	30-025-29680
Lea	Location:	Sec 6, T19S, R33E
NM	_	1980' FNL & 1980' FEL
5/29/1986	GL:	3694
	C. Greene Nellis Federal Buffalo Yates Lea NM	C. Greene  Nellis Federal Well No. Buffalo Yates API #: Lea Location: NM

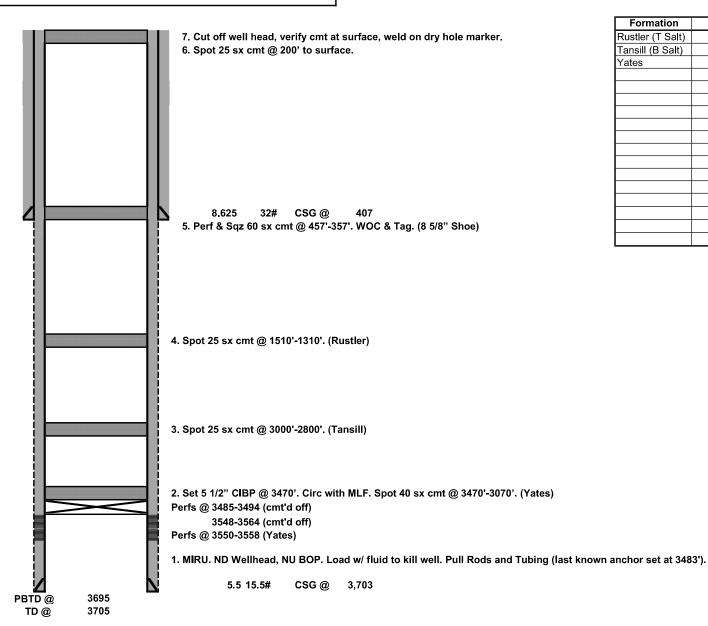
Description	O.D.	Grade	Weight	Depth	Hole	Cmt Sx	TOC
Surface Csg	8 5/8	K-55	32#	407	12 1/4	300	circ
Inter Csg							
Prod Csg	5 1/2	K-55	15.5#	3,703	7 7/8	1,175	circ



Formation	Тор
Rustler (T Salt)	1460
Tansill (B Salt)	2944
Yates	3128

Legacy Rese	rves Operating	PROPOSED		
Author:	C. Greene			
Well Name	Nellis Federal	Well No.	#4	
Field/Pool _	Buffalo Yates	API #:	30-025-29680	
County	Lea	Location:	Sec 6, T19S, R33E	
State	NM		1980' FNL & 1980' FEL	
Spud Date	5/29/1986	GL:	3694	

Description	O.D.	Grade	Weight	Depth	Hole	Cmt Sx	TOC
Surface Csg	8 5/8	K-55	32#	407	12 1/4	300	circ
Inter Csg							
Prod Csg	5 1/2	K-55	15.5#	3,703	7 7/8	1,175	circ



Formation	Тор		
Rustler (T Salt)	1460		
Tansill (B Salt)	2944		
Yates	3128		
l————			

Sundry ID 2684584

Sundry ID	2684584		ī	T		
Plug Type	Тор	Bottom	Length	Tag	Sacks	Notes
1.1.03 1.765						Spot from 200' to
						surface. Verify at
Surface Plug	0.00	200.00	200.00	Tag/Verify	25.00	surface.
- Carrage Flag	0.00	200.00	200.00	1 49, 1 4		Perf and attempt
						squeeze from 457'
Shoe Plug	352.93	457.00	104 07	Tag/Verify	60.00	to 357'. WOC and
onee i lug	002.00	407.00	104.07	rag, vorny	00.00	Spot from 2994' to
						2864'. WOC and
Base of Salt @ 2944	2864.56	2994.00	120 11	Tag/Verify	25.00	
Buse of oak @ 2544	2004.00	2004.00	120.44	If solid	20.00	rag.
				base no		
				need to		
				Tag		
				(CIBP		
				present		
				and/or		
				Mechanic		
				al Integrity		
				Test), If		
				Perf &		
				Sqz then		
				Tag, Leak		
				Test all		
				CIBP if no		
				Open		
Yates @ 3128	3046.72	3178.00	131.28	Perforatio		
				If solid		
				base no		
				need to		
				Tag		
				(CIBP		
				present		
				and/or		
				Mechanic		
				al Integrity		
				Test), If		
				Perf &		
				Sqz then		
				Tag, Leak		
				Test all		Set CIBP at 3435'.
				CIBP if no		Spot from 3435' to
				Open		3046'. Leak Test
CIBP Plug	3400.00	3435.00	35.00	Perforatio	40.00	CIBP.
Perforations Plug (If No CIBP)	3435.00	3614.00		Tag/Verify		
Perforations Plug (If No CIBP)	3472.42	3608.00		Tag/Verify		
Shoe Plug	3617.95	3755.00	137.05	Tag/Verify		

No more than 2000' is to be allowed between plugs in open hole, and no more than 3000' between plugs in cased hole.

Class H >7500'

Class C<7500'

Fluid used to mix the cement in R111P shall be saturated with the salts common to the section penetrated, and in suitable proportions, but not more than 3% calcium chloride by weight of cement will be considered the desired mixture whenever possible.

Medium, Secretary: Top of salt to surface If no salt take the deepest fresh water or Karst Depth

High, Critical: Bottom of Karst to surface or Deepest fresh water, whichever is greater R111P: 50 Feet from Base of Salt to surface.

Class C: 1.32 ft<sup>3</sup>/sx Class H: 1.06 ft<sup>3</sup>/sx

Onshore Order 2.III.G Drilling Abandonment Requirements: "All formations bearing usable-quality water, oil, gas, or geothermal resources, and/or a prospectively valuable deposit of minerals shall be protected.

Cave Karst/Potash Cement	Low			
Shoe @	407.00			
Shoe @	3705.00			
Perforatons Top @ Perforatons Top @	3485.00 3550.00	Perforations Perforations	3564.00 3558.00	
		CIBP @	3435.00	

# BUREAU OF LAND MANAGEMENT Carlsbad Field Office 620 East Greene Street Carlsbad, New Mexico 88220 575-234-5972

# Permanent Abandonment of Federal Wells Conditions of Approval (LPC Habitat)

Failure to comply with the following Conditions of Approval may result in a Notice of Incidents of Noncompliance (INC) in accordance with 43 CFR 3163.1.

1. Plugging operations shall commence within <u>ninety (90)</u> days from the approval date of this Notice of Intent to Abandon.

If you are unable to plug the well by the 90<sup>th</sup> day provide this office, prior to the 90<sup>th</sup> day, with the reason for not meeting the deadline and a date when we can expect the well to be plugged. Failure to do so will result in enforcement action.

The rig used for the plugging procedure cannot be released and moved off without the prior approval of the authorized officer. Failure to do so may result in enforcement action.

- 2. <u>Notification:</u> Contact the appropriate BLM office at least 24 hours prior to the commencing of any plugging operations. For wells in Chaves and Roosevelt County, call 575-627-0272; Eddy County, call 575-361-2822; Lea County, call 575-689-5981.
- 3. <u>Blowout Preventers</u>: A blowout preventer (BOP), as appropriate, shall be installed before commencing any plugging operation. The BOP must be installed and maintained as per API and manufacturer recommendations. The minimum BOP requirement is a 2M system for a well not deeper than 9,090 feet; a 3M system for a well not deeper than 13,636 feet; and a 5M system for a well not deeper than 22,727 feet.
- 4. <u>Mud Requirement:</u> Mud shall be placed between all plugs. Minimum consistency of plugging mud shall be obtained by mixing at the rate of 25 sacks (50 pounds each) of gel per 100 barrels of **brine** water. Minimum nine (9) pounds per gallon.
- 5. <u>Cement Requirement</u>: Sufficient cement shall be used to bring any required plug to the specified depth and length. Any given cement volumes on the proposed plugging procedure are merely estimates and are not final. Unless specific approval is received, no plug except the surface plug shall be less than 25 sacks of cement. Any plug that requires a tag will have a minimum WOC time of 4 hours.

In lieu of a cement plug across perforations in a cased hole (not for any other plugs), a bridge plug set within 50 feet to 100 feet above the perforations shall be capped with 25 sacks of cement. If a bailer is used to cap this plug, 35 feet of cement shall be sufficient. **Before pumping or bailing cement on top of CIBP, tag will be required to verify depth. Based on depth, a tag of the cement may be deemed necessary.** 

Unless otherwise specified in the approved procedure, the cement plug shall consist of either Neat Class "C", for up to 7,500 feet of depth or Neat Class "H", for deeper than 7,500 feet plugs.

6. Below Ground Level Cap (Lesser Prairie-Chicken Habitat): All casing shall be cut-off at the base of the cellar or 3 feet below final restored ground level (whichever is deeper). The BLM is to be notified a minimum of 4 hours prior to the wellhead being cut off to verify that cement is to surface in the casing and all annuluses. Wellhead cut off shall commence within ten (10) calendar days of the well being plugged. If the cut off cannot be done by the 10<sup>th</sup> day, the BLM is to be contacted with justification to receive an extension for completing the cut off. Upon the plugging and subsequent abandonment of wells that are located in lesser prairie-chicken habitat, the casings shall be cut-off at the base of the cellar or 3 feet below final restored ground level (whichever is deeper). The well bore shall then be covered with a metal plate at least ¼ inch thick and welded in place. A weep hole shall be left in the plate and/or casing.

NMOCD also requires the operator to notify NMOCD when this type of dry hole marker is used. This can be done on the subsequent report of abandonment which is submitted to the BLM after the well is plugged. State that a below ground cap was installed as required in the COA's from the BLM.

- 7. <u>Subsequent Plugging Reporting:</u> Within 30 days after plugging work is completed, file one original and three copies of the Subsequent Report of Abandonment, Form 3160-5 to BLM. The report should give in detail the manner in which the plugging work was carried out, the extent (by depths) of cement plugs placed, and the size and location (by depths) of casing left in the well. **Show date well was plugged.**
- 8. <u>Trash:</u> All trash, junk and other waste material shall be contained in trash cages or bins to prevent scattering and will be removed and deposited in an approved sanitary landfill. Burial on site is not permitted.

Following the submission and approval of the Subsequent Report of Abandonment, surface restoration will be required. See attached reclamation objectives.

# **Timing Limitation Stipulation/ Condition of Approval for Lesser Prairie-Chicken:**

From March 1<sup>st</sup> through June 15<sup>th</sup> annually, abandonment activities will be allowed except between the hours from 3:00 am and 9:00 am. Normal vehicle use on existing roads will not be restricted



# **United States Department of the Interior**

# BUREAU OF LAND MANAGEMENT

Carlsbad Field Office 620 E. Greene St. Carlsbad, New Mexico 88220-6292 www.blm.gov/nm



In Reply Refer To: 1310

# **Reclamation Objectives and Procedures**

**Reclamation Objective:** Oil and gas development is one of many uses of the public lands and resources. While development may have a short- or long-term effect on the land, successful reclamation can ensure the effect is not permanent. During the life of the development, all disturbed areas not needed for active support of production operations should undergo "interim" reclamation in order to minimize the environmental impacts of development on other resources and uses. At final abandonment, well locations, production facilities, and access roads must undergo "final" reclamation so that the character and productivity of the land and water are restored.

The long-term objective of final reclamation is to set the course for eventual ecosystem restoration, including the restoration of the natural vegetation community, hydrology, and wildlife habitats. In most cases this means returning the land to a condition approximating or equal to that which existed prior to the disturbance. The final goal of reclamation is to restore the character of the land and water to its predisturbance condition. The operator is generally not responsible for achieving full ecological restoration of the site. Instead, the operator must achieve the short-term stability, visual, hydrological, and productivity objectives of the surface management agency and take steps necessary to ensure that long-term objectives will be reached through natural processes.

To achieve these objectives, remove any/all contaminants, scrap/trash, equipment, pipelines and powerlines (Contact service companies, allowing plenty of time to have the risers and power lines and poles removed prior to reclamation, don't wait till the last day and try to get them to remove infrastructure). Strip and remove caliche, contour the location to blend with the surrounding landscape, re-distribute the native soils, provide erosion control as needed, rip (across the slope and seed as specified in the original APD COA. This will apply to well pads, facilities, and access roads. Barricade access road at the starting point. If reserve pits have not reclaimed due to salts or other contaminants, submit a plan for approval, as to how you propose to provide adequate restoration of the pit area.

- The Application for Permit to Drill or Reenter (APD, Form 3160-3), Surface Use Plan of
  Operations must include adequate measures for stabilization and reclamation of disturbed lands.
  Oil and Gas operators must plan for reclamation, both interim and final, up front in the APD
  process as per Onshore Oil and Gas Order No. 1.
- 2. For wells and/or access roads not having an approved plan, or an inadequate plan for surface reclamation (either interim or final reclamation), the operator must submit a proposal describing the procedures for reclamation. For interim reclamation, the appropriate time for submittal would be when filing the Well Completion or Recompletion Report and Log (Form 3160-4). For final reclamation, the appropriate time for submittal would be when filing the Notice of Intent, or the Subsequent Report of Abandonment, Sundry Notices and Reports on Wells (Form 3160-5). Interim reclamation is to be completed within 6 months of well completion, and final reclamation is to be completed within 6 months of well abandonment.
- 3. The operator must file a Subsequent Report Plug and Abandonment (Form 3160-5) following the plugging of a well.
- 4. Previous instruction had you waiting for a BLM specialist to inspect the location and provide you with reclamation requirements. If you have an approved Surface Use Plan of Operation and/or an approved Sundry Notice, you are free to proceed with reclamation as per approved APD. If you

have issues or concerns, contact a BLM specialist to assist you. It would be in your interest to have a BLM specialist look at the location and access road prior to the removal of reclamation equipment to ensure that it meets BLM objectives. Upon conclusion submit a Form 3160-5, Subsequent Report of Reclamation. This will prompt a specialist to inspect the location to verify work was completed as per approved plans.

- 5. The approved Subsequent Report of Reclamation will be your notice that the native soils, contour and seedbed have been reestablished. If the BLM objectives have not been met the operator will be notified and corrective actions may be required.
- 6. It is the responsibility of the operator to monitor these locations and/or access roads until such time as the operator feels that the BLM objective has been met. If after two growing seasons the location and/or access roads are not showing the potential for successful revegetation, additional actions may be needed. When you feel the BLM objectives have been met submit a Final Abandonment Notice (FAN), Form 3160-5, stating that all reclamation requirements have been achieved and the location and/or access road is ready for a final abandonment inspection.
- 7. At this time the BLM specialist will inspect the location and/or access road. If the native soils and contour have been restored, and the revegetation is successful, the FAN will be approved, releasing the operator of any further liability of the location and/or access road. If the location and/or access road have not achieved the objective, you will be notified as to additional work needed or additional time being needed to achieve the objective.

If there are any questions, please feel free to contact any of the following specialists:

Jim Amos Supervisory Petroleum Engineering Tech/Environmental Protection Specialist 575-234-5909 (Office), 575-361-2648 (Cell)

Arthur Arias Environmental Protection Specialist 575-234-6230

Crisha Morgan Environmental Protection Specialist 575-234-5987

Jose Martinez-Colon Environmental Protection Specialist 575-234-5951

Mark Mattozzi Environmental Protection Specialist 575-234-5713

Robert Duenas Environmental Protection Specialist 575-234-2229

Trishia Bad Bear, Hobbs Field Station Natural Resource Specialist 575-393-3612

District I
1625 N. French Dr., Hobbs, NM 88240
Phone: (575) 393-6161 Fax: (575) 393-0720

District II 811 S. First St., Artesia, NM 88210 Phone:(575) 748-1283 Fax:(575) 748-9720

District III 1000 Rio Brazos Rd., Aztec, NM 87410 Phone:(505) 334-6178 Fax:(505) 334-6170

1220 S. St Francis Dr., Santa Fe, NM 87505 Phone:(505) 476-3470 Fax:(505) 476-3462

# **State of New Mexico Energy, Minerals and Natural Resources Oil Conservation Division** 1220 S. St Francis Dr. **Santa Fe, NM 87505**

COMMENTS

Action 131321

# **COMMENTS**

Operator:	OGRID:
LEGACY RESERVES OPERATING, LP	240974
15 Smith Road	Action Number:
Midland, TX 79705	131321
	Action Type:
	[C-103] NOI Plug & Abandon (C-103F)

### COMMENTS

Created By	Comment	Comment Date
plmartine	z DATA ENTRY PM	8/16/2022

District I
1625 N. French Dr., Hobbs, NM 88240
Phone: (575) 393-6161 Fax: (575) 393-0720

District II 811 S. First St., Artesia, NM 88210 Phone:(575) 748-1283 Fax:(575) 748-9720

District III 1000 Rio Brazos Rd., Aztec, NM 87410 Phone:(505) 334-6178 Fax:(505) 334-6170

1220 S. St Francis Dr., Santa Fe, NM 87505 Phone:(505) 476-3470 Fax:(505) 476-3462

**State of New Mexico Energy, Minerals and Natural Resources Oil Conservation Division** 1220 S. St Francis Dr. **Santa Fe, NM 87505** 

CONDITIONS

Action 131321

# **CONDITIONS**

Operator:	OGRID:
LEGACY RESERVES OPERATING, LP	240974
15 Smith Road	Action Number:
Midland, TX 79705	131321
	Action Type:
	[C-103] NOI Plug & Abandon (C-103F)

#### CONDITIONS

Created By	Condition	Condition Date
kfortner	Like approval from BLM	8/15/2022