Form 3160-3 (June 2015)					APPROV 0. 1004-0	137
UNITED STATE DEPARTMENT OF THE I BUREAU OF LAND MAN	NTERIO			5. Lease Serial No.		
APPLICATION FOR PERMIT TO D				6. If Indian, Allotee	or Tribe 1	Name
1a. Type of work:   DRILL	EENTER			7. If Unit or CA Ag	eement, 1	Name and No.
	Other			8. Lease Name and	Well No.	
1c. Type of Completion:   Hydraulic Fracturing     S	ingle Zone	Multiple Zone		[3:	33229	l
2. Name of Operator [4323]				9. API Well No.	30-024	5-50512
3a. Address	3b. Phone	e No. <i>(include area coa</i>	le)	10. Field and Pool, o		
4. Location of Well <i>(Report location clearly and in accordance</i> At surface	with any Sto	ate requirements.*)		11. Sec., T. R. M. or	Blk. and	Survey or Area
At proposed prod. zone						
14. Distance in miles and direction from nearest town or post off	fice*			12. County or Parisl	1	13. State
<ul> <li>15. Distance from proposed*</li> <li>location to nearest</li> <li>property or lease line, ft.</li> <li>(Also to nearest drig. unit line, if any)</li> </ul>	16. No of	f acres in lease	17. Spacin	Spacing Unit dedicated to this well		
<ul><li>18. Distance from proposed location* to nearest well, drilling, completed, applied for, on this lease, ft.</li></ul>	19. Propo	osed Depth	20. BLM/	BIA Bond No. in file		
21. Elevations (Show whether DF, KDB, RT, GL, etc.)	22. Appro	oximate date work will	start*	23. Estimated durati	on	
	24. Att	tachments				
The following, completed in accordance with the requirements o (as applicable)	of Onshore (	Dil and Gas Order No.	1, and the H	Iydraulic Fracturing r	ule per 43	CFR 3162.3-3
<ol> <li>Well plat certified by a registered surveyor.</li> <li>A Drilling Plan.</li> <li>A Surface Use Plan (if the location is on National Forest Syste SUPO must be filed with the appropriate Forest Service Office</li> </ol>		Item 20 above). he 5. Operator certific	cation.	is unless covered by an mation and/or plans as	-	
25. Signature	Nai	me (Printed/Typed)			Date	
Title						
Approved by (Signature)	Nai	me (Printed/Typed)			Date	
Title	Off	ìce			1	
Application approval does not warrant or certify that the applicat applicant to conduct operations thereon. Conditions of approval, if any, are attached.	nt holds leg	al or equitable title to t	hose rights	in the subject lease w	hich wou	ld entitle the
Title 18 U.S.C. Section 1001 and Title 43 U.S.C. Section 1212, r of the United States any false, fictitious or fraudulent statements					any depar	tment or agency
NGMP Rec 08/22/2022						
		ITH CONDI	IONS		K 08/3	Z 0/2022
SL	VED W	TH COMP				
(Continued on page 2)				*(In	structio	ns on page 2)

State of New Mexico Energy, Minerals & Natural Resources Department OIL CONSERVATION DIVISION 1220 South St. Francis Dr. Santa Fe, NM 87505 Form C-102 Revised August 1, 2011 Submit one copy to appropriate District Office

AMENDED REPORT

## WELL LOCATION AND ACREAGE DEDICATION PLAT

30-0	<sup>1</sup> API Nur <b>25-505</b>		<sup>2</sup> Pool 9790		WC-0	25 G-08 S2	<sup>3</sup> Pool Nar 253235G;l	OWE	R BOI	NE SPRING				
	ty Code		ł	<sup>5</sup> P	roperty Name				6	<sup>6</sup> Well Number				
3332	<b>333229</b> SD 15 FED P367 417H													
<sup>7</sup> OGRID No. <sup>8</sup> Operator Name														
432		3151'												
	<sup>10</sup> Surface Location													
UL or lot no.	Section	Township	Range	Lot Idn	Feet from the	North/South line	Feet from the	East/West line		County				
Ν	15	26 SOUTH	32 EAST, N.M.P.M.		908'	SOUTH	1342'	WE	EST	LEA				
			<sup>11</sup> Bottom H	Hole Locat	tion If Diffe	erent From S	Surface							
UL or lot no.	Section	Township	Range	Lot Idn	Feet from the	North/South line	Feet from the	East/V	West line	County				
C	15	26 SOUTH	32 EAST, N.M.P.M.		25'	NORTH	2310'	WE	EST	LEA				
<sup>12</sup> Dedicated A	cres <sup>13</sup> Joi	nt or Infill	<sup>14</sup> Consolidation Code	<sup>5</sup> Order No.										
320	INF	FILL												

No allowable will be assigned to this completion until all interests have been consolidated or a non-standard unit has been approved by the division.

A	,,,,,,,,,,,,,,,,,,,,,,,,,,,,,,,,,,,,,,	<sup>17</sup> OPERATOR CERTIFICATION
	SD 15 FED P367 NO. 417H WELL PROPOSED FIRST TAKE POINT	I hereby certify that the information contained herein is true and complete
Proposed   Last Take Point 100' FNL, 2310' FWL	X=         706,606         X=         707,576           Y=         378,169         NAD 27         Y=         377,370           LAT.         32.037949 N         LAT.         32.035736 N         NAD 27           LONG.         103.666584 W         LONG.         103.663648 W         X=           X=         747,793         X=         748,763	to the best of my knowledge and belief, and that this organization either owns a working interest or unleased mineral interest in the land including the proposed bottom hole location or has a right to drill this well at this
	Y=         378,226         NAD83/2011         Y=         377,427         NAD83/2011           LAT.         32.036974 N         NAD83/2011         LAT.         32.035861 N         NAD83/2011           LONG.         103.667054 W         LONG.         103.663938 W         ELEVATION +3151' NAVD 88	location pursuant to a contract with an owner of such a mineral or working interest, or to a voluntary pooling agreement or a compulsory pooling order heretofore entered by the division.
	PROPOSED LAST TAKE POINT PROPOSED BOTTOM HOLE LOCATION	Cindy Herrera-Murillo 12/14/2021
	X= 707,561 X= 707,560 Y= 382,519 NAD 27 Y= 382,594 NAD 27	Signature Date
	LAT. 32.049888 N NAU 27 LAT. 32.050095 N NAU 27 LONG. 103.663415 W LONG. 103.663414 W	Cindy Herrera-Murillo
223.51'	X= 748,748 Y= 382,576 LAT. 32.050013 N NAD83/2011 LAT. 32.050020 N NAD83/2011	Printed Name eeof@chevron.com
5,22	LONG. 103.663886 W LONG. 103.663885 W	E-mail Address
<u>, ≤  </u>	5	
N 00° 10' 20"	CORNER COORDINATES TABLE (NAD 27) A - Y=382599.25, X=705250.43 B - Y=377249.95, X=705266.50 C - Y=382643.92, X=710579.74 D - Y=377296.47, X=710594.39	<sup>18</sup> SURVEYOR CERTIFICATION I hereby certify that the well location shown on this plat was plotted from field notes of actual surveys made by me or under my supervision, and that the same is true and correct to the best of my belief.
1		02/18/2020 Date of Survey Signature and Seat operofestional Surveyor
	Proposed First Take Point 100' FSL, 2310' FWL	Certificate/Number

Red	eived	bv	OCD:	8/22/2022	8:17:42 AM
-----	-------	----	------	-----------	------------

	State of New MexicoSubmit ElectronicallyEnergy, Minerals and Natural Resources DepartmentVia E-permittingOil Conservation Division1220 South St. Francis Dr. Santa Fe, NM 875054													
	Ν	ATURAL G	AS	MANA	GEMENT PI	LAN								
This Natural Gas Manag	gement Plan m	ust be submitted v	vith e	each Applicat	tion for Permit to I	Drill (A	PD) for a	new or	recompleted well.					
<u>Section 1 – Plan Description</u> <u>Effective May 25, 2021</u>														
Chevron USA Inc         OGRID:         4323         Date:         08 / 22 / 2022														
<ul> <li>II. Type: ⊠ Original □ Amendment due to □ 19.15.27.9.D(6)(a) NMAC □ 19.15.27.9.D(6)(b) NMAC □ Other.</li> <li>If Other, please describe:</li></ul>														
Well Name	API	ULSTR		Footages	Anticipated Anticipated Oil BBL/D Gas MCF/D			Anticipated Produced Water BBL/D						
SD 15 FED P367 416H	Pending	UL:M Sec T26S – R32E	15,	908' FSL, 1317' FWL	3000 BBL/D	3453	MCF/D	4225	BBL/D					
SD 15 FED P367           417H         30-0	Pending 25-50512	UL:M, Sec T26S – R32E	135	908' FSL, 1342' FWL	3000 BBL/D	3453	MCF/D	4225	BBL/D					
IV. Central Delivery P	oint Name:	SD 15 FED C	тв З	367	[See 1	9.15.27	7.9(D)(1) N	NMAC	]					
V. Anticipated Schedu proposed to be recomple		0			1	ell or s	et of wells	propo	sed to be drilled or					
Well Name	API	Spud Date	Т	D Reached Date	Completion Commencement		Initial F Back D		First Production Date					
SD 15 FED P367 416H	Pending	March 2023	<u>N</u>	<u>/A</u>	<u>N/A</u>	2	<u>N/A</u>		<u>N/A</u>					
SD 15 FED P367	Pending 025-50512	March 2023	N	/ <u>A</u>	<u>N/A</u>		<u>N/A</u>		<u>N.A</u>					
<ul> <li>VI. Separation Equipment: ⊠ Attach a complete description of how Operator will size separation equipment to optimize gas capture.</li> <li>VII. Operational Practices: ⊠ Attach a complete description of the actions Operator will take to comply with the requirements of Subsection A through F of 19.15.27.8 NMAC.</li> </ul>														
VIII. Best Managemer	nt Practices: 🛛	🛛 Attach a compl	ete d	lescription of	Operator's best n	nanager	ment pract	tices to	minimize venting					

during active and planned maintenance.

## Section 2 – Enhanced Plan EFFECTIVE APRIL 1, 2022

Beginning April 1, 2022, an operator that is not in compliance with its statewide natural gas capture requirement for the applicable reporting area must complete this section.

Operator certifies that it is not required to complete this section because Operator is in compliance with its statewide natural gas capture requirement for the applicable reporting area.

## IX. Anticipated Natural Gas Production:

Well	API	Anticipated Average Natural Gas Rate MCF/D	Anticipated Volume of Natural Gas for the First Year MCF		

## X. Natural Gas Gathering System (NGGS):

Operator	System	ULSTR of Tie-in	Anticipated Gathering Start Date	Available Maximum Daily Capacity of System Segment Tie-in			

**XI. Map.**  $\Box$  Attach an accurate and legible map depicting the location of the well(s), the anticipated pipeline route(s) connecting the production operations to the existing or planned interconnect of the natural gas gathering system(s), and the maximum daily capacity of the segment or portion of the natural gas gathering system(s) to which the well(s) will be connected.

**XII. Line Capacity.** The natural gas gathering system  $\Box$  will  $\Box$  will not have capacity to gather 100% of the anticipated natural gas production volume from the well prior to the date of first production.

**XIII.** Line Pressure. Operator  $\Box$  does  $\Box$  does not anticipate that its existing well(s) connected to the same segment, or portion, of the natural gas gathering system(s) described above will continue to meet anticipated increases in line pressure caused by the new well(s).

□ Attach Operator's plan to manage production in response to the increased line pressure.

**XIV. Confidentiality:**  $\Box$  Operator asserts confidentiality pursuant to Section 71-2-8 NMSA 1978 for the information provided in Section 2 as provided in Paragraph (2) of Subsection D of 19.15.27.9 NMAC, and attaches a full description of the specific information for which confidentiality is asserted and the basis for such assertion.

## <u>Section 3 - Certifications</u> <u>Effective May 25, 2021</u>

Operator certifies that, after reasonable inquiry and based on the available information at the time of submittal:

 $\Box$  Operator will be able to connect the well(s) to a natural gas gathering system in the general area with sufficient capacity to transport one hundred percent of the anticipated volume of natural gas produced from the well(s) commencing on the date of first production, taking into account the current and anticipated volumes of produced natural gas from other wells connected to the pipeline gathering system; or

 $\Box$  Operator will not be able to connect to a natural gas gathering system in the general area with sufficient capacity to transport one hundred percent of the anticipated volume of natural gas produced from the well(s) commencing on the date of first production, taking into account the current and anticipated volumes of produced natural gas from other wells connected to the pipeline gathering system. *If Operator checks this box, Operator will select one of the following:* 

**Well Shut-In.**  $\Box$  Operator will shut-in and not produce the well until it submits the certification required by Paragraph (4) of Subsection D of 19.15.27.9 NMAC; or

**Venting and Flaring Plan.**  $\Box$  Operator has attached a venting and flaring plan that evaluates and selects one or more of the potential alternative beneficial uses for the natural gas until a natural gas gathering system is available, including:

- (a) power generation on lease;
- (b) power generation for grid;
- (c) compression on lease;
- (d) liquids removal on lease;
- (e) reinjection for underground storage;
- (f) reinjection for temporary storage;
- (g) reinjection for enhanced oil recovery;
- (h) fuel cell production; and
- (i) other alternative beneficial uses approved by the division.

## Section 4 - Notices

1. If, at any time after Operator submits this Natural Gas Management Plan and before the well is spud:

(a) Operator becomes aware that the natural gas gathering system it planned to connect the well(s) to has become unavailable or will not have capacity to transport one hundred percent of the production from the well(s), no later than 20 days after becoming aware of such information, Operator shall submit for OCD's approval a new or revised venting and flaring plan containing the information specified in Paragraph (5) of Subsection D of 19.15.27.9 NMAC; or

(b) Operator becomes aware that it has, cumulatively for the year, become out of compliance with its baseline natural gas capture rate or natural gas capture requirement, no later than 20 days after becoming aware of such information, Operator shall submit for OCD's approval a new or revised Natural Gas Management Plan for each well it plans to spud during the next 90 days containing the information specified in Paragraph (2) of Subsection D of 19.15.27.9 NMAC, and shall file an update for each Natural Gas Management Plan until Operator is back in compliance with its baseline natural gas capture rate or natural gas capture requirement.

2. OCD may deny or conditionally approve an APD if Operator does not make a certification, fails to submit an adequate venting and flaring plan which includes alternative beneficial uses for the anticipated volume of natural gas produced, or if OCD determines that Operator will not have adequate natural gas takeaway capacity at the time a well will be spud.

I certify that, after reasonable inquiry, the statements in and attached to this Natural Gas Management Plan are true and correct to the best of my knowledge and acknowledge that a false statement may be subject to civil and criminal penalties under the Oil and Gas Act.

Signature: Cindy	Herrera-Murillo
Printed Name:	Cindy Herrera-Murillo
Title:	Sr HSE Regulatory affairs Coordinator
E-mail Address: eeof@chevron.com	
Date:	08/22/2022
Phone: 575-263-0431	
	OIL CONSERVATION DIVISION
	(Only applicable when submitted as a standalone form)
Approved By:	
Title:	
Approval Date:	
Approval Date: Conditions of Approval:	

## VI. Separation Equipment:

Separation equipment installed at each Chevron facility is designed for maximum anticipated throughput and pressure to minimize waste. Separation equipment is designed and built according to ASME Sec VIII Div I to ensure gas is separated from liquid streams according to projected production.

## VII./VIII. Operational & Best Management Practices:

1. General Requirements for Venting and Flaring of Natural Gas:

- In all circumstances, Chevron will flare rather than vent unless flaring is technically infeasible and venting of natural gas will avoid a risk of an immediate and substantial adverse impact on safety, public health, or the environment.
- Chevron installs and operates vapor recovery units (VRUs) in new facilities to minimize venting and flaring. If a VRU experiences operating issues, it is quickly assessed so that action can be taken to return the VRU to operation or, if necessary, facilities are shut-in to reduce the venting or flaring of natural gas.

2. During Drilling Operations:

- Flare stacks will be located a minimum of 110 feet from the nearest surface hole location.
- If an emergency or malfunction occurs, gas will be flared or vented to avoid a risk of an immediate and substantial adverse impact on public health, safety or the environment and be properly reported to the NMOCD pursuant to 19.15.27.8.G.
- Natural gas is captured or combusted if technically feasible using best industry practices and control technologies, such as the use of separators (e.g., Sand Commanders) during normal drilling and completions operations.

3. During Completions:

- Chevron typically does not complete traditional flowback, instead Chevron will flow produced oil, water, and gas to a centralized tank battery and continuously recover salable quality gas. If Chevron completes traditional flowback, Chevron conducts reduced emission completions as required by 40 CFR 60.5375a by routing gas to a gas flow line as soon as practicable once there is enough gas to operate a separator. Venting does not occur once there is enough gas to operate a separator
- Normally, during completions a flare is not on-site. A Snubbing Unit will have a flare on-site, and the flare volume will be estimated.
- If natural gas does not meet pipeline quality specification, the gas is sampled twice per week until the gas meets the specifications.

4. During Production:

- An audio, visual and olfactory (AVO) inspection will be performed daily (at minimum) for active wells and facilities to confirm that all production equipment is operating properly and there are no leaks or releases except as allowed in Subsection D of 19.15.27.8 NMAC. Inactive, temporarily abandoned, or shut-in wells and facilities will be inspected weekly. Inspection records will be kept for a minimum of five years and will be available upon request by the division.
- Monitor manual liquid unloading for wells on-site, takes all reasonable actions to achieve a stabilized rate and pressure at the earliest practical time and takes reasonable actions to minimize venting to the maximum extent practicable.
- In all circumstances, Chevron will flare rather than vent unless flaring is technically infeasible and venting of natural gas will avoid a risk of an immediate and substantial adverse impact on safety, public health, or the environment.
- Chevron's design for new facilities utilizes air-activated pneumatic controllers and pumps.
- If natural gas does not meet pipeline quality specification, the gas is sampled twice per week until the gas meets the specifications.
- Chevron does not produce oil or gas until all flowlines, tank batteries, and oil/gas takeaway are installed, tested, and determined operational.

5. Performance Standards

- Equipment installed at each facility is designed for maximum anticipated throughput and pressure to minimize waste. Tank pressure relief systems utilize a soft seated or metal seated PSVs, as appropriate, which are both designed to not leak.
- Flare stack has been designed for proper size and combustion efficiency. New flares will have a continuous pilot and will be located at least 100 feet from the well and storage tanks and will be securely anchored.
- New tanks will be equipped with an automatic gauging system.
- An audio, visual and olfactory (AVO) inspection will be performed daily (at minimum) for active wells and facilities to confirm that all production equipment is operating properly and there are no leaks or releases except as allowed in Subsection D of 19.15.27.8 NMAC. Inactive, temporarily abandoned, or shut-in wells and facilities will be inspected weekly. Inspection records will be kept for a minimum of five years and will be available upon request by the division.

6. Measurement or Estimation of Vented and Flared Natural Gas

- Chevron estimates or measures the volume of natural gas that is vented, flared, or beneficially used during drilling, operations, regardless of the reason or authorization for such venting or flaring.
- Where technically practicable, Chevron will install meters on flares installed after May 25, 2021. Meters will conform to industry standards. Bypassing the meter will only occur for inspecting and servicing of the meter.

Well Name: SD 15 FED P367

Well Number: 417H

Technologies and BOP test information will be provided in a subsequent report at the end of the well. Please see the attached wellhead schematic. An installation manual has been placed on file with the BLM office and remains unchanged from previous submittal. All tests performed by third party.

**Testing Procedure:** Chevron respectfully request to vary from the Onshore Order 2 where it states: (A full BOP Test) shall be performed: when initially installed and whenever any seal subject to test pressure is broken. We propose to break test if able to finish the next hole section within 21 days of the previous full BOP test. No BOP components nor any break will ever surpass 21 days between testing. A break test will consist of a 250 psi low / 5,000 psi high for 10 min each test against the connection that was broken when skidding the rig. Upon the first nipple up of the pad a full BOP test will be performed. A full BOP test will be completed prior to drilling the production liner hole sections, unless the BOP connection was not broken prior to drilling that hole section (example: drilling straight from production into production liner hole section). A break test will only be performed on operations where BLM documentation states a 5M or less BOP can be utilized.

#### **Choke Diagram Attachment:**

BLM\_Choke\_Hose\_Test\_Specs\_and\_Pressure\_Test\_Continental\_20211215062916.pdf

BLM\_5M\_Choke\_Manifold\_Diagram\_20211215063133.pdf

#### **BOP Diagram Attachment:**

NM\_Slim\_Hole\_Wellhead\_6650\_psi\_UH\_S\_20210721101604.pdf

BLM\_5M\_Annular\_10M\_Rams\_Stackup\_and\_Test\_Plan\_20211215063458.pdf

Sundry\_Break\_Testing\_and\_WOC\_500\_psi\_SD\_P367\_20211215063516.pdf

# Section 3 - Casing

Casing ID	String Type	Hole Size	Csg Size	Condition	Standard	Tapered String	Top Set MD	Bottom Set MD	Top Set TVD	Bottom Set TVD	Top Set MSL	Bottom Set MSL	Calculated casing length MD	Grade	Weight	Joint Type	Collapse SF	Burst SF	Joint SF Type	Joint SF	Body SF Type	Body SF
1	SURFACE	16	13.625	NEW	API	N	0	913	0	913	3151	2238	913	J-55	54.5	ST&C	2.13	1.43	DRY	4.07	DRY	4.07
2	INTERMED IATE	12.2 5	9.625	NEW	API	N	0	4518	0	4468	3151	-1317	4518	L-80		OTHER - BTC	1.24	1.64	DRY	2.78	DRY	2.78
3	PRODUCTI ON	8.75	7.0	NEW	API	N	0	10123	0	10001	3202	-6850	10123	OTH ER		OTHER - BLUE	1.63	1.15	DRY	2.39	DRY	2.39
4	PRODUCTI ON	6.12 5	5.0	NEW	API	N	9823	10623	9823	10553	-6672	-7402	800	P- 110		OTHER - W- 513	1.39	1.1	DRY	1.32	DRY	1.32
5	PRODUCTI ON	6.12 5	4.5	NEW	API	N	10623	15626	10623	10553	-7472	-7402	5003	P- 110		OTHER - W- 521	1.1	1.39	DRY	1.32	DRY	1.32

#### **Casing Attachments**

Received by OCD: 8/22/2022 8:17:42 AM

Operator Name: CHEVRON USA INCORPORATED

Well Name: SD 15 FED P367

Well Number: 417H

## **Casing Attachments**

Casing ID: 1 String	SURFACE									
Inspection Document:										
Spec Document:										
Tapered String Spec:										
Casing Design Assumptions and Wo	orksheet(s):									
13.375_54.5ppf_J55_STC_20210715075334.pdf										
Casing ID: 2 String	INTERMEDIATE									
Inspection Document:										
Spec Document:										
Tapered String Spec:										
Casing Design Assumptions and Wo	orksheet(s):									
9.625_40.0lb_L80IC_BTC_20210	0715075421.pdf									
Casing ID: 3 String	PRODUCTION									
Inspection Document:										
Spec Document:										
Tapered String Spec:										
Casing Design Assumptions and Wo	orksheet(s):									
7_29ppf_TN110SS_TSH_Blue_2	20210715075452.pdf									

Page 10 of 31

Received by OCD: 8/22/2022 8:17:42 AM

Operator Name: CHEVRON USA INCORPORATED

Well Name: SD 15 FED P367

Well Number: 417H

## **Casing Attachments**

<b></b>	•	
Casing ID: 4	String	PRODUCTION
Inspection Document:		
Spec Document:		
Tapered String Spec:		
Casing Design Assum	ntions and M	lorkshoet(s)
Casing Design Assum		orkaneer(a).
5_18ppf_P110_FI	ush_W513_2	0210715075516.pdf
Casing ID: 5	String	PRODUCTION
_	_	
Inspection Document:		
Shaa Daaumantu		
Spec Document:		

Tapered String Spec:

## Casing Design Assumptions and Worksheet(s):

4.5\_11.6ppf\_P110\_TSH\_W521\_20210715075545.pdf

Section	<b>-</b> - C(	men									
String Type	Lead/Tail	Stage Tool Depth	Top MD	Bottom MD	Quantity(sx)	Yield	Density	Cu Ft	Excess%	Cement type	Additives
SURFACE	Lead		0	0	0	0	0	0	0	N/A	N/A
SURFACE	Tail		0	913	427	134	14.8	572	100	CLASS C	EXTENDER, ANTIFOAM,RETARDE R
INTERMEDIATE	Lead		0	3518	1102	2	13.2	2204	100	CLASS C	EXTENDER, ANTIFOAM, RETARDER,VISCOSIFI ER
INTERMEDIATE	Tail		3518	4518	336	1.4	14.8	470	50	CLASS C	EXTENDER, ANTIFORM, RETARDER,

# Section 4 - Cement

Well Name: SD 15 FED P367

String Type	Lead/Tail	Stage Tool Depth	Top MD	Bottom MD	Quantity(sx)	Yield	Density	Cu Ft	Excess%	Cement type	Additives
PRODUCTION	Lead		4018	9123	576	2	13.2	1151	50	CLASS C	VISCOSIFIER EXTENDER, ANTIFOAM, RETARDER,VISCOSIFI ER
PRODUCTION	Tail		9123	1012 3	134	1.4	14.8	188	25	CLASS C	EXTENDER, ANTIFOAM, RETARDER,VISCOSIFI ER
PRODUCTION	Lead		9823	1562 6	371	1.84	13.2	683	25	Class C	EXTENDER, ANTIFOAM, RETARDER, VISCOSIFIER

# Section 5 - Circulating Medium

Mud System Type: Closed

Will an air or gas system be Used? NO

Description of the equipment for the circulating system in accordance with Onshore Order #2:

Diagram of the equipment for the circulating system in accordance with Onshore Order #2:

**Describe what will be on location to control well or mitigate other conditions:** A closed system will be used consisting of above ground steel tanks. All wastes accumulated during drilling operations will be contained in a portable trash cage and removed from location and deposited in an approved sanitary landfill. Sanitary wastes will be contained in a chemical portatoilet and then hauled to an approved sanitary landfill. All fluids and cuttings will be disposed of in accordance with New Mexico Oil Conservation Division rules and regulations. And transportating of E&P waste will follow EPA regulations and accompanying manifests. A mud test shall be performed every 24 hours after mudding up to determine, as applicable: density, viscosity, gel strength, filtration, and pH. Visual mud monitoring equipment shall be in place to detect volume changes indicating loss or gain of circulating fluid volume. When abnormal pressures are anticipated -- a pit volume totalizer (PVT), stroke counter, and flow sensor will be used to detect volume changes indicating loss or gain of circulating fluid volume. When abnormal pressures or gain of circulating fluid volume. When abnormal pressures are anticipated -- a pit volume totalizer (PVT), stroke counter, and flow sensor will be used to detect volume changes indicating loss or gain of circulating fluid volume.

**Describe the mud monitoring system utilized:** Visual mud monitoring equipment shall be in place to detect volume changes indicating loss or gain of circulating fluid volume. When abnormal pressures are anticipated -- a pit volume totalizer (PVT), stroke counter, and flow sensor will be used to detect volume changes indicating loss or gain of circulating fluid volume.

**Circulating Medium Table** 

Well Name: SD 15 FED P367

#### Well Number: 417H

Top Depth	Bottom Depth	Mud Type	Min Weight (Ibs/gal)	Max Weight (Ibs/gal)	Density (Ibs/cu ft)	Gel Strength (lbs/100 sqft)	НА	Viscosity (CP)	Salinity (ppm)	Filtration (cc)	Additional Characteristics
913	4518	OTHER : BRINE	10	10.6							Viscosity 26-36 Filtration15-25
0	913	SPUD MUD	8.3	8.9							Viscosity 26-36 Filtration15-25
4518	1012 3	OTHER : WBM/BRINE	8.7	10.6							Viscosity 26-36 Filtration 15-25
1012 3	1562 6	OTHER : OBM	8.7	10.5							Viscosity 50-70 Filtration 5-10

## Section 6 - Test, Logging, Coring

## List of production tests including testing procedures, equipment and safety measures:

The anticipated type and amount of testing, logging, and coring are as follows:

- a. Drill stem tests are not planned.
- b. The logging program will be as follows:

TYPE	Logs	Interval	Timing	
Mudlogs	2 man mudlog		Surface casing shoe throu	gh prod hole TD
	While drilling or circulating			
LWD	MWD Gamma	Int. and	Prod. Hole	While Drilling

c. Conventional whole core samples are not planned.

d. A directional survey will be run. List of open and cased hole logs run in the well:

GAMMA RAY LOG, DIRECTIONAL SURVEY,

Coring operation description for the well:

No coring

## **Section 7 - Pressure**

Anticipated Bottom Hole Pressure: 5268

Anticipated Surface Pressure: 2946

Anticipated Bottom Hole Temperature(F): 150

## Anticipated abnormal pressures, temperatures, or potential geologic hazards? NO

Describe:

Contingency Plans geoharzards description:

Well Name: SD 15 FED P367

Well Number: 417H

## Hydrogen Sulfide drilling operations plan required? YES

## Hydrogen sulfide drilling operations

Chevron\_Standard\_H2S\_Contingency\_Plan\_20211215070112.pdf

# **Section 8 - Other Information**

## Proposed horizontal/directional/multi-lateral plan submission:

SD\_15\_Fed\_P367\_417H\_R0\_20210720064909.pdf

2well\_rig\_layout\_20211215070336.pdf

## Other proposed operations facets description:

Chevron formally requests the variances below:

- Authorization to use the spudder rig to spud the well and set surface and intermediate casing. The drilling rig will move in less than 90 days to continue drilling operations. Rig layouts attached.

## Other proposed operations facets attachment:

SD\_15\_FED\_P367\_Gas\_Capture\_Plan\_20210720133547.pdf Operational\_Best\_Management\_Practices\_Pad\_416\_20211215070410.pdf SD\_15\_FED\_P367\_417H\_v2\_20220527081246.pdf

## Other Variance attachment:

Chevron

Schlumberger

#### SD 15 Fed P367 417H R0 mdv 31May21 Proposal Geodetic Report

(Def Plan)

And and a series of a seri						(Def Plar	n)				
Bind <b< th=""><th></th><th></th><th></th><th></th><th></th><th></th><th></th><th></th><th></th><th></th><th></th></b<>											
Image: Part of the second of the s				AM							
Binder (Barbon)         Distant (Barbon) <thdistant (barbon)<="" th=""> <thdistant (barbon)<="" td="" th<=""><td></td><td></td><td></td><td>07)</td><td></td><td></td><td></td><td></td><td></td><td>1)</td><td></td></thdistant></thdistant>				07)						1)	
MathemMathm											
BackerBack										PI	
Identify Integra I											
Bits Part II and Pa										JL .	
Liney Date         Marking Series         Data         Data <thdata< th=""> <thdata< th="">         Data<th></th><th></th><th></th><th>H R0 mdy 31May21</th><th></th><th></th><th></th><th></th><th></th><th>65 Based)</th><th></th></thdata<></thdata<>				H R0 mdy 31May21						65 Based)	
Tat. Ab. Dir. 1000000000000000000000000000000000000				TTRO INGV O INIGYZ I			-			00 Dasca)	
Conditional latences from these. Base from these. Base from the second		,		ft / 6 046 / 0 608							
Landie Lange Learning with a lange of the lange o					Zone US Feet						
Lacebook Lacebook Lacebook Lacebook Lacebook Lacebook Lacebook Lacebook Lacebook LacebookName Lacebook L											
Bit of the set of	•				•						
Bit Bit Definition         Description         Description         Description         Description         Description         Description           None         No											
Parameter and provide and											
number								Scrid			
Bit         All Model         TO         VIC         Model         Prod         Notes         Lange         Lange <thlange< th=""> <thlange< th=""> <thlange<< th=""><th>version / Patch:</th><th>2.10.</th><th>825.0</th><th></th><th></th><th></th><th></th><th>0.</th><th></th><th></th><th></th></thlange<<></thlange<></thlange<>	version / Patch:	2.10.	825.0					0.			
Decimine         m         n<						Loc	al Coord Reference	ed To: W	Vell Head		
Decimine         m         n<											
Shifes         9.00         0.00         <	Comments										
1000         1000 <th< td=""><td>Surface</td><td></td><td></td><td></td><td></td><td></td><td></td><td></td><td></td><td></td><td></td></th<>	Surface										
1900         1900 <th< td=""><td>oundee</td><td></td><td></td><td></td><td></td><td></td><td></td><td></td><td></td><td></td><td></td></th<>	oundee										
9000         000 <td></td>											
mate         mate <th< td=""><td></td><td></td><td></td><td></td><td></td><td></td><td></td><td></td><td></td><td></td><td></td></th<>											
B202         Color         Color <thc< td=""><td></td><td></td><td></td><td></td><td></td><td></td><td></td><td></td><td></td><td></td><td></td></thc<>											
Andref         00.0         10.87         60.00         0.00        0.00        0.00 <t< td=""><td></td><td></td><td></td><td></td><td></td><td></td><td></td><td></td><td></td><td></td><td></td></t<>											
Ringhe         91.00         0.00         0.20         0.00        0.00        0.00 <t< td=""><td></td><td></td><td></td><td></td><td></td><td></td><td></td><td></td><td></td><td></td><td></td></t<>											
9         0	Rustler										
BL00         CDO         CDO <td></td>											
Built 15/1001         BOOD         BOOD         BODD											
Bail 1 (2)*10.01         950.20         10.00         0.00        0.00 <td></td>											
1000         0.0         1000         0.0 </td <td>Build 1.5°/100ft</td> <td></td>	Build 1.5°/100ft										
11000         2.58         12.89         12.99         1.77         1.78         1.20         27.876.69         7085.8         18         2         2.68         10.38         50.28         10.38<											
10000         3.70         109.87         109.82         4.43         4.91         6.91         109.87         109.87         109.89         109.89           1400.0         6.25         10.81         10.81         1.55 <td></td>											
1900.00         5.25         128.57         128.57         -6.85         -4.81         12.0         37501.32         77501.82         N         2         2.65.27         N         2.5         575.37         77501.72         N         2.5         575.37         77501.72         N         2.5         77501.72         77501.72         N         2.5         77501.72         77701.75         N         2.5         77501.72         77701.75         N         3.2         2.16.1         97701.95         97701.95         97701.95         97701.95         97701.95         97701.95         97701.95         97701.95         97701.95         97701.95         97701.95         97701.95         97701.95         97701.95         97701.95         97701.95											
Head         Head <th< td=""><td></td><td></td><td></td><td></td><td></td><td></td><td></td><td></td><td></td><td></td><td></td></th<>											
190.00         4.25         128.7         148.10         -23.72         31.42         15.00         77845.20         788.76         N         2         21.80         99.10         99.10           Ned         170.00         12.00         12.02         12.80<											
Head         Head <th< td=""><td></td><td></td><td></td><td></td><td></td><td></td><td></td><td></td><td></td><td></td><td></td></th<>											
Heid         1748.00         12.00         12.02         1748.37         1748.27         49.2         50.00         57.09         100.00         77.01         N         2         11.00         39.8         39.8           1800.00         12.00         12.68         186.63         48.60         48.70         16.72         0.00         77.002.07         N         2         16.80         10.80			9.75	126.87	1596.87	-33.23	-33.10	44.14	1.50	378135.90	706650.14 N 32 2 16.28 W 103 39 59.19
1800.00         12.00         12.00         12.00         176.37         -66.54         -66.32         176.07         10.00         37812.48         700881.00         10.2         12.05         10.16.3		1700.00	11.25	126.87	1695.19	-44.21	-44.04	58.72	1.50	378124.97	706664.71 N 32 2 16.17 W 103 39 59.02
1800.00         12.00         12.00         12.67         186.87         46.06         -46.75         91.72         0.00         3780.02         70.879.72         81.82         21.53.9         10.10.3         98.64           2000.00         12.00         12.68.7         7264.54         -49.10         -49.65         -49.10         3780.75         7077.07         81.2         21.58.9         10.13.9         89.64         22.55.8         7077.07         81.2         21.58.9         10.13.9         89.64         22.55.8         7077.07         81.2         21.55.8         10.13.9         89.64         20.00         3780.75         7077.07         81.2         21.55.9         10.13.9         99.64         700.75.9         7077.07         81.2         21.55.9         10.13.9         99.64         700.00         7077.05         81.2         21.55.9         10.13.9         99.64         700.00         7077.05         81.2         21.55.9         10.13.9         99.64         700.00         7077.05         81.2         21.55.9         10.13.9         99.64         700.00         7077.05         81.2         21.55.9         10.13.9         99.64         700.00         7077.05         81.2         21.55.9         10.13.9         10.13.9         10.13	Hold	1749.80	12.00	126.87	1743.97	-50.26	-50.06	66.74	1.50	378118.94	706672.74 N 32 2 16.11 W 103 39 58.93
200.00         12.00 <t< td=""><td></td><td>1800.00</td><td>12.00</td><td>126.87</td><td>1793.07</td><td>-56.54</td><td>-56.32</td><td>75.09</td><td>0.00</td><td>378112.68</td><td>706681.09 N 32 2 16.05 W 103 39 58.83</td></t<>		1800.00	12.00	126.87	1793.07	-56.54	-56.32	75.09	0.00	378112.68	706681.09 N 32 2 16.05 W 103 39 58.83
210.00         12.00         12.67         206.22         -94.0         -92.2         14.68         0.00         778075.2         7073.07         N         2         15.68         V13.08.26.5         V13.08         2         15.68         V13.08.26.5         V13.08         2         15.68         V13.08         15.88         V13.08         V14.08		1900.00	12.00	126.87	1890.89	-69.06	-68.79	91.72	0.00	378100.21	706697.72 N 32 2 15.93 W 103 39 58.64
220.00         12.00         12.67         218.43         -106.20         116.68         14.61         0.00         77862.80         7677.76         N         2         15.5         V133 95.06           2400.00         12.00         12.68         228.715         -11915         -116.48         18.44         0.00         3780.778         N         2         15.5         V133 95.76           2400.00         12.00         12.68         2277.77         -131.67         -131.15         174.83         0.00         3780.778         N         2         14.53         V133 95.710           2700.00         12.00         12.67         277.07         166.69         -224.75         0.00         37700.47         N         2         14.58         V133 95.710           2800.00         12.00         12.68         287.04         -106.62         224.75         0.00         37705.07         7068.07         N         2         14.48         V133 95.710           3000.00         12.00         12.68         -206.79         -205.81         24.13         0.00         3770.85         7069.07         N         2         14.48         V133 95.710           3000.00         12.00         12.68         365.		2000.00	12.00	126.87	1988.70	-81.58	-81.26	108.35	0.00	378087.74	706714.34 N 32 2 15.80 W 103 39 58.45
220.00         120.0         128.7         228.19         -11.615         -11.68         10.0         37807.8         N 22         21.63         W103 95.75           2200.00         12.00         128.67         2375.77         -14.14         1-13.15         11.44         0.00         37807.85         N 22         21.63         W103 95.75           2200.00         12.00         128.67         227.54         -168.09         224.75         0.00         37807.25         78077.4         N 22         21.43         W103 95.75           2200.00         12.00         128.67         2660.05         -164.15         21.64         W103 95.75         78084.7         N 22         21.43         W103 95.75           2000.00         12.00         128.67         2666.05         -164.17         -165.15         20.60         37796.37         70684.05         N 22         21.44         W103 95.75           3100.00         12.00         128.67         2666.05         -20.56         22.17         0.00         37796.36         N 22         21.44         W103 95.75           3100.00         12.00         128.67         3566.1         -24.15         24.14         W103 95.75         380.75         14.44         W103 95.75		2100.00	12.00	126.87	2086.52	-94.10	-93.73	124.98	0.00	378075.27	706730.97 N 32 2 15.68 W 103 39 58.25
2400.00         120.00         128.67         2379.07         -13.16.7         -14.19         14.49         0.00         37802.59         70073.08         N 22         21.53         W103 95.74           2600.00         122.00         128.67         2375.60         -156.71         -168.50         226.75         0.00         37802.59         70681.1         N 22         21.53         W103 95.75           270.87         122.00         128.67         207.70         -168.66         -263.25         0.00         37789.69         70681.1         N 22         21.43         W103 95.75           2800.00         120.00         128.67         277.20         -168.66         -263.25         0.00         37789.67         N 22         21.43         W103 95.75           2800.00         120.00         128.67         207.10         -168.56         228.54         0.00         37789.67         N 22         14.43         W103 95.75           300.00         1200         128.67         3053.11         -24.68         -263.91         0.00         37789.67         N 32         21.44         W103 95.75           300.00         12.00         128.67         3353.71         -24.38         -263.31         3776.00         37789.05 <td></td>											
200.00         12.00         12.87         247.78         1.44.9         1.44.9         1.44.2         1.04.9         370.23         70077.4         N<2         2.15.6         W103.95.74           Castle         1.00         3700.20         126.7         277.50         1.05.71         1.05.9         2.27.5         0.00         3700.40         7068.17         N<2         2.15.8         W103.95.73           200.00         1.20         126.87         277.72         -168.56         224.75         0.00         37795.95         N<2         2.14.8         W103.95.73         N<3         2.14.8         W103.9											
2600.00         12.00         12.87         2975.60         -1.68.71         -1.68.56         22.475         0.00         37901.92         7081.11         N<2         2.15.06         V10.33 97.71           Casile         2736.7         12.00         12.68.7         2977.00         -1.68.66         -1.68.56         22.5.8         0.00         37785.97         708647.37         N<2         2.44.8         V10.33 97.71           2000.00         12.00         12.68.7         2777.32         -181.03         2.56.11         0.00         37785.07         708647.37         N<2         2.44.8         V10.33 97.71           2000.00         12.00         12.68.7         22.66.05         -1.04.27         -1.81.03         2.24.14         V10.33 95.71           3000.00         12.00         12.68.7         23.66.8         -2.04.77         2.04.8         V10.33 95.71           3000.00         12.00         12.68.7         3358.13         -2.68.8         -2.64.57         0.00         37785.08         700693.7         N<2         2.14.8         V10.33 95.71           3000.00         12.00         12.68.7         3358.13         -2.68.8         2.41.3         V10.33 95.71         V10.00         377785.02         700697.01         N<2 <td></td>											
Catalie         2700.00         12.00         12.67         227.34         -16.92.3         -16.92.3         -22.47.5         0.00         77780.94         7680.74         N<2         2.44.93         V13.39 57.00           2600.00         12.00         12.687         2771.23         -161.75         -161.93         241.38         0.00         377785.07         70680.65         N<2											
Casable         2703.67         12.00         12.687         267.70         -166.69         -166.69         225.89         0.00         377899.99         70681.35         N         3.2         2.1.68         W1033 95.70           2900.00         12.00         12.687         286.65         -194.27         -191.31         281.61         0.00         37797.50         70681.60         N         3.2         2.1.64         W1033 95.71           3000.00         12.00         126.67         286.66         -206.77         -276.64         0.00         37795.06         70689.72         N         3.2         2.1.45         W1033 95.61           3000.00         12.00         126.67         328.01         -244.38         -291.92         2.0.00         37795.06         70689.75         N         3.2         2.1.41         W1033 95.51           3000.00         12.00         126.87         328.01         -244.46         231.92         2.0.00         3779.03         70689.77         N         3.2         2.1.58         W1033 95.51           300.00         12.00         126.87         345.51         -324.44         357.76         0.00         3778.53         70689.77         N.3.2         2.1.58         W1033 95.51											
2800.00         12.00         12.6.87         271.33         -181.75         -181.35         268.01         0.00         37767.77         706847.37         N         3.2         2.4.84         M103 396.51           3000.00         12.00         126.87         2966.86         -206.79         -20.86         274.64         0.00         37763.03         706880.8         N         2.2         2.4.5         W103 396.51           3000.00         12.00         126.87         386.48         -218.45         291.27         0.00         37758.69         70691.38         N         2.2         2.4.13         W103 396.51           3000.00         12.00         126.87         3358.13         -246.84         -243.39         324.52         0.00         37797.37         N         2.2         2.1.41         W103 395.57           3000.00         12.00         126.87         355.76         -2.4.44         -2.33.28         341.14         0.00         37797.37         N         2.2         2.1.58         W103 395.57           3000.00         12.00         126.87         355.75         -2.4.6.4         -2.4.30         0.00         3778.3.26         707013.56         N         2.2         2.1.58         W103 395.57	0 ///										
2000.00         12.00         12.687         286.05         -194.27         -025.80         274.64         0.00         37797.50         706864.00         N 2         2.16.87         100.00         12.00         12.06<	Castile										
3000.00         12.00         12.687         2066.68         -206.79         -205.98         27.464         0.00         37786.05         70880.03         12.44 39         103.39 56.23           3200.00         12.00         12.687         3261.249         -231.83         -230.32         307.90         0.00         37785.65         70897.35         N. 2         214.3         W13.39 55.54           3400.00         12.00         12.687         3255.51         -255.86         341.15         0.00         37781.51         70894.71 M         N. 2         214.09 W133.95 55.54           3600.00         12.00         12.687         3555.76         -281.92         -286.84         357.78         0.00         37785.05         70696.37 M         N. 2         214.08 W133.95 55.54           3600.00         12.00         12.687         3575.76         -281.92         -290.81         377.41         0.00         37785.05         70768.03 M         N. 2         213.64 W133.95 55.4           3800.00         12.00         12.687         357.57         -275.67         7076.07         0.00         37785.05         70766.18         N. 32         213.64 W133.95 55.4           3800.00         12.00         12.687         454.52         -332.0											
3100.00       12.00       12.687       306.68       -219.31       -218.45       291.27       0.00       37795.06       70891.38       N.2       21.4.4       W10.396.5.3         3300.00       12.00       12.687       3260.31       -24.3.8       -230.39       324.52       0.00       37795.80       70891.38       N.2       21.4.1.8       W10.395.57         3500.00       12.00       12.687       3357.61       -286.84       -255.66       341.1       0.00       37795.31       70699.37       N.2       21.3.8       W10.395.57         3700.00       12.00       12.687       3567.76       -294.44       -293.28       391.04       0.00       37785.31       70699.70       N.2       21.3.5.8       W10.395.57         3700.00       12.00       12.687       394.502       -330.20       -330.70       40.03       37785.32       70705.51       N.2       21.3.5.8       W10.395.54         3900.00       12.00       12.687       349.42       -345.27       -343.17       443.0       0.00       37785.32       70705.51       N.2       21.3.5.8       W10.395.54         400.00       12.00       12.687       436.52       -343.17       457.64       441.8       0.00											
3200.00         12.00         12.67         3162.49         -231.83         -230.92         307.90         0.00         37793.69         70993.51         N 22         12.13         W 103.99 5.51           3400.00         12.00         12.667         3563.13         -266.86         -341.5         0.00         37795.65         70999.51         N 22         12.18         W 103.99 5.51           3500.00         12.00         12.667         3565.16         -281.92         -280.81         374.41         0.00         37785.65         709997.02         N 2         21.84         W 103.99 5.51           3600.00         12.00         12.667         365.157         -281.92         -290.81         374.41         0.00         37785.35         70790.55         N 2         21.84         W 103.99 5.41           3900.00         12.00         12.667         344.22         -331.07         440.35         0.00         37785.35         70790.55         N 2         21.84         W 103.99 5.41           4000.00         12.00         12.667         440.82         -365.64         474.40         0.00         37785.57         70796.55         N 32         21.81 W 103.99 5.41           4000.00         12.00         12.667         440.81 </td <td></td>											
330.0         12.0         128.7         326.3         -243.39         324.52         0.00         37792.62         7083.05         N 3.2         214.18         W103.955.55           3400.0         12.00         126.87         345.94         -268.04         357.76         0.00         37790.68         70683.77         N 3.2         213.94         W103.955.55           3500.00         12.00         126.87         365.37         -281.92         -280.41         40.00         37785.73         70897.02         N 3.2         213.64         W103.955.55           3800.00         12.00         126.87         384.32         -281.92         -290.41         40.00         37785.75         70703.02         N 3.2         213.64         W103.954.54           3900.00         12.00         126.87         384.02         -330.70         440.93         0.00         37785.05         70703.28         N 3.2         213.14         W103.954.54           400.00         12.00         126.87         440.62         -330.70         440.93         0.00         37785.05         N 3.2         213.05         W103.954.54           400.00         12.00         126.87         443.62         -330.75         507.41         0.00         377											
3400         12.00         12.87         3368.13         -558.86         -355.86         341.15         0.00         37791.315         706947.14         N 32 2 14.06         W 1033 955.57           3600.00         12.00         126.87         3365.37         -281.92         -280.81         374.41         0.00         377785.20         706960.30         N 32 2 13.81         W 1033 955.57           3700.00         12.00         126.87         3361.57         -281.92         -280.81         374.41         0.00         377765.26         70701.56         N 32 2 13.56         W 1033 955.36           3900.00         12.00         126.87         3342.20         -303.70         440.93         0.00         37765.57         707035.56         N 32 2 13.56         W 1033 95.54.20           4000.00         12.00         126.87         440.24         -332.07         440.93         0.00         37765.56         707055.56         N 32 2 13.26         W 1033 95.54.20           4000.00         12.00         126.87         440.28         -357.64         474.18         0.00         37776.54         70705.56         N 32 2 13.26         W 1033 95.53.57           2000.0         12.00         126.87         4438.40         -398.55         507.44											
3900.00         12.00         12.87         345.94         -29.419         -28.83         357.78         0.00         377900.88         70696.377         N<2											
3800.00         12.00         12.87         355.76         -281.44         -280.81         374.41         0.00         37788.20         70690.91         N 2         21.81         W103.965.37           3700.00         12.00         126.87         3744.39         -206.44         -232.8         310.40         0.00         37785.25         70701.35         N 32         21.86         W103.965.78           3900.00         12.00         126.87         344.50         -319.48         -318.22         424.30         0.00         37785.32         70704.81         N 32         21.34         W103.965.78           4000.00         12.00         126.87         4042.24         -343.17         457.56         0.00         37785.32         70706.81         N 32         21.31         W103.965.47           4300.00         12.00         126.87         4140.65         -357.44         -308.55         577.44         10.00         37785.32         70706.91         N 32         21.29         W103.965.47           4400.00         12.00         126.87         4434.10         -394.55         57.47         10.00         37776.94         7071.94         N 32         21.29         W103.965.47           456.431         12.00         12											
3700.00         12.00         12.687         369.57         -293.69         300.00         37787.57         70697.02         N         32         21.35.6         W10.395.51           3800.00         12.00         12.687         3749.39         -306.96         -305.75         407.67         0.00         37785.73         70703.26         N         32         21.35.6         W10.395.49.8           4000.00         12.00         126.67         394.50.2         -330.70         440.93         0.00         37785.32         70706.51         N         32         21.31.9         W10.395.44.1           4000.00         12.00         126.87         4402.63         -345.64         474.18         0.00         37780.91         70708.16         N         2         21.29.4         W10.395.44.1           4300.00         12.00         126.87         4238.62         -380.58         554.07         0.00         377775.64         7071.05.7         N         2         21.26.9         W10.395.51           Bell Canyon         4564.61         12.00         126.87         4492.00         -390.55         554.07         0.00         377776.34         70714.67         N         2         21.26.9         W10.39 55.51         100.0											
3800.00         12.00         12.8.67         3749.39         -306.96         -307.75         470.767         0.00         37785.07         70730.32         N         32         21.3.6         W103.954.98           3900.00         12.00         126.87         394.50         -332.00         -330.70         440.40         0.00         37785.07         W103.954.98         2         21.3.1         W103.954.98           4100.00         12.00         126.87         4440.61         -355.64         474.18         0.00         37785.07         W103.954.92           4300.00         12.00         126.87         4410.60         -355.64         474.18         0.00         37785.47         Y0708.01         N<32											
400.00.0       12.00       128.87       3945.02       -330.70       440.93       0.00       37783.82       707046.11       N 32       21.31       W103.39 5.40         4100.00       12.00       126.87       4140.65       -347.452       -343.17       457.56       0.00       377825.85       70706.51       N 32       21.31       W103.39 5.42         4300.00       12.00       126.87       4410.65       -357.64       474.18       0.00       37780.91       70706.79       N 32       21.24       W103.39 5.42         4400.00       12.00       126.87       4434.10       -398.05       5524.07       0.00       37775.64       707140.51       N 32       21.26       W103.39 5.42         Lamar       4534.66       12.00       126.87       4497.00       -402.66       -401.07       534.76       0.00       37776.94       707140.71       N 32       2 12.61       W103.39 5.42         Bell Canyon       12.00       126.87       4497.00       -402.66       -401.07       534.76       0.00       37776.94       707140.71       N 32       2 12.61       W103.39 5.35         Bell Canyon       12.00       126.87       4523.4       -419.65       -416.05       533.00       37775.16.		3800.00									
4000.00       12.00       128.87       3945.02       -330.70       440.93       0.00       37783.32       70704.61       N. 32       21.31       W103 39.54.60         4100.00       12.00       126.87       4140.65       -357.64       -357.64       470.18       0.00       37783.32       70708.16       N. 32       21.30       W103 39.54.22         4300.00       12.00       126.87       4236.47       -356.64       474.18       0.00       37780.91       70708.18       N. 32       21.29       W103 39.54.22         4400.00       12.00       126.87       4334.10       -398.05       5524.07       0.00       37775.64       70714.05.1       N. 22       21.26       W103 39.54.22         Lamar       4554.66       12.00       126.87       4497.00       -402.66       -401.07       534.76       0.00       37775.44       70714.05       N. 32       21.26       W103 39.54.22         Lamar       4600.00       12.00       126.87       4497.00       -402.66       -401.07       534.76       0.00       37775.44       70714.04       N. 32       21.26       W103 39.54.22         Lamar       4600.00       12.00       126.87       422.15       4130.47       573.56		3900.00	12.00	126.87		-319.48	-318.22	424.30	0.00	377850.79	707030.28 N 32 2 13.44 W 103 39 54.79
4100.00         12.00         12.6.87         4042.84         -344.52         -343.17         457.56         0.00         377252.85         707063.54         N         2         21.30         W103 39 54.42           4300.00         12.00         126.87         4238.47         -369.56         -368.11         490.81         0.00         37780.91         70706.75         N         32         21.29         W103 39 54.22           4300.00         12.00         126.87         4336.28         -382.05         507.44         0.00         37778.43         707113.42         N         32         21.29         W103 39 53.42           Lamar         4560.00         12.00         126.87         4468.00         -398.95         -397.38         529.83         0.00         377771.64         7071.07.47         N         32         21.26         W103 39 53.51           Ball Canyon         12.00         126.87         4563.19.2         -407.13         405.53         540.70         0.00         37778.49         70714.67         N         32         21.28         W103 39 53.41           Ball Canyon         12.00         126.87         4727.55         -432.17         -430.47         573.96         0.00         37778.49         707146		4000.00	12.00	126.87	3945.02	-332.00	-330.70	440.93	0.00	377838.32	
4300.00       12.00       126.87       4238.47       -339.56       -386.11       400.11       0.00       37708.43       707019.42       N 32       2.12.4V       V103 39 54.02         Lamar       4500.00       12.00       126.87       4336.28       -380.26       524.07       0.00       37778.43       70713.42       N 32       2.12.8V       V103 39 53.83         Lamar       4554.66       12.00       126.87       4468.00       -398.95       -397.38       528.83       0.00       37776.54       70713.05       N 32       2.12.6V       V103 39 53.75         Bell Canyon       1260       126.87       4531.92       -407.13       -405.53       540.70       0.00       37776.349       70714.68       N 32       2.12.4V       V103 39 53.75         Bell Canyon       12.00       126.87       452.97       419.65       -418.00       557.33       0.00       37776.54       70719.30       N 32       2.12.4V       V103 39 53.25         4900.00       12.00       126.87       4823.8       -444.69       450.41       607.22       0.00       37778.55       V111.93       N 32       2.12.4V       V103 39 52.87         4900.00       12.00       126.87       518.87       670.20.9		4100.00	12.00	126.87		-344.52	-343.17	457.56	0.00	377825.85	
A400.00       12.00       12.687       4336.28       -382.09       -380.58       507.44       0.00       37778.43       70713.42       N       32       212.82       W103 39 53.83         Lamar       4536.66       12.00       126.87       4468.00       -398.95       -397.38       529.83       0.00       377776.4       707140.7       N       32       212.67       W103 39 53.67         Bell Canyon       4564.31       12.00       126.87       4497.00       -402.66       -401.07       534.76       0.00       377776.4       707140.7       N       32       212.67       W103 39 53.57         Bell Canyon       12.00       126.87       4497.00       -402.66       -401.07       534.76       0.00       377761.40       707140.8       N       32       212.47       W103 39 53.45         4700.00       12.00       126.87       4727.55       -432.17       -430.47       573.96       0.00       37778.61       70719.8       N       32       212.27       W103 39 53.67         500.00       12.00       126.87       4727.55       -432.17       -430.47       607.90       0.00       37776.16       70719.6       N       32       212.07       W103 39 52.87		4200.00	12.00	126.87	4140.65	-357.04	-355.64	474.18	0.00	377813.38	
Lamar       4500.00       12.00       12.687       4468.00       -398.95       -397.38       529.83       0.00       37777.64       707130.5       N       32       21.268       W103.39 53.64         Bell Canyon       4504.64       12.00       12.687       4497.00       -402.66       -401.07       534.76       0.00       37777.64       707140.7       N       32       21.26       W103.39 53.65         Bell Canyon       12.00       12.687       4391.92       -407.13       -405.53       540.70       0.00       37778.54       707140.7       N       32       21.27       W103.39 53.25         4600.00       12.00       12.687       4262.73       -419.65       -418.00       577.36       0.00       37778.55       7071.90       N       32       21.27       W103.39 53.25         4800.00       12.00       12.687       422.318       -442.94       590.59       0.00       37778.16       7071.90       N       32       21.20       W103.39 53.26         5100.00       12.00       12.687       5118.81       -442.94       690.59       0.00       37771.14       7072.98       N       32       21.19       W103.39 53.26         5100.00       12.00			12.00		4238.47	-369.56	-368.11				
Lamar4534.6612.00126.874468.00-398.95-397.38529.830.00377776.44707135.81N322 12.65V103.39 53.57Bell Canyon4564.3112.0012.68.774467.00-402.66-401.07534.760.0037776.3470714.67.17N322 12.57V103.39 53.51400.0012.0012.68.774531.92-407.13-405.53540.700.0037776.3470714.67.18N322 12.57V103.39 53.55400.0012.0012.68.774629.73-419.65-418.00557.330.0037776.3470719.55N322 12.12V103.39 53.55400.0012.0012.68.774225.36-444.69-442.94590.590.0037776.3470714.67N322 12.12V103.39 52.68500.0012.0012.68.774225.36-444.69-442.94590.590.0037776.1470729.68N322 11.52V103.39 52.68500.0012.0012.68.77518.81-457.21-455.41607.220.00377763.4770724.67N322 11.52V103.39 52.68500.0012.0012.68.775216.63-497.71-492.83657.100.0037766.1770724.67NN322 11.72V103.39 51.71Cherry Canyon12.0012.68.775216.63-497.77-690.360.0037766.1770729.63NN322 11.75			12.00	126.87	4336.28	-382.09		507.44	0.00	377788.43	
Bell Canyon         4564.31         12.00         126.67         4497.00         -402.66         -401.07         534.76         0.00         377767.94         707140.74         N<32         2.12.67         W103 39 53.51           4600.00         12.00         126.87         4529.73         -419.65         4540.70         0.00         377763.49         707140.74         N<32											
4600.00       12.00       12.687       453192       -407.13       -405.53       540.70       0.00       377763.49       707146.68       N 32       2 12.57       W 103 39 53.45         4700.00       12.00       12.687       4629.73       -418.60       557.33       0.00       377751.02       707163.01       N 32       2 12.47       W 103 39 53.45         4900.00       12.00       126.87       4825.36       -442.94       550.59       0.00       377785.10       70719.6       N 32       2 12.32       W 103 39 52.45         5000.00       12.00       126.87       4825.36       -442.94       550.59       0.00       37771.61       70721.19       N 32       2 11.57       W 103 39 52.48         5000.00       12.00       126.87       501.81       -482.25       -480.36       640.47       0.00       37768.10       70724.64       N 32       2 11.57       W 103 39 52.48         5300.00       12.00       126.87       5118.81       -482.25       -480.36       640.47       0.00       37768.10       70724.64       N 32       2 11.70       W 103 39 52.48         5300.00       12.00       126.87       5414.4       -507.30       -505.30       673.73       0.00       3776											
4600.00       12.00       12.687       453192       -407.13       -405.53       540.70       0.00       377763.49       707146.68       N 32       2 12.57       W 103 39 53.45         4700.00       12.00       12.687       4629.73       -418.60       557.33       0.00       377751.02       707163.01       N 32       2 12.47       W 103 39 53.45         4900.00       12.00       126.87       4825.36       -442.94       550.59       0.00       377785.10       70719.6       N 32       2 12.32       W 103 39 52.45         5000.00       12.00       126.87       4825.36       -442.94       550.59       0.00       37771.61       70721.19       N 32       2 11.57       W 103 39 52.48         5000.00       12.00       126.87       501.81       -482.25       -480.36       640.47       0.00       37768.10       70724.64       N 32       2 11.57       W 103 39 52.48         5300.00       12.00       126.87       5118.81       -482.25       -480.36       640.47       0.00       37768.10       70724.64       N 32       2 11.70       W 103 39 52.48         5300.00       12.00       126.87       5414.4       -507.30       -505.30       673.73       0.00       3776	Bell Canyon										
4800.00         12.00         126.87         4727.55         -432.17         -430.47         573.96         0.00         377788.55         707179.3         N<32         212.32         V103 39 53.06           4900.00         12.00         126.87         4825.36         -444.69         -442.94         590.59         0.00         377788.55         70719.56         N<32											
4900.00         12.00         126.87         4825.36         -444.69         -442.94         590.59         0.00         377726.08         707196.56         N<32         21.21         V103 39 52.87           5000.00         12.00         126.67         4923.18         -457.21         -455.41         607.22         0.00         377713.61         707213.19         N<32											
5000.00         12.00         126.87         492.18         -457.21         -455.41         607.22         0.00         377713.61         707213.19         N 32         2 12.07         W 103 39 52.88           5100.00         12.00         126.67         5002.09         -467.78         623.84         0.00         377713.61         707224.85         N 32         2 11.85         W 103 39 52.48           5300.00         12.00         126.87         5518.63         -494.77         -492.83         667.10         0.00         377676.19         70724.64         N 32         2 11.82         W 103 39 52.49           5300.00         12.00         126.87         5518.63         -494.77         -492.83         667.10         0.00         37766.19         70724.63         N 32         2 11.45         W 103 39 51.91           5400.00         12.00         126.87         5414.44         -507.30         673.73         0.00         377661.97         70726.58         N 32         2 11.45         W 103 39 51.91           Cherry Canyon         5537.66         12.00         126.87         5494.00         -524.52         -522.46         696.61         0.00         37761.28         N 32         2 11.45         W 103 39 51.52           5600.											
5100.00         12.00         126.87         5020.99         -467.88         623.84         0.00         377701.14         70729.82         N         32         211.95         V 103 39 52.48           5200.00         12.00         12.687         5116.81         -480.36         640.47         0.00         377681.67         707246.45         N         32         211.82         V 103 39 52.48           5300.00         12.00         12.687         5216.63         -494.77         -492.86         657.10         0.00         377681.97         707246.45         N         32         211.82         V 103 39 52.49           5400.00         12.00         126.87         5314.44         -507.30         -505.30         673.73         0.00         377661.25         70729.3         N         2         211.45         V 103 39 51.24           5500.00         12.00         126.87         5412.26         -519.82         -517.77         690.36         0.00         377661.57         70732.58         N         32         211.45         V 103 39 51.24           5600.00         12.00         12.687         5610.07         -532.44         -530.24         706.99         0.00         37768.15         707312.86         N         2											
5200.00         12.00         126.87         5118.81         -482.25         -480.36         640.47         0.00         377688.67         707246.45         N         32         211.82         V103 39 52.29           5300.00         12.00         126.67         5516.63         -494.77         -492.83         657.10         0.00         377681.67         707246.47         N         32         211.72         V103 39 52.29         11.75         V103 39 52.29         11.75         V103 39 52.19         11.75         V103 39 52.19         11.75         V103 39 51.91         500.00         12.00         126.87         5314.44         -507.30         505.06         673.73         0.00         377681.25         70729.38         N         32         211.45         V103 39 51.61           5500.00         12.00         126.87         5412.26         -519.82         -517.77         690.36         0.00         377681.57         70730.58         N         32         211.49         V103 39 51.52           5600.00         12.00         126.87         5610.07         -552.46         696.61         0.00         377681.57         70732.58         N         32         211.49         V103 39 51.52           5700.00         12.00         126.87 </td <td></td>											
5300.00       12.00       126.87       5216.63       -494.77       -492.83       657.10       0.00       377676.19       707283.07       N 32       2 11.70       W 103 39 52.10         5400.00       12.00       126.87       5314.44       -507.30       -505.30       673.73       0.00       377676.19       707279.70       N 32       2 11.75       W 103 39 51.91         Cherry Canyon       5537.66       12.00       126.87       5449.00       -524.52       -522.46       696.61       0.00       377645.7       70732.58       N 32       2 11.45       W 103 39 51.72         Cherry Canyon       5537.66       12.00       126.87       5449.00       -524.52       -522.46       696.61       0.00       37764.57       70731.98       N 32       2 11.45       W 103 39 51.72         5700.00       12.00       126.87       5610.07       -524.52       -522.46       696.61       0.00       37764.57       70731.98       N 32       2 11.32       W 103 39 51.52         5800.00       12.00       12.687       5607.89       -544.86       542.71       723.62       0.00       37761.38       70734.621       N 32       2 11.02       W 103 39 51.52         5800.00       12.00       12.687<											
5400.00         12.00         126.87         5314.44         -507.30         -505.30         673.73         0.00         377663.72         70729.70         N         32         211.57         V 103 39 51.91           Cherry Canyon         12.00         12.08         514.42         -519.82         -517.77         690.36         0.00         377663.72         70729.37         N         32         211.45         V 103 39 51.91           Cherry Canyon         5537.56         12.00         126.87         5449.00         -524.52         -522.46         696.61         0.00         377683.78         707312.96         N         32         211.45         V 103 39 51.52           5700.00         12.00         126.87         5501.07         -532.34         -530.24         706.99         0.00         377683.78         707312.96         N         32         211.32         V 103 39 51.52           5700.00         12.00         126.87         5607.79         -557.38         -555.19         740.25         0.00         377681.37         70736.21         N         32         211.07         V 103 39 51.51           5800.00         12.00         12.687         5901.34         -582.42         -580.13         770.51         0.00											
5500.00         12.00         126.87         5412.26         -519.82         -517.77         690.36         0.00         377651.25         707296.33         N         32         2 11.45         V 103 39 51.72           Cherry Canyon         5537.56         12.00         126.87         5440.00         -524.52         -522.46         696.61         0.00         377681.25         707302.58         N         32         2 11.40         V 103 39 51.72           5600.00         12.00         126.87         550107         -532.34         -530.24         706.99         0.00         377681.57         707302.58         N         32         2 11.40         V 103 39 51.52           5700.00         12.00         126.87         5607.89         -544.86         -542.71         723.62         0.00         377681.31         707312.51         N         32         2 11.02         V 103 39 51.52           5800.00         12.00         126.87         5603.52         -565.19         740.25         0.00         377681.34         70734.61         N         32         2 11.07         V 103 39 50.55           590.00         12.00         12.687         5901.34         -582.42         -580.13         773.51         0.00         37768.43											
Chenry Canyon         5537,66         12.00         12.687         5449.00         -524.52         -522.46         696.61         0.00         377646.57         707302.58         N 32         211.40         W 103 39 51.64           5600.00         12.00         126.87         5501.07         -532.34         -530.24         706.99         0.00         377638.78         707312.98         N 32         211.30         W 103 39 51.52           5700.00         12.00         126.87         5607.78         -542.62         -567.58         723.62         0.00         377638.78         707312.98         N 32         211.30         W 103 39 51.53           5800.00         12.00         126.87         5605.71         -557.38         -555.19         740.25         0.00         377613.84         707342.81         N 32         211.02         W 103 39 51.44           5900.00         12.00         126.87         5905.52         -567.66         756.88         0.00         377613.47         707346.21         N 32         210.95         W 103 39 50.75           6000.00         12.00         126.87         5901.34         -582.42         -580.13         777.51         0.00         377564.37         707396.10         N 32         210.70         W 10											
5600.00       12.00       126.87       5510.07       -532.34       -530.24       706.99       0.00       377638.78       707312.96       N       32       2 11.32       V 103 39 51.52         5700.00       12.00       126.87       5607.89       -544.86       -542.71       723.62       0.00       377638.78       707312.96       N       32       2 11.32       V 103 39 51.52         5800.00       12.00       126.87       5607.571       -557.38       -555.19       740.25       0.00       377638.47       707346.21       N       32       2 11.02       V 103 39 51.34         5900.00       12.00       126.87       5901.34       -567.66       756.88       0.00       377601.37       707364.21       N       32       2 10.05       V 103 39 50.55         6000.00       12.00       126.87       5901.34       -582.42       -580.13       773.51       0.00       37756.43       70736.10       N       32       2 10.70       V 103 39 50.55         6100.00       12.00       126.87       5901.54       -592.60       790.13       0.00       377564.3       70736.10       N       32       2 10.70       V 103 39 50.56         6200.00       12.00       126.87											
5700.0012.00126.875607.89-544.86-542.71723.620.00377626.31707329.59N322 11.20V 103 39 51.335800.0012.00126.87570.571-557.38-555.19740.250.00377613.84707346.21N322 11.02V 103 39 51.335900.0012.00126.875803.52-669.90-567.66756.880.00377613.84707346.21N322 10.92V 103 39 51.336000.0012.00126.875901.34-582.42-580.13773.510.0037758.90707379.47N322 10.78V 103 39 50.556100.0012.00126.875991.54-582.42-580.13773.510.0037756.43707396.10N322 10.70V 103 39 50.556100.0012.00126.876096.97-607.46-605.07806.760.0037756.43707396.10N322 10.78V 103 39 50.576300.0012.00126.876096.97-607.46-605.07806.760.0037756.45707412.73N322 10.58V 103 39 50.576300.0012.00126.876194.78-619.86-617.54823.390.0037756.45707412.73N322 10.58V 103 39 50.576300.0012.00126.876194.78-619.86-617.54823.390.0037756.45707412.73N322 10.58V 103 39 50.5764	Cherry Canyon										
5800.00         12.00         12.867         576.71         -557.38         -555.19         740.25         0.00         377618.44         707346.21         N 32         211.07         W 103 39 51.14           5900.00         12.00         126.87         5903.52         -569.90         -567.66         756.88         0.00         37761.34         707346.21         N 32         2 10.07         W 103 39 51.14           6000.00         12.00         126.87         5901.34         -582.42         -580.13         773.51         0.00         377681.39         707362.04         N 32         2 10.05         W 103 39 50.75           6100.00         12.00         126.87         5991.54         -592.42         -580.13         773.51         0.00         377564.37         707386.10         N 32         2 10.75         W 103 39 50.75           6100.00         12.00         126.87         699.15         -594.94         -592.60         790.13         0.00         377564.37         707386.10         N 32         2 10.75         W 103 39 50.37           6200.00         12.00         126.87         6096.97         -607.46         -605.07         806.76         0.00         377564.37         707412.73         N 32         2 10.58         W 103 39											
5900.0012.00126.875803.52-569.90-567.66756.880.00377601.37707362.84N322 10.95V 103 39 50.956000.0012.00126.875901.34-582.42-580.13773.510.00377588.90707379.47N322 10.85W 103 39 50.956100.0012.00126.875991.55-594.94-592.60790.130.00377564.37707396.10N322 10.75W 103 39 50.566200.0012.00126.876096.97-607.46-605.07806.760.00377564.37707396.10N322 10.75W 103 39 50.376300.0012.00126.876194.78-619.98-617.54823.390.0037751.48707429.36N322 10.45W 103 39 50.376300.0012.00126.876194.78-619.98-617.54823.390.0037751.48707429.36N322 10.45W 103 39 50.37											
6000.00         12.00         126.87         5901.34         -582.42         -580.13         773.51         0.00         377588.90         70739.47         N         32         2 10.83         W 103 39 50.75           6100.00         12.00         126.87         5991.54         -594.94         -592.60         790.13         0.00         377564.3         707396.10         N         32         2 10.70         W 103 39 50.37           6200.00         12.00         126.87         6096.97         -607.46         -605.07         806.76         0.00         377564.3         707396.10         N 32         2 10.70         W 103 39 50.37           6200.00         12.00         126.87         6096.97         -607.46         -605.07         806.76         0.00         377564.3         70749.71         N 32         2 10.45         W 103 39 50.37           6300.00         12.00         126.87         6194.78         -619.98         -617.54         823.39         0.00         377564.4         707429.36         N 32         2 10.45         W 103 39 50.37           6300.00         12.00         126.87         6194.78         -619.98         -617.54         823.39         0.00         377551.48         707429.36         N 32         2											
6100.0012.00126.87599.15-594.94-592.60790.130.00377576.43707396.10N322210.70W 103 39 50.566200.0012.00126.876096.97-607.46-605.07806.760.00377563.95707412.73N32210.58W 103 39 50.576300.0012.00126.876194.78-619.98-617.54823.390.00377551.48707429.36N32210.45W 103 39 50.18											
6200.00         12.00         126.87         6096.97         -607.46         -605.07         806.76         0.00         377563.95         707412.73         N         32         2 10.58         W 103 39 50.37           6300.00         12.00         126.87         6194.78         -619.98         -617.54         823.39         0.00         377551.48         707429.36         N         32         2 10.45         W 103 39 50.18											
6300.00 12.00 126.87 6194.78 -619.98 -617.54 823.39 0.00 377551.48 707429.36 N 32 2 10.45 W 103 39 50.18											

...SD 15 Fed P367 417H\SD 15 Fed P367 417H\SD 15 Fed P367 417H R0 mdv 31May21

Comments	MD (ft)	inci (°)	Azim Grid (°)	TVD (ft)	VSEC (ft)	NS (ft)	EW (ft)	DLS (°/100ft)	Northing (ftUS)	Easting (ftUS)	Latitude (N/S ° ' ")	Longitude (E/W ° ' '')
D 75%/400#	6500.00	12.00	126.87	6390.42	-645.03	-642.49	856.65	0.00	377526.54	707462.61	N 32 2 10.20	
Drop .75°/100ft	6559.31 6600.00	12.00 11.69	126.87 126.87	6448.43 6488.25	-652.45 -657.48	-649.88 -654.90	866.51 873.19	0.00 0.75	377519.14 377514.13	707472.48 707479.16	N 32 210.13 N 32 210.08	W 103 39 49.68 W 103 39 49.60
	6700.00	10.94	126.87	6586.31	-669.30	-666.67	888.89	0.75	377502.36	707494.85	N 32 2 9.96	W 103 39 49.42
	6800.00 6900.00	10.19 9.44	126.87 126.87	6684.61 6783.15	-680.35 -690.62	-677.67 -687.90	903.56 917.20	0.75 0.75	377491.36 377481.13		N 32 2 9.85 N 32 2 9.75	
	7000.00	8.69	126.87	6881.90	-700.11	-697.36	929.81	0.75	377471.67	707535.77		
	7100.00	7.94	126.87	6980.84	-708.83	-706.04	941.38	0.75	377462.99	707547.34	N 32 2 9.57	
Brushy Canyon	7171.80 7200.00	7.40 7.19	126.87 126.87	7052.00 7079.97	-714.60 -716.76	-711.79 -713.94	949.05 951.92	0.75 0.75	377457.24 377455.09		N 32 2 9.51 N 32 2 9.49	
	7300.00	6.44	126.87	7179.27	-723.91	-721.06	961.41	0.75	377447.97	707567.37	N 32 2 9.42	
	7400.00	5.69	126.87	7278.70	-730.28	-727.40	969.87	0.75	377441.63	707575.82	N 32 2 9.36	
	7500.00 7600.00	4.94 4.19	126.87 126.87	7378.27 7477.96	-735.86 -740.65	-732.96 -737.74	977.28 983.65	0.75 0.75	377436.07 377431.29	707583.24 707589.61	N 32 2 9.30 N 32 2 9.25	
	7700.00	3.44	126.87	7577.73	-744.66	-741.73	988.98	0.75	377427.30	707594.93	N 32 2 9.21	W 103 39 48.26
	7800.00	2.69 1.94	126.87	7677.59	-747.89 -750.32	-744.94	993.26	0.75 0.75	377424.09	707599.21	N 32 2 9.18 N 32 2 9.16	
	7900.00 8000.00	1.94	126.87 126.87	7777.51 7877.47	-750.32 -751.97	-747.37 -749.01	996.49 998.68	0.75	377421.67 377420.02		N 32 2 9.16 N 32 2 9.14	
	8100.00	0.44	126.87	7977.46	-752.83	-749.86	999.82	0.75	377419.17		N 32 2 9.13	
Hold Vertical	8158.92 8200.00	0.00	126.87 126.87	8036.38 8077.46	-752.96 -752.96	-750.00 -750.00	1000.00 1000.00	0.75 0.00	377419.03 377419.03	707605.96 707605.96	N 32 2 9.13 N 32 2 9.13	
	8300.00	0.00	126.87	8177.46	-752.96	-750.00	1000.00	0.00	377419.03	707605.96	N 32 2 9.13	
	8400.00	0.00	126.87	8277.46	-752.96	-750.00	1000.00	0.00	377419.03	707605.96	N 32 2 9.13	
	8500.00 8600.00	0.00	126.87 126.87	8377.46 8477.46	-752.96 -752.96	-750.00 -750.00	1000.00 1000.00	0.00	377419.03 377419.03	707605.96 707605.96	N 32 2 9.13 N 32 2 9.13	
	8700.00	0.00	126.87	8577.46	-752.96	-750.00	1000.00	0.00	377419.03		N 32 2 9.13 N 32 2 9.13	
Bone Spring	8749.54	0.00	126.87	8627.00	-752.96	-750.00	1000.00	0.00	377419.03	707605.96	N 32 2 9.13	W 103 39 48.14
Upper Avalon	8800.00 8805.54	0.00 0.00	126.87 126.87	8677.46 8683.00	-752.96 -752.96	-750.00 -750.00	1000.00 1000.00	0.00 0.00	377419.03 377419.03	707605.96 707605.96	N 32 2 9.13 N 32 2 9.13	W 103 39 48.14 W 103 39 48.14
opper Avdiun	8805.54 8900.00	0.00	126.87	8683.00 8777.46	-752.96 -752.96	-750.00	1000.00	0.00	377419.03 377419.03	707605.96	N 32 2 9.13 N 32 2 9.13	
	9000.00	0.00	126.87	8877.46	-752.96	-750.00	1000.00	0.00	377419.03	707605.96	N 32 2 9.13	W 103 39 48.14
	9100.00	0.00	126.87	8977.46	-752.96	-750.00	1000.00	0.00	377419.03 377419.03	707605.96	N 32 2 9.13	
	9200.00 9300.00	0.00	126.87 126.87	9077.46 9177.46	-752.96 -752.96	-750.00 -750.00	1000.00 1000.00	0.00	377419.03 377419.03	707605.96 707605.96	N 32 2 9.13 N 32 2 9.13	
	9400.00	0.00	126.87	9277.46	-752.96	-750.00	1000.00	0.00	377419.03	707605.96	N 32 2 9.13	W 103 39 48.14
	9500.00	0.00	126.87	9377.46	-752.96	-750.00	1000.00	0.00	377419.03	707605.96	N 32 2 9.13	
Top Bone Spring 1	9600.00 9631.54	0.00 0.00	126.87 126.87	9477.46 9509.00	-752.96 -752.96	-750.00 -750.00	1000.00 1 <i>000.00</i>	0.00 0.00	377419.03 377419.03	707605.96 707605.96	N 32 2 9.13 N 32 2 9.13	W 103 39 48.14 W 103 39 48.14
rop Bono opinig i	9700.00	0.00	126.87	9577.46	-752.96	-750.00	1000.00	0.00	377419.03		N 32 2 9.13	
	9800.00	0.00	126.87	9677.46	-752.96	-750.00	1000.00	0.00	377419.03	707605.96	N 32 2 9.13	
	9900.00 10000.00	0.00	126.87 126.87	9777.46 9877.46	-752.96 -752.96	-750.00 -750.00	1000.00 1000.00	0.00 0.00	377419.03 377419.03	707605.96 707605.96	N 32 2 9.13 N 32 2 9.13	
	10100.00	0.00	126.87	9977.46	-752.96	-750.00	1000.00	0.00	377419.03	707605.96	N 32 2 9.13	
Build 10°/100ft	10123.92	0.00	126.87	10001.38	-752.96	-750.00	1000.00	0.00	377419.03	707605.96	N 32 2 9.13	
	10200.00 10300.00	7.61 17.61	357.56 357.56	10077.23 10174.70	-747.92 -726.14	-744.96 -723.18	999.78 998.86	10.00 10.00	377424.07 377445.85	707605.74 707604.81	N 32 2 9.18 N 32 2 9.40	
Top Bone Spring 2	10311.90	18.80	357.56	10186.00	-722.43	-719.47	998.70	10.00	377449.56		N 32 2 9.43	
	10400.00	27.61	357.56	10266.90	-687.78	-684.82	997.22	10.00	377484.21		N 32 2 9.78	
	10500.00 10600.00	37.61 47.61	357.56 357.56	10351.03 10424.54	-634.00 -566.44	-631.05 -563.50	994.92 992.04	10.00 10.00	377537.98 377605.52	707600.88 707598.00	N 32 210.31 N 32 210.98	
	10700.00	57.61	357.56	10485.19	-487.16	-484.22	988.66	10.00	377684.80		N 32 211.76	
0011 7071	10800.00	67.61	357.56	10531.14	-398.55	-395.63	984.88	10.00	377773.39		N 32 212.64	
SBU_TGT1	10852.89 10900.00	72.90 77.61	357.56 357.56	10549.00 10560.99	-348.83 -303.32	-345.91 -300.41	982.76 980.82	<i>10.00</i> 10.00	377823.10 377868.60	707588.71 707586.77	N 32 213.13 N 32 213.58	W 103 39 48.31 W 103 39 48.33
	11000.00	87.61	357.56	10573.84	-204.35	-201.46	976.59	10.00	377967.55	707582.55	N 32 214.56	
Landing Point	11028.12	90.42	357.56	10574.32	-176.26	-173.37	975.39	10.00	377995.64	707581.35	N 32 214.84	
Turn 2°/100ft	11100.00 11151.62	90.42 90.42	357.56 357.56	10573.80 10573.42	-104.44 -52.87	-101.56 -49.99	972.33 970.13	0.00	378067.45 378119.01	707578.29 707576.09	N 32 215.55 N 32 216.06	
	11200.00	90.42	358.52	10573.06	-4.51	-1.64	968.48	2.00	378167.36		N 32 216.54	W 103 39 48.45
EOC #2	11264.78	90.42 90.42	359.82	10572.59	60.26 95.48	63.14	967.54	2.00 0.00	378232.13		N 32 217.18 N 32 217.53	
	11300.00 11400.00	90.42	359.82 359.82	10572.33 10571.60	95.48 195.48	98.35 198.35	967.43 967.12	0.00	378267.35 378367.34	707573.39 707573.07	N 32 217.53 N 32 218.52	
	11500.00	90.42	359.82	10570.86	295.48	298.35	966.80	0.00	378467.33	707572.76	N 32 2 19.51	
	11600.00 11700.00	90.42 90.42	359.82 359.82	10570.13	395.47 495.47	398.34 498.34	966.49	0.00	378567.33		N 32 2 20.50	
	11800.00	90.42	359.82	10569.40 10568.66	495.47 595.47	498.34 598.34	966.17 965.86	0.00	378667.32 378767.31		N 32 221.49 N 32 222.47	
	11900.00	90.42	359.82	10567.93	695.47	698.33	965.54	0.00	378867.30	707571.50	N 32 223.46	W 103 39 48.43
	12000.00	90.42	359.82	10567.20	795.46	798.33	965.23	0.00	378967.30		N 32 224.45	
	12100.00 12200.00	90.42 90.42	359.82 359.82	10566.47 10565.73	895.46 995.46	898.33 998.32	964.92 964.60	0.00 0.00	379067.29 379167.28		N 32 225.44 N 32 226.43	
	12300.00	90.42	359.82	10565.00	1095.46	1098.32	964.29	0.00	379267.27	707570.25	N 32 227.42	W 103 39 48.42
	12400.00 12500.00	90.42 90.42	359.82 359.82	10564.27 10563.53	1195.45 1295.45	1198.32 1298.32	963.97 963.66	0.00	379367.27 379467.26		N 32 228.41 N 32 229.40	
	12600.00	90.42	359.82	10562.80	1395.45	1398.31	963.35	0.00	379467.26		N 32 2 30.39	
	12700.00	90.42	359.82	10562.07	1495.45	1498.31	963.03	0.00	379667.24		N 32 231.38	
	12800.00	90.42	359.82	10561.33	1595.44	1598.31	962.72	0.00	379767.24		N 32 232.37	
	12900.00 13000.00	90.42 90.42	359.82 359.82	10560.60 10559.87	1695.44 1795.44	1698.30 1798.30	962.40 962.09	0.00	379867.23 379967.22		N 32 233.36 N 32 234.35	
IFP1, Drop 2°/100ft	13014.78	90.42	359.82	10559.76	1810.22	1813.08	962.04	0.00	379982.00		N 32 2 34.50	
Hold to TD	13028.77	90.14	359.82	10559.69	1824.20	1827.07	962.00	2.00	379995.99		N 32 234.63	
	13100.00 13200.00	90.14 90.14	359.82 359.82	10559.52 10559.27	1895.44 1995.44	1898.30 1998.30	961.78 961.47	0.00	380067.21 380167.21		N 32 235.34 N 32 236.33	
	13300.00	90.14	359.82	10559.03	2095.44	2098.30	961.17	0.00	380267.20		N 32 237.32	
	13400.00	90.14	359.82	10558.78	2195.44	2198.30	960.86	0.00	380367.20		N 32 238.31	
	13500.00 13600.00	90.14 90.14	359.82 359.82	10558.54 10558.29	2295.44 2395.43	2298.30 2398.29	960.56 960.25	0.00	380467.19 380567.19		N 32 239.30 N 32 240.29	
	13700.00	90.14	359.82	10558.05	2495.43	2498.29	959.94	0.00	380667.18	707565.90	N 32 240.29	
	13800.00	90.14	359.82	10557.80	2595.43	2598.29	959.64	0.00	380767.18		N 32 242.27	
	13900.00 14000.00	90.14 90.14	359.82 359.82	10557.56 10557.31	2695.43 2795.43	2698.29 2798.29	959.33 959.02	0.00	380867.17 380967.17		N 32 243.26 N 32 244.25	
	14000.00	90.14 90.14	359.82	10557.31	2795.43 2895.43	2898.29	959.02 958.72	0.00	380967.17 381067.16		N 32 244.25 N 32 245.23	
	14200.00	90.14	359.82	10556.82	2995.43	2998.29	958.41	0.00	381167.16	707564.37	N 32 246.22	W 103 39 48.35
	14300.00 14400.00	90.14 90.14	359.82 359.82	10556.58 10556.33	3095.43 3195.43	3098.29 3198.29	958.11 957.80	0.00	381267.15 381367.15		N 32 247.21 N 32 248.20	
	14500.00	90.14 90.14	359.82	10556.09	3195.43	3298.29	957.80	0.00	381367.15		N 32 248.20 N 32 249.19	
	14600.00	90.14	359.82	10555.84	3395.43	3398.29	957.19	0.00	381567.14	707563.14	N 32 250.18	W 103 39 48.33
	14700.00	90.14	359.82	10555.60 10555.35	3495.43	3498.29 3598.29	956.88 956.57	0.00	381667.13		N 32 251.17	W 103 39 48.33
	14800.00	90.14	359.82		3595.43				381767.13			W 103 39 48.33

...SD 15 Fed P367 417H\SD 15 Fed P367 417H\SD 15 Fed P367 417H R0 mdv 31May21

Schlumberger-Private

Comments	MD (ft)	inci (°)	Azim Grid (°)	TVD (ft)	VSEC (ft)	NS (ft)	EW (ft)	DLS (°/100ft)	Northing (ftUS)	Easting (ftUS)	Latitude (N/S ° ' ")	Longitude (E/W ° ' ")
	15000.00	90.14	359.82	10554.87	3795.43	3798.28	955.96	0.00	381967.12	707561.92	N 32 254.14 V	V 103 39 48.32
	15100.00	90.14	359.82	10554.62	3895.43	3898.28	955.66	0.00	382067.11	707561.61	N 32 255.13 V	V 103 39 48.32
	15200.00	90.14	359.82	10554.38	3995.43	3998.28	955.35	0.00	382167.11	707561.31	N 32 256.12 V	V 103 39 48.31
	15300.00	90.14	359.82	10554.13	4095.43	4098.28	955.04	0.00	382267.10	707561.00	N 32 257.11 V	V 103 39 48.31
	15400.00	90.14	359.82	10553.89	4195.43	4198.28	954.74	0.00	382367.10	707560.69	N 32 258.10 V	V 103 39 48.30
	15500.00	90.14	359.82	10553.64	4295.43	4298.28	954.43	0.00	382467.09	707560.39	N 32 259.09 V	V 103 39 48.30
LTP Cross	15551.82	90.14	359.82	10553.51	4347.25	4350.10	954.27	0.00	382518.91	707560.23 I	N 32 259.60 M	/ 103 39 48.30
	15600.00	90.14	359.82	10553.40	4395.43	4398.28	954.12	0.00	382567.09	707560.08	N 32 3 0.08 V	V 103 39 48.30
SD 15 Fed P367 417H - BHL	15626.92	90.14	359.82	10553.33	4422.34	4425.19	954.04	0.00	382594.00	707560.00	N 32 3 0.34 V	V 103 39 48.30

#### Survey Type:

Survey Error Model: Survey Program:

ISCWSA Rev 3 \*\*\* 3-D 97.071% Confidence 3.0000 sigma

Def Plan

 Description	Part	MD From (ft)	MD To (ft)	EOU Freq (ft)	Hole Size Casi (in)	ing Diameter (in)	Expected Max Inclination (deg)	Survey Tool Type	Borehole / Survey
	1	0.000	30.000	1/100.000	30.000	30.000		B001Mb_MWD+HRGM-Depth Only	SD 15 Fed P367 417H / SD 15 Fed P367 417H R0 mdv 31May21
	1	30.000	15626.916	1/100.000	30.000	30.000		B001Mb_MWD+HRGM	SD 15 Fed P367 417H / SD 15 Fed P367 417H R0 mdv 31May21

# PECOS DISTRICT DRILLING CONDITIONS OF APPROVAL

<b>OPERATOR'S NAME:</b>	CHEVRON USA INCORPORATED
LEASE NO.:	NMNM
LOCATION:	Section 15, T.26 S., R.32 E., NMPM
COUNTY:	Lea County, New Mexico

WELL NAME & NO.:	SD 15 FED P367 417H
SURFACE HOLE FOOTAGE:	908'/S & 1342'/W
<b>BOTTOM HOLE FOOTAGE</b>	25'/N & 2310'/W

# COA

H2S	• Yes	🗘 No	
Potash	None	C Secretary	C R-111-P
Cave/Karst Potential	C Low	Medium	C High
Cave/Karst Potential	Critical		
Variance	C None	• Flex Hose	C Other
Wellhead	C Conventional	C Multibowl	Soth
Other	4 String Area	Capitan Reef	□ WIPP
Other	Fluid Filled	Cement Squeeze	Pilot Hole
Special Requirements	□ Water Disposal	COM	🗖 Unit

## A. HYDROGEN SULFIDE

A Hydrogen Sulfide (H2S) Drilling Plan shall be activated 500 feet prior to drilling into the **East Mason** formation. As a result, the Hydrogen Sulfide area must meet Onshore Order 6 requirements, which includes equipment and personnel/public protection items. If Hydrogen Sulfide is encountered, please provide measured values and formations to the BLM.

## **B.** CASING

## **Casing Design:**

- 1. The **13-3/8** inch surface casing shall be set at approximately **850** feet (a minimum of **25 feet (Lea County)** into the Rustler Anhydrite and above the salt) and cemented to the surface.
  - a. If cement does not circulate to the surface, the appropriate BLM office shall be notified and a temperature survey utilizing an electronic type temperature survey with surface log readout will be used or a cement bond log shall be run to verify the top of the cement. Temperature survey will be run a minimum of

Page 1 of 10

six hours after pumping cement and ideally between 8-10 hours after completing the cement job.

- b. Wait on cement (WOC) time for a primary cement job will be a minimum of <u>8</u> <u>hours</u> or 500 pounds compressive strength, whichever is greater. (This is to include the lead cement)
- c. Wait on cement (WOC) time for a remedial job will be a minimum of 4 hours after bringing cement to surface or 500 pounds compressive strength, whichever is greater.
- d. If cement falls back, remedial cementing will be done prior to drilling out that string.
- 2. The **9-5/8** inch intermediate casing shall be set at approximately **4468** feet. The minimum required fill of cement behind the **9-5/8** inch intermediate casing is:

## **Option 1 (Single Stage):**

• Cement to surface. If cement does not circulate see B.1.a, c-d above. Wait on cement (WOC) time for a primary cement job is to include the lead cement slurry due to cave/karst or potash.

## **Option 2:**

Operator has proposed a DV tool, the depth may be adjusted as long as the cement is changed proportionally. The DV tool may be cancelled if cement circulates to surface on the first stage.

- a. First stage to DV tool: Cement to circulate. If cement does not circulate off the DV tool, contact the appropriate BLM office before proceeding with second stage cement job.
- b. Second stage above DV tool:
  - Cement to surface. If cement does not circulate, contact the appropriate BLM office.
     Wait on cement (WOC) time for a primary cement job is to include the lead cement slurry due to cave/karst or potash.
- In <u>Medium Cave/Karst Areas</u> if cement does not circulate to surface on the first two casing strings, the cement on the 3rd casing string must come to surface.
- 3. The minimum required fill of cement behind the 7 inch production casing is:

## **Option 1 (Single Stage):**

• Cement should tie-back at least **200 feet** into previous casing string. Operator shall provide method of verification.

## **Option 2:**

Operator has proposed a DV tool, the depth may be adjusted as long as the cement is changed proportionally. The DV tool may be cancelled if cement circulates to surface on the first stage.

- a. First stage to DV tool: Cement to circulate. If cement does not circulate off the DV tool, contact the appropriate BLM office before proceeding with second stage cement job.
- b. Second stage above DV tool:
  - Cement should tie-back at least **200 feet** into previous casing string. Operator shall provide method of verification.

# Operator has proposed to pump down 9-5/8" X 7" annulus. <u>Operator must run a</u> <u>CBL from TD of the 7" casing to surface. Submit results to BLM.</u>

- 4. The minimum required fill of cement behind the  $5 \times 4-1/2$  inch production liner is:
  - Cement should tie-back **100 feet** into the previous casing. Operator shall provide method of verification.

## C. PRESSURE CONTROL

- 1. Variance approved to use flex line from BOP to choke manifold. Manufacturer's specification to be readily available. No external damage to flex line. Flex line to be installed as straight as possible (no hard bends).'
- 2.

## **Option 1:**

- a. Minimum working pressure of the blowout preventer (BOP) and related equipment (BOPE) required for drilling below the surface casing shoe shall be **3000 (3M)** psi.
- b. Minimum working pressure of the blowout preventer (BOP) and related equipment (BOPE) required for drilling below the intermediate casing shoe shall be **5000 (5M)** psi.

## **Option 2:**

1. Operator has proposed a multi-bowl wellhead assembly. This assembly will only be tested when installed on the surface casing. Minimum working pressure of the

blowout preventer (BOP) and related equipment (BOPE) required for drilling below the surface casing shoe shall be **5000 (5M)** psi.

- a. Wellhead shall be installed by manufacturer's representatives, submit documentation with subsequent sundry.
- b. If the welding is performed by a third party, the manufacturer's representative shall monitor the temperature to verify that it does not exceed the maximum temperature of the seal.
- c. Manufacturer representative shall install the test plug for the initial BOP test.
- d. If the cement does not circulate and one inch operations would have been possible with a standard wellhead, the well head shall be cut off, cementing operations performed and another wellhead installed.
- e. Whenever any seal subject to test pressure is broken, all the tests in OOGO2.III.A.2.i must be followed.

## **D. SPECIAL REQUIREMENT (S)**

## **Communitization Agreement**

- The operator will submit a Communitization Agreement to the Santa Fe Office, 301 Dinosaur Trail Santa Fe, New Mexico 87508, at least 90 days before the anticipated date of first production from a well subject to a spacing order issued by the New Mexico Oil Conservation Division. The Communitization Agreement will include the signatures of all working interest owners in all Federal and Indian leases subject to the Communitization Agreement (i.e., operating rights owners and lessees of record), or certification that the operator has obtained the written signatures of all such owners and will make those signatures available to the BLM immediately upon request.
- If the operator does not comply with this condition of approval, the BLM may take enforcement actions that include, but are not limited to, those specified in 43 CFR 3163.1.
- In addition, the well sign shall include the surface and bottom hole lease numbers. <u>When the Communitization Agreement number is known, it shall also be on the sign.</u>

## **BOPE Break Testing Variance (Note: For 5M BOPE or less)**

- BOPE Break Testing is ONLY permitted for 5M BOPE or less.
- BOPE Break Testing is NOT permitted to drilling the production hole section.
- While in transfer between wells, the BOPE shall be secured by the hydraulic carrier or cradle.
- Any well control event while drilling require notification to the BLM Petroleum Engineer prior to the commencement of any BOPE Break Testing operations.
- A full BOPE test is required prior to drilling the first deep intermediate hole section. If any subsequent hole interval is deeper than the first, a full BOPE test will be required.
- The BLM is to be contacted (**575-689-5981 Lea County**) 4 hours prior to BOPE tests.

Page 4 of 10

- As a minimum, a full BOPE test shall be performed at 21-day intervals.
- In the event any repairs or replacement of the BOPE is required, the BOPE shall test as per Onshore Oil and Gas Order No. 2.

**Approval Date: 08/19/2022** 

# **GENERAL REQUIREMENTS**

The BLM is to be notified in advance for a representative to witness:

- a. Spudding well (minimum of 24 hours)
- b. Setting and/or Cementing of all casing strings (minimum of 4 hours)
- c. BOPE tests (minimum of 4 hours)
  - Eddy County Call the Carlsbad Field Office, 620 East Greene St., Carlsbad, NM 88220, (575) 361-2822
  - Lea County Call the Hobbs Field Station, 414 West Taylor, Hobbs NM 88240, (575) 689-5981
- 1. Unless the production casing has been run and cemented or the well has been properly plugged, the drilling rig shall not be removed from over the hole without prior approval.
  - a. In the event the operator has proposed to drill multiple wells utilizing a skid/walking rig. Operator shall secure the wellbore on the current well, after installing and testing the wellhead, by installing a blind flange of like pressure rating to the wellhead and a pressure gauge that can be monitored while drilling is performed on the other well(s).
  - b. When the operator proposes to set surface casing with Spudder Rig
    - Notify the BLM when moving in and removing the Spudder Rig.
    - Notify the BLM when moving in the 2<sup>nd</sup> Rig. Rig to be moved in within 90 days of notification that Spudder Rig has left the location.
    - BOP/BOPE test to be conducted per Onshore Oil and Gas Order No. 2 as soon as 2nd Rig is rigged up on well.
- 2. Floor controls are required for 3M or Greater systems. These controls will be on the rig floor, unobstructed, readily accessible to the driller and will be operational at all times during drilling and/or completion activities. Rig floor is defined as the area immediately around the rotary table; the area immediately above the substructure on which the draw works are located, this does not include the dog house or stairway area.
- 3. The record of the drilling rate along with the GR/N well log run from TD to surface (horizontal well vertical portion of hole) shall be submitted to the BLM office as well as all other logs run on the borehole 30 days from completion. If available, a digital copy of the logs is to be submitted in addition to the paper copies. The Rustler top and top and bottom of Salt are to be recorded on the Completion Report.

Page 6 of 10

## A. CASING

- 1. Changes to the approved APD casing program need prior approval if the items substituted are of lesser grade or different casing size or are Non-API. The Operator can exchange the components of the proposal with that of superior strength (i.e. changing from J-55 to N-80, or from 36# to 40#). Changes to the approved cement program need prior approval if the altered cement plan has less volume or strength or if the changes are substantial (i.e. Multistage tool, ECP, etc.). The initial wellhead installed on the well will remain on the well with spools used as needed.
- <u>Wait on cement (WOC) for Potash Areas:</u> After cementing but before commencing any tests, the casing string shall stand cemented under pressure until both of the following conditions have been met: 1) cement reaches a minimum compressive strength of 500 psi for all cement blends, 2) until cement has been in place at least <u>24</u> <u>hours</u>. WOC time will be recorded in the driller's log. The casing intergrity test can be done (prior to the cement setting up) immediately after bumping the plug.
- 3. <u>Wait on cement (WOC) for Water Basin:</u> After cementing but before commencing any tests, the casing string shall stand cemented under pressure until both of the following conditions have been met: 1) cement reaches a minimum compressive strength of 500 psi at the shoe, 2) until cement has been in place at least <u>8 hours</u>. WOC time will be recorded in the driller's log. See individual casing strings for details regarding lead cement slurry requirements. The casing intergrity test can be done (prior to the cement setting up) immediately after bumping the plug.
- 4. Provide compressive strengths including hours to reach required 500 pounds compressive strength prior to cementing each casing string. Have well specific cement details onsite prior to pumping the cement for each casing string.
- 5. No pea gravel permitted for remedial or fall back remedial without prior authorization from the BLM engineer.
- 6. On that portion of any well approved for a 5M BOPE system or greater, a pressure integrity test of each casing shoe shall be performed. Formation at the shoe shall be tested to a minimum of the mud weight equivalent anticipated to control the formation pressure to the next casing depth or at total depth of the well. This test shall be performed before drilling more than 20 feet of new hole.
- 7. If hardband drill pipe is rotated inside casing, returns will be monitored for metal. If metal is found in samples, drill pipe will be pulled and rubber protectors which have a larger diameter than the tool joints of the drill pipe will be installed prior to continuing drilling operations.
- 8. Whenever a casing string is cemented in the R-111-P potash area, the NMOCD requirements shall be followed.

## B. PRESSURE CONTROL

- 1. All blowout preventer (BOP) and related equipment (BOPE) shall comply with well control requirements as described in Onshore Oil and Gas Order No. 2 and API RP 53 Sec. 17.
- 2. If a variance is approved for a flexible hose to be installed from the BOP to the choke manifold, the following requirements apply: The flex line must meet the requirements of API 16C. Check condition of flexible line from BOP to choke manifold, replace if exterior is damaged or if line fails test. Line to be as straight as possible with no hard bends and is to be anchored according to Manufacturer's requirements. The flexible hose can be exchanged with a hose of equal size and equal or greater pressure rating. Anchor requirements, specification sheet and hydrostatic pressure test certification matching the hose in service, to be onsite for review. These documents shall be posted in the company man's trailer and on the rig floor.
- 3. 5M or higher system requires an HCR valve, remote kill line and annular to match. The remote kill line is to be installed prior to testing the system and tested to stack pressure.
- 4. If the operator has proposed a multi-bowl wellhead assembly in the APD. The following requirements must be met:
  - a. Wellhead shall be installed by manufacturer's representatives, submit documentation with subsequent sundry.
  - b. If the welding is performed by a third party, the manufacturer's representative shall monitor the temperature to verify that it does not exceed the maximum temperature of the seal.
  - c. Manufacturer representative shall install the test plug for the initial BOP test.
  - d. Whenever any seal subject to test pressure is broken, all the tests in OOGO2.III.A.2.i must be followed.
  - e. If the cement does not circulate and one inch operations would have been possible with a standard wellhead, the well head shall be cut off, cementing operations performed and another wellhead installed.
- 5. The appropriate BLM office shall be notified a minimum of 4 hours in advance for a representative to witness the tests.
  - a. In a water basin, for all casing strings utilizing slips, these are to be set as soon as the crew and rig are ready and any fallback cement remediation has been done. The casing cut-off and BOP installation can be initiated four hours after installing the slips, which will be approximately six hours after bumping the plug. For those casing strings not using slips, the minimum wait time before cut-off is eight hours after bumping the plug. BOP/BOPE testing can begin after cut-off or once cement reaches 500 psi compressive strength (including

lead when specified), whichever is greater. However, if the float does not hold, cut-off cannot be initiated until cement reaches 500 psi compressive strength (including lead when specified).

- b. In potash areas, for all casing strings utilizing slips, these are to be set as soon as the crew and rig are ready and any fallback cement remediation has been done. For all casing strings, casing cut-off and BOP installation can be initiated at twelve hours after bumping the plug. However, **no tests** shall commence until the cement has had a minimum of 24 hours setup time, except the casing pressure test can be initiated immediately after bumping the plug (only applies to single stage cement jobs).
- c. The tests shall be done by an independent service company utilizing a test plug not a cup or J-packer. The operator also has the option of utilizing an independent tester to test without a plug (i.e. against the casing) pursuant to Onshore Order 2 with the pressure not to exceed 70% of the burst rating for the casing. Any test against the casing must meet the WOC time for water basin (8 hours) or potash (24 hours) or 500 pounds compressive strength, whichever is greater, prior to initiating the test (see casing segment as lead cement may be critical item).
- d. The test shall be run on a 5000 psi chart for a 2-3M BOP/BOP, on a 10000 psi chart for a 5M BOP/BOPE and on a 15000 psi chart for a 10M BOP/BOPE. If a linear chart is used, it shall be a one hour chart. A circular chart shall have a maximum 2 hour clock. If a twelve hour or twenty-four hour chart is used, tester shall make a notation that it is run with a two hour clock.
- e. The results of the test shall be reported to the appropriate BLM office.
- f. All tests are required to be recorded on a calibrated test chart. A copy of the BOP/BOPE test chart and a copy of independent service company test will be submitted to the appropriate BLM office.
- g. The BOP/BOPE test shall include a low pressure test from 250 to 300 psi. The test will be held for a minimum of 10 minutes if test is done with a test plug and 30 minutes without a test plug. This test shall be performed prior to the test at full stack pressure.
- h. BOP/BOPE must be tested by an independent service company within 500 feet of the top of the Wolfcamp formation if the time between the setting of the intermediate casing and reaching this depth exceeds 20 days. This test does not exclude the test prior to drilling out the casing shoe as per Onshore Order No. 2.

## Approval Date: 08/19/2022

## C. DRILLING MUD

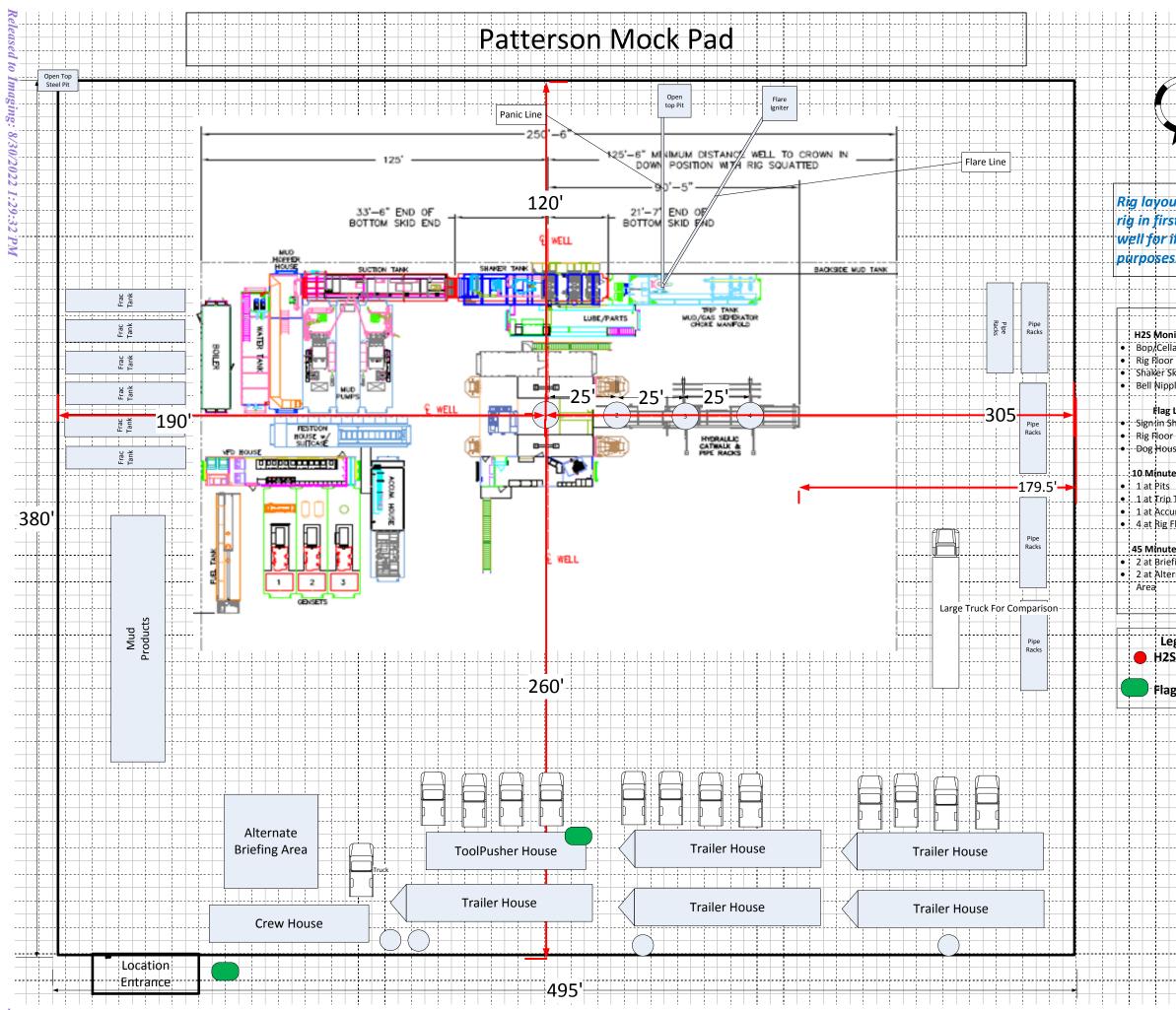
Mud system monitoring equipment, with derrick floor indicators and visual and audio alarms, shall be operating before drilling into the Wolfcamp formation, and shall be used until production casing is run and cemented.

## D. WASTE MATERIAL AND FLUIDS

All waste (i.e. drilling fluids, trash, salts, chemicals, sewage, gray water, etc.) created as a result of drilling operations and completion operations shall be safely contained and disposed of properly at a waste disposal facility. No waste material or fluid shall be disposed of on the well location or surrounding area.

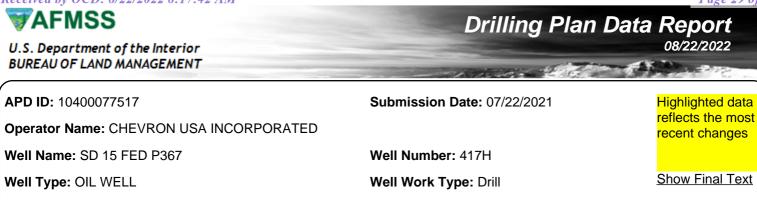
Porto-johns and trash containers will be on-location during fracturing operations or any other crew-intensive operations.

*NMK* – *4*-26-2022



1							
		1	$\setminus$				
1	V						
1		2					
.+	s			_			
	sı ar						
	us				! I.		
5.	45						
						]	
ito	pr L	oca	ntio	ns	       		
ar							
kíc	9						
le					 	 	
	cat	ion	s				
ha	ck						
se							
e E	sca	pe	Ра	cks			
	ink ula						
lo	or						
e E	sca	pe	Ра	cks			
fin	- Λ	rea		ng	- - -		
		Bri	etir				
		Bri					_
	ate	Bri					
rna	ate	Bri				 	
rn:	ate	Bri d				} }	
rn: g(	en Mc	Bri d oni	to	 r		 	
rna g( S I	en Mc	Bri d oni	to				
rna ge S I	en Mo	Bri d oni	to	r		· · · ·	
rna ge S I	en Mo	Bri d oni	to	r			
gi gi gi	en Mc	Bri d oni	to	r			
rn: g( S	en Mc	Bri d oni	to	r			
rna gu S I	en	Bri d oni	to	r			
	en	Bri d oni	to	r			
	eno	Bri d oni	to	r			
		Bri d oni 	to	r			
	eno	Bri d oni 	to	r			
		Bri d oni 	to	r			
g g g g g g g g g g g g g g g g g g g		Bri d oni 	to	r			
g g g g g g g g g g g g g g g g g g g		Bri d oni 	to				
g g g g g g g g g g g g g g g g g g g		Bri d oni 	to				
g g g g g g g g g g g g g g g g g g g		Bri d oni 	to				
		Bri d oni 	to				

Page 28 of 31



# **Section 1 - Geologic Formations**

Formation ID	Formation Name	Elevation	True Vertical	Measured Depth	Lithologies	Mineral Resources	Producing Formatio
6622893	RUSTLER	3151	631	631	DOLOMITE	NONE	N
6622894	SALADO	2213	938	938	SALT	NONE	N
6622895	CASTILE	474	2677	2677	ANHYDRITE	NONE	N
6622896	LAMAR	-1317	4468	4518	LIMESTONE	NONE	N
6622901	BELL CANYON	-1346	4497	4547	SANDSTONE	NONE	N
6622902	CHERRY CANYON	-2298	5449	5549	SANDSTONE	NONE	N
6622903	BRUSHY CANYON	-3901	7052	7152	SANDSTONE	NONE	N
6622898	BONE SPRING LIME	-5476	8627	8727	LIMESTONE	NATURAL GAS, OIL	N
6622904	AVALON SAND	-5532	8683	8793	LIMESTONE, SHALE	NATURAL GAS, OIL	N
6622906	BONE SPRING 1ST	-6358	9509	9609	LIMESTONE, SHALE	NATURAL GAS, OIL	N
7921111	BONE SPRING 2ND	-7035	10186	15626	LIMESTONE, SANDSTONE, SHALE	NATURAL GAS, OIL	Y

# **Section 2 - Blowout Prevention**

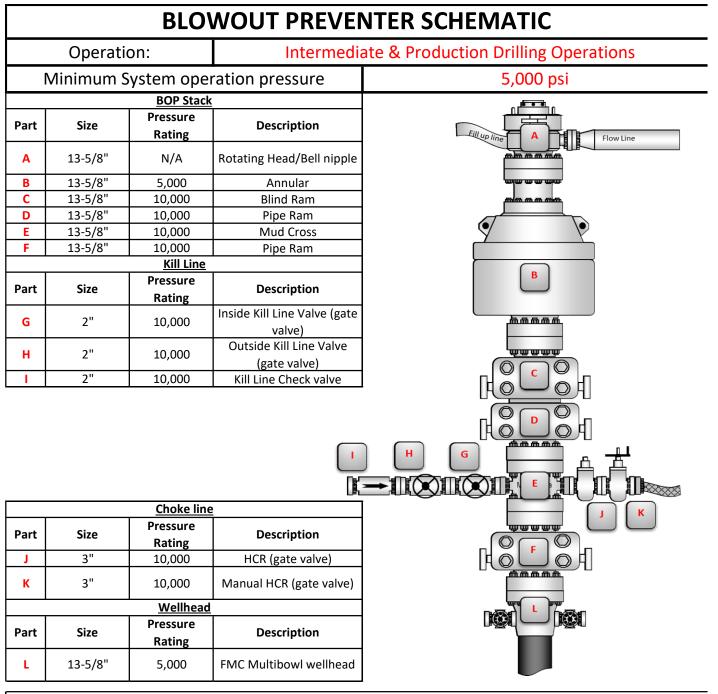
#### Pressure Rating (PSI): 5M

Rating Depth: 10554

**Equipment:** Chevron will have a minimum of a 5,000 psi rig stack (see proposed schematic) for drill out below surface casing. The stack will be tested as specified in the attached testing requirements. Batch drilling of the surface, production, and production liner will take place. A full BOP test will be performed per hole section, unless approval from BLM is received otherwise (see variance request below). Flex choke hose will be used for all wells on the pad (see attached specs and variance). BOP test will be conducted by a third party.

#### Requesting Variance? YES

**Variance request:** Chevron requests a variance to use a FMC Technologies UH-S Multibowl wellhead, which will be run through the rig floor on surface casing. BOPE will be nippled up and tested after cementing surface casing. Subsequent tests will be performed as needed, not to exceed 30 days. The field report from FMC



BOP Installation Checklist: The following items must be verified and checked off prior to pressure testing BOP equipment

The installed BOP equipment meets at least the minimum requirements (rating, type, size, configuration) as shown on this schematic. Components may be substituted for equivalent equipment rated to higher pressures. Additional components may be put into place as long as they meet or exceed the minimum pressure rating of the system.

All valves on the kill line and choke line will be full opening and will allow straight flow through.

Manual (hand wheels) or automatic locking devices will be installed on all ram preventers. Hand wheels will also be install on all manual valves on the choke and kill line.

A valve will be installed in the closing line as close as possible to the annular preventer to act as a locking device. This valve will remain open unless accumulator is inoperative.

Upper kelly cock valve with handle will be available on rig floor along with saved valve and subs to fit all drill string connections in use.

District I 1625 N. French Dr., Hobbs, NM 88240 Phone:(575) 393-6161 Fax:(575) 393-0720 District II

811 S. First St., Artesia, NM 88210 Phone:(575) 748-1283 Fax:(575) 748-9720

District III

1000 Rio Brazos Rd., Aztec, NM 87410 Phone:(505) 334-6178 Fax:(505) 334-6170

District IV

1220 S. St Francis Dr., Santa Fe, NM 87505 Phone:(505) 476-3470 Fax:(505) 476-3462

# **State of New Mexico Energy, Minerals and Natural Resources Oil Conservation Division** 1220 S. St Francis Dr. Santa Fe, NM 87505

CONDITIONS

Operator:	OGRID:
CHEVRON U S A INC	4323
6301 Deauville Blvd	Action Number:
Midland, TX 79706	136171
	Action Type:
	[C-101] BLM - Federal/Indian Land Lease (Form 3160-3)

#### CONDITIONS

Created By	Condition	Condition Date
pkautz	Will require a File As Drilled C-102 and a Directional Survey with the C-104	8/30/2022
pkautz	Once the well is spud, to prevent ground water contamination through whole or partial conduits from the surface, the operator shall drill without interruption through the fresh water zone or zones and shall immediately set in cement the water protection string	8/30/2022
pkautz	Oil base muds are not to be used until fresh water zones are cased and cemented providing isolation from the oil or diesel. This includes synthetic oils. Oil based mud, drilling fluids and solids must be contained in a steel closed loop system	8/30/2022
pkautz	Cement is required to circulate on both surface and intermediate1 strings of casing	8/30/2022

Page 31 of 31

Action 136171